

west virginia department of environmental protection

Office of Oil and Gas 601 57th Street, S.E. Charleston, WV 25304 (304) 926-0450 fax: (304) 926-0452 Jim Justice , Governor Austin Caperton , Cabinet Secretary www.dep.wv.gov

Tuesday, September 26, 2017 WELL WORK PERMIT Vertical / Plugging

PANTHER CREEK MINING, LLC 3228 SUMMIT SQUARE PLACE SUITE 180 LEXINGTON, KY 40509

Re: Permit approval for 48-SR-363

47-005-00860-00-00

This well work permit is evidence of permission granted to perform the specified well work at the location described on the attached pages and located on the attached plat, subject to the provisions of Chapter 22 of the West Virginia Code of 1931, as amended, and all rules and regulations promulgated thereunder, and to any additional specific conditions and provisions outlined in the pages attached hereto. Notification shall be given by the operator to the Oil and Gas Inspector at least 24 hours prior to the construction of roads, locations, and/or pits for any permitted work. In addition, the well operator shall notify the same inspector 24 hours before any actual well work is commenced and prior to running and cementing casing. Spills or emergency discharges must be promptly reported by the operator to 1-800-642-3074 and to the Oil and Gas Inspector.

Please be advised that form WR-35, Well Operators Report of Well Work is to be submitted to this office within 90 days of completion of permitted well work, as should form WR-34 Discharge Monitoring Report within 30 days of discharge of pits, if applicable. Failure to abide by all statutory and regulatory provisions governing all duties and operations hereunder may result in suspension or revocation of this permit and, in addition, may result in civil and/or criminal penalties being imposed upon the operators.

Per 35 CSR 4-5.2.g this permit will expire in two (2) years from the issue date unless permitted well work is commenced. If there are any questions, please feel free to contact me at (304) 926-0450.

James A. Martin

Chief

Operator's Well Number: 48-SR-363

Farm Name: LAFOLLETTE, ETAL

U.S. WELL NUMBER: 47-005-00860-00-00

Vertical / Plugging

Date Issued: 9/26/2017

Promoting a healthy environment.

I

PERMIT CONDITIONS

West Virginia Code §22-6-11 allows the Office of Oil and Gas to place specific conditions upon this permit. Permit conditions have the same effect as law. Failure to adhere to the specified permit conditions may result in enforcement action.

CONDITIONS

- 1. All pits must be lined with a minimum of 20 mil thickness synthetic liner.
- 2. In the event of an accident or explosion causing loss of life or serious personal injury in or about the well or while working on the well, the well operator or its contractor shall give notice, stating the particulars of the accident or explosion, to the oil and gas inspector and the Chief within twenty-four (24) hours.
- 3. Well work activities shall not constitute a hazard to the safety of persons.

WW-4B Rev. 2/01 1) Date <u>Sep. 6, 2017</u>
2) Operator's
Well No. <u>48</u>
3) API Well No. 47-005-00860

STATE OF WEST VIRGINIA DEPARTMENT OF ENVIRONMENTAL PROTECTION OFFICE OF OIL AND GAS

APPLICATION FOR A PERMIT TO PLUG AND ABANDON
4) Well Type: Oil / Gas / Liquid injection _ X / Waste disposal / (If "Gas, Production or Underground storage) Deep / Shallow
5) Location: Elevation 1,616.9' Watershed: Joe's Creek District Sherman County Boone Quadrangle Sylvester
6) Well Operator Panther Creek Mining, LLC 7) Designated Agent Gary E. Acord Address 3228 Summit Square Place, Suite 180 Address Dawes, WV 25054
8) Oil and Gas Inspector to be notified 9) Plugging Contractor Name Gary Kennedy Name CJ's Well Service Address 252 Circle Ave. Address 1013 Cydney Circle Rainelle, WV 25962 Oakwood, VA 24631
10) Work Order: The work order for the manner of plugging this well is as follows: See attached plugging prognosis MSHA (OIC STEMPTION)
RECEIVED Office of Oil and Gas SEP 18 2017
WV Department of Environmental Protection
Notification must be given to the district oil and gas inspector 24 hours before permitted work can commence.
Work order approved by inspector My howely Date 9/7/17

PLUGGING PROGNOSIS

Well #48 API# 47-005-00860 Sherman District, Boone County

Current Status

Elevation: _1,616.9'_

Total Depth: 3,333' per drilling record

Active: No Plugged: Yes

Lowest mineable coal seam between 1086' – 1090' Highest mineable coal seam between 176' – 180'

Mineable coal seam are ≥ 20 inches or currently being mined

Procedure for Plugging

- 1) Notify state inspector, Gary Kennedy, @ 304-382-8402, before starting.
- 2) Cleanout hole to at least 200 ft. below the lowest mineable seam of coal. Clean out to 1,290 ft.
- 3) Perforate casing (if Applicable) to 101C standards from 200 ft. below to 100 ft. above the Eagle Coal seam
- 4) Set a 441 ft. expanding cement plug from 1290 ft. to 849 ft. Continue with expanding cement plugs to the surface since the highest mineable coal seam top is at 176 ft.
- 5) Cement will be set to the surface.
- 6) Depending on site conditions, plugging procedures may be modified after approval of the inspector.
- 7) All changes to the plugging procedures will be noted in the plugging affidavit.
- 8) Erect permanent monument with API number.
- 9) Reclaim the site and access road.

WW-4B-A Rev. 2/01 1) Date <u>Sep. 6, 2017</u> 2) Operator's Well No. <u>48</u> 3) API Well No. <u>47-005-00860</u>

STATE OF WEST VIRGINIA DEPARTMENT OF ENVIRONMENTAL PROTECTION OFFICE OF OIL AND GAS

APPLICATION FOR A PERMIT TO PLUG AND ABANDON

4) We	ll Type	: Oil (If "G	as, Pi	_ / Ga roduct	s ion	/ L	iquid inj or Undergr	ection	n <u>X</u> stora	/ ge	Waste dis _) Deep	posal /	Shallow	·
5) Lo	cation:	Eleva Distr	tion_ ict _	1,61 Sherm	6.9' an	Cou	inty <u>Boone</u>	Wat	ershed drang	d:_Jo le	e's Creek Sylvester			
6) We	ll Oper Add	ress 3	228 Su	cree mmit S ton, K	quare	Pla	LLC ce, Suite	7) De 180	signa	ted A Add	ress P.O.	Box 9	cord 99 25054	
8) Oi	l and G Name Addres	Gar 252	y Keni Circ		<u>.</u>		ed 9)Plu		e g	CJ's 1013	r Well Serv Cydney Ci od, VA 24	rcle		
S T	ee atta otal re otal re	ched p mainin mainin	luggir g 8 ^{5/8} ' g 7" (ng pro 'casi: casing	gnosi ng - - 21	s & 99 f	manner c MSHA 1010 t. (from (from 15	Exem 1026' 45' d	ption depth epth	h to	1125' dep 66' depth	th)		
	C'A	SINC	QE	MAINI	NG.	IN	HOLE	AFTE	<u></u>	ORIG	NAL PL	UGG/	NG_	
	ication tted wo				to	the	district	oil	and	gas	inspecto	r 24	hours	before
						0	gran							
Work	order a	pprove	d by	inspec	tor_	7					Date			

MSHA 101 C EXEMPTION

FEDERAL MINE SAFETY AND HEALTH ADMINISTRATION 1100 Wilson Boulevard, Room 2352 Arlington, VA 22209-3939

IN THE MATTER OF SPEED MINING LLC, AMERICAN EAGLE MINE 1)	PETITION FOR MODIFICATION
Petitioner)	MSHA Docket No. M-2013-050-C

CONSENT ORDER

Pursuant to 30 C.F.R. § 44.27, Panther Creek Mining LLC ("Panther Creek"), by its undersigned counsel, and the Solicitor for the Administrator of Coal Mine Safety, Mine Safety and Health Administration, hereby agree to a Consent Order resolving the above-referenced matter.

 Pursuant to 30 U.S.C. § 101(c) and 30 C.F.R. Part 44, Panther Creek sought modification of 30 C.F.R. § 75.1700, which provides as follows:

Each operator of a coal mine shall take reasonable measures to locate oil and gas wells penetrating coal beds or any underground areas of a coal mine. When located, such operator shall establish and maintain barriers around such oil and gas wells in accordance with State laws and regulations, except that such barriers shall not be less than 300 feet in diameter, unless the Secretary or his authorized representative permits a lesser barrier consistent with the applicable State laws and regulations where such lesser barrier will be adequate to protect against hazards from such wells to the miners in such mine, or unless the Secretary or his authorized representative requires a greater barrier where the depth of the mine, other geologic conditions, or other factors warrant such a greater barrier.

2) In its Petition for Modification, Panther Creek alleged that, pursuant to 30 C.F.R. § 44.4(a)(1), its proposed method was an alternative method of achieving the result of the

¹ The American Eagle Mine at issue in this matter is no longer operated by Speed Mining LLC. Instead, it is now operated by Panther Creek Mining LLC. Accordingly, the petitioner herein shall be referred to as Panther Creek Mining LLC.

- standard which would at all times guarantee no less than the same measure of protection afforded by the standard.
- MSHA personnel conducted an investigation of the petition and filed a report of their findings and recommendations with the Administrator of Coal Mine Safety and Health.
- On July 31, 2015, MSHA issued a Proposed Decision and Order granting the Petition for Modification.
- Panther Creek disagreed with a number of conditions of the Petition for Modification and requested a hearing before a Department of Labor Administrative Law Judge pursuant to 30 C.F.R. § 44.14. The parties have entered into settlement discussions and negotiated this Consent Agreement. In accordance with 30 C.F.R. § 44.27(b), this Consent Agreement contains Consent Findings and a Consent Order disposing of the entire proceeding.

Consent Findings

- 6) In accordance with 30 C.F.R. § 44.27(b)(1), both MSHA and Panther Creek agree that the following Consent Order shall have the same effect as if made after a full hearing.
- 7) In accordance with 30 C.F.R. § 44.27(b)(2), both MSHA and Panther Creek agree that the record on which the following Consent Order is based consists of the petition and agreement and all other pertinent information as set forth in Section 44.27(b)(2).
- 8) In accordance with 30 C.F.R. § 44.27(b)(3), both MSHA and Panther Creek agree to waive any further procedural steps before the Administrative Law Judge and Assistant Secretary.
- 9) In accordance with 30 C.F.R. § 44.27(b)(4), both MSHA and Panther Creek agree to waive any right to challenge or contest the validity of the Consent Findings and Consent Order made in accordance with this Consent Agreement.
- 10) Both MSHA and Panther Creek agree that the terms and conditions of the following Consent Order will at all times guarantee no less than the same measure of protection afforded by the existing standard under the conditions present at this particular mine.

Consent Order

Under the authority delegated by the Secretary of Labor to the Administrator for Coal mine Safety and Health and under § 811(c) and 30 C.F.R. Part 44, modification of the application of 30 C.F.R. § 75.1700 at the American Eagle Mine is hereby GRANTED as set forth below.

1. DISTRICT MANAGER APPROVAL REQUIRED

- a. A safety barrier of 300 feet in diameter (150 feet between any mined area and a well) shall be maintained around all oil and gas wells (defined herein to include all active, inactive, abandoned, shut-in, previously plugged wells, water injection wells, and carbon dioxide sequestration wells) until approval to proceed with mining has been obtained from the district manager. Wells that were drilled into potential oil or gas producing formations that did not produce commercial quantities of either gas or oil (exploratory wells, wildcat wells or dry holes) are classified as oil or gas wells by MSHA.
- b. Prior to mining within the safety barrier around any well that the mine plans to intersect, the mine operator shall provide to the district manager a sworn affidavit or declaration executed by a company official stating that all mandatory procedures for cleaning out, preparing, and plugging each gas or oil well have been completed as described by the terms and conditions of this order. The affidavit or declaration must be accompanied by all logs described in subparagraphs 2(a)(2) and 2(a)(3) below and any other records described in those subparagraphs which the district manager may request. The district manager will review the affidavit or declaration, the logs and any other records that have been requested, and may inspect the well itself, and will then determine if the operator has complied with the procedures for cleaning out, preparing and plugging each well as described by the terms and conditions of this Order.

If the district manager determines that the procedures have been complied with, he will provide his approval, and the mine operator may then mine within the safety barrier of the well, subject to the terms of this Order.

If well intersection is not planned, the mine operator may request a permit to reduce the 300 foot diameter of the safety barrier but to not intersect the well. The district manager may require documents and information that help quantify the accuracy of the location of the well in respect to the mine maps and mining projections. This information may include survey closure data, down-hole well deviation logs, historical well intersection location data and any additional data required by the district manager. If the district manager determines that the proposed barrier reduction is reasonable, he will provide his approval, and the mine operator may then mine within the safety barrier of the well.

c. The terms and conditions of this Order apply to all types of underground coal mining.

2. MANDATORY PROCEDURES FOR CLEANING OUT, PREPARING, PLUGGING, AND REPLUGGING OIL OR GAS WELLS

- a. MANDATORY PROCEDURES FOR CLEANING OUT AND PREPARING VERTICAL OIL AND GAS WELLS PRIOR TO PLUGGING OR REPLUGGING
 - (1) If the total depth of the well is less than 4,000 feet, the operator shall completely clean out the well from the surface to at least 200 feet below the base of the lowest mineable coal seam, unless the district manager requires cleaning to a greater depth based on his judgment as to what is required due to the geological strata, or due to the pressure within the well (the operator shall provide the district manager with all information it possesses concerning the geological nature of the strata and the pressure of the well). If the total depth of the well is 4,000 feet, or greater, the operator shall completely clean out the well from the surface to at least 400 feet below the base of the lowest mineable coal seam. The operator shall remove all material from the entire diameter of the well, wall to wall.
 - (2) The operator shall prepare down-hole logs for each well. They shall consist of a caliper survey and log(s) suitable for determining the top, bottom, and thickness of all coal seams and potential hydrocarbon producing strata and the location for a bridge plug. The district manager may approve the use of a down-hole camera survey in lieu of down-hole logs. In addition, a journal shall be maintained describing the depth of each material encountered, the nature of each material encountered; bit size and type used to drill each portion of the hole; length and type of each material used to plug the well; length of casing(s) removed, perforated or ripped or left in place, any sections where casing was cut or milled; and other pertinent information concerning cleaning and sealing the well. Coal seam depth will be based on an e-log survey completed at the time of the well plugging. This e-log information is used for determining the coal seam depth and the depths of the perforations or rips in the casing from the surface reference point. Invoices, work-orders, and other records relating to all work on the well shall be maintained as part of this journal and provided to MSHA upon request.
 - (3) When cleaning out the well as provided for in subparagraph (a)(1), the operator shall make a diligent effort to remove all of the casing in the well. If it is not possible to remove all of the casing, the operator must take appropriate steps to ensure that the annulus between the casing and between the casings and the well walls are filled with expanding (minimum 0.5% expansion upon setting) cement and contain no voids. If the casing cannot be removed, it must be cut, milled, perforated or ripped at all mineable coal seam levels to facilitate the removal of any remaining casing in the coal seam by the mining equipment. Any casing which remains shall be perforated or ripped to permit the injection of cement into voids within and around the well. The operator shall ensure that work

performed prior to the date of this order to perforate or rip all casing remaining at mineable coal seam levels is consistent with either Appendix A or Appendix B (attached). All work performed after the date of this order to perforate or rip all casing remaining at mineable coal seam levels shall be consistent with Appendix A. Perforations or rips consistent with Appendix A or Appendix B, as applicable by the date of this order, are required at least every 50 feet from 200 feet (400 feet if the total well depth is 4,000 feet or greater) below the base of the lowest mineable coal seam up to 100 feet above the uppermost mineable coal seam.

If the operator, using a casing bond log, can demonstrate to the satisfaction of the district manager that all annuli in the well are already adequately sealed with cement, then the operator will not be required to perforate or rip the casing for that particular well. When multiple casing and tubing strings are present in the coal horizon(s), any casing which remains shall be ripped or perforated and filled with expanding cement as indicated above. An acceptable casing bond log for each casing and tubing string is needed if used in lieu of ripping or perforating multiple strings.

- (4) If the district manager concludes that the completely cleaned-out well is emitting excessive amounts of gas, the operator must place a mechanical bridge plug in the well. It must be placed in a competent stratum at least 200 feet (400 feet if the total well depth is 4,000 feet or greater) below the base of the lowest mineable coal seam, but above the top of the uppermost hydrocarbon-producing stratum, unless the district manager requires a greater distance based on his judgment that it is required due to the geological strata, or due to the pressure within the well (the operator shall provide the district manager with all information it possesses concerning the geological nature of the strata and the pressure of the well). If it is not possible to set a mechanical bridge plug, an appropriately sized packer may be used.
- (5) If the upper-most hydrocarbon-producing stratum is within 300 feet of the base of the lowest mineable coal seam, the operator shall properly place mechanical bridge plugs as described in subparagraph (a)(4) to isolate the hydrocarbon producing stratum from the expanding cement plug. Nevertheless, the operator shall place a minimum of 200 feet (400 feet if the total well depth is 4,000 feet or greater) of expanding cement below the lowest mineable coal seam, unless the district manager requires a greater distance based on his judgment that it is required due to the geological strata, or due to the pressure within the well.

b. MANDATORY PROCEDURES FOR PLUGGING OR REPLUGGING OIL OR GAS WELLS TO THE SURFACE

After completely cleaning out the well as specified in paragraph 2(a) above, the following procedures shall be used to plug or replug wells:

(1) The operator shall pump expanding cement slurry down the well to form a plug which runs from at least 200 feet (400 feet if the total well depth is 4,000 feet or greater) below the base of the lowest mineable coal seam (or lower if required by the district manager based on his judgment that a lower depth is required due to the geological strata, or due to the pressure within the well) to the surface. The expanding cement will be placed in the well under a pressure of at least 200 pounds per square inch.

Portland cement or a lightweight cement mixture may be used to fill the area from 100 feet above the top of the uppermost mineable coal seam (or higher if required by the district manager based on his judgment that a higher distance is required due to the geological strata, or due to the pressure within the well) to the surface.

(2) The operator shall embed steel turnings or other small magnetic particles in the top of the cement near the surface to serve as a permanent magnetic monument of the well. In the alternative, a 4-inch or larger casing, set in cement, shall extend at least 36 inches above the ground level with the API well number engraved or welded on the casing. When the hole cannot be marked with a physical monument (i.e. prime farmland), high-resolution GPS coordinates (one-half meter resolution) are required.

c. MANDATORY PROCEDURES FOR PLUGGING OR REPLUGGING OIL AND GAS WELLS FOR USE AS DEGASIFICATION WELLS

After completely cleaning out the well as specified in paragraph 2(a) above, the following procedures shall be utilized when plugging or replugging wells that are to be used as degasification wells:

- (1) The operator shall set a cement plug in the well by pumping an expanding cement slurry down the tubing to provide at least 200 feet (400 feet if the total well depth is 4,000 feet or greater) of expanding cement below the lowest mineable coal seam, unless the district manager requires a greater depth based on his judgment that a greater depth is required due to the geological strata, or due to the pressure within the well. The expanding cement will be placed in the well under a pressure of at least 200 pounds per square inch. The top of the expanding cement shall extend at least 50 feet above the top of the coal seam being mined, unless the district manager requires a greater distance based on his judgment that a greater distance is required due to the geological strata, or due to the pressure within the well.
- (2) The operator shall securely grout into the bedrock of the upper portion of the degasification well a suitable casing in order to protect it. The remainder of this well may be cased or uncased.

- (3) The operator shall fit the top of the degasification casing with a wellhead equipped as required by the district manager in the approved ventilation plan.
- (4) Such equipment may include check valves, shut-in valves, sampling ports, flame arrestor equipment, and security fencing.
- (5) Operation of the degasification well shall be addressed in the approved ventilation plan. This may include periodic tests of methane levels and limits on the minimum methane concentrations that may be extracted.
- (6) After the area of the coal mine that is degassed by a well is sealed or the coal mine is abandoned, the operator must plug all degas wells using the following procedures:
 - (i) The operator shall insert a tube to the bottom of the well or, if not possible, to within 100 feet above the coal seam being mined. Any blockage must be removed to ensure that the tube can be inserted to this depth.
 - (ii) The operator shall set a cement plug in the well by pumping Portland cement or a lightweight cement mixture down the tubing until the well is filled to the surface.
 - (iii) The operator shall embed steel turnings or other small magnetic particles in the top of the cement near the surface to serve as a permanent magnetic monument of the well. In the alternative, a 4-inch or larger casing, set in cement, shall extend at least 36 inches above the ground level with the API well number engraved or welded on the casing.
- d. <u>MANDATORY ALTERNATIVE PROCEDURES FOR PREPARING AND PLUGGING OR REPLUGGING OIL OR GAS WELLS</u>

The following provisions apply to all wells which the operator determines, and the MSHA district manager agrees, cannot be completely cleaned out due to damage to the well caused by subsidence, caving or other factors.

- (1) The operator shall drill a hole adjacent and parallel to the well, to a depth of at least 200 feet (400 feet if the total well depth is 4,000 feet or greater) below the lowest mineable coal seam, unless the district manager requires a greater depth based on his judgment that a greater depth is required due to the geological strata, or due to the pressure within the well.
- (2) The operator shall use a geophysical sensing device to locate any casing which may remain in the well.

- (3) If the well contains casing(s), the operator shall drill into the well from the parallel hole. All casings shall be perforated or ripped to permit the injection of cement into voids within and around the well. The operator shall ensure that work performed prior to the date of this order to perforate or rip all casing remaining at mineable coal seam levels is consistent with either Appendix A or Appendix B (attached). All work performed after the date of this order to perforate or rip all casing remaining at mineable coal seam levels shall be consistent with Appendix A. Perforations or rips consistent with Appendix A or Appendix B, as applicable by the date of this order, are required at least every 50 feet from at least 200 feet (400 feet if the total well depth is 4,000 feet or greater) below the base of the lowest mineable coal seam up to 100 feet above the seam being mined, unless the district manager requires a greater distance based on his judgment that a greater distance is required due to the geological strata, or due to the pressure within the well. The operator shall fill the annulus between the casings and between the casings and the well wall with expanding (minimum 0.5% expansion upon setting) cement, and shall ensure that these areas contain no voids. If the operator, using a casing bond log, can demonstrate to the satisfaction of the district manager that the annulus of the well is adequately sealed with cement, then the operator will not be required to perforate or rip the casing for that particular well, or fill these areas with cement. When multiple casing and tubing strings are present in the coal horizon(s), any casing which remains shall be ripped or perforated and filled with expanding cement as indicated above. An acceptable casing bond log for each casing and tubing string is needed if used in lieu of ripping or perforating multiple strings.
- (4) Where the operator determines, and the district manager agrees, that there is insufficient casing in the well to allow the method outlined in subparagraph (d)(3) to be used, then the operator shall use a horizontal hydraulic fracturing technique to intercept the original well. From at least 200 feet (400 feet if the total well depth is 4,000 feet or greater) below the base of the lowest mineable coal seam to a point at least 50 feet above the seam being mined, the operator shall fracture in at least six places at intervals to be agreed upon by the operator and the district manager after considering the geological strata and the pressure within the well. The operator shall then pump expanding cement into the fractured well in sufficient quantities and in a manner which fills all intercepted voids.
- (5) The operator shall prepare down-hole logs for each well. They shall consist of a caliper survey and log(s) suitable for determining the top, bottom, and thickness of all coal seams and potential hydrocarbon producing strata and the location for the bridge plug. The operator may obtain logs from the adjacent hole rather than the well if the condition of the well makes its impractical to insert the equipment necessary to obtain the log. The district manager may approve the use of a down-hole camera survey in lieu of down-hole logs if in his judgment such logs would not be suitable for obtaining the above-listed data or are

impractical to obtain due to the condition of the drill hole. A journal shall be maintained describing the depth of each material encountered, the nature of each material encountered; bit size and type used to drill each portion of the hole; length and type of each material used to plug the well; length of casing(s) removed, perforated or ripped or left in place; and other pertinent information concerning sealing the well. Invoices, work-orders, and other records relating to all work on the well shall be maintained as part of this journal and provided to MSHA upon request.

(6) After the operator has plugged the well as described in subparagraphs (d)(3) and/or (d)(4), the operator shall plug the adjacent hole, from the bottom to the surface, with Portland cement or a lightweight cement mixture. The operator shall embed steel turnings or other small magnetic particles in the top of the cement near the surface to serve as a permanent magnetic monument of the well. In the alternative, a 4-inch or larger casing, set in cement, shall extend at least 36 inches above the ground level.

A combination of the methods outlined in subparagraphs (d)(3) and (d)(4) may have to be used in a single well, depending upon the conditions of the hole and the presences of casings. The operator and the district manager should discuss the nature of each hole. The district manager may require that more than one method be utilized. The mine operator may submit an alternative plan to the district manager for approval to use different methods to address wells that cannot be completely cleaned out.

The district manager may require additional documentation and certification by a registered petroleum engineer to support the proposed alternative methods.

3. MANDATORY PROCEDURES WHEN MINING WITHIN 100-FOOT DIAMETER BARRIER AROUND WELL

- a. A representative of the operator, a representative of the miners, the appropriate State agency, or the MSHA district manager may request that a conference be conducted prior to intersecting any plugged or replugged well. Upon receipt of any such request, the district manager shall schedule such a conference. The party requesting the conference shall notify all other parties listed above within a reasonable time prior to the conference to provide opportunity for participation. The purpose of the conference shall be to review, evaluate, and accommodate any abnormal or unusual circumstance(s) related to the condition of the well or surrounding strata when such conditions are encountered.
- b. The operator shall intersect a well on a shift approved by the district manager. The operator shall notify the district manager and the miners' representative in sufficient time prior to intersecting a well in order to provide an opportunity to have the representatives present.

- c. When using continuous mining methods, the operator shall install drivage sights at the last open crosscut near the place to be mined to ensure intersection of the well. The drivage sites shall not be more than 50 feet from the well. When using the longwall-mining methods, distance markers shall be installed on 5-foot centers for a distance of 50 feet in advance of the well in the headgate entry and in the tailgate entry.
- d. The operator shall ensure that fire-fighting equipment including fire extinguishers, rock dust, and sufficient fire hose to reach the working face area of the well intersection (when either the conventional or continuous mining method is used) is available and operable during all well intersections. The fire hose shall be located in the last open crosscut of the entry or room. The operator shall maintain the water line to the belt conveyor tailpiece along with a sufficient amount of fire hose to reach the farthest point of penetration on the section. When the longwall mining method is used, a hose to the longwall water supply is sufficient.
- e. The operator shall ensure that sufficient supplies of roof support and ventilation materials shall be available and located at the last open crosscut. In addition, emergency plugs and suitable sealing materials shall be available in the immediate area of the well intersection.
- f. On the shift prior to intersecting the well, the operator shall service all equipment and check it for permissibility. Water sprays, water pressures and water flow rates used for dust and spark suppression shall be examined and any deficiencies corrected.
- g. The operator shall calibrate the methane monitor(s) on the longwall, continuous mining machine, or cutting machine and loading machine on the shift prior to intersecting the well.
- h. When mining is in progress, the operator shall perform tests for methane with a handheld methane detector at least every 10 minutes from the time that mining with the continuous mining machine or longwall face is within 30 feet of the well until the well is intersected. During the actual cutting process, no individual shall be allowed on the return side until the well intersection has been completed, and the area has been examined and declared safe. All workplace examinations on the return side of the shearer will be conducted while the shearer is idle.
- i. When using continuous or conventional mining methods, the working place shall be free from accumulations of coal dust and coal spillages, and rock dust shall be placed on the roof, rib, and floor to within 20 feet of the face when intersecting the well. On longwall sections, rock dusting shall be conducted and placed on the roof, rib, and floor up to both the headgate and tailgate gob.
- j. When the well is intersected, the operator shall de-energize all equipment, and thoroughly examine and determine the area is safe before mining is resumed.

- k. After a well has been intersected and the working place determined to be safe, mining shall continue inby the well a sufficient distance to permit adequate ventilation around the area of the well.
- If the casing is cut or milled at the coal seam level, the use of torches should not be necessary. However, in rare instances, torches may be used for inadequately or inaccurately cut or milled casings.
 - No open flame shall be permitted in the area until adequate ventilation has been established around the well bore and methane levels of less than 1.0% are present in all areas that will be exposed to flames and sparks from the torch. The operator shall apply a thick layer of rock dust to the roof, face, floor, ribs and any exposed coal within 20 feet of the casing prior to the use of torches.
- m. Non-sparking (brass) tools will be located on the working section and will be used to expose and examine cased wells.
- n. No person shall be permitted in the area of the well intersection except those actually engaged in the operation, including company personnel, representatives of the miners, personnel from MSHA, and personnel from the appropriate State agency.
- o. The operator shall alert all personnel in the mine to the planned intersection of the well prior to their going underground if the planned intersection is to occur during their shift. This warning shall be repeated for all shifts until the well has been mined through.
- p. The well intersection shall be under the direct supervision of a certified individual. Instructions concerning the well intersection shall be issued only by the certified individual in charge.
- q. The provisions of this Order do not impair the authority of representatives of MSHA to interrupt or halt the well intersection, and to issue a withdrawal order, when they deem it necessary for the safety of the miners. MSHA may order an interruption or cessation of the well intersection and/or a withdrawal of personnel by issuing either a verbal or a written order to that effect to a representative of the operator, which order shall include the basis for the order. Operations in the affected area of the mine may not resume until a representative of MSHA permits resumption. The mine operator and miners shall comply with verbal or written MSHA orders immediately. All verbal orders shall be committed to writing within a reasonable time as conditions permit.
- r. A copy of this Order shall be maintained at the mine and be available to the miners.
- s. Within 30 days after this Order becomes final, the operator shall submit proposed revisions for its approved 30 CFR Part 48 training plan to the district manager. These proposed revisions shall include initial and refresher training regarding compliance with the terms and conditions stated in the Order. The operator shall provide all

miners involved in the well intersection with training regarding the requirements of this Order prior to mining within 150 feet of the next well intended to be mined through.

- t. The responsible person required under 30 CF.R. § 75.1501 is responsible for well intersection emergencies. The well intersection procedures should be reviewed by the responsible person prior to any planned intersection.
- u. Within 30 days after this Order becomes final, the operator shall submit proposed revisions for its approved mine emergency evacuation and firefighting program of instruction required under 30 C.F.R. § 75.1502. The operator will revise the program of instruction to include the hazards and evacuation procedures to be used for well intersections. All underground miners will be trained in this revised plan within 30 days of submittal.

DEPARTMENT OF MINES

Α	AFFIDAVIT			IG WINT	I Trepulled A		
AFFIDAVIT SHOULD	D BE MADE IN T	RIPLICAT	TE. ONE C		TO THE DEPARTMENT, O	NE COPY TO BE	HEIR RESPECTIVE
M. LaFollette, JrBox 20 bert LaFollette -Box hip	068-Charlesto	n 27,W.	Va. ·		The Pure C		Σ
mes LaFollette - Box lili					Box 551 -		hio
A Dahasa Batata of m	ADDRESS	·	7: 23	F	COMPLETE		
A. Robson Estate - % T	AYLOR VINSON	, Atty.		1-1-1-	SEP 8	1958	19
O. Box 53 - Huntington	, W. Va.	ers. P			Sherman	LOCATION	District
ed W. Prichard, Agent -		y Road			Boone		County
arleston 4, W. Va.	DR PROPERTY OWNER			Well N	148		
	ADDRESS	·		LaFo	llette,		
				Robs	on & Prichard	l Tract "A	Farm
STATE INSPECTOR	SUPERVISING P	LUGGING	1.5	Jame	S W. Pack		
		(e_{ij}, V_{ij}) , λ			1. 1. T.		
CMAME OF THESE	war.	live the	AFFID.	AVIT	* i : 1 : 1 / i - 1		
STATE OF WEST		1 00					on a
. County of Ka	nawha:						
Ho	mer Groves			nd	Stanley Ru	ibin	
being first duly sw	torn according						
					at they are expe		
plugging and filling well operator, and p	oil and gas wel participated in	lls and withe work	ere emp	loyed by ging and	filling the above	oil Company ve well, tha	y t said work
plugging and filling well operator, and p was commenced on	oil and gas well participated in the 18th day	lls and withe work	ere emp	loyed by ging and	filling the above	oil Company ve well, tha	y t said work
plugging and filling well operator, and p	oil and gas well participated in the 18th day	lls and withe work	ere emp	loyed by ging and	filling the above	oil Company ve well, tha	y t said work
plugging and filling well operator, and p was commenced on	oil and gas we participated in the 18th day lowing manner	lls and withe work	ere emp of plug August	loyed by ging and	filling the above	Dil Compan ve well, tha at the well v	y t said work
plugging and filling well operator, and p was commenced on and filled in the fol BAND OR ZONE RECORD FORMATION	oil and gas we participated in the 18th day lowing manner CONTENT	lls and withe work	ere emp of plug August	loyed by ging and	The Pure C filling the abov, 19.58, and the	Dil Compan ve well, tha at the well v	t said work was plugged
plugging and filling well operator, and p was commenced on and filled in the fol game or zone record rosmation Dowell pumped 40 ba	oil and gas we participated in the 18thday lowing manner CONTENT	Ils and withe work of	ere emp of plug August FROM 2" csg.	loyed by ging and t	The Pure C filling the abov, 19.58, and the	Dil Compan ve well, tha at the well v	t said work was plugged
plugging and filling well operator, and p was commenced on and filled in the fol BAND OR ZONE RECORD POMENT ON THE PROPERTY OF	oil and gas we participated in the 18th day lowing manner CONTENT	Ils and withe work of	ere emp of plug August FROM 2" csg.	loyed by ging and t	The Pure C filling the abov, 19.58, and the	Dil Compan ve well, tha at the well v	t said work was plugged CABING CABIN
plugging and filling well operator, and p was commenced on and filled in the fol game of zone record to be a commenced by the control of the commence of the c	oil and gas we participated in the 18thday lowing manner CONTENT	Ils and withe work of	ere emp of plug August FROM 2" csg.	loyed by ging and t	The Pure C filling the abov, 19.58, and the	Dil Compan ve well, tha at the well v	t said work was plugged CABING CABING CABING CABING CABING CABING CABING CABING
plugging and filling well operator, and p was commenced on and filled in the fol game of zone record rosmation Dowell pumped 40 ba Ripper 1/2" csg. Set bridge Lime, sand	oil and gas we participated in the 18th day lowing manner CONTENT gs cement do approximatel; Cement	Ils and withe work of	FROM 2115 2105	loyed by ging and to TO shutti	The Pure C filling the abov, 19.58, and the	Dil Compan ve well, tha at the well v	t said work was plugged CABING CABING CABING CABING CABING CABING CABING CABING
plugging and filling well operator, and p was commenced on and filled in the fol gand on zone record FORMATION Dowell pumped 40 ba Ripped 1/21 csg. Sot bridge Lime, sand Lime	oil and gas we participated in the 18th day lowing manner CONTENT ss cement do approximatel: Cement Clay	Ils and withe work of	FROM 21 Csg. and pt 2115 2205 2095	TO shuttilled fr 2105 2095	The Pure C filling the abov, 19.58 and the PLUGB USED SHEAKING ING OFF WATER. OIL hole. 101 cement	Dil Compan ve well, tha at the well v	t said work was plugged CABING CABING CABING CABING CABING CABING CABING CABING
plugging and filling well operator, and p was commenced on and filled in the fol sand on zone record FORMATION Dowell pumped 40 ba Ripped 51/20 csg. Sot bridge Lime, sand Lime Lime	oil and gas we participated in the 18th day lowing manner CONTENT as cement do approximatel: Cement Clay . Cemont	Ils and withe work of	FROM 2115 2105 2054	TO shuttilled fr 2105 2095 2054 2044	The Pure Calling the above, 19.58, and the plus used size and off water. On hole. 10' cement	Dil Compan ve well, tha at the well v	t said work was plugged CABING CABING CETTIN EMONT 2 150
plugging and filling well operator, and p was commenced on and filled in the fol sand on zone record FORMATION DOWELL pumped 140 ba Ripped 151/2" csg. Sot bridge Lime, sand Lime Limo * Ripped 7" csg. appre	oil and gas we participated in the 18th day lowing manner CONTENT as cement do approximatel; Cement Clay Cemont cximately 20	Ils and withe work of	FROM 2115 2005 20054 pulled	TO shuttilled fr 2105 2095 2054 2044	The Pure Calling the above, 19.58, and the plus used size and off water. On hole. 10' cement	Dil Compan ve well, tha at the well v	t said work was plugged CABING CABING CETTIN EMONT 2 150
plugging and filling well operator, and p was commenced on and filled in the fol sand of zone record FORMATION Dowell pumped 40 bas Ripped 51/2" csg. Sot bridge Lime, sand Lime Limo Ripped 7" csg. appro-	oil and gas we participated in the 18th day lowing manner CONTENT as cement do approximatel: Cement day . Cemont can be considered as consi	Ils and withe work of	FROM 2115 2054 pulled 2014	TO shuttilled fr 2105 2095 2054 2044 1 from 1 2033	The Pure C filling the abov, 19.58 and the PLUGS USED SHEARING ING OFF WATER. OIM hole. 10' cement lo' cement ole.	Dil Compan ve well, tha at the well v	t said work was plugged CABING CABING CABING CABING CABING CABING CABING CABING
plugging and filling well operator, and p was commenced on and filled in the fol sand on zone record FORMATION Dowell pumped 40 ba Ripper 21/2" csg. Sot bridge Lime, sand Lime Limo * Ripped 7" csg. appro-Lime, slate Salt Sand	oil and gas we participated in the 18th day lowing manner CONTENT as cement do approximatel: Cement Clay Cement Clay Cement Clay Cement	Ils and withe work of	FROM 211-5 2051 pulled 2014 2033	TO shutti 11led fr 2105 2095 2054 2044 1 from 1 2033 2023	The Pure Calling the above, 19.58, and the plus used size and off water. On hole. 10' cement	Dil Compan ve well, tha at the well v	t said work was plugged CASING CASING CETT IN emont 2 150 1 10931
plugging and filling well operator, and p was commenced on and filled in the fol same of the same of t	oil and gas we participated in the 18th day lowing manner CONTENT as cement do approximatel: Cement Clay Cement Clay Cement Clay Cement Clay Cement Clay Cement	Ils and with work of	FROM 2115 2051 pulled 2014 2033 2023	TO chutti 11led fr 2105 2095 2054 2044 1 from 1 2033 2023	The Pure C filling the abov, 19.58 and the PLUGS USED SHEARING ING OFF WATER. OIL OF COMENT 10' COMENT 10' COMENT 10' COMENT	Dil Compan ve well, tha at the well v	t said work vas plugged CABING CABING CETTIN emont 2 150 1 10931
plugging and filling well operator, and provided in the following programmers of the following place of the follo	oil and gas we participated in the 18th day lowing manner CONTENT as cement do approximatel: Cement Clay . Cement cximately 20 Clay Cement Clay .	Ils and withe work of	FROM 2115 2051 pulled 2011 2033 2023 1705	TO shutti 111ed fr 2105 2095 2054 2044 1 from 1 2033 2023 1705 1695	The Pure C filling the abov, 19.58 and the PLUGS USED SHEARING ING OFF WATER. OIM hole. 10' cement lo' cement ole.	Dil Compan ve well, tha at the well v	t said work vas plugged CABING CABING CETTIN emont 2 150 1 10931
plugging and filling well operator, and p was commenced on and filled in the fol sand or zone record FORMATION DOWELL PUMPED 1/2" CSR. Sot bridge Lime Lime Lime Lime Salt Sand Salt Sand Salt Sand, slate Lime Set bridge	oil and gas we participated in the 18th day lowing manner CONTENT as cement do approximatel: Cement Clay Cement Clay Cement Clay Cement Clay Cement Clay Cement Clay Cement	Ils and with work of	FROM 2115 2051 pulled 2014 2033 2023 1705 1145	TO shuttilled from 1 2033 2023 1705 1695 1135	The Pure C filling the abov, 19.58 and the PLUGS USED SHEARING ING OFF WATER. OIL OF COMENT 10' COMENT 10' COMENT 10' COMENT	Dil Compan ve well, tha at the well v	t said work vas plugged CABING CABING CETTIN emont 2 150 1 10931
plugging and filling well operator, and p was commenced on and filled in the fol sand of zone record **PORMATION* Dowell pumped 40 ba Ripped 51/2" csg. Sot bridge Lime Lime Lime Lime Salt Sand Salt Sand Salt Sand, slate Lime Set bridge Sand	oil and gas we participated in the 18th day lowing manner CONTENT as cement do approximatel: Cement Clay Cement cximately 20 Clay Cement	Ils and with work of	FROM 2115 2054 pullec 2014 2033 2023 1705 1145 1135	TO chuttilled fr 2105 2054 2014 1 from 1 2033 2023 1705 1695 1135	The Pure Calling the above, 19.58, and the pluos USED SHEER AND IN COMMENT OF COMMENT	Dil Compan	t said work vas plugged CABING CABIN
plugging and filling well operator, and p was commenced on and filled in the fol sand or zone record FORMATION Dowell pumped 40 bay Ripped 51/2" csg. Sot bridge Lime Lime Lime Lime Salt Sand Salt Sand Salt Sand, slate Lime Set bridge Sand Sand	oil and gas we participated in the 18th day lowing manner CONTENT SS cement do approximatel: Cement Clay Cement Clay Cement Clay Cement Clay Cement Clay Cement	Ils and with work of	FROM 2115 20054 pullec 2014 2033 2023 1705 1135 1130	TO shuttilled fr 2105 2095 2054 2044 1 from 1 2033 2023 1705 1695 1135 1130 1120	The Pure Calling the above, 19.58, and the pluos USED SHEARING IN OFFI WATER OFFI WATER OFFI COMMENT OFFI	Dil Compan	t said work vas plugged CABING CABIN
plugging and filling well operator, and provided in the following state of the plant of the plan	oil and gas we participated in the 18th day lowing manner CONTENT SS cement do approximatel: Cement Clay Cement	Ils and with work of	FROM 2115 20054 20114 2033 2023 1705 1135 2130 and pu	TO shuttilled from h 2003 2023 1705 1135 1120 1120 1120 1120 1120 1120 1120 112	The Pure Confiling the above, 19.58, and the pluce Used Size Anne and off water. On hole. 10' cement tole. 10' cement tole. 10' cement tole.	Dil Compan ve well, tha at the well v	t said work vas plugged CABING CABIN
plugging and filling well operator, and p was commenced on and filled in the fol sand of zone record FORMATION Dowell pumped 10 ba Ripper 1/2" csg. Sot bridge Lime Lime Lime Lime Salt Sand Salt Sand Salt Sand, slate Lime Set bridge Sand Sand Sand Sand Sand Sand Sand Sand	oil and gas we participated in the 18th day lowing manner CONTENT S cement do approximatel; Cement Clay Cement	Ils and with work of	FROM 2115 20054 20114 2033 2023 1705 11135 1130 and pu	TO chuttilled from 1 2033 2023 1705 1695 1135 1120 1120 1120 1120 1120 1120 1120 112	The Pure Carlling the above, 19.58, and the process of the proc	Dil Companie Ve Well, that at the well ve well, that at the well ve velocity of control of the velocity of control of the velocity of the velo	t said work vas plugged CABING CABIN
plugging and filling well operator, and provided in the following state of the stat	oil and gas we participated in the 18th day lowing manner CONTENT so cement do approximatel; Cement Clay . Cement cximately 20 . Clay . Cement Clay . Cement . Coment .	wn 5-1/2 2001 wn 15-1/2 2001 y 21001	FROM 2" csg. and pt 2115 2054 pullec 2014 2033 2023 1705 1145 1130 and pt 357	TO shuttilled from 1 2033 2023 1705 1695 1135 1120 1120 1120 1120 1120 1120 1120 112	The Pure C filling the abov, 19.58 and the PLUGS USED SIEC SKIND ING OFF WATER. OM hole. 10' cement	Dil Companye well, that at the well well well well well well well we	t said work was plugged CABING CABIN
plugging and filling well operator, and provided in the following plugging and filling was commenced on and filled in the following plugging and filled in the following plugging plugg	oil and gas we participated in the 18th day lowing manner CONTENT SS cement do approximately Cement Clay Cement	wn 5-1/2 and war	FROM 2" csg. and pt 2115 2054 2054 2014 2033 2023 1705 1145 1135 1130 and pt 356 306	TO shuttilled from 1 2033 2023 1705 1695 1135 1120 1120 1120 120 23 393	The Pure C filling the abov, 19.58 and the PLUGS USED SIE SKIND ING OFF WATER. OM hole. 10' cement lo' cement lo' cement lo' cement coment lo' cement lo' cement lo' cement and process and protrudi	Dil Companye well, that at the well well well well well well well we	t said work was plugged CABING CABIN
plugging and filling well operator, and proved operator. SAND OR ZONE RECORD FORMATION Dowell pumped ho bay Ripped Line, sand Lime Lime Lime Lime Lime Lime Salt Sand Salt Sand, slate Lime Set bridge Sand Sand Sand Sand Sand Sand Sand Sand	oil and gas we participated in the 18th day lowing manner CONTENT so cement do approximatel; Cement Clay . Cement cximately 20 . Clay . Cement Clay . Cement . Coment .	wn 5-1/2 281 and	FROM 2" csg. and pt 2115 2054 pullec 2014 2033 2023 1705 1145 1130 and pt 357	TO shuttilled from 1 2033 2023 1705 1695 1135 1120 1120 1120 1120 1120 1120 1120 112	The Pure C filling the abov, 19.58 and the PLUGS USED SIEC SKIND ING OFF WATER. OM hole. 10' cement	Dil Companye well, that at the well well well well well well well we	t said work was plugged CABING CABIN

September 19 58

And further deponents saith not.

Sworn to and subscribed before me this. 5th day of Spptember 19 58

My commission expires: My Commission Expires July 26, 1981 Notary Public.
Permit No. BOO-860-P

SHE

Hidavit of Hugging Page ROLLATION COLTENT PLIVIS USED Set bridge 1029 1039 Sand . Comont 102) 10' cement 982 929 393 306 210 156 Sand Clay 1019 Coal, lime, slate Cement 982 _ 53' cement Lime, sand, slate Cool, sand, slate Sand, slate 529 Clay 393 Cement 871 cement 305 210 Clay Conl, sand, slate Cement 210 1 Sand, slate Clay 156 20' of 10-3/4" esg. left in hole, not pulled. Si' cement

^{*} Ed3' of 7" cog. previously pulled.

	nelso	~ 6-26	80	j				•
0g-10				STATE .	j	17-05	- 2000	10
416. mm 7			2332 : 15	独态 别	Invist	1.77 -00,	00860	. 1
Slate .	proy.	mod.hard	- 5250		úl.	WELL STORY	Control	.) .)
PLEAL LINE				WEST VIRGINIA		Patron City District City		MA
3.070	D b1.0011	3016		ENT OF MIN		niet zu ge	1975 Tales	
mare	Seystone	Chor.	OIL AND	GAS DIVISION				
Permit No	POD 1960 2	para .		RECORD) \		1 : :	
Permit No.	117.17	tive	1 22.00	· 禁汉:		Oll or G	as Well Htra Inja	. ()
A Control of the Cont	ure Oil Co		Slog 1 - 1.	Casing and	Used in	Left in	P-1	1
		ewark, Ohio	1 dent	Tubing	Drilling .	Well	Packers	U
Location (waters	Ra & P.		Acros 31,951	Size		;	1 .	
Well No Lis		1.11.0	Elev 1621.31	G_16		1	Kind of Packer	
District She		County Boon		18107		1 - 1 - 1		
The surface of to	ract is owned in		Land Co.	10-3/1	201	201	Size of	- 1.
2 Kan Bankg	& Trust	Calldg. Char	leston; W.Va		11251	11251		- 1.
Mineral rights a	re owned by	Shonk Land C	ompany-	KK-711	2019:	1 15661	Depth set	-
2 Kan.Bankg	& Trust	Cost Bldg. Cha	rleston H.		/211 32931	32931		- 1:
Drilling commen	ced 9=	21-51	(5807	87:71		/: ·	Perf. top Perf. bottom	-
Date Shot Not			1 . 32/1:	Liners Used_		i	Perf. top	1
With		1,2	ا بالمال ا	24/5E		1	Perf. bottom	
Open Flow .	/10ths Water		Inch	-				= -
1 100 - 100	/10ths Merc.		Inch				No. Ft:12-14-51 Dat	0
Volume_Not	enough ga	s to gauge	50)0 Cu. Ft		iburton = 3	O Raga		_ 1.
Rock Pressure	2 /1: /2: 1	lbs	· SINI	COALWASE	0. 0.0		FEET 48 INCHE	g :
Oil Est. 1 Fresh water 3			bbls., 1st 24 hrs.	32620 FEE	T 24 INC	, 4	FEET LE INCHE	
Salt water 16	3131840	feet feet	feet	-1			FEET 18 INCHE	
Entry White	C.St. Jan. N. M. M. Mark.				m 36 TMO	und Ingo.		
	-	OF DUTY OF THE PARTY OF	Teet	919 FEE	1	1 .		S
Formation	· ·· Color	Hard or Soft	, ј. Т ор	Bottom	Oll, Gas	Depth Found	Pamarka	S .
urface !!!	yellow	Hard or Soft	J.Top	Bottom	Oll, Gas	Depth	Pamarka	S .
urface.	yellow dark	Hard or Soft	7.1.0p	Bottom	Oll, Gas or Water	Depth Found	Remarks	S - ,
urface ! in and : late : ; []: and	yellow	Hard or Soft	J.Top	1002 1/12 1/35 1/52	Oll, Gas or Water	Depth Found	Remarks	S .
urface. hi and : late Type and	yellow dark blue yellow blue:	Hard or, Soft	7.Top 7.1.0 7.0.2 7.1.2 7.35 7.152	Bottom	Oll, Gas or Water	Depth Found	Remarks	S - ,
urface. in and in the same in	yellow dark blue yellow blue: black	Boft Boft whof who de hard soft pooft	71.10 74.02 71.12 7.35 7.152 7.176	Bottom 1002 1,12 1,35 1,52 1,76 1,80	Oll, Gas or Water	Depth Found	Remarks	S
urface ! in and : late : ; []: and	yellow dark blue yellow blue:	Hard or, Soft	7.Top 7.1.0 7.0.2 7.1.2 7.35 7.152	Bottom 1002 1012 1035 1052 1076 100 1000 1215	Oll, Gas or Water	Depth Found	Remarks	S
urface. in and into the into t	yellow dark blue yellow blue blue blaok dark white blue	Hard or, Boft Boft Medical and Hard Hard or, Boft Medical and Hard or,	7.10 7.10 7.12 7.12 7.152 7.176 7.180 7.190 7.215	Bottom 1:62 1:12 1:35 1:52 1:76 1:80 1:90 1:222	Oll, Gas or Water	Depth Found	Remarks	S
urface. h	yellow dark blue yellow blue black dark white blue gray	Hard or Boft Boft Masoft Model and Soft Soft Model and Soft Model and Soft Model and Model Model and Model and Model and Model Model and Model and Model and Model and Model Model and Model an	7/10p 7/10 7/10 7/12 7/12 7/12 7/152 7/176 7/180 7/190 7/215 7/222	Bottom 1:62 1:12 1:35 1:52 1:76 7:180 7:190 7:215 7:222 7:232	Oll, Gas or Water	Depth Found	Remarks	S
urface. in and in the same of	yellow dark blue yellow blue: black dark white blue gray dark white	Boft	7 Top 7 10 0 7 10 2 7 11 2 7 35 7 152 7 176 7 180 7 190 7 215 7 222 7 232 7 254	Bottom 1002 1,112 1,355 1,152 1,176 1,180 1,290 1,215 1,222 1,232 1,2514 1,2614	Oll, Gas or Water	Depth Found	Remarks	S
urface. in and in the same coal late and late and late and late and late and late and in the same and in the s	yellow dark blue yellow blue: black dark: white blue gray dark white black	Hard or, Boft Bof	7 Top 7 10 0 7 10 2 7 11 2 7 15 2 7 17 6 7 18 0 7 19 0 7 21 5 7 22 2 7 23 2 7 25 1 7 26 1	Bottom 1002 1,12 1,35 1,52 1,76 1,80 1,20 1,215 1,222 1,232 1,2514 1,279	Oll, Gas or Water	Depth Found	Remarks	S
urface. in and in the same of	yellow dark blue yellow blue: black dark white blue gray dark white black brown extends	Boft	7.10 7.10 7.10 7.10 7.12 7.152 7.176 7.180 7.190 7.215 7.22 7.232 7.251 7.264 7.279	Bottom 1:62 1:12 1:35 1:152 1:76 1:80 1:90 1:215 1:222 1:254 1:264 1:219 1:290 1:305	Oll, Gas or Water	Depth Found	Remarks	S
urface	yellow dark blue yellow blue; black dark; white blue gray dark white black brown en yellow dark	Hard or Boft Boft Med hard Boft	71.00 74.02 71.12 7.35 7.152 7.176 7.180 7.190 7.215 7.222 7.232 7.2514 7.2614 7.279 7.290 7.305	Bottom 1::C2 1:12 1:35 1:152 1:176 1:180 1:190 1:215 1:222 1:251 1:261 1:279 1:290 1:305 1:318	Oll, Gas or Water	Depth Found	Remarks	S
urface in and into and late and	yellow dark blue yellow blue black dark white blue gray dark white blue brown compellow dark yellow	Hard or Boft Boft Whoft Who	7 Top 7 10 2 7 12 2 7 152 7 176 7 180 7 190 7 215 7 222 7 251 7 261 7 290 7 318	Bottom 1::C2 1:12 1:355 1:152 1:176 1:180 1:290 1:215 1:222 1:232 1:251 1:279 1:290 1:305 1:318 1:326	Oll, Gas or Water	Depth Found	Remarks	S
urface	yellow dark blue yellow blue; black dark; white blue gray dark white black brown en yellow dark	Hard or Boft Boft Med hard Boft	7 Top 7 10 2 7 12 2 7 152 7 176 7 180 7 190 7 215 7 222 7 232 7 251 7 260 7 290 7 305 7 318	Bottom 1002 1/12 1/35 1/52 1/76 1/80 1/90 1/215 1/22 1/251 1/201 1/200 1/200 1/200 1/200 1/200 1/200 1/200 1/200 1/200 1/200 1/200 1/200 1/200 1/200 1/200 1/200 1/200 1/200 1/200 1/200 1/200 1/200 1/200 1/200 1/200 1/200 1/200 1/200 1/200 1/200 1/200 1/200 1/200 1/200 1/200 1/200 1/200 1/200 1/200 1/200 1/200 1/200 1/200 1/200 1/200 1/200 1/200 1/200 1/200 1/200 1/200 1/200 1/200 1/200 1/200 1/200 1/200 1/200 1/200 1/200 1/200 1/200 1/200 1/200 1/200 1/200 1/200 1/200 1/200 1/200 1/200 1/200 1/200 1/200 1/200 1/200 1/200 1/200 1/200 1/200 1/200 1/200 1/200 1/200 1/200 1/200 1/200 1/200 1/200 1/200 1/200 1/200 1/200 1/200 1/200 1/200 1/200 1/200 1/200 1/200 1/200 1/200 1/200 1/200 1/200 1/200 1/200 1/200 1/200 1/200 1/200 1/200 1/200 1/200 1/200 1/200 1/200 1/200 1/200 1/200 1/200 1/200 1/200 1/200 1/200 1/200 1/200 1/200 1/200 1/200 1/200 1/200 1/200 1/200 1/200 1/200 1/200 1/200 1/200 1/200 1/200 1/200 1/200 1/200 1/200 1/200 1/200 1/200 1/200 1/200 1/200 1/200 1/200 1/200 1/200 1/200 1/200 1/200 1/200 1/200 1/200 1/200 1/200 1/200 1/200 1/200 1/200 1/200 1/200 1/200 1/200 1/200 1/200 1/200 1/200 1/200 1/200 1/200 1/200 1/200 1/200 1/200 1/200 1/200 1/200 1/200 1/200 1/200 1/200 1/200 1/200 1/200 1/200 1/200 1/200 1/200 1/200 1/200 1/200 1/200 1/200 1/200 1/200 1/200 1/200 1/200 1/200 1/200 1/200 1/200 1/200 1/200 1/200 1/200 1/200 1/200 1/200 1/200 1/200 1/200 1/200 1/200 1/200 1/200 1/200 1/200 1/200 1/200 1/200 1/200 1/200 1/200 1/200 1/200 1/200 1/200 1/200 1/200 1/200 1/200 1/200 1/200 1/200 1/200 1/200 1/200 1/200 1/200 1/200 1/200 1/200 1/200 1/200 1/200 1/200 1/200 1/200 1/200 1/200 1/200 1/200 1/200 1/200 1/200 1/200 1/200 1/200 1/200 1/200 1/200 1/200 1/200 1/200 1/200 1/200 1/200 1/200 1/200 1/200 1/200 1/200 1/200 1/200 1/200 1/200 1/200 1/200 1/200 1/200 1/200 1/200 1/200 1/200 1/200 1/200 1/200 1/200 1/200 1/200 1/200 1/200 1/200 1/200 1/200 1/200 1/200 1/200 1/200 1/200 1/200 1/200 1/200 1/200 1/200 1/200 1/200 1/200 1/200 1/200 1/200 1/200 1/200 1/200 1/200 1/200 1/200 1/200 1/200 1/200 1/200	Oll, Gas or Water	Depth Found	Remarks	\$
urface and late and late oal late and	yellow dark blue yellow black dark white blue gray dark white black brown dark yellow dark gray	Hard or Bott Bott Hard or Bo	7.10 7.10 7.12 7.12 7.152 7.176 7.180 7.190 7.215 7.222 7.251 7.251 7.290 7.305 7.318 7.328 7.328	Bottom 1:02 1:12 1:35 1:152 1:176 1:80 1:190 1:215 1:222 1:254 1:264 1:290 1:305 1:318 1:328 1:3148 1:354	Oll, Gas or Water	Depth Found	Remarks	\$ 5
urface in and late late late late late late late late	yellow dark blue yellow blaok dark white blue gray dark white blaok brown yellow dark yellow blaok dark yellow blaok dark	Hard or Boft Boft Med hard Boft Med hard Boft	7.10 7.10 7.10 7.10 7.10 7.15 7.15 7.15 7.180 7.190 7.215 7.222 7.25 7.25 7.25 7.25 7.25 7.25 7.25 7.25 7.326 7.326 7.328 7.328 7.328 7.328 7.328 7.328 7.328 7.328	Bottom 1:62 1:12 1:35 1:152 1:176 1:80 1:90 1:222 1:254 1:264 1:279 1:290 1:305 1:318 1:326 1:318 1:359	Oll, Gas or Water	Depth Found	Remarks 1870.	\$
urface in and late and rand ball and ball	yellow dark blue yellow black dark white blue gray dark white black brown dark yellow dark gray	Hard or Bott Bott Hard or Bo	7 Top 7 10 2 7 12 7 7 152 7 176 7 180 7 190 7 215 7 222 7 2514 7 260 7 290 7 305 7 318 7 326 7 328 7 318 7 326 7 328	Bottom 1:62 1:12 1:35 1:152 1:176 1:80 1:190 1:215 1:222 1:254 1:264 1:219 1:290 1:305 1:318 1:354 1:359 1:363	Oll, Gas or Water	Depth Found	Remarks 1870.	\$
urface in and late an	yellow dark blue yellow blaok dark white blue gray dark white blaok brown yellow dark yellow blaok dark gray blue gray blue gray	Hard or Boft Boft	7 Top 1.0 2 1.12 1.35 1.152 1.176 1.180 1.200 1.215 1.222 1.251 1.2614 1.279 1.290 1.305 1.318 1.328 1.314 1.359 1.363 1.368	Bottom 1:02 1:12 1:355 1:152 1:176 1:80 1:290 1:215 1:290 1:290 1:305 1:318 1:326 1:388 1:359 1:368 1:368 1:386	Oll, Gas or Water	Depth Found	Remarks 1870.	S
urface and late and late oal late and	yellow dark blue yellow blaok dark white blue gray dark white blaok brown dork yellow dark gray blue blaok dark gray blue blaok dark gray	Hard or Bott Bott Hard or Bo	11 Top 12 1 35 112 1 35 1152 1176 1180 1190 1215 1222 1251 1260 1305 1318 1326 1328 1354 1359 1363 1368 1368	Bottom 1:02 1:12 1:152 1:156 1:160 1:190 1:215 1:222 1:254 1:264 1:290 1:305 1:318 1:328 1:359 1:368 1:368 1:368 1:395	Oll, Gas or Water	Depth Found 1373	Remarks 1870.	S
urface in and late and	yellow dark blue yellow blaok dark white blue gray dark white blaok brown yellow dark yellow blaok dark gray blue gray blue gray	Hard or Boft Boft	7.10 1.10 1.10 1.10 1.10 1.10 1.10 1.10 1.10 1.10 1.10 1.10 1.10 1.10 1.10 1.10 1.10 1.10 1.10 1.10 1.10 1.10 1.10 1.10 1.10 1.10 1.10 1.10 1.10 1.10 1.10 1.10 1.10 1.10 1.10 1.10 1.10 1.10 1.10 1.10 1.10 1.10 1.10 1.10 1.10 1.10 1.10 1.10 1.10 1.10 1.10 1.10 1.10 1.10 1.10 1.10 1.10 1.10 1.10 1.10 1.10 1.10 1.10 1.10 1.10 1.10 1.10 1.10 1.10 1.10 1.10 1.10 1.10 1.10 1.10 1.10 1.10 1.10 1.10 1.10 1.10 1.10 1.10 1.10 1.10 1.10 1.10 1.10 1.10 1.10 1.10 1.10 1.10 1.10 1.10 1.10 1.10 1.10 1.10 1.10 1.10 1.10 1.10 1.10 1.10 1.10 1.10 1.10 1.10 1.10 1.10 1.10 1.10 1.10 1.10 1.10 1.10 1.10 1.10 1.10 1.10 1.10 1.10 1.10 1.10 1.10 1.10 1.10 1.10 1.10 1.10 1.10 1.10 1.10 1.10 1.10 1.10 1.10 1.10 1.10 1.10 1.10 1.10 1.10 1.10 1.10 1.10 1.10 1.10 1.10 1.10 1.10 1.10 1.10 1.10 1.10 1.10 1.10 1.10 1.10 1.10 1.10 1.10 1.10 1.10 1.10 1.10 1.10 1.10 1.10 1.10 1.10 1.10 1.10 1.10 1.10 1.10 1.10 1.10 1.10 1.10 1.10 1.10 1.10 1.10 1.10 1.10 1.10 1.10 1.10 1.10 1.10 1.10 1.10 1.10 1.10 1.10 1.10 1.10 1.10 1.10 1.10 1.10 1.10 1.10 1.10 1.10 1.10 1.10 1.10 1.10 1.10 1.10 1.10 1.10 1.10 1.10 1.10 1.10 1.10 1.10 1.10 1.10 1.10 1.10 1.10 1.10 1.10 1.10 1.10 1.10 1.10 1.10 1.10 1.10 1.10 1.10 1.10 1.10 1.10 1.10 1.10 1.10 1.10 1.10 1.10 1.10 1.10 1.10 1.10 1.10 1.10 1.10 1.10 1.10 1.10 1.10 1.10 1.10 1.10 1.10 1.10 1.10 1.10 1.10 1.10 1.10 1.10 1.10 1.10 1.10 1.10 1.10 1.10 1.10 1.10 1.10 1.10 1.10 1.10 1.10 1.10 1.10 1.10 1.10 1.10 1.10 1.10 1.10 1.10 1.10 1.10 1.10 1.10 1.10 1.10 1.10 1.10 1.10 1.10 1.10 1.10 1.10 1.10 1.10 1.10 1.10 1.10 1.10 1.10 1.10 1.10 1.10 1.10 1.10 1.10 1.10 1.10 1.10 1.10 1.10 1.10 1.10 1.10 1.10 1.10 1.10 1.10 1.10 1.10 1.10 1.10 1.10 1.10 1.10 1.10 1.10 1.10 1.10 1.10 1.10	Bottom 1:02 1:12 1:35 1:152 1:176 1:80 1:190 1:215 1:222 1:254 1:264 1:279 1:290 1:305 1:318 1:359 1:368 1:368 1:368 1:368 1:368 1:368 1:368 1:368 1:368 1:368 1:368 1:368 1:368 1:368 1:368 1:368 1:368 1:368 1:368 1:368 1:368 1:368 1:368 1:368 1:368 1:368 1:368 1:368 1:368 1:368 1:368 1:368 1:368 1:368 1:368 1:368 1:368 1:368 1:368 1:368 1:368 1:368 1:368 1:368 1:368 1:368 1:368 1:368 1:368 1:368 1:368 1:368 1:368 1:368 1:368 1:368 1:368 1:368 1:368 1:368 1:368 1:368 1:368 1:368 1:368 1:368 1:368 1:368 1:368 1:368 1:368 1:368 1:368 1:368 1:368 1:368 1:368 1:368 1:368 1:368 1:368 1:368 1:368 1:368 1:368 1:368 1:368 1:368 1:368 1:368 1:368 1:368 1:368 1:368 1:368 1:368 1:368 1:368 1:368 1:368 1:368 1:368 1:368 1:368 1:368 1:368 1:368 1:368 1:368 1:368 1:368 1:368 1:368 1:368 1:368 1:368 1:368 1:368 1:368 1:368 1:368 1:368 1:368 1:368 1:368 1:368 1:368 1:368 1:368 1:368 1:368 1:368 1:368 1:368 1:368 1:368 1:368 1:368 1:368 1:368 1:368 1:368 1:368 1:368 1:368 1:368 1:368 1:368 1:368 1:368 1:368 1:368 1:368 1:368 1:368 1:368 1:368 1:368 1:368 1:368 1:368 1:368 1:368 1:368 1:368 1:368 1:368 1:368 1:368 1:368 1:368 1:368 1:368 1:368 1:368 1:368 1:368 1:368 1:368 1:368 1:368 1:368 1:368 1:368 1:368 1:368 1:368 1:368 1:368 1:368 1:368 1:368 1:368 1:368 1:368 1:368 1:368 1:368 1:368 1:368 1:368 1:368 1:368 1:368 1:368 1:368 1:368 1:368 1:368 1:368 1:368 1:368 1:368 1:368 1:368 1:368 1:368 1:368 1:368 1:368 1:368 1:368 1:368 1:368 1:368 1:368 1:368 1:368 1:368 1:368 1:368 1:368 1:368 1:368 1:368 1:368 1:368 1:368 1:368 1:368 1:368 1:368 1:368 1:368 1:368 1:368 1:368 1:368 1:368 1:368 1:368 1:368 1:368 1:368 1:368 1:368 1:368 1:368 1:368 1:368 1:368 1:368 1:368 1:368 1:368 1:368 1:368 1:368 1:368 1:368 1:368 1:368 1:368 1:368 1:368 1:368 1:368 1:368 1:368 1:368 1:368 1:368 1:368 1:368 1:368 1:368 1:368 1:368 1:368 1:368 1:368 1:368 1:368 1:368 1:368 1:368 1:368 1:368 1:368 1:368 1:368 1:368 1:368 1:368 1:368 1:368 1:368 1:368 1:368 1:368 1:368 1:368 1:368 1:368 1:368 1:368 1:368 1:368 1:368 1:368 1:368 1:368 1:368 1:368 1:	Oll, Gas or Water	Depth Found 1373	Remarks 1870.	S
urface in and late	yellow dark blue yellow blaok dark white blaok dark white blaok brown yellow dark yellow blaok dark gray dark gray dark gray dark gray dark gray	Hard or Boft Boft	7 Top 1.0 2 7.10 2 7.12 2 7.152 7.152 7.150 7.190 7.215 7.222 7.232 7.2514 7.219 7.290 7.305 7.318 7.326 7.326 7.326 7.326 7.326 7.326 7.326 7.326 7.326 7.326 7.326 7.326 7.326 7.326 7.326 7.326 7.326 7.326 7.326 7.326 7.326 7.326 7.326 7.326 7.326 7.326 7.326 7.326 7.326 7.326 7.326 7.326 7.326 7.326 7.326 7.326 7.326 7.326 7.326 7.326 7.326 7.326 7.326 7.326 7.326 7.326 7.326 7.326 7.326 7.326 7.326 7.326 7.326 7.326 7.326 7.326 7.326 7.326 7.326 7.326 7.326 7.326 7.326 7.326 7.326 7.326 7.326 7.326 7.326 7.326 7.326 7.326 7.326 7.326 7.326 7.326 7.326 7.326 7.326 7.326 7.326 7.326 7.326 7.326 7.326 7.326 7.326 7.326 7.326 7.326 7.326 7.326 7.326 7.326 7.326 7.326 7.326 7.326 7.326 7.326 7.326 7.326 7.326 7.326 7.326 7.326 7.326 7.326 7.326 7.326 7.326 7.326 7.326 7.326 7.326 7.326 7.326 7.326 7.326 7.326 7.326 7.326 7.326 7.326 7.326 7.326 7.326 7.326 7.326 7.326 7.326 7.326 7.326 7.326 7.326 7.326 7.326 7.326 7.326 7.326 7.326 7.326 7.326 7.326 7.326 7.326 7.326 7.326 7.326 7.326 7.326 7.326 7.326 7.326 7.326 7.326 7.326 7.326 7.326 7.326 7.326 7.326 7.326 7.326 7.326 7.326 7.326 7.326 7.326 7.326 7.326 7.326 7.326 7.326 7.326 7.326 7.326 7.326 7.326 7.326 7.326 7.326 7.326 7.326 7.326 7.326 7.326 7.326 7.326 7.326 7.326 7.326 7.326 7.326 7.326 7.326 7.326 7.326 7.326 7.326 7.326 7.326 7.326 7.326 7.326 7.326 7.326 7.326 7.326 7.326 7.326 7.326 7.326 7.326 7.326 7.326 7.326 7.326 7.326 7.326 7.326 7.326 7.326 7.326 7.326 7.326 7.326 7.326 7.326 7.326 7.326 7.326 7.326 7.326 7.326 7.326 7.326 7.326 7.326 7.326 7.326 7.326 7.326 7.326 7.326 7.326 7.326 7.326 7.326 7.326 7.326 7.326 7.326 7.326 7.326 7.326 7.326 7.326 7.326 7.326 7.326 7.326 7.326 7.326 7.326 7.326 7.326 7.326 7.326 7.326 7.326 7.326 7.326 7.326 7.326 7.326	Bollom 1:02 1:12 1:355 1:152 1:176 1:80 1:290 1:252 1:252 1:252 1:252 1:252 1:252 1:252 1:252 1:252 1:252 1:252 1:252 1:252 1:252 1:252 1:252 1:252 1:252 1:252 1:252 1:252 1:252 1:252 1:252 1:252 1:252 1:252 1:252 1:252 1:252 1:252 1:252 1:252 1:252 1:252 1:252 1:252 1:252 1:252 1:252 1:252 1:252 1:252 1:252 1:252 1:252 1:252 1:252 1:252 1:252 1:252 1:252 1:252 1:252 1:252 1:252 1:252 1:252 1:252 1:252 1:252 1:252 1:252 1:252 1:252 1:252 1:252 1:252 1:252 1:252 1:252 1:252 1:252 1:252 1:252 1:252 1:252 1:252 1:252 1:252 1:252 1:252 1:252 1:252 1:252 1:252 1:252 1:252 1:252 1:252 1:252 1:252 1:252 1:252 1:252 1:252 1:252 1:252 1:252 1:252 1:252 1:252 1:252 1:252 1:252 1:252 1:252 1:252 1:252 1:252 1:252 1:252 1:252 1:252 1:252 1:252 1:252 1:252 1:252 1:252 1:252 1:252 1:252 1:252 1:252 1:252 1:252 1:252 1:252 1:252 1:252 1:252 1:252 1:252 1:252 1:252 1:252 1:252 1:252 1:252 1:252 1:252 1:252 1:252 1:252 1:252 1:252 1:252 1:252 1:252 1:252 1:252 1:252 1:252 1:252 1:252 1:252 1:252 1:252 1:252 1:252 1:252 1:252 1:252 1:252 1:252 1:252 1:252 1:252 1:252 1:252 1:252 1:252 1:252 1:252 1:252 1:252 1:252 1:252 1:252 1:252 1:252 1:252 1:252 1:252 1:252 1:252 1:252 1:252 1:252 1:252 1:252 1:252 1:252 1:252 1:252 1:252 1:252 1:252 1:252 1:252 1:252 1:252 1:252 1:252 1:252 1:252 1:252 1:252 1:252 1:252 1:252 1:252 1:252 1:252 1:252 1:252 1:252 1:252 1:252 1:252 1:252 1:252 1:252 1:252 1:252 1:252 1:252 1:252 1:252 1:252 1:252 1:252 1:252 1:252 1:252 1:252 1:252 1:252 1:252 1:252 1:252 1:252 1:252 1:252 1:252 1:252 1:252 1:252 1:252 1:252 1:252 1:252 1:252 1:252 1:252 1:252 1:252 1:252 1:252 1:252 1:252 1:252 1:252 1:252 1:252 1:252 1:252 1:252 1:252 1:252 1:252 1:252 1:252 1:252 1:252 1:252 1:252 1:252 1:252 1:252 1:252 1:252 1:252 1:252 1:252 1:252 1:252 1:252 1:252 1:252 1:252 1:252 1:252 1:252 1:252 1:252 1:252 1:252 1:252 1:252 1:252 1:252 1:252 1:252 1:252 1:252 1:252 1:252 1:252 1:252 1:252 1:252 1:252 1:252 1:252 1:252 1:252 1:252 1:252 1:252 1:252 1:252 1:252 1:252 1:252 1:252 1:252 1:252 1:252 1:252 1:252 1:252 1	Oll, Gas or Water	Depth Found 1373	Remarks 1870.	S
urface	yellow dark blue yellow blaok dark white blue gray dark white blaok brown yellow dark yellow blaok dark gray blue blaok gray dark gray dark gray dark gray dark gray dark gray dark gray	Hard or Boft Boft Medihard Boft Medisoft Boft	7.10 1.10 1.12 1.35 1.152 1.176 1.180 1.190 1.215 1.222 1.251 1.261 1.290 1.305 1.318 1.328 1.328 1.328 1.328 1.328 1.328 1.328 1.328 1.328 1.328 1.328 1.328 1.328 1.328 1.328 1.328 1.328 1.328 1.328 1.328 1.328 1.328 1.328 1.328 1.328 1.328 1.328 1.328 1.328 1.328 1.328 1.328 1.328 1.328 1.328 1.328 1.328 1.328 1.328 1.328 1.328 1.328 1.328 1.328 1.328 1.328 1.328 1.328 1.328 1.328 1.328 1.328 1.328 1.328 1.328 1.328 1.328 1.328 1.328 1.328 1.328 1.328 1.328 1.328 1.328 1.328 1.328 1.328 1.328 1.328 1.328 1.328 1.328 1.328 1.328 1.328 1.328 1.328 1.328 1.328 1.328 1.328 1.328 1.328 1.328 1.328 1.328 1.328 1.328 1.328 1.328 1.328 1.328 1.328 1.328 1.328 1.328 1.328 1.328 1.328 1.328 1.328 1.328 1.328 1.328 1.328 1.328 1.328 1.328 1.328 1.328 1.328 1.328 1.328 1.328 1.328 1.328 1.328 1.328 1.328 1.328 1.328 1.328 1.328 1.328 1.328 1.328 1.328 1.328 1.328 1.328 1.328 1.328 1.328 1.328 1.328 1.328 1.328 1.328 1.328 1.328 1.328 1.328 1.328 1.328 1.328 1.328 1.328 1.328 1.328 1.328 1.328 1.328 1.328 1.328 1.328 1.328 1.328 1.328 1.328 1.328 1.328 1.328 1.328 1.328 1.328 1.328 1.328 1.328 1.328 1.328 1.328 1.328 1.328 1.328 1.328 1.328 1.328 1.328 1.328 1.328 1.328 1.328 1.328 1.328 1.328 1.328 1.328 1.328 1.328 1.328 1.328 1.328 1.328 1.328 1.328 1.328 1.328 1.328 1.328 1.328 1.328 1.328 1.328 1.328 1.328 1.328 1.328 1.328 1.328 1.328 1.328 1.328 1.328 1.328 1.328 1.328 1.328 1.328 1.328 1.328 1.328 1.328 1.328 1.328 1.328 1.328 1.328 1.328 1.328 1.328 1.328 1.328 1.328 1.328 1.328 1.328 1.328 1.328 1.328 1.328 1.328 1.328 1.328 1.328 1.328 1.328 1.328 1.328 1.328 1.328 1.328 1.328 1.328 1.328 1.328 1.328 1.328 1.328 1.328 1.328 1.328 1.328 1.328 1.328 1.328 1.328 1.328 1.328 1.328 1.328 1.328 1.328 1.328 1.328 1.328 1.328 1.328	Bottom 1:02 1:12 1:152 1:176 1:80 1:212 1:272 1:272 1:272 1:272 1:272 1:272 1:272 1:272 1:272 1:272 1:272 1:272 1:272 1:272 1:272 1:272 1:272 1:272 1:272 1:272 1:272 1:272 1:272 1:272 1:272 1:272 1:272 1:272 1:272 1:272 1:272 1:272 1:272 1:272 1:272 1:272 1:272 1:272 1:272 1:272 1:272 1:272 1:272 1:272 1:272 1:272 1:272 1:272 1:272 1:272 1:272 1:272 1:272 1:272 1:272 1:272 1:272 1:272 1:272 1:272 1:272 1:272 1:272 1:272 1:272 1:272 1:272 1:272 1:272 1:272 1:272 1:272 1:272 1:272 1:272 1:272 1:272 1:272 1:272 1:272 1:272 1:272 1:272 1:272 1:272 1:272 1:272 1:272 1:272 1:272 1:272 1:272 1:272 1:272 1:272 1:272 1:272 1:272 1:272 1:272 1:272 1:272 1:272 1:272 1:272 1:272 1:272 1:272 1:272 1:272 1:272 1:272 1:272 1:272 1:272 1:272 1:272 1:272 1:272 1:272 1:272 1:272 1:272 1:272 1:272 1:272 1:272 1:272 1:272 1:272 1:272 1:272 1:272 1:272 1:272 1:272 1:272 1:272 1:272 1:272 1:272 1:272 1:272 1:272 1:272 1:272 1:272 1:272 1:272 1:272 1:272 1:272 1:272 1:272 1:272 1:272 1:272 1:272 1:272 1:272 1:272 1:272 1:272 1:272 1:272 1:272 1:272 1:272 1:272 1:272 1:272 1:272 1:272 1:272 1:272 1:272 1:272 1:272 1:272 1:272 1:272 1:272 1:272 1:272 1:272 1:272 1:272 1:272 1:272 1:272 1:272 1:272 1:272 1:272 1:272 1:272 1:272 1:272 1:272 1:272 1:272 1:272 1:272 1:272 1:272 1:272 1:272 1:272 1:272 1:272 1:272 1:272 1:272 1:272 1:272 1:272 1:272 1:272 1:272 1:272 1:272 1:272 1:272 1:272 1:272 1:272 1:272 1:272 1:272 1:272 1:272 1:272 1:272 1:272 1:272 1:272 1:272 1:272 1:272 1:272 1:272 1:272 1:272 1:272 1:272 1:272 1:272 1:272 1:272 1:272 1:272 1:272 1:272 1:272 1:272 1:272 1:272 1:272 1:272 1:272 1:272 1:272 1:272 1:272 1:272 1:272 1:272 1:272 1:272 1:272 1:272 1:272 1:272 1:272 1:272 1:272 1:272 1:272 1:272 1:272 1:272 1:272 1:272 1:272 1:272 1:272 1:272 1:272 1:272 1:272 1:272 1:272 1:272 1:272 1:272 1:272 1:272 1:272 1:272 1:272 1:272 1:272 1:272 1:272 1:272 1:272 1:272 1:272 1:272 1:272 1:272 1:272 1:272 1:272 1:272 1:272 1:272 1:272 1:272 1:272 1:272 1:272 1:272 1:272 1:272 1:272 1:272 1:272 1:272 1:272 1:272 1:272 1:272 1:272 1	Oll, Gas or Water	Depth Found J. 3597 - 36	Remarks 1870.	S
urface and late and	yellow dark blue yellow blaok dark white blaok dark white blaok brown yellow dark yellow blaok dark gray dark gray dark gray dark gray dark gray	Hard or Boft Boft	110 102 112 152 152 176 180 190 190 1215 232 251 261 279 1305 7318 7326 7326 7326 7326 7326 7326 7326 7326	Bottom 1:02 1:12 1:152 1:176 1:180 1:190 1:222 1:254 1:269 1:200 1:200 1:200 1:200 1:200 1:200 1:200 1:200 1:200 1:200 1:200 1:200 1:200 1:200 1:200 1:200 1:200 1:200 1:200 1:200 1:200 1:200 1:200 1:200 1:200 1:200 1:200 1:200 1:200 1:200 1:200 1:200 1:200 1:200 1:200 1:200 1:200 1:200 1:200 1:200 1:200 1:200 1:200 1:200 1:200 1:200 1:200 1:200 1:200 1:200 1:200 1:200 1:200 1:200 1:200 1:200 1:200 1:200 1:200 1:200 1:200 1:200 1:200 1:200 1:200 1:200 1:200 1:200 1:200 1:200 1:200 1:200 1:200 1:200 1:200 1:200 1:200 1:200 1:200 1:200 1:200 1:200 1:200 1:200 1:200 1:200 1:200 1:200 1:200 1:200 1:200 1:200 1:200 1:200 1:200 1:200 1:200 1:200 1:200 1:200 1:200 1:200 1:200 1:200 1:200 1:200 1:200 1:200 1:200 1:200 1:200 1:200 1:200 1:200 1:200 1:200 1:200 1:200 1:200 1:200 1:200 1:200 1:200 1:200 1:200 1:200 1:200 1:200 1:200 1:200 1:200 1:200 1:200 1:200 1:200 1:200 1:200 1:200 1:200 1:200 1:200 1:200 1:200 1:200 1:200 1:200 1:200 1:200 1:200 1:200 1:200 1:200 1:200 1:200 1:200 1:200 1:200 1:200 1:200 1:200 1:200 1:200 1:200 1:200 1:200 1:200 1:200 1:200 1:200 1:200 1:200 1:200 1:200 1:200 1:200 1:200 1:200 1:200 1:200 1:200 1:200 1:200 1:200 1:200 1:200 1:200 1:200 1:200 1:200 1:200 1:200 1:200 1:200 1:200 1:200 1:200 1:200 1:200 1:200 1:200 1:200 1:200 1:200 1:200 1:200 1:200 1:200 1:200 1:200 1:200 1:200 1:200 1:200 1:200 1:200 1:200 1:200 1:200 1:200 1:200 1:200 1:200 1:200 1:200 1:200 1:200 1:200 1:200 1:200 1:200 1:200 1:200 1:200 1:200 1:200 1:200 1:200 1:200 1:200 1:200 1:200 1:200 1:200 1:200 1:200 1:200 1:200 1:200 1:200 1:200 1:200 1:200 1:200 1:200 1:200 1:200 1:200 1:200 1:200 1:200 1:200 1:200 1:200 1:200 1:200 1:200 1:200 1:200 1:200 1:200 1:200 1:200 1:200 1:200 1:200 1:200 1:200 1:200 1:200 1:200 1:200 1:200 1:200 1:200 1:200 1:200 1:200 1:200 1:200 1:200 1:200 1:200 1:200 1:200 1:200 1:200 1:200 1:200 1:200 1:200 1:200 1:200 1:200 1:200 1:200 1:200 1:200 1:200 1:200 1:200 1:200 1:200 1:200 1:200 1:200 1:200 1:200 1:200 1:200 1:200 1:200 1:200 1:200 1:200 1:200 1:200 1:200 1:200 1:200 1:200 1:200	Oll, Gas or Water	Depth Pound J 37 - 36 15 17 10 10 30 30 30 30 30 30 30 30 30 30 30 30 30	Remarks 1570	S
urface in and late ime, gritty late and late	yellow dark blue yellow blaok dark white blue gray dark white blaok brown blaok dark yellow blaok dark gray dark	Hard or Boft Boft Med hard Boft	110 110 110 110 110 110 110 110	Bottom 1:02 1:12 1:152 1:152 1:150 1:190 1:222 1:251 1:251 1:251 1:251 1:251 1:251 1:251 1:251 1:251 1:251 1:251 1:251 1:251 1:251 1:251 1:251 1:251 1:251 1:251 1:251 1:251 1:251 1:251 1:251 1:251 1:251 1:251 1:251 1:251 1:251 1:251 1:251 1:251 1:251 1:251 1:251 1:251 1:251 1:251 1:251 1:251 1:251 1:251 1:251 1:251 1:251 1:251 1:251 1:251 1:251 1:251 1:251 1:251 1:251 1:251 1:251 1:251 1:251 1:251 1:251 1:251 1:251 1:251 1:251 1:251 1:251 1:251 1:251 1:251 1:251 1:251 1:251 1:251 1:251 1:251 1:251 1:251 1:251 1:251 1:251 1:251 1:251 1:251 1:251 1:251 1:251 1:251 1:251 1:251 1:251 1:251 1:251 1:251 1:251 1:251 1:251 1:251 1:251 1:251 1:251 1:251 1:251 1:251 1:251 1:251 1:251 1:251 1:251 1:251 1:251 1:251 1:251 1:251 1:251 1:251 1:251 1:251 1:251 1:251 1:251 1:251 1:251 1:251 1:251 1:251 1:251 1:251 1:251 1:251 1:251 1:251 1:251 1:251 1:251 1:251 1:251 1:251 1:251 1:251 1:251 1:251 1:251 1:251 1:251 1:251 1:251 1:251 1:251 1:251 1:251 1:251 1:251 1:251 1:251 1:251 1:251 1:251 1:251 1:251 1:251 1:251 1:251 1:251 1:251 1:251 1:251 1:251 1:251 1:251 1:251 1:251 1:251 1:251 1:251 1:251 1:251 1:251 1:251 1:251 1:251 1:251 1:251 1:251 1:251 1:251 1:251 1:251 1:251 1:251 1:251 1:251 1:251 1:251 1:251 1:251 1:251 1:251 1:251 1:251 1:251 1:251 1:251 1:251 1:251 1:251 1:251 1:251 1:251 1:251 1:251 1:251 1:251 1:251 1:251 1:251 1:251 1:251 1:251 1:251 1:251 1:251 1:251 1:251 1:251 1:251 1:251 1:251 1:251 1:251 1:251 1:251 1:251 1:251 1:251 1:251 1:251 1:251 1:251 1:251 1:251 1:251 1:251 1:251 1:251 1:251 1:251 1:251 1:251 1:251 1:251 1:251 1:251 1:251 1:251 1:251 1:251 1:251 1:251 1:251 1:251 1:251 1:251 1:251 1:251 1:251 1:251 1:251 1:251 1:251 1:251 1:251 1:251 1:251 1:251 1:251 1:251 1:251 1:251 1:251 1:251 1:251 1:251 1:251 1:251 1:251 1:251 1:251 1:251 1:251 1:251 1:251 1:251 1:251 1:251 1:251 1:251 1:251 1:251 1:251 1:251 1:251 1:251 1:251 1:251 1:251 1:251 1:251 1:251 1:251 1:251 1:251 1:251 1:251 1:251 1:251 1:251 1:251 1:251 1:251 1:251 1:251 1:251 1:251 1:251 1:251 1:251 1:251 1:251 1:251 1:251 1:251 1:251 1:251	Oll, Gas or Water	Depth Pound J 37 - 36 15 17 10 10 30 30 30 30 30 30 30 30 30 30 30 30 30	Remarks 1570	S
urface in and late an	yellow dark blue yellow blaok dark white blaok dark white blaok brown blaok dark yellow blaok dark gray	Hard or Boft Boft Med hard Boft	7 Top 1.0 2 7.10 2 7.12 2 7.152 7.176 7.180 7.190 7.215 7.222 7.2514 7.260 7.290 7.305 7.318 7.326 7.326 7.326 7.326 7.326 7.326 7.326 7.326 7.326 7.326 7.326 7.326 7.326 7.326 7.326 7.326 7.326 7.326 7.326 7.326 7.326 7.326 7.326 7.326 7.326 7.326 7.326 7.326 7.326 7.326 7.326 7.326 7.326 7.326 7.326 7.326 7.326 7.326 7.326 7.326 7.326 7.326 7.326 7.326 7.326 7.326 7.326 7.326 7.326 7.326 7.326 7.326 7.326 7.326 7.326 7.326 7.326 7.326 7.326 7.326 7.326 7.326 7.326 7.326 7.326 7.326 7.326 7.326 7.326 7.326 7.326 7.326 7.326 7.326 7.326 7.326 7.326 7.326 7.326 7.326 7.326 7.326 7.326 7.326 7.326 7.326 7.326 7.326 7.326 7.326 7.326 7.326 7.326 7.326 7.326 7.326 7.326 7.326 7.326 7.326 7.326 7.326 7.326 7.326 7.326 7.326 7.326 7.326 7.326 7.326 7.326 7.326 7.326 7.326 7.326 7.326 7.326 7.326 7.326 7.326 7.326 7.326 7.326 7.326 7.326 7.326 7.326 7.326 7.326 7.326 7.326 7.326 7.326 7.326 7.326 7.326 7.326 7.326 7.326 7.326 7.326 7.326 7.326 7.326 7.326 7.326 7.326 7.326 7.326 7.326 7.326 7.326 7.326 7.326 7.326 7.326 7.326 7.326 7.326 7.326 7.326 7.326 7.326 7.326 7.326 7.326 7.326 7.326 7.326 7.326 7.326 7.326 7.326 7.326 7.326 7.326 7.326 7.326 7.326 7.326 7.326 7.326 7.326 7.326 7.326 7.326 7.326 7.326 7.326 7.326 7.326 7.326 7.326 7.326 7.326 7.326 7.326 7.326 7.326 7.326 7.326 7.326 7.326 7.326 7.326 7.326 7.326 7.326 7.326 7.326 7.326 7.326 7.326 7.326 7.326 7.326 7.326 7.326 7.326 7.326 7.326 7.326 7.326 7.326 7.326 7.326 7.326 7.326 7.326 7.326 7.326 7.326 7.326 7.326 7.326 7.326 7.326 7.326 7.326 7.326 7.326 7.326 7.326 7.326 7.326 7.326 7.326 7.326 7.326 7.326 7.326 7.326 7.326 7.326 7.326 7.326 7.326 7.326 7.326 7.326 7.326 7.326 7.326 7.326 7.326 7.326 7.326 7.326 7.326 7.326 7.326 7.326 7.326 7.326 7.326 7.326 7.326	Bollom 1:02 1:12 1:152 1:176 1:80 1:202 1:252 1:252 1:252 1:252 1:252 1:252 1:252 1:252 1:252 1:252 1:252 1:252 1:252 1:252 1:252 1:252 1:252 1:252 1:252 1:252 1:252 1:252 1:252 1:252 1:252 1:252 1:252 1:252 1:252 1:252 1:252 1:252 1:252 1:252 1:252 1:252 1:252 1:252 1:252 1:252 1:252 1:252 1:252 1:252 1:252 1:252 1:252 1:252 1:252 1:252 1:252 1:252 1:252 1:252 1:252 1:252 1:252 1:252 1:252 1:252 1:252 1:252 1:252 1:252 1:252 1:252 1:252 1:252 1:252 1:252 1:252 1:252 1:252 1:252 1:252 1:252 1:252 1:252 1:252 1:252 1:252 1:252 1:252 1:252 1:252 1:252 1:252 1:252 1:252 1:252 1:252 1:252 1:252 1:252 1:252 1:252 1:252 1:252 1:252 1:252 1:252 1:252 1:252 1:252 1:252 1:252 1:252 1:252 1:252 1:252 1:252 1:252 1:252 1:252 1:252 1:252 1:252 1:252 1:252 1:252 1:252 1:252 1:252 1:252 1:252 1:252 1:252 1:252 1:252 1:252 1:252 1:252 1:252 1:252 1:252 1:252 1:252 1:252 1:252 1:252 1:252 1:252 1:252 1:252 1:252 1:252 1:252 1:252 1:252 1:252 1:252 1:252 1:252 1:252 1:252 1:252 1:252 1:252 1:252 1:252 1:252 1:252 1:252 1:252 1:252 1:252 1:252 1:252 1:252 1:252 1:252 1:252 1:252 1:252 1:252 1:252 1:252 1:252 1:252 1:252 1:252 1:252 1:252 1:252 1:252 1:252 1:252 1:252 1:252 1:252 1:252 1:252 1:252 1:252 1:252 1:252 1:252 1:252 1:252 1:252 1:252 1:252 1:252 1:252 1:252 1:252 1:252 1:252 1:252 1:252 1:252 1:252 1:252 1:252 1:252 1:252 1:252 1:252 1:252 1:252 1:252 1:252 1:252 1:252 1:252 1:252 1:252 1:252 1:252 1:252 1:252 1:252 1:252 1:252 1:252 1:252 1:252 1:252 1:252 1:252 1:252 1:252 1:252 1:252 1:252 1:252 1:252 1:252 1:252 1:252 1:252 1:252 1:252 1:252 1:252 1:252 1:252 1:252 1:252 1:252 1:252 1:252 1:252 1:252 1:252 1:252 1:252 1:252 1:252 1:252 1:252 1:252 1:252 1:252 1:252 1:252 1:252 1:252 1:252 1:252 1:252 1:252 1:252 1:252 1:252 1:252 1:252 1:252 1:252 1:252 1:252 1:252 1:252 1:252 1:252 1:252 1:252 1:252 1:252 1:252 1:252 1:252 1:252 1:252 1:252 1:252 1:252 1:252 1:252 1:252 1:252 1:252 1:252 1:252 1:252 1:252 1:252 1:252 1:252 1:252 1:252 1:252 1:252 1:252 1:252 1:252 1:252 1:252 1:252 1:252 1:252 1:252 1:252 1:252 1	Oll, Gas or Water	Depth Pound 1970 3591-36 1617101030 AN 1952 ST WRGINIA	Remarks 1570	S
urface in and late	yellow dark blue yellow blue; blaok dark; white black brown; yellow black dark; yellow black dark; gray dark; gray dark; gray white dark; gray white gray white gray blue; pray blue; gray blue;	Hard or Boft Boft	7 Top 1.0 2 1.10 2 1.12 2 1.35 1.152 1.16 1.180 1.190 1.222 1.251 1.261 1.299 1.290 1.305 1.318 1.326 1.326 1.326 1.326 1.326 1.326 1.326 1.326 1.326 1.326 1.326 1.326 1.326 1.326 1.326 1.326 1.326 1.326 1.326 1.326 1.326 1.326 1.326 1.326 1.326 1.326 1.326 1.326 1.326 1.326 1.326 1.326 1.326 1.326 1.326 1.326 1.326 1.326 1.326 1.326 1.326 1.326 1.326 1.326 1.326 1.326 1.326 1.326 1.326 1.326 1.326 1.326 1.326 1.326 1.326 1.326 1.326 1.326 1.326 1.326 1.326 1.326 1.326 1.326 1.326 1.326 1.326 1.326 1.326 1.326 1.326 1.326 1.326 1.326 1.326 1.326 1.326 1.326 1.326 1.326 1.326 1.326 1.326 1.326 1.326 1.326 1.326 1.326 1.326 1.326 1.326 1.326 1.326 1.326 1.326 1.326 1.326 1.326 1.326 1.326 1.326 1.326 1.326 1.326 1.326 1.326 1.326 1.326 1.326 1.326 1.326 1.326 1.326 1.326 1.326 1.326 1.326 1.326 1.326 1.326 1.326 1.326 1.326 1.326 1.326 1.326 1.326 1.326 1.326 1.326 1.326 1.326 1.326 1.326 1.326 1.326 1.326 1.326 1.326 1.326 1.326 1.326 1.326 1.326 1.326 1.326 1.326 1.326 1.326 1.326 1.326 1.326 1.326 1.326 1.326 1.326 1.326 1.326 1.326 1.326 1.326 1.326 1.326 1.326 1.326 1.326 1.326 1.326 1.326 1.326 1.326 1.326 1.326 1.326 1.326 1.326 1.326 1.326 1.326 1.326 1.326 1.326 1.326 1.326 1.326 1.326 1.326 1.326 1.326 1.326 1.326 1.326 1.326 1.326 1.326 1.326 1.326 1.326 1.326 1.326 1.326 1.326 1.326 1.326 1.326 1.326 1.326 1.326 1.326 1.326 1.326 1.326 1.326 1.326 1.326 1.326 1.326 1.326 1.326 1.326 1.326 1.326 1.326 1.326 1.326 1.326 1.326 1.326 1.326 1.326 1.326 1.326 1.326 1.326 1.326 1.326 1.326 1.326 1.326 1.326 1.326 1.326 1.326 1.326 1.326 1.326 1.326 1.326 1.326 1.326 1.326 1.326 1.326 1.326 1.326 1.326 1.326 1.326 1.326 1.326 1.326 1.326 1.326 1.326 1.326 1.326 1.326 1.326 1.326 1.326 1.326 1.326 1.326 1.326 1.326 1.326 1.	Bollom 1:02 1:12 1:152 1:176 1:20 1:212 1:255 1:20 1:20 1:20 1:20 1:20 1:20 1:20 1:20	Oll, Gas or Water	Depth Pound 1970 3591-36 1617101030 AN 1952 ST WRGINIA	Remarks 1570	S
urface in and late an	yellow dark blue yellow blue black dark white blue gray dark white black brown willow black dark gray blue black dark gray dark gray white dark gray white dark gray blue gray white dark gray blue gray white dark gray blue gray white dark gray white dark gray blue gray blue gray blue gray blue gray white dark gray dark gray blue gray blue gray	Hard or Boft Boft	1 Top 1 10 2 1 12 1 35 1 152 1 176 1 180 1 190 1 190 1 190 1 190 1 190 1 190 1 190 1 190 1 190 1 190 1 190 1 190 1 190 1 190 1 190 1 190 1 190 1 190 1 190 1 190 1 190 1 190 1 190 1 190 1 190 1 190 1 190 1 190 1 190 1 190 1 190 1 190 1 190 1 190 1 190 1 190 1 190 1 190 1 190 1 190 1 190 1 190 1 190 1 190 1 190 1 190 1 190 1 190 1 190 1 190 1 190 1 190 1 190 1 190 1 190 1 190 1 190 1 190 1 190 1 190 1 190 1 190 1 190 1 190 1 190 1 190 1 190 1 190 1 190 1 190 1 190 1 190 1 190 1 190 1 190 1 190 1 190 1 190 1 190 1 190 1 190 1 190 1 190 1 190 1 190 1 190 1 190 1 190 1 190 1 190 1 190 1 190 1 190 1 190 1 190 1 190 1 190 1 190 1 190 1 190 1 190 1 190 1 190 1 190 1 190 1 190 1 190 1 190 1 190 1 190 1 190 1 190 1 190 1 190 1 190 1 190 1 190 1 190 1 190 1 190 1 190 1 190 1 190 1 190 1 190 1 190 1 190 1 190 1 190 1 190 1 190 1 190 1 190 1 190 1 190 1 190 1 190 1 190 1 190 1 190 1 190 1 190 1 190 1 190 1 190 1 190 1 190 1 190 1 190 1 190 1 190 1 190 1 190 1 190 1 190 1 190 1 190 1 190 1 190 1 190 1 190 1 190 1 190 1 190 1 190 1 190 1 190 1 190 1 190 1 190 1 190 1 190 1 190 1 190 1 190 1 190 1 190 1 190 1 190 1 190 1 190 1 190 1 190 1 190 1 190 1 190 1 190 1 190 1 190 1 190 1 190 1 190 1 190 1 190 1 190 1 190 1 190 1 190 1 190 1 190 1 190 1 190 1 190 1 190 1 190 1 190 1 190 1 190 1 190 1 190 1 190 1 190 1 190 1 190 1 190 1 190 1 190 1 190 1 190 1 190 1 190 1 190 1 190 1 190 1 190 1 190 1 190 1 190 1 190 1 190 1 190 1 190 1 190 1 190 1 190 1 190 1 190 1 190 1 190 1 190 1 190 1 190 1 190 1 190 1 190 1 190 1 190 1 190 1 190 1 190 1 190 1 190 1 190 1 190 1 190 1 190 1 190 1 190 1 190 1 190 1 190 1 190 1 190 1 190 1 190 1 190 1 190 1 190 1 190 1 190 1 190 1 190 1 190 1 190 1 190 1 190 1 190 1 190 1 190 1 190 1 190 1 190 1 190 1 190 1 190 1 190 1 190 1 190 1 190 1 190 1 190 1 190 1 190 1 190 1 190 1 190 1 190 1 190 1 190 1 190 1 190 1 190 1 190 1 190 1 190 1 190 1 190 1 190 1 190 1 190 1 190 1 190 1 190 1 190 1 190 1 190 1 190 1 190 1 190 1 190 1 190 1 190 1 190 1 190 1 190 1 190 1 190 1 190 1 190 1 190 1 190 1 190 1 190 1 190 1	Bottom 1: 2 1:12 1:152 1:176 1:180 1:290 1:202 1:209 1:209 1:209 1:209 1:209 1:209 1:209 1:209 1:209 1:209 1:209 1:209 1:209 1:209 1:209 1:209 1:209 1:209 1:209 1:209 1:209 1:209 1:209 1:209 1:209 1:209 1:209 1:209 1:209 1:209 1:209 1:209 1:209 1:209 1:209 1:209 1:209 1:209 1:209 1:209 1:209 1:209 1:209 1:209 1:209 1:209 1:209 1:209 1:209 1:209 1:209 1:209 1:209 1:209 1:209 1:209 1:209 1:209 1:209 1:209 1:209 1:209 1:209 1:209 1:209 1:209 1:209 1:209 1:209 1:209 1:209 1:209 1:209 1:209 1:209 1:209 1:209 1:209 1:209 1:209 1:209 1:209 1:209 1:209 1:209 1:209 1:209 1:209 1:209 1:209 1:209 1:209 1:209 1:209 1:209 1:209 1:209 1:209 1:209 1:209 1:209 1:209 1:209 1:209 1:209 1:209 1:209 1:209 1:209 1:209 1:209 1:209 1:209 1:209 1:209 1:209 1:209 1:209 1:209 1:209 1:209 1:209 1:209 1:209 1:209 1:209 1:209 1:209 1:209 1:209 1:209 1:209 1:209 1:209 1:209 1:209 1:209 1:209 1:209 1:209 1:209 1:209 1:209 1:209 1:209 1:209 1:209 1:209 1:209 1:209 1:209 1:209 1:209 1:209 1:209 1:209 1:209 1:209 1:209 1:209 1:209 1:209 1:209 1:209 1:209 1:209 1:209 1:209 1:209 1:209 1:209 1:209 1:209 1:209 1:209 1:209 1:209 1:209 1:209 1:209 1:209 1:209 1:209 1:209 1:209 1:209 1:209 1:209 1:209 1:209 1:209 1:209 1:209 1:209 1:209 1:209 1:209 1:209 1:209 1:209 1:209 1:209 1:209 1:209 1:209 1:209 1:209 1:209 1:209 1:209 1:209 1:209 1:209 1:209 1:209 1:209 1:209 1:209 1:209 1:209 1:209 1:209 1:209 1:209 1:209 1:209 1:209 1:209 1:209 1:209 1:209 1:209 1:209 1:209 1:209 1:209 1:209 1:209 1:209 1:209 1:209 1:209 1:209 1:209 1:209 1:209 1:209 1:209 1:209 1:209 1:209 1:209 1:209 1:209 1:209 1:209 1:209 1:209 1:209 1:209 1:209 1:209 1:209 1:209 1:209 1:209 1:209 1:209 1:209 1:209 1:209 1:209 1:209 1:209 1:209 1:209 1:209 1:209 1:209 1:209 1:209 1:209 1:209 1:209 1:209 1:209 1:209 1:209 1:209 1:209 1:209 1:209 1:209 1:209 1:209 1:209 1:209 1:209 1:209 1:209 1:209 1:209 1:209 1:209 1:209 1:209 1:209 1:209 1:209 1:209 1:209 1:209 1:209 1:209 1:209 1:209 1:209 1:209 1:209 1:209 1:209 1:209 1:209 1:209 1:209 1:209 1:209 1:209 1:209 1:209 1:209 1:209 1:209	Oll, Gas or Water	Depth Pound 1373 3593-36 16 17 10 10 30 AN 1952 ST WRONNA MINI OF MINIS	Remarks 1570	S
urface in and late an	yellow dark blue yellow blaok dark white blaok dark white blaok brown yellow dark yellow blaok dark gray blue blaok dark gray blue gray dark	Hard or Boft Boft	10 10 2 1 12 1 35 1 152 1 176 1 180 1 190 1 222 1 232 1 251 1 260 1 305 1 318 1 326 1 326 1 326 1 326 1 326 1 326 1 326 1 326 1 326 1 326 1 326 1 326 1 326 1 326 1 326 1 326 1 326 1 326 1 326 1 326 1 326 1 326 1 326 1 326 1 326 1 326 1 326 1 326 1 326 1 326 1 326 1 326 1 326 1 326 1 326 1 326 1 326 1 326 1 326 1 326 1 326 1 326 1 326 1 326 1 326 1 326 1 326 1 326 1 326 1 326 1 326 1 326 1 326 1 326 1 326 1 326 1 326 1 326 1 326 1 326 1 326 1 326 1 326 1 326 1 326 1 326 1 326 1 326 1 326 1 326 1 326 1 326 1 326 1 326 1 326 1 326 1 326 1 326 1 326 1 326 1 326 1 326 1 326 1 326 1 326 1 326 1 326 1 326 1 326 1 326 1 326 1 326 1 326 1 326 1 326 1 326 1 326 1 326 1 326 1 326 1 326 1 326 1 326 1 326 1 326 1 326 1 326 1 326 1 326 1 326 1 326 1 326 1 326 1 326 1 326 1 326 1 326 1 326 1 326 1 326 1 326 1 326 1 326 1 326 1 326 1 326 1 326 1 326 1 326 1 326 1 326 1 326 1 326 1 326 1 326 1 326 1 326 1 326 1 326 1 326 1 326 1 326 1 326 1 326 1 326 1 326 1 326 1 326 1 326 1 326 1 326 1 326 1 326 1 326 1 326 1 326 1 326 1 326 1 326 1 326 1 326 1 326 1 326 1 326 1 326 1 326 1 326 1 326 1 326 1 326 1 326 1 326 1 326 1 326 1 326 1 326 1 326 1 326 1 326 1 326 1 326 1 326 1 326 1 326 1 326 1 326 1 326 1 326 1 326 1 326 1 326 1 326 1 326 1 326 1 326 1 326 1 326 1 326 1 326 1 326 1 326 1 326 1 326 1 326 1 326 1 326 1 326 1 326 1 326 1 326 1 326 1 326 1 326 1 326 1 326 1 326 1 326 1 326 1 326 1 326 1 326 1 326 1 326 1 326 1 326 1 326 1 326 1 326 1 326 1 326 1 326 1 326 1 326 1 326 1 326 1 326 1 326 1 326 1 326 1 326 1 326 1 326 1 326 1 326 1 326 1 326 1 326 1 326 1 326 1 326 1 326 1 326 1 326 1 326 1 326 1 326 1 326 1 326 1 326 1 326 1 326 1 326 1 326 1 326 1 326 1 326 1 326 1 326 1 326 1 326 1 326 1 326 1 326 1 326 1 326 1 326 1 326 1 326 1 326 1 326 1 326 1 326 1 326 1 326 1 326 1 326 1 326 1 326 1 326 1 326 1 326 1 326 1 326 1 326 1 326 1 326 1 326 1 326 1 326 1 326 1 326 1 326 1 326 1 326 1 326 1 326 1 326 1 326 1 326 1 326 1 326 1 326 1 326 1 326 1 326 1 326 1 326 1 326 1 326 1 326 1 326 1 326 1 326 1 326 1 326 1 326 1 326 1 326	Bottom 1:02 1:12 1:152 1:152 1:176 1:80 1:202 1:202 1:203 1:209 1:203 1:209 1:209 1:209 1:209 1:209 1:209 1:209 1:209 1:209 1:209 1:209 1:209 1:209 1:209 1:209 1:209 1:209 1:209 1:209 1:209 1:209 1:209 1:209 1:209 1:209 1:209 1:209 1:209 1:209 1:209 1:209 1:209 1:209 1:209 1:209 1:209 1:209 1:209 1:209 1:209 1:209 1:209 1:209 1:209 1:209 1:209 1:209 1:209 1:209 1:209 1:209 1:209 1:209 1:209 1:209 1:209 1:209 1:209 1:209 1:209 1:209 1:209 1:209 1:209 1:209 1:209 1:209 1:209 1:209 1:209 1:209 1:209 1:209 1:209 1:209 1:209 1:209 1:209 1:209 1:209 1:209 1:209 1:209 1:209 1:209 1:209 1:209 1:209 1:209 1:209 1:209 1:209 1:209 1:209 1:209 1:209 1:209 1:209 1:209 1:209 1:209 1:209 1:209 1:209 1:209 1:209 1:209 1:209 1:209 1:209 1:209 1:209 1:209 1:209 1:209 1:209 1:209 1:209 1:209 1:209 1:209 1:209 1:209 1:209 1:209 1:209 1:209 1:209 1:209 1:209 1:209 1:209 1:209 1:209 1:209 1:209 1:209 1:209 1:209 1:209 1:209 1:209 1:209 1:209 1:209 1:209 1:209 1:209 1:209 1:209 1:209 1:209 1:209 1:209 1:209 1:209 1:209 1:209 1:209 1:209 1:209 1:209 1:209 1:209 1:209 1:209 1:209 1:209 1:209 1:209 1:209 1:209 1:209 1:209 1:209 1:209 1:209 1:209 1:209 1:209 1:209 1:209 1:209 1:209 1:209 1:209 1:209 1:209 1:209 1:209 1:209 1:209 1:209 1:209 1:209 1:209 1:209 1:209 1:209 1:209 1:209 1:209 1:209 1:209 1:209 1:209 1:209 1:209 1:209 1:209 1:209 1:209 1:209 1:209 1:209 1:209 1:209 1:209 1:209 1:209 1:209 1:209 1:209 1:209 1:209 1:209 1:209 1:209 1:209 1:209 1:209 1:209 1:209 1:209 1:209 1:209 1:209 1:209 1:209 1:209 1:209 1:209 1:209 1:209 1:209 1:209 1:209 1:209 1:209 1:209 1:209 1:209 1:209 1:209 1:209 1:209 1:209 1:209 1:209 1:209 1:209 1:209 1:209 1:209 1:209 1:209 1:209 1:209 1:209 1:209 1:209 1:209 1:209 1:209 1:209 1:209 1:209 1:209 1:209 1:209 1:209 1:209 1:209 1:209 1:209 1:209 1:209 1:209 1:209 1:209 1:209 1:209 1:209 1:209 1:209 1:209 1:209 1:209 1:209 1:209 1:209 1:209 1:209 1:209 1:209 1:209 1:209 1:209 1:209 1:209 1:209 1:209 1:209 1:209 1:209 1:209 1:209 1:209 1:209 1:209 1:209 1:209 1:209 1:209 1:209 1:209 1:209 1:209 1:209 1	OII, Gas or Water	Depth Pound 1970 3591-36 1617101030 AN 1952 ST WRGINIA	Remarks 1570	S

Formation	Color	Hard or Boft	Тор	· · · Bottom · · ·	Oll, Gas or Water	Depth Found	. Remarks
Sand Mappe	gray:0	med hard	682	713,	,		
Slate	gray.	soft; para;	713:	724	water	7241	HFW
	white	hardiguri	72/1:	757			
	black	soft;	757	770;	1 1 1 1 1 1	1:1	
. Time	dark	hardi-puna	770	780	Yes.		
:Slate gumbo	white .	tort	780)	785	· An Miles	VEC 10	
	dark	med .lu.rd	785):	798	100 110	V. V. Yakit	
A	dark	soft.	798	846,	har blic	Mily y	7, -,
	harde	. 190 q * part q	846	.8191	1 \tel: 7E	11695 . 7	
	white	hard;	819	860	Viv		
	dark	uor, c	860	887	NEW .	1 400	
	Mara 2	med hard	887	903		周日27	
Lime	dark	hard.f	903	913			
	white	soft; ward	913	942,			100
	dark:		942	910			
Annual Control of the	black	soft	919,	952	tater.	3591-3651	TRE
The state of the s	pyno	eo.t	952	978		2501-2621	J M. D.
	gray.	med hard	978	1058	1947, 600		•
	blue	soft,	1058	1063	1.5		
	gray:	med hard	1063	1086	Park The Street		
Coal	blaok	soft .cor.c	1086	1090,	-DE egle	(lowest)	
Lime Shells	gray.	hards	1090	1112			
Sand	grayon	hard · jui.g	: 1112	1120	13 115		
Steel Line Co		- mod shard	1120,	1125	1.1.1.		
	gray	med hard	1125	1212			-0
The second secon	black	soft wang	1212	1248	- 1 4 M. A. C.		
	gray.	:mod.hard:g	12/18	1287			
	black	med.	1287	1302	1.374.2		
Market and the second s	gray	med hard	1302	1312	N. P. S. S. S.		3.0
Sand	grayo	hard wang	1312	1345			
and the second s	black	medshard	1345	1450,	9.1	No. 1 52 1	(403
Sand	grayin	hard.c	1450.	1519			
	brown	hard	1519,	1628			0.00
	black	Mod . hard	1628	1725			F8 2
1	gray	hard f	1725	1761			
	black	med.hard	1761;	1770			
	grayou	hard.	1770	1865	water	18131	HFW @ 18401
	black	soft	1865	1870	12.		1111 6 2010
Lime, gritty	gray	med hard	1870	1875:	Off, Gay	Years .	1
SALT SAND		hard	1875	1972	Oil, Gay	nepth -	1, mark 1
Steel Line Co		11.10	1972	21994 1.06	The state of the s	S TORRE L	. es
1000	white	harderstarter	1994	2038 112		,,,,	e let a comme
		hard Asit	0070	2039	ויסאון באלט ביי	THE CONTRACTOR	1 1 p. 11 v. 15 v. 15
Lime	gra y white	hard	2039		RCOUNTERED	W-MO-PER	Tig tigen
	dark	(in:	2061	2006			i i i i i i i i i i i i i i i i i i i
	white Jak	hardones	2096 01115	21/7	Thursten 5	Bage	
	dark	medshard	2147		wind Sign.	NI:	TE-IN-DITTOR
	white.	hard	2247 -120	2278	E-Mr.	1,1	ne aliana na
		hard	2278	- 2289		1	1
A STATE OF THE PARTY OF THE PAR	dark		2289	2765		1 1 1	terrine
MAXON SAND	gray	hard		2365		I h	100,5
	red	hard	2365	2389			pergrama
	gray	mod hard	2381	2/11/1			into a color
Lime, broken	Pr	med.hard	2389		luin mi	100	
			1.5/1/14, 77,	21/20 7 22	क्षेत्र हेल्लेहर	. विस्तिक विकास	
	red ' A	soft Tang	2120	2455	10103	1366511 10	th set
Critty	1300	itage over	7. 21,55 0. No	51.66-5/6	והפונדיין	77887	
Lime Shells	black	hard-	7. 24550.	12100	en soi	SOT- 80	nt
Slate & Lime		med.hard (0)					
Shells	gray		2466	21,91	100	75.5	
	blue	Boft	2[91]	2506		12	is in the comment
LITTLE LIME	grayie or.		2506	2598			
	whiteh'	hard .	2598337	2833			
TH JUN SAND	red - 110	med hard	2833	2858	Juditari.	Men	
T.1 me	PTAV	med.hard	2858	2908	tiesd in -	T. (2 tu	- Vinitiaga
	gray Co.	med hard	2908	3015			71413-
WEIR SAND	gray	med.hard	3015	3125	gas	3014	Little
Slate & Shla	dark	soft	3125	3234		Oil or Car "	an Par. Ind.
Lime	gray	hard	323411	313251	17		
Slate	gray	Boit	3251	3270			10 %
	prown.	'soft		CV-3279*1011	Date Jan	uary 14.	, 1052_
Steel Line Co	rrection		13279 13.111	EN. 3289 MIN		PURE OIL CO	
BEREA SAND		The second	3289. yatt on	APPIO VED''			
Slate'	black	med.hard	3328	VIII THIED	- ALDO	ABK OHIO	, Owner

ebbie Melson 6-26-80

WW-4A Revised 6-07 1.) Date: <u>09/06/17</u> 2.) Operator's Well Number 48

3.) API Well No.: 47-005-00860

CK# 0368899

STATE OF WEST VIRGINIA DEPARTMENT OF ENVIRONMENTAL PROTECTION, OFFICE OF OIL AND GAS NOTICE 0F APPLICATION TO PLUG AND ABANDON A WELL

4) Surface Owner(s) to be served: (a) Name <u>LaFollette (Gaddy Eng</u> Address <u>303 West Washingtor</u> Charleston, WV 2530	n St.	5) (a) Coal Operator Name Panther Creek Mining, LLC Address 3228 Summit Square Place, Suite 180 Lexington, KY 40509
(b) NameAddress		(b) Coal Owner(s) with Declaration Name <u>LaFollette (Gaddy Engineering)</u> Address <u>303 West Washington St.</u> Charleston, WV 25302
(c) NameAddress	_	Name Address
6) Inspector Address Gary Kennedy 252 Circle Ave Rainelle, WV 25962		(c) Coal Lessee with Declaration Name Panther Creek Mining, LLC Address 3228 Summit Square Place, Suite 180
Telephone <u>304-382-8402</u>		_Lexington, KY 40509
TO THE PERSONS NAM	ED ABOVE: Y	You should have received this Form and the following
(1) The application to Plug a describes the well its and(2) The plat (surveyor's map)	d the plugging work o	
reverses side. However, you are n Take notice that under Chapter 22-6 of the W and accompanying documents for a permit to Environmental Protection, with respect to the	ot required to take any a /est Virginia Code, the u p plug and abandon a wel well at the location des- ne plat have been mailed	Indersigned well operator proposes to file or has filed this Notice and Application II with the Chief of the Office of Oil and Gas, West Virginia Department of cribed on the attached Application and depicted on the attached Form WW-6. by registered or certified mail or delivered by hand to the person(s) named above
	Well Operator _	
	By:	Gary Acord Hang Elle Of Man
	Its:	Agent CFP 18 2011
	Address _	P.O. Box 99
	Talanhana –	Dawes, WV. 25054 WV Depart Protection
	Telephone _	304-205-8847 Environ
Subscribed and sworn before	ore me this	6 day of Saptember, 2017
Mossion Veriell	0/11/13	OFFICIAL SEAL
My Commission Expires _	21/4/0	Notary Public, State Of West Virginia Jessica Duernberger
Oil and Gas Privacy Notice		3691 Mill Creek Road Charleston, WV 25311 My Commission Expires February 14, 2022
The Office of Oil and Gas processes	s your personal infe	ormation, such as name, address and phone number, as a part

of our regulatory duties. Your personal information may be disclosed to other State agencies or third parties in the

normal course of business or as needed to comply with statutory or regulatory requirements, including Freedom of Information Act requests. Our office will appropriately secure your personal information. If you have any questions about our use of your personal information, please contact DEP's Chief Privacy Officer at depprivacyoffier@wv.go 09/29/2017

SURFACE OWNER WAIVER

Operator's Well Number

18		

INSTRUCTIONS TO SURFACE OWNERS NAMED ON PAGE WW4-A

The well operator named on page WW-4A is applying for a permit from the State to plug and abandon a well. (Note: If the surface tract is owned by more than three persons, then these materials were served on you because your name appeared on the Sheriff's tax ticket on the land or because you actually occupy the surface tract. In either case, you may be the only owner who will actually receive these materials.) See Chapter 22 of the West Virginia Code. Well work permits are valid for 24 months. If you do not own any interest in the surface tract, please forward these materials to the true owner immediately if you know who it is. Also, please notify the well operator and the Office of Oil and Gas.

NOTE: YOU ARE NOT REQUIRED TO FILE ANY COMMENT. WHERE TO FILE COMMENTS AND OBTAIN ADDITIONAL INFORMATION:

> Chief, Office of Oil and Gas Department of Environmental Protection 601 57" St. SE Charleston, WV 25304 (304) 926-0450

Time Limits and methods for filing comments. The law requires these materials to be served on or before the date the operator files his Application. You have FIVE (5) DAYS after the filing date to file your comments. Comments must be filed in person or received in the mail by the Chief's office by the time stated above. You may call the Chief's office to be sure of the date. Check with your postmaster to ensure adequate delivery time or to arrange special expedited handling. If you have been contacted by the well operator and you have signed a "voluntary statement of no objection" to the planned work described in these materials, then the permit may be issued at any time.

Comments must be in writing. Your comments must include your name, address and telephone number, the well operator's name and well number and the approximate location of the proposed well site including district and county from the application. You may add other documents, such as sketches, maps or photographs to support your comments.

The Chief has the power to deny or condition a well work permit based on comments on the following RECEIVED
Office of Oil and Ga grounds:

- 1) The proposed well work will constitute a hazard to the safety of persons.
- 2) The soil erosion and sediment control plan is not adequate or effective;

3) Damage would occur to publicly owned lands or resources;

4) The proposed well work fails to protect fresh water sources or supplies;

5) The applicant has committed a substantial violation of a previous permit or a substantial violation of or more of the rules promulgated under Chapter 22, and has failed to abate or seek review of the protection

violation...".

If you want a copy of the permit as it is issued or a copy of the order denying the permit, you should request a copy from the Chief.

VOLUNTARY ST	ATEMENT	OF NO OF	BJECTION
I hereby state that I have read the instructions t	o surface ov	ners and t	that I have received copies of a Notice and
Application For A Permit To Plug And Abandon or	ı Forms WW	-4A and W	W-4B, and a survey plat.
I further state that I have no objection to the plan	ned work de	scribed in t	hese materials, and I have no objection to a
permit being issued on those materials.		•	FOR EXECUTION BY A
FOR EXECUTION BY A NATURAL PERSON CORPORATION.			() o
CORPORATION,	Date	Name	La tellette
Signature		By	Dusta M. James VP.
		Its	Land Manager Date 5/31/2017

SEP 1 8 2017

WW-4B

API No. <u>47-005-00860</u>	
Farm Name <u>LaFollette</u>	٠
Well No. 48	

INSTRUCTIONS TO COAL OPERATORS OWNERS AND LESSEE

The well operator named on the obverse side of WW-4 (B) is about to abandon the well described in the enclosed materials and will commence the work of plugging and abandoning said well on the date the inspector is notified. Which date shall not be less then five days after the day on which this notice and application so mailed is received, or in due course should be received by the Department of Environmental Protection Office of Oil & Gas.

This notice and application is given to you in order that your respective representatives may be present at the plugging and filling of said well. You are further notified that whether you are represented or not the operator will proceed to plug and fill said well in the manner required by Section 24, Article 6, Chapter 22 of the Code and given in detail on obverse side of this application.

NOTE: If you wish this well to be plugged according to 22-6-24(d) then as you must complete and return to this office on form OB-16 "Request by Coal Open plugging" prior to the issuance of this plugging permit.	
	,
WAIVER	
The undersigned coal operator/ ownerX/ lesseelocation has examined this proposed plugging work order. The undersigned ha proposed to be done at this location, provided, the well operator has complied with of the West Virginia Code and the governing regulation	s no objection to the work the all applicable requirements
Date: 5/3/10017	By: Ousta M. Danner, VI Its Land Manager
	RECEIVED Office of Oil and Gas
	SEP 1 8 2017

WV Department of Environmental Protection

Farm Name <u>LaFollette</u>
Well No. 48

INSTRUCTIONS TO COAL OPERATORS OWNERS AND LESSEE

The well operator named on the obverse side of WW-4 (B) is about to abandon the well described in the enclosed materials and will commence the work of plugging and abandoning said well on the date the inspector is notified. Which date shall not be less then five days after the day on which this notice and application so mailed is received, or in due course should be received by the Department of Environmental Protection Office of Oil & Gas.

This notice and application is given to you in order that your respective representatives may be present at the plugging and filling of said well. You are further notified that whether you are represented or not the operator will proceed to plug and fill said well in the manner required by Section 24, Article 6, Chapter 22 of the Code and given in detail on obverse side of this application.

NOTE: If you wish this well to be plugged according to 22-6-24(d) then as per Regulation 35CSR4-13.9 you must complete and return to this office on form OB-16 "Request by Coal Operator, Owner, or Lessee for plugging" prior to the issuance of this plugging permit.

WAIVER

The undersigned coal operator _	X/ owner	/ lessee	_X/ of the coal under this well	
location has examined this proposed	plugging work orde	er. The undersig	gned has no objection to the work	
proposed to be done at this location, pro	vided, the well oper	rator has compl	lied with all applicable requirements	
of the West V	irginia Code and th	e governing reg	gulations.	
Date: 9/06/17			Panther Creek Mining, LLC	7
Date			By: Och & Habe Willing, Elect	- H-
			By: Muchel Hyle Nichele. Its Engree	5 Tecks
			Tis	_

RECEIVED Office of Oil and Gas

SEP 1 8 2017

WV Department of Environmental Protection WW-9 (5/16)

API Number	47 -	005	_ 00860
Operator's W	ell N	0.48	

STATE OF WEST VIRGINIA DEPARTMENT OF ENVIRONMENTAL PROTECTION OFFICE OF OIL AND GAS FLUIDS/ CUTTINGS DISPOSAL & RECLAMATION PLAN

FLUIDS/ CUTTINGS DISPOSAL & RECLAMATION PLAN	
Operator Name Panther Creek Mining, LLC OP Code	
Watershed (HUC 10) Joes Creek of Big Coal River Quadrangle Sylvester	
Do you anticipate using more than 5,000 bbls of water to complete the proposed well work? Yes No	\checkmark
Will a pit be used? Yes V No No	
If so, please describe anticipated pit waste: Cement and cuttings	
Will a synthetic liner be used in the pit? Yes ✓ No If so, what ml.? 20	name and a second
Proposed Disposal Method For Treated Pit Wastes:	
Land Application (if selected provide a completed form WW-9-GPP)	
Underground Injection (UIC Permit Number)
Ceuse (at API Number Off Site Disposal (Supply form WW-9 for disposal location)	/
Other (Explain	
Will closed loop systembe used? If so, describe: No	
Drilling medium anticipated for this well (vertical and horizontal)? Air, freshwater, oil based, etc. Freshwater	
-If oil based, what type? Synthetic, petroleum, etc.	
Additives to be used in drilling medium? None	
Drill cuttings disposal method? Leave in pit, landfill, removed offsite, etc. Leave in pit	
-If left in pit and plan to solidify what medium will be used? (cement, lime, sawdust) Cement and cutting	s
-Landfill or offsite name/permit number?	
Permittee shall provide written notice to the Office of Oil and Gas of any load of drill cuttings or associated was: West Virginia solid waste facility. The notice shall be provided within 24 hours of rejection and the permittee shuhere it was properly disposed.	
I certify that I understand and agree to the terms and conditions of the GENERAL WATER POLLUTION on April 1, 2016, by the Office of Oil and Gas of the West Virginia Department of Environmental Protection. Provisions of the permit are enforceable by law. Violations of any term or condition of the general permit and/or or regulation can lead to enforcement action. I certify under penalty of law that I have personally examined and am familiar with the information application form and all attachments thereto and that, based on my inquiry of those individuals immediately respective information. I believe that the information is true, accurate, and complete. I am aware that there are sign submitting false information, including the possibility of line or imprisonment.	I understand that the other applicable law n submitted on this onsible for o btaining
Company Official Signature Smy Ellicock	RECEIVED Office of Oil and Gas
Company Official (Typed Name) Gary E. Acord	
Company Official Title Agent/Engineer	SEP 1 8 2017
Subscribed and sworn before me this 6 day of September , 20 17	WV Department of Environmental Protection
Outro Deed Notary Public	
My commission expires 0/14/2020 OFFICIAL SEAL Notary Public, State Of West Virginia Jessica Duernberger 3691 Mill Creek Road Charleston, WV 25311 My Commission Expires February 14, 2022	09/29/201

09/29/2017

oosed Revegetation Treatr	ment: Acres Disturbed	Prevegetation	рН
	Tons/acre or to correc		
	20-20) or equivalent	E3	
Fertilizer amount 50	00	lbs/acre	
Mulch_2 tons or 100	0-1500 lbs hydroseed mulch	_Tons/acre	
		Seed Mixtures	
Ten	mporary	Peru	manent
Seed Type	lbs/acre	Seed Type	lbs/acre
		Fescue	40
		Clover	5
nch: os(s) of road, location, pit		Ryegrass application (unless engineered plans inc	
nch: os(s) of road, location, pit vided). If water from the p W), and area in acres, of the tocopied section of involve	and proposed area for land oit will be land applied, pro he land application area. red 7.5' topographic sheet.	application (unless engineered plans inc vide water volume, include dimensions (cluding this info have been (L, W, D) of the pit, and dimensions
nch: os(s) of road, location, pit vided). If water from the p W), and area in acres, of the	and proposed area for land oit will be land applied, pro he land application area.	application (unless engineered plans inc vide water volume, include dimensions (cluding this info have been
nch: os(s) of road, location, pit vided). If water from the p W), and area in acres, of the tocopied section of involv Approved by:	and proposed area for land oit will be land applied, pro he land application area. red 7.5' topographic sheet.	application (unless engineered plans inc vide water volume, include dimensions (cluding this info have been (L, W, D) of the pit, and dimensions



WW-9- GPP Rev. 5/16

		Page	of 2	
API Number	17 -	005	- 00860	
Operator's We	II No	. 48		

STATE OF WEST VIRGINIA DEPARTMENT OF ENVIRONMENTAL PROTECTION OFFICE OF OIL AND GAS GROUNDWATER PROTECTION PLAN

Operator Name: Panther Creek Mining, LLC	
Watershed (HUC 10): Joes Creek of Big Coal River Quad: Sylvester	
Farm Name: LaFollette	
 List the procedures used for the treatment and discharge of fluids. Include a list of all operations that could contaminate the groundwater. 	e
Re-drilling of plugged liquid injection well (in order to re-plug to 101c standards to mine through the well). Water used during re-drilling is pumped through a pipe and discharged into a lined pit. The pit is designed to hold approximately 150% of the anticipated drilling water. The pit contents (drilling water and cuttings) in the pit will be allowed to solidify and any remaining water will be sampled by a certified lab before the pit is reclaimed. The only water anticipated to be discharged to the pit is the drilling water. Brine water is not expected to be encountered while re-drilling and plugging the well. Water discharged into the pit may be used to mix the cement for re-plugging the well.	
2. Describe procedures and equipment used to protect groundwater quality from the list of potential contaminant sources above	e.
Water used during re-drilling is pumped through a pipe and discharged into a lined pit. The pit is designed to hold approximately 150% of the anticipated drilling water. The pit contents (drilling water and cuttings) in the pit will be allowed to solidify and any remaining water will be sampled by a certified lab before the pit is reclaimed. Straw bales, oil absorption pads, and silt fencing will be available on the mine property in case of spills or contaminations.	
 List the closest water body, distance to closest water body, and distance from closest Well Head Protection Area to the discharge area. 	е
The closest body of water is Joes Creek located approximately 1,100 ft. away from the well site and anticipated pit.	
Othee of Other of Oth	Sil sud Osa
Sign	o 2317
4. Summarize all activities at your facility that are already regulated for groundwater protection. WE Environment	epartment of rental Protection
Mining operations - storage tanks regulated under two GPP plans.	
	Ole

5. Discuss any existing groundwater quality data for your facility or an adjacent property.



WW-9- GPP Rev. 5/16 Page of 2

API Number 47 - 005 - 00860

Operator's Well No. 48

None for Joes Creek watershed. Adjacent watersheds are sampled bimonthly for the mining operations. The results of the bimonthly samplings are submitted to the WV DEP.	

6. Provide a statement that no waste material will be used for deicing or fill material on the property.

No waste material will be used for deicing or for fill material.

Describe the groundwater protection instruction and training to be provided to the employees. Job procedures shall
provide direction on how to prevent groundwater contamination.

Each employee and contractor involved in re-plugging the well will be trained on the proper environmental procedures of the job. The pit and area around the pit will be visually examined daily for leaks and tears. If a leak or tear is observed, discharge to the pit will cease until proper repairs can be made to the pit or liner. Drilling equipment will be inspected each day before work begins to ensure there are no fluid leaks. Straw bales, oil absorption pads, and silt fencing will be available on the mine property in case of spills. Any contaminated materials will be properly disposed of in specially marked containers. If there is any remaining water in the pit once plugging is complete, it will be analyzed by a lab before the pit is reclaimed.

RECEIVED Office of Oil and Gas

SEP 1 8 2017

8. Provide provisions and frequency for inspections of all GPP elements and equipment.

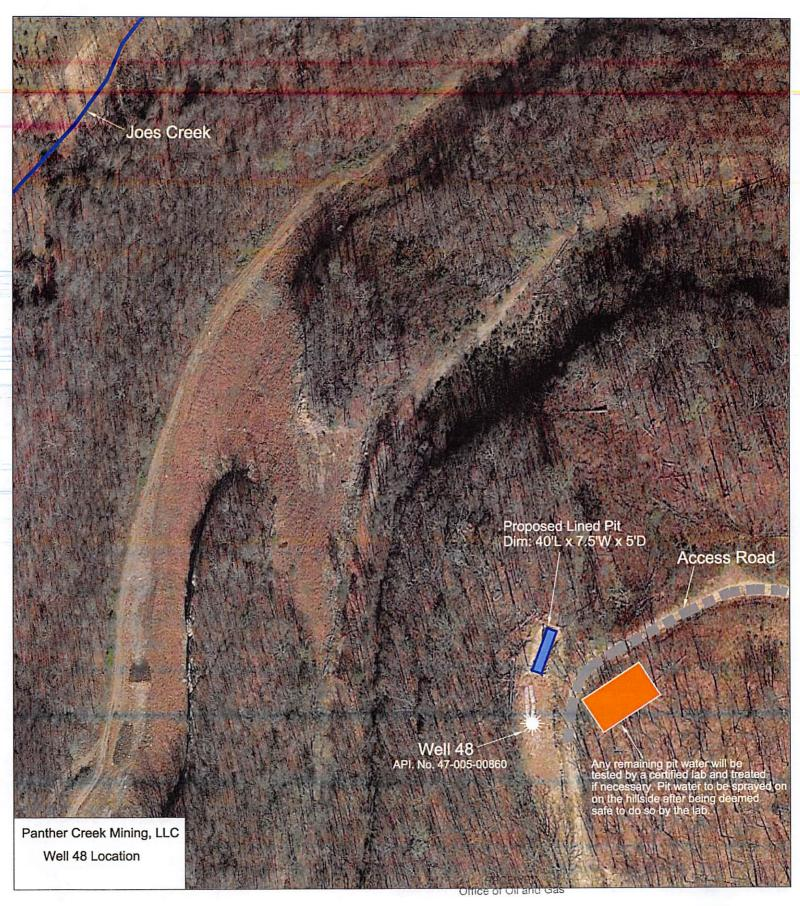
WV Department of Environmental Protection

The pit and area around the pit will be visually examined daily for leaks and tears. If a leak or tear is observed, discharge to the pit will cease until proper repairs can be made to the pit or liner. Drilling equipment will be inspected each day before work begins to ensure there are no fluid leaks. Straw bales, oil absorption pads, and silt fencing will be available on the mine property in case of spills. Any contaminated materials will be properly disposed of in specially marked containers. If there is any remaining water in the pit once plugging is complete, it will be analyzed by a lab before the pit is reclaimed.

Signature:

Date:

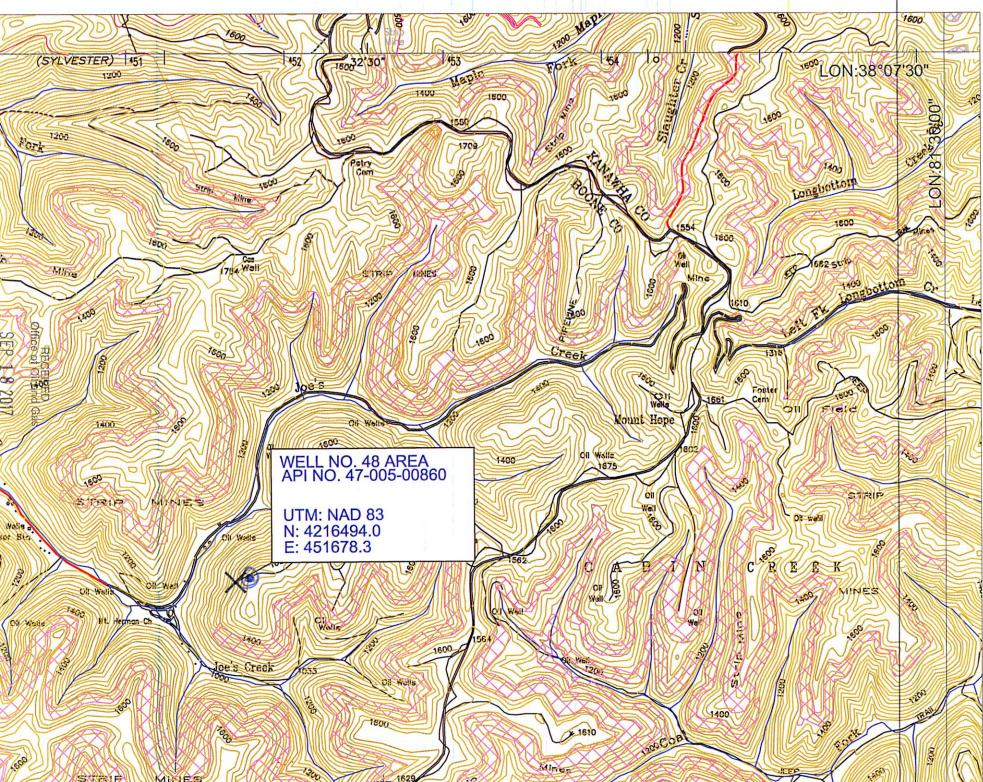
de



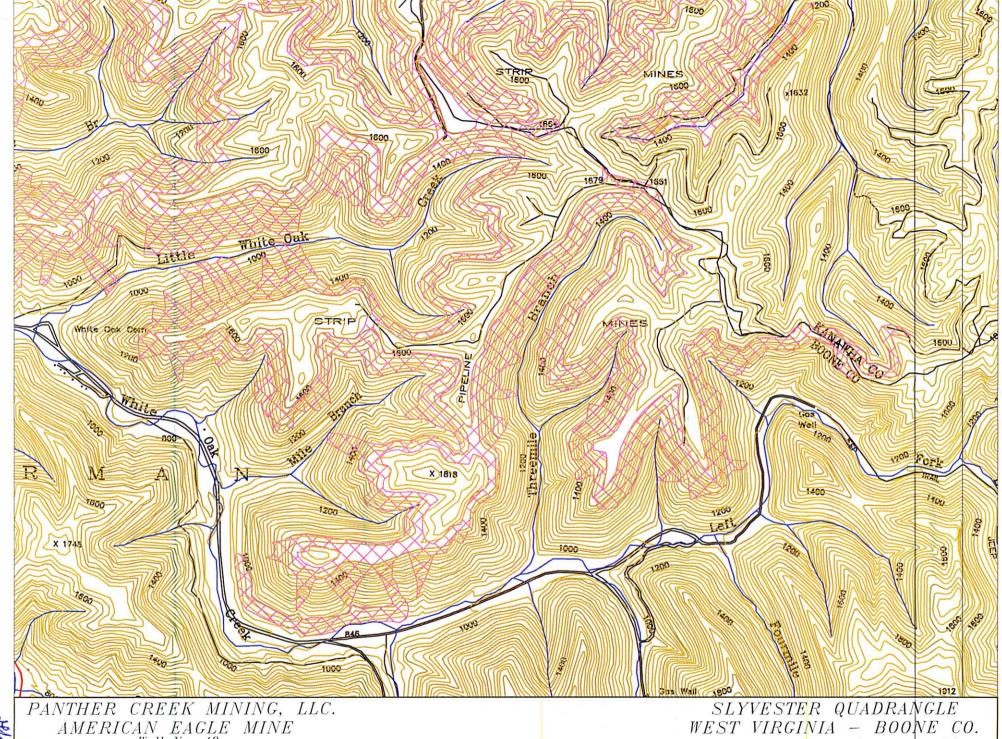
SEP 18 2017

WV Department of Environmental Protection





2008606





AMERICAN EAGLE MINE Well No. 48 API No. 47-005-00860 Scale: 1"=2000'

7.5 MINUTE SERIES (TOPOGRAPHIC)



West Virginia Department of Environmental Protection Office of Oil and Gas WELL LOCATION FORM: GPS

API: <u>47-005-00860</u> WELL NO.	: 48		
FARM NAME: LaFollette			
RESPONSIBLE PARTY NAME:	Gary E. Acord		
COUNTY: Boone	DISTRICT:	Sherman	
QUADRANGLE: Sylves	ter		
SURFACE OWNER: LaFol	lette		
ROYALTY OWNER: LaFol	lette		
UTM GPS NORTHING: 42164	94.0 meters (NAD-	83)	
UTM GPS EASTING: 451678.3	meters (NAD-83)	GPS ELEVATIO	N: 493 m. (1617)
The Responsible Party named above has che plat for a plugging permit or assigned API necoordinates that do not meet the following results 1. Datum: NAD 1983, Zone: 17 North, 6	umber on the above well equirements:	1. The Office of Oil and	Gas will not accept GPS
meters.	Loordinate Offits, meters	s, Attitude. Height above	
2. Accuracy to Datum – 3.05 meters			RECEIVED Office of Oil and Gas
3. Data Collection Method:	1 D'CC 1		SEP 1 8 2017
Survey grade GPS: Post Processed Real-Time D			
Mapping Grade GPS X : Post Pr			WV Department of Environmental Protecti
	ifferential		
4. Letter size copy of the topography I the undersigned, hereby certify this da information required by law and the reg	ta is correct to the best of	of my knowledge and be	
Signature Signature	ENGINEET Title	2 9	-06-17 Date