

west virginia department of environmental protection

Office of Oil and Gas 601 57th Street, S.E. Charleston, WV 25304 (304) 926-0450 fax: (304) 926-0452 Jim Justice , Governor Austin Caperton , Cabinet Secretary www.dep.wv.gov

Tuesday, September 26, 2017 WELL WORK PERMIT Vertical / Plugging

PANTHER CREEK MINING, LLC 3228 SUMMIT SQUARE PLACE SUITE 180 LEXINGTON, KY 40509

Re:

Permit approval for 233 47-005-01588-00-00

This well work permit is evidence of permission granted to perform the specified well work at the location described on the attached pages and located on the attached plat, subject to the provisions of Chapter 22 of the West Virginia Code of 1931, as amended, and all rules and regulations promulgated thereunder, and to any additional specific conditions and provisions outlined in the pages attached hereto. Notification shall be given by the operator to the Oil and Gas Inspector at least 24 hours prior to the construction of roads, locations, and/or pits for any permitted work. In addition, the well operator shall notify the same inspector 24 hours before any actual well work is commenced and prior to running and cementing casing. Spills or emergency discharges must be promptly reported by the operator to 1-800-642-3074 and to the Oil and Gas Inspector.

Please be advised that form WR-35, Well Operators Report of Well Work is to be submitted to this office within 90 days of completion of permitted well work, as should form WR-34 Discharge Monitoring Report within 30 days of discharge of pits, if applicable. Failure to abide by all statutory and regulatory provisions governing all duties and operations hereunder may result in suspension or revocation of this permit and, in addition, may result in civil and/or criminal penalties being imposed upon the operators.

Per 35 CSR 4-5.2.g this permit will expire in two (2) years from the issue date unless permitted well work is commenced. If there are any questions, please feel free to contact me at (304) 926-0450.

James A. Martin

Chief

Operator's Well Number: 233

Farm Name: SHONK LAND COMPANY

U.S. WELL NUMBER: 47-005-01588-00-00

Vertical / Plugging

Date Issued: 9/26/2017

Promoting a healthy environment.

T

PERMIT CONDITIONS

West Virginia Code §22-6-11 allows the Office of Oil and Gas to place specific conditions upon this permit. Permit conditions have the same effect as law. Failure to adhere to the specified permit conditions may result in enforcement action.

CONDITIONS

- 1. All pits must be lined with a minimum of 20 mil thickness synthetic liner.
- 2. In the event of an accident or explosion causing loss of life or serious personal injury in or about the well or while working on the well, the well operator or its contractor shall give notice, stating the particulars of the accident or explosion, to the oil and gas inspector and the Chief within twenty-four (24) hours.
- 3. Well work activities shall not constitute a hazard to the safety of persons.

WW-4B Rev. 2/01 1) Date <u>Sep. 6, 2017</u>
2) Operator's
Well No. <u>233</u>
3) API Well No. <u>47-005-01588</u>

STATE OF WEST VIRGINIA DEPARTMENT OF ENVIRONMENTAL PROTECTION OFFICE OF OIL AND GAS

APPLICATION FOR A PERMIT TO PLUG AND ABANDON
4) Well Type: Oil X / Gas / Liquid injection / Waste disposal / (If "Gas, Production or Underground storage) Deep / Shallow
5) Location: Elevation 1,293' Watershed: Joe's Creek District Sherman County Boone Quadrangle Sylvester
6) Well Operator Panther Creek Mining, LLC 7) Designated Agent Gary E. Acord Address 3228 Summit Square Place, Suite 180 Address Lexington, KY 40509 Dawes, WV 25054
8) Oil and Gas Inspector to be notified 9) Plugging Contractor Name Gary Kennedy Name CJ's Well Service Address 252 Circle Ave. Address 1013 Cydney Circle Rainelle, WV 25962 Oakwood, VA 24631
10) Work Order: The work order for the manner of plugging this well is as follows: See attached plugging prognosis
ALWAYS USE EXTREME CAUTION WHEN DRILLING OUT PLUG AS THERE MAY BE HIGH, PRESS BUILT UP UNDERNEATH
Notification must be given to the district oil and gas inspector 24 hours before permitted work can commence.
Work order approved by inspector Why Keury RECEIVED Office of Oil and Gas SEP - 8 2017 WV Department of Environmental Protection 09/29/2017

WW-4B Rev. 2/01

1)Date <u>Sep. 6, 2017</u> 2)Operator's Well No. 233 3)API Well No. 47-005-01588

STATE OF WEST VIRGINIA DEPARTMENT OF ENVIRONMENTAL PROTECTION OFFICE OF OIL AND GAS

APPLICATION FOR A PERMIT TO PLUG AND ABANDON

4) Well Type: Oil X / Gas / Liquid injection / Waste disposal / (If "Gas, Production or Underground storage) Deep / Shallow
5) Location: Elevation 1,293' Watershed: Joe's Creek District Sherman County Boone Quadrangle Sylvester
6) Well Operator Panther Creek Mining, LLC 7) Designated Agent Gary E. Acord 3228 Summit Square Place, Suite 180 Address Lexington, KY 40509 Dawes, WV 25054
8) Oil and Gas Inspector to be notified 9) Plugging Contractor Name Gary Kennedy Name CJ's Well Service Address 252 Circle Ave. Address 1013 Cydney Circle Rainelle, WV 25962 Oakwood, VA 24631
10) Work Order: The work order for the manner of plugging this well is as follows: See attached plugging prognosis & MSHA 101C Exemption Total remaining 10" casing - 800 ft. (from 0' depth to 800' depth) Total remaining 8" casing - 1592 ft. (from 68' depth to 1660' depth) Total remaining 7" casing - 807 ft. (from 1551' depth to 2358' depth) Total remaining 23/8" casing - 582 ft. (from 2414' depth to 2996' depth)
Notification must be given to the district oil and gas inspector 24 hours before
permitted work can commence.
Work order approved by inspector OK BY PHOVE CAN KENNON REGEIVED Office of Oil and Gas
CED 9 5 2017

SEP 20 ZUIT

PLUGGING PROGNOSIS

Well #233 API# 47-005-01588 Sherman District, Boone County

RECEIVED
Office of Oil and Gas

SEP 2 5 2017

WV Department of Environmental Protection

Current Status

Elevation: _1,293'____

Total Depth: 3,041' per drilling record

Active: No Plugged: Yes

Lowest mineable coal seam between 788' – 792' Highest mineable coal seam between 180' – 184'

Mineable coal seam are ≥ 20 inches or currently being mined

Procedure for Plugging

- 1) Notify state inspector, Gary Kennedy, @ 304-382-8402, before starting.
- 2) Cleanout hole to at least 200 ft. below the lowest mineable seam of coal. Clean out to 992 ft.
- 3) Perforate casing (if Applicable) to 101C standards from 200 ft. below to 100 ft. above the Eagle Coal seam
- 4) Set a 327 ft. expanding cement plug from 992 ft. to 665 ft. Continue with expanding cement plugs to the surface since the highest mineable coal seam top is at 180 ft.
- 5) Cement will be set to the surface.
- 6) Depending on site conditions, plugging procedures may be modified after approval of the inspector.
- 7) All changes to the plugging procedures will be noted in the plugging affidavit.
- 8) Erect permanent monument with API number.
- 9) Reclaim the site and access road.

MSHA 101C EXEMPTION

FEDERAL MINE SAFETY AND HEALTH ADMINISTRATION 1100 Wilson Boulevard, Room 2352 Arlington, VA 22209-3939

IN THE MATTER OF SPEED MINING LLC, AMERICAN EAGLE MINE ¹)	PETITION FOR MODIFICATION
Petitioner	}	MSHA Docket No. M-2013-050-C
)	

CONSENT ORDER

Pursuant to 30 C.F.R. § 44.27, Panther Creek Mining LLC ("Panther Creek"), by its undersigned counsel, and the Solicitor for the Administrator of Coal Mine Safety, Mine Safety and Health Administration, hereby agree to a Consent Order resolving the above-referenced matter.

1) Pursuant to 30 U.S.C. § 101(c) and 30 C.F.R. Part 44, Panther Creek sought modification of 30 C.F.R. § 75.1700, which provides as follows:

Each operator of a coal mine shall take reasonable measures to locate oil and gas wells penetrating coal beds or any underground areas of a coal mine. When located, such operator shall establish and maintain barriers around such oil and gas wells in accordance with State laws and regulations, except that such barriers shall not be less than 300 feet in diameter, unless the Secretary or his authorized representative permits a lesser barrier consistent with the applicable State laws and regulations where such lesser barrier will be adequate to protect against hazards from such wells to the miners in such mine, or unless the Secretary or his authorized representative requires a greater barrier where the depth of the mine, other geologic conditions, or other factors warrant such a greater barrier.

2) In its Petition for Modification, Panther Creek alleged that, pursuant to 30 C.F.R. § 44.4(a)(1), its proposed method was an alternative method of achieving the result of the

¹ The American Eagle Mine at issue in this matter is no longer operated by Speed Mining LLC. Instead, it is now operated by Panther Creek Mining LLC. Accordingly, the petitioner herein shall be referred to as Panther Creek Mining LLC.

- standard which would at all times guarantee no less than the same measure of protection afforded by the standard.
- MSHA personnel conducted an investigation of the petition and filed a report of their findings and recommendations with the Administrator of Coal Mine Safety and Health.
- On July 31, 2015, MSHA issued a Proposed Decision and Order granting the Petition for Modification.
- Panther Creek disagreed with a number of conditions of the Petition for Modification and requested a hearing before a Department of Labor Administrative Law Judge pursuant to 30 C.F.R. § 44.14. The parties have entered into settlement discussions and negotiated this Consent Agreement. In accordance with 30 C.F.R. § 44.27(b), this Consent Agreement contains Consent Findings and a Consent Order disposing of the entire proceeding.

Consent Findings

- 6) In accordance with 30 C.F.R. § 44.27(b)(1), both MSHA and Panther Creek agree that the following Consent Order shall have the same effect as if made after a full hearing.
- 7) In accordance with 30 C.F.R. § 44.27(b)(2), both MSHA and Panther Creek agree that the record on which the following Consent Order is based consists of the petition and agreement and all other pertinent information as set forth in Section 44.27(b)(2).
- 8) In accordance with 30 C.F.R. § 44.27(b)(3), both MSHA and Panther Creek agree to waive any further procedural steps before the Administrative Law Judge and Assistant Secretary.
- 9) In accordance with 30 C.F.R. § 44.27(b)(4), both MSHA and Panther Creek agree to waive any right to challenge or contest the validity of the Consent Findings and Consent Order made in accordance with this Consent Agreement.
- Both MSHA and Panther Creek agree that the terms and conditions of the following Consent Order will at all times guarantee no less than the same measure of protection afforded by the existing standard under the conditions present at this particular mine.

Consent Order

Under the authority delegated by the Secretary of Labor to the Administrator for Coal mine Safety and Health and under § 811(c) and 30 C.F.R. Part 44, modification of the application of 30 C.F.R. § 75.1700 at the American Eagle Mine is hereby GRANTED as set forth below.

1. DISTRICT MANAGER APPROVAL REQUIRED

- a. A safety barrier of 300 feet in diameter (150 feet between any mined area and a well) shall be maintained around all oil and gas wells (defined herein to include all active, inactive, abandoned, shut-in, previously plugged wells, water injection wells, and carbon dioxide sequestration wells) until approval to proceed with mining has been obtained from the district manager. Wells that were drilled into potential oil or gas producing formations that did not produce commercial quantities of either gas or oil (exploratory wells, wildcat wells or dry holes) are classified as oil or gas wells by MSHA.
- b. Prior to mining within the safety barrier around any well that the mine plans to intersect, the mine operator shall provide to the district manager a sworn affidavit or declaration executed by a company official stating that all mandatory procedures for cleaning out, preparing, and plugging each gas or oil well have been completed as described by the terms and conditions of this order. The affidavit or declaration must be accompanied by all logs described in subparagraphs 2(a)(2) and 2(a)(3) below and any other records described in those subparagraphs which the district manager may request. The district manager will review the affidavit or declaration, the logs and any other records that have been requested, and may inspect the well itself, and will then determine if the operator has complied with the procedures for cleaning out, preparing and plugging each well as described by the terms and conditions of this Order.

If the district manager determines that the procedures have been complied with, he will provide his approval, and the mine operator may then mine within the safety barrier of the well, subject to the terms of this Order.

If well intersection is not planned, the mine operator may request a permit to reduce the 300 foot diameter of the safety barrier but to not intersect the well. The district manager may require documents and information that help quantify the accuracy of the location of the well in respect to the mine maps and mining projections. This information may include survey closure data, down-hole well deviation logs, historical well intersection location data and any additional data required by the district manager. If the district manager determines that the proposed barrier reduction is reasonable, he will provide his approval, and the mine operator may then mine within the safety barrier of the well.

c. The terms and conditions of this Order apply to all types of underground coal mining.

2. MANDATORY PROCEDURES FOR CLEANING OUT, PREPARING, PLUGGING, AND REPLUGGING OIL OR GAS WELLS

- a. <u>MANDATORY PROCEDURES FOR CLEANING OUT AND PREPARING VERTICAL OIL AND GAS WELLS PRIOR TO PLUGGING OR REPLUGGING</u>
 - (1) If the total depth of the well is less than 4,000 feet, the operator shall completely clean out the well from the surface to at least 200 feet below the base of the lowest mineable coal seam, unless the district manager requires cleaning to a greater depth based on his judgment as to what is required due to the geological strata, or due to the pressure within the well (the operator shall provide the district manager with all information it possesses concerning the geological nature of the strata and the pressure of the well). If the total depth of the well is 4,000 feet, or greater, the operator shall completely clean out the well from the surface to at least 400 feet below the base of the lowest mineable coal seam. The operator shall remove all material from the entire diameter of the well, wall to wall.
 - The operator shall prepare down-hole logs for each well. They shall consist of a caliper survey and log(s) suitable for determining the top, bottom, and thickness of all coal seams and potential hydrocarbon producing strata and the location for a bridge plug. The district manager may approve the use of a down-hole camera survey in lieu of down-hole logs. In addition, a journal shall be maintained describing the depth of each material encountered, the nature of each material encountered; bit size and type used to drill each portion of the hole; length and type of each material used to plug the well; length of casing(s) removed, perforated or ripped or left in place, any sections where casing was cut or milled; and other pertinent information concerning cleaning and sealing the well. Coal seam depth will be based on an e-log survey completed at the time of the well plugging. This e-log information is used for determining the coal seam depth and the depths of the perforations or rips in the casing from the surface reference point. Invoices, work-orders, and other records relating to all work on the well shall be maintained as part of this journal and provided to MSHA upon request.
 - (3) When cleaning out the well as provided for in subparagraph (a)(1), the operator shall make a diligent effort to remove all of the casing in the well. If it is not possible to remove all of the casing, the operator must take appropriate steps to ensure that the annulus between the casing and between the casings and the well walls are filled with expanding (minimum 0.5% expansion upon setting) cement and contain no voids. If the casing cannot be removed, it must be cut, milled, perforated or ripped at all mineable coal seam levels to facilitate the removal of any remaining casing in the coal seam by the mining equipment. Any casing which remains shall be perforated or ripped to permit the injection of cement into voids within and around the well. The operator shall ensure that work

performed prior to the date of this order to perforate or rip all casing remaining at mineable coal seam levels is consistent with either Appendix A or Appendix B (attached). All work performed after the date of this order to perforate or rip all casing remaining at mineable coal seam levels shall be consistent with Appendix A. Perforations or rips consistent with Appendix A or Appendix B, as applicable by the date of this order, are required at least every 50 feet from 200 feet (400 feet if the total well depth is 4,000 feet or greater) below the base of the lowest mineable coal seam up to 100 feet above the uppermost mineable coal seam.

If the operator, using a casing bond log, can demonstrate to the satisfaction of the district manager that all annuli in the well are already adequately sealed with cement, then the operator will not be required to perforate or rip the casing for that particular well. When multiple casing and tubing strings are present in the coal horizon(s), any casing which remains shall be ripped or perforated and filled with expanding cement as indicated above. An acceptable casing bond log for each casing and tubing string is needed if used in lieu of ripping or perforating multiple strings.

- (4) If the district manager concludes that the completely cleaned-out well is emitting excessive amounts of gas, the operator must place a mechanical bridge plug in the well. It must be placed in a competent stratum at least 200 feet (400 feet if the total well depth is 4,000 feet or greater) below the base of the lowest mineable coal seam, but above the top of the uppermost hydrocarbon-producing stratum, unless the district manager requires a greater distance based on his judgment that it is required due to the geological strata, or due to the pressure within the well (the operator shall provide the district manager with all information it possesses concerning the geological nature of the strata and the pressure of the well). If it is not possible to set a mechanical bridge plug, an appropriately sized packer may be used.
- (5) If the upper-most hydrocarbon-producing stratum is within 300 feet of the base of the lowest mineable coal seam, the operator shall properly place mechanical bridge plugs as described in subparagraph (a)(4) to isolate the hydrocarbon producing stratum from the expanding cement plug. Nevertheless, the operator shall place a minimum of 200 feet (400 feet if the total well depth is 4,000 feet or greater) of expanding cement below the lowest mineable coal seam, unless the district manager requires a greater distance based on his judgment that it is required due to the geological strata, or due to the pressure within the well.

b. MANDATORY PROCEDURES FOR PLUGGING OR REPLUGGING OIL OR GAS WELLS TO THE SURFACE

After completely cleaning out the well as specified in paragraph 2(a) above, the following procedures shall be used to plug or replug wells:

(1) The operator shall pump expanding cement slurry down the well to form a plug which runs from at least 200 feet (400 feet if the total well depth is 4,000 feet or greater) below the base of the lowest mineable coal seam (or lower if required by the district manager based on his judgment that a lower depth is required due to the geological strata, or due to the pressure within the well) to the surface. The expanding cement will be placed in the well under a pressure of at least 200 pounds per square inch.

Portland cement or a lightweight cement mixture may be used to fill the area from 100 feet above the top of the uppermost mineable coal seam (or higher if required by the district manager based on his judgment that a higher distance is required due to the geological strata, or due to the pressure within the well) to the surface.

(2) The operator shall embed steel turnings or other small magnetic particles in the top of the cement near the surface to serve as a permanent magnetic monument of the well. In the alternative, a 4-inch or larger casing, set in cement, shall extend at least 36 inches above the ground level with the API well number engraved or welded on the casing. When the hole cannot be marked with a physical monument (i.e. prime farmland), high-resolution GPS coordinates (one-half meter resolution) are required.

c. MANDATORY PROCEDURES FOR PLUGGING OR REPLUGGING OIL AND GAS WELLS FOR USE AS DEGASIFICATION WELLS

After completely cleaning out the well as specified in paragraph 2(a) above, the following procedures shall be utilized when plugging or replugging wells that are to be used as degasification wells:

- (1) The operator shall set a cement plug in the well by pumping an expanding cement slurry down the tubing to provide at least 200 feet (400 feet if the total well depth is 4,000 feet or greater) of expanding cement below the lowest mineable coal seam, unless the district manager requires a greater depth based on his judgment that a greater depth is required due to the geological strata, or due to the pressure within the well. The expanding cement will be placed in the well under a pressure of at least 200 pounds per square inch. The top of the expanding cement shall extend at least 50 feet above the top of the coal seam being mined, unless the district manager requires a greater distance based on his judgment that a greater distance is required due to the geological strata, or due to the pressure within the well.
- (2) The operator shall securely grout into the bedrock of the upper portion of the degasification well a suitable casing in order to protect it. The remainder of this well may be cased or uncased.

- (3) The operator shall fit the top of the degasification casing with a wellhead equipped as required by the district manager in the approved ventilation plan.
- (4) Such equipment may include check valves, shut-in valves, sampling ports, flame arrestor equipment, and security fencing.
- (5) Operation of the degasification well shall be addressed in the approved ventilation plan. This may include periodic tests of methane levels and limits on the minimum methane concentrations that may be extracted.
- (6) After the area of the coal mine that is degassed by a well is sealed or the coal mine is abandoned, the operator must plug all degas wells using the following procedures:
 - (i) The operator shall insert a tube to the bottom of the well or, if not possible, to within 100 feet above the coal seam being mined. Any blockage must be removed to ensure that the tube can be inserted to this depth.
 - (ii) The operator shall set a cement plug in the well by pumping Portland cement or a lightweight cement mixture down the tubing until the well is filled to the surface.
 - (iii) The operator shall embed steel turnings or other small magnetic particles in the top of the cement near the surface to serve as a permanent magnetic monument of the well. In the alternative, a 4-inch or larger casing, set in cement, shall extend at least 36 inches above the ground level with the API well number engraved or welded on the casing.
- d. <u>MANDATORY ALTERNATIVE PROCEDURES FOR PREPARING AND PLUGGING OR REPLUGGING OIL OR GAS WELLS</u>

The following provisions apply to all wells which the operator determines, and the MSHA district manager agrees, cannot be completely cleaned out due to damage to the well caused by subsidence, caving or other factors.

- (1) The operator shall drill a hole adjacent and parallel to the well, to a depth of at least 200 feet (400 feet if the total well depth is 4,000 feet or greater) below the lowest mineable coal seam, unless the district manager requires a greater depth based on his judgment that a greater depth is required due to the geological strata, or due to the pressure within the well.
- (2) The operator shall use a geophysical sensing device to locate any casing which may remain in the well.

- (3) If the well contains casing(s), the operator shall drill into the well from the parallel hole. All casings shall be perforated or ripped to permit the injection of cement into voids within and around the well. The operator shall ensure that work performed prior to the date of this order to perforate or rip all casing remaining at mineable coal seam levels is consistent with either Appendix A or Appendix B (attached). All work performed after the date of this order to perforate or rip all casing remaining at mineable coal seam levels shall be consistent with Appendix A. Perforations or rips consistent with Appendix A or Appendix B, as applicable by the date of this order, are required at least every 50 feet from at least 200 feet (400 feet if the total well depth is 4,000 feet or greater) below the base of the lowest mineable coal seam up to 100 feet above the seam being mined, unless the district manager requires a greater distance based on his judgment that a greater distance is required due to the geological strata, or due to the pressure within the well. The operator shall fill the annulus between the casings and between the casings and the well wall with expanding (minimum 0.5% expansion upon setting) cement, and shall ensure that these areas contain no voids. If the operator, using a casing bond log, can demonstrate to the satisfaction of the district manager that the annulus of the well is adequately sealed with cement, then the operator will not be required to perforate or rip the casing for that particular well, or fill these areas with cement. When multiple casing and tubing strings are present in the coal horizon(s), any casing which remains shall be ripped or perforated and filled with expanding cement as indicated above. An acceptable casing bond log for each casing and tubing string is needed if used in lieu of ripping or perforating multiple strings.
- (4) Where the operator determines, and the district manager agrees, that there is insufficient casing in the well to allow the method outlined in subparagraph (d)(3) to be used, then the operator shall use a horizontal hydraulic fracturing technique to intercept the original well. From at least 200 feet (400 feet if the total well depth is 4,000 feet or greater) below the base of the lowest mineable coal seam to a point at least 50 feet above the seam being mined, the operator shall fracture in at least six places at intervals to be agreed upon by the operator and the district manager after considering the geological strata and the pressure within the well. The operator shall then pump expanding cement into the fractured well in sufficient quantities and in a manner which fills all intercepted voids.
- (5) The operator shall prepare down-hole logs for each well. They shall consist of a caliper survey and log(s) suitable for determining the top, bottom, and thickness of all coal seams and potential hydrocarbon producing strata and the location for the bridge plug. The operator may obtain logs from the adjacent hole rather than the well if the condition of the well makes its impractical to insert the equipment necessary to obtain the log. The district manager may approve the use of a down-hole camera survey in lieu of down-hole logs if in his judgment such logs would not be suitable for obtaining the above-listed data or are

impractical to obtain due to the condition of the drill hole. A journal shall be maintained describing the depth of each material encountered, the nature of each material encountered; bit size and type used to drill each portion of the hole; length and type of each material used to plug the well; length of casing(s) removed, perforated or ripped or left in place; and other pertinent information concerning sealing the well. Invoices, work-orders, and other records relating to all work on the well shall be maintained as part of this journal and provided to MSHA upon request.

(6) After the operator has plugged the well as described in subparagraphs (d)(3) and/or (d)(4), the operator shall plug the adjacent hole, from the bottom to the surface, with Portland cement or a lightweight cement mixture. The operator shall embed steel turnings or other small magnetic particles in the top of the cement near the surface to serve as a permanent magnetic monument of the well. In the alternative, a 4-inch or larger casing, set in cement, shall extend at least 36 inches above the ground level.

A combination of the methods outlined in subparagraphs (d)(3) and (d)(4) may have to be used in a single well, depending upon the conditions of the hole and the presences of casings. The operator and the district manager should discuss the nature of each hole. The district manager may require that more than one method be utilized. The mine operator may submit an alternative plan to the district manager for approval to use different methods to address wells that cannot be completely cleaned out.

The district manager may require additional documentation and certification by a registered petroleum engineer to support the proposed alternative methods.

3. MANDATORY PROCEDURES WHEN MINING WITHIN 100-FOOT DIAMETER BARRIER AROUND WELL.

- a. A representative of the operator, a representative of the miners, the appropriate State agency, or the MSHA district manager may request that a conference be conducted prior to intersecting any plugged or replugged well. Upon receipt of any such request, the district manager shall schedule such a conference. The party requesting the conference shall notify all other parties listed above within a reasonable time prior to the conference to provide opportunity for participation. The purpose of the conference shall be to review, evaluate, and accommodate any abnormal or unusual circumstance(s) related to the condition of the well or surrounding strata when such conditions are encountered.
- b. The operator shall intersect a well on a shift approved by the district manager. The operator shall notify the district manager and the miners' representative in sufficient time prior to intersecting a well in order to provide an opportunity to have the representatives present.


- c. When using continuous mining methods, the operator shall install drivage sights at the last open crosscut near the place to be mined to ensure intersection of the well. The drivage sites shall not be more than 50 feet from the well. When using the longwall-mining methods, distance markers shall be installed on 5-foot centers for a distance of 50 feet in advance of the well in the headgate entry and in the tailgate entry.
- d. The operator shall ensure that fire-fighting equipment including fire extinguishers, rock dust, and sufficient fire hose to reach the working face area of the well intersection (when either the conventional or continuous mining method is used) is available and operable during all well intersections. The fire hose shall be located in the last open crosscut of the entry or room. The operator shall maintain the water line to the belt conveyor tailpiece along with a sufficient amount of fire hose to reach the farthest point of penetration on the section. When the longwall mining method is used, a hose to the longwall water supply is sufficient.
- e. The operator shall ensure that sufficient supplies of roof support and ventilation materials shall be available and located at the last open crosscut. In addition, emergency plugs and suitable sealing materials shall be available in the immediate area of the well intersection.
- f. On the shift prior to intersecting the well, the operator shall service all equipment and check it for permissibility. Water sprays, water pressures and water flow rates used for dust and spark suppression shall be examined and any deficiencies corrected.
- g. The operator shall calibrate the methane monitor(s) on the longwall, continuous mining machine, or cutting machine and loading machine on the shift prior to intersecting the well.
- h. When mining is in progress, the operator shall perform tests for methane with a handheld methane detector at least every 10 minutes from the time that mining with the continuous mining machine or longwall face is within 30 feet of the well until the well is intersected. During the actual cutting process, no individual shall be allowed on the return side until the well intersection has been completed, and the area has been examined and declared safe. All workplace examinations on the return side of the shearer will be conducted while the shearer is idle.
- i. When using continuous or conventional mining methods, the working place shall be free from accumulations of coal dust and coal spillages, and rock dust shall be placed on the roof, rib, and floor to within 20 feet of the face when intersecting the well. On longwall sections, rock dusting shall be conducted and placed on the roof, rib, and floor up to both the headgate and tailgate gob.
- j. When the well is intersected, the operator shall de-energize all equipment, and thoroughly examine and determine the area is safe before mining is resumed.

- k. After a well has been intersected and the working place determined to be safe, mining shall continue inby the well a sufficient distance to permit adequate ventilation around the area of the well.
- If the casing is cut or milled at the coal seam level, the use of torches should not be necessary. However, in rare instances, torches may be used for inadequately or inaccurately cut or milled casings.
 - No open flame shall be permitted in the area until adequate ventilation has been established around the well bore and methane levels of less than 1.0% are present in all areas that will be exposed to flames and sparks from the torch. The operator shall apply a thick layer of rock dust to the roof, face, floor, ribs and any exposed coal within 20 feet of the casing prior to the use of torches.
- m. Non-sparking (brass) tools will be located on the working section and will be used to expose and examine cased wells.
- n. No person shall be permitted in the area of the well intersection except those actually engaged in the operation, including company personnel, representatives of the miners, personnel from MSHA, and personnel from the appropriate State agency.
- o. The operator shall alert all personnel in the mine to the planned intersection of the well prior to their going underground if the planned intersection is to occur during their shift. This warning shall be repeated for all shifts until the well has been mined through.
 - p. The well intersection shall be under the direct supervision of a certified individual. Instructions concerning the well intersection shall be issued only by the certified individual in charge.
 - q. The provisions of this Order do not impair the authority of representatives of MSHA to interrupt or halt the well intersection, and to issue a withdrawal order, when they deem it necessary for the safety of the miners. MSHA may order an interruption or cessation of the well intersection and/or a withdrawal of personnel by issuing either a verbal or a written order to that effect to a representative of the operator, which order shall include the basis for the order. Operations in the affected area of the mine may not resume until a representative of MSHA permits resumption. The mine operator and miners shall comply with verbal or written MSHA orders immediately. All verbal orders shall be committed to writing within a reasonable time as conditions permit.
 - r. A copy of this Order shall be maintained at the mine and be available to the miners.
 - s. Within 30 days after this Order becomes final, the operator shall submit proposed revisions for its approved 30 CFR Part 48 training plan to the district manager. These proposed revisions shall include initial and refresher training regarding compliance with the terms and conditions stated in the Order. The operator shall provide all

miners involved in the well intersection with training regarding the requirements of this Order prior to mining within 150 feet of the next well intended to be mined through.

- t. The responsible person required under 30 CF.R. § 75.1501 is responsible for well intersection emergencies. The well intersection procedures should be reviewed by the responsible person prior to any planned intersection.
- u. Within 30 days after this Order becomes final, the operator shall submit proposed revisions for its approved mine emergency evacuation and firefighting program of instruction required under 30 C.F.R. § 75.1502. The operator will revise the program of instruction to include the hazards and evacuation procedures to be used for well intersections. All underground miners will be trained in this revised plan within 30 days of submittal.

22-Jan-94 STATE OF WEST VIRGINIA MOV 1 8 1994 DIVISION OF ENVIRONMENTAL PROTECTION SECTION OF OIL AND GAS **Permitting** AFFIDAVIT OF PLUGGING AND FILLING WELL Office of Ol & Gas AFFIDAVIT SHOULD BE IN TRIPLICATE, one copy mailed to the Division, one copy to be retained by the Well Operator and the third copy (and extra copies if required) should be mailed to each coal operator at their respective addresses. Farm name: SHONK LAND COMPANY Operator Well No.: WCC #233 LOCATION: Elevation: 1,287.00 Quadrangle: SYLVESTER District: SHERMAN County: BOONE
Latitude: 13400 Feet South of 38 Deg. 7 Min. 30 Sec.
Longitude 11600 Feet West of 81 Deg. 30 Min. Sec. Well Type: OIL X GAS C J Services Rt. 2, Box 159 Company: Coal Operator Shonk Land Co. or Owner Hamlin, WV Agent: __ Jerry Holcomb Coal Operator or Owner Permit Issued: 01/24/94 AFFIDAVIT STATE OF WEST VIRGINIA, County of Boone 55: Charles White and Charles Ray first duly sworn according to law depose and say that they are experienced in the work of plugging and filling oil and gas wells and were employed by the above named well operator, and participated in the work of plugging and filling the above well, and Rick Campbell Oil and Gas Inspector representing the Director, say that said work was commenced on the commenced on the 23rd day of Sept. , 1994, the well was plugged and filled in the following manner: , 1994, and that TYPE FROM TO PIPE REMOVED LEFT Cement 2414 2214 2414 2 3/8" 582 Cement 1732 1632 1551 7" 807 Cement 1589 1592 1481 68: R" Cement Eagle applox 79% 832 720 Parf 7" a 16071 Cement 493 Porf 8" & 10" a 423 Cement 320 250 792 768 453 284 Camant 245 150 217-184-681 Coment 100 GEL BETWEEN ALL PLUGS Description of monument: 8" casing with API # Attached and that the work of plugging and filling said well was completed on the 29th day of 19 94. And furthur Sworn and e me this My commil REC Office of and Gogl and Gas Inspector:



WW-4A Revised 6-07 CK# 030324

1.) Date: 09/06/17

2.) Operator's Well Number

233

3.) API Well No.: 47-005-01588

STATE OF WEST VIRGINIA DEPARTMENT OF ENVIRONMENTAL PROTECTION, OFFICE OF OIL AND GAS NOTICE OF APPLICATION TO PLUG AND ABANDON A WELL

4) Surface Owner(s) to be served: (a) Name Shonk Land Company Address P.O. Box 969	5) (a) Coal Operator Name Panther Creek Mining, LLC Address 3228 Summit Square Place, Suite 180
Charleston, WV 25324 (b) NameAddress	Lexington, KY 40509 (b) Coal Owner(s) with Declaration Name Shonk Land Company Address P.O. Box 969
(c) Name	Name Address
6) Inspector Address Gary Kennedy 252 Circle Ave Rainelle, WV 25962	(c) Coal Lessee with Declaration Name Panther Creek Mining, LLC Address 3228 Summit Square Place, Suite 180
Telephone 304-382-8402	Lexington, KY 40509
documents:	ABOVE: You should have received this Form and the following bandon a Well on Form WW-4B, which sets out the parties involved in the work an
1 '1 11 11'4 141	

d describes the well its and the plugging work order; and

(2) The plat (surveyor's map) showing the well location on Form WW-6.

The reason you received these documents is that you have rights regarding the application which are summarized in the instructions on the reverses side. However, you are not required to take any action at all.

Take notice that under Chapter 22-6 of the West Virginia Code, the undersigned well operator proposes to file or has filed this Notice and Application and accompanying documents for a permit to plug and abandon a well with the Chief of the Office of Oil and Gas, West Virginia Department of Environmental Protection, with respect to the well at the location described on the attached Application and depicted on the attached Form WW-6. Copies of this Notice, the Application, and the plat have been mailed by registered or certified mail or delivered by hand to the person(s) named above (or by publication in certain circumstances) on or before the day of mailing or delivery to the Chief.

	Well Operator	Panther Cr	eek Mining	LLC		
	By:	Gary Acord	San	1Ello	Office of Oil and	Gas
	Its:	Agent			Office of Oll 2	047
	Address	P.O. Box 99)	_	CEP - 8 2	UII
	-	Dawes, WV	. 25054		WV Departm Environmental F	ent of
	Telephone	304-205-88	47		WV Departal F	protection
					Environ	
Subscribed and sworn bef	ore me this _	6	day of_<	September,	2017	
() essero Que		,	200000			
My Commission Expires _	2/14/20	522	STOTE Not	OFFICIAL SEA ary Public, State Of V	Vest Virginia	
			THE STATE OF THE S	Jessica Duernbe	rger (
Oil and Gas Privacy Notice				3691 Mill Creek F Charleston, WV 2	5311	
The Office of Oil and Gas processe	s vour nersonal in	formation such		ission Expires Febru		art

of our regulatory duties. Your personal information may be disclosed to other State agencies or third parties in the normal course of business or as needed to comply with statutory or regulatory requirements, including Freedom of Information Act requests. Our office will appropriately secure your personal information. If you have any questions about our use of your personal information, please contact DEP's Chief Privacy Officer at depprivacyoffier@wv.go

SURFACE OWNER WAIVER

Operator's Well Number

233	
400	

INSTRUCTIONS TO SURFACE OWNERS NAMED ON PAGE WW4-A

The well operator named on page WW-4A is applying for a permit from the State to plug and abandon a well. (Note: If the surface tract is owned by more than three persons, then these materials were served on you because your name appeared on the Sheriff's tax ticket on the land or because you actually occupy the surface tract. In either case, you may be the only owner who will actually receive these materials.) See Chapter 22 of the West Virginia Code. Well work permits are valid for 24 months. If you do not own any interest in the surface tract, please forward these materials to the true owner immediately if you know who it is. Also, please notify the well operator and the Office of Oil and Gas.

NOTE: YOU ARE NOT REQUIRED TO FILE ANY COMMENT. WHERE TO FILE COMMENTS AND OBTAIN ADDITIONAL INFORMATION:

Chief, Office of Oil and Gas
Department of Environmental Protection
601 57th St. SE
Charleston, WV 25304
(304) 926-0450

Time Limits and methods for filing comments. The law requires these materials to be served on or before the date the operator files his Application. You have FIVE (5) DAYS after the filing date to file your comments. Comments must be filed in person or received in the mail by the Chief's office by the time stated above. You may call the Chief's office to be sure of the date. Check with your postmaster to ensure adequate delivery time or to arrange special expedited handling. If you have been contacted by the well operator and you have signed a "voluntary statement of no objection" to the planned work described in these materials, then the permit may be issued at any time.

Comments must be in writing. Your comments must include your name, address and telephone number, the well operator's name and well number and the approximate location of the proposed well site including district and county from the application. You may add other documents, such as sketches, maps or photographs to support your comments.

The Chief has the power to deny or condition a well work permit based on comments on the following grounds:

- 1) The proposed well work will constitute a hazard to the safety of persons.
- 2) The soil erosion and sediment control plan is not adequate or effective;
- 3) Damage would occur to publicly owned lands or resources;
- 4) The proposed well work fails to protect fresh water sources or supplies;
- 5) The applicant has committed a substantial violation of a previous permit or a substantial violation of one or more of the rules promulgated under Chapter 22, and has failed to abate or seek review of the violation...".

If you want a copy of the permit as it is issued or a copy of the order denying the permit, you should request a copy from the Chief.

VOLUNTARY STATEMENT OF NO OBJECTION

I hereby state that I have read the instructions to surface owners and that I have received copies of a Notice and Application For A Permit To Plug And Abandon on Forms WW-4A and WW-4B, and a survey plat.

I further state that I have no objection to the planned work described in these materials, and I have no objection to the planned work described in these materials, and I have no objection to the planned work described in these materials.

I further state that I have no objection to the planned work described in these materials, and I have no objection to a permit being issued on those materials.

FOR EXECUTION BY A NATURAL PERSON CORPORATION,

Date ____ Name

Date

Signature

By

Date

RECEIVED G

SEP - 8 2017

woo/29/204c7on

WW-4B

API No. 47-005-01588
Farm Name Shonk Land Company
Well No. 233

INSTRUCTIONS TO COAL OPERATORS OWNERS AND LESSEE

The well operator named on the obverse side of WW-4 (B) is about to abandon the well described in the enclosed materials and will commence the work of plugging and abandoning said well on the date the inspector is notified. Which date shall not be less then five days after the day on which this notice and application so mailed is received, or in due course should be received by the Department of Environmental Protection Office of Oil & Gas.

This notice and application is given to you in order that your respective representatives may be present at the plugging and filling of said well. You are further notified that whether you are represented or not the operator will proceed to plug and fill said well in the manner required by Section 24, Article 6, Chapter 22 of the Code and given in detail on obverse side of this application.

NOTE: If you wish this well to be plugged according to 22-6-24(d) then as per Regulation 35CSR4-13.9 you must complete and return to this office on form OB-16 "Request by Coal Operator, Owner, or Lessee for plugging" prior to the issuance of this plugging permit.

	, WAIV	ER		
The undersigned coal operatorlocation has examined this proposed plu proposed to be done at this location, provid of the West Virg	ed, the well of	der. T	has complied	with all applicable requirements
Date: (())				Digital and Com

RECEIVED Office of Oil and Gas

SEP - 8 2017

WV Department of Environmental Protection WW-4B

API No. <u>47-005-01588</u>
Farm Name <u>Shonk Land Company</u>
Well No. <u>233</u>

INSTRUCTIONS TO COAL OPERATORS OWNERS AND LESSEE

The well operator named on the obverse side of WW-4 (B) is about to abandon the well described in the enclosed materials and will commence the work of plugging and abandoning said well on the date the inspector is notified. Which date shall not be less then five days after the day on which this notice and application so mailed is received, or in due course should be received by the Department of Environmental Protection Office of Oil & Gas.

This notice and application is given to you in order that your respective representatives may be present at the plugging and filling of said well. You are further notified that whether you are represented or not the operator will proceed to plug and fill said well in the manner required by Section 24, Article 6, Chapter 22 of the Code and given in detail on obverse side of this application.

NOTE: If you wish this well to be plugged according to 22-6-24(d) then as per Regulation 35CSR4-13.9 you must complete and return to this office on form OB-16 "Request by Coal Operator, Owner, or Lessee for plugging" prior to the issuance of this plugging permit.

The undersigned coal operator X / owner / lessee X / of the coal under this well location has examined this proposed plugging work order. The undersigned has no objection to the work proposed to be done at this location, provided, the well operator has complied with all applicable requirements of the West Virginia Code and the governing regulations. Date: 9/os/17 Panther Creek Mining, LLC By: 9/os/17 Its Facure

RECEIVED Office of Oil and Gas

SEP - 8 2017

WV Department of Environmental Protection WW-9 (5/16)

API Number	47 -	005	_ 01588
Operator's W		A	

STATE OF WEST VIRGINIA DEPARTMENT OF ENVIRONMENTAL PROTECTION OFFICE OF OIL AND GAS

OFFICE OF OIL AND GAS FLUIDS/ CUTTINGS DISPOSAL & RECLAMATION PLAN	
Operator Name_Panther Creek Mining, LLC OP Code	
Watershed (HLIC 10) Joes Creek of Big Coal River Quadrangle Sylvester	
Do you enticipate using more than 5,000, bbls of water to complete the proposed well work? Yes No	
Will a pit be used? Yes V No No	
If so please describe anticipated nit waste: Cement and cuttings	_
Will a synthetic liner be used in the pit? Yes No If so, what ml.? 20	
Proposed Disposal Method For Treated Pit Wastes:	
Land Application (if selected provide a completed form WW-9-GPP)	,
Underground Injection (UIC Permit Number	
Off Site Disposal (Supply form WW-9 for disposal location)	
Other (Explain	
No.	
Will closed loop system be used? If so, describe: No	
Drilling medium anticipated for this well (vertical and horizontal)? Air, freshwater, oil based, etc. Fresh water	
-If oil based, what type? Synthetic, petroleum, etc	
Additives to be used in drilling medium? None	
Drill cuttings disposal method? Leave in pit, landfill, removed offsite, etc. Leave in pit	
-If left in pit and plan to solidify what medium will be used? (cement, lime, sawdust) Cement and cuttings	
-Landfill or offsite name/permit number?	
Permittee shall provide written notice to the Office of Oil and Cas of any load of drill cuttings or associated waste rejecte West Virginia solid waste facility. The notice shall be provided within 24 hours of rejection and the permittee shall also dwhere it was properly disposed.	iisciose
I certify that I understand and agree to the terms and conditions of the GENERAL WATER POLLUTION PER on April 1, 2016, by the Office of Oil and Cas of the West Virginia Department of Environmental Protection. I unders provisions of the permit are enforceable by law. Violations of any term or condition of the general permit and/or other ap or regulation can lead to enforcement action. I certify under penalty of law that I have personally examined and am familiar with the information submapplication form and all attachments thereto and that, based on my inquiry of those individuals immediately responsible the information, I believe that the information is true, accurate, and complete. I am aware that there are significant submitting false information, including the possibility of fine or imprisonment. Company Official Signature Company Official Title Agent/Engineer	oplicable law itted on this for o btaining
Subscribed and sworn before me this 6 day of Soptember, 20 17	SEP - 8 2017
Substitute and strong control of the substitute	•
My commission expires 2/14/2022 OFFICIAL SEAL Notary Public, State Of West Virginia Jessica Duernberger	WV Department of Environmental Protection
3691 Mill Creek Road Charleston, VVV 25311	09/29/2017

				=
	atment: Acres Disturbed		Η	
		t to pH 6.5		
	0-20-20) or equivalent	0		
Fertilizer amount				
Mulch 2 tons or 1	000-1500 lbs hydroseed mulch	Tons/acre		
		Seed Mixtures		
Т	Temporary	Perm	anent	
Seed Type	lbs/acre	Seed Type	lbs/acre	
		Fescue	40	
		Clover	5	
		Pyegrass	5	
vided). If water from the W), and area in acres, of	ne pit will be land applied, prof the land application area.	d application (unless engineered plans inchovide water volume, include dimensions (L	uding this info have been	== nension
es(s) of road, location, vided). If water from the W), and area in acres, of tocopied section of inv	ne pit will be land applied, prof the land application area. Volved 7.5' topographic sheet	d application (unless engineered plans inch ovide water volume, include dimensions (L	uding this info have been , W, D) of the pit, and dim	
es(s) of road, location, rided). If water from the W), and area in acres, of tocopied section of inverse Approved by:	ne pit will be land applied, prof the land application area. Foliology of the land application area. Foliology of the land application area.	d application (unless engineered plans inch ovide water volume, include dimensions (L	uding this info have been , W, D) of the pit, and dim	
es(s) of road, location, vided). If water from the W), and area in acres, of tocopied section of inv	ne pit will be land applied, prof the land application area. Foliology of the land application area. Foliology of the land application area.	d application (unless engineered plans inch ovide water volume, include dimensions (L	uding this info have been , W, D) of the pit, and dim	
es(s) of road, location, rided). If water from the W), and area in acres, of tocopied section of inverse Approved by:	ne pit will be land applied, prof the land application area. Foliology of the land application area. Foliology of the land application area.	d application (unless engineered plans inch ovide water volume, include dimensions (L	uding this info have been , W, D) of the pit, and dim	
es(s) of road, location, rided). If water from the W), and area in acres, of tocopied section of inverse Approved by:	ne pit will be land applied, prof the land application area. Foliology of the land application area. Foliology of the land application area.	d application (unless engineered plans inch ovide water volume, include dimensions (L	uding this info have been , W, D) of the pit, and dim	
es(s) of road, location, rided). If water from the W), and area in acres, of tocopied section of inverse Approved by:	ne pit will be land applied, prof the land application area. Foliology of the land application area. Foliology of the land application area.	d application (unless engineered plans inch ovide water volume, include dimensions (L	uding this info have been , W, D) of the pit, and dim	
es(s) of road, location, rided). If water from the W), and area in acres, of tocopied section of inverse Approved by:	ne pit will be land applied, prof the land application area. Foliology of the land application area. Foliology of the land application area.	d application (unless engineered plans inch ovide water volume, include dimensions (L	uding this info have been , W, D) of the pit, and dim	
es(s) of road, location, rided). If water from the W), and area in acres, of tocopied section of inverse Approved by:	ne pit will be land applied, prof the land application area. Foliology of the land application area. Foliology of the land application area.	d application (unless engineered plans inch ovide water volume, include dimensions (L	uding this info have been , W, D) of the pit, and dim	
es(s) of road, location, rided). If water from the W), and area in acres, of tocopied section of inverse Approved by:	ne pit will be land applied, prof the land application area. Foliology of the land application area. Foliology of the land application area.	d application (unless engineered plans inch ovide water volume, include dimensions (L	uding this info have been , W, D) of the pit, and dim	
os(s) of road, location, vided). If water from the W), and area in acres, of tocopied section of inverse Approved by:	ne pit will be land applied, prof the land application area. Foliology of the land application area. Foliology of the land application area.	d application (unless engineered plans inchovide water volume, include dimensions (L	uding this info have been , W, D) of the pit, and dim	

SEP - 8 2017

W Department of Environmental Protection 09/29/2017

WW-9- GPP Rev. 5/16

Pa	age i	of 2
API Number 47 - 0	05 -	01588
Operator's Well No.	233	

STATE OF WEST VIRGINIA DEPARTMENT OF ENVIRONMENTAL PROTECTION OFFICE OF OIL AND GAS GROUNDWATER PROTECTION PLAN

Operator Name: Panther Creek Mining, LLC	
Watershed (HUC 10): Joes Creek of Big Coal River Quad: Sy	ylvester
Farm Name: Shonk Land Company	
 List the procedures used for the treatment and discharge of fluids. Include a list of all groundwater. 	I operations that could contaminate the
Re-drilling of plugged oil well (in order to re-plug to 101c standards to mine throug re-drilling is pumped through a pipe and discharged into a lined pit. The pit is desi of the anticipated drilling water. The pit contents (drilling water and cuttings) in the any remaining water will be sampled by a certified lab before the pit is reclaimed. discharged to the pit is the drilling water. Brine water is not expected to be encour plugging the well. Water discharged into the pit may be used to mix the cement for	gned to hold approximately 150% pit will be allowed to solidify and The only water anticipated to be need while re-drilling and
2. Describe procedures and equipment used to protect groundwater quality from the list of	of potential contaminant sources above.
Water used during re-drilling is pumped through a pipe and dischard designed to hold approximately 150% of the anticipated drilling wat water and cuttings) in the pit will be allowed to solidify and any rem by a certified lab before the pit is reclaimed. Straw bales, oil absorp will be available on the mine property in case of spills or contamination.	ter. The pit contents (drilling aining water will be sampled bition pads, and silt fencing
 List the closest water body, distance to closest water body, and distance from clos discharge area. 	sest Well Head Protection Area to the
The closest body of water is a tributary of Joes Creek located approaches well site and anticipated pit.	oximately 900 ft. away from
4. Summarize all activities at your facility that are already regulated for groundwater pro	otection.
Mining operations - storage tanks regulated under two GPP plans.	
	RECEIVED Gas
	SEP - 8 2011
5. Discuss any existing groundwater quality data for your facility or an adjacent property	ant C

WW-9- GPP Rev. 5/16 Page 2 of 2
API Number 47 - 005 - 01588

Operator's Well No. 233

None for Joes Creek watershed. Adjacent watersheds are sampled bime	onthly for the mining
operations. The results of the bimonthly samplings are submitted to the	WV DEP.

6. Provide a statement that no waste material will be used for deicing or fill material on the property.

No waste material will be used for deicing or for fill material.

 Describe the groundwater protection instruction and training to be provided to the employees. Job procedures shall provide direction on how to prevent groundwater contamination.

Each employee and contractor involved in re-plugging the well will be trained on the proper environmental procedures of the job. The pit and area around the pit will be visually examined daily for leaks and tears. If a leak or tear is observed, discharge to the pit will cease until proper repairs can be made to the pit or liner. Drilling equipment will be inspected each day before work begins to ensure there are no fluid leaks. Straw bales, oil absorption pads, and silt fencing will be available on the mine property in case of spills. Any contaminated materials will be properly disposed of in specially marked containers. If there is any remaining water in the pit once plugging is complete, it will be analyzed by a lab before the pit is reclaimed.

8. Provide provisions and frequency for inspections of all GPP elements and equipment.

The pit and area around the pit will be visually examined daily for leaks and tears. If a leak or tear is observed, discharge to the pit will cease until proper repairs can be made to the pit or liner. Drilling equipment will be inspected each day before work begins to ensure there are no fluid leaks. Straw bales, oil absorption pads, and silt fencing will be available on the mine property in case of spills. Any contaminated materials will be properly disposed of in specially marked containers. If there is any remaining water in the pit once plugging is complete, it will be analyzed by a lab before the pit is reclaimed.

Signature:

Date: 9-06-17

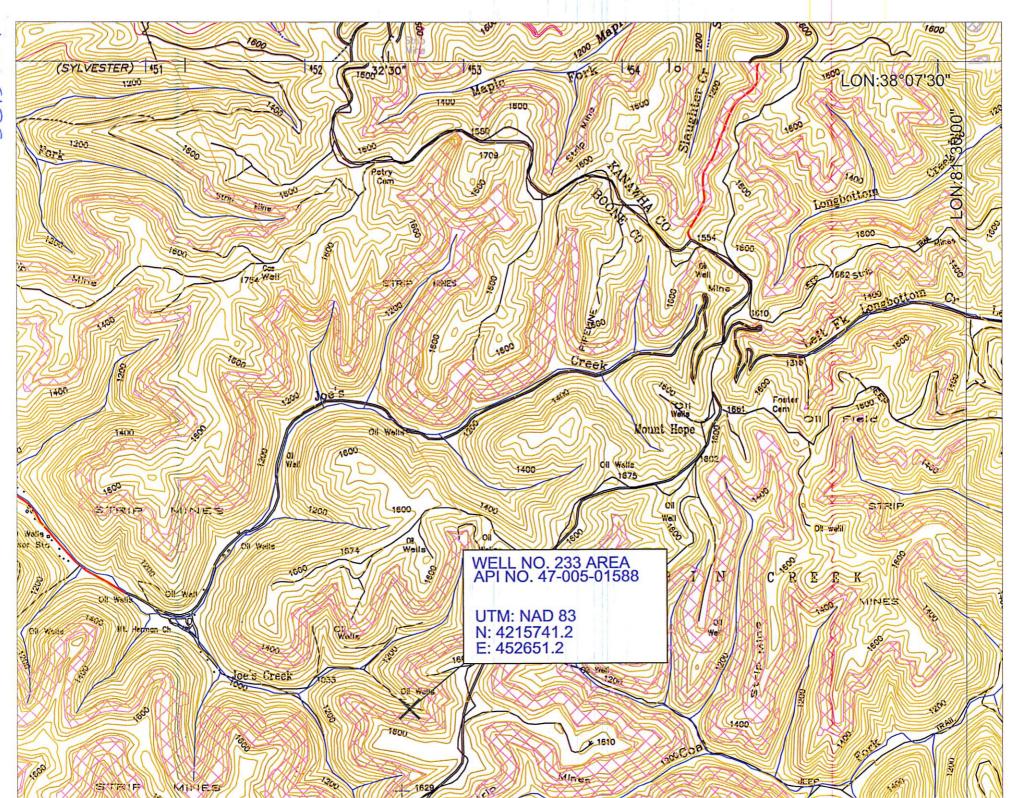
Office of Oil and Gas

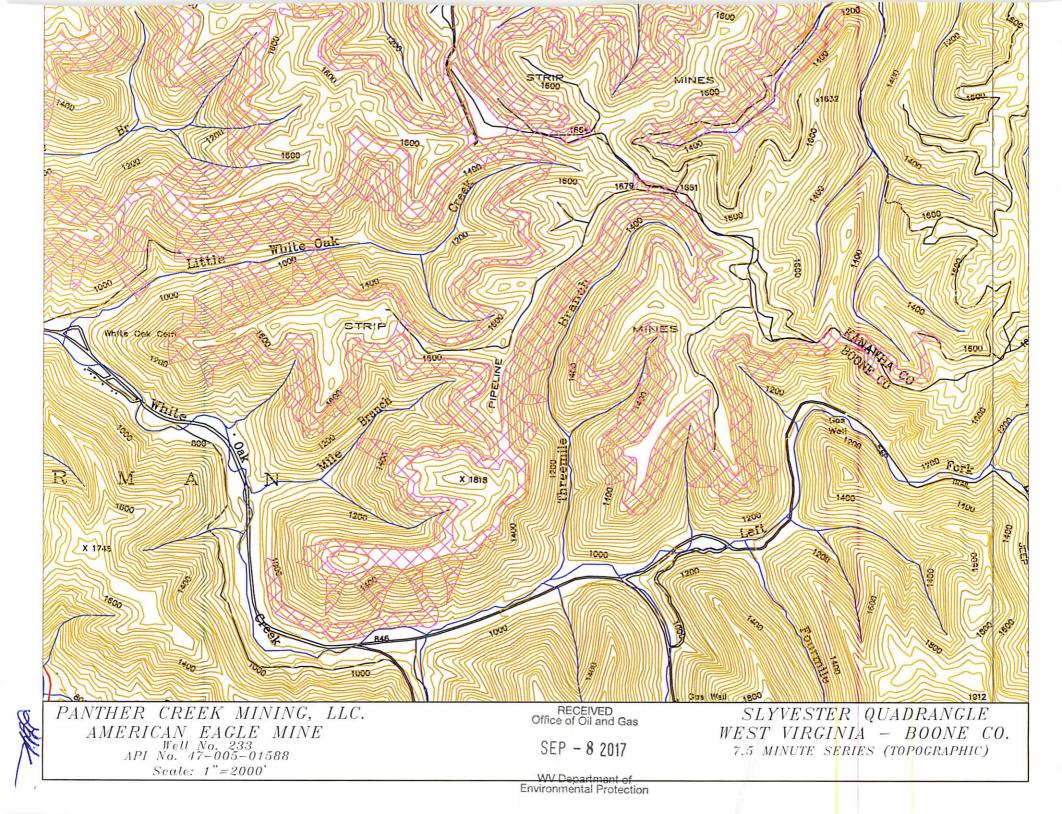
SEP - 8 2017

W Department of Environmental Protection

de









West Virginia Department of Environmental Protection Office of Oil and Gas WELL LOCATION FORM: GPS

API: <u>47-005-01588</u> WE	ELL NO.:	233		
FARM NAME: Sho	onk Land Co	ompany		_
RESPONSIBLE PARTY	NAME:(Gary E. Acord		<u></u>
COUNTY: Boone		DISTRICT:	Sherman	<u> </u>
QUADRANGLE:	Sylvester			_
SURFACE OWNER:	Shonk La	and Company		
ROYALTY OWNER:	Shonk La	and Company		•
UTM GPS NORTHING:	4215741.2	2 meters (NAD-	-83)	_ /
UTM GPS EASTING:	452651.2 mc	eters (NAD-83)	_GPS ELEVAT	ION: 394 m. 1292.3 FT
The Responsible Party named ab			5	7
coordinates that do not meet the				
1. Datum: NAD 1983, Zone: meters.	17 North, Coor	dinate Units: meter	s, Altitude: height ab	ove mean sea level (MSL) –
2. Accuracy to Datum – 3.05	meters			
3. Data Collection Method:				
Survey grade GPS: Pos				
		ential		
Mapping Grade GPS X				
Re	ai-Time Differ	ential		
4. Letter size copy of the to I the undersigned, hereby cer	tify this data is	correct to the best of	of my knowledge and	

Title 9-06-17 RECEIVED Date Office of Oil and Gas

SEP - 8 2017