

west virginia department of environmental protection

Office of Oil and Gas 601 57th Street, S.E. Charleston, WV 25304 (304) 926-0450 fax: (304) 926-0452

Austin Caperton, Cabinet Secretary www.dep.wv.gov

Tuesday, September 18, 2018
WELL WORK PLUGGING PERMIT
Vertical Plugging

ROSS AND WHARTON GAS COMPANY, INC. RT. 5, BOX 29

BUCKHANNON, WV 262010000

Re: Permit approval for 2 47-007-00827-00-00

This well work permit is evidence of permission granted to perform the specified well work at the location described on the attached pages and located on the attached plat, subject to the provisions of Chapter 22 of the West Virginia Code of 1931, as amended, and all rules and regulations promulgated thereunder, and to any additional specific conditions and provisions outlined in the pages attached hereto. Notification shall be given by the operator to the Oil and Gas Inspector at least 24 hours prior to the construction of roads, locations, and/or pits for any permitted work. In addition, the well operator shall notify the same inspector 24 hours before any actual well work is commenced and prior to running and cementing casing. Spills or emergency discharges must be promptly reported by the operator to 1-800-642-3074 and to the Oil and Gas Inspector.

Upon completion of the plugging well work, the above named operator will reclaim the site according to the provisions of WV Code 22-6-30. Please be advised that form WR-38, Affidavit of Plugging and Filling Well, is to be submitted to this office within 90 days of completion of permitted well work, as should form WR-34 Discharge Monitoring Report within 30 days of discharge of pits, if applicable. Failure to abide by all statutory and regulatory provisions governing all duties and operations hereunder may result in suspension or revocation of this permit and, in addition, may result in civil and/or criminal penalties being imposed upon the operators.

Per 35 CSR 4-5.2.g this permit will expire in two (2) years from the issue date unless permitted well work is commenced. If there are any questions, please feel free to contact me at (304) 926-0450.

James A. Martin

Chief

Operator's Well Number: 2

Farm Name: WILSON

U.S. WELL NUMBER: 47-007-00827-00-00

Vertical Plugging
Date Issued: 9/18/2018

PERMIT CONDITIONS

West Virginia Code §22-6-11 allows the Office of Oil and Gas to place specific conditions upon this permit. Permit conditions have the same effect as law. <u>Failure to adhere to the specified permit conditions may result in enforcement action.</u>

CONDITIONS

- 1. All pits must be lined with a minimum of 20 mil thickness synthetic liner.
- 2. In the event of an accident or explosion causing loss of life or serious personal injury in or about the well or while working on the well, the well operator or its contractor shall give notice, stating the particulars of the accident or explosion, to the oil and gas inspector and the Chief within twenty-four (24) hours.
- 3. Well work activities shall not constitute a hazard to the safety of persons.

WW-4B Rev. 2/01

1) Date July 26				,	09121/2018
2) Ope:					
Wel	l No.	Wilson I	_ease		
3)API	Well	No.	47-007		- 00827

STATE OF WEST VIRGINIA DEPARTMENT OF ENVIRONMENTAL PROTECTION OFFICE OF OIL AND GAS

APPLICATION FOR A PERMIT TO PLUG AND ABANDON

5)	Location: Elevation 980'	Watershed Cedar Creek		
	District Otter	County Braxton Quadran	_{gle} Burnsville	
6)	Well Operator Ross & Wharton Gas Co. Inc.	7)Designated Agent Mike Ro	ss	
	Address 354 Morton Ave.	Address P.O. Box	219	
	Buckhannon, WV 26201	Coalton,	WV 26257	
3)	Oil and Gas Inspector to be notified Name Danny Mullins	9)Plugging Contractor Name R & R Well Servi	ce	
	Address 220 Jack Acres Rd	Address 42 Lynch Ridge		-
	Buckhannon, WV 26201	Walton, W 2		
1	Work Order: The work order for the man Free point and recover casing's & tub 6% Gel between plug's Set cement plug 1850' to TD (2025')	ner of plugging this well is	s as follows:	EIVED Oil and Gas
	Work Order: The work order for the man Free point and recover casing's & tub 6% Gel between plug's Set cement plug 1850' to TD (2025') Set 100' cement plug across casing o	ner of plugging this well in pular's Plug 100' above top per cut	RECI Office of C	9 2018
1	Work Order: The work order for the man Free point and recover casing's & tub 6% Gel between plug's Set cement plug 1850' to TD (2025')	ner of plugging this well in pular's Plug 100' above top per cut Lime, Blue Monday)	RECIONS:	9 2018
;	Work Order: The work order for the man Free point and recover casing's & tub 6% Gel between plug's Set cement plug 1850' to TD (2025') Set 100' cement plug across casing of Set 100' cement plug 1650' to 1750' (ner of plugging this well in pular's Plug 100' above top per cut (Lime, Blue Monday) alt bearing strata)	REC Office of C AUG WV Dep Environmen	9 2018 partment of ontal Protect
	Work Order: The work order for the man Free point and recover casing's & tub 6% Gel between plug's Set cement plug 1850' to TD (2025') Set 100' cement plug across casing of Set 100' cement plug 1650' to 1750' (Set 100' cement plug 600' to 700' (sa	ner of plugging this well in pular's Plug 100' above top per cut (Lime, Blue Monday) alt bearing strata) asing plug, freshwater pro	RECI Office of C AUG WV Dep Environment	9 2018 partment of ntal Protect
	Work Order: The work order for the man Free point and recover casing's & tub 6% Gel between plug's Set cement plug 1850' to TD (2025') Set 100' cement plug across casing of Set 100' cement plug 1650' to 1750' (Set 100' cement plug 600' to 700' (set 100' cement plug 600' to 700' (set 100' cement plug 181' to surface,(8" cases	ner of plugging this well in pular's Plug 100' above top per cut (Lime, Blue Monday) alt bearing strata) asing plug, freshwater pro	RECI Office of C AUG WV Dep Environment	9 2018 partment of
	Work Order: The work order for the man Free point and recover casing's & tub 6% Gel between plug's Set cement plug 1850' to TD (2025') Set 100' cement plug across casing of Set 100' cement plug 1650' to 1750' (Set 100' cement plug 600' to 700' (set 100' cement plug 600' to 700' (set 100' cement plug 181' to surface,(8" cases	ner of plugging this well in pular's Plug 100' above top per cut (Lime, Blue Monday) alt bearing strata) asing plug, freshwater pro	RECI Office of C AUG WV Dep Environment	9 2018 partment of ontal Protec

09/21/2018

STATE OF WEST VIRGINIA
DEPARTMENT OF MINES
OIL AND GAS WELLS DIVISION

Rotary Spudder Cable Tools

	DEPARIMENT OF MIRE
D	OIL AND GAS WELLS DIVISI
Quadrangle Burnsville	WELL RECORD
Permit No. Brox-827	AFEL KECOKD

Form OG-10

Oil or Gas Well Gas

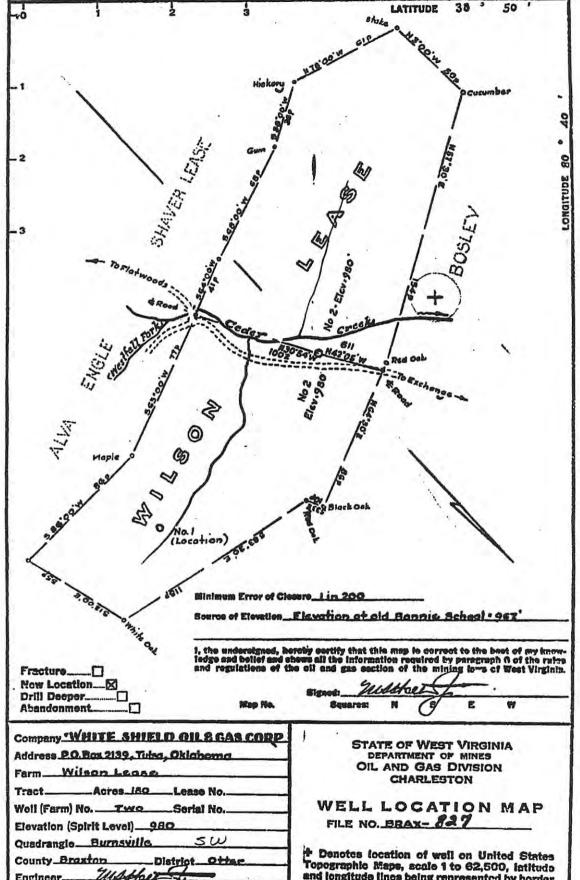
Pe Company White Shield Oil & Gas Corp. Cosing and Packers Address P.Q. 2139, Tulsa, Oklahoma 74101 Size Farm Wilson Kind of Packer.. Location (waters) Well No...Two Blov 986 D.F. District. Ofter County Broxton The surface of tract is owned in fee by Okey and Lelah Shaver 814...5/8 Subject to the life Address estate of Ertha Wilson Exchange W. Va. 644. Dopth set. Mineral rights are owned by Same 5 3/16... 2025 ... Address.... Perf. top...1950. Drilling commenced 4-30-69 Perf. bottom 1984 Drilling completed 6-6-69 Date Shot 5-21-69 From 1950 To 1984 Liners Used. Perf. top.. With Total 14 Holes Perf. bottom. Attach copy of cementing record. inch /10ths Water in..... Inch CASING CEMENTED 41/2 SIZE 2025 No. Pt 5-10-69 Date _/10ths Mere. in..... Cu. Ft. Amount of coment used (bags) 250 SX. Volumehrs. Name of Service Co. Dowell. Rock Pressure. _ibs____ WELL ACIDIZED (DETAILS)...... FRET INCHES INCHES. FRET____INCHES_ WELL FRACTURED (DETAILS) 2320 EW, 60,000 # 20/40 sd, 30,000 10/20 sd. BDP 1500 Avig. P.P. 1400#, Mox P. 1600#, I.S.P. 800 # 15 Min. SIP 400#. 7.900 000 RESULT AFTER TREATMENT (Initial open Flow or bbls.) 2.9 MMCFGPD ROCK PRESSURE AFTER TREATMENT 650# HOURS 24 Hours Fresh Water..... Salt Water. Depth 1950-1984 Producing Sand Big Injun

Oll, Gas or Water **Formation** Color Top Depth PBTD 2018 2201 Surface Sand and Shale Shale and Sand with Red Rock 6201 220' 6201 9881 Shale and Sand 9881 11481 Shale 1415' 1148' Sand and Shall 1714 1415' Shaley Sand and Lime 1714 1742' Sand and Shale 17421 19921 Lime 2051' 19921 Shale TD of idinas

47-007-00827 A

09/21/2018

WV Department of Environmental Protection RECEIVED Office of Oil and Gas



P Denotes location of well on United States Topographic Maps, scale 1 to 62,500, intitude and longitude lines being represented by border lines as shown.

- Denotes one inch spaces on border line of original tracing.

Glenville South 301

Engineer's Registration No. 1227

6-6

Date_April.17.1969

HOE IMPERIAL"

Drawing No.

Scale_1": 40p : 640

WW-4A Revised 6-07

1) Date: July 26,2018			
2) Operator's Well Numb Wilson Lease	er		
3) API Well No.: 47 -	007	00827	

STATE OF WEST VIRGINIA DEPARTMENT OF ENVIRONMENTAL PROTECTION, OFFICE OF OIL AND GAS NOTICE OF APPLICATION TO PLUG AND ABANDON A WELL

	ner(s) to be served:	5) (a) Coal Operator	
(a) Name	Wanda Bailey	Name N/A	
Address	3004 Cheverly Ave.	Address	
	Landover, MD 20785		
(b) Name	Wavalene Wood et.al.	(b) Coal Owner(s) with Dec	claration
Address	3004 Cheverly Ave.	Name N/A	
	Landover, MD 20785	Address	
(c) Name		Name	
Address		Address	
6) Inspector	Danny Mullins	(c) Coal Lessee with Declar	ration
Address	220 Jack Acres Rd	Name N/A	
	Buckhannon, WV 26201	Address	
Telephone	1-304-932-6844		
well (2) The	its and the plugging work order; ar plat (surveyor's map) showing the v		
well (2) The The reason However, Take notic accompan Protection the Applic	its and the plugging work order; ar plat (surveyor's map) showing the variety of the very surveyor is map) showing the variety of the very surveyor are not required to take any action at the that under Chapter 22-6 of the West Verying documents for a permit to plug and with respect to the well at the location of	ad well location on Form WW-6. ou have rights regarding the application which are summ all. irginia Code, the undersigned well operator proposes to fabandon a well with the Chief of the Office of Oil and Gadescribed on the attached Application and depicted on the registered or certified mail or delivered by hand to the	marized in the instructions on the reverses side. Tile or has filed this Notice and Application and as, West Virginia Department of Environmental e attached Form WW-6. Copies of this Notice.
well (2) The The reason However, Take notic accompan Protection the Applic	its and the plugging work order; ar plat (surveyor's map) showing the variety of the plat (surveyor's map) showing the variety of the veryou are not required to take any action at the end that under Chapter 22-6 of the West Varing documents for a permit to plug and with respect to the well at the location of ation, and the plat have been mailed by cumstances) on or before the day of mailing the well of the well	ad well location on Form WW-6. ou have rights regarding the application which are summ all. irginia Code, the undersigned well operator proposes to fabandon a well with the Chief of the Office of Oil and Gadescribed on the attached Application and depicted on the registered or certified mail or delivered by hand to the	marized in the instructions on the reverses side. Tile or has filed this Notice and Application and as, West Virginia Department of Environmental e attached Form WW-6. Copies of this Notice, e person(s) named above (or by publication in
well (2) The The reason However, Take notic accompan Protection the Applic	its and the plugging work order; ar plat (surveyor's map) showing the various received these documents is that you are not required to take any action at the end to the that under Chapter 22-6 of the West Voying documents for a permit to plug and a with respect to the well at the location of action, and the plat have been mailed by cumstances) on or before the day of mailing the plat have been well as the location of the plat have been mailed by cumstances.	ad well location on Form WW-6. ou have rights regarding the application which are summ all. irginia Code, the undersigned well operator proposes to fabandon a well with the Chief of the Office of Oil and Gadescribed on the attached Application and depicted on the registered or certified mail or delivered by hand to the ng or delivery to the Chief.	marized in the instructions on the reverses side. Tile or has filed this Notice and Application and as, West Virginia Department of Environmental e attached Form WW-6. Copies of this Notice, e person(s) named above (or by publication in
well (2) The The reason However, Take notic accompan Protection the Applic	its and the plugging work order; ar plat (surveyor's map) showing the variety of you received these documents is that you are not required to take any action at the end that under Chapter 22-6 of the West Veying documents for a permit to plug and with respect to the well at the location of ation, and the plat have been mailed by the cumstances) on or before the day of mailing the containing th	ad well location on Form WW-6. ou have rights regarding the application which are summ all. irginia Code, the undersigned well operator proposes to fabandon a well with the Chief of the Office of Oil and Gadescribed on the attached Application and depicted on the registered or certified mail or delivered by hand to the ng or delivery to the Chief.	marized in the instructions on the reverses side. Tile or has filed this Notice and Application and as, West Virginia Department of Environmental e attached Form WW-6. Copies of this Notice, e person(s) named above (or by publication in c.)
well (2) The The reason However, Take notic accompan Protection the Applic	its and the plugging work order; ar plat (surveyor's map) showing the variety of you received these documents is that you are not required to take any action at the end to the west of the west of your documents for a permit to plug and the wing documents for a permit to plug and the wi	ou have rights regarding the application which are summall. irginia Code, the undersigned well operator proposes to fabandon a well with the Chief of the Office of Oil and Gadescribed on the attached Application and depicted on the registered or certified mail or delivered by hand to the ng or delivery to the Chief. Persident President	marized in the instructions on the reverses side. Tile or has filed this Notice and Application and as, West Virginia Department of Environmental e attached Form WW-6. Copies of this Notice, e person(s) named above (or by publication in e.)
well (2) The The reason However, Take notic accompan Protection the Applic certain circ	its and the plugging work order; ar plat (surveyor's map) showing the very you are not required to take any action at the end that under Chapter 22-6 of the West Very you documents for a permit to plug and with respect to the well at the location of action, and the plat have been mailed by cumstances) on or before the day of mailing the company public state of west virginial bring the company public state of west virginial bring the company of the west virginial bring the company public state of west virginial bring the company of the west virginial bring the company of the west virginial bring the company of the west virginial bring the	ou have rights regarding the application which are summall. irginia Code, the undersigned well operator proposes to fabandon a well with the Chief of the Office of Oil and Gadescribed on the attached Application and depicted on the registered or certified mail or delivered by hand to the ng or delivery to the Chief. Persident President	marized in the instructions on the reverses side. Tile or has filed this Notice and Application and as, West Virginia Department of Environmental e attached Form WW-6. Copies of this Notice, e person(s) named above (or by publication in C.) RECEIVED OTICE OF OIL AND ADDRESS ALIC. 0. 2019
well (2) The The reason However, Take notic accompan Protection the Applic certain circ	its and the plugging work order; ar plat (surveyor's map) showing the variety of the veryou are not required to take any action at the end of the west	nd well location on Form WW-6. ou have rights regarding the application which are summ all. irginia Code, the undersigned well operator proposes to f abandon a well with the Chief of the Office of Oil and Ga described on the attached Application and depicted on the registered or certified mail or delivered by hand to the ng or delivery to the Chief. President 354 Morton Ave. Buckhannon, WV 26201	marized in the instructions on the reverses side. Tile or has filed this Notice and Application and as, West Virginia Department of Environmental e attached Form WW-6. Copies of this Notice, e person(s) named above (or by publication in e.)
well (2) The The reason However. Take notic accompan Protection the Applic certain circ	its and the plugging work order; ar plat (surveyor's map) showing the variety of the plat (surveyor's map) showing the variety of the veryon are not required to take any action at the end that under Chapter 22-6 of the West Variety of the west Variety of the west of the	ou have rights regarding the application which are summall. irginia Code, the undersigned well operator proposes to fabandon a well with the Chief of the Office of Oil and Gadescribed on the attached Application and depicted on the registered or certified mail or delivered by hand to the ng or delivery to the Chief. Persident SS 354 Morton Ave. Buckhannon, WV 26201 1-304-472-4289 day of August 2	marized in the instructions on the reverses side. Tile or has filed this Notice and Application and as, West Virginia Department of Environmental e attached Form WW-6. Copies of this Notice, e person(s) named above (or by publication in C.) RECEIVED Office of Oil and Gas

Oil and Gas Privacy Notice

The Office of Oil and Gas processes your personal information, such as name, address and phone number, as a part of our regulatory duties. Your personal information may be disclosed to other State agencies or third parties in the normal course of business or as needed to comply with statutory or regulatory requirements, including Freedom of Information Act requests. Our office will appropriately secure your personal information. If you have any questions about our use of your personal information, please contact DEP's Chief Privacy Officer at depprivacyoffier@wv.gov.

WW-9 (5/16) 47-007-00827A 09/21/2018

API Number 47 - 007	_00827
Operator's Well No.	

STATE OF WEST VIRGINIA DEPARTMENT OF ENVIRONMENTAL PROTECTION OFFICE OF OIL AND GAS

FLUIDS/ CUTTINGS DISPOSAL & RECLAMATION PLAN

Operator Name Ross & Wharton Gas Co. Inc. OP Code 306580
Watershed (HUC 10) Cedar Creek Quadrangle Burnsville
Do you anticipate using more than 5,000 bbls of water to complete the proposed well work? Yes No
Will a pit be used? Yes No V
If so, please describe anticipated pit waste:
Will a synthetic liner be used in the pit? Yes No If so, what ml.?
Proposed Disposal Method For Treated Pit Wastes:
Land Application (if selected provide a completed form WW-9-GPP)
Underground Injection (UIC Permit Number)
Reuse (at API Number)
Off Site Disposal (Supply form WW-9 for disposal location) Other (Explain
Will closed loop systembe used? If so, describe: Tanks
Drilling medium anticipated for this well (vertical and horizontal)? Air, freshwater, oil based, etc. freshwater
-If oil based, what type? Synthetic, petroleum, etc. RECEIVED Office of Oil and Gas
Additives to be used in drilling medium? gel AUG 9 2018
Drill cuttings disposal method? Leave in pit, landfill, removed offsite, etc. N/A WV Department of
-If left in pit and plan to solidify what medium will be used? (cement, lime, sawdust)
-Landfill or offsite name/permit number?
Permittee shall provide written notice to the Office of Oil and Cas of any load of drill cuttings or associated waste rejected at any West Virginia solid waste facility. The notice shall be provided within 24 hours of rejection and the permittee shall also disclose where it was properly disposed.
I certify that I understand and agree to the terms and conditions of the GENERAL WATER POLLUTION PERMIT issued on April 1, 2016, by the Office of Oil and Cas of the West Virginia Department of Environmental Protection. I understand that the provisions of the permit are enforceable by law. Violations of any term or condition of the general permit and/or other applicable law or regulation can lead to enforcement action. I certify under penalty of law that I have personally examined and am familiar with the information submitted on this application form and all attachments thereto and that, based on my inquiry of those individuals immediately responsible for o btaining the information, I believe that the information is true, accurate, and complete. I am aware that there are significant penalties for submitting false information, including the possibility of fine or imprisonment. Company Official Signature Company Official (Typed Name) Mike Ross
Company Official Title President
Subscribed and sworn before me this 7th day of august, 2018 Norman Public Norman Public
My commission expires Sept 27, 2020 OFFICIAL SEAL NOTARY PUBLIC STATE OF WEST VIRGINIA BRENDA K BUSH 20 GUM STREET BUCKHANNON, WV 26201 My Commission Expires September 27, 2020

47-007-00827 P 09/21/2018

Operator's Well No.__

roposed Revegetation Trea	tment: Acres Disturbed 1	Prev	eg etation pH	0.5
Lime 2	Tons/acre or to correc	t to pH 6.5	-	
Fertilizer type 10-	20-20			
Fertilizer amount	s needed	lbs/acre		
Mulch_ Hay		_Tons/acre		
		Seed Mixtures		
Te	emporary		Permane	ent
Seed Type	lbs/acre	Seed 7	Гуре	lbs/acre
Fescue	30	Fescue		30
Contractors Mix		Contractors I	Mix	
rovided). If water from the L, W), and area in acres, of	pit will be land applied, pro	l application (unless engineered vide water volume, include din	l plans includir nensions (L. W	ng this info have been V, D) of the pit, and dimension
Maps(s) of road, location, pi rovided). If water from the L, W), and area in acres, of thotocopied section of invo	pit will be land applied, pro the land application area.	vide water volume, include din	nensions (L. W	/, D) of the pit, and dimension
Maps(s) of road, location, pi rovided). If water from the L. W), and area in acres, of Photocopied section of invo	pit will be land applied, pro the land application area.	vide water volume, include din	nensions (L. W	/, D) of the pit, and dimension
Maps(s) of road, location, pi rovided). If water from the L, W), and area in acres, of thotocopied section of invo	pit will be land applied, pro the land application area.	vide water volume, include din	nensions (L. W	/, D) of the pit, and dimension
Maps(s) of road, location, pi rovided). If water from the L. W), and area in acres, of Photocopied section of invo	pit will be land applied, pro the land application area.	vide water volume, include din	nensions (L. W	/, D) of the pit, and dimension
Maps(s) of road, location, pi rovided). If water from the L. W), and area in acres, of Photocopied section of invo	pit will be land applied, pro the land application area.	vide water volume, include din	nensions (L. W	V, D) of the pit, and dimension
Maps(s) of road, location, pi rovided). If water from the L. W), and area in acres, of Photocopied section of invo	pit will be land applied, pro the land application area.	vide water volume, include din	nensions (L. W	RECEIVED Office of Oil and
Maps(s) of road, location, pi rovided). If water from the L. W), and area in acres, of Photocopied section of invo	pit will be land applied, pro the land application area.	vide water volume, include din	nensions (L. W	RECEIVED Office of Oil and AUG 9 20
Maps(s) of road, location, pi rovided). If water from the L. W), and area in acres, of Photocopied section of invo	pit will be land applied, pro the land application area.	vide water volume, include din	nensions (L. W	RECEIVED Office of Oil and AUG 9 20

09/21/2018

WW-9- GPP Rev. 5/16

Page	l of 2
API Number 47 - 007	- 00827
Operator's Well No.	

STATE OF WEST VIRGINIA DEPARTMENT OF ENVIRONMENTAL PROTECTION OFFICE OF OIL AND GAS

GROUNDWATER PROTECTION PLAN

Watershed (HLIC 10): Cedar Creek	Quad: Burnsville
Watershed (HUC 10): Cedar Creek	Quau
Farm Name:	
 List the procedures used for the treatment and discharge of groundwater. 	fluids. Include a list of all operations that could contaminate the
N/A	
Describe procedures and equipment used to protect groundy	rater quality from the list of potential contaminant sources above.
3. List the closest water body, distance to closest water bod	y, and distance from closest Well Head Protection Area to the
List the closest water body, distance to closest water body discharge area.	y, and distance from closest Well Head Protection Area to the
	y, and distance from closest Well Head Protection Area to the
discharge area.	y, and distance from closest Well Head Protection Area to the RECEIVED Office of Oil and Ga
discharge area.	
discharge area.	RECEIVED Office of Oil and Ga
Cedar Creek	RECEIVED Office of Oil and Ga AUG 9 2018 WV Department of Environmental Protec
Cedar Creek Summarize all activities at your facility that are already regu	RECEIVED Office of Oil and Ga AUG 9 2018 WV Department of Environmental Protec
discharge area.	RECEIVED Office of Oil and Ga AUG 9 2018 WV Department of Environmental Protec

5. Discuss any existing groundwater quality data for your facility or an adjacent property.

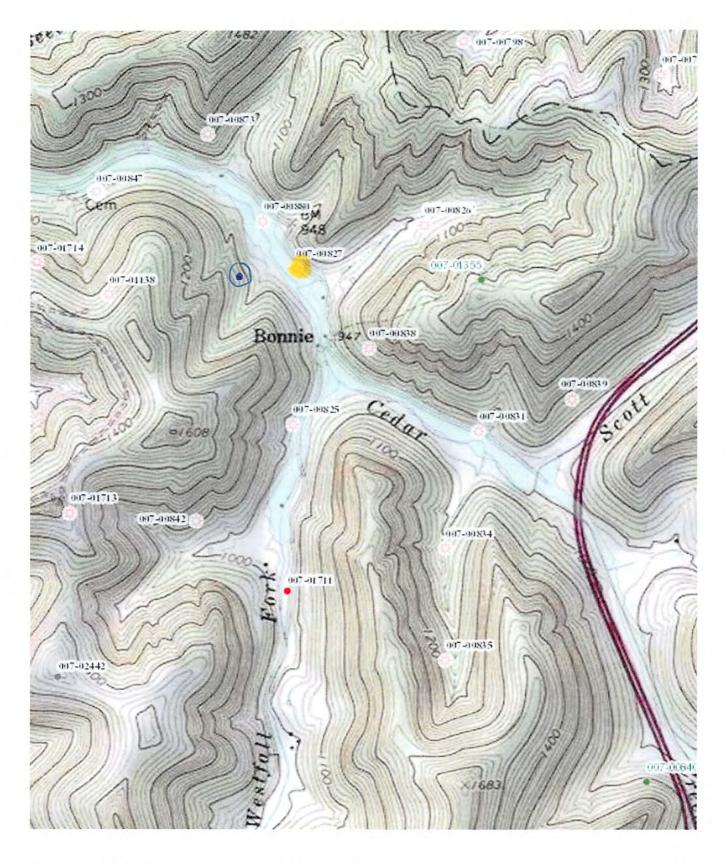
09/21/2018

W W-9- GPP Rev. 5/16 Page Z of Z

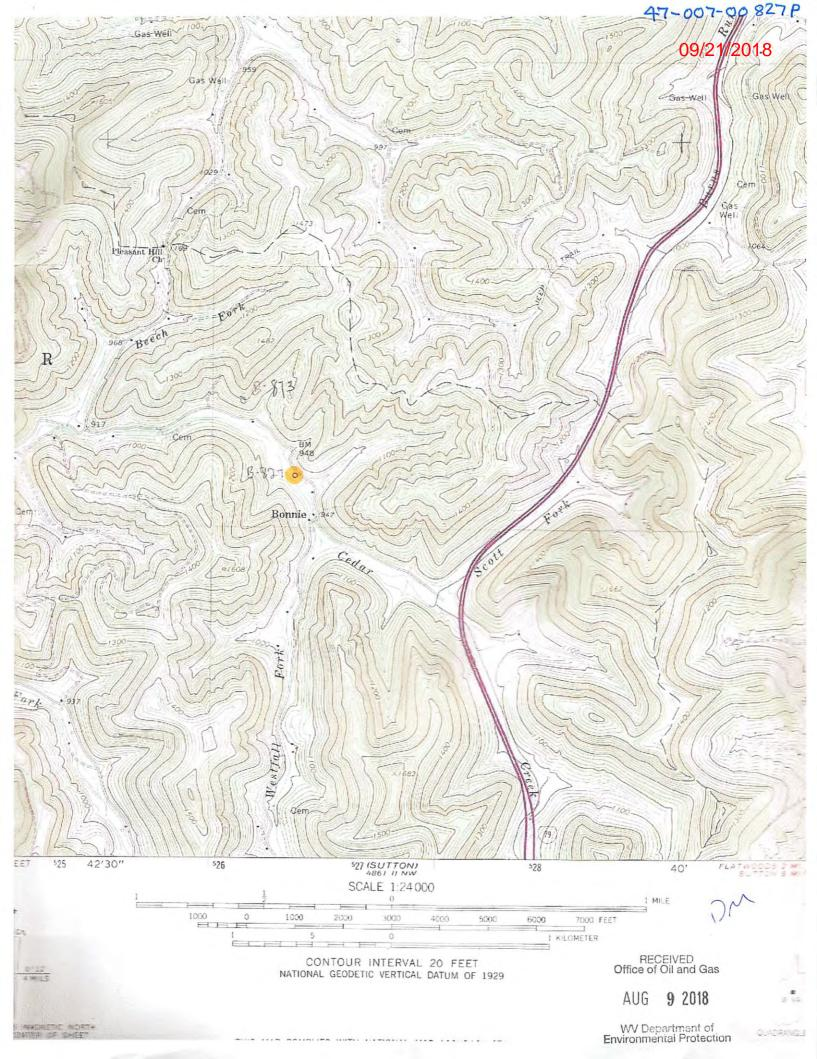
API Number 47 - 007 - 00827

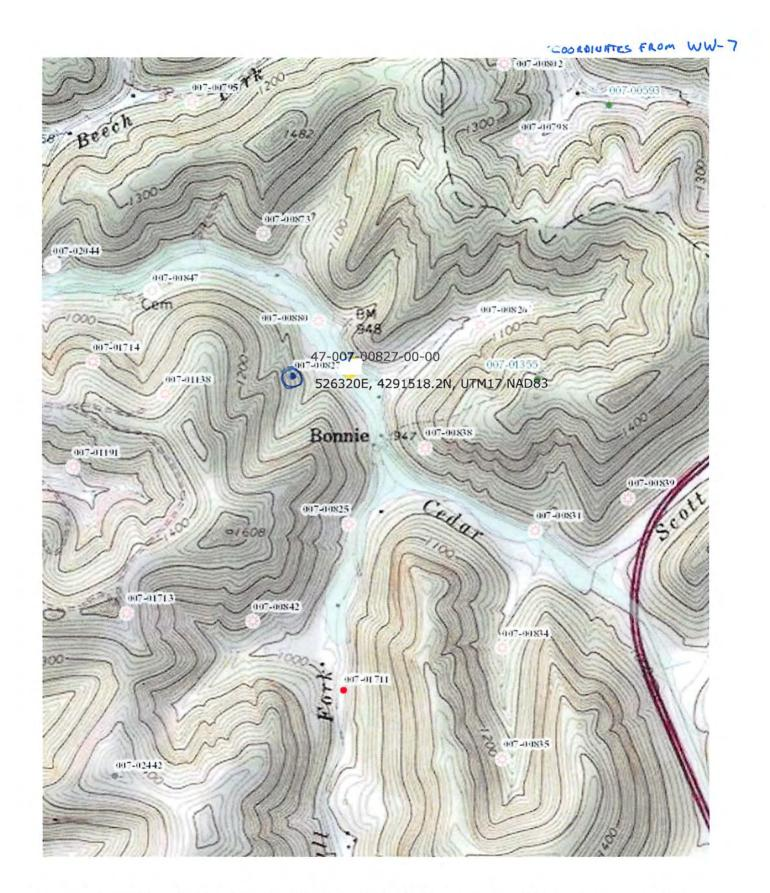
Operator's Well No.

N/A	
. Provide a statement that no waste material will be used for dei	ticing or fill material on the property.
No material will be used	
Describe the groundwater protection instruction and training provide direction on how to prevent groundwater contamination.	g to be provided to the employees. Job procedures shall ion.
N/A	
. Provide provisions and frequency for inspections of all GPP e	elements and equipment.
	elements and equipment.
N/A	elements and equipment. RECEIVED Office of Oil and Ga
The same of the sa	RECEIVED Office of Oil and G



http://deparcgis1/ooggis/index.html?x=526320&y=4291518.2&datum=NAD83&pntlabel=... 9/17/2018





http://deparcgis1/ooggis/index.html?x=526320&y=4291518.2&datum=NAD83&pntlabel=... 9/17/2018

WW-7 8-30-06



West Virginia Department of Environmental Protection Office of Oil and Gas

WELL LOCATION FORM: GPS

,, ,,,,,,,,,,,,,,,,,,,,,,,,,,,,,,,,,,,	dentiform of the disc	
API: 47-007-00827	WELL NO.: 2	
FARM NAME: Wilson Le	ease	
RESPONSIBLE PARTY NAM	E: Mike Ross	
COUNTY: Braxton	DISTRICT: Otte	r
QUADRANGLE: Burnsvil	le	
	la Bailey & Wavalene V	Vood et.al.
ROYALTY OWNER: John		
UTM GPS NORTHING: 429		
UTM GPS EASTING: 52632		_{N:} 980'
the following requirements: 1. Datum: NAD 1983, Zo		
Survey grade GPS: Post	Processed Differential	RECEIVED Office of Oil and Gas
Real	I-Time Differential	AUG 9 2018
	ost Processed Differential Real-Time Differential	WV Department of Environmental Protection
I the undersigned, hereby certify t	e topography map showing the well this data is correct to the best of my kn on required by law and the regulations d Gas.	owledge and
Ticke Ross	President	-7-18
Signature	Title	Date