

#### west virginia department of environmental protection

Office of Oil and Gas 601 57<sup>th</sup> Street, S.E. Charleston, WV 25304 (304) 926-0450 fax: (304) 926-0452

www.dep.wv.gov

# PERMIT MODIFICATION APPROVAL

Re: Permit Modification Approval for

The Office of Oil and Gas has reviewed the attached permit modification for the above referenced permit. The attached modification has been approved and well work may begin. Please be reminded that the oil and gas inspector is to be notified twenty-four (24) hours before permitted well work is commenced.

If there are any questions, please feel free to contact me at (304) 926-0450.

Chief

Operator's Well Number: Farm Name:

U.S. WELL NUMBER:

Date Modification Issued:

Promoting a healthy environment.



SWN Production Company, LLC P O Box 12359 Spring, Texas 77391-2359 www.swn.com

September 18, 2018

Ms. Laura Adkins Office of Oil & Gas 601 57<sup>th</sup> Street Charleston, WV 25304

RE: Modifications: Kathy Mayhew BRK 201H & Kathy Mayhew BRK 1H

Dear Ms. Adkins

Enclosed please find the updated 6B, WBD, mylar, 6A1 & Road letter for the above captioned wells. We are extending the laterals. These wells are situated on the Mayhew's property, in Tiltonsville District, Brooke County, West Virginia.

If you have any questions or desire additional information, please me at 304-884-1613.

Thank you.

Sincerely,

Brittany Woody

Regulatory Analyst

Southwestern Energy Production Company, LLC

RECEIVED Office of Oil and Gas

SEP 1 9 2018

WV Department of Environmental Protection

R2 AV+°

WW-6B (10/14) API NO. 47-009 - 00203 MOD

OPERATOR WELL NO. Kathy Mayhew BRK 1H
Well Pad Name: Kathy Mayhew PAD

# STATE OF WEST VIRGINIA DEPARTMENT OF ENVIRONMENTAL PROTECTION, OFFICE OF OIL AND GAS WELL WORK PERMIT APPLICATION

1) Well Opera	tor: SWN F	Production C	Co., LLC	49447757	Brooke	1- Buffak 247	7-Bethany/641
- Train (#405)				Operator ID	County		adrangle
2) Operator's '	Well Number	: Kathy Ma	yhew BR	K 1H Well Pa	d Name: Ka	thy Mayhew PAD	
3) Farm Name	/Surface Owi	ner: Kathy Lyr	nn & Michae	l, ETAL Public Roa	ad Access: A	pple Pie Ridge R	Road
4) Elevation, c	urrent ground	d: 1281'	El	evation, proposed	post-constru	ction: 1281'	
5) Well Type	(a) Gas Other	X	Oil _	Und	erground Sto	rage	
	(b)If Gas	Shallow	Х	Deep	_		
6) Existing Pa	d: Yes or No	Horizontal yes	X		C!	Blos.	21-18
				ipated Thickness a TVD- 5992', LP Target Bas			ociated Pressure- 3921
8) Proposed To	otal Vertical I	Depth: 602	1'				
9) Formation a			Marcellus	S			
10) Proposed	Total Measure	ed Depth:	15417'				
11) Proposed I	Horizontal Le	g Length:	8975.30'	y .			
12) Approxima	ate Fresh Wa	ter Strata De	pths:	371'			
13) Method to	Determine F	resh Water D	Depths:	Nearby Water We	ell		
14) Approxima	ate Saltwater	Depths: 62	3' Salinity	y Profile			
15) Approxima	ate Coal Sean	n Depths: 4	54'				
16) Approxima	ate Depth to I	Possible Voi	d (coal m	ine, karst, other):	Possible Vo	id 454'	
17) Does Prop directly overly				ms Yes	1	No x	
(a) If Yes, pr	ovide Mine I	nfo: Name					
		Depth	;				
		Seam:					
		Owner	r:				

WW-6B	
(10/14)	

API NO. 47- 51

OPERATOR WELL NO. Kathy Mayhew BRK 1H Well Pad Name: Kathy Mayhew PAD

## 18)

# CASING AND TUBING PROGRAM

TYPE	Size (in)	New or Used	Grade	Weight per ft. (lb/ft)	FOOTAGE: For Drilling (ft)	INTERVALS: Left in Well (ft)	CEMENT: Fill-up (Cu. Ft.)/CTS
Conductor	20"	New	H-40	94#	100'	100'	CTS
Fresh Water	13 3/8"	New	H-40	48#	501'	501'	480 sx/CTS
Coal							
Intermediate	9 5/8"	New	J-55	36#	1798'	1798'	686 sx/CTS
Production	5 1/2"	New	HCP-110	20#	15417'	15417'	Lead 796sx tall 2230sx/100' inside interes
Tubing			10.00				
Liners							7



TYPE	Size (in)	Wellbore Diameter (in)	Wall Thickness (in)	Burst Pressure (psi)	Max. Associated Surface Pressure (psi)	Cement Type	Cement Yield (cu. ft./k)
Conductor	20"	30"	0.25	2120	81	Class A	1.19/50% Excess
Fresh Water	13 3/8"	17.5"	0.380	2740	633	Class A	1.19/50% Excess
Coal	9 5/8"	12 1/4"	0.395	3950	1768	Class A	1.19/50% Excess
Intermediate	7"	8 3/4"	0.317	4360	3250	Class A	1.20/15% Excess
Production	5 1/2"	8 3/4"	0.361	12360	9500	Class A	1.20/15% Excess
Tubing							
Liners							

# **PACKERS**

RECEIVED Office of Oil and Gas
SEP 1 9 2018
WV Department of Environmental Protection

WW-6B
(10/14)

API NO. 47-51

OPERATOR WELL NO. Kathy Mayhew BRK 1H

Well Pad Name: Kathy Mayhew PAD

19	Describe	proposed	well:	work.	including	the drilling	and n	lugging	back of	f any pilot hole	•
	DOSCITO	proposed	***	TT OILL,	morading	, uio ai iiiii,	, and p	14551115	ouek of	t unity principlication	•

Drill and stimulate any potential zones between and including the Benson to Marcellus. \*\*If we should encounter a void place basket above and below void area- balance cement to bottom of void and grout from basket to surface. Run casing not less than 20' below void nor more than 50' below void. (\*If freshwater is encountered deeper than anticipated it must be protected, set casing 50' below and cts.)

20) Describe fracturing/stimulating methods in detail, including anticipated max pressure and max rate:

Well will be perforated within the target formation and stimulated with a slurry of water, sand, and chemical additives at a high rate. This will be performed in stages with the plug and perf method along the wellbore until the entire lateral has been stimulated within the target formation. All stage plugs are then drilled out and the well is flowed back to surface. The well is produced through surface facilities consisting of high pressure production unites, vertical separation units, water and oil storage tanks. Max press and anticipated max rate- 9000 lbs @ 80 barrels a minute.

- 21) Total Area to be disturbed, including roads, stockpile area, pits, etc., (acres): 8.20
- 22) Area to be disturbed for well pad only, less access road (acres): 5.96
- 23) Describe centralizer placement for each casing string:

All casing strings will be ran with a centralizer at a minimum of 1 per every 3 joints of casing.

24) Describe all cement additives associated with each cement type:

See Attachment \*\*\*

RECEIVED Office of Oil and Gas

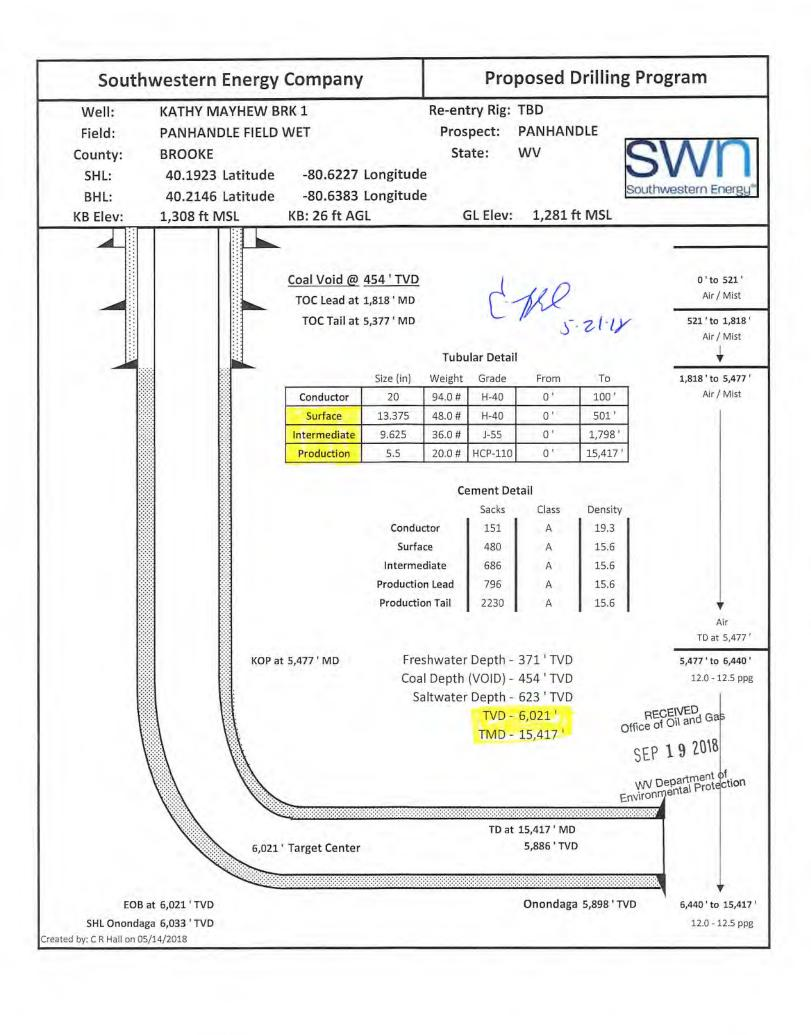
SEP 1 9 2018

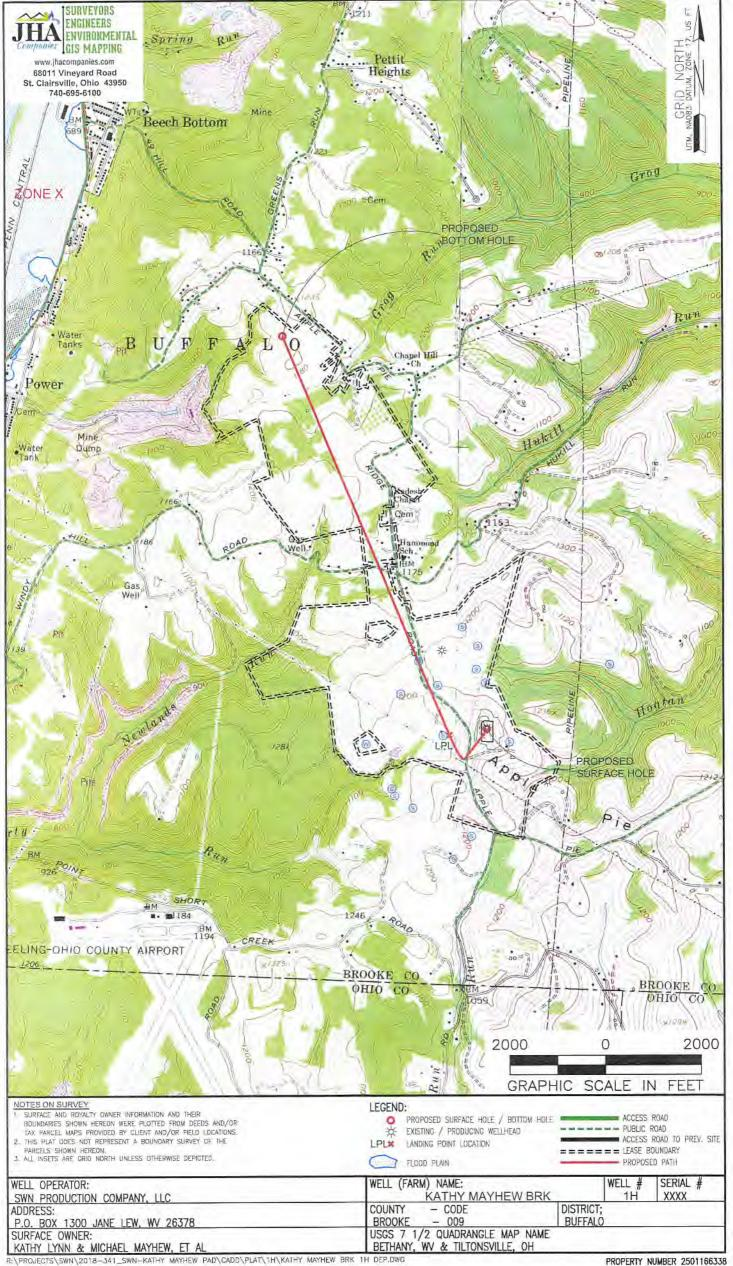
25) Proposed borehole conditioning procedures:


WV Department of Environmental Protection

All boreholes will be conditioned with circulation and rotation for a minimum of one bottoms up and continuing until operator is satisfied with borehole conditions.

\*Note: Attach additional sheets as needed.







	WELL BORE TABLE FOR SURFACE / ROYALTY OF	WNERS
TRACT	SURFACE OWNER (S) / ROYALTY OWNER (R)	TAX PARCEL
1	KATHY LYNN & MICHAEL MAYHEW, ET AL (S/R)	03-842-27
TRACT	SURFACE OWNER	TAX PARCEI
2	JAY GLEN COLLINS	03-841-80
3	JAY GLEN COLLINS	03-841-79
4	SANDRA W. BUTLER	03-841-78
5	SANDRA W. BUTLER	03-B41-72
6	RUTH A. HERCULES	03-B41-88
7.	GARY MORRIS	03-B41-90
В	RUTH A. HERCULES	03-B41-91
9	CHARLES J. SUTER & D. LA VAUGHN	03-B41-94
10	ELIZABETH ELLEN FLUHARTY	03-B41-95
11	ERNEST F. & JOANNE P, CAPP	D3-B41-98
12	ERNEST F. & JOANNE P. CAPP	03-B41-64
13	LORETTA JOAN BASIL	03-841-99
14	CAROL L. DUFFY	03-B36-113
15	MARK PHILLIPS, ET AL	03-836-107
16	WINDSOR POWER HOUSE COAL COMPANY	D3-B36-104

	ADJOINING OWNERS TABLE	
TRACT	SURFACE OWNER	TAX PARCE
A	JOSEPH S. & JANE M. BUREK	03-B47-19
В	JAMES LAMONT	03-B47-1
C	BETSY D. TUSTIN	03-847-2-1
D	DALE T. & MARY R. WOOD	03-B46-46
E	DALE T. & MARY R. WOOD	03-841-84
F	BARRY L. & PATRICIA A. GREATHOUSE (SURV.)	03-841-82
G	ROBERT J. MILLER, JR. & LINDA MILLER	03-B41-47
Н	WILLIAM & DAWNA MILLER (SURV.)	03-B41-61
E	SANDRA W. BUTLER	03-B41-71
J	RONALD C. BUTLER, ET AL	03-841-70
K	FRANK & KELLY AINSCOUGH (SURV.)	03-B41-89
L	FRANK & KELLY AINSCOUGH (SURV.)	03-841-61-
М	DANIEL R. GORBY	03-841-61-
N	COREY CONLEY	03-B41-61-
0	WILLIAM & DAWNA MILLER (SURV.)	03-B41-61
Р	CARL & JUDITH SPENCER (SURV.)	03-B41-65
Q:	EMILY J. HUFFNER	03-B41-65-
R	ERNEST & JOANN P. CAPP (SURV.)	03-B41-63
S	ERNEST & JOANN P. CAPP (SURV.)	03-B41-53
T	ERNEST & JOANN P. CAPP (SURV.)	03-841-52
U	WINDSOR POWER HOUSE COAL COMPANY	03-B41-49
٧	WINDSOR POWER HOUSE COAL COMPANY	03-B36-103
W	WINDSOR POWER HOUSE COAL COMPANY	03-836-101
X	WINDSOR POWER HOUSE COAL COMPANY	03-B35L-36
Y	KEITH L. HAMILTON	03-B36L-35
Z	KEITH L. HAMILTON	03-B36L-37
AA	FLOYD R. & DORIS M. LOUGHRIE	03-B35L-3B
AB	BRIAN L. TESLOVICH	03-B36-145
AC	LYNN COULTER, ET AL	03-B36-143
AD	BEECH BOTTOM VOLUNTEER FIRE DEPARTMENT	03-B36-105

TRACT	ADJOINING OWNERS TABLE SURFACE OWNER	TAX PARCEL
AE	TREVOR SEAN RICHMAN	03-B36-106
AF	MARK A. & MELODY J. ADAMS	03-836-142
AG	FREDERICK B. & JULIE M. DAVIS (SURV.)	03-836-108
AH	DAVID MCCLURE	03-836-110
AL	VEMURI HOME & GARDENS, LLC.	03-B36-111
Au	ROBERT & GEORGIA FATHERINGHAM	03-836-109
AK	MARK A. & MELODY J. ADAMS	03-B36-139
AL	SCOTTY B. & AMY L. COEN (SURV.)	03-836-138
AM	CAROL L. DUFFY	03-B36-113
AN	DONNA HARMS, ET AL	03-B36-115
AO	DONNA HARMS, ET AL	
AP	JEFFERY ALAN FERRY, ET AL	03-836-116
AQ		03-B36-117
-	MARK LLOYD & JOANN VANHORN (SURV.)	03-836-118
AR	JOHN GEORGE, SR. & MAXINE GEORGE	03-B41-100
AS	ERVAN R. COWAN, ET AL	03-841-101
AT	WILLIAM J. & SANDRA L. COCHRAN (SURV.)	03-841-102
AU	WAYNE J. & KASSI JO SMITH (SURV.)	03-B41-103
AV	WAYNE J. & KASSI JO SMITH (SURV.)	03-841-104
.AW	ROGER L. & KAREN A. SNODERLY	03-B41-105
AX	ROGER L. & KAREN A. SNODERLY (SURV.)	03-841-106
AY	KADESH CHAPEL CEMETARY	03-B41-107
AZ	KADESH CHAPEL CEMETARY	03-841-108
BA	REBECCA A. LOWMILLER	D3-B41-96
BB	JEFF & REGINA M. VANCAMP (SURV.)	03-841-97
BC	KADESH CHAPEL CEMETARY	03-841-111
BD	HAROLD GRIFFIN, JR. & LINDA GRIFFIN (SURV.)	03-841-112
BE	HAROLD D. & EVELYN C. GRIFFIN	03-B41-113
BF	RICHARD A. & PRISCILLA OLIVER (SURV.)	03-841-115
BG	GARY A. MORRIS, SR.	03-B41-93
BH	RUTH A. HERCULES	03-B41-92
BI	DEWAYNE E. & ALBERTA J. KELLER (SURV.)	D3-B41-87
BJ	ETHEL I. SCHERICH	03-B41-73
ВК	ETHEL I. SCHERICH	03-841-75
BL	SANDRA W. BUTLER	D3-B41-74
BM	SANDRA W. BUTLER	03-B41-77
BN	SHAWN M. SINES	03-841-85
BO	HENRY MIKELS & BONNIE J. BURKETT (SURV.)	03-B41-85-1
BP	JASON D. & MARY E. WHITE (SURV.)	03-841-86
BO	ROBERT D. HILDEBRAND III & LESLIE C. HILDEBRAND	03-842-63
BR	FRANK G. & KELLY L. AINSCOUGH (SURV.)	03-842-71
BS	HENRY HEINZROTH	03-B42-32
BT	LUTHER GRIZZEL	03-B42-30
BU	LUTHER GRIZZEL	03-B42-31
BV	LUTHER GRIZZEL	03-842-29
BW	ELIZABETH ELLEN FLUHARTY	D3-B47-18
BX	MARK & TRINA PROVENZANO (SURV.)	03-841-80-1
BY	JOSEPH P. SCRIP, SR. & ROBIN M. SCRIP (SURV.)	03-B41-80-2

REVISIONS:	COMPANY:	SWN Production Company, LLC		
	OPERATOR'S WELL #:	KATHY M BRK	DATE: 05-22-2018  DRAWN BY: C. WEHR	
	DISTRICT: BUFFALO	COUNTY: BROOKE	STATE: WV	SCALE: N/A DRAWING NO: 2018-34 WELL LOCATION PLAT

WW-6A1 (5/13)

Operator's Well No.	Kathy	Mayhew	BRK	14
Statement of the contract the			-	

#### INFORMATION SUPPLIED UNDER WEST VIRGINIA CODE Chapter 22, Article 6A, Section 5(a)(5) IN LIEU OF FILING LEASE(S) AND OTHER CONTINUING CONTRACT(S)

Under the oath required to make the verification on page 1 of this Notice and Application, I depose and say that I am the person who signed the Notice and Application for the Applicant, and that —

- (1) the tract of land is the same tract described in this Application, partly or wholly depicted in the accompanying plat, and described in the Construction and Reclamation Plan;
- (2) the parties and recordation data (if recorded) for lease(s) or other continuing contract(s) by which the Applicant claims the right to extract, produce or market the oil or gas are as follows:

Lease Name or
Number Grantor, Lessor, etc. Grantee, Lessee, etc. Roy

Royalty Book/Page

See Exhibit A

#### Acknowledgement of Possible Permitting/Approval In Addition to the Office of Oil and Gas

The permit applicant for the proposed well work addressed in this application hereby acknowledges the possibility of the need for permits and/or approvals from local, state, or federal entities in addition to the DEP, Office of Oil and Gas, including but not limited to the following:

- WV Division of Water and Waste Management
- WV Division of Natural Resources WV Division of Highways
- · U.S. Army Corps of Engineers
- U.S. Fish and Wildlife Service
- County Floodplain Coordinator

The applicant further acknowledges that any Office of Oil and Gas permit in no way overrides, replaces, or nullifies the need for other permits/approvals that may be necessary and further affirms that all needed permits/approvals should be acquired from the appropriate authority before the affected activity is initiated.

Well Operator:	SWN Production Co., LLC	RECEIVED Office of Oil and Gas
By:		
Its:	Staff Lendage	SEP 1 9 2018
		t-ant of

WV Department of Environmental Protection Page I of

EXHIBIT "A"

Attached to and made a part of the State of West Virginia Oil and Gas Permit Form, WW-6A1, by SWN Production Company, LLC., Operator

### Kathy Mayhew BRK 1H Brooke County, West Virginia

#	TMP	LESSOR	LESSEE	ROYALTY	BK/PG
1)	03-0B42-0027-0000-0000	Kathy Lynn Mayhew and James Michael Mayhew	Chesapeake Appalachia, L.L.C.	12.50%	10/439
			SWN Production Company, LLC		30/480
		Andrew G. Romanyak	Chesapeake Appalachia, L.L.C.	12.50%	10/441
			SWN Production Company, LLC		30/480
		Regina Marie Vancamp	Chesapeake Appalachia, L.L.C.	12.50%	10/438
			SWN Production Company, LLC		30/480
2)	03-0B41-0080-0000-0000	Jay G. Collins and Barbara J. Collins	Fortuna Energy Inc.	12.50%	9/864
			Range Resources – Appalachia, LLC		10/159
			Chesapeake Appalachia, LLC		10/552
			SWN Production Company, LLC		30/480
3)	03-0B41-0079-0000-0000	Jay G. Collins	Fortuna Energy Inc.	12.50%	9/864
			Range Resources – Appalachia, LLC		10/159
			Chesapeake Appalachia, LLC		10/552
			SWN Production Company, LLC		30/480
1)	03-0B41-0078-0000-0000	Sandra W. Butler	Chesapeake Appalachia, LLC	18.00%	16/129
			SWN Production Company, LLC		30/480
5)	03-0B41-0072-0000-0000	Sandra W. Butler	Chesapeake Appalachia, LLC	18.00%	16/129
			SWN Production Company, LLC		30/480
6)	03-0B41-0088-0000-0000	Ruth A. Hercules	Chesapeake Appalachia, LLC	18.00%	16/119
			SWN Production Company, LLC	<del>-</del>	30/480
7)	03-0B41-0090-0000-0000	Gary A. Morris, Sr.	Chesapeake Appalachia, LLC	18.00%	18/346
0,	22.27.4.222.222.222	Dukh A Havardan	SWN Production Company, LLC	40.000/	30/480
8)	03-0841-0091-0000-0000	Ruth A. Hercules	Chesapeake Appalachia, LLC	18.00%	16/119
			SWN Production Company, LLC		30/480
9)	03-0B41-0094-0000-0000	D. LaVaughn Suter	Chesapeake Appalachia, LLC	18.00%	18/351
			SWN Production Company, LLC		30/480
10)	03-0B41-0095-0000-0000	Elizabeth E. Fluharty	Chesapeake Appalachia, LLC	17.00%	19/475
	nv inv	<u>Q</u>	SWN Production Company, LLC		30/480
11)	03-0B41-0098-0000-00∰€	ि क्लिnest F. Capp & Joann P Capp	Great Lakes Energy Partners, L.L.C.	18.00%	10/103
	nen	of CE	Range Resources – Appalachia, LLC		20/733
	Department of mental Protection	RECEIVED of Oil and Gas			

EXHIBIT "A" Attached to and made a part of the State of West Virginia Oil and Gas Permit Form, WW-6A1, by SWN Production Company, LLC., Operator Kathy Mayhew BRK 1H Brooke County, West Virginia

			Chesapeake Appalachia, LLC		10/552
			SWN Production Company, LLC		30/480
12)	03-0841-0064-0000-0000	Ernest F. Capp & Joann P Capp	Great Lakes Energy Partners, L.L.C.	18.00%	10/103
			Range Resources – Appalachia, LLC		20/733
			Chesapeake Appalachia, LLC		10/552
			SWN Production Company, LLC		30/480
13)	03-0B41-0099-0000-0000	Loretta J. Basil, a/k/a Loretta Joan Basil	Chesapeake Appalachia, LLC	18.00%	19/579
ľ			SWN Production Company, LLC		30/480
14)	03-0B36-0113-0000-0000	James William Debevoise	Chesapeake Appalachia, LLC	18.00%	24/348
			SWN Production Company		30/480

12)	03-0041-0004-0000-0000	Linesci. Capp & Joannii Capp	Great Lakes Ellergy Partitlers, L.L.C.	18.00%	10/103
			Range Resources – Appalachia, LLC		20/733
			Chesapeake Appalachia, LLC		10/552
			SWN Production Company, LLC		30/480
13)	03-0B41-0099-0000-0000	Loretta J. Basil, a/k/a Loretta Joan Basil	Chesapeake Appalachia, LLC	18.00%	19/579
			SWN Production Company, LLC		30/480
14)	03-0B36-0113-0000-0000	James William Debevoise	Chesapeake Appalachia, LLC	18.00%	24/348
			SWN Production Company		30/480
		Raymond D. Debevoise	Chesapeake Appalachia, LLC	18.00%	24/343
			SWN Production Company, LLC		30/480
		Carol Lee Duffy	SWN Production Company, LLC	14.00%	32/569
		Betty Gay Fisher	Chesapeake Appalachia, LLC	18.00%	24/338
			SWN Production Company, LLC		30/480
15)	03-0B36-0107-0000-0000	Gail Phillips Atkinson	Chesapeake Appalachia, L.L.C.	18.00%	19/186
			SWN Production Company, LLC		30/480
		George W. Grimm	Chesapeake Appalachia, L.L.C.	18.00%	19/174
			SWN Production Company, LLC		30/480
		Mark Phillips	Chesapeake Appalachia, L.L.C.	18.00%	19/180
			SWN Production Company, LLC		30/480
		Alfred Schell	Chesapeake Appalachia, L.L.C.	18.00%	18/329
		·	SWN Production Company, LLC		30/480
16)	03-B36-0104-0000-0000	CNX Gas Company, LLC	SWN Production Company, LLC	21.00%	48/112



SWN Production Company, LLC P O Box 12359 Spring, Texas 77391-2359

www.swn.com

September 18, 2018

Ms. Laura Adkins WV DEP Office of Oil & Gas 601 57<sup>th</sup> St., SE Charleston, WV 25304

**RE:** SWN's proposed New Well: Kathy Mayhew BRK 1H, Kathy Mayhew BRK 3H, & Kathy Mayhew BRK 201H in Brooke County, West Virginia, Drilling under Hukill Run Road & Beech Bottom Hill Road.

Dear Ms. Adkins:

SWN Production Company, LLC ("SWN") is applying for a drilling permit for the above referenced well. The State of West Virginia has raised some concern as to SWN's right to drill Hukill Run Road & Beech Bottom Hill Road. Please be advised that SWN has leased all mineral owners under said route as it relates to the above-referenced well and unit.

Thank you.

Sincerely,

Gary Nuckolls Staff Landman

SWN Production Company, LLC

PO Box 1300

Jane Lew, WV 26378

Office of Oil and Gas

SEP 19 2018

WV Department of Environmental Protection

R2 NV+°