

west virginia department of environmental protection

Office of Oil and Gas 601 57th Street, S.E. Charleston, WV 25304 (304) 926-0450 fax: (304) 926-0452 Jim Justice , Governor Austin Caperton , Cabinet Secretary www.dep.wv.gov

Tuesday, September 12, 2017 WELL WORK PERMIT Horizontal 6A / New Drill

SWN PRODUCTION COMPANY, LLC POST OFFICE BOX 12359

SPRING, TX 773914954

Re: Permit approval for KATHY MAYHEW BRK 3H

47-009-00216-00-00

This well work permit is evidence of permission granted to perform the specified well work at the location described on the attached pages and located on the attached plat, subject to the provisions of Chapter 22 of the West Virginia Code of 1931, as amended, and all rules and regulations promulgated thereunder, and to any additional specific conditions and provisions outlined in the pages attached hereto. Notification shall be given by the operator to the Oil and Gas Inspector at least 24 hours prior to the construction of roads, locations, and/or pits for any permitted work. In addition, the well operator shall notify the same inspector 24 hours before any actual well work is commenced and prior to running and cementing casing. Spills or emergency discharges must be promptly reported by the operator to 1-800-642-3074 and to the Oil and Gas Inspector.

Please be advised that form WR-35, Well Operators Report of Well Work is to be submitted to this office within 90 days of completion of permitted well work, as should form WR-34 Discharge Monitoring Report within 30 days of discharge of pits, if applicable. Failure to abide by all statutory and regulatory provisions governing all duties and operations hereunder may result in suspension or revocation of this permit and, in addition, may result in civil and/or criminal penalties being imposed upon the operators.

Per 35 CSR 4-5.2.g this permit will expire in two (2) years from the issue date unless permitted well work is commenced. If there are any questions, please feel free to contact me at (304) 926-0450.

Operator's Well Number: KATHY MAYHEW BRK 3H

Farm Name: KATHY LYNN & MICHAEL MAYHEW, ETAL

James A. Martin

Chief

U.S. WELL NUMBER: 47-009-00216-00-00

Horizontal 6A / New Drill

Date Issued: 9/12/2017

Promoting a healthy environment.

API Number:	
-------------	--

PERMIT CONDITIONS

047-009-00216

West Virginia Code § 22-6A-8(d) allows the Office of Oil and Gas to place specific conditions upon this permit. Permit conditions have the same effect as law. Failure to adhere to the specified permit conditions may result in enforcement action.

CONDITIONS

- This proposed activity may require permit coverage from the United States Army Corps of Engineers (USACE). Through this permit, you are hereby being advised to consult with USACE regarding this proposed activity.
- 2. If the operator encounters an unanticipated void, or an anticipated void at an unanticipated depth, the operator shall notify the inspector within 24 hours. Modifications to the casing program may be necessary to comply with W. Va. Code § 22-6A-5a (12), which requires drilling to a minimum depth of thirty feet below the bottom of the void, and installing a minimum of twenty (20) feet of casing. Under no circumstance should the operator drill more than one hundred (100) feet below the bottom of the void or install less than twenty (20) feet of casing below the bottom of the void.
- 3. When compacting fills, each lift before compaction shall not be more than 12 inches in height, and the moisture content of the fill material shall be within limits as determined by the Standard Proctor Density test of the actual soils used in specific engineered fill, ASTM D698, Standard Test Method for Laboratory Compaction Characteristics of Soil Using Standard Effort, to achieve 95 % compaction of the optimum density. Each lift shall be tested for compaction, with a minimum of two tests per lift per acre of fill. All test results shall be maintained on site and available for review.
- 4. Operator shall install signage per § 22-6A-8g (6) (B) at all source water locations included in their approved water management plan within 24 hours of water management plan activation.
- 5. Oil and gas water supply wells will be registered with the Office of Oil and Gas and all such wells will be constructed and plugged in accordance with the standards of the Bureau for Public Health set forth in its Legislative rule entitled *Water Well Regulations*, 64 C.S.R. 19. Operator is to contact the Bureau of Public Health regarding permit requirements. In lieu of plugging, the operator may transfer the well to the surface owner upon agreement of the parties. All drinking water wells within fifteen hundred feet of the water supply well shall be flow tested by the operator upon request of the drinking well owner prior to operating the water supply well.
- 6. Pursuant to the requirements pertaining to the sampling of domestic water supply wells/springs the operator shall, no later than thirty (30) days after receipt of analytical data provide a written copy to the Chief and any of the users who may have requested such analyses.
- 7. 24 hours prior to the initiation of the completion process the operator shall notify the Chief or his designee.
- 8. During the completion process the operator shall monitor annular pressures and report any anomaly noticed to the chief or his designee immediately.
- 9. If any explosion or other accident causing loss of life or serious personal injury occurs in or about a well or well work on a well, the well operator or its contractor shall give notice, stating the particulars of the explosion or accident, to the oil and gas inspector and the Chief, within 24 hours of said accident.
- 10. During the casing and cementing process, in the event cement does not return to the surface, the oil and gas inspector shall be notified within 24 hours.

API Number:	

PERMIT CONDITIONS

047-009-00216

11. The operator shall provide to the Office of Oil and Gas the dates of each of the following within 30 days of their occurrence: completion of construction of the well pad, commencement of drilling, cessation of drilling, completion of any other permitted well work, and completion of the well. Such notice shall be provided by sending an email to DEPOOGNotify@wv.gov.

API NO. 47-51 047-009-00216

OPERATOR WELL NO. Kathy Mayhew BRK 3H

Well Pad Name: Kathy Mayhew PAD

STATE OF WEST VIRGINIA DEPARTMENT OF ENVIRONMENTAL PROTECTION, OFFICE OF OIL AND GAS WELL WORK PERMIT APPLICATION

1) Well Operat	or: SWN Produ	uction Co., LLC	49447757	Brooke	1- Buffak 247-Bethany/641
			Operator ID	County	District Quadrangle
2) Operator's V	Well Number: Ka	thy Mayhew BF	RK 3H Well Pa	d Name: Ka	thy Mayhew PAD
3) Farm Name	Surface Owner:	Kathy Lynn & Michael	el, ETAL Public Ro	ad Access: A	pple Pie Ridge Road
4) Elevation, co	urrent ground:	1281' E	levation, proposed	l post-construe	ction: 1281'
5) Well Type	(a) Gas X	Oil		lerground Stor	
	Other				
	(b)If Gas Sha	llow x	Deep		
	Hor	rizontal x			50
Existing Pad	l: Yes or No yes			1	Jul 5.9.17
7) Proposed Ta	rget Formation(s), Depth(s), Antic	cipated Thickness	and Associate	ed Pressure(s): kness- 41', Associated Pressure- 3615
			24.4 (80) (2)	Anticipated Inic	kness- 41', Associated Pressure- 3615
	tal Vertical Dept				
	t Total Vertical D	The second second	S		
10) Proposed T	otal Measured D	epth: 13474'	13414		
11) Proposed H	lorizontal Leg Le	ngth: 706	3.32		
12) Approxima	te Fresh Water S	trata Depths:	371'		
13) Method to	Determine Fresh	Water Depths:	from nearby water	er wells and p	petrophysical analysis
	te Saltwater Dept				
15) Approxima	te Coal Seam De	pths: 454'			
16) Approxima	te Depth to Possi	ble Void (coal m	ine, karst, other):	None that w	e are aware of.
17) Does Propo directly overlyi	osed well location ing or adjacent to	contain coal sea an active mine?	ms Yes	1	Ло <u>х</u>
(a) If Yes, pro	ovide Mine Info:	Name:			
		Depth:			
		Seam:			
		Owner:			
Office o	CEIVED f Oil and G	eas			Page 1 of 3

AUG 28 2017

WV Department of Environmental Protection WW-6B (10/14) API NO. 47-51 -

OPERATOR WELL NO. Kathy Mayhew BRK 3H
Well Pad Name: Kathy Mayhew PAD

18)

CASING AND TUBING PROGRAM

ТҮРЕ	Size (in)	New or Used	Grade	Weight per ft. (lb/ft)	FOOTAGE: For Drilling (ft)	INTERVALS: Left in Well (ft)	CEMENT: Fill-up (Cu. Ft.)/CTS
Conductor	20"	New	H-40	94#	100'	100'	CTS
Fresh Water	13 3/8"	New	H-40	48#	501'	501'	480 sx/CTS
Coal	9 5/8"	New	J-55	36#	1797'	1797'	685 sx/CTS
Intermediate	7"	New	Hep-110	20#	If Needed	If Needed	If Needed/As Needed
Production	5 1/2"	New	HCP-110	20#	13474'	13474'	Lead 801sx tail 1793sx/100' inside in term
Tubing	2 3/8'	New	HCP-110	4.7#	Approx. 6053'	Approx. 6053'	1
Liners							

C. SEO 5.9.17

ТҮРЕ	Size (in)	Wellbore Diameter (in)	Wall Thickness (in)	Burst Pressure (psi)	Max. Associated Surface Pressure (psi)	Cement Type	Cement Yield (cu. ft./k)
Conductor	20"	30"	0.25	2120	81	Class A	1.19/50% Excess
Fresh Water	13 3/8"	17.5"	0.380	2740	633	Class A	1.19/50% Excess
Coal	9 5/8"	12 1/4"	0.395	3950	1768	Class A	1.19/50% Excess
Intermediate	7"	8 3/4"	0.317	4360	3250	Class A	1.20/15% Excess
Production	5 1/2"	8 3/4"	0.361	12360	9500	Class A	1.20/15% Excess
Tubing	2 3/8"	4.778"	0.190				
Liners							

PACKERS

10K Arrowset AS1-X	
5 1/2"	

RECEIVED Office of Oil and Gas

JUN 8 2017

WW-6B	
(10/14)	

API NO. 47-51 - 047-009-00216

OPERATOR WELL NO. Kathy Mayhew BRK 3H

Well Pad Name: Kathy Mayhew PAD

19`) Describe	proposed	well	work.	including	g the o	drilling	and p	lugging	back o	of anv	pilot ho	ole:
,	, ~ • • • • • •	p.			***********		~	P	-~			PILOUIA	,,,,,,,,,,,,,,,,,,,,,,,,,,,,,,,,,,,,,,,

Drill and stimulate any potential zones between and including the Benson to Marcellus. **If we should encounter a void place basket above and below void area- balance cement to bottom of void and grout from basket to surface. Run casing not less than 20' below void nor more than 50' below void. (*If freshwater is encountered deeper than anticipated it must be protected, set casing 50' below and cts.)

20) Describe fracturing/stimulating methods in detail, including anticipated max pressure and max rate:

Well will be perforated within the target formation and stimulated with a slurry of water, sand, and chemical additives at a high rate. This will be performed in stages with the plug and perf method along the wellbore until the entire lateral has been stimulated within the target formation. All stage plugs are then drilled out and the well is flowed back to surface. The well is produced through surface facilities consisting of high pressure production unites, vertical separation units, water and oil storage tanks. Max press and anticipated max rate- 9000 lbs @ 80 barrels a minute.

- 21) Total Area to be disturbed, including roads, stockpile area, pits, etc., (acres): 8.20
- 22) Area to be disturbed for well pad only, less access road (acres): 5.96
- 23) Describe centralizer placement for each casing string:

All casing strings will be ran with a centralizer at a minimum of 1 per every 3 joints of casing.

24) Describe all cement additives associated with each cement type:

See Attachment ***

25) Proposed borehole conditioning procedures:

All boreholes will be conditioned with circulation and rotation for a minimum of one bottoms up and continuing until operator is satisfied with borehole conditions.

RECEIVED Office of Oil and Gas

JUN 8 2017

*Note: Attach additional sheets as needed.

WV Department of Environmental Protection **Schlumberger Cement Additives**

	-		ger Cement Additives	
	Product Name	Product Use	Chemical Name	CAS Number
Surface	5001	accelerator	calcium chloride	10043-52-4
Intermediate Surface	5001	accelerator	calcium chloride	10043-52-4
	D080	dispersant	sodium polynaphthalene sulfonate	9008-63-3
Ö,	D801	retarder	aromatic polymer derivative	propriatary
Kick Off Plug	D047	antifoam	polypropylene głycol	25322-69-4
	D167	fluid loss	aliphatic amide polymer	propriatary
	D154	extender	non-crystalline silica	7631-86-9
	D400	gas migration	boric acid	10043-35-3
			polypropylene glycol	25322-69-4
pe	D046	antifoam	fullers earth (attapulgite)	8031-18-3
Production-Lead			chrystalline silica	14808-60-7
돭	D201	retarder	metal oxide	propriatary
äp			sulphonated synthetic polymer	propriatary
7.6	D202	dispersant	formaldehyde (impurity)	propriatary
			polypropylene glycol	25322-69-4
	D046	antifoam	fullers earth (attapulgite)	8031-18-3
	D167	fluid loss	aliphatic amide polymer	propriatary
퍫			sodium polynaphthalene sulfonate	9008-63-3
Į į	D065	dispersant	sodium sulfate	7757-82-6
Production-Tall			chrystalline silica	14808-60-7
odin	D201	retarder	metal oxide	propriatary
4	D153	anti-settling	chrystalline silica	14808-60-7

RECEIVED Office of Oil and Gas

JUN 8 2017

WV Department of Environmental Protection



SWN Production Company, LLC P O Box 12359 Spring, Texas 77391-2359 www.swn.com

May 16, 2017

Ms. Laura Adkins Office of Oil & Gas 601 57th Street Charleston, WV 25304

RE: Proposed New Well Kathy Mayhew BRK 3H

Dear Ms. Adkins

SWN has reviewed the area of the above mentioned well and discovered no shallow wells within 500' of the lateral. This well is situated on the Mayhew's property, in Buffalo District, Brooke County, West Virginia.

If you have any questions or desire additional information, please me at 304-884-1614

Thank you.

Sincerely,

Brittany Woody

Regulatory Analyst

Southwestern Energy Production Company, LLC

PO Box 1300

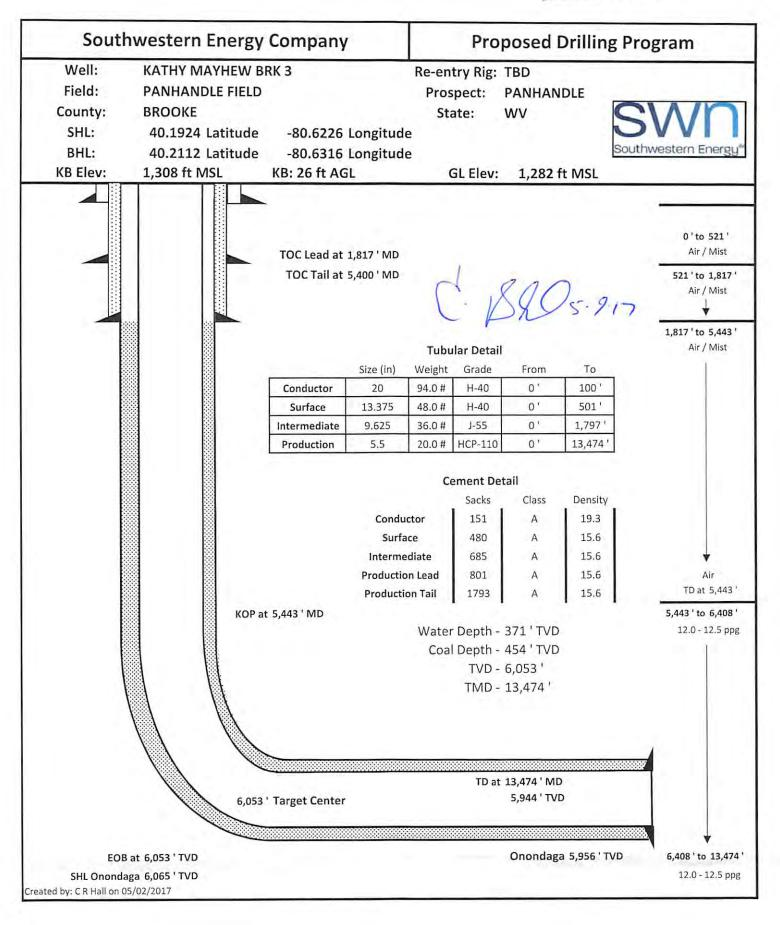
Jane Lew, WV 26378

R2 ~V+°

RECEIVED Office of Oil and Gas

JUN 8 2017

WV Department of Environmental Protection



WW-9 (4/16)

JUN 8 2017

047-009-00216

API Number 47 - 09

Operator's Well No. Kathy Mayhew BRK 3H

WV Department of STATE OF WEST VIRGINIA Environmental Protection OFFICE OF OIL AND GAS

FLUIDS/ CUTTINGS DISPOSAL & RECLAMATION PLAN

Operator Name SWN Production Company, LLC	OP Code _494512924
Watershed (HUC 10) Upper Ohio Wheeling	Quadrangle Bethany
Do you anticipate using more than 5,000 bbls of water to comple Will a pit be used? Yes No V	ete the proposed well work? Yes V No No
If so, please describe anticipated pit waste:closed loop	system in place at this time- cuttings will be taken to a permitted landfill
Will a synthetic liner be used in the pit? Yes	No If so, what ml.?
Proposed Disposal Method For Treated Pit Wastes:	
Land Application	
Underground Injection (UIC Permit I	
	d well, API # will be included with the WR-34/DDMR &/or permit addendum
Off Site Disposal (Supply form WW-	9 for disposal location) put in steel tanks and reused or taken to a permitted disposal facility
Other (Explain_flow back fluids will be p	put in steel tanks and reused or taken to a permitted disposal facility
Will closed loop system be used? If so, describe: _yes	ALP
Drilling medium anticipated for this well (vertical and horizontal)? Air, freshwater, oil based, etc. ardnill to KOP, fluid drill with SOBM from KOP to TD
-If oil based, what type? Synthetic, petroleum, etc. synt	thetic oil base
Additives to be used in drilling medium? see attached sheets	
Drill cuttings disposal method? Leave in pit, landfill, removed o	ffsite, etc. landfill
-If left in pit and plan to solidify what medium will be u	sed? (cement, lime, sawdust)
-Landfill or offsite name/permit number? meadow SWF-1032, SS g	grading SWF-4902, Northwestern SWF-1025, Short Creek 1034/WV0109517/CID28726, Carbon Limeston 28726-CID28726
Arden Landfill 100/2, American 02-12954, Coun	try vvide 38390/CID38390, Pine Grove 13688
Permittee shall provide written notice to the Office of Oil and Ga West Virginia solid waste facility. The notice shall be provided where it was properly disposed.	within 24 hours of rejection and the permittee shall also disclose
on August 1, 2005, by the Office of Oil and Gas of the West Virg provisions of the permit are enforceable by law. Violations of law or regulation can lead to enforcement action. I certify under penalty of law that I have personally application form and all attachments thereto and that, based	onditions of the GENERAL WATER POLLUTION PERMIT issued ginia Department of Environmental Protection. I understand that the any term or condition of the general permit and/or other applicable examined and am familiar with the information submitted on this on my inquiry of those individuals immediately responsible for ue, accurate, and complete. I am aware that there are significant ity of fine or imprisonment.
Company Official Signature	
Company Official (Typed Name) Dee Southall	
Company Official Title Regulatory Supervisor	
154	10.2
Subscribed and sworn before me this day of	, 20 OFFICIAL SEAL
Brittany & Moody	Notary Public BRITTANY R WOO 3302 Old Elkins Road
My commission expires \\\\\\\\\\\\\\\\\\\\\\\\\\\\\\\\\\\\	Buckhannon, WV 262

Drilling Mediums

Synthetic Oil

Brine

Barite

Calcium Chloride

Lime

Organophilic Bentonite

Primary and Secondary Emulsifiers

Gilsonite

Calcium Carbonate

Friction Reducers

RECEIVED Office of Oil and Gas

JUN 8 2017

WV Department of Environmental Protection

Proposed Revegetation Treatment: Acres Disturbed 8.20	Prevegetation pH	
Limeas determined by pH test min. 2 Tons/acre or to correct to pH	H 5.96	
Fertilizer type 10-20-20		
Fertilizer amount_600II	bs/acre	
Mulch_ Hay/Straw 2.5Tons/	/acre	
See	ed Mixtures	
Temporary	Permanent	
Seed Type Ibs/acre **See Attachment	Seed Type lbs	s/acre
Attach: Maps(s) of road, location, pit and proposed area for land applic	cation (unless engineered plans including this in	fo have bee
Maps(s) of road, location, pit and proposed area for land applied provided). If water from the pit will be land applied, include discreage, of the land application area. Photocopied section of involved 7.5' topographic sheet.	cation (unless engineered plans including this in imensions (L x W x D) of the pit, and dimension	s (L x W),
Maps(s) of road, location, pit and proposed area for land application provided). If water from the pit will be land applied, include discreage, of the land application area. Photocopied section of involved 7.5' topographic sheet.	cation (unless engineered plans including this in imensions (L x W x D) of the pit, and dimension	ıs (L x W),
Maps(s) of road, location, pit and proposed area for land applied provided). If water from the pit will be land applied, include discreage, of the land application area. Photocopied section of involved 7.5' topographic sheet.	cation (unless engineered plans including this in imensions (L x W x D) of the pit, and dimension	as (L x W),
Maps(s) of road, location, pit and proposed area for land applied provided). If water from the pit will be land applied, include discreage, of the land application area. Photocopied section of involved 7.5' topographic sheet.	cation (unless engineered plans including this in imensions (L x W x D) of the pit, and dimension	Gas
Maps(s) of road, location, pit and proposed area for land applied provided). If water from the pit will be land applied, include discreage, of the land application area. Photocopied section of involved 7.5' topographic sheet.	cation (unless engineered plans including this infimensions (L x W x D) of the pit, and dimension RECEIVED Office of Oil and	Gas



WVD Seeding Specification



To Order Seed contact Lyndsi Eddy Flippo office 570-996-4271 cell 501-269-5451 lyndsi_eddy@swn.com

(please allow 7 to 10 days for delivery)

NON-ORGANIC PROPERTIES

Seed Mixture: ROW Mix	SWI	N Supplied
Orchardgrass	40%	
Timothy	15%	
Annual Ryegrass	15%	
Brown Top Millet	5%	
Red Top	5%	
Medium Red Clover	5%	All legumes are
White Clover	5%	innoculated at 5x normal
Birdsfoot Trefoil	5%	rate
Rough Bluegrass	5%	
Apply @ 100lbs per acre April 16th- Oct. 14th		Apply @ 200lbs per acre Oct. 15th- April 15th PLUS bs per acre of Winter Wheat

SOIL AMENDMENTS

10-20-20 Fertilizer	*Apply @ 500lbs per Acre
Pelletized Lime	Apply @ 2 Tons per Acre
	*unless otherwise dictated by soil test results

Seeding Calculation Information:

1452' of 30' ROW/LOD is One Acre 871' of 50' ROW/LOD is One Acre 622' of 70' ROW/LOD is One Acre

Synopsis:

Every 622 linear feet in a 70' ROW/LOD, you should be using (2) 50lb bags of seed, (4) 50lb bags of fertilizer and (80) 50lb bags of Lime (2x seed in winter months + 50lb Winter Wheat/ac).

Special Considerations:

Landowner Special Considerations including CREP program participants require additional guidance that is not given here. Discuss these requirements with SWN supervision at the beginning of the project to allow time for special seed delivery.

ORGANIC PROPERTIES

Seed Mixture: SWN Production Organic I	Vlix	SWN Supplied	
Organic Timothy	50%	of a	_
Organic Red or White Clover	50%		
OR			
Organic Perennial Ryegrass	50%		
Organic Red or White Clover	50%		
Apply @ 100lbs per acre		Apply @ 200lbs per acre	
April 16th- Oct. 14th		Oct. 15th- April 15th	
Organic Fertilizer @ 200lbs per Acre		Pelletized Lime @ 2 Tons per Acre	

WETLANDS (delineated as jurisdictional wetlands)

Seed Mixture: Wetland Mix	SWN S	upplied
VA Wild Ryegrass	20%	
Annual Ryegrass	20%	
Fowl Bluegrass	20%	
Cosmos 'Sensation'	10%	
Redtop	5%	RECEIVED _
Golden Tickseed	5%	Office of Oil and Gas
Maryland Senna	5%	JUN 8 2017
Showy Tickseed	5%	JUN 8 2017
Fox Sedge	2.5%	WV Department of Environmental Protection
Soft Rush	2.5%	Environmental Protection
Woolgrass	2.5%	
Swamp Verbena	2.5%	
Apply @ 25lbs per acre		Apply @ 50lbs per acre
April 16th- Oct. 14th		Oct. 15th- April 15th

NO FERTILIZER OR LIME INSIDE WETLAND LIMITS

MARCELLUS WELL DRILLING PROCEDURES AND WELL SITE SAFETY PLAN



SWN Production Company, LLC 179 Innovation Drive Jane Lew, West Virginia 26378

API NO. 47-XXX-XXXXX
WELL NAME: Kathy Mayhew BRK 3H
Bethany QUAD
Buffalo DISTRICT
Brooke COUNTY, WEST VIRGINIA

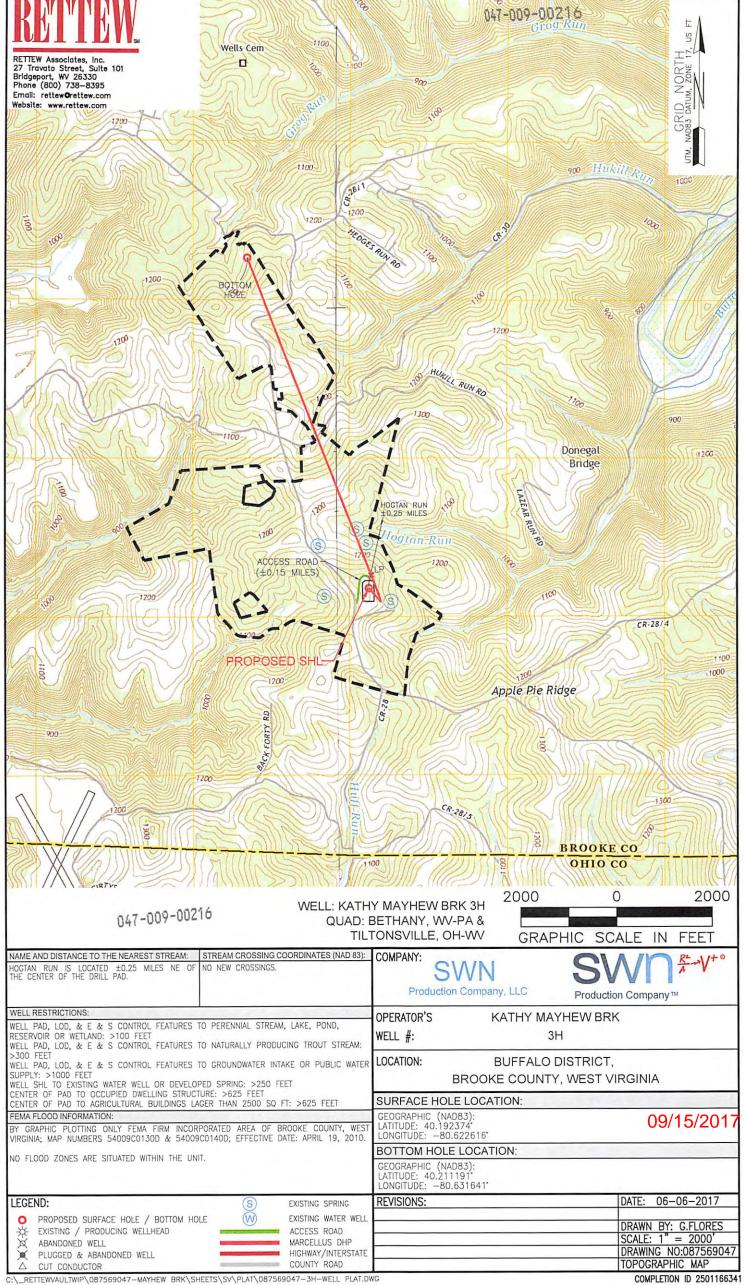
Submitted by:		
Dee Southall	Date:	5/1/2017
Title: Regulatory Supervisor	SWN P	roduction Co., LLC
Title: On the Can Zypant	Date:	5.9-17
Approved by:		
	Date:	Per .
Title:		

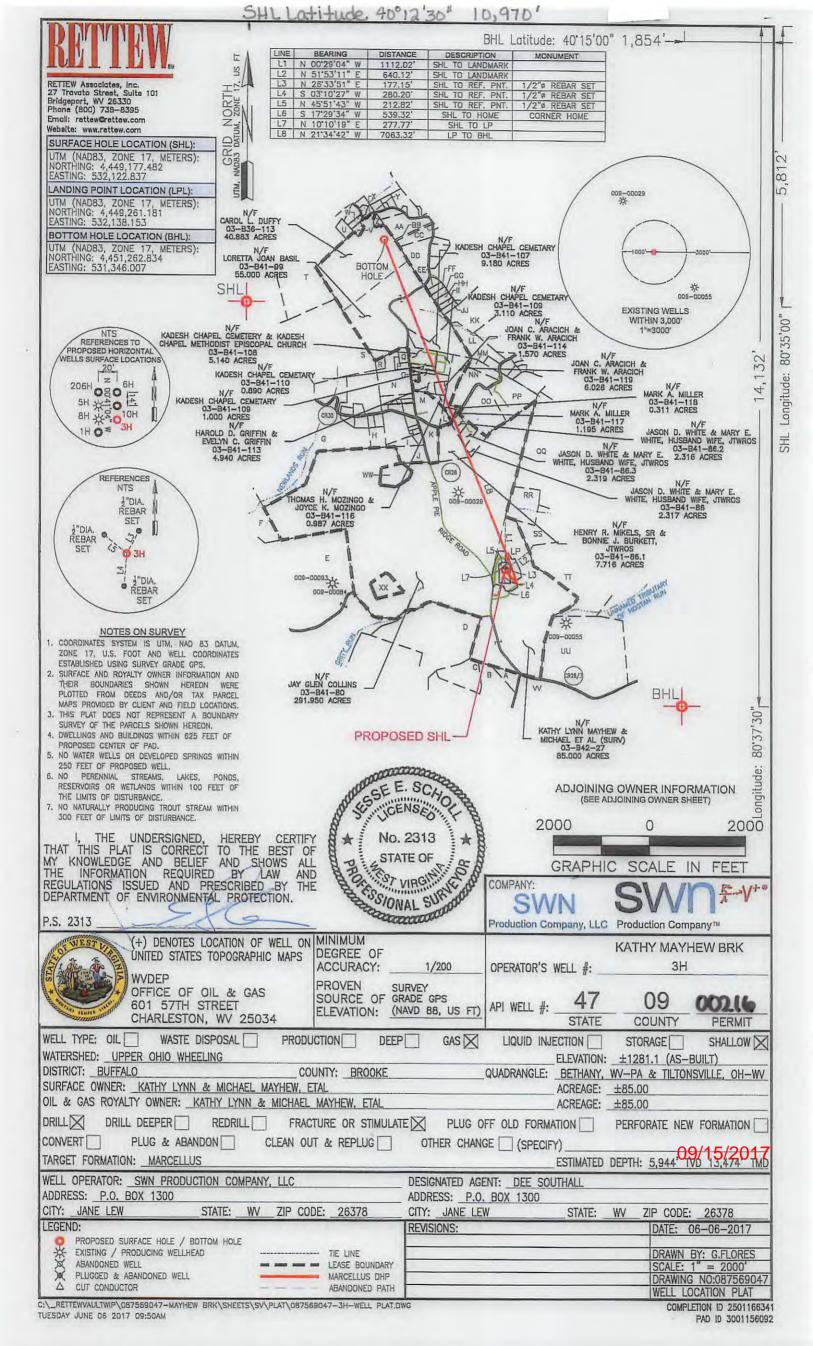
SWN PRODUCTION COMPANY, LLC

RECEIVED Office of Oil and Gas

JUN 8 2017

WV Department of Environmental Protection







ADJOINING OWNERS

ADJOINING PROPERTIES

TRACT	ADJOINING PROPERTIES ADJOINING PROPERTY OWNERS	TAX PARCEL	ACRES
Α	JAMES LAMONT	03-B47-1	2.190±
В	BETSY D. TUSTIN	03-B47-2.1	54.030±
C	DALE T. & MARY R. WOOD	03-B46-46	7.5130±
D	DALE T. & MARY R. WOOD	03-B41-84	
E	BARRY L. & PATRICIA A. GREATHOUSE	03-B41-82	47.800±
F	ROBERT J. JR. & LINDA MILLER	03-B41-47	229.000±
G	WILLIAM & DAWNA MILLER	03-B41-61	209.000±
Н	SANDRA W. BUTLER	03-B41-71	92.890±
1	SANDRA W. BUTLER	03-B41-71	3.000±
J	JAY G. COLLINS	03-B41-79	2.810±
K	SHAWN M. SINES	03-B41-79	5.500±
1	HARRY W. & TONETTE ALWARD, ET AL		5.612±
М		03-B41-117.1	1.205±
N	RICHARD A. & PRISCILLA OLIVER	03-B41-115	6.930±
0	ELIZABETH ELLEN FLUHARTY	03-B41-95	11.242
P	HAROLD JR. & LINDA GRIFFIN	03-B41-112	0.750±
	JEFF & REGINA M. VANCAMP	03-B41-97	1.000±
Q	REBECCA A. LOWMILLER	03-B41-96	2.000±
R	ERNEST F. & JOANNE P. CAPP	03-B41-98	1.000±
S	ERNEST F. & JOANNE P. CAPP	03-B41-64	49.270±
T	MARK PHILLIPS & GAIL ATKINSON, ET AL	03-B36-107	40.100±
U	DAVID MCCLURE	03-B36-110	2.000±
٧	VEMURI HOME & GARDEN LLC.	03-B36-111	0.920±
W	ROBERT & GEROGIA FATHERINGHAM	03-B36-109	1.000±
Χ	MARK A. & MELODY J ADAMS	03-B36-139	1.410±
Y	SCOTTY B. & AMY L. COEN	03-B36-138	0.960±
Z	MARK LLOYD & JOANN VANHORN	03-B36-112	1.630±
AA	DONNA HARMS, ET AL	03-B36-115	6.061±
BB	DONNA HARMS, ET AL	03-B36-116	0.490±
CC	JEFFREY ALAN FERRY, ET AL	03-B36-117	4.040±
DD	MARK LLOYD & JOANN VANHORN	03-B36-118	7.650±
EE	JOHN GEORGE SR. & MAXINE GEORGE	03-B41-100	1.200±
FF	ERVAN R. COWAN; RICHARD; DIGHT, DIANE & TENNANT, JODY	03-B41-101	1.000±
GG	WILLIAM J. & SANDRA L. COCHRAN	03-B41-102	1.000±
HH	WILLIAM J. & KASSI JO SMITH	03-B41-103	1.000±
11	WILLIAM J. & KASSI JO SMITH	03-B41-104	0.870±
JJ	JEROMY R. SADLER	03-B41-105	0.900±
KK	ROGER L. & KAREN A. SNODERLY	03-B41-106	14.580±
LL	KADESH CHAPEL CEMETARY	03-B41-107	9.180±
MM	MICHAEL TODD ELLIOTT & YOLANDA S.	03-B42-62	4.550±
NN	AUDRA EDWARD REFFITT, ET AL	03-B41-118.2	8.000±
00	ROBERT D. II, & LESLIE C. HILDEBRAND	03-B42-63	14.069±
PP	FRANK G. & KELLY L. AINSCOUGH	03-B42-71	12.554±
QQ	HENRY HEINZEROTH	03-B42-32	140.520±
RR	LUTHER GRIZZEL	03-B42-30	10.480±
SS	LUTHER GRIZZEL	03-B42-31	18.870±
П	LUTHER GRIZZEL	03-B42-29	79.130±
UU	ELIZABETH ELLEN FLUHARTY	03-B47-18	52.000±
VV	JOSEPH S. & JANE M. BUREK	03-B47-19	117.680±
WW	JOSEPH P. SR, & ROBIN M. SCRIP	03-B41-80.2	5.041±
XX	MARK & TRINA PROVENZANO	03-B41-80.1	5.000±

REVISIONS:	COMPANY:	SWN Production Company, LLC	SWI Production Company	09/15/201
	OPERATOR'S WELL #:	KATHY MAYHEW BRK 3H		DATE: 06-06-2017 DRAWN BY: G.FLORES
	LOCATION:	BUFFALO DISTRICT, BROOKE COUNTY, WEST VIRO	GINIA	SCALE: N/A DRAWING NO:08756904 ADJOINING OWNERS

Operator's Well No. KATHY MAYHEW BRK 34

WW-6A1 (5/13)

INFORMATION SUPPLIED UNDER WEST VIRGINIA CODE Chapter 22, Article 6A, Section 5(a)(5) IN LIEU OF FILING LEASE(S) AND OTHER CONTINUING CONTRACT(S)

Under the oath required to make the verification on page 1 of this Notice and Application, I depose and say that I am the person who signed the Notice and Application for the Applicant, and that —

- (1) the tract of land is the same tract described in this Application, partly or wholly depicted in the accompanying plat, and described in the Construction and Reclamation Plan;
- (2) the parties and recordation data (if recorded) for lease(s) or other continuing contract(s) by which the Applicant claims the right to extract, produce or market the oil or gas are as follows:

Lease Name or				Carlo Mich
Number	Grantor, Lessor, etc.	Grantee, Lessee, etc.	Royalty	Book/Page

See Exhibit A

RECEIVED Office of Oil and Gas

JUN 8 2017

WV Department of Environmental Protection

Acknowledgement of Possible Permitting/Approval In Addition to the Office of Oil and Gas

The permit applicant for the proposed well work addressed in this application hereby acknowledges the possibility of the need for permits and/or approvals from local, state, or federal entities in addition to the DEP, Office of Oil and Gas, including but not limited to the following:

- WV Division of Water and Waste Management
- WV Division of Natural Resources WV Division of Highways
- U.S. Army Corps of Engineers
- U.S. Fish and Wildlife Service
- County Floodplain Coordinator

The applicant further acknowledges that any Office of Oil and Gas permit in no way overrides, replaces, or nullifies the need for other permits/approvals that may be necessary and further affirms that all needed permits/approvals should be acquired from the appropriate authority before the affected activity is initiated.

By:	. Maceullallace
Its:	Staff Landman

Page 1 of ____

EXHIBIT "A"

Attached to and made a part of the State of West Virginia Oil and Gas Permit Form, WW-6A1, by SWN Production Company, LLC., Operator Kathy Mayhew BRK 3H Brooke County, West Virginia

		ļ .			:			
#	TMP	SURFACE OWNER	DEEDED ACREAGE	LEASE #	LESSOR	LESSEE	ROYALTY	BK/PG
	03-0842-0027-0000-0000	Kathy Lynn Mayhew & Michael et al (Surv)	85.000	724888-001	Kathy Lynn Johnson fka Kathy Lynn Mayhew and James Mayhew, husband and wife	Chesapeake Appalachia, LLC	12.50%	10/439
						SWN Production Company, LLC		30/480
				724888-002	Andrew George Romanyak and Sara E. Romanyak, husband and wife	Chesapeake Appalachia, LLC	12.50%	10/441
						SWN Production Company, LLC		30/480
				724888-003	Regina Marle VanCamp and Jeff K. VanCamp, wife and husband	Chesapeake Appalachia, LLC	12.50%	10/438
_						SWN Production Company, LLC		30/480
ı	03-0841-0080-0000-0000	Jay Gien Collins	291.950	730130-001	Jay G. Collins & Barbara J Collins, husband and wife	Fortuna Energy, Inc.	12.50%	9/864
						Range Resources-Appalachia, LLC		10/159
						Chesapeake Appalachia, LLC		10/552
						SWN Production Company, LLC		30/480
•	03-0841-0086-0001-0000	Henry R. Mikels, Sr and Bonnie J. Burkett, JTWROS	7.716	731927-001	Louis W. Hensler, Jr and Margaret R. Hensler, husband and wife	Chesapeake Appalachia, LLC	18.00%	17/439
						SWN Production Company, LLC		30/480
				731927-002	Michael M. Hensier and Deborah L. Hensier, husband and wife	Chesapeake Appalachia, LLC	18.00%	17/444
						SWN Production Company, LLC		30/480
				731927-009	James O. Hensier and Joy Hensier, husband and wife	Chesapeake Appalachia, LLC	18.00%	17/479
						SWN Production Company, LLC		30/480
				731927-003	James B. Weller and Christina S. Weller, husband and wife	Chesapeake Appalachia, LLC	18.00%	17/449
						SWN Production Company, LLC		30/480
				731927-007	Mark A. Wales and Kim Wales, husband and wife	Chesapeake Appalachia, LLC	18.00%	17/469
						SWN Production Company, LLC		30/480
				731927-008	Shella Schmalstieg, single	Chesapeake Appalachia, LLC	18.00%	17/474
						SWN Production Company, LLC		30/480
				731927-004	William M. Hensler, AIF Virginia Hensler	Chesapeake Appalachia, LLC	18.00%	17/454
						SWN Production Company, LLC		30/480
	ū			731927-010	David D. Wood and Anna Eileen Wood, husband and wife	Chesapeake Appalachia, LLC	18.00%	17/484
	<u>ح ک</u>	0				SWN Production Company, LLC		30/480
	₹ \$5	黄		731927-011	Wilma E. Light, widow	Chesapeake Appalachia, LLC	18.00%	17/489
	JUN ronm	й _п				SWN Production Company, LLC		30/480
	epar	RECEIVED Office of Oil and Gas		731927-013	Charles L. Hensier and Stephanie Hensier, husband and wife	Chesapeake Appalachia, LLC	18.00%	17/697
		<u>₹</u>				SWN Production Company, LLC		30/480
	8 2017 strment or all Protect	<u> </u>		731927-015	John C. Wales, Jr., single	Chesapeake Appalachia, LLC	18.00%	18/271
	ē 🖹	70				SWN Production Company, LLC		30/480
	JUN 8 2017 WV Department of Environmental Protection	à		731927-005	Daniel Walden and Mary V. Walden, husband and wife	Chesapeake Appalachia, LLC	18.00%	17/459
	=					SWN Production Company, LLC		30/480
				731927-012	William Wales and Marsha Wales, husband and wife	Chesapeake Appalachia, LLC	18.00%	17/494
						SWN Production Company, LLC		30/480

EXHIBIT "A" Attached to and made a part of the State of West Virginia Oil and Gas Permit Form, WW-6A1, by SWN Production Company, LLC., Operator Kathy Mayhew BRK 3H Brooke County, West Virginia

	-	731927-014	Jeffrey Wales and Casey Wales, husband and wife	Chesapeake Appalachia, LLC	18.00%	17/728
				SWN Production Company, LLC		30/480
	•	731927-006	Charles Travis, single	Chesapeake Appalachia, LLC	18.00%	17/464
	_			SWN Production Company, LLC		30/480
		731927-016	Debbie Harper, married	Chesapoake Appalachia, LLC	18.00%	18/276
				SWN Production Company, LLC		30/480
		735185-001	John Henry Hook and Barbara Lucille Hook, husband and wife	Chesapeake Appalachia, LLC	18.00%	28/401
	-			SWN Production Company, LLC		30/480
		735070-001	Doris T. Minchew	Chesapeake Appalachia, LLC	18.00%	28/489
				SWN Production Company, LLC		30/480
03-0841-0086-0000-0000 Jason D V wife, JTW	 1.317	731927-001	Louis W. Hensier, Jr. and Margaret R. Hensier, husband and wife	Chesapeake Appalachia, LLC	18.00%	17/439
				SWN Production Company, LLC		30/480
		731927-002	Michael M. Hensier and Deborah L. Hensier, husband and wife	Chesapeake Appalachia, LLC	18.00%	17/444
				SWN Production Company, LLC		30/480
		731927-003	Christina S. Weller and James B. Weller, her husband	Chesapeake Appalachia, LLC	18.00%	17/449
	_			SWN Production Company, LLC		30/480
		731927-004	Virginia Hensler, a widow and not remarried	Chesapeake Appalachia, LLC	18.00%	17/454
				SWN Production Company, LLC		30/480
		731927-005	Mary V. Walden and Daniel Walden, her husband	Chesapeake Appalachia, LLC	18.00%	17/459
			· · · · · · · · · · · · · · · · · · ·	SWN Production Company, LLC		30/480
		731927-006	Charles Travis, a single man	Chesapeake Appalachia, LLC	18.00%	17/464
				SWN Production Company, LLC		30/480
		731927-007	Mark A. Wales and Kim Wales, his wife	Chesapeake Appalachia, LLC	18.00%	17/469
				SWN Production Company, LLC		30/480
		731927-008	Shella Schmalstieg, divorced and not remarried	Chesapeake Appalachia, LLC	18.00%	17/474
		704077 000		SWN Production Company, LLC		30/480
		731927-009	James O. Hensler and Joy Hensler, husband and wife	Chesapeake Appalachia, LLC	18.00%	17/479
	-	731927-010	A Clar Westerlands	SWN Production Company, LLC		30/480
т		731927-010	Anna Eileen Wood and David D Wood, her husband	Chesapeake Appalachia, LLC	18.00%	17/484
n o	-	771077 000	Million E Habe and the second	SWN Production Company, LLC		30/480
JUN JUN ww De		731927-011	Wilma E. Light, a widow and not remarried	Chesapeake Appalachia, LLC	18.00%	17/489
ne V		704007 010	LAMINE IN L	SWN Production Company, LLC		30/480
CEIV f Cill. 8 partn		731927-012	William Wales and Marsha Wales, husband and wife	Chesapeake Appalachia, LLC	18.00%	17/494
78 ~ 8A	-	701007.010		SWN Production Company, LLC		30/480
RECEIVED Office of Cil and Gas JUN 8 2017 WV Department of Environmental Protection		731927-013	Charles L. Hensler, III and Stephanie Hensler, his wife	Chesapeake Appalachia, LLC	18.00%	17/697
<u>ნ</u> ა		724027.044	1.46	SWN Production Company, LLC		30/480
3		731927-014	Jeffrey Wales and Casey Wales, his wife	Chesapeake Appalachia, LLC	18.00%	17/728
				SWN Production Company, LLC		30/480

EXHIBIT "A" Attached to and made a part of the State of West Virginia Oil and Gas Permit Form, WW-6A1, by SWN Production Company, LLC., Operator Kathy Mayhew BRK 3H Brooke County, West Virginia

			731927-015	John C Males In single			
			/5192/-015	John C. Wales, Jr., single	Chesapeake Appalachia, LLC	18.00%	18/271
					SWN Production Company, LLC		30/480
			731927-016	Debbie Harper, a married woman dealing in her sole and separate property	g Chesapeake Appalachia, LLC	18.00%	18/273
			735185-001 Barbara Lucille Hook and John Henry		SWN Production Company, LLC		30/480
			/35185-001	Hook, wife and husband	Chesapeake Appalachia, LLC	18.00%	28/40:
			705077.004		SWN Production Company, LLC		30/48
			735070-001	Doris J. Michew, a single woman	Chesapeake Appalachia, LLC	18.00%	28/48
02 0241 0005 0002 0000	A DAME				SWN Production Company, LLC		30/48
03-0841-0086-0003-0000	Jason D White and Mary E. White, husband wife, JTWROS	2.319	731927-001	Louis W. Hensier, Jr. and Margaret R. Hensier, husband and wife	Chesapeake Appalachia, LLC	18.00%	17/43
					SWN Production Company, LLC		30/48
			731927-002	Michael M. Hensler and Deborah L. Hensler, husband and wife	Chesapeake Appalachia, LLC	18.00%	17/44
					SWN Production Company, LLC		30/48
			731927-003	Christina S. Weller and James B. Weller, her husband	Chesapeake Appalachia, LLC	18.00%	17/44
					SWN Production Company, LLC		30/48
			731927-004	Virginia Hensler, a widow and not remarried	Chesapeake Appalachia, LLC	18.00%	17/45
					SWN Production Company, LLC		30/48
			731927-005	Mary V. Walden and Daniel Walden, her husband	Chesapeake Appalachia, LLC	18.00%	17/45
					SWN Production Company, LLC		30/48
			731927-006	Charles Travis, a single man	Chesapeake Appalachia, LLC	18.00%	17/46
					SWN Production Company, LLC		30/48
			731927-007	Mark A. Wales and Kim Wales, his wife	Chesapeake Appalachia, LLC	18.00%	17/46
					SWN Production Company, LLC		30/48
			731927-008	Sheila Schmalstieg, divorced and not remarried	Chesapeake Appalachia, LLC	18.00%	17/47
					SWN Production Company, LLC		30/48
			731927-009	James O. Hensier and Joy Hensier, husband and wife	Chesapeake Appalachia, LLC	18.00%	17/47
					SWN Production Company, LLC		30/48
			731927-010	Anna Eileen Wood and David D Wood, her husband	Chesapeake Appalachia, LLC	18.00%	17/48
					SWN Production Company, LLC		30/48
			731927-011	Wilma E. Ught, a widow and not remarried	Chesapeake Appalachia, LLC	18,00%	17/48
<u></u> .∠ .	Q				SWN Production Company, LLC		30/48
JUN WV D	ffice R		731927-012	William Wales and Marsha Wales, husband and wife	Chesapeake Appalachia, LLC	18.00%	17/49
<u> </u>	<u> С</u>				SWN Production Company, LLC		30/48
8 2017 Sartment contal Protec			731927-013	Charles L. Hensler, III and Stephanie Hensler, his wife	Chesapeake Appalachia, LLC	18.00%	17/69
žer 2	5님				SWN Production Company, LLC		30/48
JUN 8 2017 WV Department of Environmental Protection	RECEIVED		731927-014	Jeffrey Wales and Casey Wales, his wife	Chesapeake Appalachia, LLC	18.00%	17/72
₫ (u)				SWN Production Company, LLC		30/48
ion Io			731927-015	John C. Wales, Jr., single	Chesapeake Appalachia, LLC	18.00%	18/27

EXHIBIT "A"

Attached to and made a part of the State of West Virginia Oil and Gas Permit Form, WW-6A1, by SWN Production Company, LLC., Operator Kathy Mayhew BRK 3H Brooke County, West Virginia

						SWN Production Company, LLC		30/480
				731927-016	Debble Harper, a married woman dealing in her sole and separate property	g Chesapeake Appalachia, LLC	18.00%	18/273
						SWN Production Company, LLC		30/480
				735185-001	Barbara Lucille Hook and John Henry Hook, wife and husband	Chesapeake Appalachia, LLC	18.00%	28/401
						SWN Production Company, LLC		30/480
				735070-001	Doris J. Michew, a single woman	Chesapeake Appalachia, LLC	18.00%	28/489
) 03-0841-0086-0002-0000		Olathia and Man of latin to the late	8.045			SWN Production Company, LLC		30/480
03-0841-0086-0002-0000		D White and Mary E. White, husband JTWROS	2.316	731927-001	Louis W. Hensler, Jr. and Margaret R. Hensler, husband and wife	Chesapeake Appalachia, LLC	18.00%	17/439
						SWN Production Company, LLC		30/480
				731927-002	Michael M. Hensler and Deborah L. Hensler, husband and wife	Chesapeake Appalachia, LLC	18.00%	17/444
						SWN Production Company, LLC		30/480
			731927-003	Christina S. Weller and James B. Weller, her husband	Chesapeake Appalachia, LLC	18.00%	17/449	
						SWN Production Company, LLC		30/480
			731927-004	Virginia Hensler, a widow and not remarried	Chesapeake Appalachia, LLC	18.00%	17/454	
					SWN Production Company, LLC		30/480	
				731927-005	Mary V. Walden and Daniel Walden, her husband		18.00%	17/459
					SWN Production Company, LLC		30/480	
			731927-006	Charles Travis, a single man	Chesapeake Appalachia, LLC	18.00%	17/464	
				731927-007	Made A Malan and Mar Malan Live Ma	SWN Production Company, LLC		30/480
				/3132/-00/	Mark A. Wales and Kim Wales, his wife	Chesapeake Appalachia, LLC	18.00%	17/469
				731927-008	Challe Cabandation discount of the	SWN Production Company, LLC		30/480
				751527-006	Sheila Schmalstieg, divorced and not remarried	Chesapeake Appalachia, LLC	18.00%	17/474
				731927-009	James O. Hensler and Joy Hensler,	SWN Production Company, LLC		30/480
				732327-303	husband and wife	Chesapeake Appalachia, LLC	18.00%	17/479
				731927-010	Anna Eileen Wood and David D Wood, her husband	SWN Production Company, LLC Chesapeake Appalachia, LLC	18.00%	30/480 17/484
						SWN Production Company, LLC		20/455
				731927-011	Wilma E. Light, a widow and not remarried	Chesapeake Appalachia, LLC	18.00%	30/480 17/489
ä		0				SWN Production Company, LLC		30/480
WV [NUL)ffice		731927-012	William Wales and Marsha Wales, husband and wife	Chesapeake Appalachia, LLC	18.00%	17/494
π _e De	_	<u>o</u> m				SWN Production Company, LLC		30/480
WV Department of Environmental Protection	0 0	RECEIVED Office of Oil and Gas		731927-013	Charles L. Hensler, III and Stephanie Hensler, his wife	Chesapeake Appalachia, LLC	18.00%	17/697
Pre	2	2000年				SWN Production Company, LLC		30/480
otect	2017) J Ga		731927-014	Jeffrey Wales and Casey Wales, his wife	Chesapeake Appalachia, LLC	18.00%	17/728
<u>.</u>		ω				SWN Production Company, LLC		30/480
3				731927-015	John C. Wales, Jr., single	Chesapeake Appalachia, LLC	18.00%	18/271
						SWN Production Company, LLC		30/480

EXHIBIT "A"

Attached to and made a part of the State of West Virginia Oil and Gas Permit Form, WW-6A1, by SWN Production Company, LLC., Operator Kathy Mayhew BRK 3H Brooke County, West Virginia

RECEIVED Office of Oil and Gas

0.0047

	JUN 8 2017			731927-016	Debbie Harper, a married woman dealing in her sole and separate property	Chesapeake Appalachia, LLC	18.00%	18/273
	WV Department of Environmental Prote	of _				SWN Production Company, LLC		30/480
	Environmental Prote	ction		735185-001	Barbara Lucille Hook and John Henry Hook, wife and husband	Chesapeake Appalachia, LLC	18.00%	28/401
						SWN Production Company, LLC		30/480
				735070-001	Doris J. Michew, a single woman	Chesapeake Appalachia, LLC	18.00%	28/489
						SWN Production Company, LLC		30/480
7)	03-0841-0117-0000-0000	Mark A. Miller	1.195	732046-000	Mark A Miller, a single man	Chesapeake Appalachia, LLC	18.00%	19/113
						SWN Production Company, LLC		30/480
8)	03-0841-0118-0000-0000	Mark A. Miller	0.311	732046-000	Mark A. Miller, a single man	Chesapeake Appalachia, LLC	18.00%	19/113
						SWN Production Company, LLC		30/480
9)	03-0841-0119-0000-0000	Joan C. Aracich and Frank W. Aracich	6.026	731980-000	Joan C Aracich f/k/a Joan C. Hancher and Frank W. Aracich	Chesapeake Appalachia, LLC	18.00%	18/169
						SWN Production Company, LLC		30/480
10)	03-0841-0116-0000-0000	Thomas H. Mozingo and Joyce K. Mozingo	0.987	732003-000	Thomas H. Mozingo and Joyce K. Mozingo, husband and wife	Chesapeake Appalachia, LLC	18.00%	18/361
_						SWN Production Company, LLC		30/480
11)	03-0841-0114-0000-0000	Joan C. Aracich and Frank W. Aracich	1.570	731980-000	Joan C Aracich f/k/a Joan C. Hancher and Frank W. Aracich	Chesapeake Appalachia, LLC	18.00%	18/169
						SWN Production Company, LLC		30/480
12)	03-0841-0113-0000-0000	Harold D. Griffin and Evelyn C. Griffin	4.940	731738-000	Harold D. Griffin and Evelyn C. Griffin, husband and wife	Chesapeake Appalachia, LLC	18.00%	15/259
						SWN Production Company, LLC		30/480
13)	03-0841-0109-0000-0000	Kadesh Chapel Cemetery	3.110	732066-000	Kadesh Chapel Cemetery	Chesapeake Appalachia, LLC	18.00%	19/132
						SWN Production Company, LLC		30/480
14)	03-0841-0109-0000-0000	Kadesh Chapel Cemetery	1.000	732066-000	Kadesh Chapel Cemetery	Chesapeake Appalachia, LLC	18.00%	19/132
					N. Transferrential		20.0070	
000	-					SWN Production Company, LLC		30/480
15)	03-0841-0110-0000-0000	Kadesh Chapel Cemetery	0.890	732067-000	Kadesh Chapel United Methodist Church		18.00%	19/137
						SWN Production Company, LLC		30/480
16)	03-0841-0108-0000-0000	Kadesh Chapel Cemetery and Kadesh Chapel Methodist Episcopal Church	5.140	pending	Kadesh Chapel Methodist Episcopal Church	SWN Production Company, LLC	18.00%	33/523
				732066-000	Kadesh Chapel Cemetery	Chesapeake Appalachia, LLC	16.00%	19/132
						SWN Production Company, LLC	20.0070	30/480
				pending	Joyce S. Wilson	SWN Production Company, LLC	15.00%	-pending
17)	03-0841-0107-0000-0000	Kadesh Chapel Cemetery	9.180	732066-000	Kadesh Chapel Cemetery			
- 1	122 (2576) 2221 (2016) (2016)	Section Services (3.200	752000-000	Radesh Chaper Centetery	Chesapeake Appalachia, LLC	16.00%	19/132
101	22 22 44 2222 2222 2222	V-100 - 100	22/01/1			SWN Production Company, LLC		30/480
18)	03-0841-0099-0000-0000	Loretta Joan Basil	55.000	732594-001	Loretta J. Basil, aka Loretta Joan Basil, widow	Chesapeake Appalachia, LLC	18.00%	19/579
						SWN Production Company, LLC		30/480
19)	03-0836-0113-0000-0000	Carol L Duffy	40.883	733166-001	Betty Gay Fisher, widow	Chesapeake Appalachia, LLC	18.00%	24/338
						SWN Production Company, LLC		30/480
				733166-002	Raymond D. Debevoise	Chesapeake Appalachia, LLC	18.00%	24/343
				******		SWN Production Company, LLC		30/480
				733166-003	James William Debevoise	Chesapeake Appalachia, LLC	18.00%	24/348
				Market and	- 10	SWN Production Company, LLC		30/480
_				745644-001	Carol Lee Duffy	SWN Production Company, LLC	14.00%	32/569

PAID-UP OIL & GAS LEASE Brooke County
Sylvia J Benzo, Clerk
Instrument 70008
07/12/2017 @ 02:18:36 PM
OIL & GAS LEASE
Book 35 @ Page 282
Pages Recorded 5
Recording Cost \$ 11.00

Lease No.

1/15 - WV

This Lease, made this 15th day of May. 2017. by and between Joyce S. Wilson, widow, 857 Washington Pike. Wellsburg, West Virginia 26070 hereinafter collectively called "Lessor." and SWN Production Company, L.L.C., a Texas limited liability company, 10000 Energy Drive, Spring, Texas 77389, hereinafter called "Lessee."

WITNESSETH, that for and in consideration of Ten Dollars (\$10.00) and other good and valuable consideration, the receipt and sufficiency of which is hereby acknowledged, and of the mutual covenants and agreements hereinafter set forth, the Lessor and Lessee agree as follows:

LEASING CLAUSE. Lessor hereby leases exclusively to Lessee all the oil and gas (including, but not limited to coal seam gas, coalbed methane gas, coalbed gas, methane gas, gob gas, occluded methane/natural gas and all associated natural gas and other hydrocarbons and non-hydrocarbons contained in, associated with, emitting from, or produced/originating within any formation, gob area, mined-out area, coal seam, and all communicating zones), and their liquid gaseous constituents, whether hydrocarbon or non-hydrocarbon, underlying the land herein leased, together with such exclusive rights as may be necessary or convenient for Lessee, at its election, to explore for, develop, produce, measure, and market production from the Leasehold, or from other lands, using methods and techniques which are not restricted to current technology, including, without limitation, the right to conduct geophysical and other exploratory tests; to drill, maintain, operate, cease to operate, plug, abandon, and remove wells; to use or install roads over and across the Leasehold for use in development of the Leasehold or other lands, electric power and telephone facilities, water impoundments, and to construct pipelines with appurtenant facilities, including data acquisition, compression and collection facilities for use in the production and transportation of products from the Leasehold or from other lands across the Leasehold, to use oil, gas, and non-domestic water sources, free of cost, to store gas of any kind underground, regardless of the source thereof, including the injecting of gas therein and removing the same therefrom; to protect stored gas; to operate, maintain, repair, and remove material and equipment; to use and occupy the subsurface of the Leasehold for the drilling of a wellbore(s) for use in development of the Leasehold or other lands.

<u>DESCRIPTION.</u> The Leasehold is located in the District of <u>Buffalo</u>, in the County of <u>Brooke</u>, in the State of West Virginia, and described as follows:

Property Tax Parcel Identification Number: Tax Parcel 1.D. 03-B41-0108-0000, a portion and is bounded formerly or currently as follows:

On the North by lands of N/A; 03-B41-0107-0000;

On the East by lands of N/A; 03-B41-0109-0000;

On the South by lands of N/A 03-B41-010-000;

On the West by lands of N/A 03-B41-0096-0000; 03-B41-0099-0000;

including lands acquired from Herman L. Wilson by virtue of Deed dated July 15, 1942 and recorded in Deed Book 75, at Page 306, and described for the purposes of this agreement as containing a total of 3.08 Leasehold acres, whether actually more or less, and including contiguous lands owned by Lessor. This Lease also covers and includes, in addition to that above described, all land, if any, contiguous or adjacent to or adjoining the land above described and (a) owned or claimed by Lessor, by limitation, prescription, possession, reversion or unrecorded instrument or (b) as to which Lessor has a preference right of acquisition. Lessor agrees to execute any supplemental instrument requested by Lessee for a more complete or accurate description of said land.

LEASE TERM. This Lease shall remain in force for a primary term of Five (5) years from 12:00 A.M. May 15, 2017 (effective date) to 11:59 P.M. May 14, 2022 (last day of primary term) and shall continue beyond the primary term as to the entirety of the Leasehold if any of the following is satisfied: (i) operations are conducted on the Leasehold or lands pooled/unitized therewith in search of oil, gas, or their constituents, or (ii) a well deemed by Lessee to be capable of production is located on the Leasehold or lands pooled/unitized therewith, or (iv) if the Leasehold or lands pooled/unitized therewith is used for the underground storage of gas, or for the protection of stored gas, or (v) if prescribed payments are made, or (vi) if Lessee's operations are delayed, postponed or interrupted as a result of any coal, stone or other mining or mining related operation under any existing and effective lease, permit or authorization covering such operations on the leased premises or on other lands affecting the leased premises, such delay will automatically extend the primary or secondary term of this oil and gas lease without additional compensation or performance by Lessee for a period of time equal to any such delay, postponement or interruption.

If there is any dispute concerning the extension of this Lease beyond the primary term by reason of any of the alternative mechanisms specified herein, the payment to the Lessor of the prescribed payments provided below shall be conclusive evidence that the Lease has been extended beyond the primary term.

EXTENSION OF PRIMARY TERM. Lessee has the option to extend the primary term of this Lease as to all or any part of the acreage then covered hereby, for one additional term of Five 5 years from the expiration of the primary term of this Lease; said extension to be under the same terms and conditions as contained in this Lease. Lessee may exercise this option to extend this Lease if on or before the expiration date of the primary term of this Lease, Lessee pays or tenders to the Lessor's credit an amount equal to the sum of the initial consideration given for the execution hereof, which shall be paid in proportion to the number of net acres actually extended. Exercise of this option is at Lessee's sole discretion and may be invoked by Lessee where no other alternative of the Lease Term clause extends this Lease beyond the primary term. If this option is exercised by Lessee the lease as extended will thereafter be treated as if the original primary term was Ten 10 years.

NO AUTOMATIC TERMINATION OR FORFEITURE.

(A) CONSTRUCTION OF LEASE: The language of this Lease (including, but not limited to, the Lease Term and Extension of Term clauses) shall never be read as language of special limitation. This Lease shall be construed against termination, forfeiture, cancellation or expiration and in favor of giving effect to the continuation of this Lease where the circumstances exist to maintain this Lease in effect under any of the alternative mechanisms set forth above. In connection therewith, (i) a well shall be deemed to be capable of production if it has the capacity to produce a profit over operating costs, without regard to any capital costs to drill or equip the well, or to deliver the oil or gas to market, and (ii) the Lessee shall be deemed to be conducting operations in search of oil or gas, or their constituents, if the Lessee is engaged in geophysical and other exploratory work including, but not limited to, activities to drill an initial well, to drill a new well, or to rework, stimulate, deepen, sidetrack, frac, plug back in the same or different formation or repair a well or equipment on the Leasehold or any lands pooled/unitized therewith (such activities shall include, but not be limited to, performing any preliminary or preparatory work necessary for drilling, conducting internal technical analysis to initiate and/or further develop a well, obtaining permits and approvals associated therewith and may include reasonable gaps in activities provided that there is a continuum of activities showing a good faith effort to develop a well or that the cessation or interruption of activities was beyond the control of Lessee, including interruptions caused by the acts of third parties over whom Lessee has no control or regulatory delays associated with any approval process required for conducting such activities).

- (B) LIMITATION OF FORFEITURE: This Lease shall never be subject to a civil action or proceeding to enforce a claim of termination, cancellation, expiration or forfeiture due to any action or inaction by the Lessee, including, but not limited to making any prescribed payments authorized under the terms of this Lease, unless the Lessee has received written notice of Lessor's demand and thereafter fails or refuses to satisfy or provide justification responding to Lessor's demand within 60 days from the receipt of such notice. If Lessee timely responds to Lessor's demand, but in good faith disagrees with Lessor's position and sets forth the reasons therefore, such a response shall be deemed to satisfy this provision, this Lease shall continue in full force and effect and no further damages (or other claims for relief) will accrue in Lessor's favor during the pendency of the dispute, other than claims for payments that may be due under the terms of this Lease
- PAYMENTS TO LESSOR. In addition to the bonus paid by Lessee for the execution hereof. Lessee covenants to pay Lessor. proportionate to Lessor's percentage of ownership, as follows:
- (A) DELAY RENTAL: To pay Lessor as Delay Rental, after the first year, at the rate of five dollars (\$5.00) per net acre per year payable in advance. The parties hereto agree that this is a Paid-Up Lease with no further Delay Rental and/or Delay in Marketing payments due to Lessor during the primary term or , if so exercised, the extended primary term hereof.

(B) ROYALTY: To pay Lessor as Royalty, less all taxes, assessments, and adjustments on production from the Leasehold, as

- I. OIL: To deliver to the credit of Lessor a Royalty equal to one-eighth (1/8) of the net revenue realized by Lessee for all oil and any constituents thereof produced and marketed from the Leasehold, less the cost to transport, handle, separate, meter, treat. process and market the oil.
- 2. GAS: To pay Lessor on actual volumes of gas and any constituents thereof sold from said land, one-eighth of the net amount realized by Lessee, computed at the wellhead. As used in this lease, the term "net amount realized by Lessee, computed at the wellhead" shall mean the gross proceeds received by Lessee from the sale of oil and gas minus post-production costs incurred by Lessee between the wellhead and the point of sale. As used in this Lease, the term "post-production costs" shall mean all costs and expenses of (a) treating and processing oil and/or gas, and (b) separating liquid hydrocarbons from gas, other than condensate separated at the well, and (c) transporting oil and/or gas, including but not limited to transportation between the wellhead and any production or treating facilities, and transportation to the point of sale, and (d) compressing gas for transportation and delivery purposes, and (e) metering oil and/or gas to determine the amount sold and/or the amount used by Lessee, and (f) sales charges, commissions and fees paid to third parties (whether or not affiliated) in connection with the sale of the gas, and (g) any and all other costs and expenses of any kind or nature incurred in regard to the gas, or the handling thereof, between the wellhead and the point of sale. Lessee may use its own pipelines and equipment to provide such treating, processing, separating, transportation, compression and metering services, or it may engage others to provide such services; and if Lessee uses its own pipelines and/or equipment, post-production costs shall include without limitation reasonable depreciation and amortization expenses relating to such facilities, together with Lessee's cost of capital and a reasonable return on its investment in such facilities. Prior to payment of royalty, Lessor may be required to execute a Division Order certifying Lessor's interest in production. Lessee may pay all taxes and fees levied upon the oil and gas as produced, including, without limitation, severance taxes and privilege and surveillance fees, and deduct a proportionate share of the amount so paid from any monies payable to Lessor hereunder. Lessee may withhold Royalty payment until such time as the total withheld exceeds one hundred dollars(\$100.00).
- (C) DELAY IN MARKETING: In the event that Lessee drills a well on the Leaschold or lands pooled/unitized therewith that is awaiting completion (including, without limitation, hydraulic fracture stimulation), or that Lessee deems to be capable of production, but does not market producible gas, oil, or their constituents, therefrom, and there is no other basis for extending this Lease. Lessee shall pay after the primary term and until such time as marketing is established (or Lessee surrenders the Lease) a Delay in Marketing payment equal in amount and frequency to the annual Delay Rental payment, and this Lease shall remain in full force and effect to the same extent as payment of Royalty.
- (D) SHUT-IN: In the event that production of oil, gas, or their constituents, is interrupted and not marketed for a period of twelve (12) months, and there is no producing well on the Leaschold or lands pooled/unitized therewith. Lessee shall, after the primary term, as Royalty for constructive production, pay a Shut-in Royalty equal in amount and frequency to the annual Delay Rental payment until such time as production is re-established (or Lessee surrenders the Lease) and this Lease shall remain in full force and effect. During Shut-in, Lessee shall have the right to rework, stimulate, or deepen any well on the Leasehold or to drill a new well on the Leasehold in an effort to re-establish production, whether from an original producing formation or from a different formation. In the event that the production from the only producing well on the Leasehold is interrupted for a period of less than twelve (12) months, this Lease shall remain in full force and effect without payment of Royalty or Shut-in Royalty.
- (E) DAMAGES: Lessee will remove unnecessary equipment and materials and reclaim all disturbed lands at the completion of all activities on the Leasehold, and Lessee agrees to repair any damaged improvements to the land and pay for the loss of growing crops or marketable timber.
- (F) MANNER OF PAYMENT: Lessee shall make or tender all payments due hereunder by check, payable to Lessor, at Lessor's last known address, and Lessee may withhold any payment pending notification by Lessor of a change in address. Payment may be tendered by mail or any comparable method (e.g., Federal Express), and payment is deemed complete upon mailing or dispatch. Where the due date for any payment specified herein falls on a holiday. Saturday or Sunday, payment tendered (mailed or dispatched) on the next business day is timely
- (G) CHANGE IN LAND OWNERSHIP: Lessee shall not be bound by any change in the ownership of the Leasehold until furnished by Lessor with such documentation as Lessee may reasonably require. Pending the receipt of documentation. Lessee may elect either to continue to make or withhold payments as if such a change had not occurred.
- (H) TITLE: If Lessee receives evidence that Lessor does not have title to all or any part of the rights herein leased, Lessee may immediately withhold payments that would be otherwise due and payable hereunder to Lessor until the adverse claim is fully resolved. Lessor represents and warrants that there is no existing oil and gas lease which is presently in effect covering the Leasehold.
- (I) LIENS: Lessee may, at its option, pay and discharge any past due taxes, mortgages, judgments, or other liens and encumbrances on or against any land or interest included in the Leasehold; and Lessee shall be entitled to recover from the debtor, with legal interest and costs, by deduction from any future payments to Lessor or by any other lawful means. In the event the leased lands are encumbered by a prior mortgage, then, notwithstanding anything contained herein to the contrary. Lessee shall have the right to suspend the payment of any royalties due hereunder, without liability for interest, until such time as Lessor obtains at its own expense a subordination of the mortgage in a form acceptable to Lessee.
- (J) CHARACTERIZATION OF PAYMENTS: Payments set forth herein are covenants, not special limitations, regardless of the manner in which these payments may be invoked. Any failure on the part of the Lessee to timely or otherwise properly tender payment can never result in an automatic termination, expiration, cancellation, or forfeiture of this Lease. Lessor recognizes and acknowledges that oil and gas lease payments, in the form of rental, bonus and royalty, can vary depending on multiple factors and that this Lease is the product of good faith negotiations. Lessor hereby agrees that the payment terms, as set forth herein, and any bonus payments paid to Lessor constitute full consideration for the Leasehold. Lessor further agrees that such payment terms and bonus payments are final and that Lessor

will not seek to amend or modify the lease payments, or seek additional consideration based upon any differing terms which Lessee has or will negotiate with any other lessor/oil and gas owner.

(K) PAYMENT REDUCTIONS. If Lessor owns a lesser interest in the oil or gas than the entire undivided fee simple estate, then the rentals (except for Delay Rental payments as set forth above), royalties and shut-in royalties hereunder shall be paid to Lessor only in the proportion which Lessor's interest bears to the whole and undivided fee.

UNITIZATION AND POOLING. Lessor grants Lessee the right to pool, unitize, or combine all or parts of the Leaschold with other lands, whether contiguous or not contiguous, leased or unleased, whether owned by Lessee or by others, at a time before or after drilling to create drilling or production units either by contract right or pursuant to governmental authorization. Pooling or unitizing in one or more instances shall not exhaust Lessee's pooling and unitizing rights hereunder, and Lessee is granted the right to change the size, shape, and conditions of operation or payment of any unit created. Lessor agrees to accept and receive out of the production or the revenue realized from the production of such unit, such proportional share of the Royalty from each unit well as the number of Leaschold acres included in the unit bears to the total number of acres in the unit. Otherwise, as to any part of the unit, drilling, operations in preparation for drilling, production, or shut-in production from the unit, or payment of Royalty, Shut-in Royalty, Delay in Marketing payment or Delay Rental attributable to any part of the unit (including non-Leaschold land) shall have the same effect upon the terms of this Lease as if a well were located on, or the subject activity attributable to, the Leaschold. In the event of conflict or inconsistency between the Leaschold acres ascribed to the Lease, and the local property tax assessment calculation of the lands covered by the Lease, or the deeded acreage amount, Lessee may, at its option, rely on the latter as being determinative for the purposes of this paragraph.

FACILITIES. Lessee shall not drill a well on the Leaschold within 200 feet of any structure located on the Leaschold without Lessor's written consent. Lessor shall not erect any building or structure, or plant any trees within 200 feet of a well or within 25 feet of a pipeline without Lessee's written consent. Lessor shall not improve, modify, degrade, or restrict roads and facilities built by Lessee without Lessee's written consent.

CONVERSION TO STORAGE. Lessee is hereby granted the right to convert the Leasehold or lands pooled/unitized therewith to gas storage. At the time of conversion, Lessee shall pay Lessor's proportionate part for the estimated recoverable gas remaining in any well drilled pursuant to this Lease using methods of calculating gas reserves as are generally accepted by the natural gas industry and, in the event that all wells on the Leasehold and/or lands pooled/unitized therewith have permanently ceased production. Lessor shall be paid a Conversion to Storage payment in an amount equal to Delay Rental for as long thereafter as the Leasehold or lands pooled/unitized therewith is/are used for gas storage or for protection of gas storage; such Conversion to Storage payment shall first become due upon the next ensuing Delay Rental anniversary date. The use of any part of the Leasehold or lands pooled or unitized therewith for the underground storage of gas, or for the protection of stored gas will extend this Lease beyond the primary term as to all rights granted by this Lease, including but not limited to production rights, regardless of whether the production and storage rights are owned together or separately.

DISPOSAL AND INJECTION WELLS. Lessor hereby grants to Lessee the right to drill wells and/or re-enter existing wells including necessary location, roadway and pipeline easements and rights of way, on any part of the Leasehold or tands pooled or unitized therewith for the disposal and/or injection into any subsurface strata, other than a potable water strata, of air, gas, brinc, completion and production fluids, waste water and any hydrocarbon related substances from any source, including, but not limited to wells on the Leasehold or lands pooled or unitized therewith or from properties and lands outside the Leasehold or lands pooled or unitized therewith, and to conduct all operations as may be required, for so long as necessary and required by Lessee for purposes as herein provided. If, at the expiration of the primary term, Lessee is disposing and/or injecting into any subsurface strata underlying the Leasehold or lands pooled or unitized therewith or conducting operations for such disposal and/or injection and this lease is not being maintained by any other provision contained herein and no other payments are being made to Lessor as prescribed hereunder. Lessee shall pay to Lessor the sum of one thousand dollars (\$1,000.00) per year, proportionately reduced to Lessor's ownership in the Leasehold and surface as it bears to the full and undivided estate, beginning on the next anniversary date of this Lease and said payment and term of this Lease, insofar as to terms and provisions contained herein applicable to disposal and injection wells, shall continue annually thereafter for so long as necessary and required by Lessee for purposes as herein provided and until all disposal and/or injection wells located on the Leasehold or on lands pooled or unitized therewith are plugged and abandoned. Lessor agrees that if required by Lessee, regulatory agency or governmental authority having jurisdiction, Lessor shall enter a separate Disposal and Injection Agreement with Lessee for the purposes as herein provided.

TITLE AND INTERESTS. Lessor hereby warrants generally and agrees to defend title to the Leasehold and covenants that Lessee shall have quiet enjoyment hereunder and shall have benefit of the doctrine of after acquired title. Should any person having title to the Leasehold fail to execute this Lease, the Lease shall nevertheless be binding upon all persons who do execute it as Lessor.

LEASE DEVELOPMENT. There is no implied covenant to drill, prevent drainage, further develop or market production within the primary term or any extension of term of this Lease. There shall be no Leasehold forfeiture, termination, expiration or cancellation for failure to comply with said implied covenants. Provisions herein, including, but not limited to the prescribed payments, constitute full compensation for the privileges herein granted.

COVENANTS. This Lease and its expressed or implied covenants shall not be subject to termination, forfeiture of rights, or damages due to failure to comply with obligations if compliance is effectively prevented by federal, state, or local law, regulation, or decree, or the acts of God and/or third parties over whom Lessee has no control.

RIGHT OF FIRST REFUSAL. If at any time within the primary term of this lease or any continuation or extension thereof, Lessor receives any bona fide offer, acceptable to Lessor, to grant an additional lease which will take effect upon expiration of this Lease ("Top Lease") covering all or part of the Leasehold, Lessee shall have the continuing option by meeting any such offer to acquire a Top Lease on equivalent terms and conditions. Any offer must be in writing and must set forth the proposed Lessee's name, bonus consideration and royalty consideration to be paid for such Top Lease, and include a copy of the lease form to be utilized reflecting all pertinent and relevant terms and conditions of the Top Lease. Lessee shall have fifteen (15) days after receipt from Lessor of a complete copy of any such offer to advise Lessor in writing of its election to enter into an oil and gas lease with Lessor on equivalent terms and conditions. If Lessee fails to notify Lessor within the aforesaid fifteen (15) day period of its election to meet any such bona fide offer. Lessor shall have the right to accept said offer. Any Top Lease granted by Lessor in violation of this provision shall be null and void.

ARBITRATION. In the event of a disagreement between Lessor and Lessee concerning this Lease or the associated Order of Payment, performance thereunder, or damages caused by Lessee's operations, the resolution of all such disputes shall be determined by arbitration in accordance with the rules of the American Arbitration Association. Arbitration shall be the exclusive remedy and cover all disputes, including but not limited to, the formation, execution, validity and performance of the Lease and Order of Payment. All fees and costs associated with the arbitration shall be borne equally by Lessor and Lessee.

ENTIRE CONTRACT. The entire agreement between Lessor and Lessee is embodied herein and in the associated Order of Payment (if any). No oral warranties, representations, or promises have been made or relied upon by either party as an inducement to or modification of this Lease.

TITLE CURATIVE. Lessor agrees to execute consents, affidavits, ratifications, amendments, permits and other instruments as Lessee may request to carry out the purpose of this lease, including without limitation, applications necessary to obtain driveway entrance permits, and approvals of drilling or production units which Lessee may seek to form pursuant to governmental authorization.

SURRENDER. Lessee, at any time, and from time to time, may surrender and cancel this Lease as to all or any part of the Leasehold by recording a Surrender of Lease and thereupon this Lease, and the rights and obligations of the parties hereunder, shall terminate as to the part so surrendered; provided, however, that upon each surrender as to any part of the Leasehold, Lessee shall have reasonable and convenient easements for then existing wells, pipelines, pole lines, roadways and other facilities on the lands surrendered.

SUCCESSORS. All rights, duties, and liabilities herein benefit and bind Lessor and Lessec and their heirs, successors, and assigns

FORCE MAJEURE. All terms, provisions and express or implied covenants of this Lease shall be subject to all applicable laws, rules, regulations and orders. If Lessee is unable, in its sole discretion, to effectively accomplish the purposes and objectives of this Lease or to exercise its rights hereunder because of such laws, rules, regulations or orders, or if drilling, reworking, production or other operations hereunder, or Lessee's fulfillment of its obligations hereunder are prevented or delayed by such laws, rules, regulations or orders, or by inability to obtain necessary permits, equipment, services, material, water, electricity, fuel, access or easements, or by fire, flood, adverse weather conditions, war, sabotage, rebellion, insurrection, riot, strike or labor disputes, or by inability to obtain a satisfactory market for production or failure of purchasers or carriers to take or transport such production, or by any other cause not reasonably within Lessee's control, then this Lease shall not terminate, in whole or in part, because of such inability, prevention or delay, and, at Lessee's option, the period of such inability, prevention or delay shall be added to the term hereof. Lessee shall not be liable in damages for breach of any express or implied covenants of this Lease for failure to comply therewith, if compliance is prevented by, or failure is the result of any applicable laws, rules, regulations or orders or operation of force majeure. If this Lease is the subject matter of any lawsuit, arbitration proceeding, or other action, then this Lease shall not expire during the pendency of such lawsuit, arbitration proceeding, or other action, or any appeal thereof, and the period of the lawsuit, arbitration proceeding, or other action, and any appeal thereof, shall be added to the term of this Lease.

SEVERABILITY. This Lease is intended to comply with all applicable laws, rules, regulations, ordinances and governmental orders. If any provision of this Lease is held by a court of competent jurisdiction to be invalid, void, or unenforceable, the remaining provisions shall survive and continue in full force and effect to the maximum extent allowed by law. If a court of competent jurisdiction holds any provision of this Lease invalid, void, or unenforceable under applicable law, the court shall give the provision the greatest effect possible under the law and modify the provision so as to conform to applicable law if that can be done in a manner which does not frustrate the purpose of this Lease.

COUNTERPARTS. This Lease may be executed in one or more counterparts, each of which will be deemed to be an original copy of this Lease and all of which, when taken together, will be deemed to constitute one and the same agreement.

See Exhibit "A" attached hereto and by reference made a part hereof

IN WITNESS WHEREOF Lessor berounto sets hand and seal

	LESSOR:	
Witness	Joyce S. Wilson	(Seal
Witness		(Scal
Witness		(Seal
Witness		(Seal

Document prepared by: SWN Production Company, L.L.C., 1000 Energy Drive, Spring, Texas 77389.

ACKNOWLEDGMENT

STATE OF WV) SS

On this the / day of May 2017, before me, the undersigned officer, personally appeared Jovee S. Wilson, widow, known to me (or satisfactorily proven) to be the person(s) whose name(s) is/are subscribed to the within instrument, and acknowledged that she executed the same for the purposes therein contained.

IN WITNESS WHEREOF, I hereunto set my hand and official seal.

My Commission Expires:

Signature/Notary Public:

Name/Notary Public (print) Jason C bal: 4Kel



Exhibit "A"

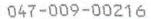
Addendum to Oil and Gas Lease dated May 15, 2017, from <u>Joyce S. Wilson, widow. 857 Washington Pike. Wellsburg, West Virginia 26070.</u>
Lessor to <u>SWN Production Company, LLC,</u> as Lessee, covering 3.08 acres, more or less, situated in Buffalo District, Brooke County, West Virginia:

In the event of a conflict or inconsistency between the printed terms of this Lease and these added terms of this Lease, the added terms shall control and be deemed to supersede the printed terms of the lease.

ROYALTY-All references made in Paragraph (B)1 and 2 of the section entitled "PAYMENT TO LESSOR" as to one-eighth (1/8) royalty shall be amended to fourteen percent (14%)

WARRANTY - It is understood that Lessor warrants title to said property only with respect that the title is good to the best of Lessor's knowledge and Lessee agrees that no claims will be made against Lessor pertaining to warranty of title.

Joyce S. Wilson





SWN Production Company, LLC P O Box 12359 Spring, Texas 77391-2359 www.swn.com

May 4, 2017

Ms. Laura Adkins WV DEP Office of Oil & Gas 601 57th St., SE Charleston, WV 25304

RE: SWN's proposed New Well: Kathy Mayhew BRK 201H, Kathy Mayhew BRK 1H & Kathy Mayhew BRK 3H in Brooke County, West Virginia, Drilling under Hukill Run Road & Apple Pie Ridge Road.

Dear Ms. Adkins:

SWN Production Company, LLC ("SWN") is applying for a drilling permit for the above referenced well. The State of West Virginia has raised some concern as to SWN's right to drill under Hukill Run Road & Apple Pie Ridge Road. Please be advised that SWN has leased all mineral owners under said route as it relates to the above-referenced well and unit.

Thank you.

Sincerely,

Macey Wallace Staff Landman

SWN Production Company, LLC

PO Box 1300

Jane Lew, WV 26378

RECEIVED Office of Oil and Gas

JUN 8 2017

WV Department of Environmental Protection

R2 NV+

STATE OF WEST VIRGINIA DEPARTMENT OF ENVIRONMENTAL PROTECTION, OFFICE OF OIL AND GAS NOTICE CERTIFICATION

Date of Notic	ce Certification:		API No. 4	7- 51
			Operator's	s Well No. Kathy Mayhew BRK 3H
			Well Pad I	Name: Kathy Mayhew PAD
Notice has l	oeen given:			
Pursuant to th	e provisions in West Virginia Code §	22-6A, the Operator has pro	vided the red	quired parties with the Notice Forms listed
below for the	tract of land as follows:			
State:	WV	UTM NAD 83	Easting:	532122.837
County:	Brooke	UTM NAD 83	Northing:	4449177.482
District:	1-Buffalo & 641-Tiltonsville	Public Road Acc	cess:	Apple Pie Ridge Road
Quadrangle:	Bethany	Generally used f	farm name:	Kathy Mayhew
Watershed:	Buffalo Creek			
prescribed by	the secretary, shall be verified and sl	hall contain the following inf	formation: (1-	s section shall be on a form as may be 4) A certification from the operator that (i)

Pursuant to West Virginia Code § 22-6A-7(b), every permit application filed under this section shall be on a form as may be prescribed by the secretary, shall be verified and shall contain the following information: (14) A certification from the operator that (i) it has provided the owners of the surface described in subdivisions (1), (2) and (4), subsection (b), section ten of this article, the information required by subsections (b) and (c), section sixteen of this article; (ii) that the requirement was deemed satisfied as a result of giving the surface owner notice of entry to survey pursuant to subsection (a), section ten of this article six-a; or (iii) the notice requirements of subsection (b), section sixteen of this article were waived in writing by the surface owner; and Pursuant to West Virginia Code § 22-6A-11(b), the applicant shall tender proof of and certify to the secretary that the notice requirements of section ten of this article have been completed by the applicant.

Pursuant to West Virginia Code § 22-6A, the Operator has attached proof to this Notice Certification that the Operator has properly served the required parties with the following:	
*PLEASE CHECK ALL THAT APPLY	OOG OFFICE USE ONLY
☐ 1. NOTICE OF SEISMIC ACTIVITY or ■ NOTICE NOT REQUIRED BECAUSE NO SEISMIC ACTIVITY WAS CONDUCTED	RECEIVED/ NOT REQUIRED
☐ 2. NOTICE OF ENTRY FOR PLAT SURVEY or ■ NO PLAT SURVEY WAS CONDUCTED	☐ RECEIVED
■ 3. NOTICE OF INTENT TO DRILL or NOTICE NOT REQUIRED BECAUSE NOTICE OF ENTRY FOR PLAT SURVEY WAS CONDUCTED or	RECEIVED/ NOT REQUIRED
☐ WRITTEN WAIVER BY SURFACE OWNER (PLEASE ATTACH)	
4. NOTICE OF PLANNED OPERATION	RECEIVED
■ 5. PUBLIC NOTICE	RECEIVED
■ 6. NOTICE OF APPLICATION	RECEIVED

Required Attachments:

The Operator shall attach to this Notice Certification Form all Notice Forms and Certifications of Notice that have been provided to the required parties and/or any associated written waivers. For the Public Notice, the operator shall attach a copy of the Class II Legal Advertisement with publication date verification or the associated Affidavit of Publication. The attached Notice Forms and Certifications of Notice shall serve as proof that the required parties have been noticed as required under West Virginia Code § 22-6A. Pursuant to West Virginia Code § 22-6A-11(b), the Certification of Notice to the person may be made by affidavit of personal service, the return receipt card or other postal receipt for certified mailing.

RECEIVED Office of Oil and Gas

JUN 8 2017

Certification of Notice is hereby given:

THEREFORE, I _______, have read and understand the notice requirements within West Virginia Code § 22-6A. I certify that as required under West Virginia Code § 22-6A, I have served the attached copies of the Notice Forms, identified above, to the required parties through personal service, by registered mail or by any method of delivery that requires a receipt or signature confirmation. I certify under penalty of law that I have personally examined and am familiar with the information submitted in this Notice Certification and all attachments, and that based on my inquiry of those individuals immediately responsible for obtaining the information, I believe that the information is true, accurate and complete. I am aware that there are significant penalties for submitting false information, including the possibility of fine and imprisonment.

Well Operator:	SWN Production Co., LLC	Address:	P.O. Box 1300	
By:	Dee Southall		Jane Lew, WV 26378	
Its:	Regulatory Supervisor	Facsimile:		
Telephone:	304-834-1610	Email:	Dee_Southall@swn.com	
	Notary Public, State of West Virginia BRITTANY R WOODY 3302 Old Elkins Road 3302 Old Elkins Road	ubscribed and swo	orn before me this 15T day of 100 2011. Notary Public xpires 11 120 20 20 20 20 20 20 20 20 20 20 20 20 2	

Oil and Gas Privacy Notice:

The Office of Oil and Gas processes your personal information, such as name, address and telephone number, as part of our regulatory duties. Your personal information may be disclosed to other State agencies or third parties in the normal course of business or as needed to comply with statutory or regulatory requirements, including Freedom of Information Act requests. Our office will appropriately secure your personal information. If you have any questions about our use or your personal information, please contact DEP's Chief Privacy Officer at deprivacyofficer@wv.gov.

RECEIVED Office of Oil and Gas

JUN 8 2017

WW-6A (9-13) API NO. 47- 51 OPERATOR WELL NO. Kathy Mayhew BRK 3H
Well Pad Name: Kathy Mayhew PAD

STATE OF WEST VIRGINIA DEPARTMENT OF ENVIRONMENTAL PROTECTION, OFFICE OF OIL AND GAS NOTICE OF APPLICATION

Notice Time Requirement: notice shall be provided no later the	nan the filing date of permit application.
Date of Notice: Date Permit Application Filed	1111
Notice of:	
Notice of:	
✓ PERMIT FOR ANY ☐ CERTIFICATE OF AF	PROVAL FOR THE
	AN IMPOUNDMENT OR PIT
Delivery method pursuant to West Virginia Code § 22-6A-1	0(b)
☐ PERSONAL ☑ REGISTERED ☐ MET	HOD OF DELIVERY THAT REQUIRES A
	EIPT OR SIGNATURE CONFIRMATION
sediment control plan required by section seven of this article, and the surface of the tract on which the well is or is proposed to be lo oil and gas leasehold being developed by the proposed well work, described in the erosion and sediment control plan submitted pursuoperator or lessee, in the event the tract of land on which the well more coal seams; (4) The owners of record of the surface tract or twell work, if the surface tract is to be used for the placement, consimpoundment or pit as described in section nine of this article; (5) have a water well, spring or water supply source located within on provide water for consumption by humans or domestic animals; ar proposed well work activity is to take place. (c)(1) If more than the subsection (b) of this section hold interests in the lands, the applic records of the sheriff required to be maintained pursuant to section provision of this article to the contrary, notice to a lien holder is not the section of the section of the contrary.	tor signature confirmation, copies of the application, the erosion and the well plat to each of the following persons: (1) The owners of record of cated; (2) The owners of record of the surface tract or tracts overlying the if the surface tract is to be used for roads or other land disturbance as uant to subsection (c), section seven of this article; (3) The coal owner, proposed to be drilled is located [sic] is known to be underlain by one or racts overlying the oil and gas leasehold being developed by the proposed struction, enlargement, alteration, repair, removal or abandonment of any Any surface owner or water purveyor who is known to the applicant to be thousand five hundred feet of the center of the well pad which is used to ree tenants in common or other co-owners of interests described in ant may serve the documents required upon the person described in the regist, article one, chapter eleven-a of this code. (2) Notwithstanding any of notice to a landowner, unless the lien holder is the landowner. W. Va. provide the Well Site Safety Plan ("WSSP") to the surface owner and any gas provided in section 15 of this rule.
☐ Application Notice ☐ WSSP Notice ☐ E&S Plan Notice	ee 🖸 Well Plat Notice is hereby provided to:
☑ SURFACE OWNER(s)	☑ COAL OWNER OR LESSEE
Name: Kathy Lynn & Michael Mayhew, ETAL	Name: Windsor Coal Company
Address: PO Box 243	Address: 1000 Consol Energy Drive
Beech Bottom, WV 26030	Canonsburg, PA 15317
Name:	□ COAL OPERATOR
Address:	Name:
	Address:
SURFACE OWNER(s) (Road and/or Other Disturbance)	- CLUBEL OF OUR IER OF WATER WELL
Name:	SURFACE OWNER OF WATER WELL
Address:	AND/OR WATER PURVEYOR(s)
Mana	Name: See Attachment #1
Name:	Address:
Address:	□ OPERATOR OF ANY NATURAL GAS STORAGE FIELD
- CUREAGE OUR IED/ \ / / P' \	
SURFACE OWNER(s) (Impoundments or Pits)	Name:
Name:	Address:
Address:	*Please attach additional forms if necessary
	RECEIVED
	Office of Oil and Gas

JUN 8 2017 WV Department of Environment of action WW-6A (8-13)

8 2017

well work or for a certificate of approval for the construction of an impoundment or pit.

API NO. 47-51 OPERATOR WELL NO. Kathy Mayhew BRK 3H

Well Pad Name: Kathy Mayhew PAD

Notice is hereby given:

WV Department of Environmental Protection Pursuant to West Virginia Code § 22-6A-10(b), notice is hereby given that the undersigned well operator has applied for a permit for

This Notice Shall Include:

Pursuant to W. Va. Code § 22-6A-10(b), this notice shall include: (1) copies of the application; (2) the erosion and sediment control plan required by section seven of this article; and (3) the well plat.

Pursuant to W. Va. Code § 22-6A-10(f), this notice shall include: (1) a statement of the time limits for filing written comments; (2) who may file written comments; (3) the name and address of the secretary for the purpose of filing the comments and obtaining additional information; and (4) a statement that the persons may request, at the time of submitting written comments, notice of the permit decision and a list of persons qualified to test water.

Pursuant to W. Va. Code R, § 35-8-5.7.a, the operator shall provide the Well Site Safety Plan to the surface owner and any water purveyor or surface owner subject to notice and water testing as provided in section 15 of this rule.

Pursuant to W. Va. Code R. § 35-8-15.2.c, this notice shall: (1) contain a statement of the surface owner's and water purveyor's right to request sampling and analysis; (2) advise the surface owner and water purveyor of the rebuttable presumption for contamination or deprivation of a fresh water source or supply; advise the surface owner and water purveyor that refusal to allow the operator to conduct a pre-drilling water well test constitutes a method to rebut the presumption of liability; (3) advise the surface owner and water purveyor of his or her independent right to sample and analyze any water supply at his or her own expense; advise the surface owner and water purveyor whether or not the operator will utilize an independent laboratory to analyze any sample; and (4) advise the surface owner and or water purveyor that he or she can obtain from the Chief a list of water testing laboratories in the subject area capable of and qualified to test water supplies in accordance with standard acceptable methods.

Additional information related to horizontal drilling may be obtained from the Secretary, at the WV Department of Environmental Protection headquarters, located at 601 57th Street, SE, Charleston, WV 25304 (304-926-0450) or by visiting www.dep.wv.gov/oiland-gas/pages/default.aspx.

Well Location Restrictions

Pursuant to W. Va. Code § 22-6A-12, Wells may not be drilled within two hundred fifty feet measured horizontally from any existing water well or developed spring used for human or domestic animal consumption. The center of well pads may not be located within six hundred twenty-five feet of an occupied dwelling structure, or a building two thousand five hundred square feet or larger used to house or shelter dairy cattle or poultry husbandry. This limitation is applicable to those wells, developed springs, dwellings or agricultural buildings that existed on the date a notice to the surface owner of planned entry for surveying or staking as provided in section ten of this article or a notice of intent to drill a horizontal well as provided in subsection (b), section sixteen of this article was provided, whichever occurs first, and to any dwelling under construction prior to that date. This limitation may be waived by written consent of the surface owner transmitted to the department and recorded in the real property records maintained by the clerk of the county commission for the county in which such property is located. Furthermore, the well operator may be granted a variance by the secretary from these distance restrictions upon submission of a plan which identifies the sufficient measures, facilities or practices to be employed during well site construction, drilling and operations. The variance, if granted, shall include terms and conditions the department requires to ensure the safety and protection of affected persons and property. The terms and conditions may include insurance, bonding and indemnification, as well as technical requirements. (b) No well pad may be prepared or well drilled within one hundred feet measured horizontally from any perennial stream, natural or artificial lake, pond or reservoir, or a wetland, or within three hundred feet of a naturally reproducing trout stream. No well pad may be located within one thousand feet of a surface or ground water intake of a public water supply. The distance from the public water supply as identified by the department shall be measured as follows: (1) For a surface water intake on a lake or reservoir, the distance shall be measured from the boundary of the lake or reservoir. (2) For a surface water intake on a flowing stream, the distance shall be measured from a semicircular radius extending upstream of the surface water intake. (3) For a groundwater source, the distance shall be measured from the wellhead or spring. The department may, in its discretion, waive these distance restrictions upon submission of a plan identifying sufficient measures, facilities or practices to be employed during well site construction, drilling and operations to protect the waters of the state. A waiver, if granted, shall impose any permit conditions as the secretary considers necessary. (c) Notwithstanding the foregoing provisions of this section, nothing contained in this section prevents an operator from conducting the activities permitted or authorized by a Clean Water Act Section 404 permit or other approval from the United States Army Corps of Engineers within any waters of the state or within the restricted areas referenced in this section. (d) The well location restrictions set forth in this section shall not apply to any well on a multiple well pad if at least one of the wells was permitted prior to the effective date of this article. (e) The secretary shall, by December 31, 2012, report to the Legislature on the noise, light, dust and volatile organic compounds generated by the drilling of horizontal wells as they relate to the well location restrictions regarding occupied dwelling structures pursuant to this section. Upon a finding, if any, by the secretary that the well location restrictions regarding occupied dwelling structures are inadequate or otherwise require alteration to address the items

API NO. 47-51 - 047-009-00216

OPERATOR WELL NO. Kathy Mayhew BRK 3H

Well Pad Name: Kathy Mayhew PAD

examined in the study required by this subsection, the secretary shall have the authority to propose for promulgation legislative rules establishing guidelines and procedures regarding reasonable levels of noise, light, dust and volatile organic compounds relating to drilling horizontal wells, including reasonable means of mitigating such factors, if necessary.

Water Well Testing:

Pursuant to West Virginia Code § 22-6A-10(d), notification shall be made, with respect to surface landowners identified in subsection (b) or water purveyors identified in subdivision (5), subsection (b) of this section, of the opportunity for testing their water well. The operator shall provide an analysis to such surface landowner or water purveyor at their request.

Water Testing Laboratories:

Pursuant to West Virginia Code § 22-6A-10(i), persons entitled to notice pursuant to subsection (b) of this section may contact the department to ascertain the names and locations of water testing laboratories in the subject area capable and qualified to test water supplies in accordance with standard accepted methods. In compiling that list of names the department shall consult with the state Bureau for Public Health and local health departments. A surface owner and water purveyor has an independent right to sample and analyze any water supply at his or her own expense. The laboratory utilized by the operator shall be approved by the agency as being certified and capable of performing sample analyses in accordance with this section.

Rebuttable Presumption for Contamination or Deprivation of a Fresh Water Source or Supply:

W. Va. Code § 22-6A-18 requires that (b) unless rebutted by one of the defenses established in subsection (c) of this section, in any action for contamination or deprivation of a fresh water source or supply within one thousand five hundred feet of the center of the well pad for horizontal well, there is a rebuttable presumption that the drilling and the oil or gas well or either was the proximate cause of the contamination or deprivation of the fresh water source or supply. (c) In order to rebut the presumption of liability established in subsection (b) of this section, the operator must prove by a preponderance of the evidence one of the following defenses: (1) The pollution existed prior to the drilling or alteration activity as determined by a predrilling or prealteration water well test. (2) The landowner or water purveyor refused to allow the operator access to the property to conduct a predrilling or prealteration water well test. (3) The water supply is not within one thousand five hundred feet of the well. (4) The pollution occurred more than six months after completion of drilling or alteration activities. (5) The pollution occurred as the result of some cause other than the drilling or alteration activity. (d) Any operator electing to preserve its defenses under subdivision (1), subsection (c) of this section shall retain the services of an independent certified laboratory to conduct the predrilling or prealteration water well test. A copy of the results of the test shall be submitted to the department and the surface owner or water purveyor in a manner prescribed by the secretary. (e) Any operator shall replace the water supply of an owner of interest in real property who obtains all or part of that owner's supply of water for domestic, agricultural, industrial or other legitimate use from an underground or surface source with a comparable water supply where the secretary determines that the water supply has been affected by contamination, diminution or interruption proximately caused by the oil or gas operation, unless waived in writing by that owner. (f) The secretary may order the operator conducting the oil or gas operation to: (1) Provide an emergency drinking water supply within twenty-four hours; (2) Provide temporary water supply within seventy-two hours; (3) Within thirty days begin activities to establish a permanent water supply or submit a proposal to the secretary outlining the measures and timetables to be used in establishing a permanent supply. The total time in providing a permanent water supply may not exceed two years. If the operator demonstrates that providing a permanent replacement water supply cannot be completed within two years, the secretary may extend the time frame on case-by-case basis; and (4) Pay all reasonable costs incurred by the real property owner in securing a water supply. (g) A person as described in subsection (b) of this section aggrieved under the provisions of subsections (b), (e) or (f) of this section may seek relief in court... (i) Notwithstanding the denial of the operator of responsibility for the damage to the real property owner's water supply or the status of any appeal on determination of liability for the damage to the real property owner's water supply, the operator may not discontinue providing the required water service until authorized to do so by the secretary or a court of competent jurisdiction.

Written Comment:

Pursuant to West Virginia Code § 22-6A-11(a), all persons described in subsection (b), section ten of this article may file written comments with the secretary as to the location or construction of the applicant's proposed well work within thirty days after the application is filed with the secretary. All persons described in West Virginia Code § 22-6A-10(b) may file written comments as to the location or construction of the applicant's proposed well work to the Secretary at:

Chief, Office of Oil and Gas
Department of Environmental Protection
601 57th St. SE
Charleston, WV 25304
(304) 926-0450

JUN 8 2017

Office of Oil and Gas

WV Department of Environmental Protection

Such persons may request, at the time of submitting written comments, notice of the permit decision and a list of persons qualified to test water. NOTE: YOU ARE NOT REQUIRED TO FILE ANY COMMENT.

API NO. 47-51 - 047-009-00216
OPERATOR WELL NO, Kathy Mayhew BRK 3H

Well Pad Name: Kathy Mayhew PAD

Time Limits and Methods for Filing Comments.

The law requires these materials to be served on or before the date the operator files its Application. You have THIRTY (30) DAYS after the filing date to file your comments. Comments must be filed in person or received in the mail by the Chief's office by the time stated above. You may call the Chief's office to be sure of the date. Check with your postmaster to ensure adequate delivery time or to arrange special expedited handling. If you have been contacted by the well operator and you have signed a "voluntary statement of no objection" to the planned work described in these materials, then the permit may be issued at any time.

Pursuant to West Virginia Code § 22-6A-11(c)(2), Any objections of the affected coal operators and coal seam owners and lessees shall be addressed through the processes and procedures that exist under sections fifteen, seventeen and forty, article six of this chapter, as applicable and as incorporated into this article by section five of this article. The written comments filed by the parties entitled to notice under subdivisions (1), (2), (4), (5) and (6), subsection (b), section ten of this article shall be considered by the secretary in the permit issuance process, but the parties are not entitled to participate in the processes and proceedings that exist under sections fifteen, seventeen or forty, article six of this chapter, as applicable and as incorporated into this article by section five of this article.

Comment Requirements

Your comments must be in writing and include your name, address and telephone number, the well operator's name and well number and the approximate location of the proposed well site including district and county from the application. You may add other documents, such as sketches, maps or photographs to support your comments.

Disclaimer: All comments received will be placed on our web site http://www.dep.wv.gov/oil-and-gas/Horizontal-Permits/Pages/default.aspx and the applicant will automatically be forwarded an email notice that such comments have been submitted. The applicant will be expected to provide a response to comments submitted by any surface owner, water purveyor or natural gas storage operator noticed within the application.

Permit Denial or Condition

The Chief has the power to deny or condition a well work permit. Pursuant to West Virginia Code § 22-6A-8(d), the permit may not be issued or be conditioned, including conditions with respect to the location of the well and access roads prior to issuance if the director determines that:

- (1) The proposed well work will constitute a hazard to the safety of persons;
- (2) The plan for soil erosion and sediment control is not adequate or effective;
- (3) Damage would occur to publicly owned lands or resources; or
- (4) The proposed well work fails to protect fresh water sources or supplies.

A permit may also be denied under West Virginia Code § 22-6A-7(k), the secretary shall deny the issuance of a permit if the secretary determines that the applicant has committed a substantial violation of a previously issued permit for a horizontal well, including the applicable erosion and sediment control plan associated with the previously issued permit, or a substantial violation of one or more of the rules promulgated under this article, and in each instance has failed to abate or seek review of the violation within the time prescribed by the secretary pursuant to the provisions of subdivisions (1) and (2), subsection (a), section five of this article and the rules promulgated hereunder, which time may not be unreasonable.

Pursuant to West Virginia Code § 22-6A-10(g), any person entitled to submit written comments to the secretary pursuant to subsection (a), section eleven of this article, shall also be entitled to receive from the secretary a copy of the permit as issued or a copy of the order modifying or denying the permit if the person requests receipt of them as a part of the written comments submitted concerning the permit application. Such persons may request, at the time of submitting written comments, notice of the permit decision and a list of persons qualified to test water.

RECEIVED Office of Oil and Gas

JUN 8 2017

WV Department of Environmental Protection

API NO. 47-51

OPERATOR WELL NO. Kathy Mayhew BRK 3H

Well Pad Name: Kathy Mayhew PAD

Notice is hereby given by:

Well Operator: SWN Production Co., LLC

Telephone: 304-884-1610

Email: Dee_Southall@swn.com

Address: P.O. Box 1300

Jane Lew, WV 26378

Facsimile:

Oil and Gas Privacy Notice:

The Office of Oil and Gas processes your personal information, such as name, address and telephone number, as part of our regulatory duties. Your personal information may be disclosed to other State agencies or third parties in the normal course of business or as needed to comply with statutory or regulatory requirements, including Freedom of Information Act requests. Our office will appropriately secure your personal information. If you have any questions about our use or your personal information, please contact DEP's Chief Privacy Officer at depprivacyofficer@wv.gov.



Subscribed and sworn before me this Votary Public

RECEIVED Office of Oil and Gas

JUN 8 2017 AHachment #1

LANDOWNER **Kathy Mayhew** Jay Collins x3

SOURCE

LATITUDE

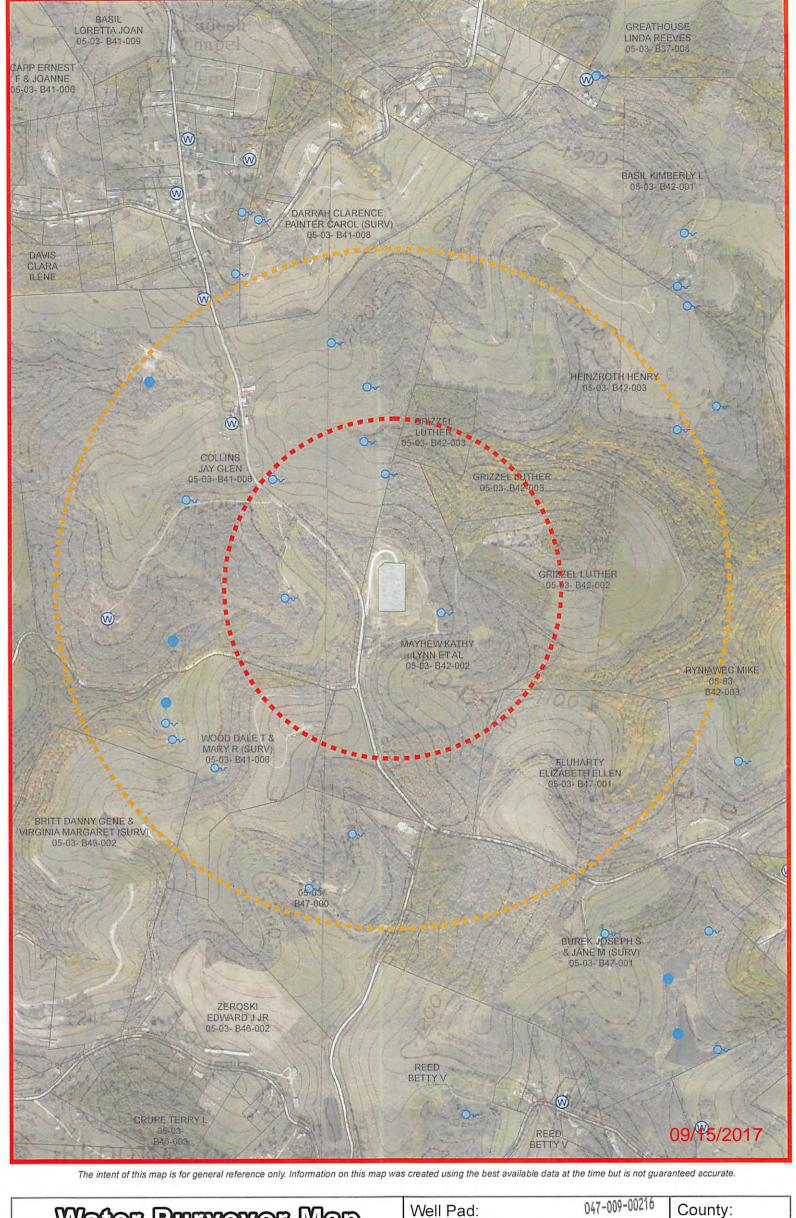
LONGITUDE

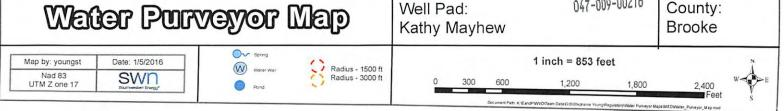
WELL DEPTH Address

Spring Spring

40.194952

40.19161639 -80.62097966 -80.622805 P.O. Box 243, Beech Bottom, WV 26030 RR2 Box 63, Wellsburg, WV 26070





STATE OF WEST VIRGINIA DEPARTMENT OF ENVIRONMENTAL PROTECTION, OFFICE OF OIL AND GAS NOTICE OF INTENT TO DRILL

Pursuant to W. Va. Code § 22-6A-16(b), the Notice of Intent to Drill is only required if the notice requirements of W. Va. Code § 22-6A-10(a) have NOT been met or if the Notice of Intent to Drill requirement has NOT been waived in writing by the surface owner.

Notice Time Date of Notic		ovided at least TEN (10) days prior to filing a Date Permit Application Filed:	pern/it application.						
Delivery met	hod pursuant to West Virginia	Code § 22-6A-16(b)							
☐ HAND	■ CERTIFIED MAIL								
DELIVE		IPT REQUESTED							
receipt request drilling a hor of this subsect subsection materials and if availab	sted or hand delivery, give the sur- izontal well: <i>Provided</i> , That notition as of the date the notice was ay be waived in writing by the sur- le, facsimile number and electron	st ten days prior to filing a permit application, face owner notice of its intent to enter upon the given pursuant to subsection (a), section to provided to the surface owner: <i>Provided, how</i> face owner. The notice, if required, shall include mail address of the operator and the operator	he surface owner's land for the purpose of en of this article satisfies the requirements vever, That the notice requirements of this lude the name, address, telephone number,						
	reby provided to the SURFA nn & Michael Mayhew, ETAL	Name:							
		V							
Address: POE	3ox 243	Address:							
Notice is he Pursuant to W the surface ov	reby given: /est Virginia Code § 22-6A-16(b vner's land for the purpose of dri	, notice is hereby given that the undersigned ling a horizontal well on the tract of land as for	ollows:						
Notice is he Pursuant to W the surface ov State: County: District: Quadrangle:	reby given: /est Virginia Code § 22-6A-16(byner's land for the purpose of driwest Virginia Brooke Buffalo Bethany, WV-PA & Tiltonsville, OH-WV	, notice is hereby given that the undersigned							
Notice is he Pursuant to W the surface ov State: County: District: Quadrangle: Watershed:	reby given: Vest Virginia Code § 22-6A-16(byner's land for the purpose of driwest Virginia Brooke Buffalo Bethany, WV-PA & Tiltonsville, OH-WV Upper Ohio Wheeling	n, notice is hereby given that the undersigned ling a horizontal well on the tract of land as for the contract of the cont	bllows: 532,122.837 4,449,177.482 Apple Pie Ridge Road						
Notice is he Pursuant to W the surface ov State: County: District: Quadrangle: Watershed: This Notice Pursuant to W facsimile nur related to hor	reby given: Vest Virginia Code § 22-6A-16(byner's land for the purpose of dril West Virginia Brooke Buffalo Bethany, WV-PA & Tiltonsville, OH-WV Upper Ohio Wheeling Shall Include: West Virginia Code § 22-6A-16 aber and electronic mail address sizontal drilling may be obtained	n, notice is hereby given that the undersigned ling a horizontal well on the tract of land as for the contract of the cont	ollows: 532,122.837 4,449,177.482 Apple Pie Ridge Road Mayhew ress, telephone number, and if available, ed representative. Additional information of Environmental Protection headquarters,						
Notice is he Pursuant to W the surface ov State: County: District: Quadrangle: Watershed: This Notice Pursuant to W facsimile nur related to hor located at 601	reby given: Vest Virginia Code § 22-6A-16(byner's land for the purpose of dril West Virginia Brooke Buffalo Bethany, WV-PA & Tiltonsville, OH-WV Upper Ohio Wheeling Shall Include: West Virginia Code § 22-6A-16 aber and electronic mail address sizontal drilling may be obtained	n, notice is hereby given that the undersigned ling a horizontal well on the tract of land as for the control of the control of the control of the operator and the operator's authorized from the Secretary, at the WV Department of the control of the operator of the control of	ollows: 532,122.837 4,449,177.482 Apple Pie Ridge Road Mayhew ress, telephone number, and if available, ed representative. Additional information of Environmental Protection headquarters,						
Notice is he Pursuant to W the surface ov State: County: District: Quadrangle: Watershed: This Notice Pursuant to W facsimile nur related to hor located at 6001	reby given: Vest Virginia Code § 22-6A-16(byner's land for the purpose of dri West Virginia Brooke Buffalo Bethany, WV-PA & Tiltonsville, OH-WV Upper Ohio Wheeling Shall Include: West Virginia Code § 22-6A-16 where and electronic mail address rizontal drilling may be obtained 57th Street, SE, Charleston, WV	n, notice is hereby given that the undersigned ling a horizontal well on the tract of land as for the control of the control of the control of the operator and the operator's authorized from the Secretary, at the WV Department of the control of the operator of the control of	ollows: 532,122.837 4,449,177.482 Apple Pie Ridge Road Mayhew ress, telephone number, and if available, ed representative. Additional information of Environmental Protection headquarters, ep.wv.gov/oil-and-gas/pages/default.aspx.						
Notice is he Pursuant to W the surface ov State: County: District: Quadrangle: Watershed: This Notice Pursuant to W facsimile nur related to hor located at 601 Notice is he Well Operato	reby given: Vest Virginia Code § 22-6A-16(byner's land for the purpose of dri West Virginia Brooke Buffalo Bethany, WV-PA & Tiltonsville, OH-WV Upper Ohio Wheeling Shall Include: West Virginia Code § 22-6A-16 inber and electronic mail address izontal drilling may be obtained 57th Street, SE, Charleston, WV reby given by:	n, notice is hereby given that the undersigned ling a horizontal well on the tract of land as for the control of the problem of the operator and the operator's authorized from the Secretary, at the WV Department of 25304 (304-926-0450) or by visiting www.de	ollows: 532,122.837 4,449,177.482 Apple Pie Ridge Road Mayhew ress, telephone number, and if available, ed representative. Additional information of Environmental Protection headquarters, ep.wv.gov/oil-and-gas/pages/default.aspx.						
Notice is he Pursuant to W the surface ov State: County: District: Quadrangle: Watershed: This Notice Pursuant to W facsimile nur related to hor located at 601 Notice is he Well Operato	reby given: Vest Virginia Code § 22-6A-16(byner's land for the purpose of dril West Virginia Brooke Buffalo Bethany, WV-PA & Tiltonsville, OH-WV Upper Ohio Wheeling Shall Include: West Virginia Code § 22-6A-16 aber and electronic mail address sizontal drilling may be obtained 57th Street, SE, Charleston, WV reby given by: r: SWN Production Company, LLC	o, notice is hereby given that the undersigned ling a horizontal well on the tract of land as for the composition of the problem of the operator and the operator's authorize from the Secretary, at the WV Department of 25304 (304-926-0450) or by visiting www.defacts.	ollows: 532,122.837 4,449,177.482 Apple Pie Ridge Road Mayhew ress, telephone number, and if available, ed representative. Additional information of Environmental Protection headquarters, ep.wv.gov/oil-and-gas/pages/default.aspx.						
Notice is he Pursuant to W the surface ov State: County: District: Quadrangle: Watershed: This Notice Pursuant to W facsimile nur related to hor located at 601 Notice is he Well Operato Address:	reby given: Vest Virginia Code § 22-6A-16(byner's land for the purpose of dri West Virginia Brooke Buffalo Bethany, WV-PA & Tiltonsville, OH-WV Upper Ohio Wheeling Shall Include: West Virginia Code § 22-6A-16 Inber and electronic mail address rizontal drilling may be obtained 57th Street, SE, Charleston, WV reby given by: r: SWN Production Company, LLC PO Box 1300, 179 Innovation Drive	o, notice is hereby given that the undersigned ling a horizontal well on the tract of land as for the composition of the problem of the operator and the operator's authorize from the Secretary, at the WV Department of 25304 (304-926-0450) or by visiting www.defacts.	ollows: 532,122.837 4,449,177.482 Apple Pie Ridge Road Mayhew ress, telephone number, and if available, ed representative. Additional information of Environmental Protection headquarters, ep.wv.gov/oil-and-gas/pages/default.aspx. Mike Yates PO Box 1300, 179 Innovation Drive						
Notice is he Pursuant to W the surface ov State: County: District: Quadrangle: Watershed: This Notice Pursuant to W facsimile nur related to hor located at 6001	reby given: Vest Virginia Code § 22-6A-16(byner's land for the purpose of dri West Virginia Brooke Buffalo Bethany, WV-PA & Tiltonsville, OH-WV Upper Ohio Wheeling Shall Include: West Virginia Code § 22-6A-16 where and electronic mail address rizontal drilling may be obtained 57th Street, SE, Charleston, WV reby given by: T: SWN Production Company, LLC PO Box 1300, 179 Innovation Drive Jane Lew, WV 26378	n, notice is hereby given that the undersigned ling a horizontal well on the tract of land as for the control of the control of the operator and the operator's authorize from the Secretary, at the WV Department of 25304 (304-926-0450) or by visiting www.de Authorized Representative: Address:	ollows: 532,122.837 4,449,177.482 Apple Pie Ridge Road Mayhew ress, telephone number, and if available, ed representative. Additional information of Environmental Protection headquarters, ep.wv.gov/oil-and-gas/pages/default.aspx. Mike Yates PO Box 1300, 179 Innovation Drive Jane Lew, WV 26378						

Oil and Gas Privacy Notice:

The Office of Oil and Gas processes your personal information, such as name, address and telephone number, as part of our regulatory duties. Your personal information may be disclosed to other State agencies or third parties in the normal course of business or as needed to comply with statutory or regulatory requirements, including Freedom of Information Act requests. Our office will appropriately secure your personal information. If you have any questions about our use or your personal information, please contact DEP's Chief Privacy Officer at deprivacyofficer@wv.gov.

RECEIVED Office of Oil and Gas

JUN 8 2017

STATE OF WEST VIRGINIA DEPARTMENT OF ENVIRONMENTAL PROTECTION, OFFICE OF OIL AND GAS $\frac{\text{NOTICE OF PLANNED OPERATION}}{1}$

Date of Notic	Requirement: notice shall be pree: 05/02/2017 Date l	Permit Applic		date of peruni	approvation.
Delivery met	hod pursuant to West Virginia	Code § 22-6	A-16(c)	' /	
■ CERTI	FIED MAIL	□ на	NID		
	RN RECEIPT REQUESTED		LIVERY		
eturn receipt the planned of equired to be brilling of a lamages to the d) The notice of notice.	requested or hand delivery, give operation. The notice required provided by subsection (b), sec norizontal well; and (3) A prope e surface affected by oil and gas	e the surface of by this subsection ten of this osed surface us soperations to be given to the	wner whose land tion shall include article to a surface se and compens the extent the da	will be used for de: (1) A copy ace owner whose ation agreement mages are com	cation, an operator shall, by certified mail or the drilling of a horizontal well notice of of this code section; (2) The information se land will be used in conjunction with the at containing an offer of compensation for pensable under article six-b of this chapter. sted in the records of the sheriff at the time
			of notice):		
	s listed in the records of the sher	in all give time .			
Name: Kathy Ly	nn & Michael Mayhew, ETAL		Name:		
Address: PO B Beech Bottom, W Notice is her ursuant to W	nn & Michael Mayhew, ETAL ox 243 √ 26030 eby given: /est Virginia Code § 22-6A-16(c	e), notice is her	Address eby given that the	e undersigned	well operator has developed a planned
Jame: Kathy Ly Address: PO E Beech Bottom, W Notice is her tursuant to W peration on tate:	nn & Michael Mayhew, ETAL ox 243 v 26030 eby given: /est Virginia Code § 22-6A-16(c) the surface owner's land for the West Virginia	e), notice is her	Address eby given that the	e undersigned of the trace of t	act of land as follows: 532,122.837
Jame: Kathy Ly Address: PO E Beech Bottom, W Notice is her sursuant to W peration on tate; County:	nn & Michael Mayhew, ETAL ox 243 v 26030 eby given: /est Virginia Code § 22-6A-16(c the surface owner's land for the West Virginia Brooke	e), notice is her	Address eby given that th lling a horizonta UTM NAD 8	e undersigned of twell on the tra Easting: Northing:	act of land as follows: 532,122.837 4,449,177.482
Address: POE Beech Bottom, W Notice is her tursuant to W peration on tate: County:	nn & Michael Mayhew, ETAL ox 243 v 26030 eby given: /est Virginia Code § 22-6A-16(c the surface owner's land for the West Virginia Brooke Buffalo	e), notice is her	Address eby given that the lling a horizonta UTM NAD 8 Public Road	e undersigned of the transport of the tr	act of land as follows: 532,122.837
Name: Kathy Ly Address: PO E Beech Bottom, W Notice is her Pursuant to W peration on tate: County: District: Quadrangle:	nn & Michael Mayhew, ETAL ox 243 v 26030 eby given: /est Virginia Code § 22-6A-16(c the surface owner's land for the West Virginia Brooke	e), notice is her	Address eby given that th lling a horizonta UTM NAD 8	e undersigned of the transport of the tr	act of land as follows: 532,122.837 4,449,177.482 Apple Pie Ridge Road
Name: Kathy Ly Address: POE Beech Bottom, W Notice is her Pursuant to W operation on State: County: District: Quadrangle: Watershed: This Notice S Pursuant to W o be provide norizontal we ourface affect information r neadquarters,	eby given: /est Virginia Code § 22-6A-16(cothe surface owner's land for the West Virginia Brooke Buffalo Bethany, WV-PA & Tiltonsville, OH-WV Upper Ohio Wheeling Shall Include: /est Virginia Code § 22-6A-16(cothe surface) //est Virginia Code § 22-6A-16(cothe surface) //est Virginia Code § 22-6A-10(cothe surface) //est Virginia Code § 22-6A-16(cothe surface) //est Virginia Code § 22-6	c), notice is her purpose of dril	Address eby given that the lling a horizonta UTM NAD 8 Public Road A Generally use shall include: (1) ce owner whose ensation agreement that the secret	e undersigned of well on the trade and well on the trade and a second and a second are a second	act of land as follows: 532,122.837 4,449,177.482 Apple Pie Ridge Road Mayhew code section; (2) The information required used in conjunction with the drilling of an offer of compensation for damages to the der article six-b of this chapter. Additional Department of Environmental Protection
Name: Kathy Lyaddress: POE Beech Bottom, Woldice is her Pursuant to Wiperation on tate: County: District: Quadrangle: Vatershed: Chis Notice Strust to Wiperation to be provide orizontal we urface affect information readquarters, as/pages/def	eby given: /est Virginia Code § 22-6A-16(cothe surface owner's land for the West Virginia Brooke Buffalo Bethany, WV-PA & Tiltonsville, OH-WV Upper Ohio Wheeling Shall Include: /est Virginia Code § 22-6A-16(cothe surface owner's land (3) A proposed surface owner's land (3) A	c), notice is her purpose of dril	Address eby given that the lling a horizontal UTM NAD 8 Public Road A Generally use shall include: (1) the cowner whose mation agreement admages are confrom the Secretary, WV 25304	e undersigned of well on the trade and well on the trade and a second and a second are a second	act of land as follows: 532,122.837 4,449,177.482 Apple Pie Ridge Road Mayhew code section; (2) The information required used in conjunction with the drilling of an offer of compensation for damages to the der article six-b of this chapter. Additional Department of Environmental Protection
Name: Kathy Ly Address: PO B Beech Bottom, W Notice is her Fursuant to W peration on tate: County: District: Quadrangle: Vatershed: Chis Notice S Fursuant to W to be provide orizontal we urface affect information r teadquarters, as/pages/def	eby given: /est Virginia Code § 22-6A-16(cothe surface owner's land for the West Virginia Brooke Buffalo Bethany, WV-PA & Tiltonsville, OH-WV Upper Ohio Wheeling Shall Include: /est Virginia Code § 22-6A-16(cothe surface owner's land (3) A proposed surface owner's land (3) A	c), notice is her purpose of dril	Address eby given that the lling a horizonta UTM NAD 8 Public Road A Generally use shall include: (1) ce owner whose ensation agreement that the secret	e undersigned well on the tra Easting: Northing: Access: d farm name: A copy of this land will be understand arm on taining are mpensable understand will be understand with the WV (304-926-0450)	act of land as follows: 532,122.837 4,449,177.482 Apple Pie Ridge Road Mayhew code section; (2) The information required used in conjunction with the drilling of an offer of compensation for damages to the der article six-b of this chapter. Additional Department of Environmental Protection or by visiting www.dep.wv.gov/oil-and-lnnovation Drive
Name: Kathy Ly Address: POE Beech Bottom, W Notice is her Pursuant to W peration on state: County: District: Quadrangle: Vatershed: Chis Notice S Pursuant to W o be provided corizontal we curface affect information r	eby given: /est Virginia Code § 22-6A-16(cothe surface owner's land for the West Virginia Brooke Buffalo Bethany, WV-PA & Tiltonsville, OH-WV Upper Ohio Wheeling Shall Include: /est Virginia Code § 22-6A-16(cothe surface owner's land (3) A proposed surface owner's land (3) A	c), notice is her purpose of dril	Address eby given that the lling a horizontal UTM NAD 8 Public Road A Generally use shall include: (1) the cowner whose mation agreement admages are confrom the Secretary, WV 25304	e undersigned of well on the trage Easting: Northing: Access: Index farm name: A copy of this land will be understand to a containing an armones are the WV (304-926-0450)	act of land as follows: 532,122.837 4,449,177.482 Apple Pie Ridge Road Mayhew code section; (2) The information required used in conjunction with the drilling of an offer of compensation for damages to the der article six-b of this chapter. Additional Department of Environmental Protection or by visiting www.dep.wv.gov/oil-and-lnnovation Drive

The Office of Oil and Gas processes your personal information, such as name, address and telephone number, as part of our regulatory duties. Your personal information may be disclosed to other State agencies or third parties in the normal course of business or as needed to comply with statutory or regulatory requirements, including Freedom of Information Act requests. Our office will appropriately secure your personal information. If you have any questions about our use or your personal information, please contact DEP's Chief Privacy Officer at deprivacyofficer@wv.gov.

RECEIVED Office of Oil and Gas

JUN 8 2017 09/15/2017 WV Department of Environmental Protection



WEST VIRGINIA DEPARTMENT OF TRANSPORTATION

Division of Highways

1900 Kanawha Boulevard East • Building Five • Room 110 Charleston, West Virginia 25305-0430 • (304) 558-3505

Thomas J. Smith, P. E. Secretary of Transportation/ Commissioner of Highways

May 5, 2017

James A. Martin, Chief Office of Oil and Gas Department of Environmental Protection 601 57th Street, SE Charleston, WV 25304

Subject: DOH Permit for the Kathy Mayhew Pad, Brooke County

Kathy Mayhew BRK 3H

Dear Mr. Martin,

Jim Justice

Governor

The West Virginia Division of Highways has transferred Permit #06-2011-0238 for the subject site to Southwestern Energy for access to the State Road for the well site located off of Brooke County Route 28 SLS.

The operator has signed an OIL AND GAS ROAD MAINTENANCE BONDING AGREEMENT and provided the required Bond. This operator is currently in compliance with the DOH OIL AND GAS POLICY dated January 3, 2012.

Very Truly Yours,

Gary K. Clayton, P.E. Regional Maintenance Engineer

Day K. Clayton

Central Office Oil &Gas Coordinator

Cc: Brittany Woody

Southwestern Energy

CH, OM, D-6

File

RECEIVED Office of Oil and Gas

JUN 8 2017

Product Name	Product Use	Chemical Name	CAS Number
		Hydrogen Peroxide	7722-84-1
EC 6734A (Champion Technologies)	Biocide	Acetic Acid	64-19-7
		Peroxyacetic Acid	79-21-0
GYPTRON T-390 (Champion	Scale Inhibitor	Methanol	67-56-1
Technologies)	Scale IIIIIDIOI	Nonylphenol Ethoxylate	Proprietary
		G luta ralde hyde	111-30-8
Bactron K-139 (Champion Technologies)	Biocide	Quaternary Ammonium Compounds, Benzyl-C12 16-Alkyldimethyl, Chlorides	68424-85-1
		E thanol	64-17-5
Bactron K-219 (Champion	Biocide	Methanol	67-56-1
Technologies)		Quaternary Ammonium Compounds, Benzyl-C12 16-Alkyldimethyl, Chlorides	68424-85-1
		Methanol	67-56-1
A 264 (Schlumberger)	C orros ion	Aliphatic Acids	Proprietary
A 204 (Schlumberger)	Inhibitor	Prop-2-yn-1-ol	107-19-7
		Aliphatic Alcohols, Ethoxylated #1	Proprietary
Maraida CA 35 is in in	D::-	Water	7732-18-5
Myacide GA 25 (Schlumberger)	Biocide	Glutaral	111-30-8
Coole labibites 0.217 /	Carla labibita	Tris odium Ortho Phosphate	7601-54-9
Scale Inhibitor B317 (Schlumberger)	Scale Inhibitor	E thane-1,2-diol	107-21-1
H215 (Schlumberger)	Hydrochloric Acid	Hydrochloric Acid	7647-01-0
J 218 (S chlumberger)	Breaker	Diammonium Peroxidisulphate	7727-54-0
EB-Clean*J475 (Schlumberger)	Breaker	Diammonium Peroxidisulphate	7727-54-0
Water Gelling Agent J 580 (Schlumberger)	Gel	Carbohydrate Polymer	P roprietary
Friction Reducer J 609W	F riction	Ammonium S ulfate	7783-20-2
(S chlumberger)	R educer	Urea	57-13-6
C ross linker J 610 (Schlumberger)	Crosslinker	P otassium Hydroxide	1310-58-3
CTOSSITIKET JOTO (Schlumberger)	C1033IIIKei	Aliphatic Polyol	Proprietary
Iron Stabilizer L58 (Schlumberger)	Iron Stabilizer	S odium E rythorbate	6381-77-7
40/70-Mesh Sand S012 (Schlumberger)	Sand	C rystalline S ilica	14808-60-7
S and S 100 (S chlumberger)	Sand	C rystalline S ilica	14808-60-7
EC 6486A (Nalco Champion)	S cale Inhibitor	Amine Triphosphate	Proprietary
		E thylene Glycol	107-21-1
SSA-2 (Halliburton)	Sand	C rystalline S ilica	14808-60-7
FR-76 (Halliburton)	Friction Reducer	Inorganic salt Hydrotreated light petroleum distillate	64742-47-8
LCA-1 (Halliburton)		Hydrotreated light petroleum distillate	Proprietary
SP BREAKER (Halliburton)	Breaker	S odium Persulfate	7775-27-1
HAI-150E (Halliburton)	C orrosion Inhibitor	Aliphatic Acids Prop-2-yn-1-ol	NA
Hydrochloric Acid 10-30% (Halliburton)		Aliphatic Alcohols, Ethoxylated #1 Hydrochloric Acid	7647-01-0
WG-36 Gelling Agent (Halliburton)	Gel	Polysaccharide	9000-30-0
BC-140C (Halliburton)	Crosslinker		NA NA



CALL BEFORE YOU DIG!

Dial 811 or 800.245.4848

AT LEAST 48 HOURS, BUT NOT MORE THAN 10 WORKING DAYS (EXCLUDING WERKENDS AND HOUDAYS), PRIOR TO TO STARTING ANY EARTH DISTURBANCE ACTIVITIES, ALL CONTRACTORS INVOLVED IN THESE ACTIVITIES SHALL CONTRACT MISS DUTILITY OF WEST WRIGHIA AT 811 OR 1-600-245-4648.

AS-BUILT SITE PLAN KATHY MAYHEW BRK PAD "A" **BUFFALO DISTRICT, BROOKE COUNTY, WV**



6-9-2019

PROJECT -LOCATION PENNSYL VANIA MARYLAND OHIO NICHOLAS APPROVED WVDEP OOG KENTUCKY 7/21 1 6/12/2017

COUNTY MAP

CENTER OF WELLS (MAC 63) NORTHING: 14,597,017.76 EASTING: 1,745,787.02 1,00LAT: 40,192396 LON: -80,622685 Hogtan Run 1200 1200 SITE ENTRANCE (MAD 83) NORTHING: 74,598,728.15 EASTING: 1,745,55),05 LAT: 40,191604 LON: 40,623535 APPLE PIE HIDGE ROAD CR-28/3 1200 HUFFS RUN ROAD

LOCATION MAP

SITE DATA

TOTAL DISTURBED AREA: 8.20 ACRES ROAD DISTURBED AREA: 2.24 ACRES
PAD DISTURBED ACRES: 5.96 ACRES ACCESS ROAD LENGTH: 774' ACCESS ROAD AVERAGE WIDTH: 22'

MRP5.1 RECLAMATION PLAN MRD6.1 DETAILS MRD6.2 DETAILS MRD6.3 DETAILS

WELL PAD ELEVATION: 1281.10 WELI API NUMBERS

WELL CELLAR CELLAR CELLAR NUMBER DEPTH MATERIAL NUMBER 5H DIAMETER API 009-00102 8 FT BH API 009-00103 CMP 8 FT 8 FT API 009-00203 8 FT CMP 1H 8 FT 3H API 009-00216 8 FT CMP 201H API 009-00208 BFT

LIST OF DRAWINGS

TS1.1				. COVER SHEET	
EP2.1				. EVACUATION ROUTE/PREVAILING WIN	1[
				. EVACUATION ROUTE/PREVAILING WIN	
AS3.1				. AS-BUILT SITE PLAN	
CRA4.1			i.	. ACCESS ROAD PROFILE	
-				DAD CROSS SECTIONS	

Southwestern Energy

OPERATOR

SWN PRODUCTION CO., LLC P.O. BOX 1300 JANE LEW, WV 26376 (832) 796-1610

THIS ENGINEER'S CERTIFICATION COVERS UPDATING THE KATHY MAYHEW BRK PAD "A" TO CURRENT WEST VIRGINIA STANDARDS AND COVERS ONLY THE ADDITION OF THE CONTAINMENT BERM, MOUNTABLE BERM AT THE PAD ENTRANCE AND THE RECLAMATION

PRINTED NAME: PATRICK G. DeNARDO, PE

2

DATE: 01/14/16 REV. 06/08/17

BY:

087569047 AS SHOWN

Š. SCALE:

DWG.

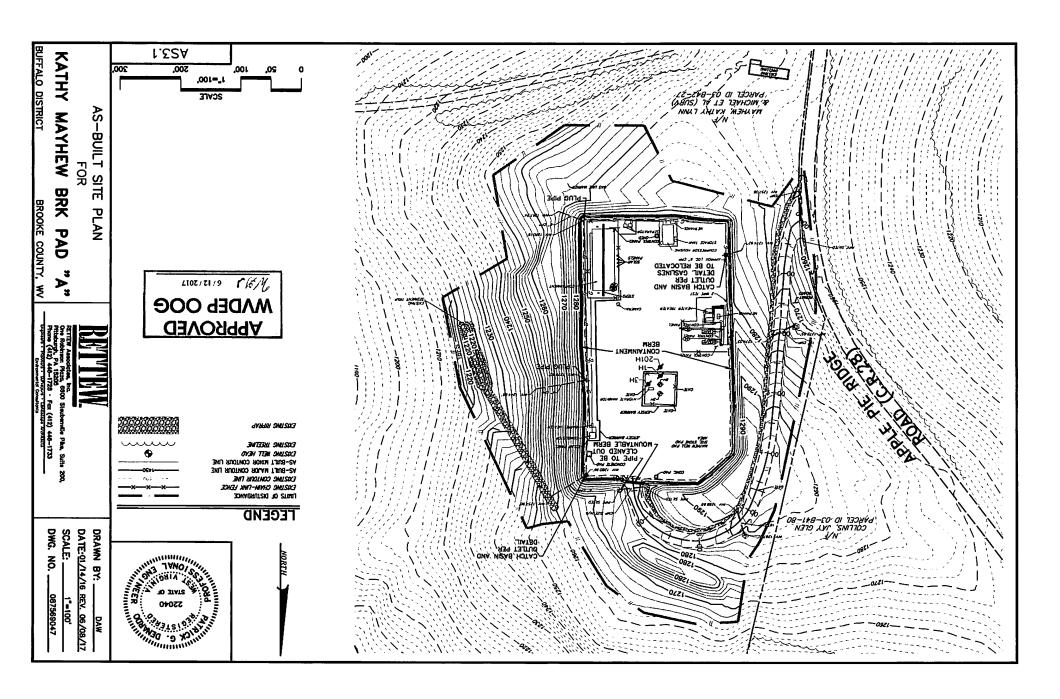
A PAD BRK

KATHY MAYHEW

COVER SHEET

TS1.1

BUFFALO DISTRICT





CALL BEFORE YOU DIG!

Dial 811 or 800.245.4848

AT LEAST 48 HOURS, BUT NOT MORE THAN 10 WORKING DAYS (EXCLUDING WEEKENDS AND HOLIDAYS), PRIOR TO TO STARTING ANY EARTH DISTURBANCE ACTIVITIES, ALL CONTACTORS INVOLVED IN THESE ACTIVITIES SHALL CONTACT MISS UTILITY OF WEST VIRGINIA AT 811 OR

AS-BUILT SITE PLAN FOR KATHY MAYHEW BRK PAD "A" **BUFFALO DISTRICT, BROOKE COUNTY, WV**



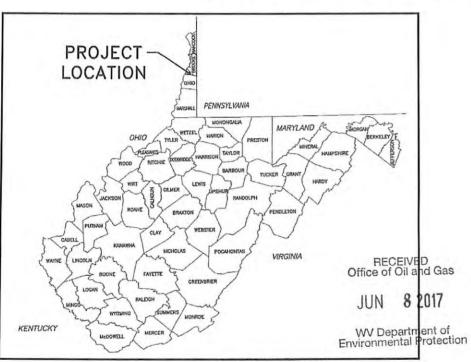
01/14/2016

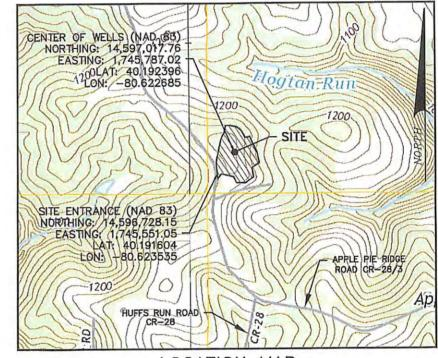
8

DWG.

BY:

DRAWN





COUNTY MAP

Southwestern Energy®

OPERATOR

SWN PRODUCTION CO., LLC JANE LEW, WV 26378 (832) 796-1610

TS1.1 COVER SHEET EP2.1 EVACUATION ROUTE/PREVAILING WINDS EP2.2 EVACUATION ROUTE/PREVAILING WINDS AS3.1 AS-BUILT SITE PLAN

CRA4.1 ACCESS ROAD PROFILE CRA4.2 PAD CROSS SECTIIONS MRP5.1 RECLAMATION PLAN

MRD6.1 DETAILS MRD6.2 DETAILS MRD6.3 DETAILS

SITE DATA

TOTAL DISTURBED AREA: 8.20 ACRES ROAD DISTURBED AREA: 2.24 ACRES PAD DISTURBED ACRES: 5.96 ACRES ACCESS ROAD LENGTH: 774' ACCESS ROAD AVERAGE WIDTH: 22' WELL PAD ELEVATION: 1281.10

API NUMBERS

CELLAR CELLAR API CELLAR WELL DEPTH 8 FT MATERIAL NUMBER NUMBER DIAMETER API 009-00102 8 FT B FT CMP API 009-00103

TS1.1

COVER SHEET FOR

MAYHEW KATHY

4

PAD

BRK

PRINTED NAME: BRIAN D. SPRAY, PE

SIGN NAME:

THIS ENGINEER'S CERTIFICATION COVERS UPDATING THE KATHY

COVERS ONLY THE ADDITION OF THE CONTAINMENT BERM.

MAYHEW BRK PAD "A" TO CURRENT WEST VIRGINIA STANDARDS AND

MOUNTABLE BERM AT THE PAD ENTRANCE AND THE RECLAMATION

LOCATION MAP SCALE - 1"=1000" LIST OF DRAWINGS