

west virginia department of environmental protection

Office of Oil and Gas 601 57th Street, S.E. Charleston, WV 25304 (304) 926-0450 fax: (304) 926-0452

Harold D. Ward, Cabinet Secretary www.dep.wv.gov

Tuesday, February 2, 2021
PERMIT MODIFICATION APPROVAL
Horizontal 6A / New Drill

SWN PRODUCTION COMPANY, LLC POST OFFICE BOX 12359 SPRING, TX 773914954

Re: Permit Modification Approval for JOHN GOOD JR BRK 201H

47-009-00322-00-00

Extender Lateral from Total Measured Depth 17959' to 25391'. Updated Leases Included

SWN PRODUCTION COMPANY, LLC

The Office of Oil and Gas has reviewed the attached permit modification for the above referenced permit. The attached modification has been approved and well work may begin. Please be reminded that the oil and gas inspector is to be notified twenty-four (24) hours before permitted well work is commenced.

If there are any questions, please feel free to contact me at (304) 926-0450.

Operator's Well Number: JOHN GOOD JR BRK 201H

Farm Name: JOHN PRATHER GOOD JR IRREVOCABLE TRUST

U.S. WELL NUMBER: 47-009-00322-00-00

Horizontal 6A New Drill Date Modification Issued: 02/02/2021

Promoting a healthy environment.

WW-6B (04/15) API NO. 47-009 U U U U U U 3 2 2

OPERATOR WELL NO. John Good Jr. BRK 201H
Well Pad Name: John Good Jr. BRK

STATE OF WEST VIRGINIA DEPARTMENT OF ENVIRONMENTAL PROTECTION, OFFICE OF OIL AND GAS WELL WORK PERMIT APPLICATION

1) Well Operator: SWN Produ	action Co., LLC	494512924	009- Brooke	3-Buffalo	247- Bethany 620
X To TE CHOOSE .		Operator ID	County	District	Quadrangle
2) Operator's Well Number: Jo	hn Good Jr. BR	K 201H Well Pa	d Name: John	Good Jr. B	RK
3) Farm Name/Surface Owner:	John Prather Good Jr. Irrevoo	Public Ro	ad Access: McA	doo Ridge	Road
4) Elevation, current ground:	1154' E	levation, proposed	post-construction	on: 1154'	
5) Well Type (a) Gas <u>x</u> Other	Oil	Und	derground Storag	ge	
	illow x	Deep		200	
6) Existing Pad: Yes or No Yes	3		[.]	1	11.51
7) Proposed Target Formation(s Target Formation- Marcellus, Up-Dip well t		1	A .	4. 4.	Associated Pressure- 3840
8) Proposed Total Vertical Dept	h: 5892'	1			
9) Formation at Total Vertical D		S			DECEMBED.
10) Proposed Total Measured D	epth: 25391'	J	original permit!	7959F4.	Office of Oil and Gas
11) Proposed Horizontal Leg Le	40.00=0	4'	original permit	11502.084	JAN 1 5 2021
12) Approximate Fresh Water S	trata Depths:	326'			WV Department of Environmental Protection
13) Method to Determine Fresh	Water Depths:	Salinity Profile A	nalysis; Logs or	n pad √	
14) Approximate Saltwater Dep	ths: 448' Salinity	y Profile Analysis			
15) Approximate Coal Seam De	pths: 308'				
16) Approximate Depth to Possi	ble Void (coal m	ine, karst, other):	None that we a	are aware	of.
17) Does Proposed well location directly overlying or adjacent to		ms Yes	No	x	
(a) If Yes, provide Mine Info:	Name:				
	Depth:				
	Seam:				
	Owner:				

WW-6B (04/15) API NO. 44 069 U U 9 0 0 8 8 2

OPERATOR WELL NO. John Good Jr. BRK 201H
Well Pad Name: John Good Jr. BRK

18)

CASING AND TUBING PROGRAM

ТҮРЕ	Size (in)	New or Used	Grade	Weight per ft. (lb/ft)	FOOTAGE: For Drilling (ft)	INTERVALS: Left in Well (ft)	CEMENT: Fill-up (Cu. Ft.)/CTS
Conductor	20"	New	J-55	94#	126'	126'	CTS
Fresh Water	13 3/8"	New	H-40	48#	380'	380'	380 sx/CTS
Coal	See	Surface	Casing				
Intermediate	9 5/8"	New	J-55	36#	1660'	1660'	767 sx/CTS
Production	6	New	P-110 HP	24#	0'	4900'	
Production	5 1/2"	New	P-110 HP	20#	4900'	25391'	Tail 8212sx/ 100' Inside Intermediate
Liners							

C. 180 1-11-21

ТУРЕ	Size (in)	Wellbore Diameter (in)	Wall Thickness (in)	Burst Pressure (psi)	Anticipated Max. Internal Pressure (psi)	Cement Type	Cement Yield (cu. ft./k)
Conductor	20"	30"	0.25	2120	81	Class A	1.20/30% Excess
Fresh Water	13 3/8"	17.5"	0.380	2730	633	Class A	1.20/30% Excess
Coal	See	Surface	Casing				
Intermediate	9 5/8"	12 1/4"	0.352	3520	1768	Class A	1.19/40% Excess
Production	5 1/2"	8 3/4"-8 1/2"	0.361	14360	10500	Class A	1.19/5% Excess
Tubing							
Liners							

PACKERS

RECEIVED Office of Oil and Gas

Kind:	JAN 1 5 2021
	WV Department of Environmental Protection
Sizes:	Environmental Protection
Depths Set:	

WW-6B (10/14) API NO. 47- 009 - - - OPERATOR WELL NO. John Good Jr. BRK 201H
Well Pad Name: John Good Jr. BRK

19`) Describe	proposed	well v	vork.	including	the c	lrilling	and p	lugging	back (of any	pilot ho	le:
,	,	PP		,									

Drill and stimulate any potential zones between and including the Benson to Marcellus. **If we should encounter a void place basket above and below void area- balance cement to bottom of void and grout from basket to surface or run external casing packer/cementing stage tool above void interval and perform 2 stage cementing operation dependent upon depth of void. Run casing not less than 20' below void nor more than 75' below void. (*If freshwater is encountered deeper than anticipated it must be protected, set casing 50' below and cts.)

20) Describe fracturing/stimulating methods in detail, including anticipated max pressure and max rate:

Well will be perforated within the target formation and stimulated with a slurry of water, sand, and chemical additives at a high rate. This will be performed in stages with the plug and perf method along the wellbore until the entire lateral has been stimulated within the target formation. All stage plugs are then drilled out and the well is flowed back to surface. In some instances, additional toe prep may be performed by pumping additional water in the toe of the well prior to perforating and pumping Stage 1 to ensure that the toe guns/toe sleeves are fully open prior to pumping stage 1. The well is produced through surface facilities consisting of high pressure production unites, horizontal separation units, water and oil storage tanks. Max press and anticipated max rate- 9000 lbs @ 100 barrels a minute.

- 21) Total Area to be disturbed, including roads, stockpile area, pits, etc., (acres): 21.91
- 22) Area to be disturbed for well pad only, less access road (acres): 8.63
- 23) Describe centralizer placement for each casing string:

All casing strings will be ran with a centralizer at a minimum of 1 per every 3 joints of casing.

24) Describe all cement additives associated with each cement type:

See Attachment ***

RECEIVED
Office of Oil and Gas

JAN 1 5 2021

25) Proposed borehole conditioning procedures:

WV Department of Environmental Protection

All boreholes will be conditioned with circulation and rotation for a minimum of one bottoms up and continuing until operator is satisfied with borehole conditions.

^{*}Note: Attach additional sheets as needed.

Southwestern Energy Company **Proposed Drilling Program** Re-entry Rig: **SDC 40** Well: JOHN GOOD JR BRK 201 Marcellus Shale Field: PANHANDLE FIELD \ Prospect: WV State: County: BROOKE -80.5804 Longitude SHL: 40.2238 Latitude BHL: 40.2713 Latitude -80.6105 Longitude 1,179 ft MSL KB: 26 ft AGL GL Elev: 1,153 ft MSL KB Elev: No COAL VOID Anticipated 126 ' to 400 ' Air/Mist PROD TOC Lead @ 1,880 ' MD PROD TOC Tail @ 5,100 ' MD 400 ' to 1,680 ' Air/Mist **TUBULAR DETAIL** Planned Interval Casing Size Weight Casing String Grade (Min) (in) (Min) From To Conductor 20 94.0# J-55 0' 126 1,680 ' to 5,205 ' 10.5-11.5 ppg Surface/Coal 13,375 48.0 # H-40 380 ' 1,660 Intermediate 9.625 36.0# J-55 0' 4,9001 6 24.0# P-110 HP 0' Production 25,391 4,900 1 5.5 20.0# P-110 HP CEMENT DETAIL Sacks Class Density Conductor: 19.3 151 A Surface: 380 15.6 A Intermediate: 767 A 15.6 Production: 8212 Α 15.6 TD at 5,205 ' Freshwater Depth - 326 'TVD KOP at 5,205 'MD 5,205 ' to 6,452 ' Coal Void Depth - 308 'TVD 11.5-12.3 ppg Saltwater Depth - 448 'TVD TVD - 5,892 ' RECEIVED Office of Oil and Gas TMD - 25,391 ' JAN 1 5 2021 WV Department of TD at 25,391 'MD 5,678 'TVD 5,892 ' Target Center EOB at 6,452 ' MD Onondaga 5,694 'TVD 6,452 'to 25,391' SHL Onondaga 5,908 'TVD 12.2-12.8 ppg Created by: Matt Weems on 01/08/2021

API	Operator	Status	Latitude	Longitude	Vertical TD	Producing Formation	Producing Zones Not Perforated
47-09-00113	SWN PRODUCTION COMPANY, LLC	ACTIVE	40.223907	-80.580720		MARCELLUS	
47-09-00124	SWN PRODUCTION COMPANY, LLC	ACTIVE	40.223944	-80.580734		MARCELLUS	
47-09-00188	SWN PRODUCTION COMPANY, LLC	ACTIVE	40.223796	-80.580680		MARCELLUS	
47-09-00189	SWN PRODUCTION COMPANY, LLC	ACTIVE	40.223811	-80.580611	_	MARCELLUS	
47-09-00196	SWN PRODUCTION COMPANY, LLC	ACTIVE	40.223833	-80.580693		MARCELLUS	
47-09-00197	SWN PRODUCTION COMPANY, LLC	ACTIVE	40.223848	-80.580624		MARCELLUS	
47-09-00198	SWN PRODUCTION COMPANY, LLC	ACTIVE	40.223870	-80.580707		MARCELLUS	

JAN 1 5 2021 WV Department of Environmental Protection

RECEIVED
Office of Oil and Gas

API	Operator	Status	Latitude	Longitude	Vertical TD	Producing Formation	Producing Zones Not Perforated
47-09-00113	SWN PRODUCTION COMPANY, LLC	ACTIVE	40.223907	-80.580720		MARCELLUS	
47-09-00124	SWN PRODUCTION COMPANY, LLC	ACTIVE	40.223944	-80.580734		MARCELLUS	
47-09-00188	SWN PRODUCTION COMPANY, LLC	ACTIVE	40.223796	-80.580680		MARCELLUS	
47-09-00189	SWN PRODUCTION COMPANY, LLC	ACTIVE	40.223811	-80.580611	-	MARCELLUS	
47-09-00196	SWN PRODUCTION COMPANY, LLC	ACTIVE	40.223833	-80.580693		MARCELLUS	
47-09-00197	SWN PRODUCTION COMPANY, LLC	ACTIVE	40.223848	-80.580624		MARCELLUS	
47-09-00198	SWN PRODUCTION COMPANY, LLC	ACTIVE	40.223870	-80.580707		MARCELLUS	



SWN Production Company, LLC 179 Innovation Drive Jane Lew, WV 26378 Tel: 304 884 1610 Fax: 304 471 2497 www.swn.com

January 7, 2021

Ms. Laura Adkins WV DEP Office of Oil & Gas 601 57th St., SE Charleston, WV 25304

RE: SWN's proposed New Well: John Good Jr. BRK 201H in Brooke County, West Virginia, Drilling under Bradys Ridge Road, Pierce Run Road, Bethany Pike, McAdoo Ridge Road, Route 67/1, Genteel Ridge Rd, Cherry St, Union St, Walnut St, Center St, Buffalo Road, Lindsay Ave, Pontiac Rd, Tonawanda Terrace, 7th St, High St, 8th St, SR 2, 9th St and Yankee Street.

Dear Ms. Adkins:

SWN Production Company, LLC ("SWN") is applying for a drilling permit for the above referenced well. The State of West Virginia has raised some concern as to SWN's right to drill under Bradys Ridge Road, Pierce Run Road, Bethany Pike, McAdoo Ridge Road, Route 67/1, Genteel Ridge Rd, Cherry St, Union St, Walnut St, Center St, Buffalo Road, Lindsay Ave, Pontiac Rd, Tonawanda Terrace, 7th St, High St, 8th St, SR 2, 9th St and Yankee Street. Please be advised that SWN has leased all mineral owners under said route as it relates to the above-referenced well and unit.

Thank you.

Sincerely,

John Startz, CPL

John D. Startz

Technical Expert Landman

SWN Production Company, LLC

PO Box 12359

Spring, TX 77391-2359

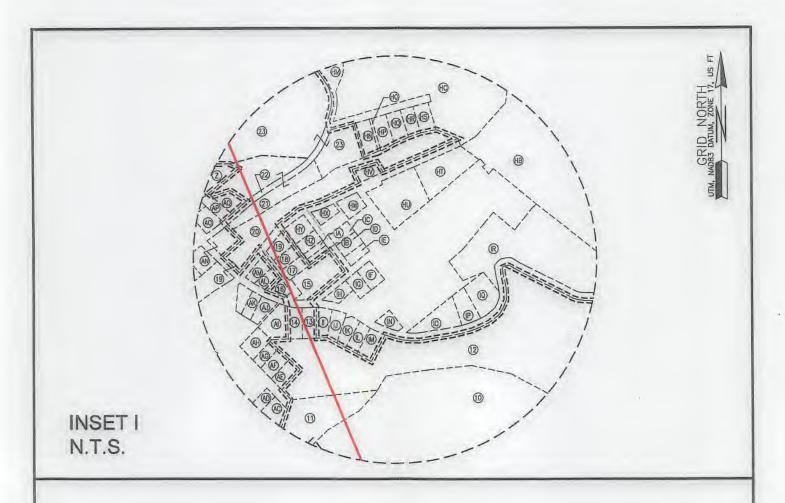
RECEIVED
Office of Oil and Gas

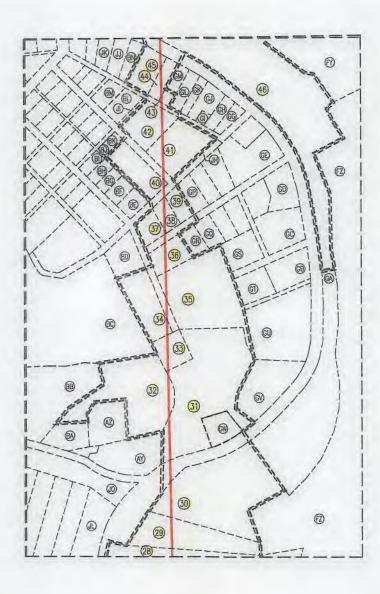
JAN 1 5 2021

WV Department of vironmental Protection

The Right People doing the Right Things, wisely investing the cash flow from our underlying Assets, will create Value+®



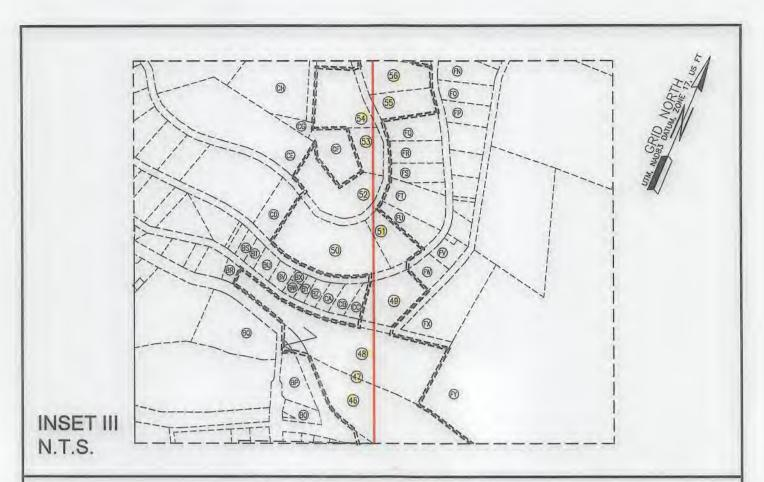






INSET II N.T.S.

REVISIONS:	COMPANY:	SWN Production Company, LLC		SWN AT V+°
	OPERATOR'S WELL #: 47-09-	JOHN GOO		DATE: 01-08-2021 API NO: 47-009-XXXXX DRAWN BY:H. KEMP
	DISTRICT: BUFFALO	COUNTY: BROOKE	STATE: WV	SCALE: N/A DRAWING NO:2020-0714 WELL LOCATION PLAT
		ar .		COMPLETION ID 2501166302 PAD ID 3001156341





FG (F)

INSET IIII N.T.S.

REVISIONS:	COMPANY:	COMPANY: SWN Production Company, LLC			
	OPERATOR'S WELL #: 41-001	OPERATOR'S JOHN GOOD JR BRK WELL #: 41-001-00322 - Mod 201H		DATE: 01-08-2021 API NO: 47-009-XXXXX DRAWN BY:H. KEMP	
	DISTRICT: BUFFALO	COUNTY: BROOKE	STATE: WV	SCALE: N/A DRAWING NO:2020-0714 WELL LOCATION PLAT	

(57)

10

COMPLETION ID 2501166302 PAD ID 3001156341





INSET V N.T.S.

	WELL BORE TABLE FOR SURFACE/ROYALTY OWNE	RS
RACT	SURFACE OWNER (S) / ROYALTY OWNER (R)	TAX PARCEL
1	GOOD JOHN PRATHER IR IRREVOCABLE TR DTD 4/11(5)/(R)	03-838-001.0
RACT	SURFACE OWNER	TAX PARCEL
2	STARVAGGI INDUSTRIES INC.	03-B37-053.0
3	MARSH LIVING TRUST DATED 1/28/13 (TRUS-PHYLLIS MARSH)	03-832-118.0
4	CARROLL SHELBY L., LUKACENA BONNIE LEE, O'DYER EDWARD, ROLLINS PAIGE ELIZABETH, SCHUETZNER JULIE SHEY, SCHUETZNER SHANON, AND THE ESTATE OF CHERI A. SHARPE	03-837-048.0
5	GOOD JOHN P III; JOHNSTON KENNETH D (SURV)	03-B32-117.0
6	OHLER JAMIE L., OHLER LESLIE, & OHLER JOSEPHINE	03-832-099.1
7	FEDAK MARK & GEORGIA	03-B32-099.0
8	FEDAK MARK & GEORGIA (SURV)	03-832-100.0
9	WEST VIRGINIA DEPARTMENT OF TRANSPORTATION, DIVISION OF HIGHWAYS	PIERCE RUN ROAD
10	HUBBARD SAMUEL HERVEY	03-B32-096.0
11	BEST JAMES E & ANNETTE M (SURV)	03-B32-201.0
12	STEWART ALBERT & LOTTIE	03-B32H-050.0
13	GARY PRATZ, CONNIE MORRIS, KAREN MACKAY	03-832G-033.0
14	MCQUILLAN DENNIS FJR	03-B32G-032.0
15	BROOKE COUNTY BOARD OF EDUCATION	03-832G-047.0
16	HUFF MARVIN LEE JR.	03-B32G-048.0
17	ZUKCODYT	03-B32G-053.0
18	BOGGS RUTH (LIFE ESTATE) & BOGGS CHARLES (REMAINDERMAN)	03-B32G-052.0
19	MOORE CHARLES E JR & TARRIS L (SURV)	03-B32G-051.0
20	STARVAGGI INDUSTRIES INC.	03-B32G-063.0
21	VEMURI HOME & GARDENS LLC	03-B32G-001.0
22	WEST VIRGINIA DEPARTMENT OF TRANSPORTATION, DIVISION OF HIGHWAYS	
23	MCGOWAN HERBERT	03-832G-067.0
24	OHLER LESLIE R & JOSEPHINE L	
25	WOODBURN ERIC J	03-832-076.0
26	PRATZ GARY LEE & HANNAH JANE	03-B32-075,0 03-B32-074.0
27	TAYLOR SYLVIA	03-832-085.0
28	STARVAGGI INDUSTRIES INC.	03-B32-085,0 03-B27-027,0
29	BETHANY PIKE VOLUNTEER FIRE	3-827R-79
30	ZATTA EDWARD C; DAVID; THEODORE ETAL (SURV)	3-827R-79 3-827R-78
31	OSSMAN ROBERT EDWIN JR & LORRAINE A (SUR)	3-B27R-76
32	DAY GEORGIANN M. & EVERETT H.	3-827R-84
33	OSSMAN ROBERT EJR & LORRAINE	3-827R-53
34	HARVEY MICHAELL & MARSHAL (SURV)	3-827R-52
35	OSSMAN ROBERT EDWIN JR & LORRAINE A	3-827R-54
36	SPARKS KEITH E & NINA K (SURV)	3-827R-55
37	SPERRINGER WMA & VELMA	3-B27R-59
38	MCABEE MICHAEL D	3-827R-60
39	JEFFREY RAY COLLINS, NANCY JEAN JACK & DAVID GENE	400000
40	COLUNS VISNED WILLIAMS	3-B27R-61
41	KISNER WILLIAM C SPERRINGER MARSHA; ROUSE THOMAS	3-B27R-29 3-B27R-16
42	SPERRINGER MARSHA; ROUSE THOMAS	3-827R-17
43	KRZYWDIK JOHN E & REBECCA	3-B27R-9,1

ACT	SURFACE OWNER	TAX PARCEL
44	RB&G PROPERTIES-WEST VIRGINIA, LP	3-B27R-8
45	RB&G PROPERTIES-WEST VIRGINIA, LP	3-B27R-7
40	THOMAS H HARRISON, ANITA M HARRISON, JOHN WESLEY	J-BLIN-1
	MELTON JR ET AL, RAY C. OTTE, JR., JOHN C. MCCORD, IV,	
46	THOMAS A. LOVE, DELIA DAVIS BALLOG, AND STATE OF WEST	3-B27L-26
	TO A STATE OF THE PROPERTY OF	
_	VIRGINIA - DIVISION OF NATURAL RESOURCES	
47	STATE OF WEST VIRGINIA, DIVISION OF NATURAL	BUFFALO CREEK
40	RESOURCES	3 8399 489
48	WELLSBURG FIRST CHURCH OF GOD	3-827K-157
49	TONY DOBBINS	3-827L-7
50	LUKACENA BONNIE-1/2; SCHUETZNER SHAYNE-1/8ET AL	3-827K-76
51	SKINNER LILLIAN A	3-B27K-77
52	MCMANUS LARRY	3-827K-46
53	RUSSELL HALL AND SHELLY HALL	3-B27K-45
54	GARRETT JOHN W & MELISSA (SURV)	3-B27K-32
55	BILLINGSLEY DEBBIE V	3-B27K-42
56	ARACICH JOSEPH M	3-B27K-41
57	ARACICH JOSEPH M	3-827K-38
58	HORNICK PAUL A	3-B27K-37
59	HARRIS DAVID L	3-B27K-30
60	GARY JAY LOPPE AND EMILJAMES LOPPE	3-B27K-29
61	HOIT PATRICIA (TOD)	3-827F-63
62	SCHULTZ CHRISTIAN; ROINSON ASHLEE B	3-B27F-62
63	JAMES E. KINNEY	3-B27F-61
64	JAMES E. KINNEY	3-827F-60
65	THOMAS DAVID MURDOCK AND TINA MARIE MURDOCK	3-B27F-59
66	GIBSON CHAD E	3-827F-58
67	HOIT DONALD E & SHARON E (SURV)	3-B27F-39
68	HOIT DONALD E& SHARON E (SURV)	3-B27F-40
69	LUKACENA BONNIE-1/2; SCHUETZNER SHAYNE-1/8 ET AL	3-827F-41
70	CHRISTINA SCHERICH	3-B27F-42
71	LUKACENA BONNIE-1/2; SCHUETZNER SHAYNE-1/8ET'AL	3-B27F-43
72	WALTER FERRRARI, DAISY FERRARI, AND SPRING CATHERINE FERRARI	3-827F-44
73	WALTER FERRRARI, DAISY FERRARI, AND SPRING CATHERINE	3-827F-45
71.0	FERRARI	0.0075.33
74	COLLINS KEVIN R & SANDRA (SURV)	3-8275-23
75	COLLINS KEVIN R & SANDRA (SURV)	3-B27F-46
76	MARTIN TIMOTHY IAN	3-B27F-19
77	MARTIN TIMOTHY IAN	3-B27F-78
78	HUBBARD SAMUEL H & SHELBA	3-827-2
79	DELANEY WILLIAM H & KATEL (SURV)	7-W27F-255
80	FERRARI FRANK & KATHRYN V	7-W27F-259
81	WILLIAM HOWARD DELANEY	7-W27F-256
82	MASON CAROLYN CHRISTINE	7-W27F-257
83	RISKA WATTHEWS	7-W278-275
84	ADANS SUSANLYNN	7-W278-274
85	CAROLL SEEVERS, F/K/A CAROLL OWINGS	7-W278-273
86	HUNTERJOHN W & KELLY J (SURV)	7-W278-300
87	HUNTER JOHN W & KELLY J (SURV)	7-W278-301
88	WALLACK CLINTON J	7-W278-302
89	CAPELLI SALON LLC	7-W278-308
90	BEAR TRAK COMMERCIAL PROPERTIES, LLC	7-W278-259.1
	DENNIS & DARRELLE RUSCHELL; JEFFERY D & LINSAY G	
91	AMBERSTONE; BEAR TRAK COMMERCIAL PROPERTIES, LLC	9TH STEET

REVISIONS:	COMPANY:	SWN Production Company, LLC		SWN A V+° Production Company™
	OPERATOR'S WELL #: 47-001-	JOHN GOC		DATE: 01-08-2021 API NO: 47-009-XXXXX DRAWN BY:H. KEMP
	DISTRICT: BUFFALO	COUNTY: BROOKE	STATE: WV	SCALE: N/A DRAWING NO:2020-0714 WELL LOCATION PLAT

ACT	ADJOINING OWNERS TABLE	TAXPARCEL
4	JACKSON MARY JANE T.O.D. E-TAL	03-833-060.0
	PROELLOCHS JOHN H JR, RAYKEVIN & JODY	03-B38-007.0
	FEDAK MARK A & GEORGIA M (SURV)	03-838-014.0
)	BETHANY COLLEGE	03-838-031.0
	PELUCHETTE FAMILY TRUST NO. 2	03-837-063.0
	RIPLEY JOHN E & SHERRILL J (SURV) (LEST-WILDA RIPLEY)	03-837-062.0
3	CRAWFORD MARLIN G SR & JOY (SURV)	03-B37-055.0
	LAWRENCE PAUL SMITH, SR., REBECCA LYNN HALL, VERNON	
H	E. SMITH, JR., REBECCA LYNN CAREY BROWN, AARON LEE	03-B37-054.0
	CAREY	
1	JOHNSTON WILLIAM E & HAZEL E (SURV)	03-837-053.1
M	WILLIAM E & HAZEL E JOHNSTON	03-B37-050.0
IN	MARK A CHRISTMAN	03-837-045.0
1	LUKACENA BONNIE-1/2; SCHUETZNER SHAYNE-1/8 ETAL	03-B37-049.0
K	VEMURI DWARKA NATH DBA AMERICAN HEART ASSOCIATES	03-837-047.0
L	GEORGETTI ROWDY T	03-B32-116.0
M	TOMSHACK MATTHEW P	03-832-099.4
N	MERCER JERRY B & PAMELA S (SURV)	03-832-099,3
0	VAN HORN LLOYD T & JUDITH KAY T O D AMY LYNN ET AL.	03-832-106.0
P	VAN HORN LLOYD T & JUDITH KAY T O D AMY LYNN ET AL	03-832-104,0
0.	REMOVED	REMOVED
R	FEDAK MARK & GEORGIA (SURV	03-832-103.0
S	FEDAK MARK & GEORGIA	03-B32-102.0
T	FEDAK MARK & GEORGIA	03-832-101.0
U	ICKES HARRY & JUDITH (SURV	03-832-133.0
٧	WILLIAMS PATRICIA	03-832-134.0
W	WILLIAMS PATRICIA	03-B32-198.0
X	MCGOWAN DAVID	03-832-190.0
Y	TREDWAY ROBERT GJR	03-832-188.0
Z	SCHIAPPA & COMPANYING	03-832-009,0
AA	SUSAN A. FODOR	03-832-089.0
AB	SEREVICZ MICHAEL DELLA (JTWS	03-832-090,0
AC	LUCILLE M. BEST (LE); JAMES BEST, TERRY LINN BEST, AND	03-832-095.0
-	GLENDA BROOKS (REMAINDERMAN)	44.504.5444
AD	BEST TERRY LYNN	03-B32-094.0
AE	LISTON JADON LEWIS & MARY HELEN (SURV)	03-832G-019.0
AF	LANCASTER SAUNDRA	03-B32G-020,0
AG	HEIDI MARIE SARACCO	03-B3ZG-021.0
AH	HEIDI MARIE SARACCO	03-B32G-022.0
Al	COLLEY MELVIN A JR; STEWART KATHY L (SURV	03-B32G-031.0
AJ	LONG SUSAN EILEEN	03-B32G-03D.0
AK	SAMANTHA K, NELSON	03-832G-029.0
AL	GRIFFITH CHAD	03-B32G-049.0
AM	KAY ELLIOTT; BEVERLY M. KERNOSKI; DONALD J. KERNOSKI;	03-B92G-050.0
	ROBERT L. KERNOSKI, JR.; JOYCE M. RIDGELY	NO 0350 03010
AN	REED LARRY MICHAEL DEBORAH RENEE (JTWS)	03-B32G-005.0
AO	JAMES SCOTT GEAR	03-B3ZG-004,0
AP	JAMES SCOTT GEAR	03-832G-003.0
AQ	OHLER DIXIE LEE	03-832G-002.0
AR	RECKJAY D & KAREN S (SURV	03-B32G-067.1
AS	MARTINO STEVE D & MARY CHRISTINE (SURV)	03-832-064,0
AT	STEVEN D. MARTINO AND MARY'C, MARTINO	03-832-065,0
AU	STEVEN D. MARTINO AND MARY C. MARTINO	03-832-053.0
AV	PRAMESA GLORIA	03-832-049.0
AW	HARRISON RICHARD EJR	03-832-048,0
JL	SHIRLEY HARRISON	3-B32-31
10	GREGORY DEDITCH	3-832-1
AY	ELLIOTT GARY & EVA (SURV)	3-B27R-80
AZ	GEORGIAN M, DAY AND EVERETTH. DAY	3-B27R-83
BA	EDWARD W. NICHOLSON	3-827R-82
	GERTRUDE LOUISE MCSHANE ROBIE AND THE GERTRUDE L.	0.2
BB	MCSHANE REVOCABLE TRUST AGREEMENT DATED JUNE 30,	3-B27P-30
100	1989	
BC	LUKSHIN LUCINDA F & NIKOLAI A (SURV)	3-B27R-50
BD	LUCINDA F. LUKSHIN	3-B27R-51
BE	WILLIAM KISNER	3-B27R-30.1
BF	KISNER WILLIAM	3-B27R-30
BG	KISNER WILLIAM	3-B27R-31
BH	SIMS BETTY L	3-B27R-32
BI	BARBARA POLAND	3-B27R-33
BJ	COLUMBIA GAS TRANSMISSION, LLC	3-B27R-28
BK	KISNER WILLIAM	3-B27R-27
11	MARSHA SPERRINGER AND THOMAS ROUSE	3-B27R-87
BL	SPERRINGER MARSHA & ROUSE THOMAS	3-E27R-18
BM	RODGERS EVELYN B	3-B27R-19
BN	HARRIS DAVID;MCFADDEN VALORIE	8-8-27R-6
1)	VICTOR M WIGAL	3-B27R-5
TK	NIKOLAI & LUCINDA LUKSHIN	3-827R-4
80	BUTTS THOMAS L	3-827R-1
	RAY C. OTTE, JR., JOHN C. MCCORD, IV, THOMAS A. LOVE,	
BP	DELIA DAVIS BALLOG, RICHARD MELTON, JOHN MELTON,	3-B27L-26
	ANITA HARRISON, THOMAS HARRISON, MARK FREEL, ERIC	
100	FREEL	75
BQ	WELLSBURG FIRST CHURCH OF GOD, THE	3-827K-158
BR	HUKILL MAUNA KAY	3-827K-166
BS	HUKILL MAUNA KAY	3-827(-87
BT	HUKILL MAUNA KAY	3-827K-86
BU	KAUSKY JOSEPH E JR & SHAUNA L (SURV)	3-B27K-85
BV	KAUSKY JOSEPH EJR & SHAUNÁ L (SURV)	3-527K-84
DW	DARRYL BURNS, EUGENE BURNS, JR., AND DEBRA BURNS	2 027/ 02
BW	JONES	3-B27K-82
-	ZATTA EDWARD C	3-B27K-83
вх	WV DOT DOH	3-B27K-81
BX		
_	WV DOTDOH	3-B27K-80
BY		3-B27K-80 3-B27K-79
BY BZ	WV DOT DOH	

ACT	ADJOINING OWNERS TABLE	TAX PARCEL
D	ONONDAGA HOLDING COMPANY LLC	J-827V-75
E	MCMANUS LARRY	3-62710-47
F	MCFADDEN WILLIAM & S HARI L (JTWS)	34B27K-33
9	MCMANUS LARRY	3-B27K-25.1
H	MAHAN PAULA RAYE & MICHAEL ALLEN	3-627K-25 3-627K-31
l I	HARRIS DAVID L JACKSON GUY H & LORI A	3-82710-28
10	HAMILTON SARAH E & JAYSON E (SURV)	3-B27K-10
L	HALL RICHARD N & PAULA J (SURV)	3-B27F-33
N	HALL RICHARD N & PAULA J (SURV)	3-B27F-34.
N	JONES JEREMY A	3-827F-36
0	JONES JEREMY A	3-827F-37
P	JONES JEREMY A	3-B27F-38 3-B27F-27
R	BRADSHAW PAUL & ELIZABETH (SURV) TROY BAILEY	3-827F-26
5	LUKACENA BONNIE-1/2; SCHUETZNER SHAYNE-1/8 ET AL	3-827F-25
7	ASHBROOK GERALDINE ANN 1/2 INT &	3-827F-24
U	GROCH EDWARD D IN TRUST 1/2 LUKACENA BONNIE-1/2; SCHUETZNER SHAYNE-1/8 ET AL	3-827F-22
V	MARTIN TIMOTHY IAN	3-827F-18
W	DTH REO INC	7-W27F-248
X	CARBASHO DAVER	7-W27F-249
Y	DIGIOVANNI CHARLES V & DEANNA M (SURV)	7-W27F-250
CZ	DIGIOVANNI CHARLES V & DEANNA M (SURV)	7-W27F-252
A.	CARL LEONARD ROBERT LEWIS LISBON (TOD SHELLY L BAKER, ROBERT A	7-W27F-253
В	BAKER, ROY L USBON, II, DAWN USBON MILLER)	7-W27F-254
D	ROBERT E MENEELY & DANIELLE MENEELY (SURV) MITCHELL DONALD S & WENDI (SURVIVORSHIP)	7-W27F-211 7-W27F-210
	HERVEY DOUGLAS H:ASHTON DIANA	
E	(LE-DOUGLAS & DONNA HERVEY)	7-W276-276
F	BEAR TRAK COMMERCIAL PROPERTIES, LLC	7-W27B-269
H	BEAR TRAK COMMERCIAL PROPERTIES, LLC	7-W27E-270 7-W27E-271
H	MATTESON GARY A & CAROLYN J MATTESON GARY A & CAROLYN J	7-W27B-272
1	BROWNLEE LAND VENTURES, L.P.	7-W27B-261
K	BROWNLEE LAND VENTURES, L.P.	7-W278-260
)L	BROWNLEE LAND VENTURES, L.P.	7-W278-259.2
M	ZUK CODYT	7-W27B-259
N	BUFFALO CREEK LOG HOMES LLC WELLSBURG CITY OF	7-W276-259.3 7-W278-180
DP O	RUSCHEL DENNIS & DARRELLE	7-W278-257
Q	JERRY DOROTHY CORPORATION	7-W27B-256
R	JEFFREY D & LINSAY G AMBERSTONE	7-W27E 306
S	MARKOS PAUL	7-W27E-305
T.	CROSS CHARLES E & KATHRYN A	7-W27B-304
IJ	JACK SHIRLEY ANN (MILLER)	7-W27B-295
W	HENRY RAYMOND R & BONNIE L (SURV)	7-W27B-297 7-W27B-299
W X	MCCLURE TAMMYA	7-W278-298
Y.	GEIMER JUDY A	7-W27B-277
Z	BONNIEKINS	7-W27F-261
0	HOWE DIANE	7-W27F-257,1
A	HOWE DIANE	7-V/27F-258
B	MOHAMED M YOUSSEF, WILLAIM HIT AND DANA L DELANEY	7-W27F-260 7-W27B-278
D	MCCUTCHEON JUSTIN. OUVER SAMUEL R & VERA J SURVIVORSHIP	7-W27B-278
F	PAUGH ROBERT A	7-W27E-280
G	SCOTT M AND PAMELA S KINS	7-W27E-284
Н	SNODGRASS HOWARD L & JOANNE M (SURV	7-W27B-283
1	JAMES L WILLIAMS & JUDY A WILLIAMS	7-W278-282
1	STEPHEN R & GINA L KOREN	7-W279-261 3-B27-1
L	PIKE VIEW PROPERTIES LLC HUBBARD SAMUEL H & SHELBA(SURV)	3-B27-7
M	TARR DIANE LYNN	3-827G-65
N	HUBBARD JOHN	3-B27G-61
0	JOHN HUBBARD & MARTHA H MCELLIS; MARIANA DOUOGLASS HUBBARD, TRUSTEE OF THE MARIANA DOUGLASS	3-B27G-63
0	HUBBARD LIVING TRUST DATED JULY 23, 2003	'3-B27G-62
P	HUBBARD JOHN HUBBARD DAVID M & NANCY L	3-B27G-64
R	BRIAN KEITH & CHRISTINA JOY WHITE	3-B27F-71
S	BRIAN KEITH & CHRISTINA JOY WHITE	3-B27F-72
T	JESSE A SINES	3-H27F-75
U	FERRARI WALTER & DAISY (SURV)	3-B27F-76
V	KEVIN L HECK; CALVIN C HECK (LE)	3-B27F-77
X	WALTER & DAISY FERRARI; CATHERINE SPRING FERRARI CHRISTINA SCHERICH	3-B27F-47 3-B27F-48
Y	CHRISTINA SCHERICH CHRISTINA SCHERICH	J-B27F-54
Z	HOIT GREGORY LYNN & DEBORAH ANN (SURV)	3-B27F-55
A	HOIT GREGORY LYNN & DEBORAH ANN (SURV)	3-B27F-56
B	GIBSON CHAD E	3-H27F-57
C	CHEEKS GREGORY C & KAREN A	3-B27F-53
E	CASTO BRIAN KEITH; MICHELLE FKA MICHELLE HOIT	3-B27F-65
作	CASTO BRIAN KETH; MICHELLE FKA MICHELLE HOIT HOIT PATRICIA R (TOD)	3-B27F-64
G	KENNETH D. HOIT, JR. AND TAMMY I. HORNICK	3-827F-67
н	SHELBY CARRELL, BONNIE LUKACENA, JULIESHEY MILLER, A/K/A J. SHEY SCHUETZNER, SHANON SCHUETZNER, SHAYNE	3-B27K-34
FI	SCHUETZNER HORNICK PAUL A & TAMMY J (SURV)	3-B27K-35
FJ	HORNICK PAULA	3-B27K-36
FK	QUENTIN W. SHREVE	3-B27L-20
FL	QUENTIN W. SHREVE	3-B27L-19
M	HORNICK PAUL A	3-B27K-40
FN	SHAFFER JACK JAMES	3-E27L-18
FP FP	SHAFFER TONYA S & CODYT ITWS	3-B27L-17 3-B27L-16
FQ	RICHMOND HAZEL B BILLINGSLEY DEBRA	3-B27K-43
FR	GARRETSON KENNETH; RICHMOND HAZEL ETAL	3-B27K-44
		3-8271-1

REVISIONS:	COMPANY:	SVN Production Company, LLC	Pro	SWN A*V*° oduction Company™	
	OPERATOR'S WELL #: 47-009.	OPERATOR'S JOHN GOOD JR BRK WELL #: 47-001,00322_Map 201H		DATE: 01-08-2021 API NO: 47-009-XXXX DRAWN BY:H. KEMP	
	DISTRICT: BUFFALO	COUNTY: BROOKE	STATE: WV	SCALE: N/A DRAWING NO:2020-0714 WELL LOCATION PLAT	
				COMPLETION ID 2501186302 PAD ID 3001156341	

	ADJOINING OWNERS TABLE	- Information
RACT	CUNNINGHAM KYLE	TAX PARCEL 3-B27L-3
FU	JOY M. MARINO, BRENDEN SKINNER AND JOHN PAUL	3-B27L-4
FV	SKINNER JOYM. MARINO, BRENDEN SKINNER AND JOHN PAUL	3-B27L-9
W	SKINNER HALL RUSSELL	3-B27L-8
FX	JOY M. MARINO, BRENDEN J. SKINNER & JOHN PAUL SKINNER	3-B27L-25
FY	BALLOG DEUA DAVIS; LOVE A THOMAS MATHARBOOTHMAN MANI, TRUSTEE OF THE MILDRED L. MANI TRUST ESTABLISHED OCTOBER 2, 2020; ERIK PHILLIP	3-B27G-16 3-B27-21
FZ	BAUER GOODALL HARRY E	3-B27R-74
GA	HUNTER JOHN W & KELLY J	3-827R-72
GC	ADRIAN M. FLETCHER AND JODI L. FLETCHER	3-B27R-69
GD	MOORE DENNIS K	3-B27R-67 3-B27R-66
GE	SUMMERS NANCYT REMOVED	3-B27R-65
GG	FERRELL JASON; TRINITY ROUSE	3-B27R-15
GH	FERRELL JASON; TRINITY ROUSE	3-B27R-14
GI GJ	DENEEN ANN MARIE HADDON GWENDOLYN K	3-B27R-13 3-B27R-12
GK	HADDON GWENDOLYN K	3-827R-11
GL	ESTATE OF JOHN T. KOKOSINSKI	3-B27R-10
GM	KRZYWDIK JOHN E & REBECCA	3-B27R-9 3-B27R-64
GN	REMOVED REMOVED	3-B27R-63
JH	MARSHA SPERRINGER AND THOMAS ROUSE	3-B27R-86
GP	FARMER JOHN C & PAULENE	3-B27R-62
GQ	SEREVICZ MATTHEW J PATTERSON LINDA K	3-B27R-57 3-B27R-56
GS	GALIANO WILLIAM	3-B27R-70
GT	HUNTER JOHN W & KELLY J (SURV)	3-B27R-71
GU	OSSMAN ROBERT E & LORRAINE A (SURV)	3-B27R-73 3-B27R-75
GW	BUTLER KENNETH & DONNA JEAN OSSMAN CURTIS D (LE-ROBERT EDWIN OSSMAN SR)	3-B27R-77
GX.	REMOVED	
GY	REMOVED	
GZ	MATHARBOOTHMAN MANI, TRUSTEE OF THE MILDRED L. MANI TRUST ESTABLISHED OCTOBER 2, 2020 MATHARBOOTHMAN MANI, TRUSTEE OF THE MILDRED L.	03-B27-028.0
НА	MANI TRUST ESTABLISHED OCTOBER 2, 2020; ERIK PHILLIP BAUER	03-827-026.0
HB	STARVAGGI INDUSTRIES INC	03-832H-041.0
HC	TERRY L. STEWART AND CHARLOTTE M. STEWART TAYLOR SYLVIA	03-B32H-001.0 03-B32-083.0
HE	TAYLOR SYLVIA	03-832-084.0
HF	TAYLOR SYLVIA: SPERRINGER TERENCE	03-832-086.0
HG	JOHN FREDERICK RICKEY COLLEY MELVIN A & ALBERTA M	03-832-077.0 03-832-078.0
H	TONYA. SMITH	03-832-079.0
HJ	BLACK KEITH	03-B32-080,0
HK	BLACK CINDY LEE	03-832-081.0
HM	TAYLOR SYLVIA TAYLOR WAYNE & SYLVIA (SURV)	03-B32-082.0 03-B32G-066.0
HN	BROOKE COUNTY COMMISSION	03-832H-049.0
НО	STEWART CHARLES M& EUZABETH A (SURV)	03-B32H-002.0
HQ	STEWART CHARLES M& ELIZABETH A (SURV) WILLIAM BUCHANAN, LINDA M. HOLLOWAY, BETTY K. REYNOLDS, ELIZABETH STEWART AND MARGARET SWIGER	03-B32H-003.0 03-B32H-004.0
HR.	BRENDA K. STEWART, CHANCE B. STEWART, HEIRS OF JAMES STEWART AND TERRY L. STEWART	03-B32H-005.0
HS	CLARK RANDOLPH & TAMMY R (SURV)	03-B32H-006.0
HU	CLYDE JORDAN, II MCKINLEYVILLE VOLUNTEER FIRE DEPARTMENT	03-B32H-041.1 03-B32H-041.2
HV	MCKINLEYVILLE VOLUNTEER FIRE DEPARTMENT	03-B32H-048.0
HW	BROOKE COUNTY COMMISSION	03-B32G-061.0
YH	DONNA D. WENDEL, F/K/A DONNA HIGGINS BROOKE COUNTY COMMISSION	03-832G-060.0
HZ	WILLIAMS MARTHA K	03-832G-054:0 03-832G-055.0
IA	KUTCHER CYNTHIA	03-832G-056.0
IB IC	BROOKE CTY BOARD OF EDUCATION	03-B32G-057.0
ID	WEITH TRINA BELLE SEXTON BETTY	03-832G-058:0 03-832G-046.0
1E	BROOKE CTY BOARD OF EDUCATION	03-B32H-043.0
IF IC	MAYFIELD MADELYN	03-B32H-045.0
IG IH	MIROSLAW ROBERT B MCKINLEYVILLE CHURCH OF CHRIST	03-B32H-044.0 03-B32G-042.0
п	MCGOLDRICK JONATHAN M	03-832G-042.0 03-832G-034.0
II.	TENNANT HELEN V	03-832G-035.0
1K	STEWART ALBERT & LOTTIE J MORRIS ALLEN L & TERESA A (SURVIVORSHIP)	03-B32G-037.0 03-B32H-046.0
IM	JOANN BLAKE, A/K/A MARY JOANN BLAKE, DEBORAH DORSCH, TAMMI JACKSON ET AL	03-B32H-047:0
IN IO	STEWART ALBERT & LOTTIE	03-B32H-031.0
ID IP	LUCILLE MOZINGO RONALD L. MCMASTERS, JR.	03-B32H-037.0
IQ	S. DAVID HAMILTON	03-B32H-038.0 03-B32H-039.0
IR	STARVAGGIIND	03-833-054.0
IS IT	BEAR TRAK PROPERTIES	03-833-010.2
IU	HUBBARD SAMUEL HERVEY APRIL D. ELTRINGHAM AND MATTHEW P. TOMSHACK	03-832-097.0
IX	MARKER EDWARD J	03-832-126.0
IY	PIÈRCE DAVID	03-B32-125.0
JA	JONES CARLE LEWIS & DELCIE MAE JONES BRADFORD L & SNYDER SHARON E (SURV)	03-832-124.0
JB	JONES BRADFORD L& SNYDER SHARON E (SURV) MILLER TRAVIS A	03-832-123.0 03-832-122.0
	HAVELKA CRAIG & COURTNEY	03-832-121.0
IC		Samuel Second
JD	GOOD JOHN PRATHER IN THOMAS LAURIE (CURVA)	03-B32-120.0
	BIRDSALL BRIAN GOOD JOHN PRATHER III THOMAS LAURIE (SURV) GOOD JOHN PRATHER IR IRREVOCABLE TR DTD 4/11	03-B32-119.0 03-B33-057:0

REVISIONS:	COMPANY:	SWN Production Company, LLC		SWN A V+0 Production Company™
	OPERATOR'S WELL #: 47-601	DPERATOR'S JOHN GOOD JR BRK WELL #: 47-601-00322 MOD 201H		DATE: 01-08-2021 API NO: 47-009-XXXXX DRAWN BY:H. KEMP
	DISTRICT: BUFFALO	COUNTY: BROOKE	STATE: WV	SCALE: N/A DRAWING NO:2020-0714 WELL LOCATION PLAT

INFORMATION SUPPLIED UNDER WEST VIRGINIA CODE Chapter 22, Article 6A, Section 5(a)(5) IN LIEU OF FILING LEASE(S) AND OTHER CONTINUING CONTRACT(S)

Under the oath required to make the verification on page 1 of this Notice and Application, I depose and say that I am the person who signed the Notice and Application for the Applicant, and that –

- (1) the tract of land is the same tract described in this Application, partly or wholly depicted in the accompanying plat, and described in the Construction and Reclamation Plan;
- (2) the parties and recordation data (if recorded) for lease(s) or other continuing contract(s) by which the Applicant claims the right to extract, produce or market the oil or gas are as follows:

Lease Name or				
Number	Grantor, Lessor, etc.	Grantee, Lessee, etc.	Royalty	Book/Page

SEE EXHIBIT "A"

Acknowledgement of Possible Permitting/Approval In Addition to the Office of Oil and Gas

The permit applicant for the proposed well work addressed in this application hereby acknowledges the possibility of the need for permits and/or approvals from local, state, or federal entities in addition to the DEP, Office of Oil and Gas, including but not limited to the following:

- WV Division of Water and Waste Management
- WV Division of Natural Resources WV Division of Highways
- U.S. Army Corps of Engineers
- U.S. Fish and Wildlife Service
- County Floodplain Coordinator

The applicant further acknowledges that any Office of Oil and Gas permit in no way overrides, replaces, or nullifies the need for other permits/approvals that may be necessary and further affirms that all needed permits/approvals should be acquired from the appropriate authority before the affected activity is initiated.

Well Operator:	SWN Production Company, LLC
By:	John D. Startz
Its:	John Startz, Technical Expert Landman

EXHIBIT "A"

Attached to and made a part of the State of West Virginia Oil and Gas Permit Form, WW-6A1, by SWN Production Company, LLC, Operator John Good Jr BRK 201H

Brooke County, West Virginia

#	TMP	LESSOR	LESSEE	ROYALTY	BK/PG
1)	3-B38-1	John Prather Good, Jr.	Range Resources - Appalachia, L.L.C.	12.50%	10/274
			Chesapeake Appalachia, L.L.C.		10/552
			SWN Production Company, LLC		30/480
2)	3-B37-53	Starvaggi Industries, Incorporated	Fortuna Energy Inc.	12.50%	9/532
			Range Resources - Appalachia, L.L.C.		10/226
			Chesapeake Appalachia, L.L.C.		10/541
			SWN Production Company, LLC		30/480
3)	3-B32-118	Phyllis Nimmo Marsh, widow and unremarried	Chesapeake Appalachia, L.L.C.	18.00%	17/514
			SWN Production Company, LLC		30/480
4)	3-B37-48	Bonnie Lukacena, married	Chesapeake Appalachia, L.L.C.	14.00%	10/634
			SWN Production Company, LLC		30/480
		Shayne Schuetzner, a single man	Chesapeake Appalachia, L.L.C.	14.00%	10/669
			SWN Production Company, LLC		30/480
		Shanon Schuetzner, a married man dealing in his sole and	Chesapeake Appalachia, L.L.C.	14.00%	10/665
		separate property	SWN Production Company, LLC		30/480
		Shey Schuetzner, a single woman	Chesapeake Appalachia, L.L.C.	14.00%	10/673
		•	SWN Production Company, LLC		30/480
		Shelby Carrell, a married woman dealing in her sole and separate	Chesapeake Appalachia, L.L.C.	14.00%	11/123
		property	SWN Production Company, LLC		30/480
		John Thomas Rodgers, a single man	Chesapeake Appalachia, L.L.C.	18.00%	17/298
			SWN Production Company, LLC		30/480
		Paige Elizabeth Rollins, single	Chesapeake Appalachia, L.L.C.	18.00%	21/506
		<u> </u>	SWN Production Company, LLC		30/480

EXHIBIT "A"Attached to and made a part of the State of West Virginia Oil and Gas Permit Form, WW-6A1, by SWN Production Company, LLC, Operator John Good Jr BRK 201H
Brooke County, West Virginia

		Cheri A. Sharpe, a married woman acting in her own rights	Chesapeake Appalachia, L.L.C.	18.00%	21/511
			SWN Production Company, LLC		30/480
5)	3-B32-117	John P. Good, III, a single man, and Kenneth D. Johnston, a single	Chesapeake Appalachia, L.L.C.	18.00%	13/796
		man	SWN Production Company, LLC		30/480
6)	3-B32-99.1	George Markley Lewis, III, a married man, dealing herein with his separate property	SWN Production Company, LLC	16.00%	34/577
		Margaret Lewis Stevens, a married woman, dealing in her sole and separate property	SWN Production Company, LLC	16.00%	34/573
		James P. Lewis Revocable Trust	SWN Production Company, LLC	16.00%	34/592
		David Markley Lewis, single	SWN Production Company, LLC	16.00%	34/636
		Peery Brittain Lewis, Jr., a married man, dealing herein with his separate property	SWN Production Company, LLC	16.00%	34/640
		Rebecca Lewis Binder, single	SWN Production Company, LLC	16.00%	34/644
		Golden Eagle Resources II, LLC	SWN Production Company, LLC	18.00%	40/586
7)	3-B32-99	George Markley Lewis, III, a married man, dealing herein with his separate property	SWN Production Company, LLC	16.00%	34/577
		Margaret Lewis Stevens, a married woman, dealing in her sole and separate property	SWN Production Company, LLC	16.00%	34/573
		James P. Lewis Revocable Trust	SWN Production Company, LLC	16.00%	34/592
		David Markely Lewis, single	SWN Production Company, LLC	16.00%	34/636

EXHIBIT "A" Attached to and made a part of the State of West Virginia Oil and Gas Permit Form, WW-6A1, by SWN Production Company, LLC, Operator John Good Jr BRK 201H Brooke County, West Virginia

		Peery Brittain Lewis, Jr., a married man, dealing herein with his separate property	SWN Production Company, LLC	16.00%	34/640
		Rebecca Lewis Binder, single	SWN Production Company, LLC	16.00%	34/644
		Golden Eagle Resources II, LLC	SWN Production Company, LLC	18.00%	40/586
8)	3-B32-100	George Markley Lewis, III, a married man, dealing herein with his separate property	SWN Production Company, LLC	16.00%	34/577
		Margaret Lewis Stevens, a married woman, dealing in her sole and separate property	SWN Production Company, LLC	16.00%	34/573
		James P. Lewis Revocable Trust	SWN Production Company, LLC	16.00%	34/592
		David Markely Lewis, single	SWN Production Company, LLC	16.00%	34/636
		Peery Brittain Lewis, Jr., a married man, dealing herein with his separate property	SWN Production Company, LLC	16.00%	34/640
		Rebecca Lewis Binder, single	SWN Production Company, LLC	16.00%	34/644
		Golden Eagle Resources II, LLC	SWN Production Company, LLC	18.00%	40/586
9)	Pierce Run Road	West Virginia Department of Transportation, Division of	Chesapeake Appalachia, L.L.C.	15.00%	18/723
		Highways	SWN Production Company, LLC		30/480
10)	3-B32-96	Samuel H. Hubbard and Shelba Hubbard, husband and wife	Chesapeake Appalachia, L.L.C.	18.00%	11/720
			SWN Production Company, LLC		30/480
11)	3-B32-201	Kasler Oil & Gas Development L.L.C., an Ohio Limited Liability company	SWN Production Company, LLC	15.00%	33/696

Newly Added

RECEIVED Office of Oil and Gas

Office of Oil and Ga
JAN 15 2021

EXHIBIT "A"Attached to and made a part of the State of West Virginia Oil and Gas Permit Form, WW-6A1, by SWN Production Company, LLC, Operator John Good Jr BRK 201H Brooke County, West Virginia

		Young Brothers L.L.C., an Oregon Limited liability company	SWN Production Company, LLC	15.00%	33/691
12)	3-B32H-50	Kasler Oil & Gas Development L.L.C., an Ohio Limited Liability company	SWN Production Company, LLC	15.00%	33/696
		Young Brothers L.L.C., an Oregon Limited liability company	SWN Production Company, LLC	15.00%	33/691
13)	3-B32G-33	Dolly Mae Pratz, a widow	Chesapeake Appalachia, L.L.C.	18.00%	23/549
			SWN Production Company, LLC		30/480
14)	3-B32G-32	Dennis F. McQuillan Jr., a divorced now single man	SWN Production Company, LLC	18.00%	42/323
15)	3-B32G-47	Brooke County Board of Education	Chesapeake Appalachia, L.L.C.	18.00%	26/181
			SWN Production Company, LLC		30/480
16)	3-B32G-48	Marvin L. Huff, Jr. a/k/a Marvin Lee Huff, Jr., single	Chesapeake Appalachia, L.L.C.	18.00%	25/522
			SWN Production Company, LLC		30/480
17)	3-B32G-53	Lloyd Thomas Van Horn and Judy K. Van Horn, husband and wife	SWN Production Company, L.L.C.	18.00%	34/130
18)	3-B32G-52	Ruth Boggs, divorced and not remarried	Chesapeake Appalachia, L.L.C.	18.00%	24/130
			SWN Production Company, LLC		30/480
19)	3-B32G-51	Charles E. Moore, Jr. and Tarris L. Moore, husband and wife	Chesapeake Appalachia, L.L.C.	18.00%	24/151
			SWN Production Company, LLC		30/480
20)	3-B32G-63	Kasler Oil & Gas Development L.L.C., an Ohio Limited Liability company	SWN Production Company, LLC	15.00%	33/696
		Young Brothers L.L.C., an Oregon Limited liability company	SWN Production Company, LLC	15.00%	33/691
21)	3-B32G-1	Vemuri Home and Garden, LLC	SWN Production Company, LLC	18.00%	41/738

EXHIBIT "A"

Attached to and made a part of the State of West Virginia Oil and Gas Permit Form, WW-6A1, by SWN Production Company, LLC, Operator John Good Jr BRK 201H

Brooke County, West Virginia

22)	Bethany Pike	West Virginia Department of Transportation, Division of	Chesapeake Appalachia, L.L.C.	15.00%	18/723	Newly Adde
		Highways	SWN Production Company, LLC		30/480	
23)	3-B32G-67	Bounty Minerals LLC, a Texas Limited Liability Company	SWN Production Company, LLC	18.00%	41/38	Nowly Ailded
24)	3-B32-76 √	2002 Vancamp Family Trust Revocable Trust Agreement	SWN Production Company, LLC	18.00%	49/284	
		Amy Crossley Parna, a married woman dealing in her sole and separate property	SWN Production Company, LLC	18.00%	53/21	
		Leslie Crossley, a married woman, dealing in her sole and separate property	SWN Production Company, LLC	18.00%	52/529	
		Amanda Crossley Davidson, a married woman dealing in her separate property	SWN Production Company, LLC	18.00%	53/257	
25)	3-B32-75 √	Charles H. Crossley and Bessie A. Crossley, husband and wife	Chesapeake Appalachia, L.L.C.	14.00%	23/46	
			SWN Production Company, LLC		30/480	
		Gladys R. Van Camp and Nolte Van Camp, wife and husband	Chesapeake Appalachia, L.L.C.	14.00%	23/41	
			SWN Production Company, LLC		30/480	
26)	3-B32-74 ∨	Gary Lee Pratz and Hannah Jane Pratz, husband and wife	Chesapeake Appalachia, L.L.C.	18.00%	22/597	
			SWN Production Company, LLC		30/480	
27)	3-B32-85 V	Kasler Oil & Gas Development L.L.C., an Ohio Limited Liability company	SWN Production Company, LLC	15.00%	33/696	
		Young Brothers L.L.C., an Oregon Limited liability company	SWN Production Company, LLC	15.00%	33/691	
28)	3-B27-27 /	Cornelia Jean Waugh, widow	Chesapeake Appalachia, L.L.C.	18.00%	14/595	
			SWN Production Company, LLC		30/480	the season
29)	3-B27R-79	Kasler Oil & Gas Development L.L.C., an Ohio Limited Liability company	SWN Production Company, LLC	15.00%	33/696	Newby Adda




EXHIBIT "A"

Attached to and made a part of the State of West Virginia Oil and Gas Permit Form, WW-6A1, by SWN Production Company, LLC, Operator John Good Jr BRK 201H

Brooke County, West Virginia



		Young Brothers L.L.C., an Oregon Limited liability company	SWN Production Company, LLC	15.00%	33/691
30)	3-B27R-78	Edward C. Zatta, a/k/a Ed C. Zatta, and Susan Zatta, husband and wife	SWN Production Company, LLC	18.00%	56/668
		Edward J. Zatta, married, dealing in his separate property	SWN Production Company, LLC	18.00%	56/309
		David M. Zatta, married, dealing in his separate property	SWN Production Company, LLC	18.00%	56/601
		Theodore C. Zatta, married, dealing in his separate property	SWN Production Company, LLC	18,00%	56/303
31)	3-B27R-76	Robert Edwin Ossman, Jr. and Lorraine Ann Ossman, husband and wife	SWN Production Company, LLC	18.00%	41/393
32)	3-B27R-84	Bruce E. Elliott, a/k/a Bruce E. Elliott and Doris A. Elliott, husband and wife	Chesapeake Appalachia, L.L.C. SWN Production Company, LLC	18.00%	22/251 30/480
(8)	3-B27R-53	Robert Edwin Ossman, Jr. and Lorraine Ann Ossman, husband and wife	SWN Production Company, LLC	18.00%	41/393
(4)	3-B27R-52	Marsha L. Harvey and Michael L. Harvey, wife and husband	Chesapeake Appalachia. L.L.C. SWN Production Company, LLC	18.00%	23/660 30/480
35)	3-B27R-54	Robert Edwin Ossman, Jr. and Lorraine Ann Ossman, husband and wife	SWN Production Company, LLC	18.00%	41/393
36)	3-B27R-55	Keith E. Sparks and Nina K. Sparks, husband and wife	Chesapeake Appalachia, L.L.C. SWN Production Company, LLC	18.00%	22/1 30/480
37)	3-B27R-59	William Sperringer and Velma Sperringer, husband and wife	Chesapeake Appalachia, L.L.C. SWN Production Company, LLC	18.00%	24/196 30/480
38)	3-B27R-60	Michael D. McAbee, a single man	SWN Production Company, LLC	18.00%	41/363




EXHIBIT "A"

Attached to and made a part of the State of West Virginia Oil and Gas Permit Form, WW-6A1, by SWN Production Company, LLC, Operator John Good Jr BRK 201H Brooke County, West Virginia

80	P	\$

39)	3-B27R-61	Madolyn Gene Collins, a widow	Chesapeake Appalachia, L.L.C.	18.00%	22/463
			SWN Production Company, LLC		30/480
40)	3-B27R-29	Sandra Hall Hartner, married, dealing herein with her separate property	SWN Production Company, LLC	18.00%	45/549
		Kim Smith Vinson, married, dealing herein with her separate property	SWN Production Company, LLC	18.00%	46/756
		Thomas A. McCord II, married, dealing in his separate property	SWN Production Company, LLC	18.00%	46/750
		Dorothy Kay Clifford, married, dealing herein with her separate property	SWN Production Company, LLC	18.00%	47/119
		Chester M. McCord, married, dealing herein with his separate property	SWN Production Company, LLC	18.00%	47/613
		Ray C. Otte Jr., married, dealing herein with his separate property	SWN Production Company, LLC	18.00%	47/72
		Brian H. Sluyter, married, dealing herein with his separate property	SWN Production Company, LLC	18.00%	49/510
		John C. McCord IV, married, dealing herein with his separate property	SWN Production Company, LLC	18.00%	47/7
		Dirk E. Sluyter, married, dealing herein with his separate property	SWN Production Company, LLC	18.00%	57/346
		Anita M. Harrison, appearing individually, and as Trustee for the David Harrison Trust	SWN Production Company, LLC	18.00%	60/253
		Thomas H. Harrison, married, dealing herein with his separate property, Individually and as Trustee for the Hazel C. Harrison Testamentary Trust	SWN Production Company, LLC	18.00%	60/259

EXHIBIT "A" Attached to and made a part of the State of West Virginia Oil and Gas Permit Form, WW-6A1, by SWN Production Company, LLC, Operator John Good Jr BRK 201H Brooke County, West Virginia

	Eric Steven Freel, single	SWN Production Company, LLC	18.00%	52/762
	Mark P. Freel, single	SWN Production Company, LLC	18.00%	60/544
	John Wesley Melton	SWN Production Company, LLC	18.00%	60/167
	Richard Huntington Melton	SWN Production Company, LLC	18.00%	60/167
3-B27R-16	Sandra Hall Hartner, married, dealing herein with her separate property	SWN Production Company, LLC	18.00%	45/549
	Kim Smith Vinson, married, dealing herein with her separate property	SWN Production Company, LLC	18.00%	46/756
	Thomas A. McCord II, married, dealing in his separate property	SWN Production Company, LLC	18.00%	46/750
	Dorothy Kay Clifford, married, dealing herein with her separate property	SWN Production Company, LLC	18.00%	47/119
	Chester M. McCord, married, dealing herein with his separate property	SWN Production Company, LLC	18.00%	47/613
	Ray C. Otte Jr., married, dealing herein with his separate property	SWN Production Company, LLC	18.00%	47/72
	Brian H. Sluyter, married, dealing herein with his separate property	SWN Production Company, LLC	18.00%	49/510
	John C. McCord IV, married, dealing herein with his separate property	SWN Production Company, LLC	18.00%	47/7
	Dirk E. Sluyter, married, dealing herein with his separate property	SWN Production Company, LLC	18.00%	57/346

EXHIBIT "A" Attached to and made a part of the State of West Virginia Oil and Gas Permit Form, WW-6A1, by SWN Production Company, LLC, Operator John Good Jr BRK 201H Brooke County, West Virginia

	Anita M. Harrison, appearing individually, and as Trustee for the David Harrison Trust	SWN Production Company, LLC	18.00%	60/253
	Thomas H. Harrison, married, dealing herein with his separate property, Individually and as Trustee for the Hazel C. Harrison Testamentary Trust	SWN Production Company, LLC	18.00%	60/259
	Eric Steven Freel, single	SWN Production Company, LLC	18.00%	52/762
	Mark P. Freel, single	SWN Production Company, LLC	18.00%	60/544
	John Wesley Melton	SWN Production Company, LLC	18.00%	60/167
	Richard Huntington Melton	SWN Production Company, LLC	18.00%	60/167
2) 3-B27R-17	Sandra Hall Hartner, married, dealing herein with her separate property	SWN Production Company, LLC	18.00%	45/549
	Kim Smith Vinson, married, dealing herein with her separate property	SWN Production Company, LLC	18.00%	46/756
	Thomas A. McCord II, married, dealing in his separate property	SWN Production Company, LLC	18.00%	46/750
	Dorothy Kay Clifford, married, dealing herein with her separate property	SWN Production Company, LLC	18.00%	47/119
	Chester M. McCord, married, dealing herein with his separate property	SWN Production Company, LLC	18.00%	47/613
	Ray C. Otte Jr., married, dealing herein with his separate property	SWN Production Company, LLC	18.00%	49/156

EXHIBIT "A" Attached to and made a part of the State of West Virginia Oil and Gas Permit Form, WW-6A1, by SWN Production Company, LLC, Operator John Good Jr BRK 201H Brooke County, West Virginia

	Brian H. Sluyter, married, dealing herein with his separate property	SWN Production Company, LLC	18.00%	49/510
	John C. McCord IV, married, dealing herein with his separate property	SWN Production Company, LLC	18.00%	49/266
	Dirk E. Sluyter, married, dealing herein with his separate property	SWN Production Company, LLC	18.00%	57/346
	Anita M. Harrison, appearing individually, and as Trustee for the David Harrison Trust	SWN Production Company, LLC	18.00%	60/253
	Thomas H. Harrison, married, dealing herein with his separate property, Individually and as Trustee for the Hazel C. Harrison Testamentary Trust	SWN Production Company, LLC	18.00%	60/259
	Eric Steven Freel, single	SWN Production Company, LLC	18.00%	52/762
	Mark P. Freel, single	SWN Production Company, LLC	18.00%	60/544
	John Wesley Melton	SWN Production Company, LLC	18.00%	60/167
	Richard Huntington Melton	SWN Production Company, LLC	18.00%	60/167
3-B27R-9.1	Sandra Hall Hartner, married, dealing herein with her separate property	SWN Production Company, LLC	18.00%	45/549
	Kim Smith Vinson, married, dealing herein with her separate property	SWN Production Company, LLC	18.00%	46/756
	Thomas A. McCord II, married, dealing in his separate property	SWN Production Company, LLC	18.00%	46/750

EXHIBIT "A" Attached to and made a part of the State of West Virginia Oil and Gas Permit Form, WW-6A1, by SWN Production Company, LLC, Operator John Good Jr BRK 201H Brooke County, West Virginia

Dorothy Kay Clifford, married, dealing herein with her separate property	SWN Production Company, LLC	18.00%	47/119
Chester M. McCord, married, dealing herein with his separate property	SWN Production Company, LLC	18.00%	47/613
Ray C. Otte Jr., married, dealing herein with his separate property	SWN Production Company, LLC	18.00%	47/72
Brian H. Sluyter, married, dealing herein with his separate property	SWN Production Company, LLC	18.00%	49/510
John C. McCord IV, married, dealing herein with his separate property	SWN Production Company, LLC	18.00%	47/7
Dirk E. Sluyter, married, dealing herein with his separate property	SWN Production Company, LLC	18.00%	57/346
Anita M. Harrison, appearing individually, and as Trustee for the David Harrison Trust	SWN Production Company, LLC	18.00%	60/253
Thomas H. Harrison, married, dealing herein with his separate property, Individually and as Trustee for the Hazel C. Harrison Testamentary Trust	SWN Production Company, LLC	18.00%	60/259
Eric Steven Freel, single	SWN Production Company, LLC	18.00%	52/762
Mark P. Freel, single	SWN Production Company, LLC	18.00%	60/544
John Wesley Melton	SWN Production Company, LLC	18.00%	60/167
Richard Huntington Melton	SWN Production Company, LLC	18.00%	60/167

EXHIBIT "A" Attached to and made a part of the State of West Virginia Oil and Gas Permit Form, WW-6A1, by SWN Production Company, LLC, Operator John Good Jr BRK 201H Brooke County, West Virginia

4)	3-B27R-8	Sandra Hall Hartner, married, dealing herein with her separate property	SWN Production Company, LLC	18.00%	45/549
		Kim Smith Vinson, married, dealing herein with her separate property	SWN Production Company, LLC	18.00%	46/756
		Thomas A. McCord II, married, dealing in his separate property	SWN Production Company, LLC	18.00%	46/750
		Dorothy Kay Clifford, married, dealing herein with her separate property	SWN Production Company, LLC	18.00%	47/119
		Chester M. McCord, married, dealing herein with his separate property	SWN Production Company, LLC	18.00%	47/613
		Ray C. Otte Jr., married, dealing herein with his separate property	SWN Production Company, LLC	18.00%	47/72
		Brian H. Sluyter, married, dealing herein with his separate property	SWN Production Company, LLC	18.00%	49/510
		John C. McCord IV, married, dealing herein with his separate property	SWN Production Company, LLC	18.00%	47/7
		Dirk E. Sluyter, married, dealing herein with his separate property	SWN Production Company, LLC	18.00%	57/346
		Anita M. Harrison, appearing individually, and as Trustee for the David Harrison Trust	SWN Production Company, LLC	18.00%	60/253
		Thomas H. Harrison, married, dealing herein with his separate property, Individually and as Trustee for the Hazel C. Harrison Testamentary Trust	SWN Production Company, LLC	18.00%	60/259
		Eric Steven Freel, single	SWN Production Company, LLC	18.00%	52/762

EXHIBIT "A" Attached to and made a part of the State of West Virginia Oil and Gas Permit Form, WW-6A1, by SWN Production Company, LLC, Operator John Good Jr BRK 201H Brooke County, West Virginia

	Mark P. Freel, single	SWN Production Company, LLC	18.00%	60/544
	John Wesley Melton	SWN Production Company, LLC	18.00%	60/167
	Richard Huntington Melton	SWN Production Company, LLC	18.00%	60/167
4 <mark>5)</mark> 3-B27R-7	Sandra Hall Hartner, married, dealing herein with her separate property	SWN Production Company, LLC	18.00%	45/549
	Kim Smith Vinson, married, dealing herein with her separate property	SWN Production Company, LLC	18.00%	46/756
	Thomas A. McCord II, married, dealing in his separate property	SWN Production Company, LLC	18.00%	46/750
	Dorothy Kay Clifford, married, dealing herein with her separate property	SWN Production Company, LLC	18.00%	47/119
	Chester M. McCord, married, dealing herein with his separate property	SWN Production Company, LLC	18.00%	47/613
	Ray C. Otte Jr., married, dealing herein with his separate property	SWN Production Company, LLC	18.00%	47/72
	Brian H. Sluyter, married, dealing herein with his separate property	SWN Production Company, LLC	18.00%	49/510
	John C. McCord IV, married, dealing herein with his separate property	SWN Production Company, LLC	18.00%	47/7
	Dirk E. Sluyter, married, dealing herein with his separate property	SWN Production Company, LLC	18.00%	57/346
	Anita M. Harrison, appearing individually, and as Trustee for the David Harrison Trust	SWN Production Company, LLC	18.00%	60/253

EXHIBIT "A" Attached to and made a part of the State of West Virginia Oil and Gas Permit Form, WW-6A1, by SWN Production Company, LLC, Operator John Good Jr BRK 201H Brooke County, West Virginia

	Thomas H. Harrison, married, dealing herein with his separate SN property, Individually and as Trustee for the Hazel C. Harrison Testamentary Trust	SWN Production Company, LLC	18.00%	60/259
	Eric Steven Freel, single	SWN Production Company, LLC	18.00%	52/762
	Mark P. Freel, single	SWN Production Company, LLC	18.00%	60/544
	John Wesley Melton	SWN Production Company, LLC	18.00%	60/167
	Richard Huntington Melton	SWN Production Company, LLC	18.00%	60/167
46) 3-B27L-26	Ray C. Otte, Jr., married, dealing in his separate property	SWN Production Company, LLC	18.00%	59/244
	John Cheffy McCord, IV, married, dealing in his separate property	SWN Production Company, LLC	18.00%	59/576
	Delia Davis Ballog, married, dealing in her separate property	SWN Production Company, LLC	18.00%	59/594
	Anita M. Harrison, appearing individually, and as Trustee for the David Harrison Trust	SWN Production Company, LLC	18.00%	60/253
	Thomas H. Harrison, married, dealing herein with his separate property, Individually and as Trustee for the Hazel C. Harrison	SWN Production Company, LLC	18.00%	60/259
	Testamentary Trust Mark P. Freel, single	SWN Production Company, LLC	18.00%	60/544
	SWN Production Company, LLC		12.50%	405/559
	(Company Owned Minerals)			(Mineral Deed

EXHIBIT "A" Attached to and made a part of the State of West Virginia Oil and Gas Permit Form, WW-6A1, by SWN Production Company, LLC, Operator John Good Jr BRK 201H Brooke County, West Virginia

		Richard Huntington Melton	SWN Production Company, LLC	18.00%	60/171
		John Wesley Melton	SWN Production Company, LLC	18.00%	60/171
		Eric Steven Freel	SWN Production Company, LLC	18.00%	60/171
		State of West Virginia, Department of Commerce, Division of Natural Resources	SWN Production Company, LLC	15.00%	55/479
17)	Buffalo Creek	State of West Virginia, Department of Commerce, Division of Natural Resources	SWN Production Company, LLC	15.00%	55/479
18)	3-B27K-157	Vivian Mazzella, widow	Chesapeake Appalachia, L.L.C.	18.00%	14/730
			SWN Production Company, LLC		30/480
19)	3-B27L-7	Shelby Carrell, married, dealing in her separate property	SWN Production Company, LLC	18.00%	56/621
		Bonnie L. Lukacena, a widow	SWN Production Company, LLC	18.00%	56/607
		Julie Shey Miller, aka J. Shey Schuetzner, married, dealing in her separate property	SWN Production Company, LLC	18.00%	56/635
		Shayne Scheutzner, single	SWN Production Company, LLC	18.00%	56/628
		Shanon Scheutzner, married, dealing in his separate property	SWN Production Company, LLC	18.00%	56/614
50)	3-B27K-76	Shanon Scheutzner, a married man dealing in his sole and	Chesapeake Appalachia, L.L.C.	18.00%	24/443
		separate property	SWN Production Company, LLC		30/480
		Bonnie Lee Lukacena and John N. Lukacena, wife and husband	Chesapeake Appalachia, L.L.C.	18.00%	24/450
			SWN Production Company, LLC		30/480

EXHIBIT "A" Attached to and made a part of the State of West Virginia Oil and Gas Permit Form, WW-6A1, by SWN Production Company, LLC, Operator John Good Jr BRK 201H Brooke County, West Virginia

		Shey Schuetzner, a married woman dealing in her sole and	Chesapeake Appalachia, L.L.C.	18.00%	25/177
		separate property	SWN Production Company, LLC		30/480
		Shayne Scheutzner, a single man	Chesapeake Appalachia, L.L.C.	18.00%	25/185
			SWN Production Company, LLC		30/480
		Shelby Carrell, a married woman dealing in her sole and separate	Chesapeake Appalachia, L.L.C.	18.00%	26/566
		property	SWN Production Company, LLC		30/480
1)	3-B27K-77	Shelby Carrell, married, dealing in her separate property	SWN Production Company, LLC	18.00%	56/621
		Bonnie L. Lukacena, a widow	SWN Production Company, LLC	18.00%	56/607
		Julie Shey Miller, aka J. Shey Schuetzner, married, dealing in her separate property	SWN Production Company, LLC	18.00%	56/635
		Shayne Scheutzner, single	SWN Production Company, LLC	18.00%	56/628
		Shanon Scheutzner, married, dealing in his separate property	SWN Production Company, LLC	18.00%	56/614
2)	3-B27K-46	Shelby Carrell, married, dealing in her separate property	SWN Production Company, LLC	18.00%	56/621
		Bonnie L. Lukacena, a widow	SWN Production Company, LLC	18.00%	56/607
		Julie Shey Miller, aka J. Shey Schuetzner, married, dealing in her separate property	SWN Production Company, LLC	18.00%	56/635
		Shayne Scheutzner, single	SWN Production Company, LLC	18.00%	56/628
		Shanon Scheutzner, married, dealing in his separate property	SWN Production Company, LLC	18.00%	56/614

EXHIBIT "A" Attached to and made a part of the State of West Virginia Oil and Gas Permit Form, WW-6A1, by SWN Production Company, LLC, Operator John Good Jr BRK 201H Brooke County, West Virginia

53)	3-B27K-45	Shelby Carrell, married, dealing in her separate property	SWN Production Company, LLC	18.00%	56/621
		Bonnie L. Lukacena, a widow	SWN Production Company, LLC	18.00%	56/607
		Julie Shey Miller, aka J. Shey Schuetzner, married, dealing in her separate property	SWN Production Company, LLC	18.00%	56/635
		Shayne Scheutzner, single	SWN Production Company, LLC	18.00%	56/628
		Shanon Scheutzner, married, dealing in his separate property SN	SWN Production Company, LLC	18.00%	56/614
54)	3-B27K-32	Shelby Carrell, married, dealing in her separate property	SWN Production Company, LLC	18.00%	56/621
		Bonnie L. Lukacena, a widow	SWN Production Company, LLC	18.00%	56/607
		Julie Shey Miller, aka J. Shey Schuetzner, married, dealing in her separate property	SWN Production Company, LLC	18.00%	56/635
		Shayne Scheutzner, single	SWN Production Company, LLC	18.00%	56/628
		Shanon Scheutzner, married, dealing in his separate property	SWN Production Company, LLC	18.00%	56/614
5)	3-B27K-42	Shelby Carrell, married, dealing in her separate property	SWN Production Company, LLC	18.00%	56/621
		Bonnie L. Lukacena, a widow	SWN Production Company, LLC	18.00%	56/607
		Julie Shey Miller, aka J. Shey Schuetzner, married, dealing in her separate property	SWN Production Company, LLC	18.00%	56/635

EXHIBIT "A"

Attached to and made a part of the State of West Virginia Oil and Gas Permit Form, WW-6A1, by SWN Production Company, LLC, Operator John Good Jr BRK 201H

Brooke County, West Virginia

		Shayne Scheutzner, single	SWN Production Company, LLC	18.00%	56/628
		Shanon Scheutzner, married, dealing in his separate property	SWN Production Company, LLC	18.00%	56/614
6)	3-B27K-41	Shelby Carrell, married, dealing in her separate property	SWN Production Company, LLC	18.00%	56/621
		Bonnie L. Lukacena, a widow	SWN Production Company, LLC	18.00%	56/607
		Julie Shey Miller, aka J. Shey Schuetzner, married, dealing in her separate property	SWN Production Company, LLC	18.00%	56/635
		Shayne Scheutzner, single	SWN Production Company, LLC	18.00%	56/628
		Shanon Scheutzner, married, dealing in his separate property	SWN Production Company, LLC	18.00%	56/614
7)	3-B27K-38	Shelby Carrell, married, dealing in her separate property	SWN Production Company, LLC	18.00%	56/621
		Bonnie L. Lukacena, a widow	SWN Production Company, LLC	18.00%	56/607
		Julie Shey Miller, aka J. Shey Schuetzner, married, dealing in her separate property	SWN Production Company, LLC	18.00%	56/635
		Shayne Scheutzner, single	SWN Production Company, LLC	18.00%	56/628
		Shanon Scheutzner, married, dealing in his separate property	SWN Production Company, LLC	18.00%	56/614
8)	3-B27K-37	Shelby Carrell, married, dealing in her separate property	SWN Production Company, LLC	18.00%	56/621

EXHIBIT "A" Attached to and made a part of the State of West Virginia Oil and Gas Permit Form, WW-6A1, by SWN Production Company, LLC, Operator John Good Jr BRK 201H Brooke County, West Virginia

		Bonnie L. Lukacena, a widow	SWN Production Company, LLC	18.00%	56/607
		Julie Shey Miller, aka J. Shey Schuetzner, married, dealing in her separate property	SWN Production Company, LLC	18.00%	56/635
		Shayne Scheutzner, single	SWN Production Company, LLC	18.00%	56/628
		Shanon Scheutzner, married, dealing in his separate property	SWN Production Company, LLC	18.00%	56/614
59)	3-B27K-30	Shelby Carrell, married, dealing in her separate property	SWN Production Company, LLC	18.00%	56/621
		Bonnie L. Lukacena, a widow	SWN Production Company, LLC	18.00%	56/607
		Julie Shey Miller, aka J. Shey Schuetzner, married, dealing in her separate property	SWN Production Company, LLC	18.00%	56/635
		Shayne Scheutzner, single	SWN Production Company, LLC	18.00%	56/628
		Shanon Scheutzner, married, dealing in his separate property	SWN Production Company, LLC	18.00%	56/614
0)	3-B27K-29	Shelby Carrell, married, dealing in her separate property	SWN Production Company, LLC	18.00%	56/621
		Bonnie L. Lukacena, a widow	SWN Production Company, LLC	18.00%	56/607
		Julie Shey Miller, aka J. Shey Schuetzner, married, dealing in her separate property	SWN Production Company, LLC	18.00%	56/635
		Shayne Scheutzner, single	SWN Production Company, LLC	18.00%	56/628

EXHIBIT "A"

Attached to and made a part of the State of West Virginia Oil and Gas Permit Form, WW-6A1, by SWN Production Company, LLC, Operator John Good Jr BRK 201H

Brooke County, West Virginia

		Shanon Scheutzner, married, dealing in his separate property	SWN Production Company, LLC	18.00%	56/614
61)	3-B27F-63	Shelby Carrell, married, dealing in her separate property	SWN Production Company, LLC	18.00%	56/621
		Bonnie L. Lukacena, a widow	SWN Production Company, LLC	18.00%	56/607
		Julie Shey Miller, aka J. Shey Schuetzner, married, dealing in her separate property	SWN Production Company, LLC	18.00%	56/635
		Shayne Scheutzner, single	SWN Production Company, LLC	18.00%	56/628
		Shanon Scheutzner, married, dealing in his separate property	SWN Production Company, LLC	18.00%	56/614
62)	3-B27F-62	Shelby Carrell, married, dealing in her separate property	SWN Production Company, LLC	18.00%	56/621
		Bonnie L. Lukacena, a widow	SWN Production Company, LLC	18.00%	56/607
		Julie Shey Miller, aka J. Shey Schuetzner, married, dealing in her separate property	SWN Production Company, LLC	18.00%	56/635
		Shayne Scheutzner, single	SWN Production Company, LLC	18.00%	56/628
		Shanon Scheutzner, married, dealing in his separate property	SWN Production Company, LLC	18.00%	56/614
53)	3-B27F-61	Popcorn Properties, LLC, a West Virginia Limited Liability Company	SWN Production Company, LLC	18.00%	56/394
54)	3-B27F-60	Popcorn Properties, LLC, a West Virginia Limited Liability Company	SWN Production Company, LLC	18.00%	55/401

EXHIBIT "A" Attached to and made a part of the State of West Virginia Oil and Gas Permit Form, WW-6A1, by SWN Production Company, LLC, Operator John Good Jr BRK 201H Brooke County, West Virginia

65)	3-B27F-59	Shelby Carrell, married, dealing in her separate property	SWN Production Company, LLC	18.00%	56/621
		Bonnie L. Lukacena, a widow	SWN Production Company, LLC	18.00%	56/607
		Julie Shey Miller, aka J. Shey Schuetzner, married, dealing in her separate property	SWN Production Company, LLC	18.00%	56/635
		Shayne Scheutzner, single	SWN Production Company, LLC	18.00%	56/607
		Shanon Scheutzner, married, dealing in his separate property	SWN Production Company, LLC	18.00%	56/614
56)	3-B27F-58	Shelby Carrell, married, dealing in her separate property	SWN Production Company, LLC	18.00%	56/621
		Bonnie L. Lukacena, a widow	SWN Production Company, LLC	18.00%	56/607
		Julie Shey Miller, aka J. Shey Schuetzner, married, dealing in her separate property	SWN Production Company, LLC	18.00%	56/635
		Shayne Scheutzner, single	SWN Production Company, LLC	18.00%	56/628
		Shanon Scheutzner, married, dealing in his separate property	SWN Production Company, LLC	18.00%	56/614
57)	3-B27F-39	Shelby Carrell, married, dealing in her separate property	SWN Production Company, LLC	18.00%	56/621
		Bonnie L. Lukacena, a widow	SWN Production Company, LLC	18.00%	56/607
		Julie Shey Miller, aka J. Shey Schuetzner, married, dealing in her separate property	SWN Production Company, LLC	18.00%	56/635

EXHIBIT "A"

Attached to and made a part of the State of West Virginia Oil and Gas Permit Form, WW-6A1, by SWN Production Company, LLC, Operator
John Good Jr BRK 201H

Brooke County, West Virginia

		Shayne Scheutzner, single	SWN Production Company, LLC	18.00%	56/628
		Shanon Scheutzner, married, dealing in his separate property	SWN Production Company, LLC	18.00%	56/614
58)	3-B27F-40	Sharon E. Hoit, a widow	SWN Production Company, LLC	16.00%	60/319
59)	3-B27F-41	Shanon Scheutzner, a married man dealing in his sole and separate property	Chesapeake Appalachia, L.L.C. SWN Production Company, LLC	18.00%	24/443 30/480
		Bonnie Lee Lukacena and John N. Lukacena, wife and husband	Chesapeake Appalachia, L.L.C. SWN Production Company, LLC	18.00%	24/450 30/480
		Shey Schuetzner, a married woman dealing in her sole and separate property	Chesapeake Appalachia, L.L.C. SWN Production Company, LLC	18.00%	25/177 30/480
		Shayne Scheutzner, a single man	Chesapeake Appalachia, L.L.C. SWN Production Company, LLC	18.00%	25/185 30/480
		Shelby Carrell, a married woman dealing in her sole and separate property	Chesapeake Appalachia, L.L.C. SWN Production Company, LLC	18.00%	26/566 30/480
70)	3-B27F-42	Shelby Carrell, married, dealing in her separate property	SWN Production Company, LLC	18.00%	56/621
		Bonníe L. Lukacena, a widow	SWN Production Company, LLC	18.00%	56/607
		Julie Shey Miller, aka J. Shey Schuetzner, married, dealing in her separate property	SWN Production Company, LLC	18.00%	56/635
		Shayne Scheutzner, single	SWN Production Company, LLC	18.00%	56/628
		Shanon Scheutzner, married, dealing in his separate property	SWN Production Company, LLC	18.00%	56/614

EXHIBIT "A" Attached to and made a part of the State of West Virginia Oil and Gas Permit Form, WW-6A1, by SWN Production Company, LLC, Operator John Good Jr BRK 201H Brooke County, West Virginia

71)	3-B27F-43	Shanon Scheutzner, a married man dealing in his sole and	Chesapeake Appalachia, L.L.C.	18.00%	24/443
		separate property	SWN Production Company, LLC		30/480
		Bonnie Lee Lukacena and John N. Lukacena, wife and husband	Chesapeake Appalachia, L.L.C.	18.00% 18.00% 18.00% 18.00% 18.00% 18.00% 18.00% 18.00% 18.00%	24/450
			SWN Production Company, LLC		30/480
		Shey Schuetzner, a married woman dealing in her sole and	Chesapeake Appalachia, L.L.C.		25/177
		separate property	SWN Production Company, LLC		30/480
		Shayne Scheutzner, a single man	Chesapeake Appalachia, L.L.C.	18.00%	25/185
			SWN Production Company, LLC		30/480
		Shelby Carrell, a married woman dealing in her sole and separate	Chesapeake Appalachia, L.L.C.	18.00%	26/566
		property	SWN Production Company, LLC		30/480
72)	3-B27F-44	Shelby Carrell, married, dealing in her separate property	SWN Production Company, LLC	18.00%	56/621
		Bonnie L. Lukacena, a widow	SWN Production Company, LLC	18.00%	56/607
		Julie Shey Miller, aka J. Shey Schuetzner, married, dealing in her separate property	SWN Production Company, LLC	18.00%	56/635
		Shayne Scheutzner, single	SWN Production Company, LLC	18.00%	56/628
		Shanon Scheutzner, married, dealing in his separate property	SWN Production Company, LLC	18.00%	56/614
3)	3-B27F-45	Shelby Carrell, married, dealing in her separate property	SWN Production Company, LLC	18.00%	56/621
		Bonnie L. Lukacena, a widow	SWN Production Company, LLC	18.00%	56/607
		Julie Shey Miller, aka J. Shey Schuetzner, married, dealing in her separate property	SWN Production Company, LLC	18.00%	56/635

EXHIBIT "A" Attached to and made a part of the State of West Virginia Oil and Gas Permit Form, WW-6A1, by SWN Production Company, LLC, Operator John Good Jr BRK 201H Brooke County, West Virginia

		Shayne Scheutzner, single	SWN Production Company, LLC	18.00%	56/628
		Shanon Scheutzner, married, dealing in his separate property	SWN Production Company, LLC	18.00%	56/614
74)	3-B27F-23	Shelby Carrell, married, dealing in her separate property	SWN Production Company, LLC	18.00%	56/621
		Bonnie L. Lukacena, a widow	SWN Production Company, LLC	18.00%	56/607
		Julie Shey Miller, aka J. Shey Schuetzner, married, dealing in her separate property	SWN Production Company, LLC	18.00%	56/635
		Shayne Scheutzner, single	SWN Production Company, LLC	18.00%	56/628
		Shanon Scheutzner, married, dealing in his separate property	SWN Production Company, LLC	18.00%	56/614
75)	3-B27F-46	Shelby Carrell, married, dealing in her separate property	SWN Production Company, LLC	18.00%	56/621
		Bonnie L. Lukacena, a widow	SWN Production Company, LLC	18.00%	56/607
		Julie Shey Miller, aka J. Shey Schuetzner, married, dealing in her separate property	SWN Production Company, LLC	18.00%	56/635
		Shayne Scheutzner, single	SWN Production Company, LLC	18.00%	56/628
		Shanon Scheutzner, married, dealing in his separate property	SWN Production Company, LLC	18.00%	56/614
76)	3-B27F-19	Jackson Hole Properties, LLC, a West Virginia Limited Liability Company	SWN Production Company, LLC	18.00%	56/526

EXHIBIT "A" Attached to and made a part of the State of West Virginia Oil and Gas Permit Form, WW-6A1, by SWN Production Company, LLC, Operator

John Good Jr BRK 201H Brooke County, West Virginia

77)	3-B27F-78	Rock S. Wilson, married, dealing in his separate property	SWN Production Company, LLC	18.00%	56/412
78)	3-B27-2	Samuel H. Hubbard and Shelba Hubbard, husband and wife	Chesapeake Appalachia, L.L.C. SWN Production Company, LLC	18.00%	11/720 30/480
79)	7-W27F-255	William H. Delaney and Kate L. Delaney, husband and wife	SWN Production Company, LLC	18.00%	56/297
80)	7-W27F-259	Frank R. Ferrari and Kathryn Virginia Ferrari, husband and wife	SWN Production Company, LLC	18.00%	56/132
81)	7-W27F-256	Kathryn Atwell Delaney, a widow	SWN Production Company, LLC	18.00%	56/254
82)	7-W27F-257	Carolyn Christine Mason, a widow	SWN Production Company, LLC	18.00%	57/130
83)	7-W27B-275	Matthew S. Riska, married, dealing in his separate property	SWN Production Company, LLC	18.00%	56/321
84)	7-W27B-274	Susan Lynn Adams, married, dealing in her separate property	SWN Production Company, LLC	16.00%	59/262
85)	7-W27B-273	Carol L. Seevers f/k/a Carol L. Owings, divorced	SWN Production Company, LLC	18.00%	56/144
86)	7-W27B-300	John W. Hunter and Kelly J. Hunter, husband and wife	SWN Production Company, LLC	18.00%	58/7
87)	7-W27B-301	John W. Hunter and Kelly J. Hunter, husband and wife	SWN Production Company, LLC	18.00%	58/7
88)	7-W27B-302	Clinton J. Wallack, married, dealing in his separate property	SWN Production Company, LLC	18.00%	57/737
89)	7-W27B-303	Capelli Salon, LLC, a West Virginia Limited Liability Company	SWN Production Company, LLC	18.00%	56/236

EXHIBIT "A"

Attached to and made a part of the State of West Virginia Oil and Gas Permit Form, WW-6A1, by SWN Production Company, LLC, Operator
John Good Jr BRK 201H
Brooke County, West Virginia

90)	7-W27B-259.1	Bear Trak Commercial Properties, LLC	SWN Production Company, LLC	18.00%	59/237
91)	9th Street	Bear Trak Commercial Properties, LLC	SWN Production Company, LLC	18.00%	59/237
		Dennis Ruschel, a/k/a Dennis Ruschell, married, dealing in his separate property	SWN Production Company, LLC	16.00%	58/323
		Darrelle Ruschel, a/k/a Derrelle Ruschell, a/k/a Darrelle Ruschell, married, dealing in his separate property	SWN Production Company, LLC	16.00%	59/183
		Jerry-Dorothy, Inc.	SWN Production Company, LLC	16.00%	59/109



SWN Production Company, LLC

179 Innovation Drive Jane Lew, WV 26378 Tel: 304 884 1610 Fax: 304 471 2497 www.swn.com

January 7, 2021

Ms. Laura Adkins WV DEP Office of Oil & Gas 601 57th St., SE Charleston, WV 25304

RE: SWN's proposed New Well: John Good Jr. BRK 201H in Brooke County, West Virginia, Drilling under Bradys Ridge Road, Pierce Run Road, Bethany Pike, McAdoo Ridge Road, Route 67/1, Genteel Ridge Rd, Cherry St, Union St, Walnut St, Center St, Buffalo Road, Lindsay Ave, Pontiac Rd, Tonawanda Terrace, 7th St, High St, 8th St, SR 2, 9th St and Yankee Street.

Dear Ms. Adkins:

SWN Production Company, LLC ("SWN") is applying for a drilling permit for the above referenced well. The State of West Virginia has raised some concern as to SWN's right to drill under Bradys Ridge Road, Pierce Run Road, Bethany Pike, McAdoo Ridge Road, Route 67/1, Genteel Ridge Rd, Cherry St, Union St, Walnut St, Center St, Buffalo Road, Lindsay Ave, Pontiac Rd, Tonawanda Terrace, 7th St, High St, 8th St, SR 2, 9th St and Yankee Street. Please be advised that SWN has leased all mineral owners under said route as it relates to the above-referenced well and unit.

Thank you.

Sincerely,

John Startz, CPL

Technical Expert Landman

SWN Production Company, LLC

PO Box 12359

Spring, TX 77391-2359

John D. Startz

RECEIVED Office of Oil and Gas

JAN 1 5 2021

WV Department of ivironmental Protection

The Right People doing the Right Things,

wisely investing the cash flow from our underlying Assets, will create Value+®



October 22, 2020

Ms. Laura Adkins Office of Oil & Gas 601 57th Street Charleston, WV 25304

RE: Proposed Expedited Modification: John Good Jr. BRKL 201H

Dear Ms. Adkins

Enclosed please find the required documents to modify this well. We are wanting to extend the lateral on of this well. These wells are situated on the Good's property, in Buffalo District, Brooke County, West Virginia.

Enclosed you will find:

-Updated 6B

-Updated Casing Program

-AOR

-Mylar

-6A1 & Road letter

If you have any questions or desire additional information, please me at 304-884-1613

RECEIVED Office of Oil and Gas

JAN 1 5 2021

WV Department of Environmental Protection

Thank you.

Sincerely,

Brittany Moody

Brittany Woody Senior Regulatory Analyst

Southwestern Energy Production Company, LLC

CLA 1053377 CLA 10533377 Date 1012720

R2 nV+°