

west virginia department of environmental protection

Office of Oil and Gas 601 57th Street, S.E. Charleston, WV 25304 (304) 926-0450 fax: (304) 926-0452

Harold D. Ward, Cabinet Secretary www.dep.wv.gov

Tuesday, June 27, 2023 PERMIT MODIFICATION APPROVAL Horizontal 6A / New Drill

SWN PRODUCTION COMPANY, LLC POST OFFICE BOX 12359

SPRING, TX 773914954

Re: Permit Modification Approval for STATE OF WV DNR B BRK 401H 47-009-00333-00-00

SWN PRODUCTION COMPANY, LLC

The Office of Oil and Gas has reviewed the attached permit modification for the above referenced permit. The attached modification has been approved and well work may begin. Please be reminded that the oil and gas inspector is to be notified twenty-four (24) hours before permitted well work is commenced.

If there are any questions, please feel free to contact me at (304) 926-0450.

Martin

Chief

Operator's Well Number: Farm Name: U.S. WELL NUMBER: Horizontal 6A Date Modification Issued: 6/27/2023

Promoting a healthy environment.

06/30/2023

4700900333 API NO. 47-009

WW-6B (04/15)

CK#	0001073937
ŧ	500000
	Exp Mod

STATE OF WEST VIRGINIA DEPARTMENT OF ENVIRONMENTAL PROTECTION, OFFICE OF OIL AND GAS WELL WORK PERMIT APPLICATION

2) Operator's Well Number: State of WV DNR B BRK 401H Well Pad Name: State of WV DNR B BRK 3) Farm Name/Surface Owner: State of WV, Bureau of Commerce, DNR Public Road Access: Tent Church Road 4) Elevation, current ground: 1201' Elevation, proposed post-construction: 1201' 5) Well Type (a) Gas XOil Underground Storage	1) Well Operato	or: SWN Pro	oduction Co	o., LLC	49451292				oss 620-Steubenville
3) Farm Name/Surface Owner: State of WV, Bureau of Commerce, DNR Public Road Access: Tent Church Road 4) Elevation, current ground: 1201' Elevation, proposed post-construction: 1201' 5) Well Type (a) Gas x Oil Underground Storage Other (b)If Gas Shallow X Deep Horizontal X 6) Existing Pad: Yes or No Yes 7) Proposed Target Formation(s), Depth(s), Anticipated Thickness and Expected Pressure(s): Target Formation-Marcellus, Up-Dip well to the South, Target Top TVD- 5603', Anticipated Thickness-65', Associated Pressure- 3687 8) Proposed Total Vertical Depth: 5664' 9) Formation at Total Vertical Depth: 28466' 11) Proposed Horizontal Leg Length: 21829.34' 12) Approximate Fresh Water Strata Depths: 543' 13) Method to Determine Fresh Water Depths: 543' 14) Approximate Coal Seam Depths: 135' 16) Approximate Depth to Possible Void (coal mine, karst, other): None that we are aware of. 17) Does Proposed well location contain coal seams directly overlying or adjacent to an active mine? Yes No X (a) If Yes, provide Mine Info: Name: Depth: Office Of Oil and Cas Seam: UNN 0 & 2023 Owner: Commerce Or Seam Commerce Depted Directore Commerce Directore Commerce Comme					Operator	ID	County	Distri	ct Quadrangle
4) Elevation, current ground: 1201' Elevation, proposed post-construction: 1201' 5) Well Type (a) Gas x Oil	2) Operator's W	ell Number:	State of WV [ONR B B	RK 401H W	ell Pad	Name: Sta	ate of WV	DNR B BRK
5) Well Type (a) Gas x Oil Underground Storage Other	3) Farm Name/S	Surface Owne	Cr:State of WV, Building	reau of Comm	erce, DNR Publ	ic Roa	d Access: 1	Fent Churc	ch Road
Other	4) Elevation, cu	rrent ground:	1201'	E	levation, pro	posed j	post-constru	uction: 12	01'
(b)If Gas Shallow X Deep Horizontal X	5) Well Type	(a) Gas X		Oil		Unde	erground Sto	orage	
Horizontal x 6) Existing Pad: Yes or No Yes 7) Proposed Target Formation(s), Depth(s), Anticipated Thickness and Expected Pressure(s): Target Formation-Marcellus, Up-Dip well to the South, Target Top TVD- 5606', Target Base TVD- 5673', Anticipated Thickness- 65', Associated Pressure- 3667 8) Proposed Total Vertical Depth: 5664' 9) Formation at Total Vertical Depth: 28466' 10) Proposed Total Measured Depth: 28466' 11) Proposed Horizontal Leg Length: 21829.34' 12) Approximate Fresh Water Strata Depths: 543' 13) Method to Determine Fresh Water Depths: Salinity Calculations- nearby well (47-009-00247) 14) Approximate Coal Seam Depths: 135' 16) Approximate Coal Seam Depths: 135' 16) Approximate Depth to Possible Void (coal mine, karst, other): None that we are aware of. 17) Does Proposed well location contain coal seams MarcellveD directly overlying or adjacent to an active mine? Yes No (a) If Yes, provide Mine Info: Name:		Other							
6) Existing Pad: Yes or No Yes 7) Proposed Target Formation(s), Depth(s), Anticipated Thickness and Expected Pressure(s): Target Formation-Marcellus, Up-Dip well to the South, Target Top TVD- 5608', Target Base TVD- 5673', Anticipated Thickness- 65', Associated Pressure- 3687 8) Proposed Total Vertical Depth: 5664' 9) Formation at Total Vertical Depth: Marcellus 10) Proposed Total Measured Depth: 28466' 11) Proposed Horizontal Leg Length: 21829.34' 12) Approximate Fresh Water Strata Depths: 543' 13) Method to Determine Fresh Water Depths: Salinity Calculations- nearby well (47-009-00247) 14) Approximate Coal Seam Depths: 691' Nearby well 15) Approximate Depth to Possible Void (coal mine, karst, other): None that we are aware of. 17) Does Proposed well location contain coal seams directly overlying or adjacent to an active mine? Yes No (a) If Yes, provide Mine Info: Name:		(b)If Gas	Shallow	х	De	ep			
7) Proposed Target Formation(s), Depth(s), Anticipated Thickness and Expected Pressure(s): Target Formation-Marcellus, Up-Dip well to the South, Target Top TVD- 5608', Target Base TVD- 5673', Anticipated Thickness- 65', Associated Pressure- 3687 8) Proposed Total Vertical Depth: 5664' 9) Formation at Total Vertical Depth: Marcellus 10) Proposed Total Measured Depth: 28466' 11) Proposed Horizontal Leg Length: 21829.34' 12) Approximate Fresh Water Strata Depths: 543' 13) Method to Determine Fresh Water Depths: Salinity Calculations- nearby well (47-009-00247) 14) Approximate Coal Seam Depths: 691' Nearby well 15) Approximate Depth to Possible Void (coal mine, karst, other): None that we are aware of. 17) Does Proposed well location contain coal seams directly overlying or adjacent to an active mine? Yes No (a) If Yes, provide Mine Info: Name: RECEIVED Office Of Oil and Gas Seam: UN 0.8 2023 Owner: UN 0.8 2023 Owner: UN 0.8 2023 Owner: Controctool of the partment of the part		J	Horizontal	х					
Target Formation- Marcellus, Up-Dip well to the South, Target Top TVD- 5608', Target Base TVD- 5673', Anticipated Thickness- 65', Associated Pressure- 3887 8) Proposed Total Vertical Depth: 5664' 9) Formation at Total Vertical Depth: Marcellus 10) Proposed Total Measured Depth: 28466' 11) Proposed Horizontal Leg Length: 21829.34' 12) Approximate Fresh Water Strata Depths: 543' 13) Method to Determine Fresh Water Depths: Salinity Calculations- nearby well (47-009-00247) 14) Approximate Coal Seam Depths: 691' Nearby well 15) Approximate Depth to Possible Void (coal mine, karst, other): None that we are aware of. 17) Does Proposed well location contain coal seams directly overlying or adjacent to an active mine? Yes No X (a) If Yes, provide Mine Info: Name:	6) Existing Pad	: Yes or No	Yes						
9) Formation at Total Vertical Depth: Marcellus 10) Proposed Total Measured Depth: 28466' 11) Proposed Horizontal Leg Length: 21829.34' 12) Approximate Fresh Water Strata Depths: 543' 13) Method to Determine Fresh Water Depths: Salinity Calculations- nearby well (47-009-00247) 14) Approximate Saltwater Depths: 691' Nearby well 15) Approximate Coal Seam Depths: 135' 16) Approximate Depth to Possible Void (coal mine, karst, other): None that we are aware of. 17) Does Proposed well location contain coal seams directly overlying or adjacent to an active mine? Yes No (a) If Yes, provide Mine Info: Name:	7) Proposed Tan Target Formation-	rget Formation Marcellus, Up-Dip v	n(s), Depth(s well to the South, T	s), Antic arget Top	ipated Thick	t Base TV	nd Expected D- 5673', Antici	d Pressure(s): s- 65', Associated Pressure- 3687
10) Proposed Total Measured Depth: 28466' 11) Proposed Horizontal Leg Length: 21829.34' 12) Approximate Fresh Water Strata Depths: 543' 13) Method to Determine Fresh Water Depths: Salinity Calculations- nearby well (47-009-00247) 14) Approximate Saltwater Depths: 691' Nearby well 15) Approximate Coal Seam Depths: 135' 16) Approximate Depth to Possible Void (coal mine, karst, other): None that we are aware of. 17) Does Proposed well location contain coal seams directly overlying or adjacent to an active mine? Yes No (a) If Yes, provide Mine Info: Name:	8) Proposed Tot	tal Vertical D	epth: 5664	Č.					
11) Proposed Four Intensation Deptinit 21829.34' 12) Approximate Fresh Water Strata Depths: 543' 13) Method to Determine Fresh Water Depths: Salinity Calculations- nearby well (47-009-00247) 14) Approximate Saltwater Depths: 691' Nearby well 15) Approximate Coal Seam Depths: 135' 16) Approximate Depth to Possible Void (coal mine, karst, other): None that we are aware of. 17) Does Proposed well location contain coal seams directly overlying or adjacent to an active mine? Yes No (a) If Yes, provide Mine Info: Name:	9) Formation at	Total Vertica	al Depth: M	arcellus	5				
12) Approximate Fresh Water Strata Depths: 543' 13) Method to Determine Fresh Water Depths: Salinity Calculations- nearby well (47-009-00247) 14) Approximate Saltwater Depths: 691' Nearby well 15) Approximate Coal Seam Depths: 135' 16) Approximate Depth to Possible Void (coal mine, karst, other): None that we are aware of. 17) Does Proposed well location contain coal seams directly overlying or adjacent to an active mine? Yes No (a) If Yes, provide Mine Info: Name:	10) Proposed To	otal Measured	Depth: 28	3466'					
12) Approximate Fresh Water Depths: Salinity Calculations- nearby well (47-009-00247) 13) Method to Determine Fresh Water Depths: 691' Nearby well 14) Approximate Saltwater Depths: 691' Nearby well 15) Approximate Coal Seam Depths: 135' 16) Approximate Depth to Possible Void (coal mine, karst, other): None that we are aware of. 17) Does Proposed well location contain coal seams directly overlying or adjacent to an active mine? Yes (a) If Yes, provide Mine Info: Name: Depth: Office Of Oil and Gas Seam: JUN 0 & 2023 Owner: Wy Department of	11) Proposed H	orizontal Leg	Length: 2	1829.34	ľ				
14) Approximate Saltwater Depths: 691' Nearby well 15) Approximate Coal Seam Depths: 135' 16) Approximate Depth to Possible Void (coal mine, karst, other): None that we are aware of. 17) Does Proposed well location contain coal seams directly overlying or adjacent to an active mine? YesNoNoNo	12) Approximat	te Fresh Wate	r Strata Dep	ths:	543'				
15) Approximate Coal Seam Depths: 135' 16) Approximate Depth to Possible Void (coal mine, karst, other): None that we are aware of. 17) Does Proposed well location contain coal seams directly overlying or adjacent to an active mine? Yes No × (a) If Yes, provide Mine Info: Name:	13) Method to I	Determine Fre	esh Water De	pths:	Salinity Calo	culatio	ns- nearby	well (47-0	009-00247)
16) Approximate Depth to Possible Void (coal mine, karst, other): None that we are aware of. 17) Does Proposed well location contain coal seams directly overlying or adjacent to an active mine? Yes No X (a) If Yes, provide Mine Info: Name:	14) Approximat	te Saltwater D	Depths: 691	' Nearby	y well				
17) Does Proposed well location contain coal seams directly overlying or adjacent to an active mine? Yes <u>No ×</u> (a) If Yes, provide Mine Info: Name: Depth: <u>Depth:</u> Seam: <u>JUN 0 8 2023</u> Owner: <u>WV Department of</u>	15) Approximat	te Coal Seam	Depths: 13	5'					
directly overlying or adjacent to an active mine? Yes No _X	16) Approximat	te Depth to Po	ossible Void	(coal m	ine, karst, ot	her):	None that w	we are aw	are of.
Depth: Depth: Office Of Oil and Gas Seam: JUN 0 8 2023 Owner: Wy Department of Favironmental Protection	· ·							No x	
Depth: Depth: Office Of Oil and Gas Seam: JUN 0 8 2023 Owner: Wy Department of Factor protection	(a) If Vas. pro	wide Mine In	fo: Name:						
Seam: Owner: UN 0 8 2023 WV Department of Environmental Protection	(a) IT res, pro	vide winte III							RECEIVED
Owner:				-					
WV Departmental Protection									1200 BM
	Cl. 1	0							Environmental Protection



5/26/2023

API NO. 47-_009

OPERATOR WELL NO. State of WV ONR B BRK 401H Well Pad Name: _State of WV DNR B BRK

WW-6B (04/15)

18)

CASING AND TUBING PROGRAM

ТҮРЕ	<u>Size</u> (in)	New or Used	Grade	Weight per ft. (lb/ft)	<u>FOOTAGE: For</u> <u>Drilling (ft)</u>	INTERVALS: Left in Well (ft)	<u>CEMENT:</u> <u>Fill-up</u> (Cu. Ft.)/CTS
Conductor	20"	New	J-55	94#	100'	100'	CTS
Fresh Water	13 3/8"	New	H-40	48#	621'	621'	687 sx/CTS
Coal	See	Surface	Casing				
Intermediate	9 5/8"	New	J-55	36#	1480'	1480'	517 sx/CTS
Production	5 1/2"	New	P-110 HP	20#	28466'	28466'	Tail 5517az/ 100' Inade Intermediate
Tubing							
Liners							

TYPE	Size (in)	<u>Wellbore</u> Diameter (in)	<u>Wall</u> <u>Thickness</u> <u>(in)</u>	Burst Pressure (psi)	Anticipated Max. Internal Pressure (psi)	<u>Cement</u> <u>Type</u>	<u>Cement</u> <u>Yield</u> (cu. ft./k)
Conductor	20"	30"	0.25	2120	81	Class A	1.20/30% Excess
Fresh Water	13 3/8"	17.5"	0.380	2730	633	Class A	1.20/30% Excess
Coal	See	Surface	Casing				
Intermediate	9 5/8"	12 1/4"	0.352	3520	1768	Class A	1.19/40% Excess
Production	5 1/2"	8 3/4"-8 1/2"	0.361	14360	10500	Class A	1.19/5% Excess
Tubing							
Liners							

PACKERS

Kind:		
Sizes:	 	
Depths Set:	 	 - van

Strader Gerver 5/26/2023

WW-68 (10/14)

4700900333

API NO. 47-009 OPERATOR WELL NO. State of WV DHR B BRK 401H Well Pad Name: State of WV DNR B BRK

19) Describe proposed well work, including the drilling and plugging back of any pilot hole:

Drill and stimulate any potential zones between and including the Benson to Marcellus. **If we should encounter a void place basket above and below void area- balance cement to bottom of void and grout from basket to surface or run external casing packer/cementing stage tool above void interval and perform 2 stage cementing operation dependent upon depth of void. Run casing not less than 20' below void nor more than 75' below void. (*If freshwater is encountered deeper than anticipated it must be protected, set casing 50' below and cts.)

20) Describe fracturing/stimulating methods in detail, including anticipated max pressure and max rate:

Well will be perforated within the target formation and stimulated with a slurry of water, sand, and chemical additives at a high rate. This will be performed in stages with the plug and perf method along the wellbore until the entire lateral has been stimulated within the target formation. All stage plugs are then drilled out and the well is flowed back to surface. In some instances, additional toe prep may be performed by pumping additional water in the toe of the well prior to perforating and pumping Stage 1 to ensure that the toe guns/toe sleeves are fully open prior to pumping stage 1. The well is produced through surface facilities consisting of high pressure production unites, horizontal separation units, water and oil storage tanks. Max press and anticipated max rate- 12,500 psi @ 100 barrels a minute.

22) Area to be disturbed for well pad only, less access road (acres): 9.31

23) Describe centralizer placement for each casing string:

All casing strings will be ran with a centralizer at a minimum of 1 per every 3 joints of casing.

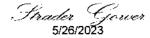
24) Describe all cement additives associated with each cement type:

See Attachment ***

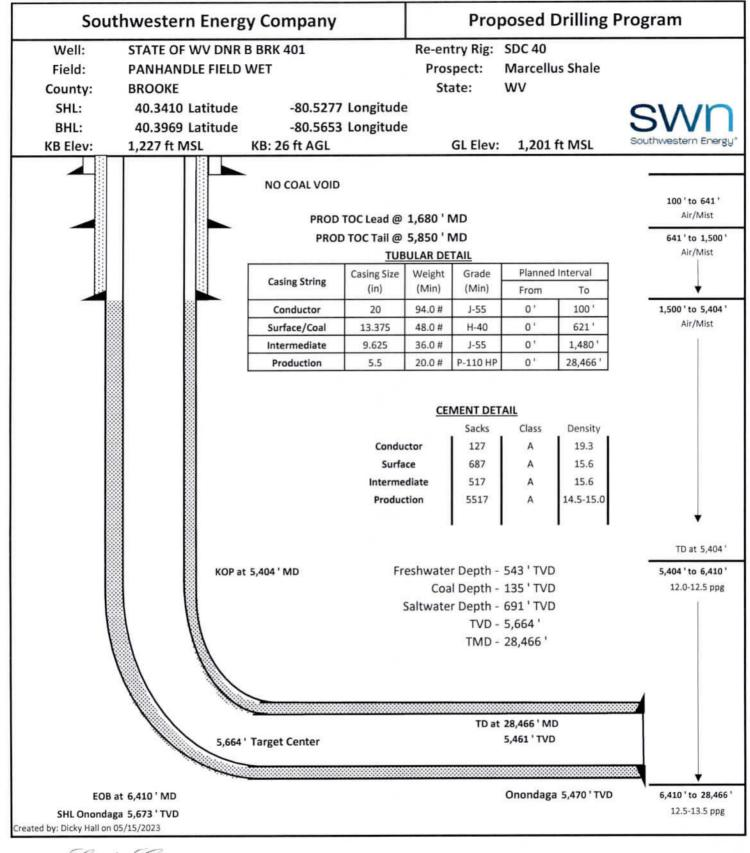
25) Proposed borehole conditioning procedures:

All boreholes will be conditioned with circulation and rotation for a minimum of one bottoms up and continuing until operator is satisfied with borehole conditions.

*Note: Attach additional sheets as needed.



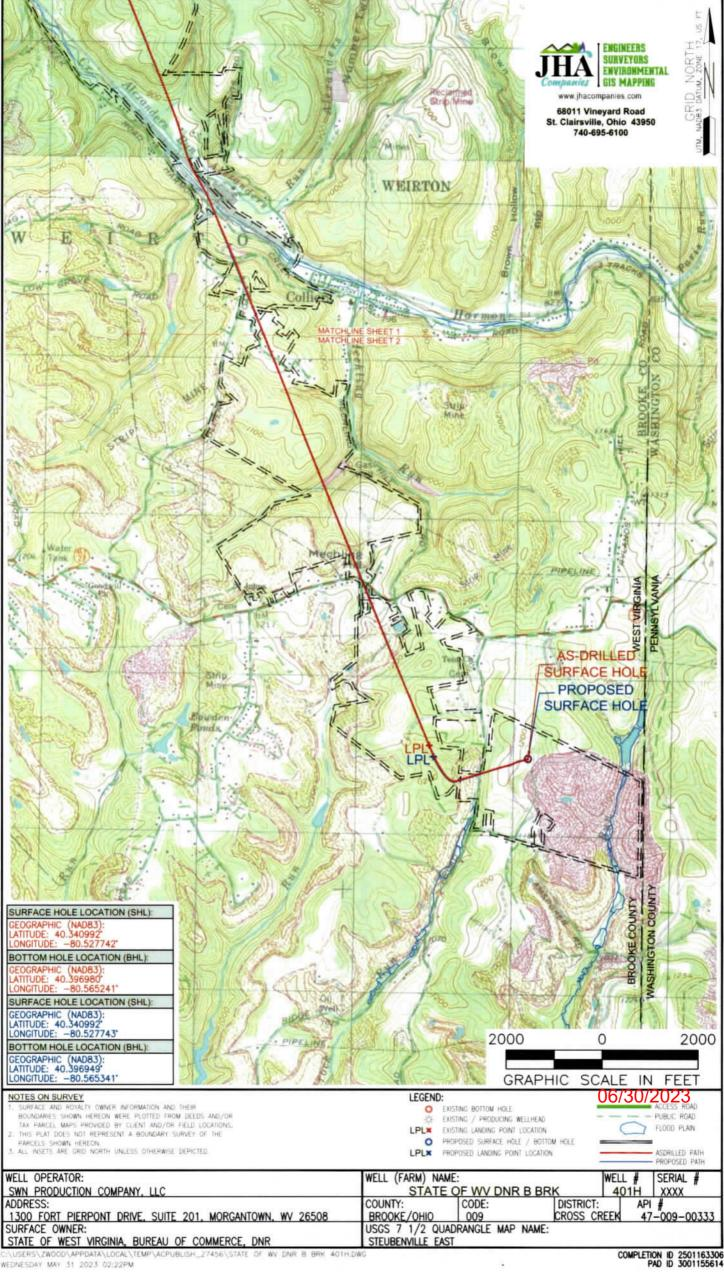


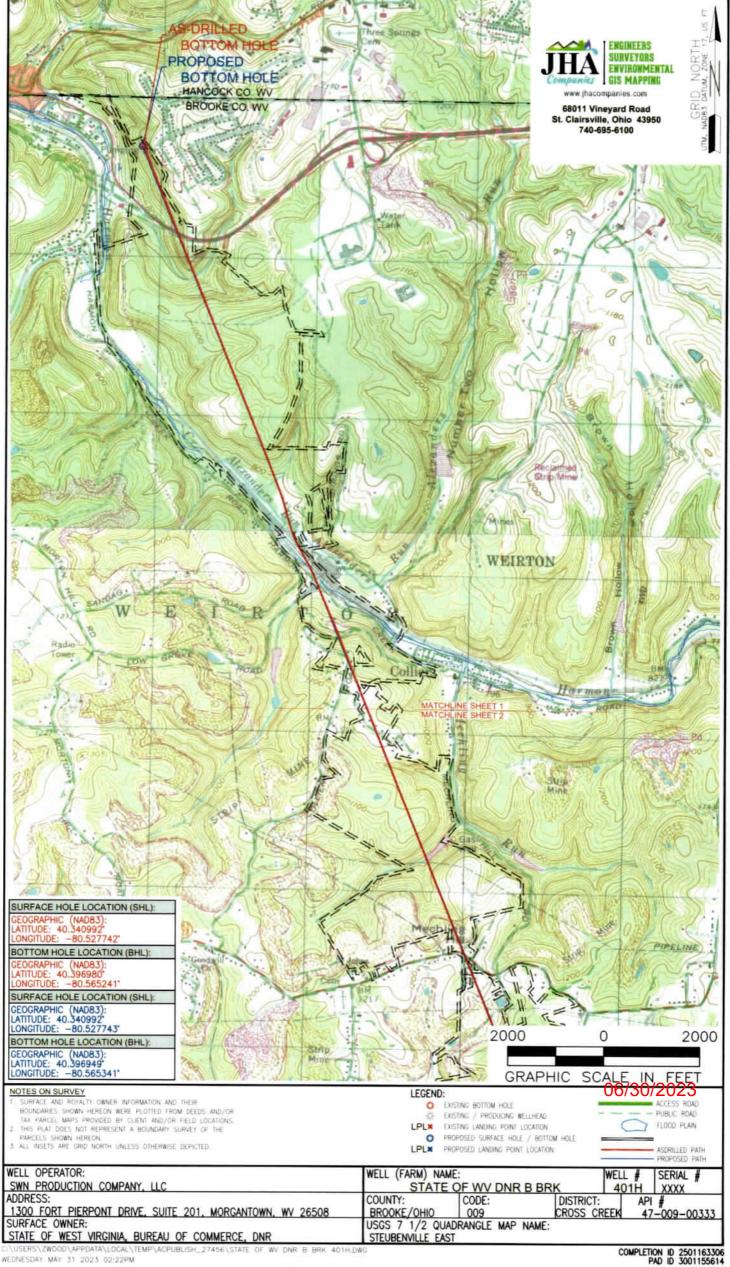


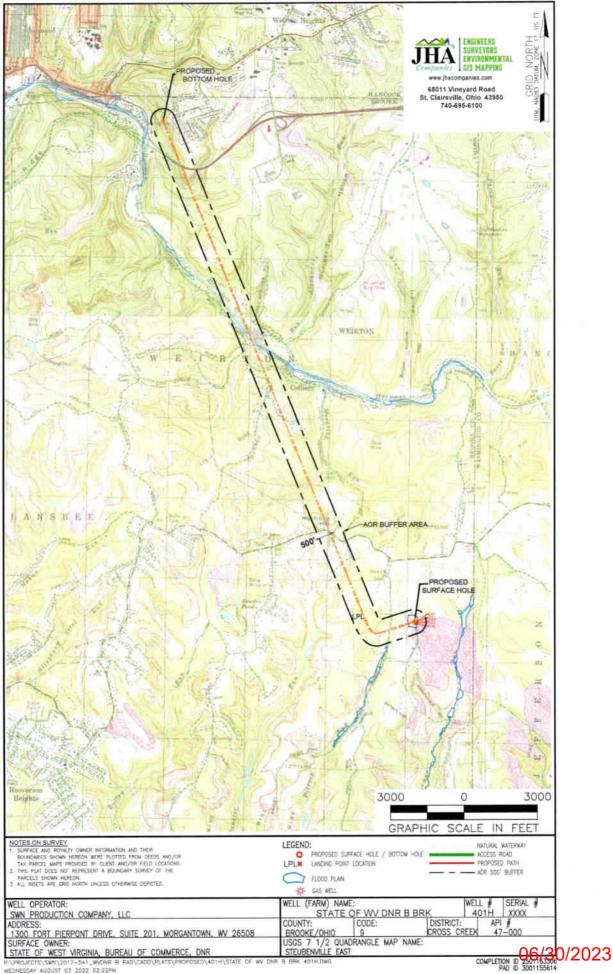
Strader Gewer 5/26/2023

06/30/2023

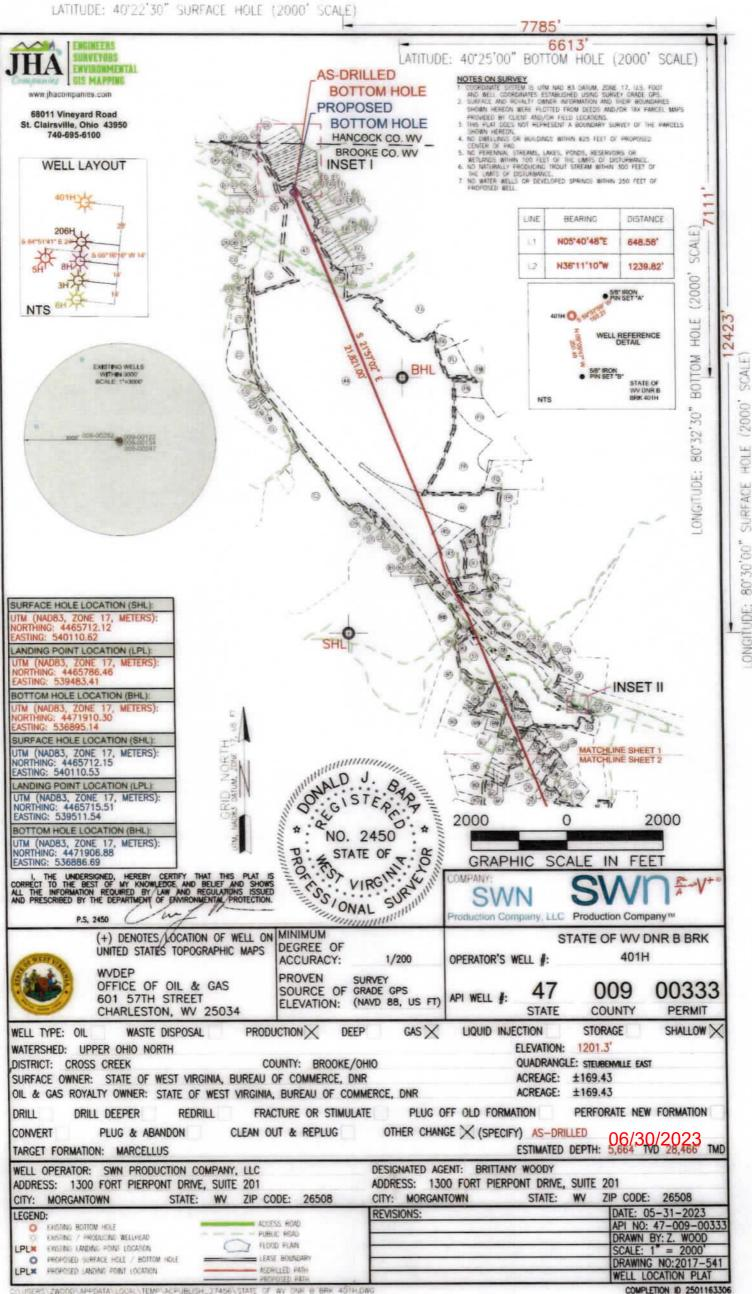
Producing Zones Not Perforated								:															
Producing Formation	MARCELLUS	MARCELLUS	MARCELLUS	MARCELLUS		:																	
Vertical TD			5779'	5672																			
Longitude	-80.527758	-80.527762	-80.527842 5779	-80.527764 5672'																			
Latitude	40.340880	40.340843	40.340883	40.340801									_								 		
Status	ACTIVE	ACTIVE	ACTIVE	ACTIVE																			
Operator	47-009-00122 SWN PRODUCTION COMPANY, LLC	SWN PRODUCTION COMPANY, LLC	47-009-00247 SWN PRODUCTION COMPANY, LLC	47-009-00252 SWN PRODUCTION COMPANY, LLC																			
API	47-009-00122	47-009-00134	47-009-00247	47-009-00252																			





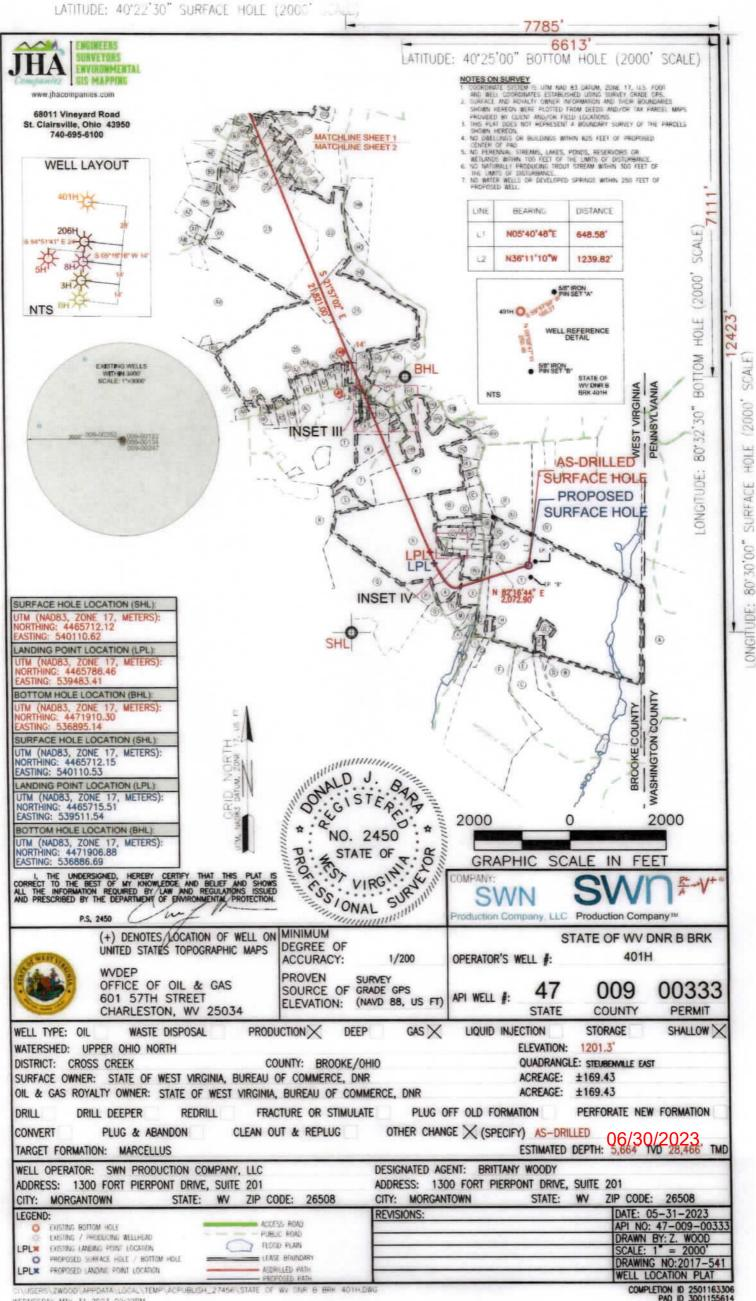


R-\PROJECTS\SWN\2017-541_WVDNR E WEDNESDAY AUGUST 03 2022 02:22PM 3\40



WEDNESDAY MAY 31 2023 02:22PM

COMPLETION ID 2501163306 PAD ID 3001155614

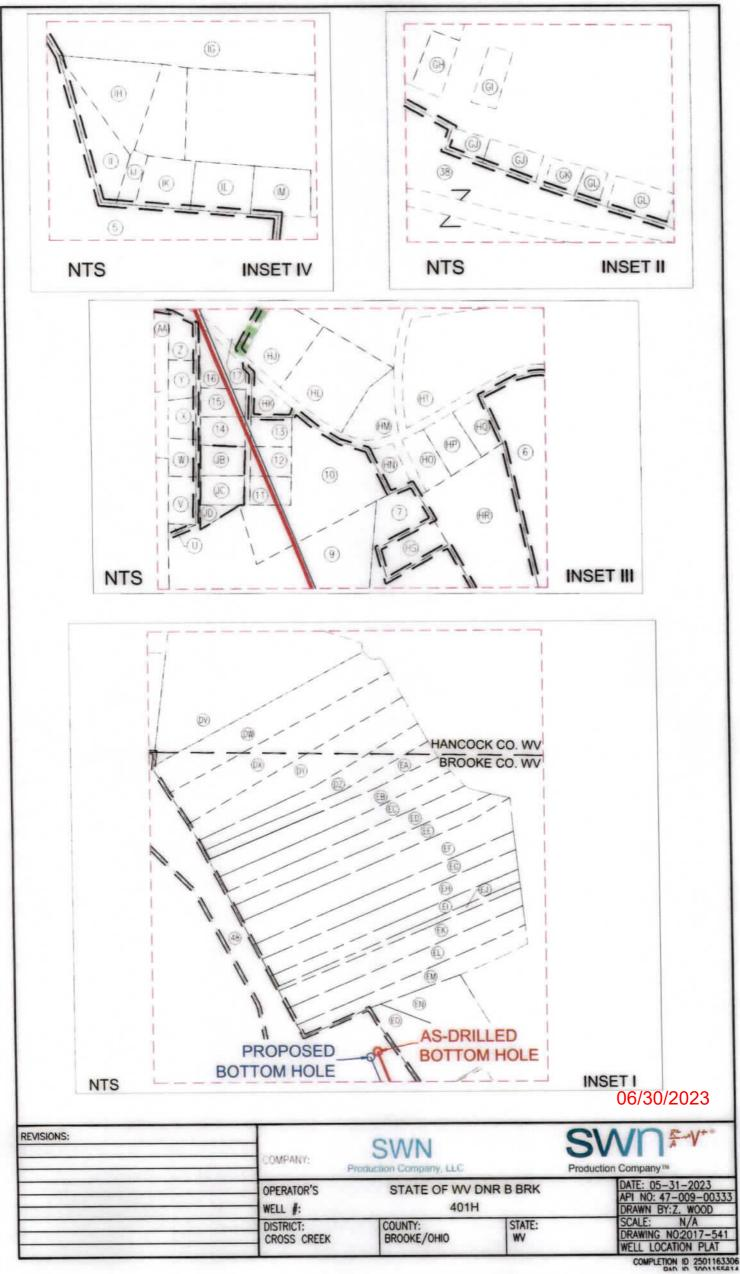


WEDNESDAY MAY 31 2023 02:22PM

ACT	WELL BORE TABLE FOR SURFACE/ROYALTY OWNER SURFACE OWNER (S) / ROYALTY OWNER (R)	TAX PARCEL	TRACT	State of State	ADJOINING OWNERS TABLE SURFACE OWNER	TAX PARCEL
IL!		and the second se	A	1	ACDERMITT ARTHUR C JR,	380-8-7-1
	STATE OF WEST VIRGINIA, BUREAU OF COMMERCE, DIVISON NATURAL RESOURCES, PUBLIC LAND CORPORATION FOR THE		в	WEST VIRGINIA ST	OF BUREAU OF COMM DIV OF NAT RES PB LD	4-CC16-22
_	AND BENEFIT OF THE WILDLIFE RESOUCES SECTION (S/R)		c	ST OF WV BUR	CORP EAU OF COMM-DNR PUBLIC LAND CORP	4-CC16-23.1
CT	SURFACE OWNER	TAX PARCEL	-		OF BUREAU OF COMM DIV OF NAT RES PB LD	i i i i i i i i i i i i i i i i i i i
	TICE DANNY D & MARCIA (SURV)	4-CC16-16	D		CORP	4-CC16-20
	FAMILY CONNECTIONS INC	4-CC16-26	E	WEST VIRGINIA ST	OF BUREAU OF COMM DIV OF NAT RES PB LD CORP	4-CC16-21
	SUTER ARRISSA M; COCHRN KENNETH A (SURV)	4-CC16-27	F	WEST VIRGINIA ST C	OF BUREAU DIV OF COMM DIV OF NAT RES PE	4-CC16-11
5	LEWIS MATTHEW C & HOLLY W (SURV)	4-CC12-54.	1		LD	
5	LANTZ SUSAN PORCH	4-C12J-28	G		PAULES DONNA K	4-0016-14
7	DENNIS TAWNYA R	4-C12J-33	н		NNINGHAM TIMOTHY BRIAN	4-CC16-15 4-CC16-13
5	DENNIS TAWNYA R	4-C12J-42		1105	LNAR DENNIS SR & DENNIS JR	4-CC16-13
)	TRUEX MARK	4-C12J-41	J		LNAR DENNIS SR & DENNIS JR PER TIMOTHY S & STACY (SURV)	4-CC10-13 4-CC12-54
0	TRUEX MARK	4-C12J-36	K	- Children	ANT WILLIAM J & APRIL L (JTWS)	4-CC12-54 4-CC16-34
1	RICHMOND TRACY S	4-C12J-40	M	TENN	ABATE ALICIA F	4-CC16-30
2	YANDRICH PATRICIA ANN	4-C12J-39	N	51	ECIK KIRK & BRANDY L JTWS	4-0016-29
3	MCCLAIN RONALD W & TAMMY	4-C12J-38	0		TH 1/3 WILLS TED 1/3 ELLERY DONNA 1/3	4-CC16-33
4	SMITH DANIEL LOUIS & JUDITH ANN	4-C12J-46	P		MP NEIL E IR & MICHELLE L (SURV)	4-CC16-28
5	CEBULA NICHOLAS; DEBORAH L (SURV)	4-C12J-47			MAROSI PAUL	4-CC16-1
6	LEE DOUGLAS; HEADMOND DANA M (SURV)	4-C12J-48		IVILL	LIVING TRUST CHERYL TRUSTEE	4-C115-58
7	CAPRARESE ANDREW W	4-C12J-5	5		DENNIS TAWNYA R	4-CC12-62
8	EVANS BRAD A & MELISSA JO (SURV)	4-C12J-4	T	PETREL IRREV	TRUST 7/25/13 PETREL NANCY, TRUSTEE	4-C11M-34
9	KEISTER PHILLIP DANIEL; DAVID LEE (LE-JUDY KEISTER)	4-C12J-3	U	The second second	STANLEY L & SANDRA M (SURV) (TUD)	4-C12I-54
20	SECRIST MARK C JR & MARY E (SURV)	4-C11M-5	v		STANLEY & SANDRA M (SURV) (TUD)	4-C12J-53
11	PETREL IRREVOCABLE TR AGREE DTD 7/25/13	4-CC12-5	w		STANLEY & SANDRA M (SURV) (TUD)	4-C12J-52
22	FREESTAR ENERGY GROUP	4-CC11-76	8 X		ATCHKO JOHN & CARRIE (SURV)	4-C12J-51
23	MCCASLAND JEFFREY PAUL & NANCY DARLENE	4-CC11-75	Y		DIVENANZO FRANCO	4-C12J-50
24	MUSICO LARA DONNA; MOTT APRYL DAWN (LE-JOSEPH MU	5ICO) 4-CC11-7	2 Z	STEVENS	STEFANIE & SANDRETH CODY (SURV)	4-C12J-49
25	BENNETT CARLETON-1/2 WINLAND DONNA; BENNET EAP	IL; 4-CC11-7	1 AA		KERNS JAMES M	4-C121-57
26	TOMES DEBBIE	4-CC75-1	7 AB		REMOVED	REMOVED
27	DULANEY CARL G JR	4-CC75-1	6 AC	MCLAU	GHLIN KENNETH J JR AMY M (SURV)	4-C12J-1
28	DOAK BRIAN R	4-CC75-2	4 AD	CAI	N GLENN JR & VALERIE C (SURV)	4-C11M-12
29	DULANEY CARL G JR	4-CC75-2	AE	GASTON LA	RRY J & TINA C DINIACO GASTON (SURV)	4-C11M-11
30	DULANEY CARL G JR	4-CC75-2	AF		REALE MICHAEL N	4-C11M-5.2
31	DAVIS ROBERT E & SHARON (SURV)	4-CC7S-1	AG		REALE MICHAEL N	4-C11M-10
32	DAVIS ROBERT E & SHARON E (SURV)	4-CC75-3	AH		MESTER LUKE A	4-C11M-9
33	KIMBALL KENNETH L & RICHARD E (JTWS)	4-CC75-3	- 41		MESTER LUKE A	4-C11M-8
34	MAASKANT BELINDA; RICHTER STEVEN	4-CC75-	N	G	RIMM STEPHEN R & TAMERA K	4-C11M-7
35	KIMBALL KENNETH L & APRIL L (SURV)	4-CC7S-3	AA	GRIM	M STEPHEN R & TAMERA K (SURV)	4-C11M-6
36	KIMBALL KENNETH & APRIL L	4-CC75-3	AL		LATIMER ROBERT S	4-C11M-23
37	BROWNING DAVID S & LORI L	4-CC7-2	AM		LEMASTERS MARY L	4-C11M-24
38	VALERO ENER SERV LLC	4-CC7-2	AN		CONN ROBERT W	4-C11M-5.1
39	METALICO COLLIERS REALTY INC A WV CORP	4-007-31	AU		RAHR JAMES W	4-C11M-26
40	APERFINE JOSEPH P SR	4-CC7-31 6-W8-4	AF	MCVIC	KER MATTHEW A & ASHLEY G (JTWS)	4-C11M-27
41	WV STATE RAIL AUTHORITY	6-W7-1	-		GOURLEY GERALD E	4-C11M-4
42	STARVAGGI INDUSTRIES BOYER (COOK) ELIZABETH; SCHILL APRIL (SURV)	6-W7-1	-		ST JOHNS EPISCOPAL CHURCH	4-C11M-3
43	BROWNLEE LAND VENTURES LP	6-W3-4			OHN'S EPISCOPAL CHURCH, TRUSTEES OF	4-C11M-5.3
44		6-W7-1	~ ~		CRIST MARK C JR & MARY E JTWS	4-C11M-1
45	TESLOVICH BRIAN	6-W7-2	-		LIZON MELISSA MAY	4-CC11-85
46	HVIZDAK GEORGE D STATE OF WEST VIRGINIA, DIVISON OF HIGHWAYS	US ROUTE		State in the second	ISAN BETH MCBRIDE & MCBRIDE WYLIE JR	4-0011-83
47 48	STATE OF WEST VIRGINIA, DIVISON OF HIGHWATS	6-W3F-4			IONES DUANE W	4-CC11-65.1 4-CC11-66
48	KERNS ROBERT L JR (LE-PEGGY A STILLWELL)	4-C12)-			RTUE DANIEL R & DIANE L (SURV)	4-CC11-60 4-CC11-67
10	territer territer to an inc. I many i provider		AT		YONS JEFFREY C CASEY L (JTWS)	4-CC11-68
			BA		S DONALD E & LOIS J (SURVIVORSHIP)	4-CC11-69
			BE		RSTELL WALTER L & JAMES L (SURV)	4-CC11-79.
			BC		KNOX JEFF	4-CC11-96
			BE	+	STILLSON ROSEMARY	4-CC75-10
			BE		UNDERWOOD JOSEPH D	4-CC75-9
			B		STROPE LOLA	4-CC75-11
			BC		VIRTUE DANIEL & DIANE (SURV)	4-CC75-12
			B		LONG JASON R & JANET	4-CC75-13
			B		LONG JASON R & JANET ANN	4-CC75-14
			B		AVIS ROBERT E & SHARON (SURV)	4-CC75-15
			B	SLOS	S RAYMOND T & VERONICA K (SURV)	4-CC75-25
			В		DULANEY CARL G	4-CC75-4
			BI	a	STEWART THOMAS A 06/	/30/2023
REVI	SIONS:	OMPANY:	SI	NN	SW	<u>∩</u> <u>₹</u> -V+°
		the second second		Company, LLC	Production Comp	2000.00
-	0	PERATOR'S	5	TATE OF WV	DNR B BRK	05-31-2023 10:47-009-00
-	W	ELL #:		401H	401H DRAW	N BY:Z. WOOD
					1000	E: N/A
		STRICT: ROSS CREEK	CO	UNTY: OOKE/OHIO	STATE: SCAL WV DRAW	ING NO:2017-5

-	ADJOINING OWNERS TABLE	-	AN FRANCISCO	TRACT		ADIOINING OWNERS TABLE	1 manager
ACT	SURFACE OWNER	15000	TAX PARCEL	TRACT	Panets Production	SURFACE OWNER	TAX PARCEL
N	RICHTER MILDRED		4-CC7S-3	EA	10001401-	DLOS MIKE J & NANCY J (JTWS)	6-W3F-67
0	HOFF LYNN E (LE-JANET CESSNA)		4-CC75-5.1	EB		GUGLIELMO EUGENE J	6-W3F-66
2	DADOUSH MEIR & KIMBERLY AKA LAWVER KIMBERLY (JT		4-CC7S-1.1	EC		STINE M ET AL (LEST-LOUIS BRUNO JR)	Construction of the
2	DADOUSH MEIR & LAWVER DADOUSH KIMBERLY (JTW	/S)	4-CC7S-1	ED		RISTINE M ET AL (LE-LOUIS BRUNO JR)	6-W3F-64
8	BALLATO ROSS L & NANCY C		4-CC75-35	EE		STINE M ET AL (L EST-LOUIS BRUNO JR	
5	BALLATO ROSS L & NANCY C		4-CC7-29	EF	SMITH EDDI	E LEE (LC-SMITH SHAWN & BEVERLY)	6-W3F-62
r	WESLEY LLC		4-CC7-105	EG		VUILLER DEBORA K	6-W3F-61
U	HFS LIMITED LIABILITY COMPANY		4-CC7-113	EH		DAVIS ARTHUR R	6-W3F-60
V	WESLEY LLC		4-CC7-31	EI	GLOVER FAMILY I	RREVOCABLE TR 10/30/03 TRUS REBEC	
N	WESLEY LLC		4-CC7-31	EJ		RREVOCABLE TR 10/30/09 TRUS REBEC	CCA 6-W3F-58
х	HUMES JOHN F III & BONNIE J JTWS		4-CC7-23	EK	ANDERS	ON PAUL ORANGEO JULIA (SURV)	6-W3G-44
Y	HUMES JOHN F III & BONNIE J JTWS		4-CC7-23	EL	P	ENARANDA MELANIE ANN	6-W3G-45
Z	GRANATO MICHAEL; REASBECK AMY M (SURV)		6-W7-3	EM		ROBERTSON EVELYN	6-W3G-46
A	YOST EVA MARIE REED MELISSA E		4-CC7-22	EN	YENCH	OCHIC THOMAS G & MARGARET	6-W3F-55
в	YOST EVA MARIE REED MELISSA E		4-CC7-20	EO	CUNNINGHAM DO	NALD C ET AL LE-ROSE ANN CUNNING	HAM 6-W3F-54
С	BROOKE COUNTY COMMISSION		4-CC7-19	EP		EWUSIAK KEVIN	6-W3F-51
D	BROOKE COUNTY COMMISSION		4-CC7-18	EQ		EWUSIAK KEVIN	6-W3F-50
E	TAYLOR GARY R		4-CC7-17	ER		JAROSZYNSKI NICHOLAS J	6-W3F-49
F	TAYLOR GARY R		4-CC7-16	ES	LAPO	STA KEVAN & CHELSEA (ITWS)	6-W3F-48
G	TAYLOR GARY R		4-CC7-15	ET	BANE	LAYTON MARCHANT & JOANNE	6-W3G-53
н	CHAMP RANDALL & CRYSTAL		4-CC7-14	EU	M	KRICOSTAS PROPERTIES LLC	6-W3L-1
CI .	GREEN ACRES LLC 1975 HARMON CK RD		4-CC7-13	EV	MO	RGAN JOHN & SUSAN (JTWS)	6-W3L-2
CI	PETRELLI BEVERLY GAIL		4-CC7-10	EW	н	AJIOANNAOU CONSTANTIA	6-W3L-3
K	M B INVESTMENTS		4-CC7-7	EX	SAUER	JAMES T & ERICA M (SURV) JTWS	6-W3L-4
1	PETRELLI BEVERLY GAIL		4-CC7-10	EY	M	LLER ARTHUR G & JEANETTE	6-W3L-5
M	CHIODI DOMENIC J & SUE A (SURV)		4-CC7-6	EZ		SCIK THOMAS F & MARY (SURV)	6-W3L-6
IN IN	CHIODI DOMINIC JOE & SUE ANN (SURV)		4-CC7-5	FA	20,20202	LA JAMES F & BARBARA J (SURV)	6-W3L-7
0	CHIODI SUE ANN DODD SANDRA JEAN		4-CC7-4	FB	RISOVICI	H FREDERICK A & ALAINA M (JTWS)	6-W3L-8
CP	KIMBALL MITCHELL DALE & DEBORAH SUE (SURV)	x.	4-CC7-3	FC		PLACEK 2015 LIVING TRUST	6-W3L-9
70			4-CC7-10	FD		SPENCER STEPHEN PAUL	6-W3L-10
20.	PETRELLI BEVERLY GAIL	-	4-003-37	FE	75101 59 1004	ES M & CAROL VORHEES-ZEIGLER (SUR	and the second second second
CR	MONTANA SKY LLC			FF			6-W3L-12
CS	PETRELLI BEVERLY GAIL		4-CC7-10	1.000	HAUL	DREN RICHARD E & FRANCINE E	
ст	DELONG CHARLES N & BARBARA G (SURV)		4-CC3-34	FG			6-W3L-13
cu	DULANEY MICHAEL S & KAREN S; (SURV)		4-CC3-21	FH		WEIRTON CITY OF (PARK)	6-W3L-15
CV	MARTIN KRISTOPHER J & ERICKA N (SURV)		4-CC3-20	FI	VORDERING OF THE	ZAGULA BONNIE L	6-W3L-14
CW	MARTIN LOIS A	_	4-CC3K-36	FJ	MORELLI BR	OTHERS BLOCK & BRICK COMPANY INC	
CX	BRENNAN ROBERT JOHN & SHARON LYNN		4-CC3K-37	FK	MORELLI BR	OTHERS BLOCK & BRICK COMPANY INC	C 6-W3-4.1
CY	LEMAL JOSEPH JAMES		4-CC3K-38	FL	MORELLI BR	OTHERS BLOCK & BRICK COMPANY INC	C 6-W3-5.1
cz	MORELLI BROTHERS BLOCK & BRICK COMPANY IN	IC	6-W3-3	FM	MORELLI BR	OTHERS BLOCK & BRICK COMPANY IN	C 6-W3-7
DA	JAHN DIETER H		4-CC3K-41	FN	MORELLI BR	OTHERS BLOCK & BRICK COMPANY IN	C 6-W3-7.12
DB	PANHANDLE RAIL TRAIL ASSOCIATION OF WV INC	c	4-CC3K-40	FO	GRANATO	MICHAEL; REASBECK AMY M (SURV)	6-W7-29
DC	WEIRTON BOARD OF PARKS & RECREATION COMMISSI	IONERS	4-CC3K-42.1	FP	GRANATO	MICHAEL; REASBECK AMY M (SURV)	6-W7-28
DD	SAFARI OUTDOOR ADVERTISING INC		4-CC3K-43	FQ	GRANATO	MICHAEL; REASBECK AMY M (SURV)	5-W7-18
DE	W VA DEPT OF HIGHWAYS		6-W3F-46	FR	GRANATO	MICHAEL; REASBECK AMY M (SURV)	6-W7-15
DF	WEST VIRGINIA DIVISION OF HIGHWAYS		6-W3F-45	FS	GRANATO	D MICHAEL; REASBECK AMY M (SURV)	6-W7-22
DG	NORTHERN PANHANDLE SHRINER'S CLUB		6-W3F-44	FT	GRANATO	MICHAEL; REASBECK AMY M (SURV)	6-W7-23
DH	NORTHERN PANHANDLE SHRINER'S CLUB		6-W3F-43	FU	GRANATO	MICHAEL; REASBECK AMY M (SURV)	6-W7-6
DI	CHANZE CHESTER EUGENE & DONNA		6-W3F-42	FV		REED LARRY E	6-W7M-20
DJ	WEIRTON CITY OF		6-W3F-41	FW		REED LARRY E	6-W7M-20
DK	WEIRTON CITY OF		6-W3F-40	FX	STAI	RGAZER LAND CONSERVANCY LLC	6-W7M-2
DL	HOLLEY CLINTON R & JESSICA (JTW5)		6-W3F-39	FY	1	REED LARRY E	6-W7M-20
DM	ICE MARK SR		6-W3F-31	FZ	1	SVOKAS NICK	6-W7M-3
DN	MCABEE MARY		6-W3F-70	GA	CRAI	N JAMES R JR & PAMELA K (SURV)	6-W7M-6
DO	MCCOY JACK L		6-W3F-71	GB	Toto	D NIKKI (KNA) GEPHART NIKKI & RICHA	
DP	JUROSKO BRIAN S		6-W3F-71	GC		GEPHART RICHARD & NIKKI	6-W7M-2
DP			6-W3F-72	GD	GRANAT	O MICHAEL: REASBECK AMY M (SURV)	
	JUROSKO BRIAN S		6-W3F-73	GE	Samura	STEWART KENNETH R	6-W7M-1
DR	JUROSKO BRIAN S			GF		VALERO ENER SERV LLC	4-CC7-27
DS	JUROSKO BRIAN S		6-W3F-75	-			10000
DT	KLEPACK MICHAEL J & CARLA M		6-W3F-76	GG		COLLIERS STATION LLC	4-0075-30
DU	UNKNOWN		UNKNOWN	GH	-	FABIAN ROBERT J & DEBRA L	4-0075-3
DV	WAGNER BENJAMIN K ET UX		6-W43P-67	GI		FABIAN ROBERT & DEBRA	4-0075-3
DW	WAGNER BENJAMIN K ET UX		6-W43P-68	GJ	N	AZARENE CHURCH OF COLLIERS	4-CC75-6
DX	GRAY COREY M		6-W43P-69	GK	-	NAZARENE CHURCH	4-0075-6
DY	GUGLIELMO EUGENE (SURV)		6-W3F-69	GL	COLLIERS	CHURCH OF THE NAZARENE TRUSTEE	
DZ	HIGHLEY KEYSTONE TR 7/23/12 TRUS-MARTHA HIG	SHLEY	6-W3F-68	GM		DAVIS JEFFREY A	4-CC75-6
REVIS	SIONS:	COMPAN		SV		SV	06/30/2023
					company, LLC	Production C	Company **
		OPERATO	RS	ST	ATE OF WV D		PI NO: 47-009-00
		WELL #:			401H		DRAWN BY:Z. WOOD
		DISTRICT:		COU	NTY: OKE/OHIO		SCALE: N/A DRAWING NO:2017-5
		CROSS (

RACT	ADJOINING OWNERS TABLE SURFACE OWNER	TAX P	ARCEL	TRACT		ADJOINING OWNERS TABLE	TRANSPORT
GN	DAVIS JEFFREY A	4-000	and the second second	JA	DAY	IS ROBERT E & SHARON E	4-CC75-31.1
GO	DAVIS JEFFREY A	4-003	or that	JB		TANLEY & SAUNDRA (SURV) (TUD)	4-0073-31.1
GP	DAVIS JEFFREY A	4-00		JC		TAVERNE LISA M	4-C12/-44
GQ	ROBINSON FAMILY REV TRUST TRUS-ROBINSON WESLE	Y E	75-68	ID		TAVERNE LISA M	4-C12J-43
	EVELYN			JE	WEST VIRGINIA ST OF	BUREAU OF COMM DIV OF NAT RES PB	
GR	MERRIFIELD DONNA ROBINSON ROXANN L	and the second se	N-79.8	*		CORP	
GS	UNKNOWN	UNKN	ALCONO.	IF	WEST VIRGINIA ST OF	BUREAU OF COMM DIV OF NAT RES PB CORP	LD 4-CC16-17
GT	DULANEY CARL G IR		75-28	JG		REED LARRY E.	6-W7M-1
GU	DULANEY CARL G JR		75-26	JH	M	LAUGHLIN KENNETH J JR	4-C12J-1
GV	DOAK BRIAN R		75-21				
GW	TRUEX MARK LLOYD MUSICO LARA DONNA;MOTT APRYL DAWN(LE-JOSEPH MI		75-23				
GY		and a second second	11-99				
GZ	GORAY DAVID ALLEN PERRONE JAMES & SHANAH S (SURV)		11-73				
HA		1000	11-74				
HB	VINCENT CLINTON & CARLETTA MERRIFIELD DONNA ROBINSON ROXANN L	7.200	11-75				
нс	SZYMANEK THOMAS J. PATE JOHN		11-78				
HD	SZYMANEK THOMAS J & PAMELA K (SURV)		12-61				
HE	RICE GEORGE SCOTT; MCGARY AMY JOY (SURV)	11200	12-59				
HF	EVANS BRAD A & MELISSA J (SURV)		12-35				
HG	RIGGS CHARLES WILLIAM & MICHELLE LYNN (JTWS						
2010			12.2	ł.			
нн	CAPRARESE ANDREW W PETREL NANCY; DAVID;BRUCE WIRT LISA (LE-NANCY PE	Contra Co	121-6				
HJ	PETREL NANCY; DAVID; BRUCE WIRT LISA (LE-NANCY PE PETREL NANCY; DAVID; BRUCE WIRT LISA (LE-NANCY PET		21-11	-			
НК	MCCLAIN RONALD WARD & TAMMY ITWS	All Contraction of the second	21-12				
HL	PETREL NANCY:DAVID;BRUCE; WIRT LISA (LE-NANCY PE	The second s	2)-37				
HM	PETREL NANCT;DAVID;BRUCE; WIRT LISA (LE-NANCT PE PETREL NANCY L;DAVID;BRUCE WERT LISA (LE-NANCY PE	Indiana Arras	21-13				
HN	TRUEX MARK L		121-35				
но	HERMAN CHARLES M & MAGDALEN M		121-31				
HP	HERMAN CHARLES M & MAGDALEN M (SURVIVORSH	1007	121-30	1			
HQ	HERMAN CHARLES M & MAGDALEN M		121-29				
HR	SPERRINGER TODD ALLAN & MIRANDA 3BOYZ PROPMGN		12)-32				
HS	FORESTER DONALD D: TIMOTHY ETAL		121-34				
HT	COPENHAVER JACK L & MARJORIE C		121-59	1			
ни	LANTZ KEYSTONE TRUST 1/14/13 TRUS WILLIAM & CAR			1			
HU	LANTZ	4-01	121-27				
HV	LANTZ WILLIAM-40% LANTZ SUSAN PORCH-60%	10.52	121-26	4			
HW	MAVIRCH PHILLIP C	4-C:	12J-19				
нх	VAVRO DAVID A		12J-20	-			
HY	COZAD DONALD L JR & LISA J (SURV)		12J-22	-			
HZ	LANTZ KEYSTONE TRUST 1/14/13 TRUS-WM & CAROLYYM		12J-25				
IA	OLENICK JOSEPH JOHN & FRANCES ANN (SURV)	100 million (100 m	C12-58	4			
IB	UNITED PRESBYTERIAN CHURCH OF TENT CHURCH R	V	C12-57	-			
IC	MORRIS GRACE A; ELAINE M (SURV) (TOD)	22.02	C12-56	-			
ID	THOMAS RITA K		C12-55	-			
IE	HOOPER TIMOTHY'S & STACY (SURV)		C12-54	-			
IF	LEWIS MATTHEW C & HOLLY W (SURV)		C12-53	-			
IG	LEWIS MATTHEW C & HOLLY W (SURV)		C12-52	-			
IH	LONGWELL MARTY R & DIANA L (SURV)		C12-48	-			
	LONGWELL MARTY R & DIANA L (SURV)		C12-47	-			
U	LONGWELL MARTY R & DIANA L (SURV)		C12-46	-			
IK	LONGWELL DIANA LYNN & MARTY ROBBON	0.25	C12-45	-			
IL	BUBECK PHILIP J		C12-44	-			
IM	BUBECK BRIAN B & STEPHANIE J (SURV)		C12-43	-			
IN	KUZMA NATHANAEL J AMY L(JTWS) DODD GERALDINE		C12-41				
IP	DODD PAUL C & DONNA A (JTWS)		C12-41	-			
IQ.	DODD PAUL C & DONNA A (JTWS)		C12-40	-			
IR	DODD LARRY G SR & NORA LOU		C12-39				
15	THOMAS RITA K		C12-36				
IT	MONROE ALLEN & JENNIFER (JTWS)		C12-55	-			
IU	FRESHWATER MARGARET		12K-80	-			
IV	HAMILTON DEBORAH JANE		12K-00	-			
IW	GRANATO MICHAEL: REASBECK AMY M (SURV)		W7-24	-			
IX	GRANATO MICHAEL; REASBECK AMY M (SURV)		W7-24	1			
IY	GRANATO MICHAEL: REASBECK AMY M (SURV)		W7-30				
12	KIMBALL KENNETH L & APRIL L (SURV)		C7S-32	-			6/30/202
	IONS:			011	10.1	CIM	n #
		COMPANY:	Prod	SV uction C	VN Company, LLC	Production Com	
		OPERATOR'S		ST	ATE OF WV DN	IR B BRK	E: 05-31-2023
		WELL #:			401H	API	NO: 47-009-00
		DISTRICT:	-	COU	18552/11 C	STATE: SCA	WN BY:Z. WOOD LE: N/A
-		CROSS CREEK			OKE/OHIO	WV DRA	WING NO:2017-
-		OLOGO OLEELL		10110			L LOCATION PLA



WW-6A1 (5/13) Operator's Well No. State of West Virginia DNR B BRK 401H

INFORMATION SUPPLIED UNDER WEST VIRGINIA CODE Chapter 22, Article 6A, Section 5(a)(5) IN LIEU OF FILING LEASE(S) AND OTHER CONTINUING CONTRACT(S)

Under the oath required to make the verification on page 1 of this Notice and Application, I depose and say that I am the person who signed the Notice and Application for the Applicant, and that -

- the tract of land is the same tract described in this Application, partly or wholly depicted in the accompanying plat, and described in the Construction and Reclamation Plan;
- (2) the parties and recordation data (if recorded) for lease(s) or other continuing contract(s) by which the Applicant claims the right to extract, produce or market the oil or gas are as follows:

Lease Name or Number Grantor, Lessor, etc. Grantee, Lessee, etc. Royalty Book/Page

See Exhibit "A"

Acknowledgement of Possible Permitting/Approval In Addition to the Office of Oil and Gas

The permit applicant for the proposed well work addressed in this application hereby acknowledges the possibility of the need for permits and/or approvals from local, state, or federal entities in addition to the DEP, Office of Oil and Gas, including but not limited to the following:

- · WV Division of Water and Waste Management
- WV Division of Natural Resources WV Division of Highways
- U.S. Army Corps of Engineers
- U.S. Fish and Wildlife Service
- County Floodplain Coordinator

The applicant further acknowledges that any Office of Oil and Gas permit in no way overrides, replaces, or nullifies the need for other permits/approvals that may be necessary and further affirms that all needed permits/approvals should be acquired from the appropriate authority before the affected activity is initiated.

Well Operator:	SWN Production Company, LLC.
By:	and any Tan
Its:	Staff Landman

Page 1 of

06/30/2023

EXHIBIT "A"

Attached to and made a part of the State of West Virginia Oil & Gas Permit Form, WW-6A1 by SWN Production Company, LLC, Operator State of West Virginia DNR B BRK 6H

Brooke County, WV

1)	TMP	LESSOR	LESSEE	ROYALTY	BK/PG
L.J.	04-CC16-0019-0000	Starvaggi Industries, Incorporated	Fortuna Energy Inc.	12.50%	9/532
			Range Resources-Appalachia, LLC		10/226
			Chesapeake Appalachia, LLC		10/541
			SWN Production Company, LLC		30/480
}	04-CC16-0016-0000	Danny D. Tice and Marcia Tice, husband and wife		12.50%	18/430
	04-0010-0000	Danny D. The and Marcia file, husband and wre	SWN Production Company, LLC	12,50%	30/480
)	04-CC16-0026-0000	Family Connections Inc.	Chesapeake Appalachia, L.L.C.	18.00%	28/60
,	• • • • • • • • • • • • • • • • • • • •	·,	SWN Production Company, LLC		30/480
)	04-0016-0027-0000	Arrissa M. Suter, a single woman and Kenneth A.	Chesapeake Appalachia, L.L.C.	18.00%	27/641
		Cochran, a single man	SWN Production Company, LLC		30/480
}	04-CC12-0054-0001	Matthew C. Lewis and Holly W. Lewis, husband	Chesapeake Appalachia, L.L.C.	18.00%	18/81
		and wife	SWN Production Company, LLC		33/492
)	04-C12J-0028-0000	Kimberly Carman Worthley, f.k.a. Kimberly Jo	Chesapeake Appalachia, L.L.C.	14.00%	15/111
		(Kim) Carman, a married woman dealing in her	SWN Production Company, LLC		30/480
		sole and separate property			
)	04-C12J-0033-0000	Shawn Dennis and Tawna R. Dennis, husband	Chesapeake Appalachia, L.L.C.	14.00%	11/556
	04 012 0000 0000	and wife	SWN Production Company, LLC		30/480
		BHO WITE	Switt Foundation company, etc.		50/450
	04-C12I-0042-0000	James L. Deuley, a married man dealing in his	Chesapeake Appalachia, L.L.C.	18.00%	20/684
		sole and separate property		20.0075	30/480
		Roberta J. Diilon, single	SWN Production Company, LLC	18.00%	61/715
		Kathy A. Roupe, f/k/a Kathy Dunlevy, single	SWN Production Company, LLC	18.00%	61/721
		Donald R. Mechling, single	SWN Production Company, LLC	18.00%	62/146
		Linda L. Perkins	SWN Production Company, LLC	18.00%	63/113
		Drema K. Peterson, single	SWN Production Company, LLC	18.00%	61/709
		Dwight R. Welshans, Single	SWN Production Company, LLC	18.00%	61/703
)	04-C12J-0041-0000	James L. Deuley, a married man dealing in his	Chesapeake Appalachia, L.L.C.	18.00%	20/684
		sole and separate property	SWN Production Company, LLC		30/480
j)	04-C12I-0036-0000	Michael T. Koscevic and Sheryl Koscevic,	SWN Production Company, LLC	18.00%	40/779 (41/121)
		husband and wife Jamie Deuley, a single woman	SWN Production Company, LLC	18.00%	42/573
	04 0121 0040 0000			18.00%	62/233
1 1	04-C12J-0040-0000	Tracy S. Richmond, divorced	SWN Production Company, LLC	18.00%	92/233
L)					
-	04-C12J-0039-0000	Patricia A. Yandrich a/k/a Patricia Ann Yandrich,	Chesapeake Appalachia, L.L.C.	18.00%	26/145
1) 2) 3)	04-C12J-0039-0000 04-C12J-0038-0000	Patricia A. Yandrich a/k/a Patricia Ann Yandrich, widow. Judy McClain, aka Judith L. McClain, widow	Chesapeake Appalachia, L.L.C. SWN Production Company, LIC Chesapeake Appalachia, L.L.C.	18.00%	26/145 30/480 26/135

14)	04-C12J-0046-0000	Daniel Louis Smith and Judith Ann Smith, husband and wife	SWN Production Company, LLC	18.00%	61/727
15)	04-012J-0047-0000	Nicholas Cebula and Deborah L. Cebula, husband	SWN Production Company, LLC	18.00%	39/128
,		and wife		10.0070	537120
16)	04-C12J-0048-0000	Đouglas Lee, a single man and Dana M. Headmond, a single woman	SWN Production Company, LLC	18.00%	33/789 (39/71
17)	04-C12J-0005-0000	Kimberly Carman Worthley, f.k.a. Kimberly Jo (Kim) Carman, a married woman dealing in her sole and separate property	Chesapeake Appalachia, L.L.C. SWN Production Company, LLC	14.00%	15/90 30/480
18)	04-C12J-0004-0000	Kimberly Carman Worthley, f.k.a. Kimberly Jo (Kim) Carman, a married woman dealing in her	Chesapeake Appalachia, L.L.C. SWN Production Company, LLC	14.00%	15/91 30/480
19)	04-C12J-0003-0000	sole and separate property Judy Keister, a widow and David Lee Kiester, a married man dealing in his sole and separate property	SWN Production Company, LLC	14.00%	40/579
20)	04-C12J-0002-0000	Peggy A. Stillwell and Robert L. Kerns, Jr.	SWN Production Company, LLC	17.00%	33/709
21)	04-C11M-0005-0000	Mark C. Secrist, Jr. and Mary E. Secrist, husband and wife	Great Lakes Energy Partners, L.L.C. Range Resources - Appalachia, LLC Chesapeake Appalachia, LLC SWN Production Company, LLC	14.00%	10/37 20/733 10/552 30/480
:2)	04-CC12-0005-0000	Nancy Lee Petrel, a married woman dealing in	Chesapeake Appalachia, L.L.C.	18.00%	17/146
		her sole and separate property Edna Floryne Williams, a married woman dealing In her sole and separate property	SWN Production Company, LLC Chesapeake Appaiachia, L.L.C. SWN Production Company, LLC	18.00%	30/480 17/154 30/480
		Unknown Heirs or Assigns of Mary Hunter	SWN Production Company, LLC	18.00%	63/115
		Tom Meneely, a married man dealing in his sole and separate property	Chesapeake Appalachia, L.L.C.	12.50%	21/364 30/480
		Lois Jean Calfo, a married woman dealing in her sole and separate property	Chesapeake Appalachia, L.L.C.	12.50%	31/369 30/480
		Della Dalene Alrutz, a widow	Chesapeake Appalachia, L.L.C.	15.00%	17/790 30/480
		Brian Tidrick and Lori Tidrick, Husband and Wife Betty Mae Stattler	Chesapeake Appalachia, L.L.C. SWN Production Company, LLC Chesapeake Appalachia, L.L.C.	18.00% 15.00%	27/302 30/480 20/218
		Gary L. Clark	SWN Production Company, LLC SWN Production Company, LLC	18.00%	30/480 62/764
		Obly L. Clark		10.0070	00,101

06/30/2023

l		Lamoine E. Mercer, a widow	Chesapeake Appalachia, L.L.C.	15.00%	19/614
					30/480
		Floyd David Hunter a married man dealing in his	Chesapeake Appalachia, L.L.C.	18.00%	17/150
		sole and separate property	SWN Production Company, LLC		30/480
23)	04-CC11-0078-0000	Freestar Energy Group, LLC	SWN Production Company, LLC	18.00%	38/540
24)	04-CC11-0079-0000	Starvaggi Industries, Incorporated	Fortuna Energy Inc.	12.50%	9/532
			Range Resources-Appalachia, LLC		10/226
			Chesapeake Appalachia, LLC		10/541
			SWN Production Company 11C		30/480
25}	04-CC11-0072-0000	Joseph C. Musico, widower; Life Tenant	SWN Production Company, LLC	18.00%	44/143
		Apryl Dawn Mott and Jeremy Mott, wife and husband, Remaindermen	SWN Production Company, LLC	18.00%	44/151
		Lara Donna Brown f/k/a Lara Donna Musico and Matthew Brown, wife and husband,	SWN Production Company, LLC	18.00%	44/135
26)	04-CC11-0071-0000	<u>Remainderman</u> Earl Bennett, Jr.	SWN Production Company, LLC	18.00%	62/420
201	04-001-0001-0000				-
		Patricia Lynn Bennett	SWN Production Company, LLC	18.00%	62/414
i		Deviney N. Bennett and Tobis Dawn O'Neal Palavicini, wife and husband	SWN Production Company, LLC	18.00%	62/279
		Codey W. Bennett and Gracie A. Bennett, husband and wife	SWN Production Company, LLC	18.00%	62/221
		Lance M. Bennett, single	SWN Production Company, LLC	18.00%	62/168
		Cheryl L. Bennett	SWN Production Company, LLC	18.00%	62/85
		Jody Felst	SWN Production Company, LLC	18.00%	62/122
		Kimberlee J. Manack	SWN Production Company, LLC	18.00%	62/116
		Shane Michael Bennett and Autumn Bennett,	SWN Production Company, LLC	18.00%	62/162
		husband and wife			
		Leslie Jean Jones, divorced	SWN Production Company, LLC	18.00%	62/255
		Thomas M. Davidson, single	SWN Production Company, LLC	18.00%	62/79
		Chelsie R. Davidson, single	SWN Production Company, LLC	18.00%	62/156
		Bryant Davidson - Carlton	SWN Production Company, LLC	18.00%	62/73
		Stacey A. Bennett, a widower	SWN Production Company, LLC	18.00%	62/67
		Jeremile Alexander, married, dealing in his	SWN Production Company, LLC	18.00%	62/297
		separate property Nicole S. Bennett Berentz, divorced	SWN Production Company, LLC	18.00%	62/746
		Michelle Bennett	SWN Production Company, LLC	18.00%	62/752
		Christopher Warrick, married, dealing in his separate property	SWN Production Company, LLC	18.00%	62/303
		Shawn Bennett-Price and Russell E. Price, wife and husband	SWN Production Company, LLC	18.00%	62/186
		Kevin Lowell Bennett, single	SWN Production Company, LLC	18.00%	62/215
		Pamela B. Kimbro, single	SWN Production Company, LLC	18.00%	62/339
		Donna L. Winland, divorced	SWN Production Company, LLC	18.00%	62/128
27)	04-CC75-0017-0000	Debbie Tomes, married, dealing in her separate	SWN Production Company, LLC	16.00%	61/165
28)	04-CC75-0015-0000	property Carl G. Dulaney, Jr., married, dealing in his	SWN Production Company, LLC	17.00%	58/669
201		separate property			
29)	04-CC7S-0024-0000	Brian R. Doak, a single man	SWN Production Company, LLC	15.00%	43/334
30)	04-CC75-0025-0000	Carl G. Dulaney, Jr., married, dealing in his separate property	SWN Production Company, LLC	17.00%	58/669
31)	04-CC75-0027-0000	Carl G. Dulaney, Jr., married, dealing in his	SWN Production Company, LLC	17.00%	58/669
32)	04-CC7S-0015-0000	separate property Robert E. Davis and Sharon E. Davis, husband	SWN Production Company, LLC	17.00%	45/504
		and wife	·····		
33)	04-CC7S-0030-0000	Robert E. Davis and Sharon E. Davis, husband	SWN Production Company, LLC	17.00%	45/504
		and wife			
34)	04-CC7S-0031-0000	Richard E. Kimball, married, dealing in his sole and separate property	SWN Production Company, LLC	18.00%	61/47
		Kenneth L. Kimbəll, married, dealing in his sole	SWN Production Company, LLC	18.00%	61/41
35)	04-CC75-0002-0000	and separate property Mildred M. Richter, a widow	SWN Production Company, LLC	18.00%	62/321
36)	04-CC7S-0033-0000	Kenneth L. Kimball and April L. Kimball	SWN Production Company, LLC	18.00%	61/139

38)	04-CC7-0028-0000	David S. Browning and Lori L. Browning, husband and wife	SWN Production Company, LLC	18.00%	42/559
39)	04-CC7-0027-0000	HFS Limited Liability Company	Chesapeake Appalachia, L.L.C.	18.00%	22/449
			SWN Production Company, LLC		30/480
		SWN Production Co, LLC	Operator Owned Minerals	N/A	396/555
		Valero Ener-Serve, LLC	SWN Production Company, LLC	18.00%	62/225
40)	04-CC7-0031-0001	HFS Limited Liability Company	Chesapeake Appalachia, L.L.C.	18.00%	22/449
		SWN Production Co, LLC	SWN Production Company, LLC Operator Owned Minerals	N/A	30/480 396/555
41)	04-CC7-0031-0002	HFS Limited Liability Company	Chesapeake Appalachia, L.L.C.	18.00%	22/449
		SWN Production Co, LLC	SWN Production Company, LLC Operator Owned Minerals	N/A	30/480 396/555
42)	06-W8-0048-0000	West Virginia State Rail Authority	SWN Production Company, LLC	20.00%	61/788
43)	06-W7-0012-0000	Rebecca Sims-Illig, a/k/a Becky Sims-Illig,	SWN Production Company, LLC	18.00%	58/676
		married, dealing in her separate property Howard Clark Sims, a/k/a Clark Sims, married, dealing in his separate property	SWN Production Company, LLC	18.00%	58/68 3
		Ellen Ann Sims	SWN Production Company, LLC	18.00%	58/690
44)	05-W7-0003-0000	John C. Skerbetz and Elizabeth Cook fka Elizabeth		15.00%	45/125
		Boyer, husband and wife, and April Schill, a married woman dealing in her sole and separate property	,	10.00%	
45)	06-W3-0004-0000	Brownlee Land Ventures, LP	SWN Production Company, LLC	18.00%	52/183
46)	06-W7-0002-0000	Brian Teslovich and Cara C. Davis, husband and wife	SWN Production Company, LLC	16.00%	41/572
47)	06-W7-0021-0000	Rebecca Sims-Illig, a/k/a Becky Sims-Illig, married, dealing in her separate property	SWN Production Company, LLC	18.00%	58/676
		Howard Clark Sims, a/k/a Clark Sims, married, dealing in his separate property	SWN Production Company, LLC	18.00%	58/683
			SWN Production Company, LLC	18.00%	58/690
48)	US ROUTE 22		SWN Production Company, LLC	18.00%	52/183
49)	05-W3F-0047-0000	Cove Presbyterian Church of Weirton, West Virginia, f/k/a Presbyterian Church of Holidays Cove. West Virginia	SWN Production Company, LLC	18.00%	N/R