

west virginia department of environmental protection

Office of Oil and Gas 601 57th Street, S.E. Charleston, WV 25304 (304) 926-0450 fax: (304) 926-0452

Harold D. Ward, Cabinet Secretary www.dep.wv.gov

Monday, May 22, 2023 WELL WORK PERMIT Horizontal 6A / New Drill

SWN PRODUCTION COMPANY, LLC POST OFFICE BOX 12359

SPRING, TX 773914954

Re:

Permit approval for Nick Ballato BRK 8H

47-009-00334-00-00

This well work permit is evidence of permission granted to perform the specified well work at the location described on the attached pages and located on the attached plat, subject to the provisions of Chapter 22 of the West Virginia Code of 1931, as amended, and all rules and regulations promulgated thereunder, and to any additional specific conditions and provisions outlined in the pages attached hereto. Notification shall be given by the operator to the Oil and Gas Inspector at least 24 hours prior to the construction of roads, locations, and/or pits for any permitted work. In addition, the well operator shall notify the same inspector 24 hours before any actual well work is commenced and prior to running and cementing casing. Spills or emergency discharges must be promptly reported by the operator to 1-800-642-3074 and to the Oil and Gas Inspector.

Please be advised that form WR-35, Well Operators Report of Well Work is to be submitted to this office within 90 days of completion of permitted well work, as should form WR-34 Discharge Monitoring Report within 30 days of discharge of pits, if applicable. Failure to abide by all statutory and regulatory provisions governing all duties and operations hereunder may result in suspension or revocation of this permit and, in addition, may result in civil and/or criminal penalties being imposed upon the operators.

Per 35 CSR 4-5.2.g this permit will expire in two (2) years from the issue date unless permitted well work is commenced. If there are any questions, please feel free to contact me at (304) 926-0450.

Operator's Well Number: Nick Ballato BRK 8H

Farm Name: Nicholas & Christopher Ballato

U.S. WELL NUMBER: 47-009-00334-00-00

Horizontal 6A New Drill

Date Issued: 5/22/2023

API Number: <u>4700900334</u>

PERMIT CONDITIONS

West Virginia Code § 22-6A-8(d) allows the Office of Oil and Gas to place specific conditions upon this permit. Permit conditions have the same effect as law. Failure to adhere to the specified permit conditions may result in enforcement action.

CONDITIONS

- 1. This proposed activity may require permit coverage from the United States Army Corps of Engineers (USACE). Through this permit, you are hereby being advised to consult with USACE regarding this proposed activity.
- 2. If the operator encounters an unanticipated void, or an anticipated void at an unanticipated depth, the operator shall notify the inspector within 24 hours. Modifications to the casing program may be necessary to comply with W. Va. Code § 22-6A-5a (12), which requires drilling to a minimum depth of thirty feet below the bottom of the void, and installing a minimum of twenty (20) feet of casing. Under no circumstance should the operator drill more than one hundred (100) feet below the bottom of the void or install less than twenty (20) feet of casing below the bottom of the void.
- 3. When compacting fills, each lift before compaction shall not be more than 12 inches in height, and the moisture content of the fill material shall be within limits as determined by the Standard Proctor Density test of the actual soils used in specific engineered fill, ASTM D698, Standard Test Method for Laboratory Compaction Characteristics of Soil Using Standard Effort, to achieve 95 % compaction of the optimum density. Each lift shall be tested for compaction, with a minimum of two tests per lift per acre of fill. All test results shall be maintained on site and available for review.
- 4. Operator shall install signage per § 22-6A-8g (6) (B) at all source water locations included in their approved water management plan within 24 hours of water management plan activation.
- 5. Oil and gas water supply wells will be registered with the Office of Oil and Gas and all such wells will be constructed and plugged in accordance with the standards of the Bureau for Public Health set forth in its Legislative rule entitled *Water Well Regulations*, 64 C.S.R. 19. Operator is to contact the Bureau of Public Health regarding permit requirements. In lieu of plugging, the operator may transfer the well to the surface owner upon agreement of the parties. All drinking water wells within fifteen hundred feet of the water supply well shall be flow tested by the operator upon request of the drinking well owner prior to operating the water supply well.
- 6. Pursuant to the requirements pertaining to the sampling of domestic water supply wells/springs the operator shall, no later than thirty (30) days after receipt of analytical data provide a written copy to the Chief and any of the users who may have requested such analyses.
- 7. Notification shall be given by the operator to the Oil and Gas Inspector at least 24 hours prior to the construction of roads, locations and/or pits for any permitted work. In addition, the well operator shall notify the same inspector 24 hours before any actual well work is commenced and prior to running and cementing casing. Also, 24 hours prior to the initiation of the completion process the operator shall notify the Chief or his designee.
- 8. During the completion process the operator shall monitor annular pressures and report any anomaly noticed to the chief or his designee immediately.
- 9. If any explosion or other accident causing loss of life or serious personal injury occurs in or about a well or well work on a well, the well operator or its contractor shall give notice, stating the particulars of the explosion or accident, to the oil and gas inspector and the Chief, within 24 hours of said accident.
- 10. During the casing and cementing process, in the event cement does not return to the surface, the oil and gas inspector shall be notified within 24 hours.
- 11. The operator shall provide to the Office of Oil and Gas the dates of each of the following within 30 days of their occurrence: completion of construction of the well pad, commencement of drilling, cessation of drilling, completion of any other permitted well work, and completion of the well. Such notice shall be provided by sending an email to DEPOOGNotify@wv.gov.

OPERATOR WELL NO. Nick Ballato BRK 8H
Well Pad Name: Nick Ballato BRK

STATE OF WEST VIRGINIA DEPARTMENT OF ENVIRONMENTAL PROTECTION, OFFICE OF OIL AND GAS WELL WORK PERMIT APPLICATION

API NO. 4/40/7 0-0 900 334

OPERATOR WELL NO. Nick Ballato BRK 8H

Well Pad Name: Nick Ballato BRK

18)

CASING AND TUBING PROGRAM

TYPE	Size (in)	New or Used	Grade	Weight per ft. (lb/ft)	FOOTAGE: For Drilling (ft)	INTERVALS: Left in Well (ft)	CEMENT: Fill-up (Cu. Ft.)/CTS
Conductor	20"	New	J-55	94#	110'	110' 🗸	CTS
Fresh Water	13 3/8"	New	J-55	54.4#	350'	350'	404 sx/CTS
Coal							
Intermediate	9 5/8"	New	J-55	36#	1371'	1371'	552 sx/CTS
Production	5 1/2"	New	P-110 HP	20#	23916'	23916'	Tail 4381sx/ 100' Inside Intermediate
Tubing						The second secon	
Liners							

TYPE	Size (in)	Wellbore Diameter (in)	Wall Thickness (in)	Burst Pressure (psi)	Anticipated Max. Internal Pressure (psi)	Cement Type	Cement Yield (cu. ft./k)
Conductor	20"	30"	0.25	2120	81	Class A	1.20/30% Excess
Fresh Water	13 3/8"	17.5"	0.380	2730	633	Class A	1.20/30% Excess
Coal							
Intermediate	9 5/8"	12 1/4"	0.352	3520	1768	Class A	1.19/40% Excess
Production	5 1/2"	8 3/4"-8 1/2"	0.361	14360 /	10500	Class A	1.19/5% Excess
Tubing							
Liners					is the second second		

PACKERS

RECEIVED Office of Oil and Gas
MAY 0 5 2023
WV Department of Environmental Protection

Strader Gorver ***** 05/04/2023 WW-6B (10/14) 4700900334

API NO. 47- 009

OPERATOR WELL NO. Nick Ballato BRK 8H

Well Pad Name: Nick Ballato BRK

19) Describe proposed well work, including the drilling and plugging back of any pilot hole:

Drill and stimulate any potential zones between and including the Benson to Marcellus. **If we should encounter a void place basket above and below void area- balance cement to bottom of void and grout from basket to surface or run external casing packer/cementing stage tool above void interval and perform 2 stage cementing operation dependent upon depth of void. Run casing not less than 20' below void nor more than 75' below void. (*If freshwater is encountered deeper than anticipated it must be protected, set casing 50' below and cts.)

20) Describe fracturing/stimulating methods in detail, including anticipated max pressure and max rate:

Well will be perforated within the target formation and stimulated with a slurry of water, sand, and chemical additives at a high rate. This will be performed in stages with the plug and perf method along the wellbore until the entire lateral has been stimulated within the target formation. All stage plugs are then drilled out and the well is flowed back to surface. In some instances, additional toe prep may be performed by pumping additional water in the toe of the well prior to perforating and pumping Stage 1 to ensure that the toe guns/toe sleeves are fully open prior to pumping stage 1. The well is produced through surface facilities consisting of high pressure production unites, horizontal separation units, water and oil storage tanks. Max press and anticipated max rate- 12,500 psi @ 100 barrels a minute.

- 21) Total Area to be disturbed, including roads, stockpile area, pits, etc., (acres): 10.91
- 22) Area to be disturbed for well pad only, less access road (acres): 8.0
- 23) Describe centralizer placement for each casing string:

All casing strings will be ran with a centralizer at a minimum of 1 per every 3 joints of casing.

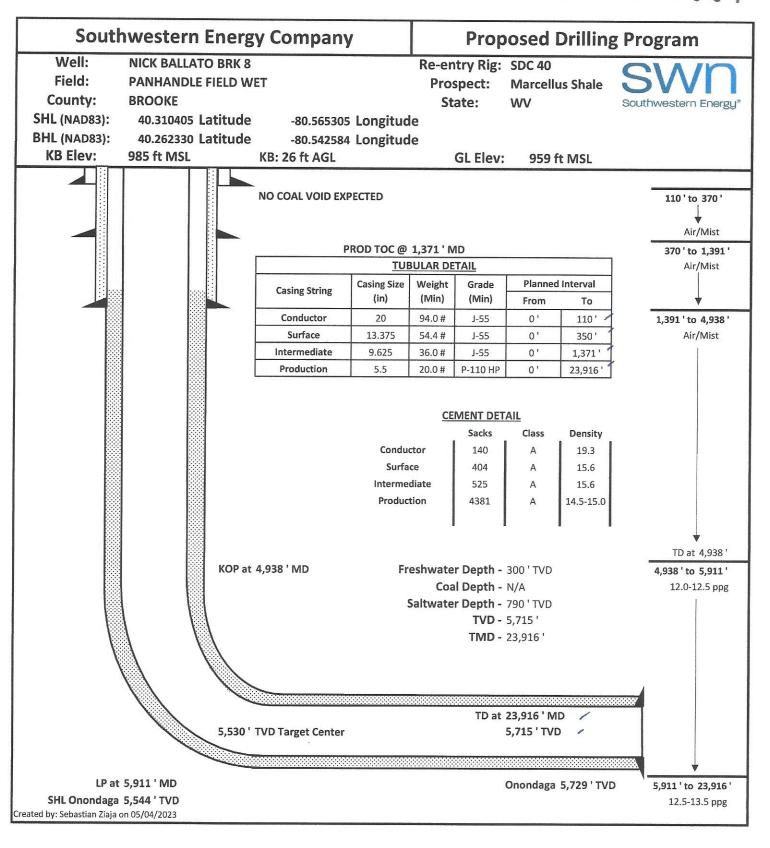
24) Describe all cement additives associated with each cement type:

See Attachment ***

25) Proposed borehole conditioning procedures:

All boreholes will be conditioned with circulation and rotation for a minimum of one bottoms up and continuing until operator is satisfied with borehole conditions.

*Note: Attach additional sheets as needed



Strader Gower 5/04/2023 RECEIVED Office of Oil and Gas

MAY 0 5 2023

WV Department of Environmental Protection WW-9 (4/16)

API Number	47 -	009		-
One	rator's	Well	No.	Nick Ballato BRK 8H

STATE OF WEST VIRGINIA DEPARTMENT OF ENVIRONMENTAL PROTECTION OFFICE OF OIL AND GAS

FLUIDS/ CUTTINGS DISPOSAL & RECLAMATION PLAN

Operator Name SWN Production Co., LLC	OP Code 494512924
	Quadrangle Steubenville East
Do you anticipate using more than 5,000 bbls of water to co	omplete the proposed well work? Yes V No
Will a pit be used? Yes No _✓	
If so, please describe anticipated pit waste:	
Will a synthetic liner be used in the pit? Yes	No / If so, what ml.?
Proposed Disposal Method For Treated Pit Waster	3:
Land Application Underground Injection (UIC Per Reuse (at API Number At the nex Off Site Disposal (Supply form Other (Explain recovery and sol	WW-9 for disposal location)
Will closed loop system be used? If so, describe: Yes-Se	e Attachment 3A
Drilling medium anticipated for this well (vertical and hori:	zontal)? Air, freshwater, oil based, etc. Air drill to KOP, fluid drill with SOBM from KOP to TD
-If oil based, what type? Synthetic, petroleum, etc	Synthetic Oil Base
Additives to be used in drilling medium? Attachment 3B	
Drill cuttings disposal method? Leave in pit, landfill, remo	ved offsite, etc. landfill
-If left in pit and plan to solidify what medium wil	l be used? (cement, lime, sawdust)
Apex Sanitary Landtill Ub-U8438, Brooke Co Permittee shall provide written notice to the Office of Oil a	SWF-1032, Short Creek SWF-1034, Carbon Limestone MSWL018781, Wetzel County 1021 SVVF-1U13, FMS 353100 Ind Gas of any load of drill cuttings or associated waste rejected at any ided within 24 hours of rejection and the permittee shall also disclose
on August 1, 2005, by the Office of Oil and Gas of the West provisions of the permit are enforceable by law. Violation law or regulation can lead to enforcement action. I certify under penalty of law that I have person application form and all attachments thereto and that, but the second	and conditions of the GENERAL WATER POLLUTION PERMIT issued at Virginia Department of Environmental Protection. I understand that the ins of any term or condition of the general permit and/or other applicable nally examined and am familiar with the information submitted on this based on my inquiry of those individuals immediately responsible for is true, accurate, and complete. I am aware that there are significant assibility of fine or imprisonment.
Subscribed and sworn before me this 13 day o	220 CEIVED SERVED
Jeanetom Guttle	Notary Puglific 1 8 2023 ≤ 2@ 월 ∃
My commission expires /0/01/20	WV Department of 53.25 Environmental Protection 2 Environmental Protection 2 Environmental 05/26/2023

Operator's Well No. Nick Ballato BRK 8H

Proposed Revegetation Treatment: Acres Disturbed 10.91	Prevegetation pH
Lime as determined by pH test min.2 Tons/acre or to correct to	
Fertilizer type 10-20-20	
Fertilizer amount 600/500	lbs/acre
Hoy/Strow	v/acre
<u>s</u>	ed Mixtures
Temporary	Permanent
Seed Type Ibs/acre Attachment 3B	Seed Type lbs/acre
Maps(s) of road, location, pit and proposed area for land approvided). If water from the pit will be land applied, include creage, of the land application area.	cation (unless engineered plans including this info have been limensions (L \times W \times D) of the pit, and dimensions (L \times W), and area in
Maps(s) of road, location, pit and proposed area for land approvided). If water from the pit will be land applied, include creage, of the land application area. hotocopied section of involved 7.5' topographic sheet. lan Approved by:	imensions (L x W x D) of the pit, and dimensions (L x W), and area in
Maps(s) of road, location, pit and proposed area for land approvided). If water from the pit will be land applied, include creage, of the land application area. Photocopied section of involved 7.5' topographic sheet.	imensions (L x W x D) of the pit, and dimensions (L x W), and area in
Maps(s) of road, location, pit and proposed area for land approvided). If water from the pit will be land applied, include creage, of the land application area. Photocopied section of involved 7.5' topographic sheet.	imensions (L x W x D) of the pit, and dimensions (L x W), and area in
Maps(s) of road, location, pit and proposed area for land approvided). If water from the pit will be land applied, include creage, of the land application area. hotocopied section of involved 7.5' topographic sheet.	imensions (L x W x D) of the pit, and dimensions (L x W), and area in
Maps(s) of road, location, pit and proposed area for land approvided). If water from the pit will be land applied, include creage, of the land application area. hotocopied section of involved 7.5' topographic sheet.	imensions (L x W x D) of the pit, and dimensions (L x W), and area in
Maps(s) of road, location, pit and proposed area for land approvided). If water from the pit will be land applied, include creage, of the land application area. Photocopied section of involved 7.5' topographic sheet.	imensions (L x W x D) of the pit, and dimensions (L x W), and area in
rovided). If water from the pit will be land applied, include creage, of the land application area. Photocopied section of involved 7.5' topographic sheet.	imensions (L x W x D) of the pit, and dimensions (L x W), and area in
Maps(s) of road, location, pit and proposed area for land approvided). If water from the pit will be land applied, include creage, of the land application area. Photocopied section of involved 7.5' topographic sheet.	imensions (L x W x D) of the pit, and dimensions (L x W), and area in
Maps(s) of road, location, pit and proposed area for land approvided). If water from the pit will be land applied, include creage, of the land application area. Thotocopied section of involved 7.5' topographic sheet. Jan Approved by: Comments: Coil & Gas Inspector	Date:
Maps(s) of road, location, pit and proposed area for land approvided). If water from the pit will be land applied, include creage, of the land application area. Photocopied section of involved 7.5' topographic sheet. Plan Approved by: Comments: Comments: Comments:	Date:

MARCELLUS WELL DRILLING PROCEDURES AND WELL SITE SAFETY PLAN



SWN Production Company, LLC 1300 Fort Pierpont Drive, Suite 201 Morgantown, West Virginia 26508

API NO. 47-XXX-XXXXX
WELL NAME: Nick Ballato BRK 8H
Steubenville East QUAD
Cross Creek DISTRICT
Brooke COUNTY, WEST VIRGINIA

Submitted by:	
Name: Brittany Woody Suttany Woody	Date: <u>8/31/2022</u>
Title: Senior Regulatory Analyst	SWN Production Co., LLC
Approved by:	
Name The Cown STRADLA COURT	Date: 9-15-2022
Title: Oil das Inspector.	
Approved by:	
Name:	Date:
Title:	

SWN PRODUCTION COMPANY, LLC - CONFIDENTIAL

COMPLETION ID 2501166420

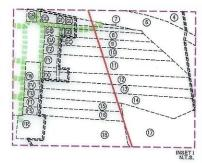
SURFACE

80°32'30"

2000' SCALE) LONGITUDE:

COMPLETION ID 2501166420 PAD ID 3001155543 8526

SURFACE HOL



34

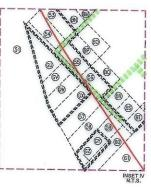
35

TAYLOR LESTER G

TAYLOR LESTER G SR (JWTWS) NANCY







	WELL BORE TABLE FOR SURFACE/ROYALTY OWNERS		TRACT	SURFACE OWNER	TAX PARCEL
TRACT	SURFACE OWNER (S) / ROYALTY OWNER (R)	TAX PARCEL	36	GRIFFITH ROBERT ALLEN	4-CC23-101
1	BALLATO NICK & CHRISTOPHER	4-CC19-102	37	FERGUSON JENNIFER & JESSICA	4-CC23-100
TRACT	SURFACE OWNER	TAX PARCEL	38	HUBBARD SAMUEL	4-CC23-86
2	FURDA MARLENE & BULLOCK JAMES & MARK	4-C19K-3	39	BEIHL ELWOOD F JR & PATRICIA J (SURV)	4-CC23-97
3	KIDWELL GEORGE SEBECK STEVE ETAL	4-C19K-52	40	BLUE DEVIL CABLE TV INC	4-CC23-96
4	KIDWELL GEORGE STEVE SEBECK ETAL	4-C19K-51	41	WATSON WILLIAM E & MARA L	4-CC23-95
5	RAGAN MICHAEL	4-C19K-50	42	STATE OF WEST VIRGINIA, DIVISION OF HIGHWAYS	RABBIT HILL
6	NORFOLK & WESTERN RAILWAY CO	4-C19K-18	43		ROAD
7	DOUGLAS LARRY & DEBBIE	4-C19K-45	44 .	MCDONOUGH JEFFREY R; CHARLOTTE D	4-CC23-91
8	DOUGLAS GEORGE L;SAMUEL; WALKER MARGARET ANN	4-C19K-44	44	COOPER MARK H	4-CC23-92
9	MILLER JERRY J & JESSICA R (SURV)	4-C19K-43	45	STATE OF WEST VIRGINIA, DIVISION OF HIGHWAYS	WASHINGTO PIKE
10	SHIMKO JOHN M JR	4-C19K-42	46	TAYLOR JEFFREY STEPHEN & TASHA M (SURVIVORSHIP)	3-B23R-66
11	GASCHLER ROBERT	4-C19P-41	47	YOUNG REBECCA	3-B23R-67
12	KAUFFMAN JUSTIN W	4-C19P-43	48	GRIFFITH ROBERT ALLEN (LIFE ESTATE- MARY GRIFFITH)	3-B23R-73
13	DELATORE WILLIAM LINCOLN & DENISE LYNN ET AL	4-C19P-44	49	HADDON ROBIN	3-B23R-72
14	SHIMKO LORI A & JOHN (JTWS) L EST EST)MCLAIN PATRICIIA A	4-C19P-45	50	DEGARMO ADAM C DARCEY N DEGARMO JTWS	3-B23R-71
15	PEPE TODD A;MITCHELL MICHELE R (LE-FRANCES D PEPE	4-C19P-46	- 51	BUCY CARMELLA RITA	3-B28-50
16	NELSON MARILYN L	4-C19P-46 4-C19P-47	52	HENSLER WILLIAM MATHIAS	3-B23S-4.2
17	PITTSBURGH & W VA RAILWAY CO		53	MAYNARD CONNIE L	3-B28D-5
18	CHERIPKO HELEN & ELAINE MARCUM JTWS	4-CC19-191	54	SIMALA MARK & JOANN (SURV)	3-B28D-6
19	CLARK TODD	4-C19P-48	- 55	DAWSON BRYAN A	3-B28D-19
20	BOYD CHARLES A; MCFADDEN JANICE L (SURV)	4-CC23-51.23	56	QUATTROCHI AIMEE & CORY WILLIAMS JTWS	3-B28D-36
21	HART TED JR & RUTH B	4-CC23-52	57	GERRARD RUSSELL W	3-B28D-11
22	BOYCE LEONARD CRAIG & KAREN MARIE (SURV)	4-CC23-51.4	58	IREY JOHN J	3-B28D-12
23	HILT JAMES FREDERICK & MABEL IRENE	4-CC23-63	- 59	HILT WAYNE E & GARNET	3-B28D-13
24	BRAHO JOSEPH M & MCGOWAN KATELYN N (JTWS)	4-CC23-64	60	HILT WAYNE & GARNETT	3-B28D-14.1
25		4-CC23-66	61	WILSON LORI K	3-B28D-15
26	BOTTORF RONALD C III & KRISTEN R (JTWS)	4-CC23-68	62	FOLK ROBERT F	3-B28D-44
-	MEANS DELLA A	4-CC23-69.1	63	CAMPBELL KURT E & NANCY (SURV)	3-B28D-45
27	WIGAL VICTOR M; RENSI MARY L (SURV)	4-CC23-70	64	BENSON ANTHONY	3-B28-51
28	WIGAL VICTOR M; RENSI MARY L (SURV)	4-CC23-72	65	STATE OF WEST VIRGINIA, DIVISION OF HIGHWAYS	PIERCE RUN
29	NORTHVIEW PROPERTIES LLC	4-CC23-114	66		HOLLOW ROA
30	NORTHVIEW PROPERTIES LLC	4-CC23-113	66	PARK & RECREATION COMMISION	3-B28-66
31	LEWIS GERALD TOD LEWIS SANDRA (JTWS)	4-CC23-106	67	PARK & RECREATION COMMISSION	3-B28-65
32	LEWIS GERALD TOD LEWIS SANDRA (JTWS)	4-CC23-105	1		

05/26/2023

REVISIONS: 47069 00 334	COMPANY:	SWN Production Company, LLC	,	SWN Rt V+° Production Company TM
	OPERATOR'S WELL #:	NICK BALLAT 8H	O BRK	DATE: 04-12-2023 API NO: 47-009-XXXXX DRAWN BY:Z. WOOD
	DISTRICT: CROSS CREEK	COUNTY: BROOKE	STATE: WV	SCALE: N/A DRAWING NO:2017-343 WELL LOCATION PLAT

4-CC23-103

4-CC23-102

	ADJOINING OWNERS TABLE			ADJOINING OWNERS TABLE		
TRACT	SURFACE OWNER	TAX PARCEL	TRACT	SURFACE OWNER	TAX PARCEL	
Α	BALLATO NICHOLAS & CHRISTOPHER	4-CC19-192	AR	HENRY JOHN L & BERNICE J (SURV)	4-CC23-331.:	
В	GOURLEY GERALD E	4-CC19-103	AS	NICHOLSON RALPH & PATRICIA (SURVIVOR)	4-CC23-331	
С	GOURLEY GERALD E	4-C19K-57	AT	STANLEY TIMOTHY J & CASEY L (SURV)	4-CC23-335	
D	MARCUM HATTIE	4-C19K-54	AU	MCGOWAN CLARENCE L & KATHERINE A (SURV)	4-CC23-335.:	
E	BALLATO NICK & CHRISTOPHER	4-CC19-102	AV	HADDON ROBIN	3-B23R-74	
F	OSETEK JOSEPH	4-C19K-53	AW	LONG DIANE E	3-B23S-4	
G	NORFOLK & WESTERN RR	4-CC19-105	AX	HENSLER GERALD L	3-B23S-4.3	
Н	NORFOLK & WESTERN RR	4-CC19-105	AY	HENSLER GERALD L & WINIFRED J	3-B23S-1	
1	NICKOLES CAROL L	4-CC19-129	AZ	HENSLER WM M & MARGARET R	3-B23S-2	
J	PITTSBURGH & WV RAILROAD	4-CC19-134	BA	HENSLER WM M & MARGARET R	3-B23S-3	
К	MARINO WILLIAM & MILDRED T	4-CC19-190	BB	EDWARDS MATTHEW H	3-B23S-4.1	
L	COOK FAMILY REVOCABLE TRUST 4/20/17, MALSON SUSAN A	4-CC23-322	BC	PARR BRUCE	3-B23S-7	
M	BURCH AMY J		BD	PEHANICH DIANNA L	3-B23S-8	
N	HENTHORN WILLIAM E	4-CC23-67 4-CC23-71	BE	PEHANICH DIANA L	3-B23S-9	
0	HENTHORN WILLIAM E		BF	PEHANICH DIANA L	3-B23S-10	
P	WILLEY LYLE WILLIAM & GAIL LYNN HANES	4-CC23-69	BG	BATTISTA JULIE M RODGERS	3-B23S-10.1	
Q	WILLEY GAIL LYNN	4-CC23-73	ВН	CONAWAY MICHAEL B & LISA A (SURV)	3-B23S-11	
R	PHILLIPS KEVIN CHARLES & HEATHER LEE (SURV)	4-CC23-74	ВІ	CONAWAY MICHAEL B & LISA A (SURV)	3-B23S-12	
S	SPERLAZZA MARVIN P & LYNN A (SURV)	4-CC23-74.1	ВЈ	CONAWAY MICHAEL & LISA (SURV)	3-B23S-13	
Т	NORTHVIEW PROPERTIES LLC	4-CC23-76	ВК	FADSE PATRICIA	3-B28D-1	
U	HAUGHT JOSEPH B & LISA ANN (SURVIVORSHIP)	4-CC23-78.1	BL	FADSE PATRICIA & RICHARD VINCENT (JTWS)	3-B28D-2	
V	SCHWERTFEGER NORMAN	4-CC23-79	ВМ	MONTELIONE DAVID K & AUTUMM. (JTWS)	3-B28D-3	
w	CORE 24 INC	4-CC23-80	BN	MONTELIONE DAVID K & AUTUM M (JTWS)	3-B28D-4	
X	MEADE STEPHEN M & JACKIE D	4-CC23-81	ВО	LISH GARY W JR & JOILENE M (SURV)	3-B28D-21	
Y	PATTERSON JAMES R	4-CC23-83	ВР	DAWSON BRYAN A	3-B28D-20	
Z	PATTERSON JAMES R	4-CC23-84	BQ	LAURI JOSEPH M	3-B28D-35	
AA	CORWIN BRIAN	4-CC23-85	BR	KEISTER BETTY JOE	3-B28D-18	
AB	HUBBARD SAMUEL	4-CC23-78	BS	DEGARMO PATRICK ALAN	3-B28D-17	
AC	BANNEN JOHN J	4-CC23-318	ВТ	BEAR TRAK PROPERTIES LLC	3-B28D-16	
AD	THOMPSON DEBRA J	4-CC23-317	BU	BERNARDINI ROBERT A & GINA M (SURV)	3-B28D-39	
	SILVER CHARLES;HALSTEAD DONNA LIVINGOOD	4-CC23-319	BV	CARROLL LAWRENCE & DONNA (SURV	3-B28D-40	
AE	SHERRY (1/3)	4-CC23-327	BW	WILSON LORI K	3-B28D-41	
AF	YOST CLARA E	4-CC23-328	BX	WILSON LORI K	3-B28D-43	
AG	LYKE EUGENE F II	4-CC23-329.1	BY	VIDERMAN GEORGE & KAREN (SURV)	3-B28D-46	
АН	FERGUSON JENNIFER & JESSICA	4-CC23-100	BZ	CAMPBELL KURT E & NANCY A (LE-WILLIAM T&NOLA R		
Al	HUBBARD SAMUEL H & SHELBA J (SURV)	4-CC23-88	DZ	CAMPBELL)	3-B28D-45.1	
AJ	FELL HOWARD F	4-CC23-87	CA	VIDERMAN GEORGE & KAREN (SURV)	3-B28D-47	
AK	ROBINSON ROBERT A & JACLYN J (SURV)	4-CC23-86.1	СВ	POTTER ELIZABETH ANN	3-B28D-65	
AL	HUBBARD SAMUEL H & SHELBA J (JTWS)	4-CC23-86.2	СС	POTTER ELIZABETH A	3-B28D-64	
AM	ROBINSON ROBERT A & JACLYN JO (SURV)	4-CC23-99	CD	MILLER SMILEY R MILLER JENNY L (JTWS)	3-B28D-63	
AN	ROBINSON ROBERT A & JACLYN JO (SURVIVOR)	4-CC23-98	CE	FRANKLIN CEMETERY ASSOCIATION TRUSTEES	3-B28D-66	
AO	MCDONOUGH JEFFREY R ROTHWELL CHARLOTTE D	4-CC23-89	CF	FRANKLIN METHODIST CHURCH	4-CC28-10	
	(SURV)	. 5525 65	CG	MOORE MICHAEL A II & MOORE KIMBERLYL (JTWS)	4-CC28-11	
AP	MCDONOUGH JEFFREY R ROTHWELL CHARLOTTE D (SURV)	4-CC23-90	СН	BERDINE FLOYD I (TOD)	4-CC29-1	
AQ	LYKE ANNABELLE	4-CC23-330				

REVISIONS: 47 009 00 334	COMPANY:	SWN Production Company, LLC	,	SWN A V ** Production Company TM
	OPERATOR'S WELL #:	NICK BALLATO BRK 8H		DATE: 04-12-2023 API NO: 47-009-XXXXX DRAWN BY:Z. WOOD
	DISTRICT: CROSS CREEK	COUNTY: BROOKE	STATE: WV	SCALE: N/A DRAWING NO:2017-343 WELL LOCATION PLAT

TRACT	SURFACE OWNER	TANA			
CI		TAX PARCEL	TRACT	SURFACE OWNER	TAX PARCE
CJ	DEGARMO MARY K HERVEY	3-B29-1	DX	MARKS EDWARD ROBERT JR	4-CC23-309
3200 T	THE BROOKE COUNTY PARK & RECREATION	3-B29-2	DY	MARKS EDWARD R JR	4-CC23-305
CK	BOARD OF EDUCATION - BROOKE COUNTY	4-CC29-3	DZ	CALVARESE MARINO & GRACE (SURV)	4-CC23-306
CL	RALSTON CHARLES L & SANDRA	4-CC29-4	EA	CALVARESE MARINO & GRACE (SURV)	4-CC23-307
СМ	RALSTON CHARLES L & SANDRA	4-CC29-5	EB	SMITH SHARON M	4-CC23-300
CN	FERGUSON JASON G	4-CC29-76	EC	BELL CHARLES W & BARBARA (SURV)	4-CC23-299
СО	FREE METHODIST CHURCH	3-B29-4	ED	DUDA MICHAEL G & DEBORAH L (SURV)	4-CC23-298
СР	POTTER JAY M II; JOHN PAUL; SAUVE' PENNY POTTER	3-B29E-1	EE	BUCK PAUL J & GLORIA J	4-CC23-289
CQ	RADVANSKY JOHN GABRIEL	3-B29J-7	EF	BROZSTEK TODD A & KELLY R (SURV)	4-CC23-287
CR	COPERICH RICHARD M & BELINDA A (JTWS)	3-B29J-24	EG	MYERS GREGORY A & FRANCES A (JTWS) TOD	4-CC23-288
CS	COPERICH RICHARD M & BELINDA A (JTWS)	3-B29J-25	EH	HENTHORN WILLIAM E	4-CC23-51.2
СТ	PARK & RCREATION COMMISSION	3-B29-14	EI	LUNSFORD JAMES	4-CC23-51.1
CU	PARK & RECREATION COMMISSION	3-B28-61	EJ	WILLIS DONNA L	4-CC23-425
CV	BROOKE COUNTY PARK ASSOCIATION	3-B28-60	EK	WILLIS DONNA L	4-CC23-424
CW	STARVAGGI INDUSTRIES INC	3-B28-63	EL	HENTHORN WILLIAM E	4-CC23-51.1
CX	BROOKE COUNTY PARK COMMISSION	3-B28-64	EM	LAZEAR LEONARD & JOAN L	4-CC23-109
CY	KNORR BERNARD JOHN III (L EST) KNORR BERNARD J JR	3-B28-57.1	EN	SMITH DONNA L	4-CC23-108
CZ	% RUBY F	3-028-37.1	EO	FILLINGER PAUL E & MARY M	4-CC23-107
	HANCHER ERIC DAVID	3-B28-57	EP	FILLINGER PAUL E & MARY M	4-CC23-110
)A	EATON JANICE	3-B28-56	EQ	NORTHVIEW PROPERTIES LLC	4-CC23-112
OB	SCHUPBACH CHARLES EDWARD & ELSIE HELEN (SURV)	3-B28-55	ER	NORTHVIEW PROPERTIES LLC	4-CC23-111
OC .	HANCHER ERIC; GLASURE CHARLOTTE (SURV)	3-B28-54	ES	HENTHORN WILLIAM E	4-CC23-115
DD	COEN CORINNA A	3-B28-53	ET	HENTHORN WILLIAM E	4-CC23-71
DE	MALONEY MARY ALICE	3-B28-52	EU	HELT JOHN M JR	4-CC23-116
OF .	HERVEY JAMES ROBERT & KAREN L (SURV)	3-B28B-46	EV	SMITH JOYCE A	4-CC23-65
OG	HERVEY JAMES ROBERT & KAREN L	3-B28-49	EW	HELT JOHN M JR	4-CC23-117
DH	HERVEY III WILLIAM JUDSON & THERESA J (SURV)	3-B23R-62.3	EX	SCHEY JONATHAN & AMANDA JTWS	4-CC23-118
DI	SWN PRODUCTION COMPANY LLC	3-B23R-70	EY	TAYLOR JAY;COEN CATHY (LE ROBERT G TAYLOR)_	4-CC23-119
D)	RAGER RALPH B JR & TERRI (SURV)	3-B23R-69	EZ	PARSONS BOBBIE JO MILLER (LE) CHRISTINE MILLER	4-CC23-120
K	LIGHTNER VICKI LYNN	3-B23R-70.1	FA	DEWITT LEONARD E III & BRENDA	4-CC23-121
DL	REES SHAWN P & CHRISSY M	3-B23R-68	FB	LEMASTERS LEMOIN A & CHARLENE L	4-CC23-122
M	GALLAGHER SCOTT E & KAREN J (SURV)	3-B23R-65	FC	LEMASTERS LEMOIN A & CHARLENE L	4-CC23-123
N	HERVEY WILLIAM JUDSON III & THERESA (SURV)	3-B23R-64	FD	HANES RANDY M	4-CC23-75
0	HERVEY WILLIAM JUDSON III & THERESA J (SURV)	3-B23R-63	FE	HANES RANDY M	4-CC23-61
)P	HERVEY WILLIAM JUDSON 1/5 ROBERT 3/5 &MARY	3-B23R-62	FF	RYAN TIMOTHY ALAN	4-CC23-60
Q	KATHERINE 1/5	***************************************	FG	RYAN TIMOTHY ALAN	4-CC23-59
	COOPER MARK H	4-CC23-94	FH	NELSON FRANK LEE & CATHY ROSE (SURV)	4-CC23-58
R	HERVEY RUSSELL C & LISA K (SURV	3-B23R-62.1	FI	HART TED L JR & RUTH B (SURV)	4-CC23-56
S	HERVEY RUSSELL D & LISA K (SURV)	3-B23R-61.1	FJ	BOYD CHARLES A; MCFADDEN JANICE L (SURV)	4-CC23-53
T	HERVEY MARY KAY	3-B23R-61	FK	MILLER GAREY C	4-CC23-54
U	LISH PAUL & PATRICIA ANN	3-B23R-57	FL	KOETSCH WILLIAM F	4-CC23-55
V	WHITE ROBERT A & NANCY (SURV)	3-B23R-55	FM	BASSETT JOHN K SR & MARSHA L (SURV)	4-CC23-45
W	HARVEY PATRICK J & VIVIAN	4-CC23-316	FN	BASSETT JOHN K SR & MARSHA L (SURV)	4-CC23-44
			FO	MCGOWAN LARRY E & BEULAH E	

REVISIONS: 4700900334	COMPANY:	SWN Production Company, LLC		SVN R*-V** Production Company™
	OPERATOR'S WELL #:	NICK BALL 8F		DATE: 04-12-2023 API NO: 47-009-XXXXX DRAWN BY:Z. WOOD
	DISTRICT: CROSS CREEK	COUNTY: BROOKE	STATE: WV	SCALE: N/A DRAWING NO:2017-343 WELL LOCATION PLAT

COMPLETION ID 2501166420 PAD ID 3001155543

		TAX PARCEL
FP	MCGOWAN LARRY E & BEULAH E	4-C19P-49
FQ	AURSULESEI DRAGOS & ASHLEY (JTWS)	4-C19P-34
FR	CHERIPKO HELEN & ELAINE MARCUM JTWS	4-C19P-35
FS	NELSON JAMES G & MARILYN L	4-C19P-36
FT	PEPE TODD A;MITCHELL MICHELE R (LE- FRANCES D PEPE)	4-C19P-37
FU	SHIMKO LORI A & JOHN (JTWS)	4-C19P-38
FV	DELATORE WILLIAM LINCOLN & DENISE LYNN	4-C19P-39
FW	SHORTS SANDRA R & JAMES SR (JTWS)	4-C19P-40
FX	RAGAN MICHAEL M & BRENDA A	4-C19P-42
FY	RAGAN MICHAEL M & BRENDA A	4-C19P-41
FZ	SHIMKO JOHN M JR	4-C19K-39
GA	MILLER JERRY J & JESSICA R (SURV)	4-C19K-38
GB	AYERS SHIRLEY L	4-C19K-37
GC	AYERS SHIRLEY	4-C19K-40
GD	DOUGLAS GEORGE;SAMUEL; WALKER MARGARET ANN CASE	4-C19K-41
GE	DOUGLAS GEORGE L; SAMUEL; CASE MARGARET ANN	4-C19K-46
GF	MILLER ALLISON & ZACHARY FADSE JTWS	4-C19K-47
GG	TAYLOR SUSAN	4-C19K-48
GH	UNKNOWN OWNER	4-C19K-12
GI	RAGAN MAXINE	4-C19K-9
GJ	KIDWELL GEORGE SEBECK STEVE ETAL	4-C19K-8
GK	MCCOY PHILLIP & LUCY (SURV)	4-C19K-7
GL	HUFF THERESA A	4-C19K-6
GM	HUFF THERESA A	4-C19K-4
GN	FURDA MARLENE D & GREG A	4-C19K-2
GO	FERDA MARLENE ETAL EACH@1/3	4-C19K-1
GP	RIDGETOP APPALACHIA,LLC	4-CC19-100
GQ	FERDA MARLENE ETAL EACH @ 13	4-CC19-99
GR	FERDA MARLENE ETAL EACH @ 1/3	4-CC19-97
GS	WILLEY MELINDA	4-CC23-51.24
GT	COOPER MARK H	4-CC23-93
GU	STEWART DOUGLAS; STEWART JENNIFER	3-B28D-7
GV	STEWART DOUGLAS; STEWART JENNIFER (JTWS)	3-B28D-8
SW	BENNETT GLENN R & CORA B	3-B28D-9
GX	BENNETT GLENN R & CORA B	3-B28D-10
GY	BROOKE COUNTY PUBLIC SERVICE DISTRICT	3-B28D-13.1
GZ	BROOKE COUNTY PUBLIC SERVICE DISTRICT	3-B28D-14

REVISIONS: 97009 60334	COMPANY:	SWN Production Company, LLC		SWN A V+ O
1.5	OPERATOR'S WELL #:	NICK BALLAT 8H	O BRK	DATE: 04-12-2023 API NO: 47-009-XXXXX DRAWN BY:Z. WOOD
	DISTRICT: CROSS CREEK	COUNTY: BROOKE	STATE: WV	SCALE: N/A DRAWING NO:2017-343 WELL LOCATION PLAT
				COMPLETION ID 250116642 PAD ID 300115554

WW-6A1 (5/13) Operator's Well No. NICK BALLATO BRK 8H

INFORMATION SUPPLIED UNDER WEST VIRGINIA CODE Chapter 22, Article 6A, Section 5(a)(5) IN LIEU OF FILING LEASE(S) AND OTHER CONTINUING CONTRACT(S)

Under the oath required to make the verification on page 1 of this Notice and Application, I depose and say that I am the person who signed the Notice and Application for the Applicant, and that –

- (1) the tract of land is the same tract described in this Application, partly or wholly depicted in the accompanying plat, and described in the Construction and Reclamation Plan;
- (2) the parties and recordation data (if recorded) for lease(s) or other continuing contract(s) by which the Applicant claims the right to extract, produce or market the oil or gas are as follows:

Lease Name or Number

Grantor, Lessor, etc.

Grantee, Lessee, etc.

Royalty

Book/Page

See Exhibit "A"

*Co-tenancy utilization - At least 75% of the royalty owners have consented to the lawful use or development of the oil or natural gas mineral property on the tract. The interests of the remaining co-tenants will be secured pursuant to the Co-tenancy Modernization and Majority Protection Act.

Acknowledgement of Possible Permitting/Approval In Addition to the Office of Oil and Gas

The permit applicant for the proposed well work addressed in this application hereby acknowledges the possibility of the need for permits and/or approvals from local, state, or federal entities in addition to the DEP, Office of Oil and Gas, including but not limited to the following:

- WV Division of Water and Waste Management
- WV Division of Natural Resources WV Division of Highways
- U.S. Army Corps of Engineers
- U.S. Fish and Wildlife Service
- County Floodplain Coordinator

The applicant further acknowledges that any Office of Oil and Gas permit in no way overrides, replaces, or nullifies the need for other permits/approvals that may be necessary and further affirms that all needed permits/approvals should be acquired from the appropriate authority before the affected activity is initiated.

Well Operator: SWN PRODUCTION COMPANY, LLC

By:

Its:

Cooper Farish, Staff Landman

Page 1 of __9__

#	ТМР	LESSOR	LESSEE	ROYALTY	BK/PG	Interest Not Leased by SW Production Company, LL
1)	4-CC19-102	Nicholas Jay Ballato, single, and Christopher A. Ballato and Ruth V. Ballato, husband and wife Nicholas Jay Ballato, single, and Christopher A. Ballato	Great Lakes Energy Partners, LLC SWN Production Company, LLC	14.00%	LB 9/720 LB 30/557	0.0000%
		and Ruth V. Ballato, husband and wife Marlene D. Furda, married, dealing in her separate	Great Lakes Energy Partners, LLC SWN Production Company, LLC	14.00%	LB 9/720 LB 30/557	
		property James L. Bullock, married, dealing in his separate	SWN Production Company, LLC	18.00%	LB 61/103	0.0000%
2)	4-C19K-3	property Mark E. Bullock, married, dealing in his separate	SWN Production Company, LLC	18.00%	LB 61/589	
		property Royalty Owner	SWN Production Company, LLC UNLEASED	18.00%	LB 61/554	
				N/A	N/A	1.3889%
		David Greenberg and Ruth Greenberg, husband and wife Samuel Greenberg and Beverly Greenberg		16.00%	LB 45/83	
		Theodore Rudolph and Ethel L. Rudolph, husband and	SWN Production Company, LLC	16.00%	LB 44/191	
		wife Helen M. Greenberg, a widow	SWN Production Company, LLC	16.00%	LB 44/201	
		Judi L. Smithco and Jeffrey Smithco, wife and husband	SWN Production Company, LLC	18.00%	LB 53/65	
			SWN Production Company, LLC	18.00%	LB 53/208	
		Joshua Krinock and Taylor L. Roberts, husband and wife	SWN Production Company, LLC	18.00%	LB 54/122	
		Stephanie Randell and Richard Randell, wife and husband	SWN Production Company, LLC	18.00%	LB 53/793	
3)	4-C19K-52	Blake Randell, a single man	SWN Production Company, LLC	18.00%	LB 54/1	
		Honore S. Galli & Robert D. Galli, wife and husband	SWN Production Company, LLC	18.00%	LB 54/90	
		Patricia A. Nutz and Michael A. Nutz Jr., wife and husband	SWN Production Company, LLC	18.00%	LB 54/169	
		John Murski and Julie A. Murski, husband and wife	SWN Production Company, LLC	18.00%	LB 54/317	
		Robert J. Greenberg and Laura Greenberg	SWN Production Company, LLC	18.00%	LB 55/97	
		SWN ProductionCompany, LLC SWN ProductionCompany, LLC	Operator Owned Minerals		DB 397/707	
		SWN ProductionCompany, LLC	Operator Owned Minerals Operator Owned Minerals		DB 397/673 DB 397/690	
		SWN ProductionCompany, LLC SWN ProductionCompany, LLC	Operator Owned Minerals		DB 411/669	
		SWN ProductionCompany, LLC	Operator Owned Minerals Operator Owned Minerals		DB 411/360 DB 411/363	
		Royalty Owner	UNLEASED	N/A	N/A	1.3889%
		David Greenberg and Ruth Greenberg, husband and wife	SWN Production Company, LLC	16.00%	LB 45/83	
		Samuel Greenberg and Beverly Greenberg Theodore Rudolph and Ethel L. Rudolph, husband and	SWN Production Company, LLC	16.00%	LB 44/191	
		wife	SWN Production Company, LLC	16.00%	LB 44/201	
		Helen M. Greenberg, a widow	SWN Production Company, LLC	18.00%	LB 53/65	
		Judi L. Smithco and Jeffrey Smithco, wife and husband	SWN Production Company, LLC	18.00%	LB 53/208	
		Joshua Krinock and Taylor L. Roberts, husband and wife Stephanie Randell and Richard Randell, wife and	SWN Production Company, LLC	18.00%	LB 54/122	
		husband	SWN Production Company, LLC	18.00%	LB 53/793	
4)	4-C19K-51		SWN Production Company, LLC	18.00%	LB 54/1	
			SWN Production Company, LLC	18.00%	LB 54/90	
		Patricia A. Nutz and Michael A. Nutz Jr., wife and husband	SWN Production Company, LLC	18.00%	LB 54/169	
		John Murski and Julie A. Murski, husband and wife	SWN Production Company, LLC	18.00%	LB 54/317	
			SWN Production Company, LLC	18.00%	LB 55/97	
		CHAIR I II II O III	Operator Owned Minerals Operator Owned Minerals		DB 397/707 DB 397/673	
		SWN ProductionCompany, LLC	Operator Owned Minerals		DB 397/690	
			Operator Owned Minerals Operator Owned Minerals		DB 411/669	
		SWN ProductionCompany, LLC	Operator Owned Minerals		DB 411/360 DB 411/363	
			UNLEASED	N/A	N/A	1.3889%
		David Greenberg and Ruth Greenberg, husband and wife		16.00%	LB 45/83	
		Theodore Rudolph and Ethel L. Rudolph, husband and	SWN Production Company, LLC	16.00%	LB 44/191	
		wife	SWN Production Company, LLC	16.00%	LB 44/201	
			SWN Production Company, LLC	18.00%	LB 53/65	
		Judi L. Smithco and Jeffrey Smithco, wife and husband	SWN Production Company, LLC	18.00%	LB 53/208	
			SWN Production Company, LLC	18.00%	LB 54/122	
		Stephanie Randell and Richard Randell, wife and husband	SWN Production Company, LLC	18.00%	LB 53/793	
)	4-C19K-50	2202 7207 2000 00 00	SWN Production Company, LLC	18.00%	LB 54/1	
		Honore S. Galli & Robert D. Galli, wife and husband	SWN Production Company, LLC	18.00%	LB 54/90	
		Patricia A. Nutz and Michael A. Nutz Jr., wife and husband	SWN Production Company, LLC	18.00%	LB 54/169	
		John Murski and Julia A. Mur-12 J	SMAN Dead and a Community	10.000/		
		John Murski and Julie A. Murski, husband and wife	SWN Production Company, LLC	18.00%	LB 54/317	
		01.110	SWN Production Company, LLC	18.00% 18.00%	LB 54/317 LB 55/97	

		SWN ProductionCompany, LLC SWN ProductionCompany, LLC SWN ProductionCompany, LLC SWN ProductionCompany, LLC	Operator Owned Minerals Operator Owned Minerals Operator Owned Minerals Operator Owned Minerals		DB 397/690 DB 411/669 DB 411/360 DB 411/363	
6)	4-C19K-18	Wheeling & Lake Erie Railway Company, sublessee of the Pittsburgh & West Virginia Railway Company	SWN Production Company, LLC	18.00%	LB 53/702	0.00009
		Royalty Owner	UNLEASED	N/A	N/A	1.38899
		David Greenberg and Ruth Greenberg, husband and wife	e SWN Production Company, LLC	16.00%	LB 45/83	
		Samuel Greenberg and Beverly Greenberg	SWN Production Company, LLC	16.00%	LB 44/191	
		Theodore Rudolph and Ethel L. Rudolph, husband and wife	SWN Production Company, LLC	16.00%	LB 44/201	
		Helen M. Greenberg, a widow	SWN Production Company, LLC	18.00%	LB 53/65	
		Judi L. Smithco and Jeffrey Smithco, wife and husband	SWN Production Company, LLC	18.00%	LB 53/208	
		Joshua Krinock and Taylor L. Roberts, husband and wife	SWN Production Company, LLC	18.00%	LB 54/122	
		Stephanie Randell and Richard Randell, wife and husband	SWN Production Company, LLC	18.00%	LB 53/793	
7)	4-C19K-45	Blake Randell, a single man	SWN Production Company, LLC	18.00%	LB 54/1	
		Honore S. Galli & Robert D. Galli, wife and husband	SWN Production Company, LLC	18.00%	LB 54/90	
		Patricia A. Nutz and Michael A. Nutz Jr., wife and husband	SWN Production Company, LLC	18.00%	LB 54/169	
		John Murski and Julie A. Murski, husband and wife	SWN Production Company, LLC	18.00%	LB 54/317	
		Robert J. Greenberg and Laura Greenberg	SWN Production Company, LLC		PLANTE VALVE OF THE	
		SWN ProductionCompany, LLC	Operator Owned Minerals	18.00%	LB 55/97 DB 397/707	
		SWN ProductionCompany, LLC	Operator Owned Minerals		DB 397/673	
		SWN ProductionCompany, LLC SWN ProductionCompany, LLC	Operator Owned Minerals Operator Owned Minerals		DB 397/690	
		SWN ProductionCompany, LLC	Operator Owned Minerals		DB 411/669 DB 411/360	
		SWN ProductionCompany, LLC Royalty Owner	Operator Owned Minerals		DB 411/363	
			UNLEASED	N/A	N/A	
		David Greenberg and Ruth Greenberg, husband and wife	SWN Production Company, LLC	16.00%	LB 45/83	
		Samuel Greenberg and Beverly Greenberg	SWN Production Company, LLC	16.00%	LB 44/191	
		Theodore Rudolph and Ethel L. Rudolph, husband and wife	SWN Production Company, LLC	16.00%	LB 44/201	
		Helen M. Greenberg, a widow	SWN Production Company, LLC	18.00%	LB 53/65	
		Judi L. Smithco and Jeffrey Smithco, wife and husband	SWN Production Company, LLC	18.00%	LB 53/208	
		Joshua Krinock and Taylor L. Roberts, husband and wife	SWN Production Company, LLC	18.00%	LB 54/122	
		Stephanie Randell and Richard Randell, wife and husband	SWN Production Company, LLC	18.00%	LB 53/793	
8)	4-C19K-44	Blake Randell, a single man	SWN Production Company, LLC	18.00%	LB 54/1	
		Honore S. Galli & Robert D. Galli, wife and husband	SWN Production Company, LLC	18.00%	LB 54/90	
		Patricia A. Nutz and Michael A. Nutz Jr., wife and husband	SWN Production Company, LLC	18.00%	LB 54/169	
		John Murski and Julie A. Murski, husband and wife	SWN Production Company, LLC	18.00%	LB 54/317	
		Robert J. Greenberg and Laura Greenberg	SWN Production Company, LLC	18.00%	LB 55/97	
		SWN ProductionCompany, LLC	Operator Owned Minerals	10.00%	DB 397/707	
		SWN ProductionCompany, LLC SWN ProductionCompany, LLC	Operator Owned Minerals		DB 397/673	
		SWN ProductionCompany, LLC	Operator Owned Minerals Operator Owned Minerals		DB 397/690	
		SWN ProductionCompany, LLC	Operator Owned Minerals		DB 411/669 DB 411/360	
		SWN ProductionCompany, LLC	Operator Owned Minerals		DB 411/363	
		Royalty Owner	UNLEASED	N/A	N/A	1.3889%
		David Greenberg and Ruth Greenberg, husband and wife	SWN Production Company, LLC	16.00%	LB 45/83	
		Samuel Greenberg and Beverly Greenberg	SWN Production Company, LLC	16.00%	LB 44/191	
		Theodore Rudolph and Ethel L. Rudolph, husband and wife	SWN Production Company, LLC	16.00%	LB 44/201	
		Helen M. Greenberg, a widow	SWN Production Company, LLC	18.00%	LB 53/65	
		Judi L. Smithco and Jeffrey Smithco, wife and husband	SWN Production Company, LLC	18.00%	LB 53/208	
		Joshua Krinock and Taylor L. Roberts, husband and wife	SWN Production Company, LLC	18.00%	LB 54/122	
7		Stephanie Randell and Richard Randell, wife and husband	SWN Production Company, LLC	18.00%	LB 53/793	
9)	4-C19K-43	Blake Randell, a single man	SWN Production Company, LLC	18.00%	LB 54/1	
		Honore S. Galli & Robert D. Galli, wife and husband	SWN Production Company, LLC	18.00%	LB 54/90	
		Patricia A. Nutz and Michael A. Nutz Jr., wife and husband	SWN Production Company, LLC	18.00%	LB 54/169	
		John Murski and Julie A. Murski, husband and wife	SWN Production Company, LLC	18.00%	LB 54/317	
		B. C.	SWN Production Company, LLC	18.00%	LB 55/97	
		SWN ProductionCompany, LLC	Operator Owned Minerals	10.00/6	DB 397/707	
			Operator Owned Minerals		DB 397/673	
			Operator Owned Minerals		DB 397/690	
		SUMPRIATE TO THE STATE OF THE S	Operator Owned Minerals Operator Owned Minerals		DB 411/669 DB 411/360	
			Operator Owned Minerals		DB 411/360 DB 411/363	
		Royalty Owner				

		Samuel Greenberg and Beverly Greenberg	SWN Production Company, LLC	16 000/	10.44/404	
		Theodore Rudolph and Ethel L. Rudolph, husband and	SWN Production Company, LLC	16.00%	LB 44/191	
		wife Helen M. Greenberg, a widow		16.00%	LB 44/201	
		Judi L. Smithco and Jeffrey Smithco, wife and husband	SWN Production Company, LLC	18.00%	LB 53/65	
			SWN Production Company, LLC	18.00%	LB 53/208	
		Joshua Krinock and Taylor L. Roberts, husband and wife	SWN Production Company, LLC	18.00%	LB 54/122	
		Stephanie Randell and Richard Randell, wife and husband	SWN Production Company, LLC	18.00%	LB 53/793	
10)	4-C19K-42	Blake Randell, a single man	SWN Production Company, LLC	18.00%	LB 54/1	
		Honore S. Galli & Robert D. Galli, wife and husband	SWN Production Company, LLC	18.00%	LB 54/90	
		Patricia A. Nutz and Michael A. Nutz Jr., wife and			2201,50	
		husband	SWN Production Company, LLC	18.00%	LB 54/169	
		John Murski and Julie A. Murski, husband and wife	SWN Production Company, LLC	18.00%	LB 54/317	
		Robert J. Greenberg and Laura Greenberg	SWN Production Company, LLC	18.00%	LB 55/97	
		SWN ProductionCompany, LLC SWN ProductionCompany, LLC	Operator Owned Minerals Operator Owned Minerals		DB 397/707	
		SWN ProductionCompany, LLC	Operator Owned Minerals		DB 397/673 DB 397/690	
		SWN ProductionCompany, LLC SWN ProductionCompany, LLC	Operator Owned Minerals Operator Owned Minerals		DB 411/669	
	110000000000000000000000000000000000000	SWN ProductionCompany, LLC	Operator Owned Minerals		DB 411/360 DB 411/363	
		Royalty Owner	UNLEASED	N/A	N/A	1.3889%
		David Greenberg and Ruth Greenberg, husband and wife	SWN Production Company, LLC	16.00%	LB 45/83	
		Samuel Greenberg and Beverly Greenberg Theodore Rudolph and Ethel L. Rudolph, husband and	SWN Production Company, LLC	16.00%	LB 44/191	
		wife	SWN Production Company, LLC	16.00%	LB 44/201	
		Helen M. Greenberg, a widow	SWN Production Company, LLC	18.00%	LB 53/65	
		Judi L. Smithco and Jeffrey Smithco, wife and husband	SWN Production Company, LLC	18.00%	LB 53/208	
		Joshua Krinock and Taylor L. Roberts, husband and wife	SWN Production Company, LLC	18.00%	LB 54/122	
		Stephanie Randell and Richard Randell, wife and	SWN Production Company, LLC	10.000/		
11)	4-C19P-41	husband Blake Randell, a single man	3-4-2 (CO 27 C) A (CO 27 C) (CO 27 C	18.00% 18.00%	LB 53/793	
		Honore S. Galli & Robert D. Galli, wife and husband	SWN Production Company, LLC SWN Production Company, LLC		LB 54/1	
		Patricia A. Nutz and Michael A. Nutz Jr., wife and	SWW Froduction Company, EEC	18.00%	LB 54/90	
		husband	SWN Production Company, LLC	18.00%	LB 54/169	
		John Murski and Julie A. Murski, husband and wife	SWN Production Company, LLC	18.00%	LB 54/317	
		Robert J. Greenberg and Laura Greenberg	SWN Production Company, LLC	18.00%	LB 55/97	
		SWN Production Company, LLC	Operator Owned Minerals		DB 397/707	
		SWN Production Company, LLC SWN Production Company, LLC	Operator Owned Minerals Operator Owned Minerals		DB 397/673	
		SWN Production Company, LLC	Operator Owned Minerals		DB 397/690 DB 411/669	
		SWN Production Company, LLC SWN Production Company, LLC	Operator Owned Minerals Operator Owned Minerals		DB 411/669 DB 411/360	
		SWN Production Company, LLC	Operator Owned Minerals	N/A	DB 411/669	1.3889%
		SWN Production Company, LLC SWN Production Company, LLC SWN Production Company, LLC	Operator Owned Minerals Operator Owned Minerals Operator Owned Minerals UNLEASED	N/A 16.00%	DB 411/669 DB 411/360 DB 411/363	1.3889%
		SWN Production Company, LLC SWN Production Company, LLC SWN Production Company, LLC Royalty Owner David Greenberg and Ruth Greenberg, husband and wife Samuel Greenberg and Beverly Greenberg	Operator Owned Minerals Operator Owned Minerals Operator Owned Minerals UNLEASED		DB 411/360 DB 411/363 DB 411/363 N/A LB 45/83	1.3889%
		SWN Production Company, LLC SWN Production Company, LLC SWN Production Company, LLC Royalty Owner David Greenberg and Ruth Greenberg, husband and wife Samuel Greenberg and Beverly Greenberg Theodore Rudolph and Ethel L Rudolph, husband and	Operator Owned Minerals Operator Owned Minerals Operator Owned Minerals UNLEASED SWN Production Company, LLC	16.00%	DB 411/669 DB 411/360 DB 411/363 N/A	1.3889%
		SWN Production Company, LLC SWN Production Company, LLC SWN Production Company, LLC Royalty Owner David Greenberg and Ruth Greenberg, husband and wife Samuel Greenberg and Beverly Greenberg	Operator Owned Minerals Operator Owned Minerals Operator Owned Minerals UNLEASED SWN Production Company, LLC SWN Production Company, LLC	16.00% 16.00%	DB 411/669 DB 411/360 DB 411/363 N/A LB 45/83 LB 44/191	1.3889%
		SWN Production Company, LLC SWN Production Company, LLC SWN Production Company, LLC Royalty Owner David Greenberg and Ruth Greenberg, husband and wife Samuel Greenberg and Beverly Greenberg Theodore Rudolph and Ethel L. Rudolph, husband and wife	Operator Owned Minerals Operator Owned Minerals Operator Owned Minerals UNLEASED SWN Production Company, LLC SWN Production Company, LLC SWN Production Company, LLC	16.00% 16.00% 16.00%	DB 411/669 DB 411/360 DB 411/363 N/A LB 45/83 LB 44/191 LB 44/201	1.3889%
		SWN Production Company, LLC SWN Production Company, LLC SWN Production Company, LLC Royalty Owner David Greenberg and Ruth Greenberg, husband and wife Samuel Greenberg and Beverly Greenberg Theodore Rudolph and Ethel L Rudolph, husband and wife Helen M. Greenberg, a widow Judi L. Smithco and Jeffrey Smithco, wife and husband	Operator Owned Minerals Operator Owned Minerals Operator Owned Minerals UNLEASED SWN Production Company, LLC	16.00% 16.00% 16.00% 18.00%	DB 411/669 DB 411/360 DB 411/363 N/A LB 45/83 LB 44/191 LB 44/201 LB 53/65 LB 53/208	1.3889%
		SWN Production Company, LLC SWN Production Company, LLC SWN Production Company, LLC Royalty Owner David Greenberg and Ruth Greenberg, husband and wife Samuel Greenberg and Beverly Greenberg Theodore Rudolph and Ethel L Rudolph, husband and wife Helen M. Greenberg, a widow Judi L Smithco and Jeffrey Smithco, wife and husband Joshua Krinock and Taylor L. Roberts, husband and wife	Operator Owned Minerals Operator Owned Minerals Operator Owned Minerals UNLEASED SWN Production Company, LLC	16.00% 16.00% 16.00% 18.00%	DB 411/669 DB 411/360 DB 411/363 N/A LB 45/83 LB 44/191 LB 44/201 LB 53/65	1.3889%
		SWN Production Company, LLC SWN Production Company, LLC SWN Production Company, LLC Royalty Owner David Greenberg and Ruth Greenberg, husband and wife Samuel Greenberg and Beverly Greenberg Theodore Rudolph and Ethel L. Rudolph, husband and wife Helen M. Greenberg, a widow Judi L. Smithco and Jeffrey Smithco, wife and husband Joshua Krinock and Taylor L. Roberts, husband and wife Stephanie Randell and Richard Randell, wife and husband	Operator Owned Minerals Operator Owned Minerals Operator Owned Minerals UNLEASED SWN Production Company, LLC	16.00% 16.00% 16.00% 18.00%	DB 411/669 DB 411/360 DB 411/363 N/A LB 45/83 LB 44/191 LB 44/201 LB 53/65 LB 53/208	1.3889%
12)	4-C19P-43	SWN Production Company, LLC SWN Production Company, LLC SWN Production Company, LLC Royalty Owner David Greenberg and Ruth Greenberg, husband and wife Samuel Greenberg and Beverly Greenberg Theodore Rudolph and Ethel L. Rudolph, husband and wife Helen M. Greenberg, a widow Judi L. Smithco and Jeffrey Smithco, wife and husband Joshua Krinock and Taylor L. Roberts, husband and wife Stephanie Randell and Richard Randell, wife and husband Blake Randell, a single man	Operator Owned Minerals Operator Owned Minerals UNLEASED SWN Production Company, LLC	16.00% 16.00% 16.00% 18.00% 18.00%	DB 411/669 DB 411/360 DB 411/363 N/A LB 45/83 LB 44/191 LB 44/201 LB 53/65 LB 53/208 LB 54/122	1.3889%
1.2)	4-C19P-43	SWN Production Company, LLC SWN Production Company, LLC SWN Production Company, LLC Royalty Owner David Greenberg and Ruth Greenberg, husband and wife Samuel Greenberg and Beverly Greenberg Theodore Rudolph and Ethel L. Rudolph, husband and wife Helen M. Greenberg, a widow Judi L. Smithco and Jeffrey Smithco, wife and husband Joshua Krinock and Taylor L. Roberts, husband and wife Stephanie Randell and Richard Randell, wife and husband Blake Randell, a single man Honore S. Galli & Robert D. Galli, wife and husband	Operator Owned Minerals Operator Owned Minerals Operator Owned Minerals UNLEASED SWN Production Company, LLC	16.00% 16.00% 16.00% 18.00% 18.00% 18.00%	DB 411/669 DB 411/360 DB 411/363 N/A LB 45/83 LB 44/191 LB 44/201 LB 53/65 LB 53/208 LB 54/122 LB 53/793	1.3889%
112)	4-C19P-43	SWN Production Company, LLC SWN Production Company, LLC SWN Production Company, LLC SWN Production Company, LLC Royalty Owner David Greenberg and Ruth Greenberg, husband and wife Samuel Greenberg and Beverly Greenberg Theodore Rudolph and Ethel L Rudolph, husband and wife Helen M. Greenberg, a widow Judi L. Smithco and Jeffrey Smithco, wife and husband Joshua Krinock and Taylor L. Roberts, husband and wife Stephanie Randell and Richard Randell, wife and husband Blake Randell, a single man Honore S. Galli & Robert D. Galli, wife and husband Patricia A. Nutz and Michael A. Nutz Jr., wife and	Operator Owned Minerals Operator Owned Minerals Operator Owned Minerals UNLEASED SWN Production Company, LLC	16.00% 16.00% 16.00% 18.00% 18.00% 18.00% 18.00% 18.00%	DB 411/669 DB 411/360 DB 411/363 N/A LB 45/83 LB 44/191 LB 53/65 LB 53/208 LB 54/122 LB 53/793 LB 54/1 LB 54/90	1.3889%
12)	4-C19P-43	SWN Production Company, LLC SWN Production Company, LLC SWN Production Company, LLC Royalty Owner David Greenberg and Ruth Greenberg, husband and wife Samuel Greenberg and Beverly Greenberg Theodore Rudolph and Ethel L. Rudolph, husband and wife Helen M. Greenberg, a widow Judi L. Smithco and Jeffrey Smithco, wife and husband Joshua Krinock and Taylor L. Roberts, husband and wife Stephanie Randell and Richard Randell, wife and husband Blake Randell, a single man Honore S. Galli & Robert D. Galli, wife and husband Patricia A. Nutz and Michael A. Nutz Jr., wife and husband	Operator Owned Minerals Operator Owned Minerals Operator Owned Minerals UNLEASED SWN Production Company, LLC	16.00% 16.00% 16.00% 18.00% 18.00% 18.00% 18.00% 18.00% 18.00%	DB 411/669 DB 411/360 DB 411/363 N/A LB 45/83 LB 44/191 LB 53/65 LB 53/208 LB 54/122 LB 53/793 LB 54/1 LB 54/90 LB 54/169	1,3889%
112)	4-C19P-43	SWN Production Company, LLC SWN Production Company, LLC SWN Production Company, LLC Royalty Owner David Greenberg and Ruth Greenberg, husband and wife Samuel Greenberg and Beverly Greenberg Theodore Rudolph and Ethel L. Rudolph, husband and wife Helen M. Greenberg, a widow Judi L. Smithco and Jeffrey Smithco, wife and husband Joshua Krinock and Taylor L. Roberts, husband and wife Stephanie Randell and Richard Randell, wife and husband Blake Randell, a single man Honore S. Galli & Robert D. Galli, wife and husband Patricia A. Nutz and Michael A. Nutz Jr., wife and husband John Murski and Julie A. Murski, husband and wife	Operator Owned Minerals Operator Owned Minerals Operator Owned Minerals UNLEASED SWN Production Company, LLC	16.00% 16.00% 16.00% 18.00% 18.00% 18.00% 18.00% 18.00%	DB 411/669 DB 411/360 DB 411/363 N/A LB 45/83 LB 44/191 LB 53/65 LB 53/208 LB 54/122 LB 53/793 LB 54/1 LB 54/90	1.3889%
12)	4-C19P-43	SWN Production Company, LLC SWN Production Company, LLC SWN Production Company, LLC Royalty Owner David Greenberg and Ruth Greenberg, husband and wife Samuel Greenberg and Beverly Greenberg Theodore Rudolph and Ethel L. Rudolph, husband and wife Helen M. Greenberg, a widow Judi L. Smithco and Jeffrey Smithco, wife and husband Joshua Krinock and Taylor L. Roberts, husband and wife Stephanie Randell and Richard Randell, wife and husband Blake Randell, a single man Honore S. Galli & Robert D. Galli, wife and husband Patricia A. Nutz and Michael A. Nutz Jr., wife and husband John Murski and Julie A. Murski, husband and wife Robert J. Greenberg and Laura Greenberg	Operator Owned Minerals Operator Owned Minerals Operator Owned Minerals UNLEASED SWN Production Company, LLC	16.00% 16.00% 16.00% 18.00% 18.00% 18.00% 18.00% 18.00% 18.00%	DB 411/669 DB 411/360 DB 411/363 N/A LB 45/83 LB 44/191 LB 44/201 LB 53/65 LB 53/208 LB 54/122 LB 53/793 LB 54/1 LB 54/90 LB 54/169 LB 54/317 LB 55/97	1.3889%
12)	4-C19P-43	SWN Production Company, LLC SWN Production Company, LLC SWN Production Company, LLC SWN Production Company, LLC Royalty Owner David Greenberg and Ruth Greenberg, husband and wife Samuel Greenberg and Beverly Greenberg Theodore Rudolph and Ethel L. Rudolph, husband and wife Helen M. Greenberg, a widow Judi L. Smithco and Jeffrey Smithco, wife and husband Joshua Krinock and Taylor L. Roberts, husband and wife Stephanie Randell and Richard Randell, wife and husband Blake Randell, a single man Honore S. Galli & Robert D. Galli, wife and husband Patricia A. Nutz and Michael A. Nutz Jr., wife and husband John Murski and Julie A. Murski, husband and wife Robert J. Greenberg and Laura Greenberg SWN Production Company, LLC SWN Production Company, LLC	Operator Owned Minerals Operator Owned Minerals Operator Owned Minerals UNLEASED SWN Production Company, LLC Operator Owned Minerals Operator Owned Minerals	16.00% 16.00% 16.00% 18.00% 18.00% 18.00% 18.00% 18.00% 18.00% 18.00%	DB 411/669 DB 411/360 DB 411/363 N/A LB 45/83 LB 44/191 LB 53/65 LB 53/208 LB 54/122 LB 53/793 LB 54/1 LB 54/90 LB 54/169 LB 54/317	1.3889%
12)	4-C19P-43	SWN Production Company, LLC SWN Production Company, LLC SWN Production Company, LLC SWN Production Company, LLC Royalty Owner David Greenberg and Ruth Greenberg, husband and wife Samuel Greenberg and Beverly Greenberg Theodore Rudolph and Ethel L. Rudolph, husband and wife Helen M. Greenberg, a widow Judi L. Smithco and Jeffrey Smithco, wife and husband Joshua Krinock and Taylor L. Roberts, husband and wife Stephanie Randell and Richard Randell, wife and husband Blake Randell, a single man Honore S. Galli & Robert D. Galli, wife and husband Patricia A. Nutz and Michael A. Nutz Jr., wife and husband John Murski and Julie A. Murski, husband and wife Robert J. Greenberg and Laura Greenberg SWN Production Company, LLC SWN Production Company, LLC SWN Production Company, LLC	Operator Owned Minerals Operator Owned Minerals Operator Owned Minerals UNLEASED SWN Production Company, LLC Operator Owned Minerals Operator Owned Minerals Operator Owned Minerals	16.00% 16.00% 16.00% 18.00% 18.00% 18.00% 18.00% 18.00% 18.00% 18.00%	DB 411/669 DB 411/360 DB 411/363 DB 411/363 N/A LB 45/83 LB 44/191 LB 53/65 LB 53/208 LB 54/122 LB 53/793 LB 54/1 LB 54/90 LB 54/169 LB 54/169 LB 54/17 LB 55/97 DB 397/707 DB 397/690 DB 397/690	1.3889%
12)	4-C19P-43	SWN Production Company, LLC SWN Production Company, LLC SWN Production Company, LLC SWN Production Company, LLC Royalty Owner David Greenberg and Ruth Greenberg, husband and wife Samuel Greenberg and Beverly Greenberg Theodore Rudolph and Ethel L. Rudolph, husband and wife Helen M. Greenberg, a widow Judi L. Smithco and Jeffrey Smithco, wife and husband Joshua Krinock and Taylor L. Roberts, husband and wife Stephanie Randell and Richard Randell, wife and husband Blake Randell, a single man Honore S. Galli & Robert D. Galli, wife and husband Patricia A. Nutz and Michael A. Nutz Jr., wife and husband John Murski and Julie A. Murski, husband and wife Robert J. Greenberg and Laura Greenberg SWN Production Company, LLC	Operator Owned Minerals Operator Owned Minerals Operator Owned Minerals UNLEASED SWN Production Company, LLC Operator Owned Minerals Operator Owned Minerals	16.00% 16.00% 16.00% 18.00% 18.00% 18.00% 18.00% 18.00% 18.00% 18.00%	DB 411/669 DB 411/360 DB 411/363 N/A LB 45/83 LB 44/191 LB 53/65 LB 53/208 LB 54/122 LB 53/793 LB 54/1 LB 54/90 LB 54/169 LB 54/317 LB 55/97 DB 397/673	1.3889%
12)	4-C19P-43	SWN Production Company, LLC SWN Production Company, LLC SWN Production Company, LLC SWN Production Company, LLC Royalty Owner David Greenberg and Ruth Greenberg, husband and wife Samuel Greenberg and Beverly Greenberg Theodore Rudolph and Ethel L. Rudolph, husband and wife Helen M. Greenberg, a widow Judi L. Smithco and Jeffrey Smithco, wife and husband Joshua Krinock and Taylor L. Roberts, husband and wife Stephanie Randell and Richard Randell, wife and husband Blake Randell, a single man Honore S. Galli & Robert D. Galli, wife and husband Patricia A. Nutz and Michael A. Nutz Jr., wife and husband John Murski and Julie A. Murski, husband and wife Robert J. Greenberg and Laura Greenberg SWN Production Company, LLC	Operator Owned Minerals Operator Owned Minerals Operator Owned Minerals Operator Owned Minerals UNLEASED SWN Production Company, LLC Operator Owned Minerals	16.00% 16.00% 16.00% 18.00% 18.00% 18.00% 18.00% 18.00% 18.00% 18.00% 18.00%	DB 411/669 DB 411/363 DB 411/363 N/A LB 45/83 LB 44/191 LB 53/65 LB 53/208 LB 54/122 LB 53/793 LB 54/1 LB 54/90 LB 54/169 LB 54/317 LB 55/97 DB 397/707 DB 397/673 DB 397/690 DB 411/360 DB 411/360 DB 411/363	
1.2)	4-C19P-43	SWN Production Company, LLC SWN Production Company, LLC SWN Production Company, LLC SWN Production Company, LLC Royalty Owner David Greenberg and Ruth Greenberg, husband and wife Samuel Greenberg and Beverly Greenberg Theodore Rudolph and Ethel L Rudolph, husband and wife Helen M. Greenberg, a widow Judi L Smithco and Jeffrey Smithco, wife and husband Joshua Krinock and Taylor L. Roberts, husband and wife Stephanie Randell and Richard Randell, wife and husband Blake Randell, a single man Honore S. Galli & Robert D. Galli, wife and husband Patricia A. Nutz and Michael A. Nutz Jr., wife and husband John Murski and Julie A. Murski, husband and wife Robert J. Greenberg and Laura Greenberg SWN Production Company, LLC	Operator Owned Minerals Operator Owned Minerals Operator Owned Minerals UNLEASED SWN Production Company, ILC SWN	16.00% 16.00% 16.00% 18.00% 18.00% 18.00% 18.00% 18.00% 18.00% 18.00% 18.00%	DB 411/669 DB 411/360 DB 411/363 N/A LB 45/83 LB 44/191 LB 44/201 LB 53/65 LB 53/208 LB 54/122 LB 53/793 LB 54/1 LB 54/90 LB 54/169 LB 54/169 LB 54/169 DB 411/669 DB 411/669 DB 411/363 N/A	1.3889%
1.2)	4-C19P-43	SWN Production Company, LLC SWN Production Company, LLC SWN Production Company, LLC SWN Production Company, LLC Royalty Owner David Greenberg and Ruth Greenberg, husband and wife Samuel Greenberg and Beverly Greenberg Theodore Rudolph and Ethel L Rudolph, husband and wife Helen M. Greenberg, a widow Judi L Smithco and Jeffrey Smithco, wife and husband Joshua Krinock and Taylor L. Roberts, husband and wife Stephanie Randell and Richard Randell, wife and husband Blake Randell, a single man Honore S. Galli & Robert D. Galli, wife and husband Patricia A. Nutz and Michael A. Nutz Jr., wife and husband John Murski and Julie A. Murski, husband and wife Robert J. Greenberg and Laura Greenberg SWN Production Company, LLC	Operator Owned Minerals Operator Owned Minerals Operator Owned Minerals UNLEASED SWN Production Company, LLC Operator Owned Minerals	16.00% 16.00% 16.00% 18.00% 18.00% 18.00% 18.00% 18.00% 18.00% 18.00% 18.00%	DB 411/669 DB 411/360 DB 411/363 N/A LB 45/83 LB 44/191 LB 44/201 LB 53/65 LB 53/208 LB 54/122 LB 53/793 LB 54/1 LB 54/90 LB 54/169 LB 54/17 LB 55/97 DB 397/707 DB 397/690 DB 411/363 DB 411/363 N/A LB 45/83	
112)	4-C19P-43	SWN Production Company, LLC SWN Production Company, LLC SWN Production Company, LLC Royalty Owner David Greenberg and Ruth Greenberg, husband and wife Samuel Greenberg and Beverly Greenberg Theodore Rudolph and Ethel L. Rudolph, husband and wife Helen M. Greenberg, a widow Judi L. Smithco and Jeffrey Smithco, wife and husband Joshua Krinock and Taylor L. Roberts, husband and wife Stephanie Randell and Richard Randell, wife and husband Blake Randell, a single man Honore S. Galli & Robert D. Galli, wife and husband Patricia A. Nutz and Michael A. Nutz Jr., wife and husband John Murski and Julie A. Murski, husband and wife Robert J. Greenberg and Laura Greenberg SWN Production Company, LLC	Operator Owned Minerals Operator Owned Minerals Operator Owned Minerals Operator Owned Minerals UNLEASED SWN Production Company, LLC	16.00% 16.00% 18.00% 18.00% 18.00% 18.00% 18.00% 18.00% 18.00% 18.00% 18.00% 18.00% 18.00%	DB 411/669 DB 411/360 DB 411/363 N/A LB 45/83 LB 44/191 LB 44/201 LB 53/65 LB 53/208 LB 54/122 LB 53/793 LB 54/1 LB 54/90 LB 54/169 LB 54/17 LB 55/97 DB 397/707 DB 397/690 DB 411/363 DB 411/363 N/A LB 45/83 LB 44/191	
	4-C19P-43	SWN Production Company, LLC SWN Production Company, LLC SWN Production Company, LLC Royalty Owner David Greenberg and Ruth Greenberg, husband and wife Samuel Greenberg and Beverly Greenberg Theodore Rudolph and Ethel L. Rudolph, husband and wife Helen M. Greenberg, a widow Judi L. Smithco and Jeffrey Smithco, wife and husband Joshua Krinock and Taylor L. Roberts, husband and wife Stephanie Randell and Richard Randell, wife and husband Blake Randell, a single man Honore S. Galli & Robert D. Galli, wife and husband Patricia A. Nutz and Michael A. Nutz Jr., wife and husband John Murski and Julie A. Murski, husband and wife Robert J. Greenberg and Laura Greenberg SWN Production Company, LLC	Operator Owned Minerals Operator Owned Minerals Operator Owned Minerals UNLEASED SWN Production Company, LLC	16.00% 16.00% 18.00% 18.00% 18.00% 18.00% 18.00% 18.00% 18.00% 18.00% 18.00% 16.00% 16.00%	DB 411/669 DB 411/360 DB 411/363 N/A LB 45/83 LB 44/191 LB 44/201 LB 53/65 LB 53/208 LB 54/122 LB 53/793 LB 54/1 LB 54/90 LB 54/169 LB 54/17 LB 55/97 DB 397/707 DB 397/690 DB 411/363 DB 411/363 N/A LB 45/83 LB 44/191 LB 44/201	
	4-C19P-43	SWN Production Company, LLC SWN Production Company, LLC SWN Production Company, LLC Royalty Owner David Greenberg and Ruth Greenberg, husband and wife Samuel Greenberg and Beverly Greenberg Theodore Rudolph and Ethel L. Rudolph, husband and wife Helen M. Greenberg, a widow Judi L. Smithco and Jeffrey Smithco, wife and husband Joshua Krinock and Taylor L. Roberts, husband and wife Stephanie Randell and Richard Randell, wife and husband Blake Randell, a single man Honore S. Galli & Robert D. Galli, wife and husband Patricia A. Nutz and Michael A. Nutz Jr., wife and husband John Murski and Julie A. Murski, husband and wife Robert J. Greenberg and Laura Greenberg SWN Production Company, LLC	Operator Owned Minerals Operator Owned Minerals Operator Owned Minerals UNLEASED SWN Production Company, LLC	16.00% 16.00% 18.00% 18.00% 18.00% 18.00% 18.00% 18.00% 18.00% 18.00% 18.00% 18.00% 18.00%	DB 411/669 DB 411/360 DB 411/363 N/A LB 45/83 LB 44/191 LB 44/201 LB 53/65 LB 53/208 LB 54/122 LB 53/793 LB 54/1 LB 54/169 LB 54/317 LB 55/97 DB 397/707 DB 397/690 DB 411/669 DB 411/363 N/A LB 45/83 LB 44/191 LB 44/201 LB 53/65	
12)	4-C19P-43	SWN Production Company, LLC SWN Production Company, LLC SWN Production Company, LLC Royalty Owner David Greenberg and Ruth Greenberg, husband and wife Samuel Greenberg and Beverly Greenberg Theodore Rudolph and Ethel L. Rudolph, husband and wife Helen M. Greenberg, a widow Judi L. Smithco and Jeffrey Smithco, wife and husband Joshua Krinock and Taylor L. Roberts, husband and wife Stephanie Randell and Richard Randell, wife and husband Blake Randell, a single man Honore S. Galli & Robert D. Galli, wife and husband John Murski and Julie A. Murski, husband and wife Robert J. Greenberg and Laura Greenberg SWN Production Company, LLC SWN SWN Production Company, LLC SWN	Operator Owned Minerals Operator Owned Minerals Operator Owned Minerals UNLEASED SWN Production Company, LLC	16.00% 16.00% 18.00% 18.00% 18.00% 18.00% 18.00% 18.00% 18.00% 18.00% 18.00% 16.00% 16.00%	DB 411/669 DB 411/360 DB 411/363 N/A LB 45/83 LB 44/191 LB 44/201 LB 53/65 LB 53/208 LB 54/122 LB 53/793 LB 54/1 LB 54/90 LB 54/169 LB 54/17 LB 55/97 DB 397/707 DB 397/690 DB 411/363 DB 411/363 N/A LB 45/83 LB 44/191 LB 44/201	
112)	4-C19P-43	SWN Production Company, LLC SWN Production Company, LLC SWN Production Company, LLC Royalty Owner David Greenberg and Ruth Greenberg, husband and wife Samuel Greenberg and Beverly Greenberg Theodore Rudolph and Ethel L. Rudolph, husband and wife Helen M. Greenberg, a widow Judi L. Smithco and Jeffrey Smithco, wife and husband Joshua Krinock and Taylor L. Roberts, husband and wife Stephanie Randell and Richard Randell, wife and husband Blake Randell, a single man Honore S. Galli & Robert D. Galli, wife and husband Patricia A. Nutz and Michael A. Nutz Jr., wife and husband John Murski and Julie A. Murski, husband and wife Robert J. Greenberg and Laura Greenberg SWN Production Company, LLC	Operator Owned Minerals Operator Owned Minerals Operator Owned Minerals UNLEASED SWN Production Company, LLC	16.00% 16.00% 18.00% 18.00% 18.00% 18.00% 18.00% 18.00% 18.00% 18.00% 18.00% 18.00% 18.00%	DB 411/669 DB 411/360 DB 411/363 N/A LB 45/83 LB 44/191 LB 44/201 LB 53/65 LB 53/208 LB 54/122 LB 53/793 LB 54/1 LB 54/169 LB 54/317 LB 55/97 DB 397/707 DB 397/690 DB 411/669 DB 411/363 N/A LB 45/83 LB 44/191 LB 44/201 LB 53/65	

13)	4-C19P-44	Blake Randell, a single man	SWN Production Company, LLC	18.00%	LB 54/1	
		Honore S. Galli & Robert D. Galli, wife and husband	SWN Production Company, LLC	18.00%	LB 54/90	
		Patricia A. Nutz and Michael A. Nutz Jr., wife and husband	SWN Production Company, LLC	18.00%	LB 54/169	
		John Murski and Julie A. Murski, husband and wife	SWN Production Company, LLC	18.00%	LB 54/317	
		Robert J. Greenberg and Laura Greenberg SWN Production Company, LLC	SWN Production Company, LLC Operator Owned Minerals	18.00%	LB 55/97 DB 397/707 DB 397/673 DB 397/690 DB 411/669 DB 411/360 DB 411/363	
		Royalty Owner	UNLEASED	N/A	N/A	1.3889%
		David Greenberg and Ruth Greenberg, husband and wife	SWN Production Company, LLC	16.00%	LB 45/83	
		Samuel Greenberg and Beverly Greenberg Theodore Rudolph and Ethel L. Rudolph, husband and	SWN Production Company, LLC	16.00%	LB 44/191	
		wife	SWN Production Company, LLC	16.00%	LB 44/201	
		Helen M. Greenberg, a widow	SWN Production Company, LLC	18.00%	LB 53/65	
		Judi L. Smithco and Jeffrey Smithco, wife and husband	SWN Production Company, LLC	18.00%	LB 53/208	
		Joshua Krinock and Taylor L. Roberts, husband and wife	SWN Production Company, LLC	18.00%	LB 54/122	
		Stephanie Randell and Richard Randell, wife and	SWN Production Company, LLC	10 000/		
14)	4-C19P-45	husband Blake Randell, a single man	SWN Production Company, LLC	18.00%	LB 53/793	
		Honore S. Galli & Robert D. Galli, wife and husband	SWN Production Company, LLC	18.00% 18.00%	LB 54/1	
		Patricia A. Nutz and Michael A. Nutz Jr., wife and		10.00%	LB 54/90	
		husband	SWN Production Company, LLC	18.00%	LB 54/169	
		John Murski and Julie A. Murski, husband and wife	SWN Production Company, LLC	18.00%	LB 54/317	
		Robert J. Greenberg and Laura Greenberg SWN Production Company, LLC SWN Production Company, LLC SWN Production Company, LLC SWN Production Company, LLC	SWN Production Company, LLC Operator Owned Minerals Operator Owned Minerals Operator Owned Minerals Operator Owned Minerals	18.00%	LB 55/97 DB 397/707 DB 397/673 DB 397/690 DB 411/669	
		SWN Production Company, LLC SWN Production Company, LLC	Operator Owned Minerals Operator Owned Minerals		DB 411/360 DB 411/363	
		Royalty Owner	UNLEASED	N/A	N/A	1.3889%
		David Greenberg and Ruth Greenberg, husband and wife	SWN Production Company, LLC	16.00%	LB 45/83	
		Samuel Greenberg and Beverly Greenberg	SWN Production Company, LLC	16.00%	LB 44/191	
		Theodore Rudolph and Ethel L. Rudolph, husband and wife	SWN Production Company, LLC	16.00%	LB 44/201	
		Helen M. Greenberg, a widow	SWN Production Company, LLC	18.00%	LB 53/65	
		Judi L. Smithco and Jeffrey Smithco, wife and husband	SWN Production Company, LLC	18.00%	LB 53/208	
		Joshua Krinock and Taylor L. Roberts, husband and wife	SWN Production Company, LLC	18.00%	LB 54/122	
		Stephanie Randell and Richard Randell, wife and husband	SWN Production Company, LLC	18.00%	LB 53/793	
.5)	4-C19P-46		SWN Production Company, LLC	18.00%	LB 54/1	
		Honore S. Galli & Robert D. Galli, wife and husband	SWN Production Company, LLC	18.00%	LB 54/90	
		Patricia A. Nutz and Michael A. Nutz Jr., wife and husband	SWN Production Company, LLC	18.00%	LB 54/169	
		John Murski and Julie A. Murski, husband and wife	SWN Production Company, LLC	18.00%	LB 54/317	
		SWN Production Company, LLC	SWN Production Company, LLC Operator Owned Minerals	18.00%	LB 55/97 DB 397/707 DB 397/673 DB 397/690 DB 411/669 DB 411/360 DB 411/363	
			UNLEASED	N/A	N/A	1.3889%
		David Greenberg and Ruth Greenberg, husband and wife Samuel Greenberg and Beverly Greenberg		16.00%	LB 45/83	
		Theodore Rudolph and Ethel L. Rudolph, husband and	SWN Production Company, LLC	16.00%	LB 44/191	
			SWN Production Company, LLC SWN Production Company, LLC	16.00%	LB 44/201	
		The state of the s	SWN Production Company, LLC	18.00%	LB 53/65	
				18.00%	LB 53/208	
			SWN Production Company, LLC	18.00%	LB 54/122	
		Stephanie Randell and Richard Randell, wife and husband	SWN Production Company, LLC	18.00%	LB 53/793	
5)	4-C19P-47		SWN Production Company, LLC	18.00%	LB 54/1	
		Honore S. Galli & Robert D. Galli, wife and husband	SWN Production Company, LLC	18.00%	LB 54/90	
		Patricia A. Nutz and Michael A. Nutz Jr., wife and husband	SWN Production Company, LLC	18.00%	LB 54/169	
		John Murski and Julia A. Murski husband and Julia	SWN Production Company, LLC	18.00%	LB 54/317	
		John Murski and Julie A. Murski, husband and wife				

SWN Production Company, LLC SWN Production Company, LLC	Operator Owned Minerals Operator Owned Minerals Operator Owned Minerals		DB 397/690 DB 411/669 DB 411/360	
	Operator Owned Minerals		DB 411/363	
	UNLEASED	N/A	N/A	5.2134
the Fittsburgh & West Virginia Railway Company	SWN Production Company, LLC	18.00%	LB 53/703	
and separate property	SWN Production Company, LLC	16.00%	LB 52/774	
	SWN Production Company, LLC	16.00%	LB 54/716	
	SWN Production Company, LLC	16.00%	LB 46/557	
	SWN Production Company, LLC SWN Production Company, LLC	16.00% 18.00%	LB 55/669	
	SWN Production Company, LLC	16.00%	LB 62/357 LB 59/660	
Bonnie A. McKee and William G. McKee, wife and				
nassana Bisatati si	SWN Production Company, LLC	16.00%	LB 45/391	
Bruce T. Michaux and Lisa M. Michaux, husband and	SWN Production Company, LLC	16.00%	LB 52/283	
Wile	SWN Production Company, LLC	16.00%	LB 43/789	
	SWN Production Company, LLC SWN Production Company, LLC	16.00%	LB 46/79	
Carmel A. Swartz married, dealing in her sole and	SWN Production Company, LLC	16.00%	LB 52/291	
separate property	SWN Production Company, LLC	18.00%	LB 63/486	
	SWN Production Company, LLC	16.00%	LB 55/193	
	SWN Production Company, LLC	18.00%	LB 61/565	
	SWN Production Company, LLC	16.00%	LB 54/541	
	SWN Production Company, LLC	16.00%	LB 45/384	
	SWN Production Company, LLC	15.00%	LB 52/730	
	SWN Production Company, LLC	16.00%	LB 45/695	
	SWN Production Company, LLC	16.00%	LB 54/549	
Cheryl Bluthardt and John Bluthardt, wife and husband Clifton Leroy Henthorn and Janette Henthorn, husband	SWN Production Company, LLC	16.00%	LB 54/383	
and wife	SWN Production Company, LLC	16.00%	LB 52/347	
soic and separate property	SWN Production Company, LLC	16.00%	LB 52/746	
Dail Celeste Herrmann-Mehsling and Thomas Mehsling, wife and husband	SWN Production Company, LLC	16.00%	LB 56/182	
	SWN Production Company, LLC	16.00%	LB 54/333	
	SWN Production Company, LLC	15.00%	LB 52/722	
Darin Martin, widow	SWN Production Company, LLC	16.00%	LB 61/368	
David Coleman and Rosemarie Coleman, bushand and	SWN Production Company, LLC	16.00%	LB 53/420	
wife	SWN Production Company, LLC	15.00%	LB 52/615	
David DeGarmo, a single man	SWN Production Company, LLC	16.00%	LB 52/754	
David F. Morris, Jr. and Shirley Morris, husband and wife	SWN Production Company, LLC	16.00%	LB 55/631	
David M. Himmelrick and Robin L. Himmelrick, husband and wife	SWN Production Company, LLC	15.00%	LB 55/230	
David S. DeGarmo, single	SWN Production Company, LLC	16.00%	LB 46/37	
	SWN Production Company, LLC	16.00%	LB 43/782	
	SWN Production Company, LLC	18.00%	LB 54/161	
Denise DeGarmo, a single woman Denise Doubles, a married woman dealing in her sole	SWN Production Company, LLC	16.00%	LB 53/561	
and separate property	SWN Production Company, LLC	15.00%	LB 52/623	
	SWN Production Company, LLC	16.00%	LB 54/533	
Donald R. Michaux, Jr. and Susan M. Michaux, husband and wife	SWN Production Company, LLC	16.00%	LB 44/1	
Donald W. Junker, a widower	SWN Production Company, LLC	16.00%	LB 53/176	
Donna L. Ruckman f/k/a Donna Hambel, married, dealing in her sole and separate property	SWN Production Company, LLC	18.00%	LB 63/195	
	SWN Production Company, LLC	16.00%	LB 61/456	
Douglas A. Sarkis and Susan J. Sarkis, husband and wife	SWN Production Company, LLC	15.00%	LB 53/484	
	SWN Production Company, LLC	18.00%	LB 61/577	
et i i i e	SWN Production Company, LLC	16.00%	LB 53/593	
Ella Mae Hayman, a widow	SWN Production Company, LLC	15.00%	LB 53/388	
	SWN Production Company, LLC	18.00%	LB 63/243	
Estate of Donald W. Hanlon, by Dail Herrmann- Mehsling, Individually and as Personal Representative	SWN Production Company, LLC	16.00%	LB 62/351	
Gary P. Henthorn Sr. and Cheryl Henthorn, husband and	SWN Production Company, LLC	16.00%	LB 52/222	
wite				
	SWN Production Company, LLC SWN Production Company, LLC	16.00% 16.00%	LB 52/230 LB 53/569	
	SWN Production Company, LLC	16.00%	LB 55/246	
	SWN Production Company, LLC	18.00%		
			LB 61/608	
	SWN Production Company, LLC SWN Production Company, LLC	15.00% 16.00%	LB 53/337 LB 53/577	
	SWN Production Company, LLC	16.00%	LB 54/423	
	SWN Production Company, LLC			
Jeffrey Dale Smith, married, dealing in his sole and	over a roduction company, LLC	16.00%	LB 55/201	
	SWN Production Company, LLC	16.00%	LB 61/386	

1						
l			Jeffrey S. Checkan and Carey Checkan, husband and wife	SWN Production Company, LLC	16.00%	LB 55/738
l			Jennifer Lynne Arrick and Matthew D. Arrick, wife and	SWN Production Company, LLC	16.00%	IB 45/0
			husband John T. Cook, single	SWN Production Company, LLC	16.00%	LB 46/9
			Joseph R. Rohrig and Catherine Rohrig, husband and	SWN Production Company, LLC	15.00%	LB 45/688
l			wife Joseph W. Checkan and Darlene Checkan, husband and	SWN Froduction Company, LLC	15.00%	LB 53/168
l			wife	SWN Production Company, LLC	16.00%	LB 55/89
			Judith Corrigan, a single woman Judy L. Stevens, a widow	SWN Production Company, LLC	16.00%	LB 53/722
l	17)	4-CC19-191	Kandie Canavan, a married woman dealing in her sole	SWN Production Company, LLC	16.00%	LB 53/601
			and separate property Karen DeGarmo, a divorced woman	SWN Production Company, LLC	18.00%	LB 55/639
			Keith Michael Henthorn and Melissa Henthorn, husband	SWN Production Company, LLC	16.00%	LB 55/460
			and wife Kelleen Ann Simmonds and Ross Simmonds, wife and	SWN Production Company, LLC	16.00%	LB 53/313
			husband	SWN Production Company, LLC	18.00%	LB 61/602
			Kenneth Marsh Murphy, married, dealing in his sole and separate property	SWN Production Company, LLC	18.00%	LB 61/559
			Kent Lane Jones, Sr. and Wanda Jones, husband and	SWN Production Company, LLC	16.00%	ID EC/750
			wife	Switt Froduction Company, LEC	16.00%	LB 56/759
			Leonard Coulter and Debra Coulter, husband and wife	SWN Production Company, LLC	16.00%	LB 54/284
			Linda Sypolt, married, dealing in her sole and separate property	SWN Production Company, LLC	18.00%	LB 62/589
			Lisa Cain and Michael Cain, wife and husband	SWN Production Company, LLC	16.00%	LB 55/754
			Lisa Dawn Morris, a single woman Lynn Martin f/k/a Lynn Hamilton, single	SWN Production Company, LLC SWN Production Company, LLC	18.00%	LB 55/746
			Mark W. Hamilton and Cathy Hamilton, husband and		18.00%	LB 62/446
			wife Marshall Henthorn and Jennie Henthorn, husband and	SWN Production Company, LLC	18.00%	LB 62/536
			wife	SWN Production Company, LLC	15.00%	LB 53/412
			Mary Ann Lerch a/k/a Mary A. Adkins, a widow	SWN Production Company, LLC	16.00%	LB 55/185
			Merl J. Bell and Donna Lee Bell, husband and wife	SWN Production Company, LLC	15.00%	LB 52/246
			Mervin F. Wilson and Doreen A. Wilson, husband and wife	SWN Production Company, LLC	16.00%	LB 45/76
			Michael Corrigan, a married man dealing in his sole and			
			separate property	SWN Production Company, LLC	16.00%	LB 54/17
			Michael Smith, single Michelle L. DeGarmo, single	SWN Production Company, LLC SWN Production Company, LLC	16.00% 16.00%	LB 61/275 LB 46/72
			Nancy Jean Dillon, a widow	SWN Production Company, LLC	15.00%	LB 53/305
			Nancy Rice, married, dealing in her sole and separate property	SWN Production Company, LLC	18.00%	LB 62/512
			Pamela J. West, widowed	SWN Production Company, LLC	16.00%	LB 43/133
			Patricia Ann Nichols and Christopher J. Nichols, wife and husband	SWN Production Company, LLC	16.00%	LB 42/735
			Patricia Barnhart, a divorced woman	SWN Production Company, LLC	16.00%	LB 53/714
			Paul M. Fest and Rebecca G. Fest, husband and wife	SWN Production Company, LLC	16.00%	LB 55/701
			Paula M. Brown, divorced	SWN Production Company, LLC	16.00%	LB 42/728
			Peggy Schilling, widow Radiant Life Church	SWN Production Company, LLC	15.00%	LB 54/724
			Ramona E. Orton, a widow	SWN Production Company, LLC SWN Production Company, LLC	16.00% 15.00%	LB 55/238 LB 53/89
			Raymond Rutan and Kimberly Rutan, husband and wife	SWN Production Company, LLC	16.00%	LB 52/583
			Richard C. Wagner and Carol Wagner, husband and wife	SWN Production Company II C	16.00%	I D EE /120
			Richard L. Hildebrand, single	SWN Production Company, LLC	16.00%	LB 55/129
			Richard L. Smith, Jr. and Donna L. Smith, husband and	SWN Production Company, LLC	16.00%	LB 62/440
			wife Richard William Henthorn and Danita Henthorn.	over rounding company, are	16.00%	LB 44/279
			husband and wife	SWN Production Company, LLC	15.00%	LB 53/468
			Robert DeGarmo and Stefanie DeGarmo, husband and wife	SWN Production Company, LLC	16.00%	LB 52/782
			Robert Hawk and Barbara Hawk, husband and wife	SWN Production Company, LLC	19 00%	LB 62/262
			Robert L. Hambel, married, dealing in his sole and	5444 Froduction Company, ELC	18.00%	LB 62/363
			separate property	SWN Production Company, LLC	18.00%	LB 63/189
			Robert Smith, divorced Robert Svoboda and Kimberly Jo Svoboda, husband and	SWN Production Company, LLC	16.00%	LB 61/374
			wife	SWN Production Company, LLC	15.00%	LB 53/452
			Robert W. Junker and Carol Junker, husband and wife	SWN Production Company, LLC	16.00%	LB 52/567
			Robert Wood and Marcia Wood, husband and wife	SWN Production Company, LLC	16.00%	LB 54/431
			Rodney Green and Melody Elizabeth Hayman Green, husband and wife	SWN Production Company, LLC	15.00%	LB 54/25
			Roger Widner and Rebecca Widner, husband and wife	SWN Production Company, LLC	16.00%	LB 56/174
			Ron E. Michaux and MaryLynn Michaux, husband and	SWN Production Company, LLC	16.00%	
			P. U.S.			LB 44/8
			D. 110.0	SWN Production Company, LLC	16.00%	LB 54/399
				SWN Production Company, LLC SWN Production Company, LLC	16.00% 16.00%	LB 46/16 LB 54/407
			Sarah Elizabeth Parr, a single woman	SWN Production Company, LLC	15.00%	LB 53/508
			Shirley M. Friese, married, dealing herein with her	SWN Production Company, LLC	18.00%	LB 61/659
			separate property	SWN Production Company, LLC	18.00%	LB 63/183

		Susan A. Malson and William E. Malson, wife and husband	SWN Production Company, LLC	16.00%	LB 45/398	
		Susan Fodor, a widow	SWN Production Company, LLC	16.00%	LB 52/18	
		Susan Porter, widow Teresa Koski, a divorced woman	SWN Production Company, LLC SWN Production Company, LLC	16.00%	LB 54/391	
		Thomas E. Smith and Gloria C. Smith, husband and wife		16.00% 16.00%	LB 55/693 LB 45/69	
		Thomas Holloway, a single man	SWN Production Company, LLC	16.00%	LB 45/69 LB 55/254	
		Todd Smalley, a single man	SWN Production Company, LLC	16.00%	LB 54/477	
		Tonya R. DeGarmo	SWN Production Company, LLC	16.00%	LB 45/405	
		Vincent Ricci and Jerilyn Sandra Ricci, husband and wife		16.00%	LB 55/121	
		William A. Moyer and Sharon Moyer, husband and wife		16.00%	LB 55/113	
		William E. Henthorn, a single man William Gordon Moyer II and Caroline Susan Moyer, husband and wife	SWN Production Company, LLC SWN Production Company, LLC	15.00% 16.00%	LB 53/444 LB 54/485	
		William Kiehl and Barbara L. Kiehl, husband and wife	SWN Production Company, LLC	16.00%	LB 54/415	
STATE OF THE		SWN Production Company, LLC	Operator Owned		DB 420/451	
		Royalty Owner	UNLEASED	N/A	N/A	1.3889%
		David Greenberg and Ruth Greenberg, husband and wife	SWN Production Company, LLC	16.00%	LB 45/83	
		Samuel Greenberg and Beverly Greenberg Theodore Rudolph and Ethel L. Rudolph, husband and	SWN Production Company, LLC	16.00%	LB 44/191	
		wife	SWN Production Company, LLC	16.00%	LB 44/201	
		Helen M. Greenberg, a widow	SWN Production Company, LLC	18.00%	LB 53/65	
		Judi L. Smithco and Jeffrey Smithco, wife and husband	SWN Production Company, LLC	18.00%	LB 53/208	
			SWN Production Company, LLC	18.00%	LB 54/122	
		Stephanie Randell and Richard Randell, wife and husband	SWN Production Company, LLC	18.00%	LB 53/793	
18)	4-C19P-48	Blake Randell, a single man	SWN Production Company, LLC	18.00%	LB 54/1	
		Honore S. Galli & Robert D. Galli, wife and husband	SWN Production Company, LLC	18.00%	LB 54/90	
		Patricia A. Nutz and Michael A. Nutz Jr., wife and husband	SWN Production Company, LLC	18.00%	LB 54/169	
		John Murski and Julie A. Murski, husband and wife	SWN Production Company, LLC	18.00%	LB 54/317	
		Robert J. Greenberg and Laura Greenberg SWN Production Company, LLC SWN Production Company, LLC SWN Production Company, LLC SWN Production Company, LLC	SWN Production Company, LLC Operator Owned Minerals Operator Owned Minerals Operator Owned Minerals Operator Owned Minerals	18.00%	LB 55/97 DB 397/707 DB 397/673 DB 397/690 DB 411/669	
		SWN Production Company, LLC SWN Production Company, LLC	Operator Owned Minerals Operator Owned Minerals		DB 411/360 DB 411/363	
19)	4-CC23-51.23	Ridgetop Appalachia, LLC, a Delaware Limited Liability Company	SWN Production Company, LLC	18.00%	LB 61/450	0.0000%
20)	4-CC23-52-	Russell Greathouse and Linda Reeves Greathouse, husband and wife	SWN Production Company, LLC	18.00%	LB 39/52	0.0000%
21)	4-CC23-51.4	J. Russell Greathouse and Linda Reeves Greathouse, husband and wife	Chesapeake Appalachia, L.L.C. SWN Production Company, LLC	18.00%	LB 16/618	0.0000%
22)	4-CC23-63	Leonard Craig Boyce and Karen Marie Boyce, husband	SWN Production Company, LLC	16.00%	LB 30/480 LB 61/227	0.0000%
23)	4-CC23-64	and wife James Frederick Hilt and Mabel Irene Hilt, husband and	SWN Production Company, LLC	18.00%	LB 37/238	0.0000%
24)	4-CC23-66	wife Ronald R. Burda and Deborah J. Burda, husband and	Chesapeake Appalachia, L.L.C.	18.00%	LB 11/277	0.0000%
25)	4-CC23-68	wife	SWN Production Company, LLC Chesapeake Appalachia, L.L.C.		LB 30/480 LB 15/529	0.0000%
		Steven R. Miller and Melissa Miller, husband and wife	SWN Production Company, LLC	18.00%	LB 30/480	0.0000%
26)	4-CC23-69.1	James R. Means and Della A. Means, husband and wife	SWN Production Company, LLC	16.00%	LB 36/417	
27)	4-CC23-70	Victor M. Wigal and Mary L. Rensi	Chesapeake Appalachia, L.L.C. SWN Production Company, LLC	18.00%	LB 14/189 LB 30/480	0.0000%
28)	4-CC23-72	Victor M. Wigal and Mary L. Rensi	Chesapeake Appalachia, L.L.C. SWN Production Company, LLC	18.00%	LB 14/189 LB 30/480	0.0000%
		Niles M. Young, Sr. and Bonnie Young, husband and wife		18.00%	LB 40/422	0.0000%
24'		Joseph B. Haught and Lisa A. Haught, husband and wife	SWN Production Company, LLC	18.00%	LB 41/502	
29)	4-CC23-114	David W. Haught, Jr. and Jean A. Haught, husband and wife	SWN Production Company, LLC	18.00%	LB 43/4	
		Crystal Hoit Rogerson, married, dealing in her separate property	SWN Production Company, LLC	18.00%	LB 62/458	
		Niles M. Young, Sr. and Bonnie Young, husband and wife	SWN Production Company, LLC	18,00%	LB 40/422	0.0000%
		Joseph B. Haught and Lisa A. Haught, husband and wife	SWN Production Company LLC	18.00%	LB 41/502	
30)	4-CC23-113	David W. Haught, Jr. and Jean A. Haught, husband and	SWN Production Company, LLC	18.00%	LB 43/4	
		wife Crystal Hoit Rogerson, married, dealing in her separate	SWN Production Company, LLC	18.00%	LB 62/458	
31)	4-CC23-106	property James Burns a/k/a James Lee Burns and Sharon Burns	SWN Production Company, LLC	18.00%	LB 52/355	0.0000%
32)	4-CC23-105	a/k/a Sharon Kay Burns, husband and wife James Burns a/k/a James Lee Burns and Sharon Burns	Military is a second of the se	100000000000000000000000000000000000000	16	0.0000%
200	XX-01032-VXX-050-VXX-VX	a/k/a Sharon Kay Burns, husband and wife Lester G. Taylor, married, dealing in his separate	SWN Production Company, LLC	18.00%	LB 52/355	0.0000%
33)	4-CC23-104	property Lester G. Taylor, married, dealing in his separate	SWN Production Company, LLC	18.00%	LB 62/43	0.0000%
34)	4-CC23-103	property	SWN Production Company, LLC	18.00%	LB 62/37	5,0000%

35)	4-CC23-102	Dave R. Carbasho and Stefanie Carbasho, husband and wife	SWN Production Company, LLC	17.00%	LB 39/630	0.0000
36)	4-CC23-101	Robert Allen Griffith, single	SWN Production Company, LLC			
	2017/02/2000/02/2000	Howard Fell, as Executor of the Estate of Howard Clare		18.00%	LB 61/444	0.0000
37)	4-CC23-100	Fell	Chesapeake Appalachia, L.L.C. SWN Production Company, LLC	18.00%	LB 15/323	0.0000
e e e	VI-1040004001400140000	TO ANALYSIS W 20 S			LB 30/480	
38)	4-CC23-86	Samuel Hubbard, married	Chesapeake Appalachia, L.L.C. SWN Production Company, LLC	18.00%	LB 13/381	0.0000
	The Control Control Control	Howard F. Fell, a married man dealing in his sole and	SWN Froduction Company, LLC		LB 30/480	
39)	4-CC23-97	separate property	SWN Production Company, LLC	18.00%	LB 56/13	0.0000
	No. 200 (1990)	Howard F. Fell, a married man dealing in his sole and				
40)	4-CC23-96	separate property	SWN Production Company, LLC	18.00%	LB 56/13	0.0000
			AT A SHOULD BE SEEN TO SHE SHOULD BE		20 00/25	
41)	4-CC23-95	William E. Watson and Mara L. Watson, husband and wife	SWN Production Company, LLC	18.00%	LB 36/119	0.0000
		Wast Vissis is Deposits on the CT		(CONTRACT)	10 00/113	
42)	Rabbit Hill Road	Highways	SWN Production Company, LLC	20.00%	PENDING	0.00009
275111		Jeffrey R. McDonough and Charlotte D. McDonough,		Name of the last o	TEMPINO	
43)	4-CC23-91	formerly known as Charlotte D. Rothwell, husband and	Chesapeake Appalachia, L.L.C.		LB 28/442	0.00009
43)	7-0023-31	wife	SWN Production Company, LLC	18.00%	LB 30/480	
		wife				
44)	4-CC23-92	Mark H. Cooper, a single man	Chesapeake Appalachia, L.L.C.	18.00%	LB 12/581	0.00009
	Machinetes		SWN Production Company, LLC	10.0078	LB 30/480	
45)	Washington Pike	West Virginia Department of Transportation, Division of	SWN Production Company, LLC	20.00%	PENDING	0.00009
2007	rike	Highways		25.0070		
46)	3-B23R-66	Carmella Rita Bucy, a single woman	Chesapeake Appalachia, L.L.C.	18.00%	LB 21/281	0.00009
73		grant and the state of the stat	SWN Production Company, LLC	10.00%	LB 30/480	
47)	3-B23R-67	Carmella Rita Bucy, a single woman	Chesapeake Appalachia, L.L.C.	19 000/	LB 21/281	0.00009
			SWN Production Company, LLC	18.00%	LB 30/480	
48)	3-B23R-73	Carmella Rita Bucy, a single woman	Chesapeake Appalachia, L.L.C.	10 000/	LB 21/281	0.00009
			SWN Production Company, LLC	18.00%	LB 30/480	
49)	3-B23R-72	Carmella Rita Bucy, a single woman	Chesapeake Appalachia, L.L.C.		LB 21/281	0.00009
/	3-DE311-72	Carmena Kita Bucy, a single woman	SWN Production Company, LLC	18.00%	LB 30/480	0.0000,
50)	3-B23R-71	Keith Jay Fischer, f/k/a Keith Jay Fish, and Kerri E.	Chesapeake Appalachia, L.L.C.		LB 19/192	0.00009
30)	3-D23N-71	Fischer, f/k/a Kerry E. Fish, husband and wife	SWN Production Company, LLC	18.00%	LB 30/480	0.0000,
51)	3-B28-50	CII- Dit- D	Chesapeake Appalachia, L.L.C.		LB 21/281	0.00009
31)	3-020-30	Carmella Rita Bucy, a single woman	SWN Production Company, LLC	18.00%	LB 30/480	0.0000
		Virginia H. Hensler a/k/a, Virginia Hope Hensler, a	The state of the s		LB 30/480	0.00000
		widow and not remarried, appearing herein by and				0.00009
1200	(9)(2)(A)(1)(9)(C)(0)(1)(1)(A)	through her Agent and Attorney In Fact William M.	Chesapeake Appalachia, L.L.C.		712721-1207	
52)	3-B23S-4.2	Hensler by Power of Attorney dated August 31, 2011		18.00%	LB 21/528	
		and Recorded in Deed Book 335 at Page, 709 in Brooke	SWN Production Company, LLC		LB 30/480	
		County, West Virginia				
53)	3-B28D-5	Brooke County Public Service District	cum a 1 d a			
54)	3-B28D-6	Brooke County Public Service District	SWN Production Company, LLC	18.00%	LB 56/520	0.0000%
55)	3-B28D-19	Brooke County Public Service District	SWN Production Company, LLC	18.00%	LB 45/335	0.00009
56)	3-B28D-36	Brooke County Public Service District	SWN Production Company, LLC	18.00%	LB 56/520	0.00009
		Brooke County Public Service District	SWN Production Company, LLC	18.00%	LB 56/520	0.0000%
57)	3-B28D-11	Brooke County Public Service District	SWN Production Company, LLC	18.00%	LB 56/520	0.00009
58)	3-B28D-12	Brooke County Public Service District	SWN Production Company, LLC	18.00%	LB 56/520	0.0000%
59)	3-B28D-13	Brooke County Public Service District	SWN Production Company, LLC	18.00%	LB 56/520	0.0000%
60)	3-B28D-14.1	Wayne E. Hilt and Garnett Hilt, husband and wife	SWN Production Company, LLC	18.00%	LB 42/585	0.0000%
61)	3-B28D-15	Lori K. Trikones F/K/A Lori K. Wilson, a married woman	SWN Production C	57340047854450744007-	tereprostativamento	0.0000%
- 1		deaing herein with her separate property	SWN Production Company, LLC	18.00%	LB 47/180	
62)	3-B28D-44	Robert F. Folk, married, dealing in his sole and separate	CWAI Designation C	215120000000000000000000000000000000000	SASSISSAS SPANNETS	0.0000%
	3 0200 -4	property, and Amy Folk, his wife	SWN Production Company, LLC	14.00%	LB 34/28	0.00007
63)	3-B28D-45	Kurt E. Campbell and Nancy A. Campbell, husband and	cum n 1			0.0000%
201	3-0230-43	wife	SWN Production Company, LLC	14.00%	LB 34/33	0.0000%
64)	3-B28-51	Elizabeth Ann Detter - A. J. Fill 1	Chesapeake Appalachia, L.L.C.		LB 17/99	0.0000%
J-1/	2003-000-000-000-000-000-000-000-000-000	Elizabeth Ann Potter, a/k/a Elizabeth A. Potter, a widow	SWN Production Company, LLC	18.00%	LB 30/480	0.0000%
65)	Pierce Run	West Virginia Department of Transportation, Division of		00000000000	55000000000	0.0000%
001		Highways	SWN Production Company, LLC	20.00%	PENDING	0.00007
		Richard P. Gist, a married man doing business in his sole	Fortuna Energy Inc.	Alemana	LB 10/61	0.0000%
		and separate interest	SWN Production Company, LLC	12.50%		0.0000%
ce)			Fortuna Energy Inc.		LB 30/480	
66)	3-B28-66	Virginia Gist Abblitt, single		12.50%	LB 10/67	
			SWN Production Company, LLC		LB 30/480	
		Ann Gist Levin, widow	Fortuna Energy Inc.	12.50%	LB 10/69	
		Richard P. Gist, a married man doing business in his sole	SWN Production Company, LLC		LB 30/480	
			Fortuna Energy Inc.		LB 10/61	0.0000%
		and constate interest		12.50%		
KON-74	10	and separate interest	SWN Production Company, LLC	12.50%	LB 30/480	
67)		and separate interest Virginia Gist Abblitt, single	SWN Production Company, LLC Fortuna Energy Inc.		LB 30/480 LB 10/67	
67)		and separate interest Virginia Gist Abblitt, single	SWN Production Company, LLC	12.50%		
67)	3-B28-65	and separate interest Virginia Gist Abblitt, single Ann Gist Levin, widow	SWN Production Company, LLC Fortuna Energy Inc.		LB 10/67	



SWN Production Company, LLC 1500 Fort Pierpont Dr, Ste 201 Morgantown, WV 26508 Tel: 304 884 1610 Fax: 304 471 2497 www.swn.com

April 12, 2023

Mr. Charles Brewer WV DEP Office of Oil & Gas 601 57th St., SE Charleston, WV 25304

RE: SWN's proposed New Well: Nick Ballato BRK 8H in Brooke County, West Virginia, Drilling under St. Johns Run Road, Cross Creek Road, Doman Street, Rabbit Hill Road, Washington Pike, Bonnie Beth Drive, Pierce Run Hollow Road, Bradys Ridge Road, Genteel Ridge Road, and Chesapeake Drive.

Dear Mr. Brewer:

SWN Production Company, LLC ("SWN") is applying for a drilling permit for the above referenced well. The State of West Virginia has raised some concern as to SWN's right to drill under St. Johns Run Road, Cross Creek Road, Doman Street, Rabbit Hill Road, Washington Pike, Bonnie Beth Drive, Pierce Run Hollow Road, Bradys Ridge Road, Genteel Ridge Road, and Chesapeake Drive. Please be advised that SWN has leased all mineral owners under said route as it relates to the above-referenced well and unit.

Thank you.

Sincerely,

Cooper Farish Staff Landman

SWN Production Company, LLC

R2 Nt°

WW-PN (11-18-2015)

Horizontal Natural Gas Well Work Permit Application Notice By Publication

Notice is he	ereby given:
--------------	--------------

Pursuant to West Virginia Code 22-6A-10(e) prior to filing an application for a permit for a horizontal well the applicant shall publish in the county in which the well is located or is proposed to be located a Class II legal advertisement.

Procks County Position	10 74110 41 02 25 1	proposed to be	roduced it Chass II leg	ar advertiscinent.
Paper: Brooke County Review				
Public Notice Date: March 31, 2023 & April 7	, 2023			9
The following applicant intends to apply for a surface excluding pipelines, gathering lines and any thirty day period.	horizontal na d roads or uti	tural well work	k permit which distur n two hundred ten tho	bs three acres or more of busand gallons of water in
Applicant: SWN Production Company, LLC		Well Nun	nber: Nick Ballato BF	RK 8H
Address: 1300 Fort Pierpont Dr., Suite 201				
Morgantown, WV 26508		*		
Business Conducted: Natural gas production Location –	i.			
State: West Virginia		County:	Brooke	
District: Cross Creek		Quadrangle:	Steubenville East	
UTM Coordinate NAD83 Northing:	4,462,301			
UTM coordinate NAD83 Easting: Watershed: Upper Ohio North	536,937			
Coordinate Conversion: To convert the coordinates above into longitude Electronic notification: To receive an email when applications have been http://www.dep.wv.gov/insidedep/Pages/DEPM Reviewing Applications: Copies of the proposed permit application may headquarters, located at 601 57 th Street, SE Chaproposed permit application will cost \$15, whet calling the office or by sending an email to DEE	en received or lailingLists.as be reviewed a narleston, WV ther mailed or	issued by the (px to sign up. t the WV Deparation 25304 (304-9) obtained at DE	Office of Oil and Gas artment of Environme 26-0450). Full copie	ental Protection
Submitting Comments: Comments may be submitted online at https://arthub.nlm.nd Review, Office of Oil and Gas, 601 57 th Street, and operator when using this option.	ops.dep.wv.go SE Charlestor	ov/oog/commer n, WV 25304.	nts/comments.cfm, or Please reference the o	by letter to Permit county, well number,
Regardless of format for comment submissions, application is received by the Office of Oil and	they must be Gas.	received no la	ter than thirty days af	ter the permit RECEIVED Office Of Oil and Gas
For information related to horizontal drilling vis	sit: <u>5,000.dep.</u>		gus pages de fault as	APR 1 8 7073
				WV Department of Environmental Protection

STATE OF WEST VIRGINIA DEPARTMENT OF ENVIRONMENTAL PROTECTION, OFFICE OF OIL AND GAS **NOTICE CERTIFICATION**

Date of Notic	ce Certification:	API No. 47- 009	ETW TORK
	.,,	Operator's Well N	Nick Ballato BRK 8H
		Well Pad Name:	
Notice has I			75177734
Pursuant to th	ne provisions in West Virginia Code	§ 22-6A, the Operator has provided the required pa	arties with the Notice Forms listed
below for the	tract of land as follows:	1	7
State:	West Virginia	Easting: 536,936	93
County:	009- Brooke	UTM NAD 83 Lasting. 355,350 Northing: 4,462,30	0.74
District:	Cross Creek		s Run Road
Quadrangle:	Steubenville East	Generally used farm name: Nick Bal	ato BRK
Watershed:	Upper Ohio North		
information re of giving the requirements Virginia Code	ed the owners of the surface describ equired by subsections (b) and (c), se surface owner notice of entry to su of subsection (b), section sixteen o	chall contain the following information: (14) A cerbed in subdivisions (1), (2) and (4), subsection (ection sixteen of this article; (ii) that the requirement prevention is a subsection (a), section ten of the fithis article were waived in writing by the surfacender proof of and certify to the secretary that the fit.	b), section ten of this article, the nt was deemed satisfied as a result his article six-a; or (iii) the notice ace owner; and Pursuant to West
that the Oper	West Virginia Code § 22-6A, the Oprator has properly served the require ECK ALL THAT APPLY	perator has attached proof to this Notice Certificated parties with the following:	OOG OFFICE USE ONLY
П 1. NOТ	TICE OF SEISMIC ACTIVITY or	■ NOTICE NOT REQUIRED BECAUSE NO SEISMIC ACTIVITY WAS CONDUCTED	☐ RECEIVED/ NOT REQUIRED
■ 2. NOT	TICE OF ENTRY FOR PLAT SURV	TEY or NO PLAT SURVEY WAS CONDUC	TED RECEIVED
■ 3. NOT	TICE OF INTENT TO DRILL or	☐ NOTICE NOT REQUIRED BECAUSE NOTICE OF ENTRY FOR PLAT SURVEY WAS CONDUCTED or	☐ RECEIVED/ NOT REQUIRED
		☐ WRITTEN WAIVER BY SURFACE OWN (PLEASE ATTACH)	JER
■ 4. NOT	TICE OF PLANNED OPERATION		RECEIVED
■ 5. PUB	LIC NOTICE		☐ RECEIVED
■ 6. NOT	TICE OF APPLICATION		☐ RECEIVED
L			

Required Attachments:

The Operator shall attach to this Notice Certification Form all Notice Forms and Certifications of Notice that have been provided to the required parties and/or any associated written waivers. For the Public Notice, the operator shall attach a copy of the Class II Legal Advertisement with publication date verification or the associated Affidavit of Publication. The attached Notice Forms and Certifications of Notice shall serve as proof that the required parties have been noticed as required under West Virginia Code § 22-6A. Pursuant to West Virginia Code § 22-6A-11(b), the Certification of Notice to the person may be made by affidavit of personal service, the return receipt card or other postal receipt for certified mailing.

Certification of Notice is hereby given:

THEREFORE, I Brittany Woody , have read and understand the notice requirements within West Virginia Code § 22-6A. I certify that as required under West Virginia Code § 22-6A, I have served the attached copies of the Notice Forms, identified above, to the required parties through personal service, by registered mail or by any method of delivery that requires a receipt or signature confirmation. I certify under penalty of law that I have personally examined and am familiar with the information submitted in this Notice Certification and all attachments, and that based on my inquiry of those individuals immediately responsible for obtaining the information, I believe that the information is true, accurate and complete. I am aware that there are significant penalties for submitting false information, including the possibility of fine and imprisonment.

Well Operator: SWN Production Co., LLC

By:

Brittany Woody

Its:

Senior Regulatory

Telephone:

304-884-1610

Address:

1300 Fort Pierpont Dr., Suite 201

Morgantown, WV 26508 Facsimile:

304-884-1690

Email:

Brittany_Woody@swn.com

NOTARY SEAL

JEANETTE M. GUTTLIEP Notary Public Official Seal State of West Virginia My Comm. Expires Oct 1, 2024

Simpson Avenue Clarksburg WV 26301

day of September

My Commission Expires

Oil and Gas Privacy Notice:

The Office of Oil and Gas processes your personal information, such as name, address and telephone number, as part of our regulatory duties. Your personal information may be disclosed to other State agencies or third parties in the normal course of business or as needed to comply with statutory or regulatory requirements, including Freedom of Information Act requests. Our office will appropriately secure your personal information. If you have any questions about our use or your personal information, please contact DEP's Chief Privacy Officer at depprivacyofficer@wv.gov.

WW-6A (9-13)

4700900334

API NO. 47- 009

OPERATOR WELL NO. Nick Ballato BRK 8H

Well Pad Name: Nick Ballato BRK.

STATE OF WEST VIRGINIA DEPARTMENT OF ENVIRONMENTAL PROTECTION, OFFICE OF OIL AND GAS NOTICE OF APPLICATION

Notice Time Requirement: notice shall be prov	ided no later t	han the filing date of permit application.
Date of Notice: Ull Date Permit Applica		47
		PPROVAL FOR THE F AN IMPOUNDMENT OR PIT
Delivery method pursuant to West Virginia C	ode § 22-6A-	10(b)
☐ PERSONAL ☑ REGISTERED MAIL		HOD OF DELIVERY THAT REQUIRES A EIPT OR SIGNATURE CONFIRMATION
registered mail or by any method of delivery that resediment control plan required by section seven of the surface of the tract on which the well is or is provided in the erosion and sediment control plan required by the proposed described in the erosion and sediment control plan and operator or lessee, in the event the tract of land on womer coal seams; (4) The owners of record of the swell work, if the surface tract is to be used for the proposed well work activity is to take place. (c)(1) I subsection (b) of this section hold interests in the larecords of the sheriff required to be maintained purprovision of this article to the contrary, notice to a larecords.	poundment or a quires a receipt this article, and apposed to be losed well work, submitted pursuyhich the well aufface tract or talacement, constitution and within on stic animals; and for more than the mods, the application and the section that the section is not attor shall also article; and also article articles and the application articles articles articles articles articles articles articles articles articles are articles articles articles are articles articles are articles	te of the application, the applicant for a permit for any well work or for a pit as required by this article shall deliver, by personal service or by tor signature confirmation, copies of the application, the crosion and the well plat to each of the following persons: (1) The owners of record of cated; (2) The owners of record of the surface tract or tracts overlying the if the surface tract is to be used for roads or other land disturbance as unant to subsection (c), section seven of this article; (3) The coal owner, proposed to be drilled is located [sic] is known to be underlain by one or racts overlying the oil and gas leasehold being developed by the proposed truction, enlargement, alteration, repair, removal or abandonment of any Any surface owner or water purveyor who is known to the applicant to be thousand five hundred feet of the center of the well pad which is used to ad (6) The operator of any natural gas storage field within which the rece tenants in common or other co-owners of interests described in the antimay serve the documents required upon the person described in the leight, article one, chapter eleven-a of this code. (2) Notwithstanding any of notice to a landowner, unless the lien holder is the landowner. W. Va. provide the Well Site Safety Plan ("WSSP") to the surface owner and any gas provided in section 15 of this rule.
☐ Application Notice ☐ WSSP Notice ☐ E&	S Plan Notice	e Well Plat Notice is hereby provided to:
SURFACE OWNER(s)		COAL OWNER OR LESSEE
Name: Nick Ballato	_	Name: Nicholas Ballato, Christopher & Ruth Ballato
Address: 556 Rear Rockdale Road	<u>-</u> 0	Address: 556 Rear Rockdale Road
Follansbee, WV 26037	_	Follansbee, WV 26037
Name: Christopher Ballato	-	□ COAL OPERATOR
Address: 43 Richie Dr	_	Name:
Wellsburg, WV 26070	_	Address:
☐ SURFACE OWNER(s) (Road and/or Other Dis		
Name:	_	☑ SURFACE OWNER OF WATER WELL
Address:	_	AND/OR WATER PURVEYOR(s)
		Name: See Attachment 13
Name:	-	Address:
Address:	_	
		OPERATOR OF ANY NATURAL GAS STORAGE FIELD
☐ SURFACE OWNER(s) (Impoundments or Pits)		Name:
Name:		Address:
Address:	-	
	-	*Please attach additional forms if necessary

WW-6A (8-13)

API NO. 47- 009

OPERATOR WELL NO. Nick Ballato BRK 8H

Well Pad Name: Nick Ballato BRK

Notice is hereby given:

Pursuant to West Virginia Code § 22-6A-10(b), notice is hereby given that the undersigned well operator has applied for a permit for well work or for a certificate of approval for the construction of an impoundment or pit.

This Notice Shall Include:

Pursuant to W. Va. Code § 22-6A-10(b), this notice shall include: (1) copies of the application; (2) the erosion and sediment control plan required by section seven of this article; and (3) the well plat.

Pursuant to W. Va. Code § 22-6A-10(f), this notice shall include: (1) a statement of the time limits for filing written comments; (2) who may file written comments; (3) the name and address of the secretary for the purpose of filing the comments and obtaining additional information; and (4) a statement that the persons may request, at the time of submitting written comments, notice of the permit decision and a list of persons qualified to test water.

Pursuant to W. Va. Code R. § 35-8-5.7.a, the operator shall provide the Well Site Safety Plan to the surface owner and any water purveyor or surface owner subject to notice and water testing as provided in section 15 of this rule.

Pursuant to W. Va. Code R. § 35-8-15.2.c, this notice shall: (1) contain a statement of the surface owner's and water purveyor's right to request sampling and analysis; (2) advise the surface owner and water purveyor of the rebuttable presumption for contamination or deprivation of a fresh water source or supply; advise the surface owner and water purveyor that refusal to allow the operator to conduct a pre-drilling water well test constitutes a method to rebut the presumption of liability; (3) advise the surface owner and water purveyor of his or her independent right to sample and analyze any water supply at his or her own expense; advise the surface owner and water purveyor whether or not the operator will utilize an independent laboratory to analyze any sample; and (4) advise the surface owner and or water purveyor that he or she can obtain from the Chief a list of water testing laboratories in the subject area capable of and qualified to test water supplies in accordance with standard acceptable methods.

Additional information related to horizontal drilling may be obtained from the Secretary, at the WV Department of Environmental Protection headquarters, located at 601 57th Street, SE, Charleston, WV 25304 (304-926-0450) or by visiting www.dep.wv.gov/oil-and-gas/pages/default.aspx.

Well Location Restrictions

Pursuant to W. Va. Code § 22-6A-12, Wells may not be drilled within two hundred fifty feet measured horizontally from any existing water well or developed spring used for human or domestic animal consumption. The center of well pads may not be located within six hundred twenty-five feet of an occupied dwelling structure, or a building two thousand five hundred square feet or larger used to house or shelter dairy cattle or poultry husbandry. This limitation is applicable to those wells, developed springs, dwellings or agricultural buildings that existed on the date a notice to the surface owner of planned entry for surveying or staking as provided in section ten of this article or a notice of intent to drill a horizontal well as provided in subsection (b), section sixteen of this article was provided, whichever occurs first, and to any dwelling under construction prior to that date. This limitation may be waived by written consent of the surface owner transmitted to the department and recorded in the real property records maintained by the clerk of the county commission for the county in which such property is located. Furthermore, the well operator may be granted a variance by the secretary from these distance restrictions upon submission of a plan which identifies the sufficient measures, facilities or practices to be employed during well site construction, drilling and operations. The variance, if granted, shall include terms and conditions the department requires to ensure the safety and protection of affected persons and property. The terms and conditions may include insurance, bonding and indemnification, as well as technical requirements. (b) No well pad may be prepared or well drilled within one hundred feet measured horizontally from any perennial stream, natural or artificial lake, pond or reservoir, or a wetland, or within three hundred feet of a naturally reproducing trout stream. No well pad may be located within one thousand feet of a surface or ground water intake of a public water supply. The distance from the public water supply as identified by the department shall be measured as follows: (1) For a surface water intake on a lake or reservoir, the distance shall be measured from the boundary of the lake or reservoir. (2) For a surface water intake on a flowing stream, the distance shall be measured from a semicircular radius extending upstream of the surface water intake. (3) For a groundwater source, the distance shall be measured from the wellhead or spring. The department may, in its discretion, waive these distance restrictions upon submission of a plan identifying sufficient measures, facilities or practices to be employed during well site construction, drilling and operations to protect the waters of the state. A waiver, if granted, shall impose any permit conditions as the secretary considers necessary. (c) Notwithstanding the foregoing provisions of this section, nothing contained in this section prevents an operator from conducting the activities permitted or authorized by a Clean Water Act Section 404 permit or other approval from the United States Army Corps of Engineers within any waters of the state or within the restricted areas referenced in this section. (d) The well location restrictions set forth in this section shall not apply to any well on a multiple well pad if at least one of the wells was permitted prior to the effective date of this article. (e) The secretary shall, by December 31, 2012, report to the Legislature on the noise, light, dust and volatile organic compounds generated by the drilling of horizontal wells as they relate to the well location restrictions regarding occupied dwelling structures pursuant to this section. Upon a finding, if any, by the secretary that the well location restrictions regarding occupied dwelling structures are inadequate or otherwise require alteration to address the items

API NO. 47-7009 0 0 0 0 3 3 4
OPERATOR WELL NO. Nick Ballato BRK 8H

Well Pad Name: Nick Ballato BRK

examined in the study required by this subsection, the secretary shall have the authority to propose for promulgation legislative rules establishing guidelines and procedures regarding reasonable levels of noise, light, dust and volatile organic compounds relating to drilling horizontal wells, including reasonable means of mitigating such factors, if necessary.

Water Well Testing:

Pursuant to West Virginia Code § 22-6A-10(d), notification shall be made, with respect to surface landowners identified in subsection (b) or water purveyors identified in subdivision (5), subsection (b) of this section, of the opportunity for testing their water well. The operator shall provide an analysis to such surface landowner or water purveyor at their request.

Water Testing Laboratories:

Pursuant to West Virginia Code § 22-6A-10(i), persons entitled to notice pursuant to subsection (b) of this section may contact the department to ascertain the names and locations of water testing laboratories in the subject area capable and qualified to test water supplies in accordance with standard accepted methods. In compiling that list of names the department shall consult with the state Bureau for Public Health and local health departments. A surface owner and water purveyor has an independent right to sample and analyze any water supply at his or her own expense. The laboratory utilized by the operator shall be approved by the agency as being certified and capable of performing sample analyses in accordance with this section.

Rebuttable Presumption for Contamination or Deprivation of a Fresh Water Source or Supply:

W. Va. Code § 22-6A-18 requires that (b) unless rebutted by one of the defenses established in subsection (c) of this section, in any action for contamination or deprivation of a fresh water source or supply within one thousand five hundred feet of the center of the well pad for horizontal well, there is a rebuttable presumption that the drilling and the oil or gas well or either was the proximate cause of the contamination or deprivation of the fresh water source or supply. (c) In order to rebut the presumption of liability established in subsection (b) of this section, the operator must prove by a preponderance of the evidence one of the following defenses: (1) The pollution existed prior to the drilling or alteration activity as determined by a predrilling or prealteration water well test. (2) The landowner or water purveyor refused to allow the operator access to the property to conduct a predrilling or prealteration water well test. (3) The water supply is not within one thousand five hundred feet of the well. (4) The pollution occurred more than six months after completion of drilling or alteration activities. (5) The pollution occurred as the result of some cause other than the drilling or alteration activity. (d) Any operator electing to preserve its defenses under subdivision (1), subsection (c) of this section shall retain the services of an independent certified laboratory to conduct the predrilling or prealteration water well test. A copy of the results of the test shall be submitted to the department and the surface owner or water purveyor in a manner prescribed by the secretary. (e) Any operator shall replace the water supply of an owner of interest in real property who obtains all or part of that owner's supply of water for domestic, agricultural, industrial or other legitimate use from an underground or surface source with a comparable water supply where the secretary determines that the water supply has been affected by contamination, diminution or interruption proximately caused by the oil or gas operation, unless waived in writing by that owner. (f) The secretary may order the operator conducting the oil or gas operation to: (1) Provide an emergency drinking water supply within twenty-four hours; (2) Provide temporary water supply within seventy-two hours; (3) Within thirty days begin activities to establish a permanent water supply or submit a proposal to the secretary outlining the measures and timetables to be used in establishing a permanent supply. The total time in providing a permanent water supply may not exceed two years. If the operator demonstrates that providing a permanent replacement water supply cannot be completed within two years, the secretary may extend the time frame on case-by-case basis; and (4) Pay all reasonable costs incurred by the real property owner in securing a water supply. (g) A person as described in subsection (b) of this section aggrieved under the provisions of subsections (b), (e) or (f) of this section may seek relief in court... (i) Notwithstanding the denial of the operator of responsibility for the damage to the real property owner's water supply or the status of any appeal on determination of liability for the damage to the real property owner's water supply, the operator may not discontinue providing the required water service until authorized to do so by the secretary or a court of competent jurisdiction.

Written Comment:

Pursuant to West Virginia Code § 22-6A-11(a), all persons described in subsection (b), section ten of this article may file written comments with the secretary as to the location or construction of the applicant's proposed well work within thirty days after the application is filed with the secretary. All persons described in West Virginia Code § 22-6A-10(b) may file written comments as to the location or construction of the applicant's proposed well work to the Secretary at:

Chief, Office of Oil and Gas Department of Environmental Protection 601 57th St. SE Charleston, WV 25304 (304) 926-0450

Such persons may request, at the time of submitting written comments, notice of the permit decision and a list of persons qualified to test water. **NOTE: YOU ARE NOT REQUIRED TO FILE ANY COMMENT.**

WW-6A (8-13) 4700900334

API NO. 47- 009

OPERATOR WELL NO. Nick Ballato BRK 8H

Well Pad Name: Nick Ballato BRK

Time Limits and Methods for Filing Comments.

The law requires these materials to be served on or before the date the operator files its Application. You have THIRTY (30) DAYS after the filing date to file your comments. Comments must be filed in person or received in the mail by the Chief's office by the time stated above. You may call the Chief's office to be sure of the date. Check with your postmaster to ensure adequate delivery time or to arrange special expedited handling. If you have been contacted by the well operator and you have signed a "voluntary statement of no objection" to the planned work described in these materials, then the permit may be issued at any time.

Pursuant to West Virginia Code § 22-6A-11(c)(2), Any objections of the affected coal operators and coal seam owners and lessees shall be addressed through the processes and procedures that exist under sections fifteen, seventeen and forty, article six of this chapter, as applicable and as incorporated into this article by section five of this article. The written comments filed by the parties entitled to notice under subdivisions (1), (2), (4), (5) and (6), subsection (b), section ten of this article shall be considered by the secretary in the permit issuance process, but the parties are not entitled to participate in the processes and proceedings that exist under sections fifteen, seventeen or forty, article six of this chapter, as applicable and as incorporated into this article by section five of this article.

Comment Requirements

Your comments must be in writing and include your name, address and telephone number, the well operator's name and well number and the approximate location of the proposed well site including district and county from the application. You may add other documents, such as sketches, maps or photographs to support your comments.

Disclaimer: All comments received will be placed on our web site http://www.dep.wv.gov/oil-and-gas/Horizontal-Permits/Pages/default.aspx and the applicant will automatically be forwarded an email notice that such comments have been submitted. The applicant will be expected to provide a response to comments submitted by any surface owner, water purveyor or natural gas storage operator noticed within the application.

Permit Denial or Condition

The Chief has the power to deny or condition a well work permit. Pursuant to West Virginia Code § 22-6A-8(d), the permit may not be issued or be conditioned, including conditions with respect to the location of the well and access roads prior to issuance if the director determines that:

- (1) The proposed well work will constitute a hazard to the safety of persons;
- (2) The plan for soil erosion and sediment control is not adequate or effective;
- (3) Damage would occur to publicly owned lands or resources; or
- (4) The proposed well work fails to protect fresh water sources or supplies.

A permit may also be denied under West Virginia Code § 22-6A-7(k), the secretary shall deny the issuance of a permit if the secretary determines that the applicant has committed a substantial violation of a previously issued permit for a horizontal well, including the applicable erosion and sediment control plan associated with the previously issued permit, or a substantial violation of one or more of the rules promulgated under this article, and in each instance has failed to abate or seek review of the violation within the time prescribed by the secretary pursuant to the provisions of subdivisions (1) and (2), subsection (a), section five of this article and the rules promulgated hereunder, which time may not be unreasonable.

Pursuant to West Virginia Code § 22-6A-10(g), any person entitled to submit written comments to the secretary pursuant to subsection (a), section eleven of this article, shall also be entitled to receive from the secretary a copy of the permit as issued or a copy of the order modifying or denying the permit if the person requests receipt of them as a part of the written comments submitted concerning the permit application. Such persons may request, at the time of submitting written comments, notice of the permit decision and a list of persons qualified to test water.

WW-6A (8-13)

4700900334

API NO. 47- 009

OPERATOR WELL NO. Nick Ballato BRK 8H

Well Pad Name: Nick Ballato BRK

Notice is hereby given by:

Well Operator: SWN Production Co., LLC

Telephone: 304-884-1610

Email: Brittany_Woody@swn.com

Address: 1300 Fort Pierpont Dr., Suite 201

Morgantown, WV 26508

Facsimile: 304-884-1690

Oil and Gas Privacy Notice:

The Office of Oil and Gas processes your personal information, such as name, address and telephone number, as part of our regulatory duties. Your personal information may be disclosed to other State agencies or third parties in the normal course of business or as needed to comply with statutory or regulatory requirements, including Freedom of Information Act requests. Our office will appropriately secure your personal information. If you have any questions about our use or your personal information, please contact DEP's Chief Privacy Officer at depprivacyofficer@wv.gov.



Subscribed and sworn before me this

day of

Notary Public

My Commission Expires

0/01/24

Operator Well No. Nick Ballato BRK

STATE OF WEST VIRGINIA DEPARTMENT OF ENVIRONMENTAL PROTECTION, OFFICE OF OIL AND GAS NOTICE OF ENTRY FOR PLAT SURVEY

entry	Requirement: Notice shall be pro-	vided at least SEVEN (7) d	ays but no more tha	an FORTY-FIVE (45) days prior to
Date of Notic	e: 8/18/222 Date of Pla	nned Entry: 8/25/2022		
Delivery met	hod pursuant to West Virginia C	ode § 22-6A-10a		
☐ PERSON	NAL REGISTERED	☐ METHOD OF DE	LIVERY THAT R	EOUIRES A
SERVIC	E MAIL	RECEIPT OR SIG		4-00-07-4-00-07-07-07-07-07-07-07-07-07-07-07-07-
but no more the beneath such to owner of mine and Sediment Secretary, while the such that the secretary is the such that the suc	uce tract to conduct any plat survey nan forty-five days prior to such en tract that has filed a declaration pur erals underlying such tract in the co	s required pursuant to this a try to: (1) The surface own suant to section thirty-six, bunty tax records. The notion and rules related to oil and gat information, including the	article. Such notice er of such tract; (2) article six, chapter of the shall include a start as exploration and r	r shall provide notice of planned entry shall be provided at least seven days to any owner or lessee of coal seams twenty-two of this code; and (3) any ratement that copies of the state Erosion production may be obtained from the age on the Secretary's web site, to
Notice is here	by provided to:			
SURFAC	E OWNER(s)	■ COA	L OWNER OR LE	ESSEE
Name: Nick Balla	STATE ACCUPATION OF THE PROPERTY OF THE PROPER		cholas Jay Ballato, Christop	
Address: 556 R	ear Rockdale Road		556 Rear Rockdale Road	The state of the s
Follansbee, WV 260	Follansbee, WV 26037 Follansbee, WV 26037			
Name:				And the same of th
Address:		■ MIN	ERAL OWNER(s)	
		Name: Nice		
Name:		Address:	556 Rear Rockdale Road	
Address:				
***************************************		*please attac	ch additional forms if ne	ecessary
a plat survey of		otice is hereby given that th	ne undersigned wel	l operator is planning entry to conduct
-	WV	Approx. Latit	ude & Longitude:	40.310273, -80.565406
	Brooke		Access:	St. Johns Road
District:	Cross Creek	Watershed:		Upper Ohio South
Quadrangle: _	Steubenville East	Generally use	ed farm name:	Nick Ballato BRK
may be obtained Charleston, W	ed from the Secretary, at the WV D	epartment of Environmenta of such documents or addit	al Protection headquional information re	il and gas exploration and production uarters, located at 601 57 th Street, SE, elated to horizontal drilling may be
Motion :- 1-				
Notice is here		4 11		
Well Operator: Telephone:		Address:	1300 Fort Pierpont Dr., 5	
Email:	304-884-1610	Morgantown, WV 26508		
Lillall.	brittany_woody@swn.com	Facsimile:	304-884-1690	
Oil and Cas l	Privacy Nation			

The Office of Oil and Gas processes your personal information, such as name, address and telephone number, as part of our regulatory duties. Your personal information may be disclosed to other State agencies or third parties in the normal course of the silvers DEP's Chief Privacy Officer at depprivacyofficer@wv.gov.

WV Department of Protection

WW-6A3 (1/12)

Operator Well No. Nick Ballato BRK

STATE OF WEST VIRGINIA DEPARTMENT OF ENVIRONMENTAL PROTECTION, OFFICE OF OIL AND GAS NOTICE OF ENTRY FOR PLAT SURVEY

entry		rided at least SEVEN (7) d	ays but no more tha	an FORTY-FIVE (45) days prior to
Date of Notic	e: 8/18/222 Date of Pla	nned Entry: 8/25/2022		
Delivery met	hod pursuant to West Virginia C	ode § 22-6A-10a		
☐ PERSON	RSONAL REGISTERED METHOD OF DELIVERY THAT REQUIRES A			
SERVIC		RECEIPT OR SIG		44 F1 F1 - 40 CO CO WAY CONTROL OF CONTROL
Pursuant to W	est Virginia Code 8 22-64-10(a) I			
but no more the beneath such to owner of mine and Sediment Secretary, while enable the surf	ce tract to conduct any plat surveys an forty-five days prior to such entract that has filed a declaration pur rals underlying such tract in the co Control Manual and the statutes and the statement shall include contact face owner to obtain copies from the	s required pursuant to this a ry to: (1) The surface owner suant to section thirty-six, a unty tax records. The notion d rules related to oil and gat information, including the a	rticle. Such notice er of such tract; (2) article six, chapter to be shall include a st s exploration and r	r shall provide notice of planned entry shall be provided at least seven days to any owner or lessee of coal seams twenty-two of this code; and (3) any atement that copies of the state Erosion production may be obtained from the age on the Secretary's web site, to
Notice is here	by provided to:			
■ SURFAC	E OWNER(s)	■ COA	L OWNER OR LE	SSEE
Name: Christophe	er Ballato		holas Jay Ballato, Christop	
Address: 43 Ric			556 Rear Rockdale Road	2000-00-00-00-00-00-00-00-00-00-00-00-00
Wellsburg, WV 2607	Ilsburg, WV 26070 Follansbee, WV 26037			
Name:				
Address:		■ MINI	ERAL OWNER(s)	
7.7		Name: Chr	istopher Ballato	
Name:		Address:	43 Richie Drive	
Address:				
		*please attac	h additional forms if ne	cessary
a plat survey or	st Virginia Code § 22-6A-10(a), no the tract of land as follows:			operator is planning entry to conduct
	W		ude & Longitude:	40.310273, -80.565406
-	Brooke	Public Road A	Access:	St. Johns Road
	Cross Creek	Watershed:		Upper Ohio South
Quadrangle:	Steubenville East	Generally use	Generally used farm name: Nick Ballato BRK	
Charleston, WV	I from the Secretary, at the WV Dovernoon to Secretary, at the WV Dovernoon to Secretary by visiting			

Oil and Gas Privacy Notice:

The Office of Oil and Gas processes your personal information, such as name, address and telephone number, as part of our regulatory duties. Your personal information may be disclosed to other State agencies or third parties in the normal course of business or as needed to comply with statutory or regulatory requirements, including Freedom of Information Act requests. Our office will appropriately secure your personal information. If you have any questions about our use or your personal information, please contact DEP's Chief Privacy Officer at deprivacyofficer@wv.gov.

STATE OF WEST VIRGINIA DEPARTMENT OF ENVIRONMENTAL PROTECTION, OFFICE OF OIL AND GAS NOTICE OF INTENT TO DRILL

Pursuant to W. Va. Code § 22-6A-16(b), the Notice of Intent to Drill is only required if the notice requirements of W. Va. Code § 22-6A-10(a) have NOT been met or if the Notice of Intent to Drill requirement has NOT been waived in writing by the surface owner.

Notice Time R Date of Notice	equirement: Notice shall be provided at least of Date Permit A	TEN (10) days prior to filing a pplication Filed:	a permit application.			
Delivery meth	od pursuant to West Virginia Code § 22-6A-	16(b)				
☐ HAND DELIVER	CERTIFIED MAIL RETURN RECEIPT REQUEST	TED				
drilling a horize of this subsection subsection may	Va. Code § 22-6A-16(b), at least ten days prior and or hand delivery, give the surface owner not contal well: <i>Provided</i> , That notice given pursua on as of the date the notice was provided to the be waived in writing by the surface owner. The facsimile number and electronic mail address	ice of its intent to enter upon that to subsection (a), section to surface owner: <i>Provided, how</i> the notice, if required, shall income notice.	he surface owner's land for the purpose of en of this article satisfies the requirements wever, That the notice requirements of this lude the name, address, telephone number			
Notice is here	eby provided to the SURFACE OWNER	(s):				
Name: Nick Ballate		Name: Christopher Ballato				
Address: 556 Re Follansbee, WV 260		Address: 43 Richie Dr.				
Folianspee, WV 260	131	Wellsburg, WV 26070				
State:	sst Virginia Code § 22-6A-16(b), notice is here ner's land for the purpose of drilling a horizonta Nest Virginia Brooke	by given that the undersigned il well on the tract of land as for UTM NAD 83 Easting: Northing:	well operator has an intent to enter upon ollows: 536,936.93 4,462,300.74			
District: Cross Creek Public Road Access: St. Johns Run Road						
Quadrangle: Steubenville East, OH			Nick Ballato BRK			
Watershed: U	Generally ased farm mane.					
related to horize	hall Include: est Virginia Code § 22-6A-16(b), this notice er and electronic mail address of the operato ontal drilling may be obtained from the Secret 7 th Street, SE, Charleston, WV 25304 (304-926)	r and the operator's authorized	ed representative. Additional information			
Notice is here	by given by:					
Well Operator:	SWN Production Company, LLC	Authorized Representative:	Reid Croft			
Address:	1300 Fort Pierpont Drive, Suite 201	Address:	1300 Fort Pierpont Drive, Suite 201			
	Morgantown, WV 26508		Morgantown, WV 26508			
Telephone:	304-231-8329	Telephone:	304-231-8329			
Email:	reid_croft@swn.com	Email:	reid_croft@swn.com			
Facsimile:						

Oil and Gas Privacy Notice:

The Office of Oil and Gas processes your personal information, such as name, address and telephone number, as part of our regulatory duties. Your personal information may be disclosed to other State agencies or third parties in the normal course of business or as needed to comply with statutory or regulatory requirements, including Freedom of Information Act requests. Our office will appropriately secure your personal information. If you have any questions about our use or your personal information, please contact DEP's Chief Privacy Officer at depprivacyofficer www.gov.

WW-6A5 (1/12) Operator Well No. Nick Ballato 8H

STATE OF WEST VIRGINIA DEPARTMENT OF ENVIRONMENTAL PROTECTION, OFFICE OF OIL AND GAS NOTICE OF PLANNED OPERATION

Date of Notice:	odication of the shall be provided no later the odication of the odication of the provided no later the odication of the od		date of permit	application.	
Delivery metho	Delivery method pursuant to West Virginia Code § 22-6A-16(c)				
	ED MAIL HAND RECEIPT REQUESTED DELIV				
Pursuant to W. Va. Code § 22-6A-16(c), no later than the date for filing the permit application, an operator shall, by certified mail return receipt requested or hand delivery, give the surface owner whose land will be used for the drilling of a horizontal well notice of the planned operation. The notice required by this subsection shall include: (1) A copy of this code section; (2) The information required to be provided by subsection (b), section ten of this article to a surface owner whose land will be used in conjunction with the drilling of a horizontal well; and (3) A proposed surface use and compensation agreement containing an offer of compensation for damages to the surface affected by oil and gas operations to the extent the damages are compensable under article six-b of this chapter. (d) The notices required by this section shall be given to the surface owner at the address listed in the records of the sheriff at the time of notice.					
	y provided to the SURFACE OWNER(s)	20 00	14		
(at the address I Name: Nick Ballato	isted in the records of the sheriff at the time of n		Christophor Ballata		
Address: 556 Rea			Christopher Ballato S: 43 Richie Dr.		
Follansbee, WV 2603			g, WV 26070		
operation on the State:	st Virginia Code § 22-6A-16(c), notice is hereby e surface owner's land for the purpose of drilling		I well on the tra		
		Public Road	_	St. Johns Run Road	
-			ed farm name:	Nick Ballato BRK	
	Jpper Ohio North	concrainy as	ou runn name.		
This Notice Shall Include: Pursuant to West Virginia Code § 22-6A-16(c), this notice shall include: (1)A copy of this code section; (2) The information required to be provided by W. Va. Code § 22-6A-10(b) to a surface owner whose land will be used in conjunction with the drilling of a horizontal well; and (3) A proposed surface use and compensation agreement containing an offer of compensation for damages to the surface affected by oil and gas operations to the extent the damages are compensable under article six-b of this chapter. Additional information related to horizontal drilling may be obtained from the Secretary, at the WV Department of Environmental Protection headquarters, located at 601 57 th Street, SE, Charleston, WV 25304 (304-926-0450) or by visiting www.dep.wv.gov/oil-and-gas/pages/default.aspx .					
Well Operator:	SWN Production Company, LLC	Address:	1300 Fort Pierpont I	Drive, Suite 201	
Telephone:	304-231-8329		Morgantown, WV 26		
Email:	reid_croft@swn.com	Facsimile:			
	NOTE OF THE PROPERTY OF THE PR				

Oil and Gas Privacy Notice:

The Office of Oil and Gas processes your personal information, such as name, address and telephone number, as part of our regulatory duties. Your personal information may be disclosed to other State agencies or third parties in the normal course of business or as needed to comply with statutory or regulatory requirements, including Freedom of Information Act requests. Our office will appropriately secure your personal information. If you have any questions about our use or your personal information, please contact DEP's Chief Privacy Officer at depprivacyofficer@wv.gov.



WEST VIRGINIA DEPARTMENT OF TRANSPORTATION Division of Highways

1900 Kanawha Boulevard East • Building Five • Room 110 Charleston, West Virginia 25305-0430 • (304) 558-3505

D. Alan Reed, P.E. State Highway Engineer

Jimmy Wriston, P. E. Secretary of Transportation Commissioner of Highways

September 1, 2022

James A. Martin, Chief Office of Oil and Gas Department of Environmental Protection 601 57th Street, SE Charleston, WV 25304

Subject: DOH Permit for the Nick Ballato Pad, Brooke County Nick Ballato 8H Well Site

Dear Mr. Martin,

This well site will be accessed from a DOH permit #06-2011-0112 which has been issued to Southwestern Energy for access to the State Road for a well site located off Brooke County Route 14 SLS MP 0.53.

This operator is in compliance with §22-6A-20 of the WV Code. Operator has signed a STATEWIDE OIL AND GAS ROAD MAINTENANCE BONDING AGREEMENT and provided the required Bond. This operator is currently in compliance with the DOH OIL AND GAS POLICY dated October 1, 2018. This letter is valid for permitting purposes for one year from the date of this letter.

Very Truly Yours,

Gary K. Clayton, P.E.

Regional Maintenance Engineer Central Office O&G Coordinator

Dary K. Clayton

Cc:

Brittany Woody

Southwestern Energy CH, OM, D-6

File

Product Name	Product Use	Chambal Name	
Al-303 (U.S. Well Services)	Mixture	Chemical Name Ethylene glycol	CAS Number 107-21 1
		Cinnamaldehyde	107-21 1
		Butyl cellosolve	111-76 2
		Formic acid	64-18 6
		Polyether	Proprietary
AD ONE (LLS Moll Samians)	01	Acetophenone, thiourea, formaldehyde polymer	68527-49 1
AP ONE (U.S. Well Services)	Breaker	Ammonium persulfate	7727-54-0
Bactron K-139 (Champion Technologies)	Biocide	Glutaraldehyde	111-30-8
		Customer Assessing Court I By I con as all the second	
		Quaternary Ammonium Compounds, Benzyl-C12-16-Alkyldimethyl, Chlorides Ethanol	Control of the Contro
Bactron K-219 (Champion Technologies)	Biocide	Methanol	64-17-5
saction k-213 (champion rechnologies)	biocide	Wethanol	67-56-1
		Quaternary Ammonium Compounds, Benzyl-C12-16-Alkyldimethyl, Chlorides	CD424 DE 1
CarboNRT	Tracer	Ceramic Proppant	
EC6486A (Nalco Champion)	Scale Inhibitor	Amine Triphosphate	66402-68-4
	Source Introduction	Ethylene Glycol	Proprietary 107-21-1
EC6734A (Champion Technologies)	Biocide	Hydrogen Peroxide	7722-84-1
		Acetic Acid	64-19-7
		Peroxyacetic Acid	79-21-0
Econo-Cl200 (SWN Well Services)	Corrosion Inhibitor	Methanol	67-56-1
		Oxyalkylated fatty acid	68951-67-7
		Fatty acids	61790-12-3
		Modified thiourea polymer	68527-49-1
		Water	7732-18-5
		Hydrochloric acid	7647-01-0
		Potassium acetate	127-08-2
Ecopol-FEAC (SWN Well Services)	Iron Control	Formaldehyde	50-00-0
responsible (SAMIN AACH SELVICES)	Iron Control	Acetic Acid Citric Acid	64-19-7
		Water	77-92-9
FDP-S1176-15 (Halliburton)	Friction Reducer	Polyacylate	7732-18-5
ST STITE IS (Hallibarton)	ricdon Reducei	Hydrotreated light petroleum distillate	Proprietary
FLOJET DR900 LPP (SWN Well Services)	Friction Reducer	Distillates (petroleum) hydrotreated light	64742-47-8
	Triction reduces	Ethylene Glycol	64674-47-8 107-21-1
		Alcohols, C12-16, Exoxylated propoxylated	68213-24-1
		Fatty Alcohols ethoxylated	Proprietary
		Water	7732-18-5
LOJET DRP 1130X (SWN Well Services)	Friction Reducer	Proprietary	Proprietary
R-76 (Halliburton)	Friction Reducer	Hydrotreated light petroleum distillate	64742-47-8
		Inorganic Salt	Proprietary
GYPTRON T-390 (Champion Technologies)	Scale Inhibitor	Methanol	67-56-1
		Nonylphenol Ethoxylate	Proprietary
HAI-150E (Halliburton)	Corrosion Inhibitor	No hazardous substance	N/A
HCL (SWN Well Services)	Hydrocholic Acid	Hydrochloric Acid	7647-01-0
		Water	7732-18-5
LP-65 MC (Halliburton)	Scale Inhibitor	Organic phosphonate	Proprietary
ONT FLEY (LC W. H.C)		Ammonium Chloride	12125-02-9
OPTI-FLEX (U.S. Well Services)	Viscosifying Agent	Distillates, petroleum, hydrotreated light	64742-47-8
Plexslick 930	Friction Reducer	Copolymer of 2-propenamide	Proprietary
		Hydrotreated Distillate	64742-47-8
		Sodium Chloride	7647-14-5
		Alcohols, C12-16, Exoxylated Oleic Acid Diethanolamide	68551-12-2
		Ammonium Chloride	93-83-4 12125-02-9
Plexslick 953	Friction Reducer	Petroleum Distillate	
		Sodium Chloride	64742-47-8 7647-14-5
		Ammonium Chloride	12125-02-9
		N,N-bis (2-hydroxyethyl) oleamide	93-83-4
lexslick 957	Friction Reducer	Petroleum Distillate	64742-47-8
		Ammonium Chloride	12125-02-9
		Oleic Acid Diethanolamide	93-83-4
		Alcohols, C12-16, Exoxylated	68551-12-2
lovelick 006		Water	7732-15-5
lexslick 996	no data available	Copolymer of 2-Propeenamide	******
		Distillates (petroleum), hydotreated light	64742-47-8
		Alcohol Ethoxylate Surfactant	******
/FRA-2000 (U.S. Well Services)	Anionic Friction Reducer	Hydrotreated light distillate (petroleum)	*******
		Propenoic acid, polymer with propenamide	64742-47-8 9003-06 9
lexaid 655 NM	Scale Inhibitor	Diethylenetriamine penta (methylene phosphonic acid)	
lexslick 922	no data available	Copolymer of 2-propenaminde	15827-30-8 69418-26-4
		Distillates (petroleum), hydotreated light	64742-47-8
		Ammonium chloride ((NH4)CI)	12125-02-9
1.14. 45		Oleic Acid Diethnolamide	93-83-4
olcide 4Frac	Mixture	Phosphonium, tetrakis (hydroxymethyl), Sulfate	55566-30-8
		Quaternary ammonium Compounds, Benzyl-C12-16-Alkyldimethyl, Chlorides	68424-85-1
		Ethanol	64-17-5
olcide PS50A	Biocidal product	Tetrakis (hydroxymethyl) phosphonium sulphate	55566-30-8
		Acrylic acid terpolymer containing carboxylate phosphonate and sulfonate	22200-30-0
		groups	397256-50-7
D 20E0	Friction Reducer	Hydrotreated light petroleum distillate	64742-47-8
D-2950		Ethoxylated alcohol	Proprietary
D-2930			
		Poly (oxy-1.2-ethanediyl) alphatridecylomegahydroxy-, branched	69011-36-5
egend LD-7750W	Scale Control	Poly (oxy-1.2-ethanediyl) alphatridecylomegahydroxy-, branched Methanol	
	Scale Control Specialty Product	Poly (oxy-1.2-ethanediyl) alphatridecylomegahydroxy-, branched	69011-36-5

OPERATOR: SWN Prod	duction Co., LLC	WELL NO: Nick Ballato BRK 8H
PAD NAME: Nick Ballato	BRK	
REVIEWED BY:		signature: KILLLING WOODLY
*	WELL RESTRICTION	ONS CHECKLIST
	HORIZONTAL	* Pad Built 8/3/11
Well Restrictions		What Daill doll
	Feet from Pad and LOD (in am, Lake, Pond, Reservoin	ncluding any E&S Control Feature) to any r or Wetland; OR
DEP W	aiver and Permit Conditio	ns
N. Control of the Con	Feet from Pad and LOD (in lucing Trout Stream; OR	acluding any E&S Control Feature) to any
DEP W	aiver and Permit Conditio	ons
	Feet from Pad and LOD (Intake or Public Water Sup	including any E&S Control Feature) to any oply; OR
DEP V	Vaiver and Permit Condition	ons
At Least 250 I Drilled; OR	Feet from an Existing Water	er Well or Developed Spring to Well Being
Surfac	e Owner Waiver and Reco	orded with County Clerk, OR
DEP V	ariance and Permit Condi	tions
At Least 625	eet from an Occupied Dw	velling Structure to Center of the Pad; OR
Surfac	e Owner Waiver and Reco	orded with County Clerk, OR
DEP V	ariance and Permit Condi	tions
At Least 625 of the Pad; OF		ldings Larger than 2500 Square Feet to the Center
Surfac	e Owner Waiver and Reco	orded with County Clerk, OR
DEP V	ariance and Permit Condi	tions