

west virginia department of environmental protection

Office of Oil and Gas 601 57th Street, S.E. Charleston, WV 25304 (304) 926-0450 fax: (304) 926-0452

Harold D. Ward, Cabinet Secretary www.dep.wv.gov

Wednesday, May 15, 2024 WELL WORK PERMIT Horizontal 6A / New Drill

SWN PRODUCTION COMPANY, LLC POST OFFICE BOX 12359

SPRING, TX 773914954

Permit approval for State of WV DNR C BRK 606H Re: 47-009-00343-00-00

This well work permit is evidence of permission granted to perform the specified well work at the location described on the attached pages and located on the attached plat, subject to the provisions of Chapter 22 of the West Virginia Code of 1931, as amended, and all rules and regulations promulgated thereunder, and to any additional specific conditions and provisions outlined in the pages attached hereto. Notification shall be given by the operator to the Oil and Gas Inspector at least 24 hours prior to the construction of roads, locations, and/or pits for any permitted work. In addition, the well operator shall notify the same inspector 24 hours before any actual well work is commenced and prior to running and cementing easing. Spills or emergency discharges must be promptly reported by the operator to 1-800-642-3074 and to the Oil and Gas Inspector.

Please be advised that form WR-35, Well Operators Report of Well Work is to be submitted to this office within 90 days of completion of permitted well work, as should form WR-34 Discharge Monitoring Report within 30 days of discharge of pits, if applicable. Failure to abide by all statutory and regulatory provisions governing all duties and operations hereunder may result in suspension or revocation of this permit and, in addition, may result in civil and/or criminal penalties being imposed upon the operators.

Per 35 CSR 4-5.2.g this permit will expire in two (2) years from the issue date unless permitted well work is commenced. If there are any questions, please feel free to contact me at (304) 926-04

Operator's Well Number: State of WV DNR C BRK 606H

Farm Name: State of WV DNR, Public Land

U.S. WELL NUMBER: 47-009-00343-00-00

Horizontal 6A New Drill

Date Issued: 5/13/2024

API Number: 4700900343

PERMIT CONDITIONS

West Virginia Code § 22-6A-8(d) allows the Office of Oil and Gas to place specific conditions upon this permit. Permit conditions have the same effect as law. Failure to adhere to the specified permit conditions may result in enforcement action.

CONDITIONS

- 1. This proposed activity may require permit coverage from the United States Army Corps of Engineers (USACE). Through this permit, you are hereby being advised to consult with USACE regarding this proposed activity.
- 2. If the operator encounters an unanticipated void, or an anticipated void at an unanticipated depth, the operator shall notify the inspector within 24 hours. Modifications to the casing program may be necessary to comply with W. Va. Code § 22-6A-5a (12), which requires drilling to a minimum depth of thirty feet below the bottom of the void, and installing a minimum of twenty (20) feet of casing. Under no circumstance should the operator drill more than one hundred (100) feet below the bottom of the void or install less than twenty (20) feet of casing below the bottom of the void.
- 3. When compacting fills, each lift before compaction shall not be more than 12 inches in height, and the moisture content of the fill material shall be within limits as determined by the Standard Proctor Density test of the actual soils used in specific engineered fill, ASTM D698, Standard Test Method for Laboratory Compaction Characteristics of Soil Using Standard Effort, to achieve 95 % compaction of the optimum density. Each lift shall be tested for compaction, with a minimum of two tests per lift per acre of fill. All test results shall be maintained on site and available for review.
- 4. Operator shall install signage per § 22-6A-8g (6) (B) at all source water locations included in their approved water management plan within 24 hours of water management plan activation.
- 5. Oil and gas water supply wells will be registered with the Office of Oil and Gas and all such wells will be constructed and plugged in accordance with the standards of the Bureau for Public Health set forth in its Legislative rule entitled *Water Well Regulations*, 64 C.S.R. 19. Operator is to contact the Bureau of Public Health regarding permit requirements. In lieu of plugging, the operator may transfer the well to the surface owner upon agreement of the parties. All drinking water wells within fifteen hundred feet of the water supply well shall be flow tested by the operator upon request of the drinking well owner prior to operating the water supply well.
- 6. Pursuant to the requirements pertaining to the sampling of domestic water supply wells/springs the operator shall, no later than thirty (30) days after receipt of analytical data provide a written copy to the Chief and any of the users who may have requested such analyses.
- 7. Notification shall be given by the operator to the Oil and Gas Inspector at least 24 hours prior to the construction of roads, locations and/or pits for any permitted work. In addition, the well operator shall notify the same inspector 24 hours before any actual well work is commenced and prior to running and cementing casing. Also, 24 hours prior to the initiation of the completion process the operator shall notify the Chief or his designee.
- 8. During the completion process the operator shall monitor annular pressures and report any anomaly noticed to the chief or his designee immediately.
- 9. If any explosion or other accident causing loss of life or serious personal injury occurs in or about a well or well work on a well, the well operator or its contractor shall give notice, stating the particulars of the explosion or accident, to the oil and gas inspector and the Chief, within 24 hours of said accident.
- 10. During the casing and cementing process, in the event cement does not return to the surface, the oil and gas inspector shall be notified within 24 hours.
- 11. The operator shall provide to the Office of Oil and Gas the dates of each of the following within 30 days of their occurrence: completion of construction of the well pad, commencement of drilling, cessation of drilling, completion of any other permitted well work, and completion of the well. Such notice shall be provided by sending an email to DEPOOGNotify@wv.gov.

API NO. 47-009 - 06 343

OPERATOR WELL NO. State of WV DNR C BRK 606H
Well Pad Name: State of WV DNR C BRK

4700900343

STATE OF WEST VIRGINIA DEPARTMENT OF ENVIRONMENTAL PROTECTION, OFFICE OF OIL AND GAS WELL WORK PERMIT APPLICATION

						/	/
1) Well Operator	r: SWN P	Production (Co., LLC	494512924	009- Brook	e 4-Cross	620-Steubenville
				Operator ID	County	District	Quadrangle
2) Operator's W	ell Number	State of W	V DNR C B	RK 606H Well I	Pad Name: Stat	te of WV DN	IR C BRK
3) Farm Name/S	urface Owi	ner: State	of WV DN	R Public R	oad Access: Pu	utney Ridge	Road
4) Elevation, cur	rent ground	d: 989'	E	levation, propose	ed post-construc	ction: 989'	
5) Well Type ((a) Gas	х	Oil _	U1	nderground Stor	age	
(Other						
((b)If Gas	Shallow	X	Deep			*
		Horizontal	X				
6) Existing Pad:	Yes or No	Yes					
7) Proposed Targ							ssociated Pressure- 3860
8) Proposed Tota	al Vertical I	Depth: 562	20'	/			
9) Formation at 7	Γotal Vertic	cal Depth:	Marcellus	S	E House	Office	of Oil and Gas
10) Proposed To	tal Measur	ed Depth:	31,163'	/		AP	R 1 1 2024
11) Proposed Ho	rizontal Le	eg Length:	17544.15	5		WV I	Department of
12) Approximate	Fresh Wa	ter Strata De	epths:	371'			nental Protection
13) Method to D	etermine F	resh Water I	Depths:	Nearby Water V	Vell		
14) Approximate	Saltwater	Depths: 57	75' Salinity	/ Profile Analysis	3		
15) Approximate	Coal Sean	n Depths: <u>N</u>	lone, no	coal reported or	n other wells o	n pad.	
16) Approximate	Depth to I	Possible Voi	d (coal m	ine, karst, other)	None that we	e are aware	of.
17) Does Proposedirectly overlying				ms Yes	N	0 X	
(a) If Yes, prov	ide Mine Iı	nfo: Name	:				
		Depth	ı:				
		Seam	:				
		Owne	r:		,		
			Strade	er Gow	er		
				3/19/2024			

API NO. 47-_009 -

OPERATOR WELL NO. State of WV DNR C BRK 606H
Well Pad Name: State of WV DNR C BRK

18)

CASING AND TUBING PROGRAM

4700900343

TYPE	Size (in)	New or Used	Grade	Weight per ft. (lb/ft)	FOOTAGE: For Drilling (ft)	INTERVALS: Left in Well (ft)	CEMENT: Fill-up (Cu. Ft.)/CTS
Conductor	20"	New	J-55	94#	136'	136'	CTS
Fresh Water	13 3/8"	New	J-55	54.4#	425'	425'	484 sx/CTS
Coal	See	Surface	Casing	41			
Intermediate	9 5/8"	New	J-55	36#	1400'	1400' /	555 sx/CTS
Production	5 1/2"	New	P-110 HP	20#	31163'	31163'	Tail 6049sx/ 100' Inside Intermediate
Tubing							
Liners							

TYPE	Size (in)	Wellbore Diameter (in)	Wall Thickness (in)	Burst Pressure (psi)	Anticipated Max. Internal Pressure (psi)	Cement Type	Cement Yield (cu. ft./k)
Conductor	20"	30"	0.25	2120	81	Class A	1.20/30% Excess
Fresh Water	13 3/8"	17.5"	0.330	1730	633	Class A	1.20/30% Excess
Coal	See	Surface	Casing				
Intermediate	9 5/8"	12 1/4"	0.352	3520	1768	Class A	1.19/40% Excess
Production	5 1/2"	8 3/4"-8 1/2"	0.361	14360 /	10500	Class A	1.19/10-15% Excess
Tubing							
Liners					REC	ENED	

Office of Oil and Gas

APR 1 1 2024

PACKERS

WV Department of Environmental Protection

Kind:			
Sizes:			
Depths Set:		4	

Strader Gower 3/19/2024

WW-6B
(10/14)

RECEIVED
Office of Oil and Gas

APR 1 1 2024

WV Department of Environmental Protection API NO. 47-009 OPERATOR WELL NO. 8

OPERATOR WELL NO. State of WV DNR C BRK 606H
Well Pad Name: State of WV DNR C BRK

4700900343

19) Describe proposed well work, including the drilling and plugging back of any pilot hole:

Drill and stimulate any potential zones between and including the Benson to Marcellus. **If we should encounter a void place basket above and below void area- balance cement to bottom of void and grout from basket to surface or run external casing packer/cementing stage tool above void interval and perform 2 stage cementing operation dependent upon depth of void. Run casing not less than 20' below void nor more than 75' below void. (*If freshwater is encountered deeper than anticipated it must be protected, set casing 50' below and cts.)

20) Describe fracturing/stimulating methods in detail, including anticipated max pressure and max rate:

Well will be perforated within the target formation and stimulated with a slurry of water, sand, and chemical additives at a high rate. This will be performed in stages with the plug and perf method along the wellbore until the entire lateral has been stimulated within the target formation. All stage plugs are then drilled out and the well is flowed back to surface. In some instances, additional toe prep may be performed by pumping additional water in the toe of the well prior to perforating and pumping Stage 1 to ensure that the toe guns/toe sleeves are fully open prior to pumping stage 1. The well is produced through surface facilities consisting of high pressure production units, horizontal separation units, water and oil storage tanks. Max press and anticipated max rate- 12,500 psi @ 100 barrels a minute.

- 21) Total Area to be disturbed, including roads, stockpile area, pits, etc., (acres): 13.7
- 22) Area to be disturbed for well pad only, less access road (acres): 10
- 23) Describe centralizer placement for each casing string:

All casing strings will be ran with a centralizer at a minimum of 1 per every 3 joints of casing.

24) Describe all cement additives associated with each cement type:

See Attachment ***

25) Proposed borehole conditioning procedures:

All boreholes will be conditioned with circulation and rotation for a minimum of one bottoms up and continuing until operator is satisfied with borehole conditions.

*Note: Attach additional sheets as needed

Southwestern Energy Company **Proposed Drilling Program** Well: STATE OF WV DNR C BRK 606H **Drilling Rig: SDC 501** Field: PANHANDLE FIELD WET Formation: Marcellus Shale County: BROOKE State: WV Southwestern Energy' SHL (NAD83): 40.302206 Latitude -80.537685 Longitude BHL (NAD83): 40.236145 Latitude -80.517239 Longitude **KB Elev:** 1,015 ft MSL KB Height: 26 ft AGL **GL Elev:** 989 ft MSL NO COAL VOID EXPECTED 136 ' to 445 ' Air/Mist PROD TOC @ 1,400 ' MD 445 ' to 1,420 ' **TUBULAR DETAIL** Air/Mist **Casing Size** Planned Interval Weight Grade **Casing String** (in) (Min) (Min) From Conductor 94.0# 20 J-55 0' 136' 1,420 ' to 5,671 ' Surface/Coal 13.375 54.4# J-55 0' 425 ' Air/Mist Intermediate 9.625 36.0 # J-55 0' 1,400 Production 5.5 20.0# P-110 HP 0' 31,163 **CEMENT DETAIL** Sacks Class Density RECEIVED Office of Oil and Gas Conductor 173 19.3 Surface 484 A/L 15.6 APR 1 1 2024 Intermediate 555 A/L 15.6 Production 6049 A/L 14.5-15.0 WV Department of Environmental Protection TD at 5,671 ' KOP at 5,671 'MD Freshwater Depth - 371 'TVD 5,671 'to 6,719 ' Coal Depth - None 12.0-12.5 ppg Saltwater Depth - 575 'TVD TVD - 5,620 ' TMD - 31,163 ' TD at 31,163 ' MD 5,620 ' TVD Target Center 5,620 'TVD LP at 6,719 'MD Onondaga 5,635 'TVD 6,719 to 31,163 SHL Onondaga 5,635 'TVD 12.5-13.5 ppg Created by: Sebastian Ziaja on 03/12/2024

Strader Gower

4700900343

API Number 47 - 009

Operator's Well No. State of WV DNR C BRK 606H

STATE OF WEST VIRGINIA DEPARTMENT OF ENVIRONMENTAL PROTECTION OFFICE OF OIL AND GAS

FLUIDS/ CUTTINGS DISPOSAL & RECLAMATION PLAN

Operator Name SWN Production Co., LLC OP Code 494512924
Watershed (HUC 10) North Fork Cross Creek- Cross Creek Quadrangle Steubenville East
Do you anticipate using more than 5,000 bbls of water to complete the proposed well work? Yes No
Will a pit be used? Yes No V
If so, please describe anticipated pit waste:
Will a synthetic liner be used in the pit? Yes No If so, what ml.?
Proposed Disposal Method For Treated Pit Wastes:
Land Application Underground Injection (UIC Permit Number Various Approved Facilities Office of Oil and Gas Reuse (at API Number At the next anticpiated well Off Site Disposal (Supply form WW-9 for disposal location) APR 1 1 2024
Other (Explain recovery and solidification on site
Environmental Protection
Will closed loop system be used? If so, describe: Yes- See Attachment 3A
Drilling medium anticipated for this well (vertical and horizontal)? Air, freshwater, oil based, etcAir drill to KOP, fluid drill with SOBM from KOP to TD
-If oil based, what type? Synthetic, petroleum, etc. Synthetic Oil Base
Additives to be used in drilling medium? Attachment 3B
Drill cuttings disposal method? Leave in pit, landfill, removed offsite, etc. landfill
-If left in pit and plan to solidify what medium will be used? (cement, lime, sawdust)
-Landfill or offsite name/permit number? Meadowfill SWF- 1032, Short Creek SWF-1034, Carbon Limestone MSWL018781, Wetzel County 1021
Apex Sanitary Landill Ub-U8438, Brooke Co SWF-1013, FMS 353100 Permittee shall provide written notice to the Office of Oil and Gas of any load of drill cuttings or associated waste rejected at any West Virginia solid waste facility. The notice shall be provided within 24 hours of rejection and the permittee shall also disclose where it was properly disposed.
I certify that I understand and agree to the terms and conditions of the GENERAL WATER POLLUTION PERMIT issued on August 1, 2005, by the Office of Oil and Gas of the West Virginia Department of Environmental Protection. I understand that the provisions of the permit are enforceable by law. Violations of any term or condition of the general permit and/or other applicable law or regulation can lead to enforcement action. I certify under penalty of law that I have personally examined and am familiar with the information submitted on this application form and all attachments thereto and that, based on my inquiry of those individuals immediately responsible for obtaining the information, I believe that the information is true, accurate, and complete. I am aware that there are significant penalties for submitting false information, including the possibility of fine or imprisonment. Company Official Signature Company Official Title Staff Regulatory Specialist
Subscribed and sworn before me this 4 day of March , 20 24 Notary Public State of West Virginia Elizabeth Blankenship 941 Simpson Run Road Westen WV 26452 My commission expires June 23, 2024

SWN Production Co., LLC		8					
Proposed Revegetation Treatment: Acres Disturbed 13.	7	Prevegetation	n pH				
Limeas determined by pH test min.2 Tons/acre or to correct	to pH 10	*	47	009	01	0 3	43
Fertilizer type 10-20-20			H	000	· ·	0 0	7 0
Fertilizer amount 600/500	lbs/acre						
Mulch_ Hay/Straw	Cons/acre						
	Seed Mixtures						
Temporary		Per	rmanent	i .			
Seed Type lbs/acre Attachment 3C		Seed Type		lbs/ac	re		
	<u>- 11 - 11 - 11 - 11 - 11 - 11 - 11 - 1</u>			DEOCH/E	r).		
			Office	RECEIVE e of Oil ar		,	
	2		Al	PR112	024		
Attach:			WV	Departme	int of	in in	
Maps(s) of road, location, pit and proposed area for land provided). If water from the pit will be land applied, incluacreage, of the land application area. Photocopied section of involved 7.5' topographic sheet.	de dimensions (L x W	x D) of the pit,	and dim	nensions (I	. x W),	, and a	irea in
Plan Approved by: Strader Gower							
Comments:			-				
			side de company				
						1	
_{Title:} Oil & Gas Inspector		2024					
Field Payiowed? (X) Ves () No						

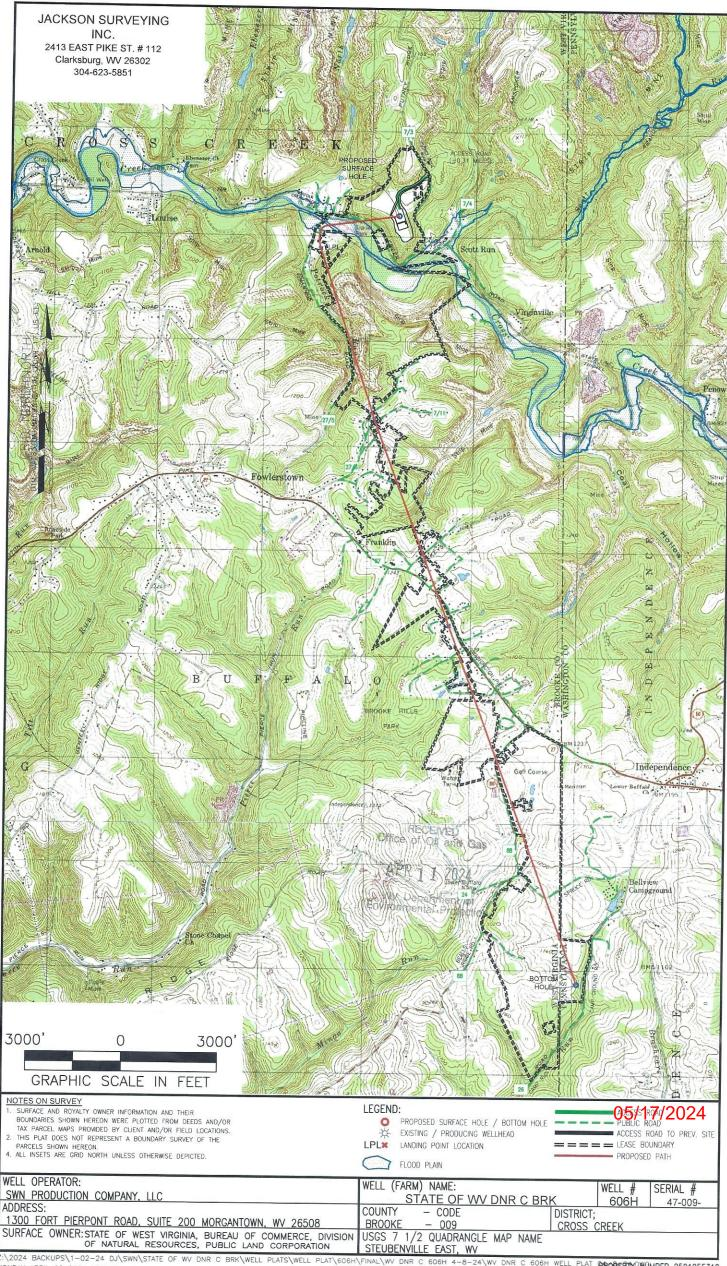
MARCELLUS WELL DRILLING PROCEDURES AND WELL SITE SAFETY PLAN 4700900343

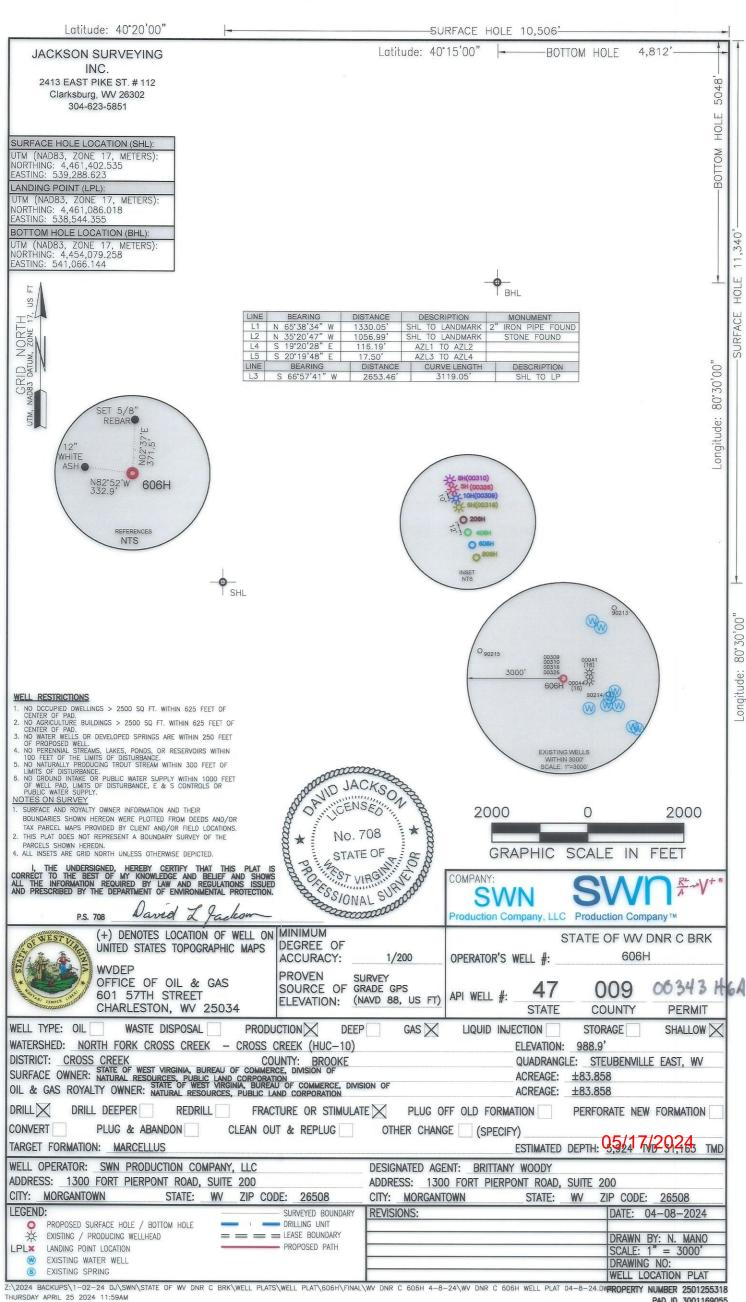


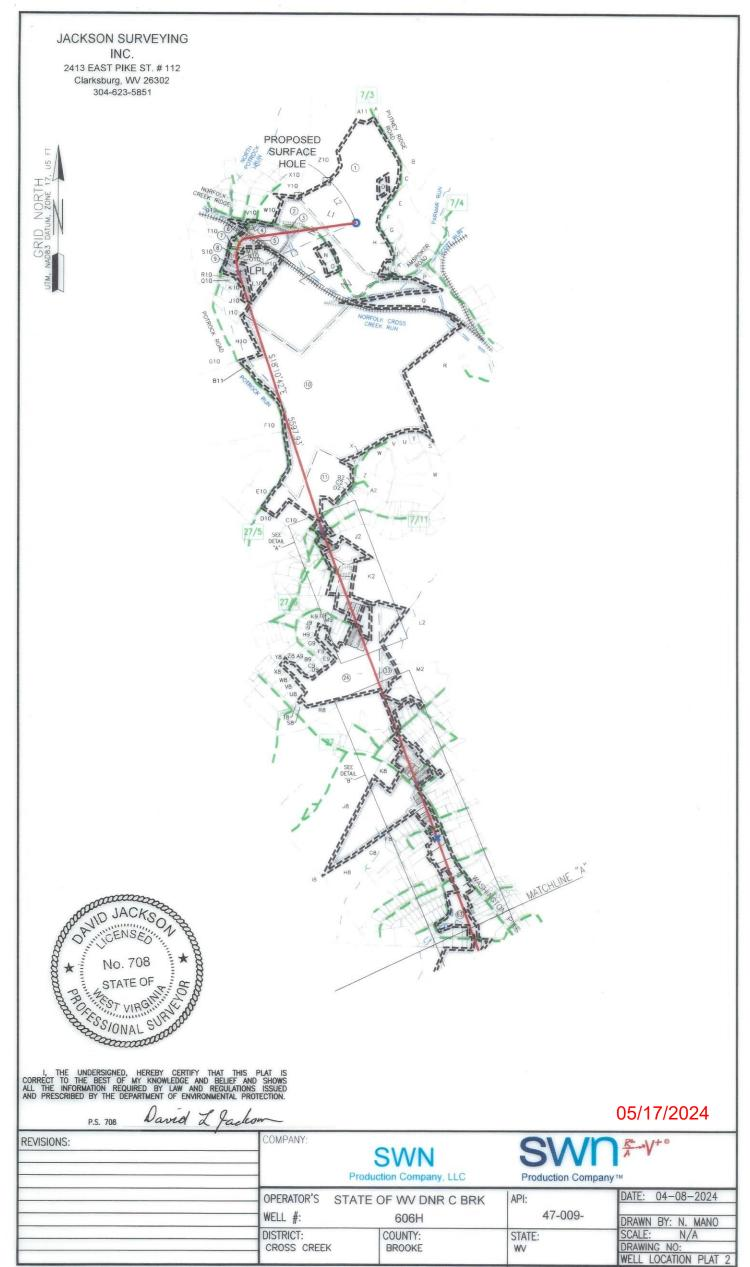
SWN Production Company, LLC 1300 Fort Pierpont Drive, Suite 201 Morgantown, West Virginia 26508

API NO. 47-XXX-XXXXX WELL NAME: State of WV DNR C BRK 606H Steubenville East QUAD Cross Creek DISTRICT BROOKE COUNTY, WEST VIRGINIA

Submitted by:		
Japining By.		Office RECEIVED of Oil and Gas
Name: Brittany Woody	Date: <u>2/12/2024</u>	APR 7 7
Buttany Noody		APR 11 2024
Title: Staff Regulatory Specialist	SWN Production Co., LLC	Environmental Protection
Approved by:		
Name: Strader Gower	Date:	
Title: Oil & Gas Inspector		
Approved by:		
Name:	Date:	
Title:		
SWN PRODUCTION COMPANY, LLC -	- CONFIDENTIAL	

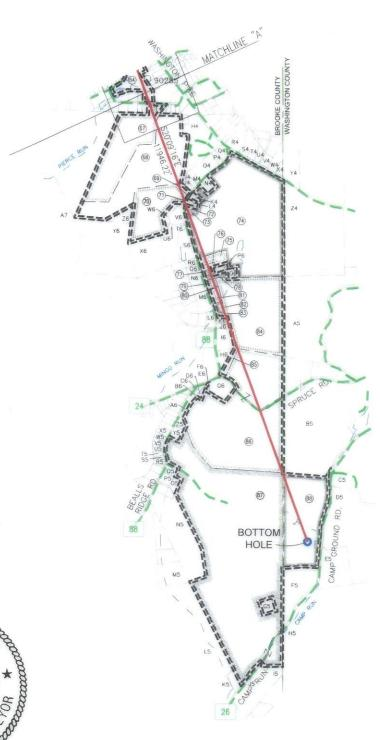







JACKSON SURVEYING INC. 2413 EAST PIKE ST. # 112 Clarksburg, WV 26302 304-623-5851







I, THE UNDERSIGNED, HEREBY CERTIFY THAT THIS PLAT IS CORRECT TO THE BEST OF MY KNOWLEDGE AND BELIEF AND SHOWS ALL THE INFORMATION REQUIRED BY LAW AND REGULATIONS ISSUED AND PRESCRIBED BY THE DEPARTMENT OF ENVIRONMENTAL PROTECTION.

P.S. 708 David L Jackson

REVISIONS:	COMPANY:	SWN Production Company, LLC	SV/I Production Compa	A V + °
	OPERATOR'S	STATE OF WV DNR C BRK	API:	DATE: 04-08-2024
	WELL #:	606H	47-009-	DRAWN BY: N. MANO
	DISTRICT: CROSS CREEK	COUNTY: BROOKE	STATE: WV	SCALE: N/A DRAWING NO: WELL LOCATION PLAT 3

JACKSON SURVEYING
INC.
2413 EAST PIKE ST. # 112
Clarksburg, WV 26302
304-623-5851

DETAIL

C10

(1)

AZL

AZL

AYL

AZL

13

AZL

15

AZL

16

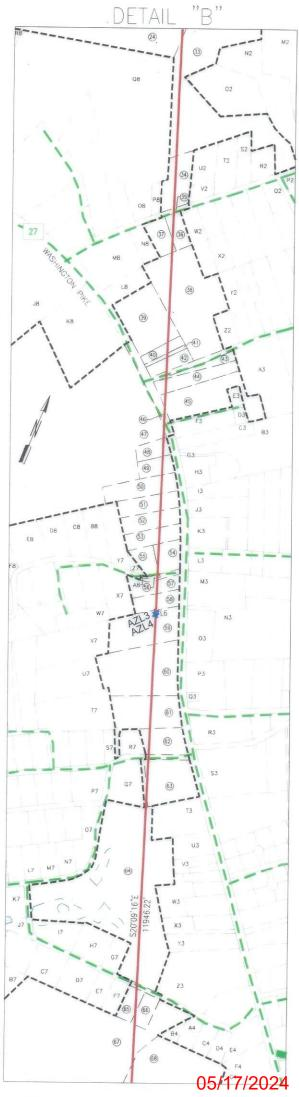
17

18

(18)



E2





(32)

I, THE UNDERSIGNED, HEREBY CERTIFY THAT THIS PLAT IS CORRECT TO THE BEST OF MY KNOWLEDGE AND BELIEF AND SHOWS ALL THE INFORMATION REQUIRED BY LAW AND REGULATIONS ISSUED

P.S. 708 David L Jackson

REVISIONS: COMPANY: SWN Production Company, LLC Production Company™ OPERATOR'S STATE OF WV DNR C BRK API: DATE: WELL #: 47-009-606H DISTRICT: COUNTY: STATE: SCALE: DRAWING NO: N/A CROSS CREEK BROOKE WELL LOCATION PLAT

JACKSON SURVEYING

INC. 2413 EAST PIKE ST. # 112 Clarksburg, WV 26302 304-623-5851

TRACT	WELL BORE TRACTS SURFACE OWNER (S) / ROYALTY OWNER (R)	TAX PARCEL
1	WEST VIRGINIA ST OF BUREAU OF COMM DIV OF NAT RES PB LD CORP (S/R)	4-CC20-6
TRACT	SURFACE OWNER (S)	TAX PARCEL
2	WEST VIRGINIA ST OF BUREAU OF COMM DIV OF NAT RES PB LD CORP (S)	4-CC19-169
3	GALIANO LINDY L (S)	4-CC19-170
4	EVANGELINOS CONSTANTINE & TOULA (SURV) (S)	4-CC19-171
5	NORFOLK & WESTERN RAILWAY CO (S)	4-C19K-18
6	STEWART IRR TR 10/1/14 CARLON & BETTY TRUS (S)	4-CC19-172
7	THOMAS FLORENCE M (S)	4-CC19-173
8	CRAWFORD MARK A (S)	4-CC19-177
9	MOORE CHARLES D & CECELIA FAY (JTWS) (S)	4-CC19-180
10	WEST VIRGINIA ST OF BUREAU OF COMM DIV OF NAT RES PB LC CORP (S)	4-CC23-325
11	JOHNS ALBERT; GARY; GREGORY; MOORE TAMMY (S)	4-CC23-326
12	GOOCH JUDITH L (S)	4-CC23-370
13	LEMASTERS DONALD & JOYCE (S)	
14	BRADLEY GEORGE L (S)	4-CC24-23
15	GOOCH JUDITH L (ETAL) (S)	4-CC24-132
16		4-CC24-49
-	KLAGES KEVIN W & LINDA K SURV (S)	4-CC24-51
17	KLAGES KEVIN W & LINDA K SURV (S)	4-CC24-52
18	ELBON JESSICA LEANN (S)	4-CC24-53
19	BENNETT JAMES DALE SR & STACIE LINN (S)	4-CC24-54
20	COOKE DOUGLAS B (S)	4-CC24-54.1
21	WHEAR DALE (S)	4-CC24-58
22	HAMRICK HAROLD DEWAYNE (S)	4-CC24-57
23	GILCHRIST BENNY L & TARA D (JTWS) (S)	4-CC24-65
24	VISYAK PATRICIA M (S)	4-CC24-83
25	GILCHRIST MICHAEL JR & ERIN (JTWS) (S)	4-CC24-67.2
26	GILCHRIST BENNY L & TARA D (JTWS) (S)	4-CC24-67.2 4-CC24-67.1
27	BUCY EVELYN (S)	
28	BUCY CARMELLA RITA (S)	4-CC24-68
29		4-CC24-69
30	NICKOLES RUDY & FRANCES A (S)	4-CC24-70
	LUNSFORD MICHAEL & DANYIEL (S)	4-CC24-74
31	SMITH SCOTTIE O & CHRISTINE S (SURV) (S)	4-CC24-73
32	MITCHELL ROBERT & KIMBERLY (SURV) (S)	4-CC24-72
33	MALONEY CHARLES WAYNE & NANCY L (JTWS) (TOD) (S)	4-CC29-17
34	WOOD CHRISTOPHER & MISTY M (JTWS) (S)	4-CC29-10
35	WEST VIRGINIA DEPARTMENT OF TRANSPORTATION, DIVISION OF HIGHWAYS (S)	BUCKEY HILL ROAL
36	EDGELL LOMAN C JR (S)	4-CC29-73
37	BAILEY DEBORAH L(S)	4-CC29-74
38	MILLER JESSE ANDREW (S)	4-CC29-82
39	FERGUSON WALTER & EDITH (S)	4-CC29-78
40	JEFFRIES DIANA (S)	4-CC29-79
41	JEFFRIES DIANA (5)	4-CC29-80
42	WARCHOLAK MEGHAN E (S)	
43	BALLATO CHRISTOPHER & RUTH (SURV) (S)	4-CC29-81
44		4-CC29-93
45	BALLATO CHRISTOPHER & RUTH (SURV) (S)	4-CC29-94
45	BALLATO CHRISTOPHER & RUTH (SURV) (S) WEST VIRGINIA DEPARTMENT OF TRANSPORTATION,	4-CC29-95
46		WASHINGTON PIK
47	DIVISION OF HIGHWAYS (S)	A/K/A STATE ROUTE
48	POTTER JAY MII; JOHN PAUL; SAUVE' PENNY POTTER (S)	3-B29E-1
	DAYTON-WHITLATCH AMITY LAEL (S)	3-B29E-2
49	RADICK RONALD R & CHRISTINE (SURV) (S)	3-B29E-3
50	COPPA SILVERIO G & DORIS E (SURV) (S)	3-B29E-4
51	MASON CAROLYN CHRISTINE (S)	3-B29E-5
52	MASON CAROLYN CHRISTINE (S)	3-B29E-6
53	MASON CAROLYN CHRISTINE (S)	3-B29E-7
54	DEVER BRANDON (S)	3-B29E-8
55	WILLIAMS MARJORIEJ (TOD) (S)	3-B29E-9
56	WILLIAMS MARJORIE J (TOD) (S)	3-B29E-42
57	RIPLEY AMBER L (S)	3-B29E-31
58	RIPLEY AMBER L (S)	3-829E-32
30	LORING RANDY L & JUDY A (SURV) (S)	
		4-K JGE 22
59		3-829E-33
59 60	ZIMMERMAN TONY E & MARY B (S)	3-B29E-36
59 60 61	ZIMMERMAN TONY E & MARY B (S) MALOY SAMUEL L & LINDA S (SURV) (S)	3-B29E-36 3-B29E-37
59 60 61 62	ZIMMERMAN TONY E & MARY B (S) MALOY SAMUELL & LINDA S (SURV) (S) SNYDER KARLI A; CONWAY DONALD SCOTT (S)	3-B29E-36 3-B29E-37 3-B29E-40
59 60 61 62 63	ZIMMERMAN TONY E & MARY B (S) MALOY SAMUELL & LINDA S (SURV) (S) SNYDER KARLI A; CONWAY DONALD SCOTT (S) MCADOO TRAVIS C (S)	3-B29E-36 3-B29E-37 3-B29E-40 3-B29J-71
59 60 61 62 63 64	ZIMMERMAN TONY E & MARY B (S) MALOY SAMUELL & LINDA S (SURV) (S) SNYDER KARLI A; CONWAY DONALD SCOTT (S) MCADOO TRAVIS C (S) BAKER KEITH & KATHERINE A (SURV) (S)	3-B29E-36 3-B29E-37 3-B29E-40 3-B29J-71 3-B29J-70
59 60 61 62 63 64 65	ZIMMERMAN TONY E & MARY B (S) MALOY SAMUELL & LINDA S (SURV) (S) SNYDER KARLI A; CONWAY DONALD SCOTT (S) MCADOO TRAVIS C (S) BAKER KEITH & KATHERINE A (SURV) (S) CASTO LOUISE A (S)	3-B29E-36 3-B29E-37 3-B29E-40 3-B29J-71 3-B29J-70 3-B29K-14
59 60 61 62 63 64 65 66	ZIMMERMAN TONY E & MARY B (S) MALOY SAMUEL L & LINDA S (SURV) (S) SNYDER KARLI A; CONWAY DONALD SCOTT (S) MCADOO TRAVIS C (S) BAKER KEITH & KATHERINE A (SURV) (S) CASTO LOUISE A (S) CASTO LOUISE A (S)	3-B29E-36 3-B29E-37 3-B29E-40 3-B29J-71 3-B29J-70
59 60 61 62 63 64 65 66 67	ZIMMERMAN TONY E & MARY B (S) MALOY SAMUEL L & LINDA S (SURV) (S) SNYDER KARLI A; CONWAY DONALD SCOTT (S) MCADOO TRAVIS C (S) BAKER KEITH & KATHERINE A (SURV) (S) CASTO LOUISE A (S) CASTO LOUISE A (S) DELATORE LOUIS & KAREN (SURV) (S)	3-B29E-36 3-B29E-37 3-B29E-40 3-B29J-71 3-B29J-70 3-B29K-14
59 60 61 62 63 64 65 66 67 68	ZIMMERMAN TONY E & MARY B (S) MALOY SAMUEL L & LINDA S (SURV) (S) SNYDER KARLI A; CONWAY DONALD SCOTT (S) MCADOO TRAVIS C (S) BAKER KEITH & KATHERINE A (SURV) (S) CASTO LOUISE A (S) CASTO LOUISE A (S) DELATORE LOUIS & KAREN (SURV) (S) JONES ZACHARY & MICHELE (S)	3-B29E-36 3-B29E-37 3-B29E-40 3-B29J-71 3-B29J-70 3-B29K-14 3-B29K-15
59 60 61 62 63 64 65 66 67 68	ZIMMERMAN TONY E & MARY B (S) MALOY SAMUEL L & LINDA S (SURV) (S) SNYDER KARLI A; CONWAY DONALD SCOTT (S) MCADOO TRAVIS C (S) BAKER KEITH & KATHERINE A (SURV) (S) CASTO LOUISE A (S) CASTO LOUISE A (S) DELATORE LOUIS & KAREN (SURV) (S)	3-B29E-36 3-B29E-37 3-B29E-40 3-B29J-71 3-B29J-70 3-B29K-14 3-B29K-15 3-B29K-15
59 60 61 62 63 64 65 66 67 68	ZIMMERMAN TONY E & MARY B (S) MALOY SAMUEL L & LINDA S (SURV) (S) SNYDER KARLI A; CONWAY DONALD SCOTT (S) MCADOO TRAVIS C (S) BAKER KEITH & KATHERINE A (SURV) (S) CASTO LOUISE A (S) CASTO LOUISE A (S) DELATORE LOUIS & KAREN (SURV) (S) JONES ZACHARY & MICHELE (S) CHIVERS NORMA E CHIVERS ALAN J. ETAL (S) SANFORD HARRY E; NEELY CHATMAN L (SURV) (S)	3-B29E-36 3-B29E-40 3-B29I-71 3-B29I-71 3-B29I-70 3-B29K-14 3-B29K-15 3-B29-13.1 3-B29-13.1
59 60 61 62 63 64 65 66 67 68 69 70	ZIMMERMAN TONY E & MARY B (S) MALOY SAMUELL & LINDA S (SURV) (S) SNYDER KARLI A; CONWAY DONALD SCOTT (S) MCADOO TRAVIS C (S) BAKER KEITH & KATHERINE A (SURV) (S) CASTO LOUISE A (S) CASTO LOUISE A (S) DELATORE LOUIS & KAREN (SURV) (S) JONES ZACHARY & MICHELE (S) CHIVERS NORMA E CHIVERS ALAN J. ETAL (S)	3-B29E-36 3-B29E-40 3-B29I-71 3-B29I-70 3-B29I-70 3-B29K-15 3-B29K-15 3-B29-13.1 3-B29-13.1 3-B29-13
59 60 61 62 63 64 65 66 67 68 69 70	ZIMMERMAN TONY E & MARY B (S) MALOY SAMUEL L & LINDA S (SURV) (S) SNYDER KARLI A; CONWAY DONALD SCOTT (S) MCADOO TRAVIS C (S) BAKER KEITH & KATHERINE A (SURV) (S) CASTO LOUISE A (S) CASTO LOUISE A (S) DELATORE LOUIS & KAREN (SURV) (S) JONES ZACHARY & MICHELE (S) CHIVERS NORMA E CHIVERS ALAN J. ETAL (S) SANFORD HARRY E; NEELY CHATMAN L (SURV) (S)	3-B29E-36 3-B29E-40 3-B29I-71 3-B29I-70 3-B29K-14 3-B29K-15 3-B29-13.1 3-B29-13 3-B29-12 3-B29-16
59 60 61 62 63 64 65 66 67 68 69 70	ZIMMERMAN TONY E & MARY B (S) MALOY SAMUEL L & LINDA S (SURV) (S) SNYDER KARLI A; CONWAY DONALD SCOTT (S) MCADOO TRAVIS C (S) BAKER KEITH & KATHERINE A (SURV) (S) CASTO LOUISE A (S) CASTO LOUISE A (S) DELATORE LOUIS & KAREN (SURV) (S) JONES ZACHARY & MICHELE (S) CHIVERS NORMA E CHIVERS ALAN J. ETAL (S) SANFORD HARRY E; NEELY CHATTMAN L (SURV) (S) WEST VIRGINIA DEPARTMENT OF TRANSPORTATION,	3-B29E-36 3-B29E-40 3-B29I-71 3-B29I-70 3-B29K-14 3-B29K-15 3-B29-13.1 3-B29-13 3-B29-12 3-B29-16
59 60 61 62 63 64 65 66 67 68 69 70 71	ZIMMERMAN TONY E & MARY B (S) MALOY SAMUEL L & LINDA S (SURV) (S) SNYDER KARLI A; CONWAY DONALD SCOTT (S) MCADOO TRAVIS C (S) BAKER KEITH & KATHERINE A (SURV) (S) CASTO LOUISE A (S) CASTO LOUISE A (S) DELATORE LOUIS & KAREN (SURV) (S) JONES ZACHARY & MICHELE (S) CHIVERS NORMA E CHIVERS ALAN J. ETAL (S) SANFORD HARRY E; NEELY CHATMAN L (SURV) (S) WEST VIRGINIA DEPARTIMENT OF TRANSPORTATION, DIVISION OF HIGHWAYS (S)	3-B29E-36 3-B29E-40 3-B29J-71 3-B29J-70 3-B29K-14 3-B29K-15 3-B29-13.1 3-B29-13 3-B29-12 3-B29-16
59 60 61 62 63 64 65 66 67 68 69 70 71	ZIMMERMAN TONY E & MARY B (S) MALOY SAMUELL & LINDA S (SURV) (S) SNYDER KARLI A; CONWAY DONALD SCOTT (S) MCADOO TRAVIS C (S) BAKER KEITH & KATHERINE A (SURV) (S) CASTO LOUISE A (S) CASTO LOUISE A (S) CASTO LOUISE A (S) DELATORE LOUIS & KAREN (SURV) (S) JONES ZACHARY & MICHELE (S) CHIVERS NORMA E CHIVERS ALAN J. ETAL (S) SANFORD HARRY E; NEELY CHATMAN L (SURV) (S) WEST VIRGINIA DEPARTMENT OF TRANSPORTATION, DIVISION OF HIGHWAYS (S) HONE MARK A & LAUREN MJTWS (S)	3-B29E-36 3-B29E-37 3-B29E-40 3-B29J-71 3-B29J-70 3-B29K-15 3-B29-13.1 3-B29-13 3-B29-16 BEALLS RIDGE ROA 3-B29-20
59 60 61 62 63 64 65 66 67 68 69 70 71 72 73	ZIMMERMAN TONY E & MARY B (S) MALOY SAMUEL L & LINDA S (SURV) (S) SNYDER KARLI A; CONWAY DONALD SCOTT (S) MCADOO TRAVIS C (S) BAKER KEITH & KATHERINE A (SURV) (S) CASTO LOUISE A (S) CASTO LOUISE A (S) DELATORE LOUIS & KAREN (SURV) (S) JONES ZACHARY & MICHELE (S) CHIVERS NORMA E CHIVERS ALAN J. ETAL (S) SANFORD HARRY E; NEELY CHATMAN L (SURV) (S) WEST VIRGINIA DEPARTMENT OF TRANSPORTATION, DIVISION OF HIGHWAYS (S) HONE MARK A & LAUREN M JTWS (S)	3-B29E-36 3-B29E-40 3-B29J-71 3-B29J-70 3-B29J-70 3-B29K-14 3-B29K-15 3-B29-13.1 3-B29-13 3-B29-12 3-B29-16 BEALLS RIDGE ROA 3-B29-20 3-B29-19 3-B29-18
59 60 61 62 63 64 65 66 67 68 69 70 71 72 73 74	ZIMMERMAN TONY E & MARY B (S) MALOY SAMUEL L & LINDA S (SURV) (S) SNYDER KARLI A; CONWAY DONALD SCOTT (S) MCADOO TRAVIS C (S) BAKER KEITH & KATHERINE A (SURV) (S) CASTO LOUISE A (S) CASTO LOUISE A (S) DELATORE LOUIS & KAREN (SURV) (S) JONES ZACHARY & MICHELE (S) CHIVERS NORMA E CHIVERS ALAN J. ETALL (S) SANFORD HARRY E; NEELY CHATMAN L (SURV) (S) WEST VIRGINIA DEPARTMENT OF TRANSPORTATION, DIVISION OF HIGHWAYS (S) HONE MARK A & LAUREN M JTWS (S) HONE MARK A & LAUREN M JTWS (S) HIGHLAND SPRINGS GOLF COURSE LLC (S)	3-B29E-36 3-B29E-40 3-B29J-71 3-B29J-70 3-B29K-14 3-B29K-15 3-B29-13.1 3-B29-13 3-B29-12 3-B29-16 BEALLS RIDGE ROA 3-B29-19 3-B29-19 3-B29-19 3-B29-18
59 60 61 62 63 64 65 66 67 68 69 70 71 72 73 74 75 76	ZIMMERMAN TONY E & MARY B (S) MALOY SAMUEL L & LINDA S (SURV) (S) SNYDER KARLI A; CONWAY DONALD SCOTT (S) MCADOO TRAVIS C (S) BAKER KEITH & KATHERINE A (SURV) (S) CASTO LOUISE A (S) CASTO LOUISE A (S) DELATORE LOUIS & KAREN (SURV) (S) JONES ZACHARY & MICHELE (S) CHIVERS NORMA E CHIVERS ALAN J. ETAL (S) SANFORD HARRY E; NEELY CHATTMAN L (SURV) (S) WEST VIRGINIA DEPARTMENT OF TRANSPORTATION, DIVISION OF HIGHWAYS (S) HONE MARK A & LAUREN MJTWS (S) HONE MARK A & LAUREN MJTWS (S) HIGHLAND SPRINGS GOLF COURSE LLC (S) MITCHELL MELANIE (S)	3-B29E-36 3-B29E-40 3-B29J-71 3-B29J-70 3-B29K-14 3-B29K-15 3-B29-13.1 3-B29-13.1 3-B29-12 3-B29-16 BEALLS RIDGE ROA 3-B29-20 3-B29-20 3-B29-19 3-B29-18 3-B34-84 3-B34-83
59 60 61 62 63 64 65 66 67 68 69 70 71 72 73 74 75 76 77	ZIMMERMAN TONY E & MARY B (S) MALOY SAMUELL & LINDA S (SURV) (S) SNYDER KARLI A; CONWAY DONALD SCOTT (S) MCADOO TRAVIS C (S) BAKER KEITH & KATHERINE A (SURV) (S) CASTO LOUISE A (S) CASTO LOUISE A (S) DELATORE LOUIS & KAREN (SURV) (S) JONES ZACHARY & MICHELE (S) CHIVERS NORMA E CHIVERS ALAN J. ETAL (S) SANFORD HARRY E; NEELY CHATMAN L (SURV) (S) WEST VIRGINIA DEPARTMENT OF TRANSPORTATION, DIVISION OF HIGHWAYS (S) HONE MARK A & LAUREN M JTWS (S) HONE MARK A & LAUREN M JTWS (S) HIGHLAND SPRINGS GOLF COURSE LLC (S) MITCHELL MELANIE (ANN (S) ANKRUMERIN C (ETAL) (S)	3-B29E-36 3-B29E-37 3-B29E-47 3-B29J-71 3-B29J-70 3-B29K-15 3-B29-13.1 3-B29-13 3-B29-16 BEALLS RIDGE ROA 3-B29-20 3-B29-19 3-B29-18 3-B34-84 3-B34-84 3-B34-83
59 60 61 62 63 64 65 66 67 68 69 70 71 72 73 74 775 76 777 778	ZIMMERMAN TONY E & MARY B (S) MALOY SAMUELL & LINDA S (SURV) (S) SNYDER KARLI A; CONWAY DONALD SCOTT (S) MCADOO TRAVIS C (S) BAKER KEITH & KATHERINE A (SURV) (S) CASTO LOUISE A (S) CASTO LOUISE A (S) DELATORE LOUIS & KAREN (SURV) (S) JONES ZACHARY & MICHELE (S) CHIVERS NORMA E CHIVERS ALAN J. ETAL (S) SANFORD HARRY E; NEELY CHATMAN L (SURV) (S) WEST VIRGINIA DEPARTMENT OF TRANSPORTATION, DIVISION OF HIGHWAYS (S) HONE MARK A & LAUREN M JTWS (S) HONE MARK A & LAUREN M JTWS (S) HIGHLAND SPRINGS GOLF COURSE LLC (S) MITCHELL MELANIE (S) ANKRUMERIN C (ETAL) (S) FELTON DANIEL KEVIN (S)	3-B29E-36 3-B29E-40 3-B29J-70 3-B29J-70 3-B29K-15 3-B29-13 3-B29-13 3-B29-16 BEALLS RIDGE ROA 3-B29-20 3-B29-19 3-B29-18 3-B34-84 3-B34-83 3-B34-81 3-B34-81
59 60 61 62 63 64 65 66 66 66 67 70 71 72 73 74 75 76 77 78	ZIMMERMAN TONY E & MARY B (S) MALOY SAMUEL L & LINDA S (SURV) (S) SNYDER KARLI A; CONWAY DONALD SCOTT (S) MCADOO TRAVIS C (S) BAKER KEITH & KATHERINE A (SURV) (S) CASTO LOUISE A (S) CASTO LOUISE A (S) DELATORE LOUIS & KAREN (SURV) (S) JONES ZACHARY & MICHELE (S) CHIVERS NORMA E CHIVERS ALAN J. ETAL (S) SANFORD HARRY E; NEELY CHATMAN L (SURV) (S) WEST VIRGINIA DEPARTMENT OF TRANSPORTATION, DIVISION OF HIGHWAYS (S) HONE MARK A & LAUREN M JTWS (S) HONE MARK A & LAUREN M JTWS (S) HIGHLAND SPRINGS GOLF COURSE LLC (S) MITCHELL MELANIE (S) ANKRUM ERIN C (ETAL) (S) FELTON DANIEL KEVIN (S) KOSCEVIC MICHAELT & SHERYL A (SURV) (S)	3-B29E-36 3-B29E-40 3-B29J-71 3-B29J-70 3-B29J-70 3-B29K-14 3-B29K-15 3-B29-13.1 3-B29-13 3-B29-16 BEALLS RIDGE ROA 3-B29-20 3-B29-19 3-B29-18 3-B34-84 3-B34-84 3-B34-84 3-B34-87 3-B34-76
59 60 61 62 63 64 65 66 66 67 68 69 70 71 72 73 73 74 75 76 77 78 80	ZIMMERMAN TONY E & MARY B (S) MALOY SAMUEL L & LINDA S (SURV) (S) SNYDER KARLI A; CONWAY DONALD SCOTT (S) MCADOO TRAVIS C (S) BAKER KEITH & KATHERINE A (SURV) (S) CASTO LOUISE A (S) CASTO LOUISE A (S) DELATORE LOUIS & KAREN (SURV) (S) JONES ZACHARY & MICHELE (S) CHIVERS NORMA E CHIVERS ALAN J. ETAL (S) SANFORD HARRY E; NEELY CHATMAN L (SURV) (S) WEST VIRGINIA DEPARTMENT OF TRANSPORTATION, DIVISION OF HIGHWAYS (S) HONE MARK A & LAUREN MJTWS (S) HONE MARK A & LAUREN MJTWS (S) HIGHLAND SPRINGS GOLF COURSE LLC (S) MITCHELL MELANIE (S) ANKRUMERIN C (ETAL) (S) FELTON DANIEL KEVIN (S) KOSCEVIC MICHAELT & SHERYL A (SURV) (S) THOMAS CHAD K & HANNAH R JTWS (S)	3-B29E-36 3-B29E-40 3-B29J-70 3-B29J-70 3-B29K-15 3-B29-13 3-B29-13 3-B29-16 BEALLS RIDGE ROA 3-B29-20 3-B29-19 3-B29-18 3-B34-84 3-B34-83 3-B34-81 3-B34-81
59 60 61 62 63 64 665 66 67 70 71 72 73 74 75 76 77 78 80 81	ZIMMERMAN TONY E & MARY B (S) MALOY SAMUELL & LINDA S (SURV) (S) SNYDER KARLI A; CONWAY DONALD SCOTT (S) MCADOO TRAVIS C (S) BAKER KEITH & KATHERINE A (SURV) (S) CASTO LOUISE A (S) CASTO LOUISE A (S) DELATORE LOUIS & KAREN (SURV) (S) JONES ZACHARY & MICHELE (S) CHIVERS NORMA E CHIVERS ALAN J. ETAL (S) SANFORD HARRY E; NELLY CHATMAN L (SURV) (S) WEST VIRGINIA DEPARTMENT OF TRANSPORTATION, DIVISION OF HIGHWAYS (S) HONE MARK A & LAUREN MJTWS (S) HONE MARK A & LAUREN MJTWS (S) HIGHLAND SPRINGS GOLF COURSE LLC (S) MITCHELL MELANIE (S) MITCHELL MELANIE (S) ANKRUMERIN C (ETAL) (S) FELTON DANIEL KEVIN (S) KOSCEVIC MICHAEL S SHERYL A (SURV) (S) THOMAS CHAD K & HANNAH R JTWS (S)	3-B29E-36 3-B29E-40 3-B29J-71 3-B29J-70 3-B29J-70 3-B29K-14 3-B29K-15 3-B29-13.1 3-B29-13 3-B29-16 BEALLS RIDGE ROA 3-B29-20 3-B29-19 3-B29-18 3-B34-84 3-B34-84 3-B34-84 3-B34-87 3-B34-76
59 60 61 62 63 64 665 666 67 68 69 70 71 72 73 74 75 76 777 8 79 880 881 882	ZIMMERMAN TONY E & MARY B (S) MALOY SAMUEL L & LINDA S (SURV) (S) SNYDER KARLI A; CONWAY DONALD SCOTT (S) MCADOO TRAVIS C (S) BAKER KEITH & KATHERINE A (SURV) (S) CASTO LOUISE A (S) CASTO LOUISE A (S) DELATORE LOUIS & KAREN (SURV) (S) JONES ZACHARY & MICHELE (S) CHIVERS NORMA E CHIVERS ALAN J. ETAL (S) SANFORD HARRY E; NEELY CHATMAN L (SURV) (S) WEST VIRGINIA DEPARTMENT OF TRANSPORTATION, DIVISION OF HIGHWAYS (S) HONE MARK A & LAUREN MJTWS (S) HONE MARK A & LAUREN MJTWS (S) HIGHLAND SPRINGS GOLF COURSE LLC (S) MITCHELL MELANIE (S) ANKRUMERIN C (ETAL) (S) FELTON DANIEL KEVIN (S) KOSCEVIC MICHAELT & SHERYL A (SURV) (S) THOMAS CHAD K & HANNAH R JTWS (S)	3-B29E-36 3-B29E-40 3-B29F-40 3-B29J-70 3-B29K-14 3-B29K-15 3-B29F-13,1 3-B29F-13,1 3-B29F-13 3-
59 60 61 61 62 63 64 65 66 67 68 69 70 71 72 73 74 75 76 77 78 80 81 82	ZIMMERMAN TONY E & MARY B (S) MALOY SAMUELL & LINDA S (SURV) (S) SNYDER KARLI A; CONWAY DONALD SCOTT (S) MCADOO TRAVIS C (S) BAKER KEITH & KATHERINE A (SURV) (S) CASTO LOUISE A (S) CASTO LOUISE A (S) DELATORE LOUIS & KAREN (SURV) (S) JONES ZACHARY & MICHELE (S) CHIVERS NORMA E CHIVERS ALAN J. ETAL (S) SANFORD HARRY E; NELLY CHATMAN L (SURV) (S) WEST VIRGINIA DEPARTMENT OF TRANSPORTATION, DIVISION OF HIGHWAYS (S) HONE MARK A & LAUREN MJTWS (S) HONE MARK A & LAUREN MJTWS (S) HIGHLAND SPRINGS GOLF COURSE LLC (S) MITCHELL MELANIE (S) MITCHELL MELANIE (S) ANKRUMERIN C (ETAL) (S) FELTON DANIEL KEVIN (S) KOSCEVIC MICHAEL S SHERYL A (SURV) (S) THOMAS CHAD K & HANNAH R JTWS (S)	3-B29E-36 3-B29E-37 3-B29E-40 3-B29J-71 3-B29J-70 3-B29K-14 3-B29K-15 3-B29-13.1 3-B29-13 3-B29-16 BEALLS RIDGE ROA 3-B29-20 3-B29-19 3-B29-18 3-B34-84 3-B34-81 3-B34-76 3-B34-75 3-B34-76
59 60 61 62 63 64 65 66 67 68 69 70 71 72 73 74 75 76 77 78 79 98 80 81 82 83	ZIMMERMAN TONY E & MARY B (S) MALOY SAMUELL & LINDA S (SURV) (S) SNYDER KARLI A; CONWAY DONALD SCOTT (S) MCADOO TRAVIS C (S) BAKER KEITH & KATHERINE A (SURV) (S) CASTO LOUISE A (S) CASTO LOUISE A (S) DELATORE LOUIS & KAREN (SURV) (S) JONES ZACHARY & MICHELE (S) CHIVERS NORMA E CHIVERS ALAN J. ETAL (S) SANFORD HARRY E; NEELY CHATMAN L (SURV) (S) WEST VIRGINIA DEPARTMENT OF TRANSPORTATION, DIVISION OF HIGHWAYS (S) HONE MARK A & LAUREN M JTWS (S) HONE MARK A & LAUREN M JTWS (S) HIGHLAND SPRINGS GOLF COURSE LLC (S) MITCHELL MELANIE (S) MITCHELL MELANIE (S) ANKRUM ERIN C (ETAL) (S) FELTON DANIEL KEVIN (S) KOSCEVIC MICHAEL & SHERYL A (SURV) (S) THOMAS CHAD K & HANNAH R JTWS (S) THOMAS CHAD K & HANNAH R JTWS (S)	3-B29E-36 3-B29E-37 3-B29E-37 3-B29J-70 3-B29J-70 3-B29K-15 3-B29-13.1 3-B29-13 3-B29-16 BEALLS RIDGE ROA 3-B29-20 3-B29-19 3-B29-18 3-B34-84 3-B34-83 3-B34-75 3-B34-75 3-B34-73
59 60 61 62 63 64 65 66 67 67 77 78 79 80 81 81 28 83 84	ZIMMERMAN TONY E & MARY B (S) MALOY SAMUEL L & LINDA S (SURV) (S) SNYDER KARLI A; CONWAY DONALD SCOTT (S) MCADOO TRAVIS C (S) BAKER KEITH & KATHERINE A (SURV) (S) CASTO LOUISE A (S) CASTO LOUISE A (S) DELATORE LOUIS & KAREN (SURV) (S) JONES ZACHARY & MICHELE (S) CHIVERS NORMA E CHIVERS ALAN J. ETAL (S) SANFORD HARRY E; NEELY CHATMAN L (SURV) (S) WEST VIRGINIA DEPARTMENT OF TRANSPORTATION, DIVISION OF HIGHWAYS (S) HONE MARK A & LAUREN M JTWS (S) HONE MARK A & LAUREN M JTWS (S) HIGHLAND SPRINGS GOLF COURSE LLC (S) MITCHELL MELANIE (S) ANKRUM ERIN C (ETAL) (S) FELTON DANIEL KEVIN (S) KOSCEVIC MICHAEL T & SHERYL A (SURV) (S) THOMAS CHAD K & HANNAH R JTWS (S) THOMAS CHAD K & HANNAH R JTWS (S) HANNAH S FREDERICK L (S) BROWNLEE LAND VENTURES LP (S)	3-B29E-36 3-B29E-40 3-B29J-71 3-B29J-70 3-B29J-70 3-B29H-14 3-B29K-15 3-B29-13.1 3-B29-13 3-B29-16 BEALLS RIDGE ROA 3-B29-20 3-B29-19 3-B29-18 3-B34-84 3-B34-84 3-B34-75 3-B34-75 3-B34-75 3-B34-74 3-B34-73 3-B34-73
59 60	ZIMMERMAN TONY E & MARY B (S) MALOY SAMUEL L & LINDA S (SURV) (S) SNYDER KARLI A; CONWAY DONALD SCOTT (S) MCADOO TRAVIS C (S) BAKER KEITH & KATHERINE A (SURV) (S) CASTO LOUISE A (S) CASTO LOUISE A (S) DELATORE LOUIS & KAREN (SURV) (S) JONES ZACHARY & MICHELE (S) CHIVERS NORMA E CHIVERS ALAN J. ETAL (S) SANFORD HARRY E; NEELY CHATMAN L (SURV) (S) WEST VIRGINIA DEPARTMENT OF TRANSPORTATION, DIVISION OF HIGHWAYS (S) HONE MARK A & LAUREN M JTWS (S) HONE MARK A & LAUREN M JTWS (S) HIGHLAND SPRINGS GOLF COURSE LLC (S) MITCHELL MELANIE (S) MITCHELL MELANIE ANN (S) ANKRUMERIN C (ETAL) (S) FELTON DANIEL KEVIN (S) KOSCEVIC MICHAEL T & SHERYL A (SURV) (S) THOMAS CHAD K & HANNAH R JTWS (S) THOMAS CHAD K & HANNAH R JTWS (S) HANNAHS FREDERICK L (S) BROWNLEE LAND VENTURES LP (S)	3-B29E-36 3-B29E-40 3-B29F-40 3-B29J-70 3-B29J-70 3-B29K-15 3-B29F-13,1 3-B29F-13,1 3-B29F-13 3-B29F-16 BEALLS RIDGE ROA 3-B29-16 BEALLS RIDGE ROA 3-B29-19 3-B29-19 3-B29-19 3-B29-19 3-B29-19 3-B34-84 3-B34-84 3-B34-87 3-B34-77 3-B34-77 3-B34-77 3-B34-74 3-B34-73 3-B34-72 3-B34-78 3-B34-78
59 60 61 62 63 64 65 66 67 71 72 73 74 75 76 77 78 80 81 81 82 88 88 88	ZIMMERMAN TONY E & MARY B (S) MALOY SAMUEL L & LINDA S (SURV) (S) SNYDER KARLI A; CONWAY DONALD SCOTT (S) MCADOO TRAVIS C (S) BAKER KEITH & KATHERINE A (SURV) (S) CASTO LOUISE A (S) CASTO LOUISE A (S) DELATORE LOUIS & KAREN (SURV) (S) JONES ZACHARY & MICHELE (S) CHIVERS NORMA E CHIVERS ALAN J. ETAL (S) SANFORD HARRY E; NEELY CHATMAN L (SURV) (S) WEST VIRGINIA DEPARTMENT OF TRANSPORTATION, DIVISION OF HIGHWAYS (S) HONE MARK A & LAUREN M JTWS (S) HONE MARK A & LAUREN M JTWS (S) HIGHLAND SPRINGS GOLF COURSE LLC (S) MITCHELL MELANIE (S) ANKRUM ERIN C (ETAL) (S) FELTON DANIEL KEVIN (S) KOSCEVIC MICHAEL T & SHERYL A (SURV) (S) THOMAS CHAD K & HANNAH R JTWS (S) THOMAS CHAD K & HANNAH R JTWS (S) HANNAH S FREDERICK L (S) BROWNLEE LAND VENTURES LP (S)	3-B29E-36 3-B29E-40 3-B29J-71 3-B29J-70 3-B29J-70 3-B29H-14 3-B29K-15 3-B29-13.1 3-B29-13 3-B29-16 BEALLS RIDGE ROA 3-B29-20 3-B29-19 3-B29-18 3-B34-84 3-B34-84 3-B34-75 3-B34-75 3-B34-75 3-B34-74 3-B34-73 3-B34-73

REVISIONS:	COMPANY:	SWN Production Company, LLC	SVVI Production Compa	R [*] -→V ⁺ [©]
	OPERATOR'S	STATE OF WV DNR C BRK	API:	DATE: 04-08-2024
	WELL #:	606H	47-009-	DRAWN BY: N. MANO
	DISTRICT: CROSS CREEK	COUNTY: BROOKE	STATE: WV	SCALE: N/A DRAWING NO:

JACKSON SURVEYING

INC. 2413 EAST PIKE ST. # 112 Clarksburg, WV 26302 304-623-5851

TRACT	ADJOINING OWNERS TABLE SURFACE OWNER			ADJOINING OWNERS TABLE	
A	BREEN SUSAN D & DENNIS M	TAX PARCEL	TRACT	SURFACE OWNER	TAX PAR
В	COLLIERS SPORTSMAN CLUB	4-CC20-22	K4	MALINKY KEITH & KIM	3-B29-2
C	ROUSE WILLIAM MORGAN & DORIS J	4-CC20-21	L4	LANGHAM JONATHAN LANGHAM SARA F. (SURV)	3-B29-2
D	BLACK LINDY L	4-CC20-20	M4	SONDA HAROLD S & SHIRLEY	3-B29
E	GALIANO LINDY L &	4-CC20-7	N4	SKYWATCHER LINDA TOD SKYWATCHER DANIEL (ETAL)	3-B29-2
F		4-CC20-19.1	04	SHIDOCK ARLENE R	3-B29-
G	CARTER EDWARD L & DEBORAH C JTWS	4-CC20-18	P4	HIGHLAND SPRINGS GOLF COURSE LLC	3-B29-
Н	CARTER EDWARD L	4-CC20-17	Q4	HIGHLAND SPRINGS GOLF COURSE LLC	3-B29-
	GALIANO ERIC T	4-CC20-16	R4	CONNOLLY BRIAN & TAMMY	4-CC29-2
1	GALIANO ERIC T	4-CC20-14	54	RUDLAND JOHN	
J	GALIANO ERIC T	4-CC20-19	T4	LYLE MONICA T	4 CC29 2
K	MCCONNELL KEVIN	4-CC20-11	U4	RASZ MICHAEL RAYMOND	4 CC29 2
L	MCCONNELL BARBARA J	4-CC20-10	V4	MINOR LISA M 2/3 & MARK MINOR 1/3	4-CC29-22
M	PRONCHIK SUSAN KAY	4-CC20-8	W4	L & M RENTALS LLC	4-CC29-2
N	BERNARDINI JUDITH ANN	4-CC20-9	X4	MILLS DARREN P	4-CC29-2
0	BERNARDINI MICHAEL LEE & JULIE LYNN	4-CC20-44	Y4	SMITH RYAN M & BROOKE N	4-CC29-2
P	NORFOLK & WESTERN RAILWAY CO	4-C24B-29	Z4	HIGHLAND SPRINGS GOLF COURSE	370-007-
Q	NICKOLES 3 LLC	4-CC20-33	A5	BROWNLEE LAND VENT LP	370-007
R	WEST VIRGINIA ST OF BUREAU OF COMM DIV OF NAT RES PB LD CORP		B5	BROWNLEE LAND VENT LP	370-007
S	CORK BRANDON & LORETTA SANCHEZ	4-CC24-3	C5		370-011-
T	VAUGHN MARK E & LISA A (SURV)	4-CC24-8	D5	TAYLOR 2016 REVOCTRINET VENEZULATION	370-011-
U	MILLIDALIED DAVID A G TON	4-CC24-9	E5	TAYLOR 2016 REVOC TRUST KENNETH LEE & ANN MARIE TRUSTEES	370-011-
V	MIHLBAUER DAVID A & TERI L	4-CC24-10	F5	BROWNLEE LAND VENT LP	370-011-
W	PETTRY OTTIS T	4-CC24-12		HRIBAL WILLIAM E & KAREN L	370-011
	CROSS RAYMOND S DENNIS P & BUTLER KATHRYN R	4-CC24-13	G5	GRIZZEL STEPHEN S	3 B34 5
X	CZESZTYICKI JOSEPH P & TOM METZ	4-CC24-6	H5	BROWNLEE ANDREA GEORGETTI	370-012-
Y	BAIRD WILLIAM C & CYNTHIA L (SURV)	4-CC24-5	15	WITHERS TAMMY M	3-B39-4
2	LYNCH THERESA ANN (LE-CHARLES & ELLEN THORNE	4-CC24-16	J5	LION ROYALTY LLC	3-B39-3
42	COLLINS RANDY LJR & AMY R (SURVIVORSHIP	4-CC24-17	K5	HUDSON RICKY VON	3-B39-2
32	COLLINS RANDY L JR & AMY R (SURVIVORSHIP)	4-CC24-18	L5	MINOR MARK W MINOR KEVIN LETAL	3-B34-50
22	LICHT JANICE	4-CC24-19	M5	MINOR KEVIN L & RULETTA R (SURV)	3 B34 50.
02	JOHNSON KATHY L	4-CC24-19.1	N5	MINOR KEVIN L & RULETTA K (JTWS)	3-B34-50.
2	KISNER EUGENE WILFRED & CYNTHIA KAY		05	HENSLER LOUIS W JR & MARGARET R (SURV)	3-B34-57.
-2	HUNTER DIXIE DARE (TOD) HUNTER ROBERT ANDREW	4-CC24-20	P5	HENSLER LOUIS W JR & MARGARET	
32	MOORE FAMILY DEVILUANCE TRUCK TRUCK PROGRAM AND A TRANSPORT	4-CC24-21	Q5	ROADMAN WILLIAM W & PAULA L (SURVIVORSHIP)	3-B34-55
12	MOORE FAMILY REV LIVING TRUST TRUS-RICHARD & TAMMY MOORE	4-CC24-4	R5	MENEELY IRREV TRUST 7/22/16 LEA & CLEA	3-B34-56
2	GEORGETTI RANDY V & TAMMY S (SURV)	4-CC24-22	S5	MENELY IRREV TRUST 7/22/16 LEE & CLEA	3-B34-42
12	FIGUEROA KAIA	4-CC24-24	T5	HUFF MICHAEL	3 B34 41
	BRADLEY GEORGE L	4-CC24-55	U5	GADD WILLIAM MATTHEW & BARBARA ESTELLE (SURV)	3-B34-40
2	STEVENS JOHN & LINDA	4-CC24-56	V5	MAZZELLA ERIC	3-B34-39
2	SMITH DEAN	4-CC24-99	W5		3-B34-38
12	HEFFNER TERRI	4-CC24-84	X5	SCHIDEK COREY J SIGNET DARIAN A	3-B34-37
12	HENTHORN CHRIS A & VALERIE JUNE (SURV)	4-CC29-18	Y5	SCHIDEK COREY J SIGNET DARIAN A	3-B34-36
)2	SOBOTA WOODROW RYAN ASHLEY R (JTWS)	4-CC29-17.1	Z5	WALES WILLIAM J & MARSHA E	3 B34 59
2	SKAGGS PAUL E III	4-CC29-20	A6	WALES WILLIAM J & MARSHA E (SURV)	3-B34-57.
12	WOOD DAVID LACY	4-CC29-67	B6	APPALACHIA MIDSTREEM SERVICES LLC	3-B34-60
12	MALONEY CHARLES W & NANCY L (JTWS) (TOD)	4-CC29-16	C6	DIGHT KENNETH W & BRENDA D (SURV)	3-B34-61
2	MCCONNAUGHY COUN J HONE MORGAN (JTWS)	4-CC29-15		DIGHT KENNETH W & BRENDA D	3-B34-62
2	PHILLIPS MARK A	4-CC29-13	D6	DIGHT KENNETH W & BRENDA	3-B34-63
12	MALONEY CHARLES WAYNE & NANCY L (SURV) (TOD)		E6	BRINKLEY JUDITH LEE: STENGER SARAH A: BUYAN MARK A	3 B34 10
2	WOOD CHRISTOPHER & MISTY M (JTWS)	4-CC29-12	F6	APPALACHIA MIDSTREAM SERVICES LLC	3-B34-64
12	OBENRADER NIKOLAI A & COURTNEYJ JTWS	4-CC29-11	G6	APPALACHIA MIDSTREAM SERVICES LLC	3-B34-65
2	OBENRADER NICKOLAI A & COURTNEY J JTWS	4-CC29-72	H6	WINTERS SHIRLEY (TOD) WINTERS ROBERT G (ETAL)	3-B34-68
2	SCHWERTFEGER MARK THOMAS & MARCIA KAY	4-CC29-71.1	16	SONDA RICHARD L & SONDA HAROLD	3-B34-69
2		4-CC29-84	16	HANNAHS FREDERICK L	3-B34-70
3	PIQUETTE WAYNE & CHERYL (SURV)	4-CC29-83	K6	HANNAHS FREDERICK L	3 B34 71
3	DONLEY KAREN J	4-CC29-95.1	L6	LOWERY DEVIN J & LOWERY NICOLE (JTWS)	3-B34-7.11
	RIGGS RONALD	4-CC29-100	M6	HUNT WILLIAM CURTIS & SUSAN L (SURV) (TOD) SCOTT KRISTEN E	3-B34-7
3	RIGGS RONALD	4-CC29-99	N6	HORNER BRADLEY A & SHARON A (SURV)	3-B34-6
3	PARR GARYA & JACQUELINE (SURV)	4-CC29-97	06	HIGHLAND SPRINGS GOLF COURSE LLC	3-B34-80
3	PARR GARY A & JACQUELINE	4-CC29-96	P6	JACKSON LYLE A	3-B34-82
3	BALLATO CHRISTOPHER A & RUTH V (SURV)	4-CC29-98	Q6	EBERHART WILLIAM F & MARY D JTWS	3-B34-82 3-B34-5
3	RUGGIERI MICHAEL J	4-CC29-100.2	R6	HUNT WILLIAM CURTIS & SUSAN L (SURV) (TOD) SCOTT KRISTEN E	
3	RUGGIERI MICHAEL	4-CC29-100.1	S6	PAULL CHRISTOPHER J & MARY ELLEN (SURV)	3-B34-7
	MASON CAROLYN CHRISTINE	4-CC29-101	T6	PAULL CHRISTOPHER J & MARY E (SURVIVORSHIP)	3 B34 4
	CONLEY RONALD K & PEGGY L	4-CC29-101	/ U6	PAULL CHRISTOPHER J & MARY ELLEN (SURV)	3-B34-3
	CONLEYBRIAN	4-CC29-102 4-CC29-108	V6	DIAMOND JANA L	3-B29-15.2
	GRIZZEL STEPHEN S & RENEE L (SURV)		W6	SANFORD HARRY E; NEELY CHATMAN L (SURV)	3-B29-15.1
3	RIGGLE JESSE D & CALANDRA K (JTWS)	4-CC29-112	X6	SANFORD HARRY E; NEELY CHATMAN L (SURV) SANFORD HARRY E NEELY CHATMAN L (SURV)	3-B29-15
	CAMPBELL ERIC WILLIAM	4-CC29-118	Y6	HUNT WILLIAMC & SUSAN L (JTWS) (TOD) SCOTT KRISTEN E	3-B34-2
	CAMPBELLERIC WILLIAM CAMPBELLERIC WILLIAM	4-CC29-119.1	Z6	WASHINGTON DIKE DUDI SCOTT KRISTEN E	3-B34-10.2
		4-CC29-119	A7	WASHINGTON PIKE PUBLIC SERVICE	3-B29-17
	BURCH CHRISTOPHER	4-CC29-120.1	B7	SMITH KEITH & KATHY	3-B34-16.1
	BURCH CHRISTOPHER	4-CC29-120	C7	PARK & RCREATION COMMISSION	3-B29-14
	BARTZ RICKEY J & BONNIE LOU (SURVIVORSHIP)	4-CC29-151	D7	NIXON N STEVE & JILL (SURV)	3-B29J-64
	KOWCHECK TERRI	4-CC29-152	E7	MCCONAUGHEY JOHN P	3-B29J-65
	MCADOO TRAVIS C	3-B29J-72	F7	SPURRIER DISCHMOND & AMY EILEEN	3 B29J 66
	DIGIACINTO MARGARET L (SURV) TUD	3-B29K-1		SPURRIER DISCHMOND & AMY EILEEN	3-B29K-13
	DIGIACINTO AMIE D	3-B29K-2	G7	SHAFFER RAYMOND L & ESTELLE M	3-B29J-67
	GEORGETTI SHIRLEY ANN	3-B29K-6	H7	KLICK DAVID	3-B29J-68
	STROPE AARON H & BETH A (SURV)	3-B29K-9	17	GASTON JACQUELINE A	3-B29J-69
	SMITH RONALD E & NANCY L (SURV)	3-B29K-10	17	HERVEY RUSSEL D HUKILL BRITTANY (SURV)	3-B29J-61
	GEORGETTI SHIRLEY; BROWNLEE LAND VENTURES LP	3-B29K-11	K7	BEATTY DEREK A	3 B29J-60
	JONES ZACHARY & MICHELE		L7	MUSHET ALEC & DARLA A (SURV)	3-B29J-55
	JONES ZACHARY & MICHELE	3-B29K-18	M7	MUSHET DARLA ANN & ALEC (SURV)	3-B29J-54
		3-B29K-17.1	N7	MUSHET DARLA ANN & ALEC (SURV)	3-B29J-54 3-B29J-53
	STEWART JAMES & PAMELA	3-B29K-19	07	NIEMAN HEIDI B	
	STEWART JAMES H & PAMELA J (SURV)	3-B29K-20	P7	SHANE MICHAEL A & GERI E (SURV)	3-B29J-42
	CECCHINI MELANIE A	3-B29K-21	Q7	MCADOO TRAVIS C	3-B29J-39
	FALBO PENNY	3-B29K-22	R7		3-B29J-40
	FALBO PENNY	3-B29K-23	57	SNYDER KARLI A & CONAWAY DONALD SCOTT	3 B29E 41
	ROBERSON CHARLES M & DOROTHY	3-B29-5	T7	KOPKO WALTER J II & LIGGETT SUNNIE R (JTWS)	3-B29J-8
			U7	WOODSTUFF MICHAEL A & DEBORAH L (JTWS) WOODSTUFF MICHAEL A	3-B29E-38
	SONDA HAROLD S & SHIRLEY J	3-B29-10			3-B29E-35

*Highlighted Parcels may be impacted during crilled.

REVISIONS:	COMPANY:	SWN Production Company, LLC	SWI Production Compa	
	OPERATOR'S WELL #:	STATE OF WV DNR C BRK 606H	API: 47-009-	DATE: 04-08-2024
	DISTRICT: CROSS CREEK	COUNTY: BROOKE	STATE: WV	DRAWN BY: N. MANO SCALE: N/A DRAWING NO:

JACKSON SURVEYING INC.

INC. 2413 EAST PIKE ST. # 112 Clarksburg, WV 26302 304-623-5851

TRACT	ADJOINING OWNERS TABLE SURFACE OWNER	T ======
W7	LORING RANDY L & JUDY A	TAX PAR
X7	WATERS SANDRA C (LIFE ESTATE WATER HELEN C)	3-B29E-2
Y7	SALVINI MATTHEW J	3-B29E-3
Z7	SALVINI MATTHEW J	3-B29E-1
A8	WILLIAMS MARJORIE J (TOD)	3-B29E-1
B8	RIGGS DAVID & PATTI J (SURV)	3-B29E-1
C8	DEMARK GREG C	3-B29E-1
D8		3-B29E-1
E8	DEMARK GREGORY C	3-B29E-1
F8	TAYLOR RICHARD W & TERESA R (SURV)	3-B29E-1
G8	GIBSON EDWARD R & JOYCE C SURV	3-B29E-1
H8	CARUSO ELIZABETH A	3-B29E-19
18	RADVANSKY JOHN GABRIEL	3-B29J-7
18	PARK & RECREATION COMMISSION	3-B28-65
K8	PARK & RECREATION COMMISSION	3-B28-66
L8	FREE METHODIST CHURCH	3-B29-4
	FERGUSON JASON G	4-CC29-77
M8	FERGUSON JASON G	4-CC29-76
N8	FERGUSON JASON G	4-CC29-75
08	WOOD CHRISTOPHER D & WOOD MISTY M (SURV)	4-CC29-8
P8	WOOD CHRISTOPHER D WOOD MISTY M (SURV))	4-CC29-9
Q8	WOOD DAVID D & ANNA E (SURV)	
R8	FRANKLIN METHODIST CHURCH	4-CC29-6
S8	LANCASTER DAVID	4-CC28-10
T8	LANCASTER DAVID	4-CC28-9
U8	ARBOGAST WILLIAM & GRACIE E	4-CC28-8
V8	CHARLESWORTH DOUG & ADELINE (SURV)	4-CC28-7
W8		4-CC28-6
X8	SAUNDERS JEFFREY S	4-CC23-420
Y8	GASCHLER ROBERT J & KERRY L (SURVIVORSHIP)	4-CC23-419
Z8	GROCH IMOGENE RUTH	4-CC23-402
A9	FLUHARTY RODNEY JAY	4-CC23-400
B9	FLUHARTY RODNEY JAY	4-CC23-399
C9	FLUHARTY RODNEY JAY	4-CC23-398
	SMITH CHRIS L	4-CC23-397
D9	SMITH CHRIS L	4-CC23-396
E9	CRAFT DOROTHY R	4-CC24-82
F9	COE STEVEN B; VIRGIL; GLEN JR; STACKPOLE DIANNE ETAL	4-CC23-395
G9	STILLJAMES L & BRENDA K (ETAL)	4-CC23-394
H9	MCMILLAN STACEY M	4-CC23-392
19	CARBASHO FRANK E	4-CC23-391
19	CARBASHO FRANK E	4-CC23-391
К9	CERCONE JAMES A; BATTAGLIA NANCY K SURV(LE-NANCY CERCONE)	
L9	JONES RONNIE LEE JR	4-CC23-389
M9	WILSON CLINT	4-CC24-81
N9	MOZINGO JEFFREY ALLEN	4-CC24-80
09	CRUPE KIMBERLY	4-CC24-78
P9	LUNSFORD MICHAEL & DANYIEL	4-CC24-76
Q9	MITCHELL ROBERT C & KIMBERLY A (SURV)	4-CC24-75
R9	NICKOLES RUDY & FRANCES	4-CC24-83.1
59	GILCHRIST MICHAELJR & ERIN (JTWS)	4-CC24-71
T9	GILCHRIST MICHAEL W SR & THERESA L (SURV)	4-CC24-67
U9	BURNS JAMES & SHARON (SURV)	4-CC24-65.1
V9	WADE MICHAEL DAVID	4-CC24-63
W9		4-CC24-59
х9	JOSEPH MARGARET A	4-CC24-61
Y9	VINCENT GEORGIA	4-CC24-62
Z9	SIX CRAIG A TRACIE (JTWS)	4-CC23-375
A10	KLAGES KEVIN W & LINDA K SURV	4-CC24-50
B10	SMITH VIRGINIA L	4-CC23-373
C10	SMITH VIRGINIA	4-CC23-372
010	SULLIVAN ARTHUR E JR	4-CC23-368
E10	SILVER CHARLES; HALSTEAD DONNA LIVINGOOD SHERRY (1/3)	4-CC23-327
2000	THOMPSON DEBRA J	4-CC23-320
F10	BARONIO CURTIS R & DONNA J	4-CC23-321
510	COOK FAMILY REVOCABLE TRUST 4/20/17, MALSON SUSAN A	4-CC23-322
110	MENEELY BOBBIE JO; MINICH RANDALL	4-CC23-324
10	CARBASHO THOMAS & CALDWELL TINA	4-CC23-323
10	POWER ADRIAN ELIZABETH & EMILJAMES LOPPE (JTWS)	4-CC19-185
(10	HEINZEROTH CHARLES & CYNTHIA L (JTWS)	4-CC19-184
10	EDGELL ROSA MARIE	4-CC19-176
/10	KASPER PAUL & MITCHELL JENNIFER (JTWS)	4-CC19-174
110	EDGELL ROSA MARIE	4-CC19-174 4-CC19-178
010	JOHNSON EDWARD & DOROTHY	
10	WILSON NORMA	4-CC19-179
10	MOORE CHARLES D & CECELIA FAY (JTWS)	4-CC19-175
10	ERDMAN PAULINE A	4-CC19-182
10	BLACK CLARENCE T JR & TAMMY L	4-CC19-181
10	NOGA CODIE L & KATRINA MILLER	4-CC19-186
10	D'AGOSTINO PETER	4-CC19-187
10	NICKOLES GREGORY; RANDY; JEFFRE (LE-DANNY & GRACE NICKOLES)	4-CC19-188
10		4-CC19-160
10	BAKER DAVID	4-CC19-164
10	EMMERTH DOUGLAS P & PAMELA L JTWS	4-CC19-165
	STATE OF WEST VIRGINIA BUREAU OF COMMERCE DIV OF NAT RESOURC	4-CC19-168
10	LANGEVIN GRETCHEN MOORE WESBANCO BANK INC	4-CC20-5
10		4-0020-5
10	MILLER JOHN ERNEST, JESSE ANDREW (SURV) STATE OF WEST VIRGINIA DEPARTMENT OF TRANSPORTATION,	4-CC20-4

*Highlighted Parcels may be impacted during drilled.

REVISIONS:	COMPANY:	SWN roduction Company, LLC	SVN F-V+°	
Z:\2024 BACKUPS\1-02-24 DJ\SWN\STATE OF WV DNR MONDAY APRIL 08 2024 02:03PM	WELL #: DISTRICT: CROSS CREEK	TE OF WV DNR C BRK 606H COUNTY: BROOKE	API: 47-009- STATE: WV	DATE: 04-08-2024 DRAWN BY: N. MANO SCALE: N/A DRAWING NO: WELL LOCATION PLAT 7

WW-6A1 (5/13)

Operator's Well No. State of West Virginia DNR C BRK 606H

INFORMATION SUPPLIED UNDER WEST VIRGINIA CODE Chapter 22, Article 6A, Section 5(a)(5) IN LIEU OF FILING LEASE(S) AND OTHER CONTINUING CONTRACT(S)

Under the oath required to make the verification on page 1 of this Notice and Application, I depose and say that I am the person who signed the Notice and Application for the Applicant, and that -

- (1) the tract of land is the same tract described in this Application, partly or wholly depicted in the accompanying plat, and described in the Construction and Reclamation Plan;
- (2) the parties and recordation data (if recorded) for lease(s) or other continuing contract(s) by which the Applicant claims the right to extract, produce or market the oil or gas are as follows:

Lease Name or

Number Grantor, Lessor, etc. Grantee, Lessee, etc. Royalty Book/Page

Office of Oil and Gas

APR 1 1 2024

WV Department of Environmental Protection

Acknowledgement of Possible Permitting/Approval In Addition to the Office of Oil and Gas

The permit applicant for the proposed well work addressed in this application hereby acknowledges the possibility of the need for permits and/or approvals from local, state, or federal entities in addition to the DEP, Office of Oil and Gas, including but not limited to the following:

- WV Division of Water and Waste Management
- WV Division of Natural Resources WV Division of Highways
- U.S. Army Corps of Engineers
- U.S. Fish and Wildlife Service
- County Floodplain Coordinator

The applicant further acknowledges that any Office of Oil and Gas permit in no way overrides, replaces, or nullifies the need for other permits/approvals that may be necessary and further affirms that all needed permits/approvals should be acquired from the appropriate authority before the affected activity is initiated.

Well Operator: SWN Production Company, LLC.

By: Cooper Farish, CPL

Its: Staff Landman

Office of Oil and Gas

APR 1 1 2024

WV Department of Environmental Protection

EXHIBIT "A" DNR C BRK 606H

Brooke County, West Virginia

Tract#	Tax Parcel	Lease Number	Lessor	Lessee	Royalty	Book/Page	% Interest Not Leased by SWN
1	4-CC20-6	730135\000	Starvaggi Industries, Incorporated	Fortuna Energy Inc. Range Resources - Appalachia, LLC Chesapeake Appalachia, L.L.C. SWN Production Company, LLC	12.50%	9/532 10/226 10/541 30/480	0.00%
/2	4-CC19-169	748394\009	Ridgetop Appalachia LLC	SWN Production Company, LLC	18.00%	45/169	0.00%
/3	4-CC19-170	Pending	Lindy L. Galiano	SWN Production Company, LLC	18.00%	64/648	0.00%
14	4-CC19-171	750426\000	Toula Evangelinos, widow	SWN Production Company, LLC	18.00%	56/37	0.00%
15	4-C19K-18	749423\000	Wheeling & Lake Erie Railway Company	SWN Production Company, LLC	18.00%	53/702	0.00%
16	4-CC19-172	Pending	The Carlon and Betty Stewart Irrevocable Trust dated October 01, 2014	SWN Production Company, LLC	18.00%	64/274	0.00%
17	4-CC19-173	Pending	Paul Thomas, single	SWN Production Company, LLC	18.00%	64/539	0.00%
8	4-CC19-177	731455\000	Mark A. Crawford, single	Chesapeake Appalachia, L.L.C. SWN Production Company, LLC	15.00%	11/436 30/480	0.00%
010	4-CC19-179	Pending	Rosa Marie Edgell, a widow	SWN Production Company, LLC	18.00%	64/737	0.00%
N10	4-CC19-178	Pending	Rosa Marie Edgell, a widow	SWN Production Company, LLC	18.00%	64/256	0.00%
9	4-CC19-180	729697\000	John L. Moore, a married man dealing in his sole and separate property	Chesapeake Appalachia, L.L.C. SWN Production Company, LLC	14.00%	11/78 30/480	0.00%
K10	4-CC19-184	734171\0000	Charles Heinzeroth, a single man	Chesapeake Appalachia, L.L.C. SWN Production Company, LLC	15.00%	17/584 30/480	0.00%

Office of Oil and Gas

APR 1 1 2024

WV Department of Environmental Protection

EXHIBIT "A" DNR C BRK 606H

Brooke County, West Virginia

/ J10	4-CC19-185	736344\000	Judith Ann Moore, a single woman	Chesapeake Appalachia, L.L.C. SWN Production Company, LLC	15.00%	18/783 30/480	0.00%
/ 10	4-CC23-325	Pending	Golden Eagle Resources II, LLC	SWN Production Company, LLC	18.00%	435/140	0.00%
	Pot Rock Road	735274\000	West Virginia Department of Transportation, Division of Highways	Chesapeake Appalachia, L.L.C. SWN Production Company, LLC	15.00%	29/95 30/480	0.00%
		736581\001	Gary Johns, a married man dealing his sole and seperate property	Chesapeake Appalachia, L.L.C. SWN Production Company, LLC	15.50%	20/245 30/480	0.00%
/11	4-CC23-326	736581\002	Tammy Moore, a married woman dealing in her sole and seperate property	Chesapeake Appalachia, L.L.C. SWN Production Company, LLC	15.50%	20/240 30/480	0.00%
2	323 323	736581\003	Gregory Johns, a married man dealing in his sole and seperate property	Chesapeake Appalachia, L.L.C. SWN Production Company, LLC	15.50%	20/250 30/480	0.00%
-		736581\004	Albert D. Johns Jr, a married man dealing in his sole and seperate property	Chesapeake Appalachia, L.L.C. SWN Production Company, LLC	15.50%	20/277 30/480	0.00%
/12	4-CC23-370	736725\000	Judith L. Gooch, a single woman	Chesapeake Appalachia, L.L.C. SWN Production Company, LLC	18.00%	21/9 30/480	0.00%
/ 13	4-CC24-23	783758\000	Donald Lemasters and Joyce Lemasters, husband and wife	SWN Production Company, LLC	18.00%	62/500	0.00%
/ J2	4-CC24-55	728197\000	Jacob Wright, a married man dealing in his sole and separate property	Chesapeake Appalachia, L.L.C. SWN Production Company, LLC	15.00%	10/568 30/480	0.00%
/ 14	4-CC24-132	784020\000	Jacob R. Wright, married, dealing in his separate property	SWN Production Company, LLC	18.00%	62/650	0.00%
15	4-CC24-49	736379\000	William Mitchell, Jr., and Mary E. Mitchell, husband and wife	Chesapeake Appalachia, L.L.C. SWN Production Company, LLC	18.00%	18/762 30/480	0.00%
16	4-CC24-51	736262\000	Kevin W. Klages and Linda K. Klades, husband and wife	Chesapeake Exploration, L.L.C. SWN Production Company, LLC	18.00%	18/462 30/480	0.00%
17	4-CC24-52	736262\000	Kevin W. Klages and Linda K. Klades, husband and wife	Chesapeake Exploration, L.L.C. SWN Production Company, LLC	18.00%	18/462 30/480	0.00%

Office of Oil and Gas

APR 1 1 2024

WV Department of Environmental Protection

EXHIBIT "A" DNR C BRK 606H

Brooke County, West Virginia

	the same of the sa	THE RESERVE OF THE PARTY OF THE					
/18	4-CC24-53	731596\000	Paulette J. Morris, widow	Chesapeake Appalachia, L.L.C. SWN Production Company, LLC	15.00%	12/58 30/480	0.00%
/ 19	4-CC24-54	736336\000	James Dale Bennett, Sr. and Stacie Linn Bennett, husband and wife	Chesapeake Appalachia, L.L.C. SWN Production Company, LLC	18.00%	18/766 30/480	0.00%
/ 20	4-CC24-54.1	746518\000	Douglas B. Cooke, a single man	SWN Production Company, LLC	16.00%	34/228	0.00%
/ 21	4-CC24-58	736207\000	Dale A. Whear and Laura Whear, husband and wife	Chesapeake Appalachia, L.L.C. SWN Production Company, LLC	18.00%	18/21 30/480	0.00%
22	4-CC24-57	736601\000	Harold Dewayne Hamrick, a single man	Chesapeake Appalachia, L.L.C. SWN Production Company, LLC	18.00%	20/213 30/480	0.00%
/ 23	4-CC24-65	736664\000	Michael W. Gilchrist, Sr. and Thresea L. Gilchrist, husband and wife	Chesapeake Appalachia, L.L.C. SWN Production Company, LLC	18.00%	20/723 30/480	0.00%
24	4-CC24-83	735910\000	Dale E. Visyak and Patricia M. Visyak, husband and wife	Chesapeake Appalachia, L.L.C. SWN Production Company, LLC	18.00%	16/542 30/480	0.00%
		748382\001	Matthew H. Fair and Robin C. Fair, husband and wife	SWN Production Company, LLC	18.00%	40/411	0.00%
/Q8	4-CC29-6	748382\002	Susan S. Fair, f/k/a Susan Fair Bruffy, a divorced woman	SWN Production Company, LLC	18.00%	40/389	0.00%
		748382\003	Debra R. Cyphert and Robert Cyphert, wife and husband	SWN Production Company, LLC	18.00%	40/400	0.00%
25	4-CC24-67.2	736664\000	Michael W. Gilchrist, Sr. and Thresea L. Gilchrist, husband and wife	Chesapeake Appalachia, L.L.C. SWN Production Company, LLC	18.00%	20/723 30/480	0.00%
/26	4-CC24-67.1	736664\000	Michael W. Gilchrist, Sr. and Thresea L. Gilchrist, husband and wife	Chesapeake Appalachia, L.L.C. SWN Production Company, LLC	18.00%	20/723 30/480	0.00%
27	4-CC24-68	736567\000	Evelyn Bucy, a single	Chesapeake Appalachia, L.L.C. SWN Production Company, LLC	18.00%	20/171 30/480	0.00%
28	4-CC24-69	736583\000	Rita M. Bucy, a/k/a Carmella Mazzaufo, a widow	Chesapeake Appalachia, L.L.C. SWN Production Company, LLC	18.00%	20/259 30/480	0.00%

4700900343

Office of Oil and Gas

APR 1 1 2024

WV Department of Environmental Protection

EXHIBIT "A" DNR C BRK 606H

Brooke County, West Virginia

/ 29	4-CC24-70	783747\000	Rudy Nickoles and Frances A. Nickoles, husband and wife	SWN Production Company, LLC	18.00%	62/470	0.00%
/R9	4-CC24-71	783747\001	Rudy Nickoles and Frances A. Nickoles, husband and wife	SWN Production Company, LLC	18.00%	62/470	0.00%
/Q9	4-CC24-83.1	778672\000	Robert C. Mitchell and Kimberly A. Mitchell	SWN Production Company, LLC	18.00%	62/384	0.00%
/30	4-CC24-74	737791\000	Michael Lunsford and Danyiel Lunsford, husband and wife	Chesapeake Appalachia, L.L.C. SWN Production Company, LLC	18.00%	24/562 30/480	0.00%
/31	4-CC24-73	737794\000	Scottie O. Smith and Christine S. Smith, husband and wife	Chesapeake Appalachia, L.L.C. SWN Production Company, LLC	18.00%	24/557 30/480	0.00%
/32	4-CC24-72	737898\000	Dale E. Visyak and Patricia M. Visyak, his wife	Chesapeake Appalachia, L.L.C. SWN Production Company, LLC	18.00%	25/122 30/480	0.00%
33	4-CC29-17	783258\000	Master Mineral Holdings, II, L, by and through in General Partner, PBEX Resources, LLC	SWN Production Company, LLC	18.00%	62/152	0.00%
/02	4-CC29-17.1	778626\000	Heather Dawn Hanna, divorced	SWN Production Company, LLC	18.00%	62/333	0.00%
/ 34	4-CC29-10	778605\000	Sheila E. Maloney, divorced	SWN Production Company, LLC	18.00%	62/239	0.00%
/w2	4-CC29-72	Pending	Nickolai A. Obenrader and Courtney J. Obenrader, husband and wife	SWN Production Company, LLC	18.00%	64/696	0.00%
/35	Buckeys Hill Road, a/k/a Buckey Hill Road	Pending	West Virginia Department of Transportation, Division	SWN Production Company, LLC	20.00%	65/272	0.00%
36	4-CC29-73	Pending	Nickolai A. Obenrader and Courtney J. Obenrader, husband and wife	SWN Production Company, LLC	18.00%	64/696	0.00%



Brooke County, West Virginia

/37	4-CC29-74	Pending	Deborah Bailey, divorced	SWN Production Company, LLC	18.00%	64/414	0.00%
		748382\001	Matthew H. Fair and Robin C. Fair, husband and wife	SWN Production Company, LLC	18.00%	40/411	0.00%
/38	4-CC29-82	748382\002	Susan S. Fair, f/k/a Susan Fair Bruffy, a divorced woman	SWN Production Company, LLC	18.00%	40/389	0.00%
		748382\003	Debra R. Cyphert and Robert Cyphert, wife and husband	SWN Production Company, LLC	18.00%	40/400	0.00%
39	4-CC29-78	748526\000	Walter L. Ferguson and Edith J. Ferguson, husband and wife	SWN Production Company, LLC	12.50% 18.00%	46/93	0.00%
/40	4-CC29-79	Pending	Diana Jeffries and Roger Jeffries, wife and husband	SWN Production Company, LLC	18.00%	65/19	0.00%
41	4-CC29-80	Pending	Diana Jeffries and Roger Jeffries, wife and husband	SWN Production Company, LLC	18.00%	65/19	0.00%
42	4-CC29-81	Pending	Meghan E. Warcholak, single	SWN Production Company, LLC	18.00%	64/636	0.00%
43	4-CC29-93	749013\000	Christopher A. Ballato, aka Christopher Ballato and Ruth V. Ballato, aka, Ruth Ballato	SWN Production Company, LLC	18.00%	50/9	0.00%
44	4-CC29-94	749013\000	Christopher A. Ballato, aka Christopher Ballato and Ruth V. Ballato, aka, Ruth Ballato	SWN Production Company, LLC	18.00%	50/9	0.00%
45	4-CC29-95	749013\000	Christopher A. Ballato, aka Christopher Ballato and Ruth V. Ballato, aka, Ruth Ballato	SWN Production Company, LLC	18.00%	50/9	0.00%
/ _{F3}	44-CC29-98	749013\000	Christopher A. Ballato, aka Christopher Ballato and Ruth V. Ballato, aka, Ruth Ballato	SWN Production Company, LLC	18.00%	50/9	0.00%
				The state of the s	THE RESERVE OF THE PERSON NAMED IN COLUMN	The state of the s	The same of the sa

Office of Oil and Gas

APR 1 1 2024

Wy Department of Environmental Protection

EXHIBIT "A" DNR C BRK 606H

Brooke County, West Virginia

				No. of the last of		W	
/ 46	Washington Pike (a/k/a State Route 27)	Pending	West Virginia Department of Transportation, Division of Highways	SWN Production Company, LLC	20.00%	65/269	0.00%
		747650\001	Jay M. Potter, a married man, dealing herein with his separate property	SWN Production Company, LLC	18.00%	39/282	0.00%
47	3-B29E-1	747650\005	John P. Potter, married, dealing with his separate property	SWN Production Company, LLC	18.00%	42/302	0.00%
		747650\002	Penny Potter Sauve', a married woman, dealing herein with her separate property	SWN Production Company, LLC	18.00%	39/267	0.00%
/ 48	3-B29E-2	748248\000	David A. Dayton and Amity Whitlatch-Dayton, his wife	SWN Production Company, LLC	18.00%	44/611	0.00%
49	3-B29E-3	748437\000	Christine Radick, a widow	SWN Production Company, LLC	18.00%	47/375	0.00%
/ 50	3-B29E-4	748563\000	Silverio G. Coppa and Doris E. Coppa husband and wife	SWN Production Company, LLC	18.00%	44/591	0.00%
(51	3-B29E-5	Pending	Nancy Hillegas	SWN Production Company, LLC	18.00%	64/749	0.00%
/ ₅₂	3-B29E-6	747722\000	Carolyn Christine Mason, a widow	SWN Production Company, LLC	18.00%	64/118	0.00%
/ 53	3-B29E-7	747722\000	Carolyn Christine Mason, a widow	SWN Production Company, LLC	18.00%	64/118	0.00%
/ 54	3-B29E-8	747659\000	Lynne Erin Brownlee, a married woman, dealing herein with her separate property	SWN Production Company, LLC	18.00%	41/657	0.00%
/55	3-B29E-9	Pending	Marjorie J. Williams, a widow	SWN Production Company, LLC	18.00%	64/158	0.00%
1 56	3-B29E-42	Pending	Marjorie J. Williams, a widow	SWN Production Company, LLC	18.00%	64/672	0.00%



Brooke County, West Virginia

/ 57	3-B29E-31	748717\000	Amber L. Ripley, a single woman	SWN Production Company, LLC	18.00%	46/376	0.00%
/ 58	3-B29E-32	748717\000	Amber L. Ripley, a single woman	SWN Production Company, LLC	18.00%	46/376	0.00%
/ 59	3-B29E-33	778619\000	Randy L. Loring and Judy A. Loring, husband and wife	SWN Production Company, LLC	14.00%	62/315	0.00%
/ 60	3-B29E-36	Pending	Tony E. Zimmerman, a widower	SWN Production Company, LLC	18.00%	65/79	0.00%
		Pending	Samuel L. Maloy and Linda S. Maloy, husband and wife	SWN Production Company, LLC	18.00%	65/287	0.00%
/ 61	√ 61 3-B29E-37	748492\001	Carolyn M. Funk Carr, a widow	SWN Production Company, LLC	17.00%	45/748	0.00%
01		748492\002	Hallie V. Funk Leach, a married woman, dealing herein with her separate property	SWN Production Company, LLC	17.00%	45/755	0.00%
		748492\003	Robert C. Funk, married man, dealing herein with this separate property	SWN Production Company, LLC	17.00%	45/762	0.00%
		748492\001	Carolyn M. Funk Carr, a widow	SWN Production Company, LLC	17.00%	45/748	0.00%
/R7	3-B29E-41	748492\002	Hallie V. Funk Leach, a married woman, dealing herein with her separate property	SWN Production Company, LLC	17.00%	45/755	0.00%
		748492\003	Robert C. Funk, married man, dealing herein with this separate property	SWN Production Company, LLC	17.00%	45/762	0.00%
€ 2	3-B29E-40	783751\000	Donald Scott Conaway and Karli A. Conaway, husband and wife	SWN Production Company, LLC	18.00%	62/452	0.00%
1		748492\001	Carolyn M. Funk Carr, a widow	SWN Production Company, LLC	17.00%	45/748	0.00%
Q7	3-B29J-40	748492\002	Hallie V. Funk Leach, a married woman, dealing herein with her separate property	SWN Production Company, LLC	17.00%	45/755	0.00%

4700900343



EXHIBIT "A" DNR C BRK 606H

Brooke County, West Virginia

748492\003 Robert C. Funk, married man, dealing herein with this separate property SWN Production Company, LLC 17.00% 45/762 0.00%								
100% 100%			748492\003	Robert C. Funk, married man, dealing herein with this separate property	SWN Production Company, LLC	17.00%	45/762	0.00%
Assay Assa			748492\001	Carolyn M. Funk Carr, a widow	SWN Production Company, LLC	17.00%	45/748	0.00%
this separate property T4891\001 George K. Kotch and Margaret Helen Kotch, husband and wiffe For 3-B29I-70 T4891\001 Carolyn M. Funk Carr, a widow T48492\001 Carolyn M. Funk Carr, a widow SWN Production Company, LLC T48492\001 T48492\001 Carolyn M. Funk Carr, a widow SWN Production Company, LLC T7.00% T78492\001	/63	3-B29J-71	748492\002		SWN Production Company, LLC	17.00%	45/755	0.00%
Number N			748492\003	The state of the s	SWN Production Company, LLC	17.00%	45/762	0.00%
748492\001 Carolyn M. Funk Carr, a widow SWN Production Company, LLC 17.00% 45/748 0.00% 748492\001 Carolyn M. Funk Carr, a widow SWN Production Company, LLC 17.00% 45/755 0.00% 748492\002 Hallie V. Funk Leach, a married woman, dealing herein with her separate property SWN Production Company, LLC 17.00% 45/755 0.00% 748492\001 Carolyn M. Funk Carr, a widow SWN Production Company, LLC 17.00% 45/762 0.00% 748492\001 Carolyn M. Funk Carr, a widow SWN Production Company, LLC 17.00% 45/748 0.00% 748492\001 Carolyn M. Funk Leach, a married woman, dealing herein with her separate property SWN Production Company, LLC 17.00% 45/755 0.00% 748492\001 Carolyn M. Funk Carr, a widow SWN Production Company, LLC 17.00% 45/762 0.00% 748492\001 Carolyn M. Funk Carr, a widow SWN Production Company, LLC 17.00% 45/762 0.00% 748492\001 Carolyn M. Funk Carr, a widow SWN Production Company, LLC 17.00% 45/762 0.00% 748492\001 Carolyn M. Funk Carr, a widow SWN Production Company, LLC 17.00% 45/762 0.00% 748492\001 Carolyn M. Funk Carr, a widow SWN Production Company, LLC 17.00% 45/748 0.00% 748492\001 Carolyn M. Funk Carr, a widow SWN Production Company, LLC 17.00% 45/748 0.00% 748492\001 Carolyn M. Funk Carr, a widow SWN Production Company, LLC 17.00% 45/748 0.00%	/ T3	4-B29J-72	749041\001		SWN Production Company, LLC	16.00%	50/379	0.00%
G7 3-B29J-67 748492\002 Hallie V. Funk Leach, a married woman, dealing herein with her separate property SWN Production Company, LLC 17.00% 45/755 0.00% 748492\003 Robert C. Funk, married man, dealing herein with this separate property SWN Production Company, LLC 17.00% 45/762 0.00% 748492\001 Carolyn M. Funk Carr, a widow SWN Production Company, LLC 17.00% 45/748 0.00% F7 3-B29K-13 748492\002 Hallie V. Funk Leach, a married woman, dealing herein with her separate property SWN Production Company, LLC 17.00% 45/755 0.00% 748492\003 Robert C. Funk, married man, dealing herein with this separate property SWN Production Company, LLC 17.00% 45/762 0.00% 748492\001 Carolyn M. Funk Carr, a widow SWN Production Company, LLC 17.00% 45/762 0.00% 748492\001 Carolyn M. Funk Carr, a widow SWN Production Company, LLC 17.00% 45/748 0.00% 748492\001 Carolyn M. Funk Carr, a widow SWN Production Company, LLC 17.00% 45/748 0.00% 748492\001 Carolyn M. Funk Carr, a widow SWN Production Company, LLC 17.00% 45/748 0.00% 748492\001 Carolyn M. Funk Carr, a widow SWN Production Company, LLC 17.00% 45/748 0.00% 748492\001 Carolyn M. Funk Carr, a widow SWN Production Company, LLC 17.00% 45/748 0.00% 748492\001 Carolyn M. Funk Carr, a widow SWN Production Company, LLC 17.00% 45/748 0.00% 748492\001 Carolyn M. Funk Carr, a widow SWN Production Company, LLC 17.00% 45/748 0.00% 748492\001 Carolyn M. Funk Carr, a widow SWN Production Company, LLC 17.00% 45/748 0.00% 748492\001 Carolyn M. Funk Carr, a widow SWN Production Company, LLC 17.00% 45/748 0.00% 748492\001 Carolyn M. Funk Carr, a widow SWN Production Company, LLC 17.00% 45/748 0.00% 748492\001 Carolyn M. Funk Carr, a widow SWN Production Company, LLC 17.00% 45/748 0.00% 748492\001 Carolyn M. Funk Carr, a widow SWN Production Company, LLC	64	3-B29J-70	748911\000		SWN Production Company, LLC	18.00%	50/145	0.00%
17.00% 45/755 0.00% 17.00% 45/755 0.00% 17.00% 45/755 0.00% 17.00% 45/755 0.00% 17.00% 45/755 0.00% 17.00% 45/762 0.00% 17.00%			748492\001	Carolyn M. Funk Carr, a widow	SWN Production Company, LLC	17.00%	45/748	0.00%
T48492\001 Carolyn M. Funk Carr, a widow SWN Production Company, LLC 17.00% 45/762 0.00% F7 3-B29K-13 748492\002 Hallie V. Funk Leach, a married woman, dealing herein with her separate property SWN Production Company, LLC 17.00% 45/755 0.00% Robert C. Funk, married man, dealing herein with this separate property SWN Production Company, LLC 17.00% 45/762 0.00% 748492\001 Carolyn M. Funk Carr, a widow SWN Production Company, LLC 17.00% 45/762 0.00% Hallie V. Funk Leach, a married woman, dealing SWN Production Company, LLC 17.00% 45/748 0.00% Hallie V. Funk Leach, a married woman, dealing SWN Production Company, LLC 17.00% 45/748 0.00% Hallie V. Funk Leach, a married woman, dealing SWN Production Company, LLC 17.00% 45/748 0.00%	/ G7	3-B29J-67	748492\002		SWN Production Company, LLC	17.00%	45/755	0.00%
F7 3-B29K-13 748492\002 Hallie V. Funk Leach, a married woman, dealing herein with her separate property SWN Production Company, LLC 17.00% 45/755 0.00% 748492\003 Robert C. Funk, married man, dealing herein with this separate property SWN Production Company, LLC 17.00% 45/762 0.00% 748492\001 Carolyn M. Funk Carr, a widow SWN Production Company, LLC 17.00% 45/748 0.00% Mallie V. Funk Leach, a married woman, dealing SWN Production Company, LLC 17.00% 45/748 0.00% Mallie V. Funk Leach, a married woman, dealing SWN Production Company, LLC 17.00% 45/748 0.00%			748492\003		SWN Production Company, LLC	17.00%	45/762	0.00%
748492\003 Robert C. Funk, married man, dealing herein with this separate property 748492\001 Carolyn M. Funk Carr, a widow SWN Production Company, LLC 17.00% 45/762 0.00% 748492\001 Funk Carr, a widow SWN Production Company, LLC 17.00% 45/748 0.00% 748492\001 Hallie V. Funk Leach, a married woman, dealing SWN Production Company, LLC 17.00% 45/748 0.00%	/		748492\001	Carolyn M. Funk Carr, a widow	SWN Production Company, LLC	17.00%	45/748	0.00%
748492\001 Carolyn M. Funk Carr, a widow SWN Production Company, LLC 17.00% 45/762 0.00% This separate property SWN Production Company, LLC 17.00% 45/762 0.00%	F7	3-B29K-13	748492\002		SWN Production Company, LLC	17.00%	45/755	0.00%
Hallie V. Funk Leach, a married woman, dealing SWN Production Company, LLC 17.00% 45/745 0.00%			748492\003		SWN Production Company, LLC	17.00%	45/762	0.00%
			748492\001	Carolyn M. Funk Carr, a widow	SWN Production Company, LLC	17.00%	45/748	0.00%
	/ 65	3-B29K-14	748492\002		SWN Production Company, LLC	17.00%	45/755	0.00%

Office of Oil and Gas

APR 1 1 2024

WV Department of Environmental Protection

EXHIBIT "A" DNR C BRK 606H

Brooke County, West Virginia

		748492\003	Robert C. Funk, married man, dealing herein with this separate property	SWN Production Company, LLC	17.00%	45/762	0.00%
		748492\001	Carolyn M. Funk Carr, a widow	SWN Production Company, LLC	17.00%	45/748	0.00%
1 66	3-B29K-15	748492\002	Hallie V. Funk Leach, a married woman, dealing herein with her separate property	SWN Production Company, LLC	17.00%	45/755	0.00%
		748492\003	Robert C. Funk, married man, dealing herein with this separate property	SWN Production Company, LLC	17.00%	45/762	0.00%
		747712\000	Karen Delatore and Louis Delatore, wife and husband	SWN Production Company, LLC	18.00%	39/590	0.00%
/		747739\000	David L. Ragan and Joyce A. Ragan, husband and wife	SWN Production Company, LLC	18.00%	39/596	0.00%
67	3-B29-13.1	748492\001	Carolyn M. Funk Carr, a widow	SWN Production Company, LLC	17.00%	45/748	0.00%
		748492\002	Hallie V. Funk Leach, a married woman, dealing herein with her separate property	SWN Production Company, LLC	17.00%	45/755	0.00%
		748492\003	Robert C. Funk, married man, dealing herein with this separate property	SWN Production Company, LLC	17.00%	45/762	0.00%
/ 68	3-B29-13	748492\001	David L. Ragan and Joyce A. Ragan, husband and wife	SWN Production Company, LLC	18.00%	39/596	0.00%
/ 69	3-B29-12	747946\000	Trustees of the First Presbyterian Church of Wellsburg	SWN Production Company, LLC	18.00%	41/764	0.00%
10	3-B29-16	747946\000	Trustees of the First Presbyterian Church of Wellsburg	SWN Production Company, LLC	18.00%	41/764	0.00%
/L4	3-B29-21	747946\000	Trustees of the First Presbyterian Church of Wellsburg	SWN Production Company, LLC	18.00%	41/764	0.00%
1/16	3-B29-15.1	747946\000	Trustees of the First Presbyterian Church of Wellsburg	SWN Production Company, LLC	18.00%	41/764	0.00%



Brooke County, West Virginia

71	Bealls Ridge Road	733069\000	West Virginia Department of Transportation, Division of Highways	Chesapeake Appalachia, L.L.C. SWN Production Company, LLC	15.00%	18/723 30/480	0.00%
/ 72	3-B29-20	747946\000	Trustees of the First Presbyterian Church of Wellsburg	SWN Production Company, LLC	18.00%	41/764	0.00%
/ 73	3-B29-19	747946\000	Trustees of the First Presbyterian Church of Wellsburg	SWN Production Company, LLC	18.00%	41/764	0.00%
74	3-B29-18	747946\000	Trustees of the First Presbyterian Church of Wellsburg	SWN Production Company, LLC	18.00%	41/764	0.00%
/ 75	3-B34-84	747946\000	Trustees of the First Presbyterian Church of Wellsburg	SWN Production Company, LLC	18.00%	41/764	0.00%
76	3-B34-83	747946\000	Trustees of the First Presbyterian Church of Wellsburg	SWN Production Company, LLC	18.00%	41/764	0.00%
/77	3-B34-81	747946\000	Trustees of the First Presbyterian Church of Wellsburg	SWN Production Company, LLC	18.00%	41/764	0.00%
/ 78	3-B34-79	747946\000	Trustees of the First Presbyterian Church of Wellsburg	SWN Production Company, LLC	18.00%	41/764	0.00%
79	3-B34-76	747946\000	Trustees of the First Presbyterian Church of Wellsburg	SWN Production Company, LLC	18.00%	41/764	0.00%
/ 80	3-B34-75	747946\000	Trustees of the First Presbyterian Church of Wellsburg	SWN Production Company, LLC	18.00%	41/764	0.00%
/81	3-B34-74	747946\000	Trustees of the First Presbyterian Church of Wellsburg	SWN Production Company, LLC	18.00%	41/764	0.00%
/ 82	3-B34-73	747946\000	Trustees of the First Presbyterian Church of Wellsburg	SWN Production Company, LLC	18.00%	41/764	0.00%
/ 83	3-B34-72	747946\000	Trustees of the First Presbyterian Church of Wellsburg	SWN Production Company, LLC	18.00%	41/764	0.00%
K6	3-B34-71	747946\000	Trustees of the First Presbyterian Church of Wellsburg	SWN Production Company, LLC	18.00%	41/764	0.00%
	A CONTRACTOR OF THE PARTY OF TH				The same of the sa		



Brooke County, West Virginia

/16	3-B34-70	747946\000	Trustees of the First Presbyterian Church of Wellsburg	SWN Production Company, LLC	18.00%	41/764	0.00%
/16	3-B34-69	747946\000	Trustees of the First Presbyterian Church of Wellsburg	SWN Production Company, LLC	18.00%	41/764	0.00%
/ 84	3-B34-78	785456\000	Ridgetop Appalachia, LLC, represented herein by Bradley J. Carpenter	SWN Production Company, LLC	18.00%	64/140	0.00%
/ 85	3-B34-67	783771\001	Beverly Sue Craft, AKA Beverly Cucarese, married, dealing in her separate property	SWN Production Company, LLC	18.00%	62/309	0.00%
		783771\002	Mary Louise Sheeran, a widow	SWN Production Company, LLC	18.00%	62/396	0.00%
1 86	3-B34-66	730172\000	Bowndree, Inc.	Range Resources – Appalachia, LLC Chesapeake Appalachia, L.L.C. SWN Production Company, LLC	15.00%	10/388 10/552 30/480	0.00%
∕B5	370-11-4	Pending	Ridgetop Appalachia, LLC	SWN Production Company, LLC	18.00%	202325154	0.00%
/ 87	3-B34-57	730087\000	Margaret H. Corbin, Widow	Great Lakes Energy Partners, L.L.C. Range Resources - Appalachia, LLC Chesapeake Appalachia, L.L.C. SWN Production Company, LLC	19.50%	9/499 20/733 10/552 30/480	0.00%
		Pending	John N. Mullins, Jr., Single	SWN Production Company, LLC	18.00%	202205064	0.00%
		Pending	Joyce R. Anders	SWN Production Company, LLC	18.00%	202320432	0.00%
		Pending	Norma Jean Rosenbaum Carico	SWN Production Company, LLC	18.00%	202402347	0.00%
		Pending	Diana Christian fka Dianna Dale	SWN Production Company, LLC	18.00%	202216179	0.00%

4700900343

Brooke County, West Virginia

Attached to and made a part of the State of West Virginia Oil and Gas Permit Form, WW-6A1, by SWN Production Company, LLC., Operator

		Pending	Sheri Cradic fka Sheri Hubbard	SWN Production Company, LLC	15.00%	202320430	0.00%
		Pending	Retha Marie Dale	SWN Production Company, LLC	18.00%	202216180	0.00%
		Pending	Ronald Dale	SWN Production Company, LLC	18.00%	202216182	0.00%
		Pending	Charles E. Gray	SWN Production Company, LLC	15.00%	202320436	0.00%
88	370-11-3.1	Pending	Jason Lee Gray	SWN Production Company, LLC	15.00%	202320434	0.00%
		Pending	Larry W. Gray	SWN Production Company, LLC	15.00%	202320437	0.00%
		Pending	Harvey H. Hubbard Jr.	SWN Production Company, LLC	15.00%	202320429	0.00%
		Pending	J.B. Kitts	SWN Production Company, LLC	18.00%	202402346	0.00%
		Pending	Debra Ann Marsh fka Debra Dale	SWN Production Company, LLC	18.00%	202216183	0.00%
		Pending	Walter Grayson McMurray	SWN Production Company, LLC	18.00%	202320435	0.00%
		Pending	Fannette Alice Prois fka Fannette Dale	SWN Production Company, LLC	18.00%	202216181	0.00%
		Pending	The Salvation Army	SWN Production Company, LLC	18.00%	202407670	0.00%
		Pending	Peggy Taylor fka Peggy Gray	SWN Production Company, LLC	18.00%	202320431	0.00%

RECEIVED
Office of Oil and Gas

MAY 0.6

WV Department of Environmental Protection

4700900343

SWN
Production Company

April 9, 2024

Mr. Charles Brewer WV DEP Office of Oil & Gas 601 57th St., SE Charleston, WV 25304 SWN Production Company, LLC 1300 Fort Pierpont Dr, Ste 201 Morgantown, WV 26508 Tel: 304 884 1610 Fax: 304 471 2497 www.swn.com



RE: SWN's proposed New Well: State of WV DNR C BRK 606H in Brooke County, West Virginia, Drilling under Cross Creek Road, Fowler Hill Road, Co HWY 27/11, Grandview Drive, Scenery Hill Road, Buckey Hill Road, Hideway Lane, Washington Pike, Ritchie Drive, Spruce Road, Pot Rock Road, Hawthorne Acres, WV-88, and Shangri-La Lane.

Dear Mr. Brewer:

SWN Production Company, LLC ("SWN") is applying for a drilling permit for the above referenced well. The State of West Virginia has raised some concern as to SWN's right to drill under Cross Creek Road, Fowler Hill Road, Co HWY 27/11, Grandview Drive, Scenery Hill Road, Buckey Hill Road, Hideway Lane, Washington Pike, Ritchie Drive, Spruce Road, Pot Rock Road, Hawthorne Acres, WV-88, and Shangri-La Lane. Please be advised that SWN has leased all mineral owners under said route as it relates to the above-referenced well and unit.

Thank you.

Sincerely,

Cooper Farish, CPL

Staff Landman

SWN Production Company, LLC

R2 NV+

WW-PN (11-18-2015)

Horizontal Natural Gas Well Work Permit Application Notice By Publication

Notice is hereby given:

Pursuant to West Virginia Code 22-6A-10(e) prior to filing an application for a permit for a horizontal well the applicant shall publish in the county in which the well is located or is proposed to be located a Class II legal advertisement.

shan puonsh in the	county in which the wen is	located of is	proposed to be	os neor			
Paper: Brooke Co	unty Review			Office of Oil and Gas			
				APR 11 2024 WV Department of commental Process of three acres or more of the comment of the com			
	pipelines, gathering lines and			c permit which disturbs three acres or more of two hundred ten thousand gallons of water in			
Applicant: SWN F	Applicant: SWN Production Company, LLC Well Number: State of WV DNR C BRK 606H						
Address: 1300 Fo	rt Pierpont Dr., Suite 201						
Morgantown, WV 2	26508						
Business Conducto	ed: Natural gas production	1.					
State:	West Virginia		County:	Brooke			
District:	Cross Creek		Quadrangle:	Steubenville East			
UTM Coc	ordinate NAD83 Northing:	4,461,403					
UTM coo	UTM coordinate NAD83 Easting:						

Coordinate Conversion:

Watershed: North Fork Cross Creek- Cross Creek

To convert the coordinates above into longitude and latitude, visit: http://tagis.dep.wv.gov/convert/llutm-conus.php

Electronic notification:

To receive an email when applications have been received or issued by the Office of Oil and Gas, visit http://www.dep.wv.gov/insidedep/Pages/DEPMailingLists.aspx to sign up.

Reviewing Applications:

Copies of the proposed permit application may be reviewed at the WV Department of Environmental Protection headquarters, located at 601 57th Street, SE Charleston, WV 25304 (304-926-0450). Full copies or scans of the proposed permit application will cost \$15, whether mailed or obtained at DEP headquarters. Copies may be requested by calling the office or by sending an email to <u>DEP.comments@wv.gov</u>.

Submitting Comments:

Comments may be submitted online at https://apps.dep.wv.gov/oog/comments/comments.cfm, or by letter to Permit Review, Office of Oil and Gas, 601 57th Street, SE Charleston, WV 25304. Please reference the county, well number, and operator when using this option.

Regardless of format for comment submissions, they must be received no later than thirty days after the permit application is received by the Office of Oil and Gas.

For information related to horizontal drilling visit: www.dep.wv.gov/oil-and-gas/pages/default.aspx

STATE OF WEST VIRGINIA DEPARTMENT OF ENVIRONMENTAL PROTECTION, OFFICE OF OIL AND GAS

	NOTICE CERTIFICATION					
Date of Notice Certification:			API No. 47- 009 - Operator's Well No. State of WV DNR C BRK 606H			
	•		POLICE CONTROL NOTICE CONTROL OF	History and the second state of		
Notice has b	neen given:		wen Pad N	lame: State of	WV DIR C BRK	
	e provisions in West Virginia Code § 22-6A, the O	nerator has pro	wided the rec	uired parties w	with the Notice Forms listed	
below for the	tract of land as follows:	perator has pro	vided the req	uned parties w	our the Notice Forms fisted	
State:	West Virginia		Easting:	539,288.623		
County:	009- Brooke	TM NAD 83	Northing:	4,461,402.535		
District:	Cross Creek Pt	ublic Road Acc		Putney Ridge Roa	ad	
Quadrangle:		enerally used fa		State of WV DNR		
Watershed:	North Fork Cross Creek- Cross Creek					
of giving the requirements Virginia Code	equired by subsections (b) and (c), section sixteen of surface owner notice of entry to survey pursuant of subsection (b), section sixteen of this article were \$22-6A-11(b), the applicant shall tender proof of have been completed by the applicant.	to subsection were waived in	(a), section to writing by	en of this artic	cle six-a; or (iii) the notice vner; and Pursuant to West	
that the Ope	West Virginia Code § 22-6A, the Operator has attacrator has properly served the required parties with teck ALL THAT APPLY		his Notice C	ertification	OOG OFFICE USE ONLY	
□ 1. NOT	CICE OF SEISMIC ACTIVITY OF NOTICE SEISMIC AC	NOT REQUIE			RECEIVED/ NOT REQUIRED	
■ 2. NO	TICE OF ENTRY FOR PLAT SURVEY or \Box NO	PLAT SURV	EY WAS CO	ONDUCTED	☐ RECEIVED	
■ 3. NO		ENOT REQUISENTRY FOR UCTED or			☐ RECEIVED/ NOT REQUIRED	
		EN WAIVER ASE ATTACH)		CE OWNER		
■ 4. NOT	TICE OF PLANNED OPERATION				☐ RECEIVED	

Required Attachments:

■ 5. PUBLIC NOTICE

■ 6. NOTICE OF APPLICATION

Environmental Protection The Operator shall attach to this Notice Certification Form all Notice Forms and Certifications of Notice that have been provided to the required parties and/or any associated written waivers. For the Public Notice, the operator shall attach a copy of the Class II Legal Advertisement with publication date verification or the associated Affidavit of Publication. The attached Notice Forms and Certifications of Notice shall serve as proof that the required parties have been noticed as required under West Virginia Code § 22-6A. Pursuant to West Virginia Code § 22-6A-11(b), the Certification of Notice to the person may be made by affidavit of personal service, the return receipt card or other postal receipt for certified mailing.

RECEIVED

RECEIVED

Certification of Notice is hereby given:

THEREFORE, I Brittany Woody , have read and understand the notice requirements within West Virginia Code § 22-6A. I certify that as required under West Virginia Code § 22-6A, I have served the attached copies of the Notice Forms, identified above, to the required parties through personal service, by registered mail or by any method of delivery that requires a receipt or signature confirmation. I certify under penalty of law that I have personally examined and am familiar with the information submitted in this Notice Certification and all attachments, and that based on my inquiry of those individuals immediately responsible for obtaining the information, I believe that the information is true, accurate and complete. I am aware that there are significant penalties for submitting false information, including the possibility of fine and imprisonment.

Well Operator: SWN Production Co., LLC

By:

Brittany Woody

Its:

Staff Regulatory Specialis

Telephone:

304-884-1610

Address:

1300 Fort Pierpont Dr., Suite 201

Morgantown, WV 26508 Facsimile:

304-884-1690

Email:

Brittany_Woody@swn.com

Official Seal
Notary Public, State Of West Virginia
Elizabeth Blankenship
Odd Strangen Plank 941 Simpson Run Road Weston WV 26452 My commission expires June 23, 2024 | .

Subscribed and sworn before me this

day of Marth 2024

My Commission Expires

Oil and Gas Privacy Notice:

The Office of Oil and Gas processes your personal information, such as name, address and telephone number, as part of our regulatory duties. Your personal information may be disclosed to other State agencies or third parties in the normal course of business or as needed to comply with statutory or regulatory requirements, including Freedom of Information Act requests. Our office will appropriately secure your personal information. If you have any questions about our use or your personal information, please contact DEP's Chief Privacy Officer at depprivacyofficer@wy.gov.

Environmental Protection

WW-6A (9-13) PINO. 47-009 0 0 3 4 3

OPERATOR WELL NO. State of WV DNR C BRK 606H

Well Pad Name: State of WV DNR C BRK

STATE OF WEST VIRGINIA DEPARTMENT OF ENVIRONMENTAL PROTECTION, OFFICE OF OIL AND GAS NOTICE OF APPLICATION

Notice Time Requirement: notice shall be provided no later than the filing date of permit application.							
Date of Notice: Ulb Date Permit Application Filed	d: Ytb						
	F APPROVAL FOR THE N OF AN IMPOUNDMENT OR PIT						
Delivery method pursuant to West Virginia Code § 22-6A-10(b)							
	METHOD OF DELIVERY THAT REQUIRES A RECEIPT OR SIGNATURE CONFIRMATION						
sediment control plan required by section seven of this article, the surface of the tract on which the well is or is proposed to be a poil and gas leasehold being developed by the proposed well we described in the erosion and sediment control plan submitted properator or lessee, in the event the tract of land on which the women coal seams; (4) The owners of record of the surface tract well work, if the surface tract is to be used for the placement, impoundment or pit as described in section nine of this article have a water well, spring or water supply source located within provide water for consumption by humans or domestic animal proposed well work activity is to take place. (c)(1) If more that subsection (b) of this section hold interests in the lands, the agreeords of the sheriff required to be maintained pursuant to seconds or this article to the contrary, notice to a lien holder	exceipt or signature confirmation, copies of the application, the erosion and and the well plat to each of the following persons: (1) The owners of record of the located; (2) The owners of record of the surface tract or tracts overlying the work, if the surface tract is to be used for roads or other land disturbance as pursuant to subsection (c), section seven of this article; (3) The coal owner, well proposed to be drilled is located [sic] is known to be underlain by one or to reacts overlying the oil and gas leasehold being developed by the proposed construction, enlargement, alteration, repair, removal or abandonment of any ex; (5) Any surface owner or water purveyor who is known to the applicant to in one thousand five hundred feet of the center of the well pad which is used to als; and (6) The operator of any natural gas storage field within which the in three tenants in common or other co-owners of interests described in applicant may serve the documents required upon the person described in the action eight, article one, chapter eleven-a of this code. (2) Notwithstanding any is not notice to a landowner, unless the lien holder is the landowner. W. Va. also provide the Well Site Safety Plan ("WSSP") to the surface owner and any esting as provided in section 15 of this rule.						
☐ Application Notice ☐ WSSP Notice ☐ E&S Plan N	Notice ☑ Well Plat Notice is hereby provided to: ☐ COAL OWNER OR LESSEE						
SURFACE OWNER(s) Name: West Virginia Division of Natural Resources Address: 324 4th Avenue South Charleston WV 25308	177						
Name:Address:	COAL OPERATOR Name:						
SURFACE OWNER(s) (Road and/or Other Disturbance)							
Name:Address:	☑ SURFACE OWNER OF WATER WELL AND/OR WATER PURVEYOR(s) Name: See Attachment 13A						
Name:Address:	Address:						
SURFACE OWNER(s) (Impoundments or Pits) Name:	☐ OPERATOR OF ANY NATURAL GAS STORAGE FIELD Name: Address:						
Address:	*Please attach additional forms if necessary						

WW-6A (8-13)

OPERATOR WELL NO. State of WV DNR C BRK 606H Well Pad Name: State of WV DNR C BRK

Notice is hereby given:

Pursuant to West Virginia Code § 22-6A-10(b), notice is hereby given that the undersigned well operator has applied for a permit for well work or for a certificate of approval for the construction of an impoundment or pit.

This Notice Shall Include:

Pursuant to W. Va. Code § 22-6A-10(b), this notice shall include: (1) copies of the application; (2) the erosion and sediment control plan required by section seven of this article; and (3) the well plat.

Pursuant to W. Va. Code § 22-6A-10(f), this notice shall include: (1) a statement of the time limits for filing written comments; (2) who may file written comments; (3) the name and address of the secretary for the purpose of filing the comments and obtaining additional information; and (4) a statement that the persons may request, at the time of submitting written comments, notice of the permit decision and a list of persons qualified to test water.

Pursuant to W. Va. Code R. § 35-8-5.7.a, the operator shall provide the Well Site Safety Plan to the surface owner and any water purveyor or surface owner subject to notice and water testing as provided in section 15 of this rule.

Pursuant to W. Va. Code R. § 35-8-15.2.c, this notice shall: (1) contain a statement of the surface owner's and water purveyor's right to request sampling and analysis; (2) advise the surface owner and water purveyor of the rebuttable presumption for contamination or deprivation of a fresh water source or supply; advise the surface owner and water purveyor that refusal to allow the operator to conduct a pre-drilling water well test constitutes a method to rebut the presumption of liability; (3) advise the surface owner and water purveyor of his or her independent right to sample and analyze any water supply at his or her own expense; advise the surface owner and water purveyor whether or not the operator will utilize an independent laboratory to analyze any sample; and (4) advise the surface owner and or water purveyor that he or she can obtain from the Chief a list of water testing laboratories in the subject area capable of and qualified to test water supplies in accordance with standard acceptable methods.

Additional information related to horizontal drilling may be obtained from the Secretary, at the WV Department of Environmental Protection headquarters, located at 601 57th Street, SE, Charleston, WV 25304 (304-926-0450) or by visiting www.dep.wv.gov/oiland-gas/pages/default.aspx. APR 1 1 2024

Well Location Restrictions

Pursuant to W. Va. Code § 22-6A-12, Wells may not be drilled within two hundred fifty feet measured horizontally from any existing water well or developed spring used for human or domestic animal consumption. The center of well pads may not be located within six hundred twenty-five feet of an occupied dwelling structure, or a building two thousand five hundred square feet or larger used to house or shelter dairy cattle or poultry husbandry. This limitation is applicable to those wells, developed springs, dwellings or agricultural buildings that existed on the date a notice to the surface owner of planned entry for surveying or staking as provided in section ten of this article or a notice of intent to drill a horizontal well as provided in subsection (b), section sixteen of this article was provided, whichever occurs first, and to any dwelling under construction prior to that date. This limitation may be waived by written consent of the surface owner transmitted to the department and recorded in the real property records maintained by the clerk of the county commission for the county in which such property is located. Furthermore, the well operator may be granted a variance by the secretary from these distance restrictions upon submission of a plan which identifies the sufficient measures, facilities or practices to be employed during well site construction, drilling and operations. The variance, if granted, shall include terms and conditions the department requires to ensure the safety and protection of affected persons and property. The terms and conditions may include insurance, bonding and indemnification, as well as technical requirements. (b) No well pad may be prepared or well drilled within one hundred feet measured horizontally from any perennial stream, natural or artificial lake, pond or reservoir, or a wetland, or within three hundred feet of a naturally reproducing trout stream. No well pad may be located within one thousand feet of a surface or ground water intake of a public water supply. The distance from the public water supply as identified by the department shall be measured as follows: (1) For a surface water intake on a lake or reservoir, the distance shall be measured from the boundary of the lake or reservoir. (2) For a surface water intake on a flowing stream, the distance shall be measured from a semicircular radius extending upstream of the surface water intake. (3) For a groundwater source, the distance shall be measured from the wellhead or spring. The department may, in its discretion, waive these distance restrictions upon submission of a plan identifying sufficient measures, facilities or practices to be employed during well site construction, drilling and operations to protect the waters of the state. A waiver, if granted, shall impose any permit conditions as the secretary considers necessary. (c) Notwithstanding the foregoing provisions of this section, nothing contained in this section prevents an operator from conducting the activities permitted or authorized by a Clean Water Act Section 404 permit or other approval from the United States Army Corps of Engineers within any waters of the state or within the restricted areas referenced in this section. (d) The well location restrictions set forth in this section shall not apply to any well on a multiple well pad if at least one of the wells was permitted prior to the effective date of this article. (e) The secretary shall, by December 31, 2012, report to the Legislature on the noise, light, dust and volatile organic compounds generated by the drilling of horizontal wells as they relate to the well location restrictions regarding occupied dwelling structures pursuant to this section. Upon a finding, if any, by the secretary that the well location restrictions regarding occupied dwelling structures are inadequate or otherwise require alteration to address the items

API 100/47 000 0 0 0 3 4 3
OPERATOR WELL NO. STATE OF MY DATE OF BRIK 606H

Well Pad Name: State of WV DNR C BRK

examined in the study required by this subsection, the secretary shall have the authority to propose for promulgation legislative rules establishing guidelines and procedures regarding reasonable levels of noise, light, dust and volatile organic compounds relating to drilling horizontal wells, including reasonable means of mitigating such factors, if necessary.

Water Well Testing:

Pursuant to West Virginia Code § 22-6A-10(d), notification shall be made, with respect to surface landowners identified in subsection (b) or water purveyors identified in subdivision (5), subsection (b) of this section, of the opportunity for testing their water well. The operator shall provide an analysis to such surface landowner or water purveyor at their request.

Water Testing Laboratories:

Pursuant to West Virginia Code § 22-6A-10(i), persons entitled to notice pursuant to subsection (b) of this section may contact the department to ascertain the names and locations of water testing laboratories in the subject area capable and qualified to test water supplies in accordance with standard accepted methods. In compiling that list of names the department shall consult with the state Bureau for Public Health and local health departments. A surface owner and water purveyor has an independent right to sample and analyze any water supply at his or her own expense. The laboratory utilized by the operator shall be approved by the agency as being certified and capable of performing sample analyses in accordance with this section.

Rebuttable Presumption for Contamination or Deprivation of a Fresh Water Source or Supply:

W. Va. Code § 22-6A-18 requires that (b) unless rebutted by one of the defenses established in subsection (c) of this section, in any action for contamination or deprivation of a fresh water source or supply within one thousand five hundred feet of the center of the well pad for horizontal well, there is a rebuttable presumption that the drilling and the oil or gas well or either was the proximate cause of the contamination or deprivation of the fresh water source or supply. (c) In order to rebut the presumption of liability established in subsection (b) of this section, the operator must prove by a preponderance of the evidence one of the following defenses: (1) The pollution existed prior to the drilling or alteration activity as determined by a predrilling or prealteration water well test. (2) The landowner or water purveyor refused to allow the operator access to the property to conduct a predrilling or prealteration water well test. (3) The water supply is not within one thousand five hundred feet of the well. (4) The pollution occurred more than six months after completion of drilling or alteration activities. (5) The pollution occurred as the result of some cause other than the drilling or alteration activity. (d) Any operator electing to preserve its defenses under subdivision (1), subsection (c) of this section shall retain the services of an independent certified laboratory to conduct the predrilling or prealteration water well test. A copy of the results of the test shall be submitted to the department and the surface owner or water purveyor in a manner prescribed by the secretary. (e) Any operator shall replace the water supply of an owner of interest in real property who obtains all or part of that owner's supply of water for domestic, agricultural, industrial or other legitimate use from an underground or surface source with a comparable water supply where the secretary determines that the water supply has been affected by contamination, diminution or interruption proximately caused by the oil or gas operation, unless waived in writing by that owner. (f) The secretary may order the operator conducting the oil or gas operation to: (1) Provide an emergency drinking water supply within twenty-four hours; (2) Provide temporary water supply within seventy-two hours; (3) Within thirty days begin activities to establish a permanent water supply or submit a proposal to the secretary outlining the measures and timetables to be used in establishing a permanent supply. The total time in providing a permanent water supply may not exceed two years. If the operator demonstrates that providing a permanent replacement water supply cannot be completed within two years, the secretary may extend the time frame on case-by-case basis; and (4) Pay all reasonable costs incurred by the real property owner in securing a water supply. (g) A person as described in subsection (b) of this section aggrieved under the provisions of subsections (b), (e) or (f) of this section may seek relief in court... (i) Notwithstanding the denial of the operator of responsibility for the damage to the real property owner's water supply or the status of any appeal on determination of liability for the damage to the real property owner's water supply, the operator may not discontinue providing the required water service until authorized to do so by the secretary or a court of competent jurisdiction.

Written Comment:

Pursuant to West Virginia Code § 22-6A-11(a), all persons described in subsection (b), section ten of this article may file written comments with the secretary as to the location or construction of the applicant's proposed well work within thirty days after the application is filed with the secretary. All persons described in West Virginia Code § 22-6A-10(b) may file written comments as to the APR 1 1 2024
Environment of location or construction of the applicant's proposed well work to the Secretary at:

Chief, Office of Oil and Gas Department of Environmental Protection 601 57th St. SE Charleston, WV 25304 (304) 926-0450

Such persons may request, at the time of submitting written comments, notice of the permit decision and a list of persons qualified to test water. NOTE: YOU ARE NOT REQUIRED TO FILE ANY COMMENT.

WW-6A (8-13) API NO. 747-0090 9 0 0 3 4 3
OPERATOR WELL NO. State of WV DNR C BRK 606H
Well Pad Name: State of WV DNR C BRK

Time Limits and Methods for Filing Comments.

The law requires these materials to be served on or before the date the operator files its Application. You have **THIRTY (30) DAYS** after the filing date to file your comments. Comments must be filed in person or received in the mail by the Chief's office by the time stated above. You may call the Chief's office to be sure of the date. Check with your postmaster to ensure adequate delivery time or to arrange special expedited handling. If you have been contacted by the well operator and you have signed a "voluntary statement of no objection" to the planned work described in these materials, then the permit may be issued at any time.

Pursuant to West Virginia Code § 22-6A-11(c)(2), Any objections of the affected coal operators and coal seam owners and lessees shall be addressed through the processes and procedures that exist under sections fifteen, seventeen and forty, article six of this chapter, as applicable and as incorporated into this article by section five of this article. The written comments filed by the parties entitled to notice under subdivisions (1), (2), (4), (5) and (6), subsection (b), section ten of this article shall be considered by the secretary in the permit issuance process, but the parties are not entitled to participate in the processes and proceedings that exist under sections fifteen, seventeen or forty, article six of this chapter, as applicable and as incorporated into this article by section five of this article.

Comment Requirements

Your comments must be in writing and include your name, address and telephone number, the well operator's name and well number and the approximate location of the proposed well site including district and county from the application. You may add other documents, such as sketches, maps or photographs to support your comments.

Disclaimer: All comments received will be placed on our web site http://www.dep.wv.gov/oil-and-gas/Horizontal-Permits/Pages/default.aspx and the applicant will automatically be forwarded an email notice that such comments have been submitted. The applicant will be expected to provide a response to comments submitted by any surface owner, water purveyor or natural gas storage operator noticed within the application.

Permit Denial or Condition

The Chief has the power to deny or condition a well work permit. Pursuant to West Virginia Code § 22-6A-8(d), the permit may not be issued or be conditioned, including conditions with respect to the location of the well and access roads prior to issuance if the director determines that:

- (1) The proposed well work will constitute a hazard to the safety of persons;
- (2) The plan for soil erosion and sediment control is not adequate or effective;
- (3) Damage would occur to publicly owned lands or resources; or
- (4) The proposed well work fails to protect fresh water sources or supplies.

A permit may also be denied under West Virginia Code § 22-6A-7(k), the secretary shall deny the issuance of a permit if the secretary determines that the applicant has committed a substantial violation of a previously issued permit for a horizontal well, including the applicable erosion and sediment control plan associated with the previously issued permit, or a substantial violation of one or more of the rules promulgated under this article, and in each instance has failed to abate or seek review of the violation within the time prescribed by the secretary pursuant to the provisions of subdivisions (1) and (2), subsection (a), section five of this article and the rules promulgated hereunder, which time may not be unreasonable.

Pursuant to West Virginia Code § 22-6A-10(g), any person entitled to submit written comments to the secretary pursuant to subsection (a), section eleven of this article, shall also be entitled to receive from the secretary a copy of the permit as issued or a copy of the order modifying or denying the permit if the person requests receipt of them as a part of the written comments submitted concerning the permit application. Such persons may request, at the time of submitting written comments, notice of the permit decision and a list of persons qualified to test water.



WW-6A (8-13)

API NO. 47-009

OPERATOR WELL NO. State of WV DNR C BRK 606H Well Pad Name: State of WV DNR C BRK

Notice is hereby given by:

Well Operator: SWN Production Co., LLC

Telephone: 304-884-1610

Email: Brittany_Woody@swn.com

Address: 1300 Fort Pierpont Dr., Suite 201

Morgantown, WV 26508

Facsimile: 304-884-1690

Oil and Gas Privacy Notice:

The Office of Oil and Gas processes your personal information, such as name, address and telephone number, as part of our regulatory duties. Your personal information may be disclosed to other State agencies or third parties in the normal course of business or as needed to comply with statutory or regulatory requirements, including Freedom of Information Act requests. Our office will appropriately secure your personal information. If you have any questions about our use or your personal information, please contact DEP's Chief Privacy Officer at depprivacyofficer@wv.gov.

Official Seal Notary Public, State Of West Virginia Elizabeth Blankenship 941 Simpson Run Road Weston WV 26452 My commission expires June 23, 2024 ту оснативний применений примене

4 day of March 2024. Subscribed and sworn before me this Notary Public

My Commission Expires

4700900343

DEPARTMENT OF ENVIRONMENTAL PROTECTION, OFFICE OF OIL AND GAS NOTICE OF ENTRY FOR PLAT SURVEY

STATE OF WEST VIRGINIA

Notice Time R	Requirement:	Notice shall be provi	ded at least S	EVEN (7) d	ays but no more th	an FORTY-FIVE (45) days prior to
Cittiy	Date of Notice: 10/30/2023 Date of Planned Entry: 11/6/2023						
Dute of Profile		Date of Flair	ned Entry: _	170/2023			
Delivery meth	od pursuant	to West Virginia Co	de § 22-6A-1	0a			
☐ PERSON.	AL 🔳	REGISTERED	□ METE	IOD OF DE	LIVERY THAT R	EQUIDED A	
SERVICE		MAIL			NATURE CONFI		
but no more that beneath such transporter of miner and Sediment C Secretary, whice enable the surfa	an forty-five deact that has file als underlying Control Manua ch statement shace owner to o	ays prior to such entred a declaration pursing such tract in the could and the statutes and hall include contact in btain copies from the	y to: (1) The suant to section nty tax record rules related aformation, in	nant to this a surface owner thirty-six, a ls. The notice to oil and ga	article. Such notice er of such tract; (2) article six, chapter ce shall include a st as exploration and t	or shall provide notice shall be provided at let to any owner or lesse twenty-two of this contatement that copies of production may be obtained on the Secretary's	east seven days e of coal seams le; and (3) any the state Erosion
Notice is hereb):		_			
SURFACE		/		COA	L OWNER OR LE	ESSEE	04.
Name: West Virgin		al Resources				vaggi Industries, INC.	
Address: 324 4th South Charleston, WA				Address:	401 Pennsylvania Ave		APRIL I
				Weirton, WV 26062			Sh. Ay
Address:		100		The state of the s			
riddress.				■ MINERAL OWNER(s)			Environmental prote
Name:				Name: Starvaggi Industries, INC.			
Address:				Address: Weirton, WV 26062 Weirton, WV 26062			
				*please attach additional forms if necessary			
				r	additional forms if no	eccasar y	
Notice is here	by given:						
Pursuant to Wes	st Virginia Co	de § 22-6A-10(a), no	tice is hereby	given that th	ne undersigned wel	l operator is planning	entry to conduct
a plat survey on	the tract of fa	nd as follows:					,
Service and the service and th	Vest Virginia				ude & Longitude:	4461365.21, 539282.70	
D	Brooke			ublic Road A	Access:	Putney Ridge Road	
_	cross Creek teubenville East			/atershed:	1.0	North Fork Cross Creek	
Quadrangic. 3	teuberiville East			enerally use	ed farm name:	State of WV DNR C	
Charleston, WV	25304 (304-9	retary, at the www De	f such docume	nvironmenta ents or addit	il Protection headquional information r	il and gas exploration uarters, located at 601 elated to horizontal dr	57th Street SE
NT - 4* * * *							
Notice is herel				W 60-10			
Well Operator:		ON COMPANY, LLC		Address:	1300 Fort Pierpont Dr.,	Suite 201	
Telephone:	304-884-1610				Morgantown, WV 26508	3	
Email:	_brittany_woody@s	swn.com		Facsimile:	304-884-1690		
Oil and Gas P	rivacy Notic						

Oil and Gas Privacy Notice:

The Office of Oil and Gas processes your personal information, such as name, address and telephone number, as part of our regulatory duties. Your personal information may be disclosed to other State agencies or third parties in the normal course of business or as needed to comply with statutory or regulatory requirements, including Freedom of Information Act requests. Our office will appropriately secure your personal information. If you have any questions about our use or your personal information, please contact DEP's Chief Privacy Officer at depprivacyofficer@wv.gov.

STATE OF WEST VIRGINIA STATE OF WEST VIRGINIA 4700900343 DEPARTMENT OF ENVIRONMENTAL PROTECTION, OFFICE OF OIL AND GAS **NOTICE OF INTENT TO DRILL**

Pursuant to W. Va. Code § 22-6A-16(b), the Notice of Intent to Drill is only required if the notice requirements of W. Va. Code § 22-6A-10(a) have NOT been met or if the Notice of Intent to Drill requirement has NOT been waived in writing by the surface owner.

Notice Time Date of Notice	Requirement: Notice shall be prov e: 03/05/2024	ided at least TEN (10) days prior to filing a te Permit Application Filed:	permit application.			
Delivery met	hod pursuant to West Virginia Co	ode § 22-6A-16(b)				
☐ HAND	CERTIFIED MAIL					
	DELIVERY RETURN RECEIPT REQUESTED					
drilling a hori of this subsection ma and if available	ted or hand delivery, give the surfa- zontal well: <i>Provided</i> , That notice tion as of the date the notice was pr y be waived in writing by the surfa- le, facsimile number and electronic	ten days prior to filing a permit application ce owner notice of its intent to enter upon to given pursuant to subsection (a), section to ovided to the surface owner: <i>Provided</i> , how ce owner. The notice, if required, shall inclimate address of the operator and the operator	the surface owner's land for the purpose of en of this article satisfies the requirements wever, That the notice requirements of this lude the name, address, telephone number			
	reby provided to the SURFAC					
	ginia Division of Natural Resources	Name:				
Address: 324 4 South Charleston,		Address:				
the surface ow State: County: District: Quadrangle: Watershed: This Notice	rner's land for the purpose of drillin WV Brooke Cross Creek Steubenville East, WV North Fork Cross Creek Shall Include:	notice is hereby given that the undersigned g a horizontal well on the tract of land as for the trace of land as for the	bllows: 539,288.623 4,461,402.535 Norfolk Cross Creek Run State of WV DNR			
Pursuant to V	/est Virginia Code § 22-6A-16(b)	, this notice shall include the name, addr	ess, telephone number, and if available,			
related to hori	zontal drilling may be obtained for	f the operator and the operator's authorize	ed representative. Additional information			
located at 601	57 th Street, SE, Charleston, WV 25	om the Secretary, at the WV Department of 304 (304-926-0450) or by visiting				

The Office of Oil and Gas processes your personal information, such as name, address and telephone number, as part of our regulatory duties. Your personal information may be disclosed to other State agencies or third parties in the normal course of business or as needed to comply with statutory or regulatory requirements, including Freedom of Information Act requests. Our office will appropriately secure your personal information. If you have any questions about our use or your personal information, please contact DEP's Chief Privacy Officer at depprivacyofficer@wv.gov.

WW-6A5 (1/12)

Operator Well No. WY DNR C BRK 606H

STATE OF WEST VIRGINIA DEPARTMENT OF ENVIRONMENTAL PROTECTION, OFFICE OF OIL AND GAS NOTICE OF PLANNED OPERATION

Date of Notice:	equirement: notice shall be provided no later Output Date Permit Applica	than the filing tion Filed:	date of permit	application.		
Delivery metho	od pursuant to West Virginia Code § 22-6A	-16(c)				
	ED MAIL HAN RECEIPT REQUESTED DEL	ND IVERY				
Pursuant to W. Va. Code § 22-6A-16(c), no later than the date for filing the permit application, an operator shall, by certified mail return receipt requested or hand delivery, give the surface owner whose land will be used for the drilling of a horizontal well notice of the planned operation. The notice required by this subsection shall include: (1) A copy of this code section; (2) The information required to be provided by subsection (b), section ten of this article to a surface owner whose land will be used in conjunction with the drilling of a horizontal well; and (3) A proposed surface use and compensation agreement containing an offer of compensation for damages to the surface affected by oil and gas operations to the extent the damages are compensable under article six-b of this chapter. (d) The notices required by this section shall be given to the surface owner at the address listed in the records of the sheriff at the time of notice.						
(at the address l Name: West Virgini	Notice is hereby provided to the SURFACE OWNER(s) (at the address listed in the records of the sheriff at the time of notice): Name: West Virginia Division of Natural Resources Address: 324 4th Avenue Address: 4ddress: 4ddress:					
operation on the State: County: B District: C Quadrangle: S	y given: st Virginia Code § 22-6A-16(c), notice is here e surface owner's land for the purpose of drill vv strooke Cross Creek Steubenville East, WV lorth Fork Cross Creek	ing a horizonta UTM NAD 8 Public Road	al well on the tra Easting: Northing:	well operator has developed a planned ct of land as follows: 539,288.623 4,461,402.535 Norfolk Cross Creek Run State of WV DNR		
This Notice Shall Include: Pursuant to West Virginia Code § 22-6A-16(c), this notice shall include: (1)A copy of this code section; (2) The information required to be provided by W. Va. Code § 22-6A-10(b) to a surface owner whose land will be used in conjunction with the drilling of a horizontal well; and (3) A proposed surface use and compensation agreement containing an offer of compensation for damages to the surface affected by oil and gas operations to the extent the damages are compensable under article six-b of this chapter. Additional information related to horizontal drilling may be obtained from the Secretary, at the WV Department of Environmental Protection headquarters, located at 601 57 th Street, SE, Charleston, WV 25304 (304-926-0450) or by visiting www.dep.wv.gov/oil-and-gas/pages/default.aspx .						
Well Operator:	SWN Production Company, LLC	Address:	1300 Fort Pierpont D	r., Suite 201		
Telephone:	304-231-8329			Morgantown, WV 26508		
Email:	reid_croft@swn.com	Facsimile:	P			
Oil and Gas Pr	ivacy Notice:					

The Office of Oil and Gas processes your personal information, such as name, address and telephone number, as part of our regulatory duties. Your personal information may be disclosed to other State agencies or third parties in the normal course of business or as needed to comply with statutory or regulatory requirements, including Freedom of Information Act requests. Our office will appropriately secure your personal information. If you have any questions about our use or your personal information, please contact Office of Oil and Gas DEP's Chief Privacy Officer at depprivacyofficer@wv.gov.

> APR 1 1 2024 WV Department of Environmental Protection



WEST VIRGINIA DEPARTMENT OF TRANSPORTATION

Division of Highways

Office of the District Engineer/Manager
District Four

Post Office Box 4220 · Ciarksburg, West Virginia 26302 · (304) 842-1500

Alanna J. Keller, P.E. Deputy Secretary of Transportation Deputy Commissioner of Highways

February 27, 2024

Jimmy Wriston, P. E. Secretary of Transportation Commissioner of Highways

James A. Martin, Chief Office of Oil and Gas Department of Environmental Protection 601 57th Street, SE Charleston, WV 25304

Subject: DOH Permit for the WV DNR C Well Pad, Brooke County BRK 606H Well Site

Dear Mr. Martin,

This well site will be accessed from a DOH permit #06-2017-0591 which has been issued to SWN Production Company, LLC for access to the State Road for a well site located off Brooke County Route 7/3 SLS MP 0.49.

This operator is in compliance with §22-6A-20 of the WV Code. Operator has signed a STATEWIDE OIL AND GAS ROAD MAINTENANCE BONDING AGREEMENT and provided the required Bond. This operator is currently in compliance with the DOH OIL AND GAS POLICY dated March 6, 2023. This letter is valid for permitting purposes for one year from the date of this letter.

Very Truly Yours,

Stephen G. Johnson, P.E.

Director of Operations

Cc:

Brittany Woody SWN Production Company, LLC

OM, D-6

PHC

Attachment VI Frac Additives

Product Name	Product Use	Chemical Name	CAS Number
HCL	Solvent	Hydrochloric Acid	7647-01-0
		Water	7732-18-5
FSTI-CI-02	Corrosion Inhibitor	2-Butoxyethanol	111-76-2
		Ethylene glycol	107-21-1
		N,N-Dimethylformamide	68-12-2
		benzyl chloridequaternized	72480-70-7
		Cinnamaldehyde	104-55-2
		Isopropyl alcohol	67-63-0
		Poly(oxy-1,2-ethanediyl), .alpha(nonylphenyl)omegahydroxy-	9016-45-9
		1-Decanol	112-30-1
		1-Octanol	111-87-5
		Triethyl phosphate	78-40-0
Ferriplex 80	Iron Control	Sodium Erythorbate	6381-77-7
Tolicide 4Frac	Biocide	Tetrakis(Hydroxymethyl) Phosphonium Sulfate	55566-30-8
	Diocide	Quaternary ammonium compounds	
		Ethanol	68424-85-1
			64-17-5
Plexslick 930	Friction Reducer	Water	7732-18-5
I JEVZIICK 330,	riiction keducer	Hydrotreated Petroleum Distillate	64742-47-8
		Water	7732-18-5
		copolymer of 2-propenamide	69418-26-4
		Oleic Acid Diethanolamide	93-83-4
		Alcohol Ethoxylate Surfactants	68551-12-2
		Ammonium Chloride	12125-02-9
Dii CCCNNA	6 1 1 1 1 1 1 1 1 1 1 1 1 1 1 1 1 1 1 1	Sodium Chloride	7647-14-5
Plexaid 655NM	Scale Inhibitor	ORGANIC PHOSPHONIC ACIDS SALTS	15827-60-8
		Water	7732-18-5
Plexslick V996	Friction Reducer	Hydrotreated Petroleum Distillate	64742-47-8
		Water .	7732-18-5
		copolymer of 2-propenamide	69418-26-4
		Alcohol Ethoxylate Surfactants	68551-12-2
		Sodium Chloride	7647-14-5
Plexaid 655WG	Scale Inhibitor	ORGANIC PHOSPHONIC ACIDS SALTS	15827-60-8
		Water	7732-18-5
		Glycerin	67-56-1
Clearal 270	Biocide	Glutaraldehyde	111-30-8
		Didecyldimethylammonium Chloride	7173-51-5
		Quaternary Ammonium compounds, Benzyl-C12-C16-alkyldimethyl, Chlorides	68424-85-1
* 1		Ethanol	64-17-5
		Ethanol Water Ethylene glycol CHEMSTREAM-Polymer-10001 CHEMSTREAM-Polymer-10002 APR APR	7732-18-5
StimSTREAM SC 398 CW	Scale Inhibitor	Ethylene glycol	107-21-1
		CHEMSTREAM-Polymer-10001 App Gas	CHEMSTREAM-Polymer-10001
		CHEMSTREAM-Polymer-10001 CHEMSTREAM-Polymer-10002 Water Chemstream-Alkane-00001 Chemstream-Alkane-00001	CHEMSTREAM-Polymer-10002
		CHEMSTREAM-Polymer-10002 Water Chemstream-Alkane-00001 Chemstream-Polymer-00001 Ethoxylated alcohols (C12-16)	7732-18-5
StimSTREAM FR 9800	Friction Reducer	Chemstream-Alkane-00001	Chemstream-Alkane-00001
1		Chemstream-Polymer-00001	Chemstream-Polymer-00001
		Ethoxylated alcohols (C12-16)	68551-12-2
		Water	7732-18-5
StimSTREAM FR 2800	Friction Reducer	Distillates (petroleum), hydrotreated light	64742-47-8
		Alcohols, C11-14-iso, C13-rich, ethoxylated	
		Water	78330-21-9
StimSTDEAM ED 0725	Eriction Doduces		7732-18-5
StimSTREAM FR 9725	Friction Reducer	Distillates (petroleum), hydrotreated light	64742-47-8
		Ammonium Chloride	12125-02-9
4		Water	7732-18-5
StimSTREAM SC 398 C	Scale Inhibitor	CHEMSTREAM-Polymer-10001	CHEMSTREAM-Polymer-10001
		CHEMSTREAM-Polymer-10002	CHEMSTREAM-Polymer-10002
		Water	7732-18-5

ODED A TOP.	SWN Production Co., LLC	WELL NO: State of WV DNR C BRK 606H
	State of WV DNR C BRK	
		_ SIGNATURE: BILLIAMY MODY
REVIEWED B	3Y:	_ SIGNATORE. I JULIU TO THE
	WELL RESTRICTION	ONS CHECKLIST
	HORIZONTA	The state of the s
Well Restri	ctions	*Pad Built 8/14/20
	At Least 100 Feet from Pad and LOD (Perennial Stream, Lake, Pond, Reservo	including any E&S Control Feature) to any ir or Wetland; OR
	DEP Waiver and Permit Conditi	ons
	At Least 300 Feet from Pad and LOD (Naturally Producing Trout Stream; OR	including any E&S Control Feature) to any
	DEP Waiver and Permit Condit	ions Environ Use I 202
	At Least 1000 Feet from Pad and LOD Groundwater Intake or Public Water S	(including any E&S Control Feature) to any upply; OR
	DEP Waiver and Permit Condi	tions
\checkmark	At Least 250 Feet from an Existing Ward Drilled; OR	ater Well or Developed Spring to Well Being
	Surface Owner Waiver and Re	corded with County Clerk, OR
	DEP Variance and Permit Con	ditions
	At Least 625 Feet from an Occupied I	Owelling Structure to Center of the Pad; OR
	Surface Owner Waiver and Re	corded with County Clerk, OR
	DEP Variance and Permit Con	aditions
	At Least 625 Feet from Agricultural F of the Pad; OR	Buildings Larger than 2500 Square Feet to the Center
	Surface Owner Waiver and Re	ecorded with County Clerk, OR
	DEP Variance and Permit Con	nditions

