

west virginia department of environmental protection

Office of Oil and Gas 601 57<sup>th</sup> Street, S.E. Charleston, WV 25304 (304) 926-0450 fax: (304) 926-0452

Harold D. Ward, Cabinet Secretary www.dep.wv.gov

Tuesday, October 12, 2021 WELL WORK PLUGGING PERMIT Vertical Plugging

DIVERSIFIED PRODUCTION LLC 101 MCQUISTON DRIVE JACKSON CENTER, PA 16133

Re: Permit approval for 1599 47-017-02409-00-00

This well work permit is evidence of permission granted to perform the specified well work at the location described on the attached pages and located on the attached plat, subject to the provisions of Chapter 22 of the West Virginia Code of 1931, as amended, and all rules and regulations promulgated thereunder, and to any additional specific conditions and provisions outlined in the pages attached hereto. Notification shall be given by the operator to the Oil and Gas Inspector at least 24 hours prior to the construction of roads, locations, and/or pits for any permitted work. In addition, the well operator shall notify the same inspector 24 hours before any actual well work is commenced and prior to running and cementing casing. Spills or emergency discharges must be promptly reported by the operator to 1-800-642-3074 and to the Oil and Gas Inspector.

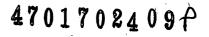
Upon completion of the plugging well work, the above named operator will reclaim the site according to the provisions of WV Code 22-6-30. Please be advised that form WR-38, Affidavit of Plugging and Filling Well, is to be submitted to this office within 90 days of completion of permitted well work, as should form WR-34 Discharge Monitoring Report within 30 days of discharge of pits, if applicable. Failure to abide by all statutory and regulatory provisions governing all duties and operations hereunder may result in suspension or revocation of this permit and, in addition, may result in civil and/or criminal penalties being imposed upon the operators.

Per 35 CSR 4-5.2.g this permit will expire in two (2) years from the issue date unless permitted well work is commenced. If there are any questions, please feel free to contact me at (304) 926-0450.

James A. Martin Chief

Operator's Well Number: 1599 Farm Name: WILLIAMS, J. T. U.S. WELL NUMBER: 47-017-02409-00-00 Vertical Plugging Date Issued: 10/12/2021

Promoting a healthy environment.



## **PERMIT CONDITIONS**

West Virginia Code § 22-6-11 allows the Office of Oil and Gas to place specific conditions upon this permit. Permit conditions have the same effect as law. Failure to adhere to the specified permit conditions may result in enforcement action.

#### **CONDITIONS**

- 1. All pits must be lined with a minimum of 20 mil thickness synthetic liner.
- 2. In the event of an accident or explosion causing loss of life or serious personal injury in or about the well or while working on the well, the well operator or its contractor shall give notice, stating the particulars of the accident or explosion, to the oil and gas inspector and the Chief within twenty-four (24) hours.
- 3. Well work activities shall not constitute a hazard to the safety of persons.

	470170240
	1) Date September 20 , 2021
7-4B	2)Operator's
ev. 2/01	Well No. 1599
	3) API Well No. <u>47-017</u> - 02409
	ATE OF WEST VIRGINIA
	OF ENVIRONMENTAL PROTECTION
OF	FICE OF OIL AND GAS
APPLICATION FO	OR A PERMIT TO PLUG AND ABANDON
	( these dispersion /
Well Type: Oil / Gas X	/ Liquid injection/ Waste disposal/
4) Well Type: Oil/ Gas X/ (If "Gas, Production X	_/ Liquid injection/ Waste disposal/ or Underground storage) Deep/ ShallowX
(If "Gas, Production X	or Underground storage) Deep/ Shallow A
(If "Gas, Production X 5) Location: Elevation 921ft	or Underground storage) Deep/ Shallow x
(If "Gas, Production X	or Underground storage) Deep/ Shallow A
(If "Gas, Production <u>X</u> 5) Location: Elevation <u>921ft</u> District <u>Grant</u>	or Underground storage Deep/ Shallow x Watershed Isarel Fork County Doddridge Quadrangle Smithburg
(If "Gas, Production X 5) Location: Elevation 921ft District Grant 6) Well Operator Diversified Production	or Underground storage) Deep/ Shallow x Watershed Isarel Fork County Doddridge Quadrangle Smithburg on, LLC 7) Designated Agent Jeff Mast
(If "Gas, Production <u>X</u> 5) Location: Elevation <u>921ft</u> District <u>Grant</u>	or Underground storage Deep7 Shallow x Watershed Isarel Fork County Doddridge Quadrangle Smithburg on, LLC 7) Designated Agent Jeff Mast Address 31 Hickory Drive
(If "Gas, Production X 5) Location: Elevation 921ft District Grant 6) Well Operator Diversified Production	or Underground storage Deep / Shallow X Watershed Isarel Fork County Doddridge Quadrangle Smithburg on, LLC 7) Designated Agent Jeff Mast Address 31 Hickory Drive
<ul> <li>(If "Gas, Production X</li> <li>5) Location: Elevation <u>921 ft</u> District <u>Grant</u></li> <li>6) Well Operator Address <u>Diversified Production</u> <u>414 Summers Street</u> <u>Charleston, WV 253</u></li> </ul>	or Underground storage Deep / Shallow x Watershed Isarel Fork County Doddridge Quadrangle Smithburg on, LLC 7) Designated Agent Jeff Mast Address 31 Hickory Drive Barboursville, WV 25504
<ul> <li>(If "Gas, Production X</li> <li>5) Location: Elevation 921 ft District Grant</li> <li>6) Well Operator Diversified Production Address 414 Summers Street Charleston, WV 253</li> <li>8) Oil and Gas Inspector to be not</li> </ul>	or Underground storage Deep / Shallow x Watershed Isarel Fork County Doddridge Quadrangle Smithburg on, LLC 7) Designated Agent Jeff Mast Address 31 Hickory Drive Barboursville, WV 25504 9) Plugging Contractor Diversified Production LLC (In-House Rip)
<ul> <li>(If "Gas, Production X</li> <li>5) Location: Elevation 921 ft District Grant</li> <li>6) Well Operator Address Diversified Production 414 Summers Street Charleston, WV 253</li> <li>8) Oil and Gas Inspector to be not Name Sam Ward</li> </ul>	or Underground storage Deep / Shallow X Watershed Isarel Fork County Doddridge Quadrangle Smithburg on, LLC 7) Designated Agent Jeff Mast Address 31 Hickory Drive Barboursville, WV 25504 Sol 9) Plugging Contractor Name Diversified Production, LLC (In-House Rig)
<ul> <li>(If "Gas, Production X</li> <li>5) Location: Elevation <u>921 ft</u> District <u>Grant</u></li> <li>6) Well Operator Address <u>Diversified Production</u> 414 Summers Street <u>Charleston, WV 253</u></li> <li>8) Oil and Gas Inspector to be not Operation</li> </ul>	or Underground storage Deep / Shallow x Watershed Isarel Fork County Doddridge Quadrangle Smithburg on, LLC 7) Designated Agent Jeff Mast Address 31 Hickory Drive Barboursville, WV 25504 9) Plugging Contractor Diversified Production LLC (In-House Rip)

10) Work Order: The work order for the manner of plugging this well is as follows:

See Attached

Notification must be given to the district oil and gas inspector 24 hours before permitted work can commence.

1 Puncit? Date 9/22/2021

10/15/2021

Work order approved by inspector

#### **PLUGGING PROGNOSIS**

API# 47-017-02409 West Virginia, Doddridge County 39.3285653993696, -80.6974623227091 Nearest ER: Stonewall Jackson Memorial Hospital, 230 Hospital Plaza, Weston, WV 26452

Casing Schedule

8 1/4" csg @ 1199' 6 5/8" csg @ 1786' 5 3/16" csg @ 1810' TD @ 1966'

Completion:

Shot

Fresh Water: None recorded Salt Water: 1180' Gas Shows: Injun 1936'-1944' Oil Show: None Recorded Coal: 414' Elevation: 921'

- 1. Notify Inspector Sam Ward @ 304-389-7583, 48 hours prior to commencing operations.
- 2. Check and record pressures on csg.
- 3. Check TD w/ wireline.
- TIH w/ tbg to 1944'. Kill well as needed with 6% bentonite gel. Pump 108' C1A cement plug from 1944'-1836' (Injun gas show). Tag cement and top off as needed. TOOH LD tbg.
- 5. Free point 5 3/16" csg. Cut and TOOH. Set 100' C1A cement plug across csg cut. 50' in/out of cut. Do not omlt any plugs listed below. Perforate as needed.
- 6. TIH w/ tbg to 1836'. Pump 100' C1A cement plug from 1836'-1736' (6 5/8" csg st).
- 7. TOOH w/ tbg to 1736'. Pump 6% bentonite gel from 1736'-1249'. TOOH LD tbg.
- 8. Free point 6 5/8" csg. Cut and TOOH. Set 100' C1A cement plug across csg cut. 50' in/out of cut. Do not omit any plugs listed below. Perforate as needed.
- 9. TIH w/ tbg to 1249'. Pump 119' C1A cement plug from 1249'-1130' (8 %" csg st and salt water).
- 10. TOOH w/ tbg to 1130'. Pump 6% bentonite gel from 1130'-921'. TOOH LD tbg.
- 11. Free point 8 1/4" csg. Cut and TOOH. Set 100' C1A cement plug across csg cut. 50' in/out of cut. Do not omit any plugs listed below. Perforate as needed.
- 12. TIH w/ tbg to 921'. Pump 100' C1A cement plug from 921'-821' (elevation).
- 13. TOOH w/ tbg to 821'. Pump 6% bentonite gel from 821'-464'.
- 14. TOOH w/ tbg 464'. Pump 100' C1A cement plug from 464'-364' (Coal).
- 15. TOOH w/ tbg to 364'. Pump 6% bentonite gel from 364'-100'.
- 16. TOOH w/ tbg to 100'. Pump 100' C1A cement plug from 100'-0' (Surface). TOOH LD tbg.
- 17. Erect monument with API#, date plugged, and company name.
- 18. Reclaim location and road to WV-DEP specifications.

5)w 9(27/202(

47017	024	090
-------	-----	-----



MAR 3 1 1970

ROBINE

**CENTER POINT** 

- -

form OG-10

Quadrangle.

Permit No.

DEPARTMENT OF MINES OLL & GAS DIVIDIO Potary STATE OF WEST VIRGINIA OF Spudder OIL AND GAS WELLS DIVISION

WELL RECORD

Cable Tools XOXX Storage

Gas

10/15/2021

Oil or Gas Well...

				(KIND)
Company Consolidated Gas Supply Corporation Clarksburg, W. Va.	Casing and Tubing	Used in Drilling	Left in Well	Packers
Farm J. T. Williams Acres 16	Size			
Location (waters)	16	ļ		Kind of Packer
Well No. 1599 Elev. 921 *	13			
District Grant, County Doddridge	10	98	• None	Size of
The surface of tract is owned in fee by	814	1199	1199	ŀ ·
		1786	1786	Depth set
Mineral rights are owned by		1810	1810	
Mineral ngnts are owned by				
Drilling commenced 2-23-10				Perf. top
Drilling completed <u>3-30-10</u>	2	1931	None	Perf. bottom
Date Shot 2-6-11 From INJUN To				Perf. top
With 12 Qts.				Perf. bottom
Open Flow /10ths Water in Inch		cementing reco	rd. No cer	
/10ths Merc. inInch		ENTED	SIZB	No. FiDate
Volume Old well exhausted - Will Frac Cn. Ft.				
Rock Pressure Not taken ibs. bra		•		
Oil None bbis., 1st 24 hrs.	COAT WAS F	NOUNTER	D AT 414	FEET 24 INCHES
WELL ACIDIZED (DETAILS) NO				FEET INCHES
	FEI			
		51IP		

WELL FRACTURED (DETAILS) Preparing to frac

ROCK PRESSUR				HOURS	1901		
Fresh WaterNo Producing Sand	injun	Will frac t	o increase				
		Hard or					1
Formation	Color	Soft	Тор	Bottom	Oll, Gas or Water	Depth	Remarka
Pittsburgh (	oal		կ1կ	416			ļ
Dunkard Sand			830	1015		77.901	0.34
Salt Sand Maxton Sand	•	·	1175 1560	1421 1602	Water	3180°	Salt
Injun Sami		. ~	1816	1946	Gas	<b>1936'-</b> 1	թեր
Total Depth				1966'			
togar pebou				1900.			
•					· .		
RECEIVED ice of Oil and C	18 <b>3</b>						
SEP <b>2 8,202</b>	1						
•••	ł					•	:
V Department onmental Prote	of ection	• •			Consolidated		Corporati
				1	Clarksburg,		

### 47017024091

02409

WW-4A Revised 6-07

1)	Date:	September 20, 2021	
2)	Operator'	's Well Number	
	1599		

017

3) API Well No.: 47 -

#### STATE OF WEST VIRGINIA DEPARTMENT OF ENVIRONMENTAL PROTECTION, OFFICE OF OIL AND GAS NOTICE OF APPLICATION TO PLUG AND ABANDON A WELL

4)	Surface Ow	ner(s) to be served:	5) (a) Coal Operator		
	(a) Name	Edward L. Snyder	Name	None	
	Address	627 New Valley Road	Address		
		Marysville, PA 17053			
	(b) Name		(b) Coal Owr	ner(s) with Declaration	
	Address		Name	Arthur Havenner	
			Address	1317 Tulare Drive	
				Davis, CA 95616	
	(c) Name		Name		
	Address		Address		
G) ]	Inspector	Sam Ward	(c) Coal Less	ee with Declaration	
	Address	P.O. Box 2327	Name	No Declaration	
		Buckhannon, WV 25201	Address		
	Telephone	304-389-7583			

TO THE PERSONS NAMED ABOVE: You should have received this Form and the following documents:

(1) The application to Plug and Abandon a Well on Form WW-4B, which sets out the parties involved in the work and describes the well its and the plugging work order; and

(2) The plat (surveyor's map) showing the well location on Form WW-6.

The reason you received these documents is that you have rights regarding the application which are summarized in the instructions on the reverses side. However, you are not required to take any action at all.

Take notice that under Chapter 22-6 of the West Virginia Code, the undersigned well operator proposes to file or has filed this Notice and Application and accompanying documents for a permit to plug and abandon a well with the Chief of the Office of Oil and Gas, West Virginia Department of Environmental Protection, with respect to the well at the location described on the attached Application and depicted on the attached Form WW-6. Copies of this Notice, the Application, and the plat have been mailed by registered or certified mail or delivered by hand to the person(s) named above (or by publication in certain circumstances) on or before the day of mailing or delivery to the Chief.

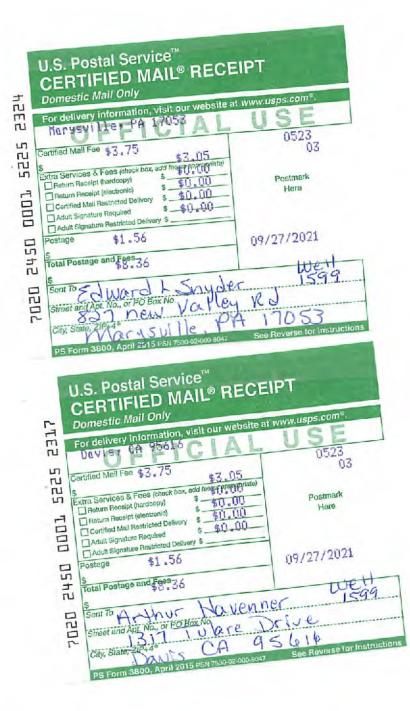
	OFFICIAL SEAL NOTARY PUBLIC STATE OF WEST VIRGINIA Phyllis A. Copley	Well Operator By: Its:	Diversified Production, LLC Jeff Mast Director Production	
	144 Willard Circle Hurricane, WV 25528	Address	414 Summers Street	
My C	Commission Explose September 16, 26	23	Charleston, WV 25301	
		"" "l'elephone	304-543-6988	
Subservibed	and sworn before me t	his )7th de	ay of September, 2021	RECEIVED Office of Oil and Gas
	700	nosine cper	hy Notary Public	SEP 2 8 2021
My Commi	ssion Expires Septemb	ar 16, 2023	0	· · · · · · · · · · · · · · · · · · ·
Oil and Gas	Privacy Notice			WV Department of Environmental Protection

**Oil and Gas Privacy Notice** 

The Office of Oil and Gas processes your personal information, such as name, address and phone number, as a part of our regulatory duties. Your personal information may be disclosed to other State agencies or third parties in the normal course of business or as needed to comply with statutory or regulatory requirements, including Freedom of Information Act requests. Our office will appropriately secure your personal information. If you have any questions about our use of your personal information, please contact DEP's Chief Privacy Officer at <u>depprivacyoffier@wv.gov</u>.

10/15/2021

4701702409P Well: 1599 47-017-02409



Office of Oil and Gas SEP 28,2021

WV Department of Environmental Protection

10/15/2021

# 47017024090

WW-9	A PI Number 47 - 017 - 02409
(5/16)	API Number $47 - 017$ $02409$ Operator's Well No. 1599
DEPARTMENT OF	TE OF WEST VIRGINIA OF ENVIRONMENTAL PROTECTION FICE OF OIL AND GAS 8 DISPOSAL & RECLAMATION PLAN
Operator Name Diversified Production, LLC	OP Code 494524121
Watershed (HUC 10) Isarel Fork	Quadrangle Smithburg
Do you anticipate using more than 5,000 bbls of water Will a pit be used? Yes No	to complete the proposed well work? Yes No
If so, please describe anticipated pit waste:	Produced fluid and cement returns
Will a synthetic liner be used in the pit? Yes	No If so, what ml.?
Proposed Disposal Method For Treated Pit W	astes:
	d provide a completed form WW-9-GPP) C Permit Number 4709300103
	orm WW-9 for disposal location) RECEIVED Office of Oil and Gas
Will closed loop systembe used? If so, describe; N/A	SEP 2 8, 2021
Drilling medium anticipated for this well (vertical and	horizontall? Air freshwater oil based etc. N/A WV Department of
-If oil based, what type? Synthetic, petroleum	Environmenter From
Additives to be used in drilling medium? NA	
Drill cuttings disposal method? Leave in pit, landfill, r	emoved officite etc. N/A
-If left in pit and plan to solidify what medium	
-Landfill or offsite name/permit number? N/A	
	Dil and Gas of any load of drill cuttings or associated waste rejected at any provided within 24 hours of rejection and the permittee shall also disclose
on April 1, 2016, by the Office of Oil and Gas of the v provisions of the permit are enforceable by law. Violat or regulation can lead to enforcement action. I certify under penalty of law that I have pe application form and all attachments thereto and that, b	ms and conditions of the GENERAL WATER POLLUTION PERMIT issued West Virginia Department of Environmental Protection. I understand that the ions of any term or condition of the general permit and/or other applicable law ersonally examined and am familiar with the information submitted on this ased on my inquiry of those individuals immediately responsible for obtaining accurate, and complete. I am aware that there are significant penalties for of fine or imprisonment.
Company Official Signature	STATE OF WEST VIRGINIA Phyllis A. Copley
Company Official (Typed Name) Jeff-Mast	144 Willard Circle Hurricane, WV 26528
Company Official Title Director Production	My Commission Expires September 10, 2023
Subscribed and sworn before me this d Cuy My commission expires September 16, 2023	ay of September, 2021 Is a Coply Notary Public

10/15/2021

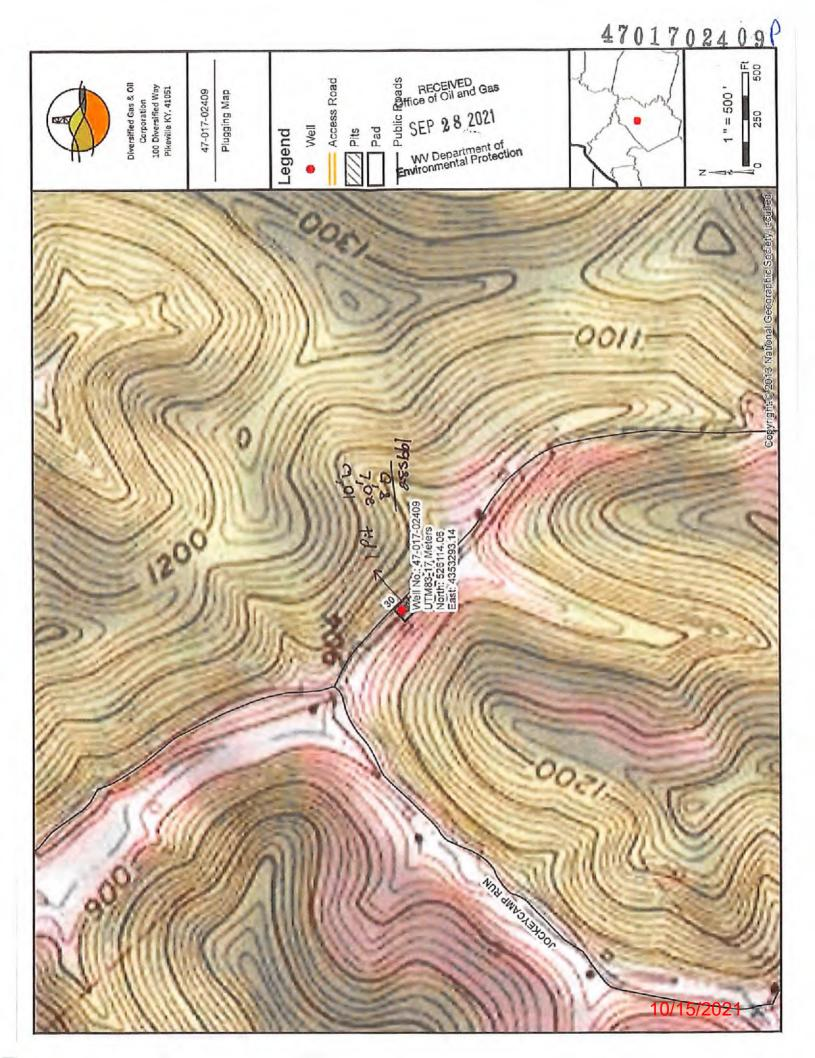
# 47017024090

form WW-9		Operator's We	ll No	1599
Proposed Revegetation Treatm	nent: Acres Disturbed 1 +/-	Preveg etation pH		
	Tons/acre or to correct to pH	6.5		
Fertilizer type	10-20-20 or equivalent			
Fertilizer amount	It	os/acre		
Mulch 2	Tons/	acre		
	See	d Mixtures		
Ter	npor ar y	Perma	nent	
Seed Type	lbs/acre	Seed Type		lbs/acre
Red Fescue	40	Red Fescue		15
Alsike	5	Alsike Clover		5
Annual Rye	15			

Maps(s) of road, location, pit and proposed area for land application (unless engineered plans including this info have been provided). If water from the pit will be land applied, provide water volume, include dimensions (L, W, D) of the pit, and dimensions (L, W), and area in acres, of the land application area.

Photocopied section of involved 7.5' topographic sheet.

an Approved by: SAK	) lebua	14		
omments:				
"ille: OOG Inspector_		Date:	7/27/2021	
ield Reviewed? ()Y	1.4	)No		



WW-7 8-30-06	
• · · ·	nt of Environmental Protection f Oil and Gas
WELL LOCA	TION FORM: GPS
<sub>АРІ:</sub> 47-017-02409	WELL NO.: 1599
FARM NAME: Williams, J.T.	
RESPONSIBLE PARTY NAME: DIV	versified Production LLC
	DISTRICT: Grant
QUADRANGLE:	
SURFACE OWNER: Edward L.	Snyder
ROYALTY OWNER: Diversified	Production LLC
UTM GPS NORTHING: 4,353,29	
UTM GPS EASTING: 526,114.0	

preparing a new well location plat for a plugging permit or assigned API number on the above well. The Office of Oil and Gas will not accept GPS coordinates that do not meet the following requirements:

- Datum: NAD 1983, Zone: 17 North, Coordinate Units: meters, Altitude: 1. height above mean sea level (MSL) - meters.
- 2. Accuracy to Datum - 3.05 meters
- Data Collection Method: 3.

Survey grade GPS : Post Processed Differential

RECEIVED Office of Oil and Gas

SEP 2 8 2021

WV Department of Environmental Protection

Real-Time Differential

Mapping Grade GPS X : Post Processed Differential X

Real-Time Differential

Letter size copy of the topography map showing the well location. 4. I the undersigned, hereby certify this data is correct to the best of my knowledge and belief and shows all the information required by law and the regulations issued and prescribed by the Office of Oil and Gas.

9/16/2021 Director Production Signature Title Date



Stansberry, Wade A <wade.a.stansberry@wv.gov>

10/15/2021

### Plugging Vertical Well Work Permit (API: 47-017-02409)

1 message

**Stansberry, Wade A** <wade.a.stansberry@wv.gov> Wed, Oct 13, 2021 at 10:13 AM To: "Mast, Jeff" <jmast@dgoc.com>, "Ward, Samuel D" <samuel.d.ward@wv.gov>, David Sponaugle <dsponaug@assessor.state.wv.us>

I have attached a copy of the newly issued well permit number "459", API (47-017-02409). This will serve as your copy.

If you have any questions, then please contact us here at the Office of Oil and Gas.

Thank you,

Wade A. Stansberry

**Environmental Resource Specialist 3** 

West Virginia Department of Environmental Protection

Office of Oil & Gas

601 57th St. SE

Charleston, WV 25304

(304) 926-0499 ext. 41115

(304) 926-0452 fax

Wade.A.Stansberry@wv.gov

2 attachments

<mark>™ IR-8 Blank.pdf</mark> 179K

₱ 47-017-02409 - Copy.pdf 919K