

west virginia department of environmental protection

Office of Oil and Gas 601 57th Street, S.E. Charleston, WV 25304 (304) 926-0450 fax: (304) 926-0452

Austin Caperton, Cabinet Secretary www.dep.wv.gov

Wednesday, November 14, 2018
WELL WORK PLUGGING PERMIT
Vertical Plugging

HARPER CROSBY HOLDINGS, LLC PO BOX 14604

PITTSBURGH, PA 152344604

Re: Permit approval for MOORE 1 47-017-04524-00-00

This well work permit is evidence of permission granted to perform the specified well work at the location described on the attached pages and located on the attached plat, subject to the provisions of Chapter 22 of the West Virginia Code of 1931, as amended, and all rules and regulations promulgated thereunder, and to any additional specific conditions and provisions outlined in the pages attached hereto. Notification shall be given by the operator to the Oil and Gas Inspector at least 24 hours prior to the construction of roads, locations, and/or pits for any permitted work. In addition, the well operator shall notify the same inspector 24 hours before any actual well work is commenced and prior to running and cementing casing. Spills or emergency discharges must be promptly reported by the operator to 1-800-642-3074 and to the Oil and Gas Inspector.

Upon completion of the plugging well work, the above named operator will reclaim the site according to the provisions of WV Code 22-6-30. Please be advised that form WR-38, Affidavit of Plugging and Filling Well, is to be submitted to this office within 90 days of completion of permitted well work, as should form WR-34 Discharge Monitoring Report within 30 days of discharge of pits, if applicable. Failure to abide by all statutory and regulatory provisions governing all duties and operations hereunder may result in suspension or revocation of this permit and, in addition, may result in civil and/or criminal penalties being imposed upon the operators.

Per 35 CSR 4-5.2.g this permit will expire in two (2) years from the issue date unless permitted well work is commenced. If there are any questions, please feel free to contact me at (304) 926-0450.

James A. Martin

Chief

Operator's Well Number: MOORE 1

Farm Name: RILL, ELWOOD & ELIZABETH

U.S. WELL NUMBER: 47-017-04524-00-00

Vertical Plugging
Date Issued: 11/14/2018

Promoting a healthy environment.

PERMIT CONDITIONS

West Virginia Code §22-6-11 allows the Office of Oil and Gas to place specific conditions upon this permit. Permit conditions have the same effect as law. Failure to adhere to the specified permit conditions may result in enforcement action.

CONDITIONS

- 1. All pits must be lined with a minimum of 20 mil thickness synthetic liner.
- 2. In the event of an accident or explosion causing loss of life or serious personal injury in or about the well or while working on the well, the well operator or its contractor shall give notice, stating the particulars of the accident or explosion, to the oil and gas inspector and the Chief within twenty-four (24) hours.
- 3. Well work activities shall not constitute a hazard to the safety of persons.

WW-4B Rev. 2/01 1) Date September 10th, 211816/2018
2) Operator's
Well No. Moore #1
3) API Well No. 47-017 -04524

STATE OF WEST VIRGINIA DEPARTMENT OF ENVIRONMENTAL PROTECTION OFFICE OF OIL AND GAS

	APPLICATION FOR A PER	RMIT TO PLUG AND ABANDON
7.5	Well Type: Oil / Gas X / Liqui	d injection/ Waste disposal/
4.1		derground storage) Deep/ Shallow
	111 045/ 110440010// 05 05	
5)	Location: Elevation 955'	Watershed Tributary of Meathouse Fork
-1	District New Milton	County Doddridge Quadrangle Smithburg 7.5'
6)	Well Operator Harper Crosby Holdings	Luc7) Designated Agent Wesley Donaldson
	Address PO Box 14604	Address 162 Brookview Dr.
	Pittsburgh PA 15234	Weston, WV 26452
8)	Oil and Gas Inspector to be notified	9) Plugging Contractor
	Name Daniel Flack	Name Patchwork Oil & Gas, LLC
	Address 58 Rive Ave	Address PO Box 168
	Buckhannon WV 26201	Davisville, WV 26142
	See attached	
		Office of Oil and Gas
		OCT 0 1 2018
		Environmental Protection
WOE	k can commence.	oil and gas inspector 24 hours before permitted
Worl	k order approved by inspector	Date 9/18/18

Work Order Attachment

47-017-04524

Moore #1 Rill, Elwood & Elizabeth

Run Bond log when necessary to find cement top. Gel spacers in between all cement plugs.

- 1. Prepare plugging permit application.
- 2. Certify to surface and coal owners as necessary.
- 3. Certify and/or email to designated State inspector for signature.
- 4. Once all signatures are obtained, copy for our records and certify at the state level for approval.
- Receive plugging permit good for 2 years.
- 6. Notify the designated State inspector 24 hours prior to commencing operations.
- 7. Move rig and equipment to location.
- 8. Verify total depth of 5059'.
- 9. Attempt to clean out well bore, pull rods and tubing, if necessary.
- Attempt to clean out well bore, pull tods and tubing, it necessary
- 10. Run gel
- 11. Run tubing to 50' below the bottom of the perforations (4956'-4993') set first plug with Class A cement with no more than 3% CaCl2 and no other additives from 4906' to TD'.
- 12. Pull tubing back, wait for cement to set.
- 13. Run in and tag plug, add additional cement if needed.
- 14. Run 6% Bentonite gel
- 15. Run tubing to 50' below the second set of perforations (4660'- 4665') set second plug with Class A cement with no more than 3% CaCl2 and no other additives from 4610' to 4715'.
- 16. Pull tubing back, wait for cement to set.
- 17. Run in and tag plug, add cement if needed.
- 18. Run tubing to 50' below the third set of perforations (4204'-4209') set third plug with Class A cement with no more than 3% CaCl2 and no other additives from 4154' to 4259'.

RECEIVED Office of Cill and Gas

OCT 0 1 2018

WW Desartment of Environmental Protection

- 19. Begin looking for free point; records show cement to 3459'
- 20. Cut and remove casing and place the third 100' plug across the casing cut using Class A cement with no more than 3% CaCl2 and no other additives.

20 A. SET 100' CLASS A CEMENT PLUG TO COUEL CORROW SHOW From 2350-2250.

21. Pull tubing back, wait for cement to set.

22. Run in and tag plug, add cement if needed.
22. A. SET 1001 CLASS A CEMENT PLUG TO COVER SHOW IN BIG INJUN FROM 1700'-1600',

- 23. Pull tubing to 50' below the bottom of the 8 5/8 set fourth plug with Class A cement with no more than 3% CaCl2 and no other additives covering the 8 5/8 casing shoe and elevation from 1155' to 905'.
- 24. Pull tubing back, wait cement to set.
- 25. Run in and tag plug, add cement if needed.
- 26. Pull tubing back to 350' and place a surface plug with Class A cement with no more than 3% CaCl2 and no other additives covering the coal depth and fresh water zones and remove plugging string.
- 27. Set 3' high x 7" casing with concrete; add API for identification.
- 28. RDMO
- 29. Reclaim location.
- 30 Prepare WR-34 & WR-35 for permit release

Every attempt must be made to pull as much pipe cas possible DAF alistis

Office of Communication

OCT 0 1 2018

Environmental (12 000)

11/16/2018

18-Aug-99 API # 47- 17-04524

State of West Virginia
Division of Environmental Protection
Section of Oil and Gas
Well Operator's Report of Well Work

Faultones ALA

Farm name: RILL, ELWOOD & ELIZABETH Operator Well No.: MOORE #1

Office of Orland Gas

LOCATION: Elevation: 955.00 Quadrangle: SMITHBURG

OCT 0 1 2018

District: NEW MILTON County: DODDRIDGE
Latitude: 7230 Feet South of 39 Deg. 17Min. 30 Sec.
Longitude 4240 Feet West of 80 Deg. 42 Min. 30 Sec.

WV Dogartment of Environmental Protection

Company: COBHAM GAS INDUSTRIES, IN

P. O. BOX 1697

CLARKSBURG, WV 26302-1697

Agent: RICK UNDERWOOD

Inspector: MIKE UNDERWOOD

Permit Issued: 08/18/99
Well work Commenced: 11/29/00
Well work Completed: 12/4/00

Verbal Plugging

Permission granted on:

Rotary X Cable Rig
Total Depth (feet; 5100

Fresh water depths (ft) 50; 290

Salt water depths (ft) None

Is coal being mined in area (Y/N)? N Coal Depths (ft): 287-290

Casing	Used in	Left	Cement Fill Up
Tubing	Drilling	in Well	
Size			
16"	30	30 [†]	None
11 3/4	132.6	132+6	To Surface 75sks
8 5/8	1105	1105	To Surface 253sks
4 1/2	5059	5059	1600 Fill 260sks
	2002000		

OPEN FLOW DATA

Producing formation Riley Pay zone depth (ft) 4204-4210

Gas: Initial open flow 230 MCF/d Oil: Initial open flow 0 Bbl/d Final open flow 760 MCF/d Final open flow show Bbl/d Time of open flow between initial and final tests 144 Hours Static rock Pressure 1100 psig (surface pressure) after 120 Hours

Second producing formation Benson/Alexander pay zone depth (ft)4660-64:4950-5000 Gas: Initial open flow 230 MCF/d Oil: Initial open flow 0 Bbl/d Final open flow 760 MCF/d Final open flow show Bbl/d Time of open flow between initial and final tests 144 Hours Static rock Pressure 1100 psig (surface pressure) after 120 Hours

NOTE: ON BACK OF THIS FORM PUT THE FOLLOWING: 1). DETAILS OF PERFORATED INTERVALS, FRACTURING OR STIMULATING, PHYSICAL CHANGE, ETC. 2). THE WELL LOG WHICH IS A SYSTEMATIC DETAILED GEOLOGICAL RECORD OF ALL FORMATIONS, INCLUDING COAL ENCOUNTERED BY THE WELLBORE.

*Comingled Production

For: COBHAM GAS INDUSTRIES, INC.

By:_

Date:



DODO 4521

FRACTURING RECORD
)Alexander 4956-93 (20 shots) Foamed Cross Link;50001b 80/100; 35,0001b 20/40: 500 gal HCL -)Benson 4660-65 (20 shots) Foamed Cross Link; 5000lb 80/100; 35,000lb 20/40: 500 gal HCL -)Riley 4204-09 (20 shots) Foamed Cross Link; 50001b 80/100; 35,000 1b 20/40: 500 gal HCL

		FORM	ATIONS			
NAME	TOP	BOTTOM	GAS AT	OIL AT	WATER AT IFRESH OR SALT WATER	SOURCE OF DATA
Sand & Shale	0	90			50' DAMP	Driller's Log
Red Rock	.90	111				
Sand	111	206	1			1
and & Shale Coal	206 287	287 290			1/2" Stream @	1
and & Shale	290	400			290	
Red Rock	400	452			230	
and & Shale	452	800				
Sand	800	950	1			
and & Shale	950	1560				
Little Lime	1560	1570				Open Hole Log
Shale	1570	1580				
Big Lime	1580	1670		0)	1
Big Injun	167-0	17-70	104mcf	@1765		1
Shales	1770 1920	1920 2010				
Weir Shale	2010	2135				1
Berea	2135	2142				1
Shales	2142	2335				
Gordons	2335	2365	Gas che	ck 240	8 @ 239 mcf	1
Shales	2365	3010	1			
Speechley	3010	3060				
Shales	3060	3750				
Sand	3750	3780				
Shales	3780	4100				1 1
Rileys Shales	4100 4220	4220 4660				1
Benson	4660	4685	Gas Cha	-k 467	5 @ 239 mcf	
Shales	4685	5000 -	ous one	J.K. 407	D C 257 MC2	
TD	5000	1 12 25 20	Gas Che	ck TD	0 189 mcf	i i
						1 1
						Office of Oil
						DCT 01
						OCT 91
						Environment Environment
- ~	1					

RECEIVED Office of Oil and Gas

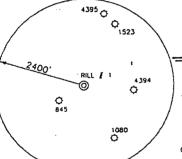
T11/16/2018



WELL#

E. RILL 43 ACRE TRACT E. RILL P/O 95.12 ACRES± (SURFACE) 60.5 ACRE TRACT 2 30.30. 1172.20 RUL # 1 3-WAY FENCE INTERSECTION 51.51. M 2 81.11. E 47-017-4394 1260.99 1260.99 OOD P. & ELIZABETH RILL P/O 95.12 ACRES± (SURFACE) 23.25 ACRE TRACT E. NICHOLSON S. ELWOOD P. TO ROUTE

\$ 87.38 R. TRAVIS M. WILLIS

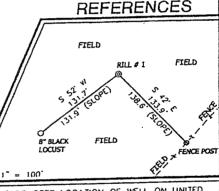


5L5

47-017-0845

NOTES ON SURVEY

1. TIES TO WELLS AND CORNERS ARE
BASED ON STATE PLANE GRID NORTH WY
NORTH ZONE NAD '27.
2. LEASE BOUNDARY SHOWN HEREON
TAKEN FROM DEED BOOK 165 AT PAGE TO
AS RECORDED IN THE OFFICE OF THE
COUNTY CLERK OF DODDRINGE COUNTY,
WEST WARGINA.
3. SURFACE OWNERS AND ADJOINER
INFORMATION OBTAINED FROM THE
ASSESSOR AND COUNTY CLERK RECORDS
4. WELL LAT./LONG. ESTABLISHED BY
DGPS (SUBMETER MAPPING GRADE).



I THE UNDERSIGNED, HEREBY CERTIFY THAT
THIS PLAT IS CORRECT TO THE BEST OF MY
KNOWLEDGE AND BELIEF AND SHOWS ALL
THE INFORMATION REQUIRED BY LAW AND
THE REGULATIONS ISSUED AND PRESCRIBED
BY THE DEPARTMENT OF ENERGY.

1 / 200

No. 677
STATE OF

NO. MALE OF

MINIMAL SURVEY

(+) DENOTES LOCATION OF WELL ON UNITED STATES TOPOGRAPHIC MAPS. FEBRUARY 24

COUNTY

OPERATORS WELL NO. RILL # 1 04524 - 017 well 47

MINIMUM DEGREE

PROVEN SOURCE

OF ACCURACY

4141P1 (73-3) 1 = 400

FILE NO.

SCALE --

STATE OF WEST VIRGINIA DIVISION OF ENVIRONMENTAL PROTECTION OFFICE OF OIL AND GAS

STATE



TOP OF KNOB ELEVATION 1343 OF ELEVATION WASTE LIQUID DISPOSAL ___ "GAS" PRODUCTION _X STORAGE GAS X INJECTION _ TYPE : OIL . WATERSHED TRIBUTARY OF MEATHOUSE FORK LOCATION :

SMITHBURG 7.5 COUNTY DODDRIDGE DISTRICT NEW MILTON SURFACE OWNER __ELWOOD P. & ELIZABETH RILI LEASE ACREAGE ROYALTY OWNER RICHARD WILSON LEASE NO. PROPOSED WORK : FRACTURE OR STIMULATE X PLUG OFF OLD

_ DRILL DEEPER __ REDRILL __ DRILL X CONVERT -_ PERFORATE NEW FORMATION ____ PLUG AND ABANDON ____ CLEAN OUT AND REPLUG _ __OTHER ALEXANDER TARGET FORMATION . PHYSICAL CHANGE IN WELL (SPECIFY) . _ ESTIMATED DEPTH

WELL OPERATOR COBHAM GAS INDUSTRIES, INC. ADDRESS P.O. BOX 1697 CLARKSBURG, WV 26302

DESIGNATED AGENT: RICK UNDERWOOD ADDRESS P.O. BOX 1697 CLARKSBURG, WV 26302 WW-4A Revised 6-07

1)	Date:	September	10th, 2018		
	Operator re #1	s Well Number	er		
3) /	API Well	No.: 47 -	017	04524	

STATE OF WEST VIRGINIA DEDADOMENT OF ENVIRONMENTAL DEOTECTION OFFICE OF OIL AND CAS

VED and Gas

Address Elwood P. & Elizabeth Rill Name n/a Address Glen Rock, PA 17327 (b) Coal Owner(s) with Declaration Name n/a Address (c) Name Address Spector Daniel Flack Gdress Daniel Flack Buckhannon WV 26201 Name n/a Address (c) Coal Lessee with Declaration Name n/a Address Address	Surface Own	ner(s) to be served:		5) (a) (d	oal Operator				OCT
Glen Rock, PA 17327 (b) Coal Owner(s) with Declaration Name n/a Address Name n/a Address Spector Daniel Flack Address Spector Buckhannon WV 26201 Address Sa Rive Ave Name n/a Buckhannon WV 26201 Address THE PERSONS NAMED ABOVE: You should have received this Form and the following documents: (1) The application to Plug and Abandon a Well on Form WW-4B, which sets out the parties involved in the work and describes the well its and the plugging work order; and (2) The plat (surveyor's map) showing the well location on Form WW-6. The reason you received these documents is that you have rights regarding the application which are summanized in the instructions on the reverses side However, you are not required to take any action at all. Take notice that under Chapter 22-6 of the West Virginia Code, the undersigned well operator proposes to file or has filed this Notice and Application and accompanying documents for a permit to plug and abandon a well with the Chief of the Office of Oil and Gas, West Virginia Department of Environmental Protection, with respect to the well at the location described on the attached Application, and the plat have been mailed by registered or certified mail or delivered by hand to the person(s) named above (or by publication and relevered by hand to the person(s) named above (or by publication and relevered by hand to the person(s) named above (or by publication and relevered by hand to the person(s) named above (or by publication and relevered by hand to the person(s) named above (or by publication and relevered by hand to the person(s) named above (or by publication and relevered by hand to the person(s) named above (or by publication and relevered by hand to the person(s) named above (or by publication and relevered by hand to the person(s) named above (or by publication and relevered by hand to the person(s) named above (or by publication and relevered by hand to the person(s) named above (or by publication and relevered by hand to the person(s) named above (or by publicatio	(a) Name		Rill	1		n/a			
Glen Rock, PA 17327 (b) Coal Owner(s) with Declaration Name n/a Address Name n/a Address Spector Daniel Flack Address Spector Buckhannon WV 26201 Address Sa Rive Ave Name n/a Buckhannon WV 26201 Address THE PERSONS NAMED ABOVE: You should have received this Form and the following documents: (1) The application to Plug and Abandon a Well on Form WW-4B, which sets out the parties involved in the work and describes the well its and the plugging work order; and (2) The plat (surveyor's map) showing the well location on Form WW-6. The reason you received these documents is that you have rights regarding the application which are summanized in the instructions on the reverses side However, you are not required to take any action at all. Take notice that under Chapter 22-6 of the West Virginia Code, the undersigned well operator proposes to file or has filed this Notice and Application and accompanying documents for a permit to plug and abandon a well with the Chief of the Office of Oil and Gas, West Virginia Department of Environmental Protection, with respect to the well at the location described on the attached Application, and the plat have been mailed by registered or certified mail or delivered by hand to the person(s) named above (or by publication and relevered by hand to the person(s) named above (or by publication and relevered by hand to the person(s) named above (or by publication and relevered by hand to the person(s) named above (or by publication and relevered by hand to the person(s) named above (or by publication and relevered by hand to the person(s) named above (or by publication and relevered by hand to the person(s) named above (or by publication and relevered by hand to the person(s) named above (or by publication and relevered by hand to the person(s) named above (or by publication and relevered by hand to the person(s) named above (or by publication and relevered by hand to the person(s) named above (or by publication and relevered by hand to the person(s) named above (or by publicatio	Address	and the second section of the section of the second section of the section of the second section of the section of th			Address				WVDa
(b) Coal Owner(s) with Declaration Name n/a Address Name n/a Address Name n/a Address Spector Daniel Flack (c) Coal Lessee with Declaration Spector Buckhannon WV 26201 Address Suckhannon WV 26201 Address Suckhannon WV 26201 Address THE PERSONS NAMED ABOVE: You should have received this Form and the following documents: (1) The application to Plug and Abandon a Well on Form WW-4B, which sets out the parties involved in the work and describes the well its and the plugging work order; and (2) The plat (surveyor's map) showing the well location on Form WW-6. The reason you received these documents is that you have rights regarding the application which are summarized in the instructions on the reverses side However, you are not required to take any action at all Take notice that under Chapter 22-6 of the West Virginia Code, the undersigned well operator proposes to file or has filed this Notice and Application and accompanying documents for a permit to plug and abandon a well with the Chief of the Office of Oil and Gas, West Virginia Department of Environmental Protection, with respect to the well at the location described on the attached Application and depicted in the attached Form WW-6. Copies of this Notice, the Application, and the plat have been mailed by registered or certified mail or delivered by hand to the person(s) mamed above (or by publication in		All the second s					-	E	nvironmo
Name Address Name n/a Address Name n/a Name n/a Address Spector Daniel Flack (c) Coal Lessee with Declaration Spector Buckhannon WV 26201 Address Slephone 304-545-0109 THE PERSONS NAMED ABOVE: You should have received this Form and the following documents: (1) The application to Plug and Abandon a Well on Form WW-4B, which sets out the parties involved in the work and describes the well its and the plugging work order; and (2) The plat (surveyor's map) showing the well location on Form WW-6. The reason you received these documents is that you have rights regarding the application which are summarized in the instructions on the reverses side However, you are not required to take any action at all. Take notice that under Chapter 22-6 of the West Virginia Code, the undersigned well operator proposes to file or has filed this Notice and Application and accompanying documents for a permit to plug and abandon a well with the Chief of the Office of Oil and Gas, West Virginia Department of Environmental Protection, with respect to the well at the location described on the attached Application, and the plat have been mailed by registered or certified mail or delivered by hand to the person(s) hamed above (or by publication in	b) Name				(b) Coal Ow	ner(s) with Dec	laration		-11
Address Name									
Name Name Address Spector Daniel Flack (c) Coal Lessee with Declaration Sa Rive Ave Name n/a Buckhannon WV 26201 Address Selephone 304-545-0109 THE PERSONS NAMED ABOVE: You should have received this Form and the following documents: (1) The application to Plug and Abandon a Well on Form WW-4B, which sets out the parties involved in the work and describes the well its and the plugging work order; and (2) The plat (surveyor's map) showing the well location on Form WW-6. The reason you received these documents is that you have rights regarding the application which are summarized in the instructions on the reverses side However, you are not required to take any action at all Take notice that under Chapter 22-6 of the West Virginia Code, the undersigned well operator proposes to file or has filed this Notice and Application and accompanying documents for a permit to plug and abandon a well with the Chief of the Office of Oil and Gas, West Virginia Department of Environmental Protection, with respect to the well at the location described on the attached Application and depicted on the attached Form WW-6. Copies of this Notice, the Application, and the plat have been mailed by registered or certified mail or delivered by hand to the person(s) named above (or by publication in	111111111111111111111111111111111111111								
spector Daniel Flack (c) Coal Lessee with Declaration Sa Rive Ave									
spector Daniel Flack (c) Coal Lessee with Declaration Name n/a Buckhannon WV 26201 Address Blephone 304-545-0109 THE PERSONS NAMED ABOVE: You should have received this Form and the following documents: (1) The application to Plug and Abandon a Well on Form WW-4B, which sets out the parties involved in the work and describes the well its and the plugging work order; and (2) The plat (surveyor's map) showing the well location on Form WW-6. The reason you received these documents is that you have rights regarding the application which are summarized in the instructions on the reverses side However, you are not required to take any action at all. Take notice that under Chapter 22-6 of the West Virginia Code, the undersigned well operator proposes to file or has filed this Notice and Application and accompanying documents for a permit to plug and abandon a well with the Chief of the Office of Oil and Gas, West Virginia Department of Environmental Protection, with respect to the well at the location described on the attached Application and depicted on the attached Form WW-6. Copies of this Notice, the Application, and the plat have been mailed by registered or certified mail or delivered by hand to the person(s) named above (or by publication in) Name				Name	n/a			
Spector Daniel Flack Daniel Flack									
Buckhannon WV 26201 Address THE PERSONS NAMED ABOVE: You should have received this Form and the following documents: (1) The application to Plug and Abandon a Well on Form WW-4B, which sets out the parties involved in the work and describes the well its and the plugging work order; and (2) The plat (surveyor's map) showing the well location on Form WW-6. The reason you received these documents is that you have rights regarding the application which are summarized in the instructions on the reverses side However, you are not required to take any action at all. Take notice that under Chapter 22-6 of the West Virginia Code, the undersigned well operator proposes to file or has filed this Notice and Application and accompanying documents for a permit to plug and abandon a well with the Chief of the Office of Oil and Gas, West Virginia Department of Environmental Protection, with respect to the well at the location described on the attached Application and depicted on the attached Form WW-6. Copies of this Notice, the Application, and the plat have been mailed by registered or certified mail or delivered by hand to the person(s) named above (or by publication in	111.000				1100100	-			
Buckhannon WV 26201 Address Iephone 304-545-0109 THE PERSONS NAMED ABOVE: You should have received this Form and the following documents: (1) The application to Plug and Abandon a Well on Form WW-4B, which sets out the parties involved in the work and describes the well its and the plugging work order; and (2) The plat (surveyor's map) showing the well location on Form WW-6. The reason you received these documents is that you have rights regarding the application which are summarized in the instructions on the reverses side However, you are not required to take any action at all. Take notice that under Chapter 22-6 of the West Virginia Code, the undersigned well operator proposes to file or has filed this Notice and Application and accompanying documents for a permit to plug and abandon a well with the Chief of the Office of Oil and Gas, West Virginia Department of Environmental Protection, with respect to the well at the location described on the attached Application and depicted on the attached Form WW-6. Copies of this Notice, the Application, and the plat have been mailed by registered or certified mail or delivered by hand to the person(s) named above (or by publication in	pector	Daniel Flack			(c) Coal Les	see with Declar	ation		
PHE PERSONS NAMED ABOVE: You should have received this Form and the following documents: (1) The application to Plug and Abandon a Well on Form WW-4B, which sets out the parties involved in the work and describes the well its and the plugging work order; and (2) The plat (surveyor's map) showing the well location on Form WW-6. The reason you received these documents is that you have rights regarding the application which are summarized in the instructions on the reverses side However, you are not required to take any action at all. Take notice that under Chapter 22-6 of the West Virginia Code, the undersigned well operator proposes to file or has filed this Notice and Application and accompanying documents for a permit to plug and abandon a well with the Chief of the Office of Oil and Gas, West Virginia Department of Environmental Protection, with respect to the well at the location described on the attached Application and depicted on the attached Form WW-6. Copies of this Notice, the Application, and the plat have been mailed by registered or certified mail or delivered by hand to the person(s) named above (or by publication in		58 Rive Ave			13.3				
THE PERSONS NAMED ABOVE: You should have received this Form and the following documents: (1) The application to Plug and Abandon a Well on Form WW-4B, which sets out the parties involved in the work and describes the well its and the plugging work order; and (2) The plat (surveyor's map) showing the well location on Form WW-6. The reason you received these documents is that you have rights regarding the application which are summarized in the instructions on the reverses side However, you are not required to take any action at all. Take notice that under Chapter 22-6 of the West Virginia Code, the undersigned well operator proposes to file or has filed this Notice and Application and accompanying documents for a permit to plug and abandon a well with the Chief of the Office of Oil and Gas, West Virginia Department of Environmental Protection, with respect to the well at the location described on the attached Application and depicted on the attached Form WW-6. Copies of this Notice, the Application, and the plat have been mailed by registered or certified mail or delivered by hand to the person(s) named above (or by publication in		Buckhannon MA/ 2626	11		4.7.1				
THE PERSONS NAMED ABOVE: You should have received this Form and the following documents: (1) The application to Plug and Abandon a Well on Form WW-4B, which sets out the parties involved in the work and describes the well its and the plugging work order; and (2) The plat (surveyor's map) showing the well location on Form WW-6. The reason you received these documents is that you have rights regarding the application which are summarized in the instructions on the reverses side However, you are not required to take any action at all. Take notice that under Chapter 22-6 of the West Virginia Code, the undersigned well operator proposes to file or has filed this Notice and Application and accompanying documents for a permit to plug and abandon a well with the Chief of the Office of Oil and Gas, West Virginia Department of Environmental Protection, with respect to the well at the location described on the attached Application and depicted on the attached Form WW-6. Copies of this Notice, the Application, and the plat have been mailed by registered or certified mail or delivered by hand to the person(s) named above (or by publication in		DECUISITION AAA SOSC	01		Address				
 The application to Plug and Abandon a Well on Form WW-4B, which sets out the parties involved in the work and describes the well its and the plugging work order; and The plat (surveyor's map) showing the well location on Form WW-6. The reason you received these documents is that you have rights regarding the application which are summarized in the instructions on the reverses side. However, you are not required to take any action at all. Take notice that under Chapter 22-6 of the West Virginia Code, the undersigned well operator proposes to file or has filed this Notice and Application and accompanying documents for a permit to plug and abandon a well with the Chief of the Office of Oil and Gas, West Virginia Department of Environmental Protection, with respect to the well at the location described on the attached Application and depicted on the attached Form WW-6. Copies of this Notice, the Application, and the plat have been mailed by registered or certified mail or delivered by hand to the person(s) named above (or by publication in 	ephone		21		Address				
	(1) The well (2) The The reason	RSONS NAMED application to Plug and Aba its and the plugging work or plat (surveyor's map) showin	ABOV	ell on Form	ould have rece WW-4B, which Form WW-6.	sets out the partie	s involved in the	e work and descr	
	(1) The aveil (2) The reason However, y Take notice accompany Protection, the Applica certain circ	RSONS NAMED application to Plug and Aba its and the plugging work or plat (surveyor's map) showing you received these documents are not required to take any a set that under Chapter 22-6 of the ring documents for a permit to play with respect to the well at the leation, and the plat have been in umstances) on or before the day	ABOV Indon a Worder; and ing the well is that you i action at all. West Virgin lug and abar ocation desc insiled by reg of mailing of Well Ope: By:	ell on Form la location on have rights reginal Code, the condon a well withheld on the algistered or ceror delivery to the condon a well withheld on the algistered or ceror delivery to the condon a well-well withheld on the algistered or ceror delivery to the condon a well-well-well-well-well-well-well-well	www.4B, which Form WW-6. garding the application of the tracked Application of the Chief of the Chief of the Chief. per Crosby Headley Constant of the Chief.	perator proposes to f Office of Oil and Ga n and depicted on the vered by hand to the	s involved in the narized in the instr ile or has filed this s, West Virginia E e attached Form W	e work and descr motions on the reve Notice and Applica Department of Envir VW-6. Copies of this above (or by publi	ation and onmemal is Notice,
MOTARY PUBLIC	(1) The awell (2) The reason However, y Take notice accompany Protection, the Applica certain circ	application to Plug and Abaits and the plugging work or plat (surveyor's map) showing you received these documents arou are not required to take any are that under Chapter 22-6 of the ring documents for a permit to play with respect to the well at the least on, and the plat have been in umstances) on or before the day	ABOVI andon a Warder; and ing the well as that you i action at all a West Virgin lug and abar ocation desc aniled by reg of mailing of Well Opes By: ts:	eli on Form la location on have rights regional Code, the indon a well with the agistered or ceror delivery to the rator Har Des	wW-4B, which Form WW-6. garding the application with the Chief of the attached Application and the Chief with the Chief was a chief was a chief which was a chief	sets out the partie	s involved in the natized in the instr- ile or has filed this is, West Virginia E e attached Form W person(s) named	e work and descr motions on the reve Notice and Applica Department of Envir VW-6. Copies of this above (or by publi	ation and onmemal is Notice,
NOTARY PUBLIC STATE OF WEST VIRGINIA Address 162 Brookview Dr.	(1) The awell (2) The part of the reason However, y Take notice accompany Protection, the Applica certain circ	application to Plug and Abaits and the plugging work or plat (surveyor's map) showing you received these documents are not required to take any are that under Chapter 22-6 of the mag documents for a permit to play with respect to the well at the leation, and the plat have been magnificantly public and properties. It is not present that the plat have been magnificantly public and properties are presented to the plat have been magnificantly public and properties.	ABOVI andon a Warder; and ing the well as that you i action at all a West Virgin lug and abar ocation desc aniled by reg of mailing of Well Opes By: ts:	eli on Form la location on have rights regional Code, the indon a well with the agistered or cernic delivery to the rator Har Des	wW-4B, which Form WW-6. garding the application of the chief of the ch	perator proposes to f Office of Oil and Ga in and depicted on the vered by hand to the	s involved in the natized in the instr- ile or has filed this is, West Virginia E e attached Form W person(s) named	e work and descr motions on the reve Notice and Applica Department of Envir VW-6. Copies of this above (or by publi	ation and conmental is Notice,
NOTARY PUBLIC NOTARY PUBLIC Address 162 Brookview Dr	THE PE (1) The swell (2) The reason However, y Take notice accompany Protection, the Applica certain circ	RSONS NAMED application to Plug and Aba its and the plugging work or plat (surveyor's map) showin you received these documents a courage not required to take any a that under Chapter 22-6 of the ting documents for a permit to pl with respect to the well at the le ation, and the plat have been m turnstances) on or before the day OFFICIAL SEAL OTARY PUBLIC TE OF WEST VIRGINIA SSICA M. LOTT and Dr. Davisville, W 28142 The covernal around 7, 2019	ABOVI andon a Worder; and ng the well us that you l action at all. West Virgu lug and abar ocation desc nailed by re of mailing of Well Ope: By: ts: Address	ell on Form laction on have rights regional Code, the indone a well with the right on the algistered or ceror delivery to the rator Har Des 162 West	www-4B, which Form WW-6. garding the applicated the Chief of the atached Applicated the Chief of the atached Applicated from the Chief of the Chief	perator proposes to f Office of Oil and Ga in and depicted on the vered by hand to the	s involved in the natized in the instr- ile or has filed this is, West Virginia E e attached Form W person(s) named	e work and descr motions on the reve Notice and Applica Department of Envir VW-6. Copies of this above (or by publi	ation and onmental is Notice,

Oil and Gas Privacy Notice

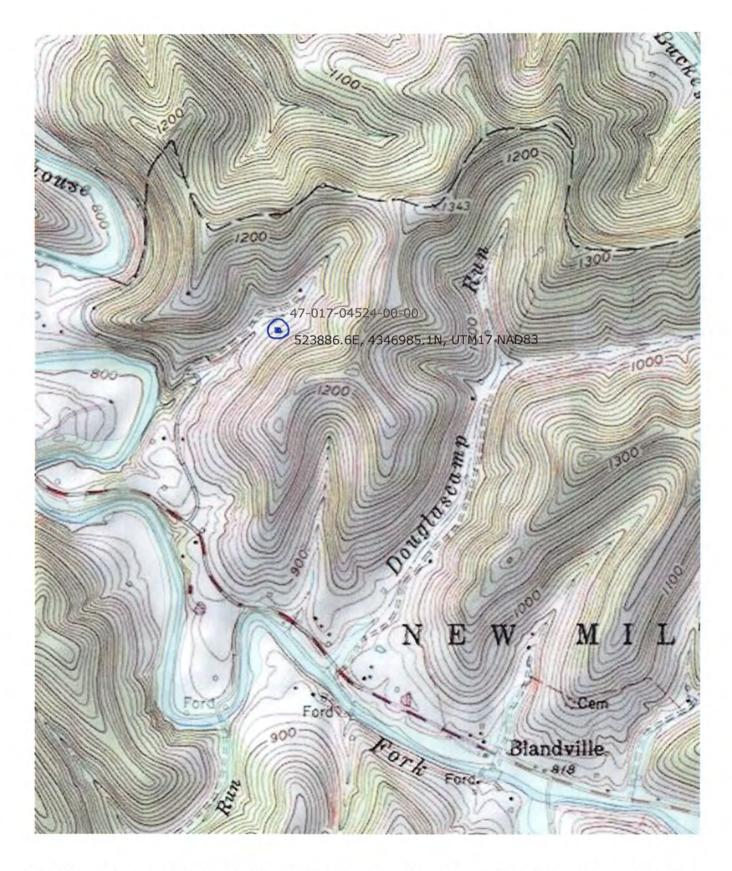
The Office of Oil and Gas processes your personal information, such as name, address and phone number, as a part of our regulatory duties. Your personal information may be disclosed to other State agencies or third parties in the normal course of business or as needed to comply with statutory or regulatory requirements, including Freedom of Information Act requests. Our office will appropriately secure your personal information. If you have any questions about our use of your personal information, please contact DEP's Chief Privacy Officer at deppivacyoffier*wv.gov. WW-9 (5/16)

API Number	47 -	017	_045	524	
Operator's Wa	ell N	0. m	noce	#	1

STATE OF WEST VIRGINIA DEPARTMENT OF ENVIRONMENTAL PROTECTION OFFICE OF OIL AND GAS FLUIDS/ CUTTINGS DISPOSAL & RECLAMATION PLAN

Operator Name Harper Crosby Holdings, uc OP Code 494510624 Watershed (HUC 10) Tributary of Meathouse Fork Quadrangle Smithburg 7.5'	
Do you unticipate using more than 5,000 bbls of water to complete the proposed well work? Yes No Will a pit be used? Yes No	
If so, please describe anticipated pit waste: n/a	RECEIVED
	ffice of Oil and Gas
	OCT 0 1 2018
Land Application (if selected provide a completed form WW-9-GPP)	
	WV Department of irdnmanual Protection
Reuse (at API Number	J
Off Site Disposal (Supply form WW-9 for disposal location) Other (Explain Vac truck will be used for any fluids, no pit will be used. Fluids will be disposed of properly	OFF-SITE 9NM
Will closed loop systembe used? If so, describe: n/a	,
Drilling medium anticipated for this well (vertical and horizontal)? Air, freshwater, oil based, etc. n/a	
-If oil based, what type? Synthetic, petroleum, etc.	
Additives to be used in drilling medium? n/a	
Drill cuttings disposalmethod? Leave in pit, landfill, removed offsite, etc. n/a	
If left in pit and plan to solidify what medium will be used? (cement, lime, sawdust)	
-Landfill or offsite name/permit number?	
Permittee shall provide written notice to the Office of Oil and Cas of any load of drill cuttings or associated waste rejected a West Virginia solid waste facility. The notice shall be provided within 24 hours of rejection and the permittee shall also disc where it was properly disposed.	t any Jose
I certify that I understand and agree to the terms and conditions of the GENERAL WATER POLLUTION PERMI on April 1, 2016, by the Office of Oil and Gas of the West Virginia Department of Environmental Protection. I understand provisions of the permit are enforceable by law. Violations of any term or condition of the general permit and/or other application can lead to enforcement action. I certify under penalty of law that I have personally examined and am familiar with the information submitted application form and all attachments thereto and that, based on my inquiry of those individuals immediately responsible for the information, I believe that the information is true, accurate, and complete. I am aware that there are significant pensubmitting false information, including the possibility of The or imprisonment. Company Official Signature Company Official Title Designated Agent Company Official Title Designated Agent	d that the cable law I on this a braining
Subscribed and swom before me this 13 day of Sept 20 18	merconce no march to the first
The state of the s	ICIAL SEAL RY PUBLIC
STATE OF STA	FWEST VIRGINIA ICA M. LOTT ICA M. LOTT ICA Davisville, WV 28142

oposed Revegetation Treatment: Acres Disturbed 3.2		1 0.01
Lime 2 Tons/acre or to correct	1 to рН 6.5	
Fertilizer type 10-10-20 Equivalent	_	
Fertilizer amount 500	lbs/acre	
Mulch_Straw	Tons/acre	
	Seed Mixtures	
Temporary	Perma	nent
Seed Type lbs/acre	Tall Fescue	lbs/acre 40
	Ladino Clover	5
ttach: [aps(s) of road, location, pit and proposed area for land rovided). If water from the pit will be land applied, prov. W), and area in acres, of the land application area. [anotocopied section of involved 7.5' topographic sheet.	application (unless engineered plans include vide water volume, include dimensions (L,	ding this info have been W, D) of the pit, and din
aps(s) of road, location, pit and proposed area for land ovided). If water from the pit will be land applied, prov. W), and area in acres, of the land application area.	application (unless engineered plans include vide water volume, include dimensions (L,	ding this info have been W, D) of the pit, and dim
(aps(s) of road, location, pit and proposed area for land rovided). If water from the pit will be land applied, prov. W), and area in acres, of the land application area.	application (unless engineered plans include vide water volume, include dimensions (L,	ding this info have been W, D) of the pit, and dim
(aps(s) of road, location, pit and proposed area for land rovided). If water from the pit will be land applied, provided, which is a crest of the land application area. Intotocopied section of involved 7.5' topographic sheet. In Approved by:	application (unless engineered plans include vide water volume, include dimensions (L,	W, D) of the pit, and dim
(aps(s) of road, location, pit and proposed area for land rovided). If water from the pit will be land applied, provided, which is a crest of the land application area. Intotocopied section of involved 7.5' topographic sheet. In Approved by:	application (unless engineered plans include vide water volume, include dimensions (L,	RECONTROL
(aps(s) of road, location, pit and proposed area for land rovided). If water from the pit will be land applied, provided, which is a crest of the land application area. Intotocopied section of involved 7.5' topographic sheet. In Approved by:	application (unless engineered plans include vide water volume, include dimensions (L,	RECONTROL
(aps(s) of road, location, pit and proposed area for land rovided). If water from the pit will be land applied, provided, which is a crest of the land application area. Intotocopied section of involved 7.5' topographic sheet. In Approved by:	application (unless engineered plans include vide water volume, include dimensions (L,	W, D) of the pit, and dim
(aps(s) of road, location, pit and proposed area for land rovided). If water from the pit will be land applied, provided, which is a crest of the land application area. Intotocopied section of involved 7.5' topographic sheet. In Approved by:	application (unless engineered plans include vide water volume, include dimensions (L,	REC Office of
(aps(s) of road, location, pit and proposed area for land rovided). If water from the pit will be land applied, provided, which is a crest of the land application area. Intotocopied section of involved 7.5' topographic sheet. In Approved by:	application (unless engineered plans include vide water volume, include dimensions (L,	W, D) of the pit, and di



 $http://deparcgis1/ooggis/index.html?x = 523886.6 \& y = 4346985.1 \& datum = NAD83 \& pntlab... \quad 11/13/2018 \\$

WW-7 8-30-06



West Virginia Department of Environmental Protection Office of Oil and Gas

WELL LOCATION FORM: GPS __ well no.: Moore #1 API: 47-017-04524 FARM NAME: Rill, Elwood, & Elizabeth RESPONSIBLE PARTY NAME: Harper Crosby DISTRICT: New Milton **COUNTY:** Doddridge QUADRANGLE: Smithburg 7.5' SURFACE OWNER: Elwood P & Elizabeth Rill ROYALTY OWNER: Elwood P & Elizabeth Rill UTM GPS NORTHING: 4346985.1 UTM GPS EASTING: 523886.6 GPS ELEVATION: 955' The Responsible Party named above has chosen to submit GPS coordinates in lieu of preparing a new well location plat for a plugging permit or assigned API number on the above well. The Office of Oil and Gas will not accept GPS coordinates that do not meet the following requirements: 1. Datum: NAD 1983, Zone: 17 North, Coordinate Units: meters, Altitude: height above mean sea level (MSL) - meters. 2. Accuracy to Datum - 3.05 meters RECEIVED Office of Oil and Gas Data Collection Method: Survey grade GPS : Post Processed Differential OCT 01 2018 Real-Time Differential _____ Mapping Grade GPS X: Post Processed Differential X My Department of Environmental Protection Real-Time Differential Letter size copy of the topography map showing the well location. I the undersigned, hereby certify this data is correct to the best of my knowledge and belief and shows all the information required by law and the regulations issued and prescribed by the Office of Oil and Gas. Designated Agent