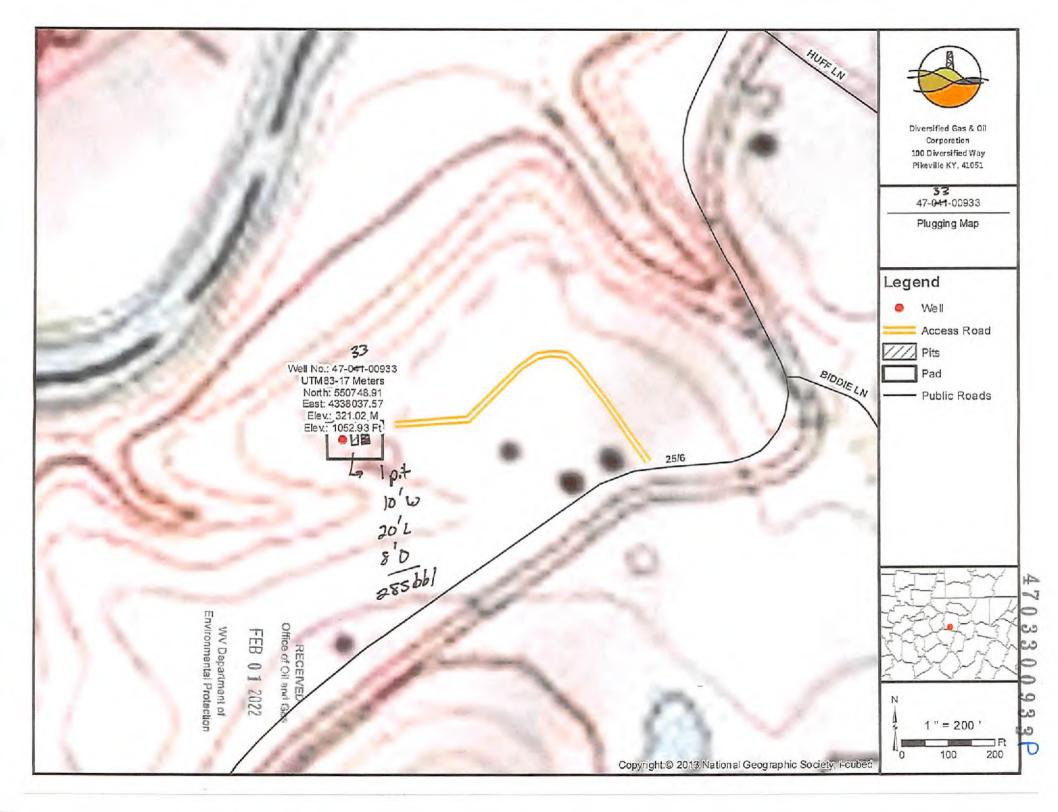
WW-7 8-30-06

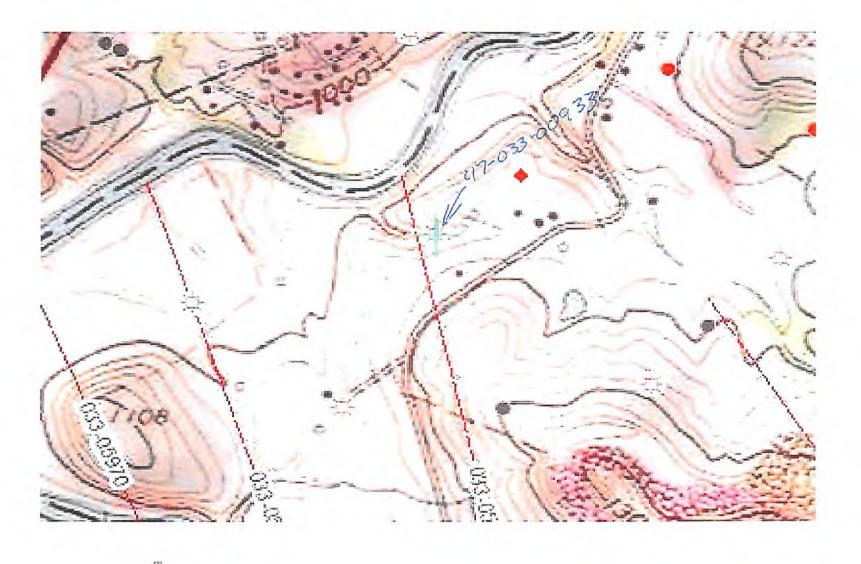


West Virginia Department of Environmental Protection Office of Oil and Gas

WELL LOCATION FORM: GPS

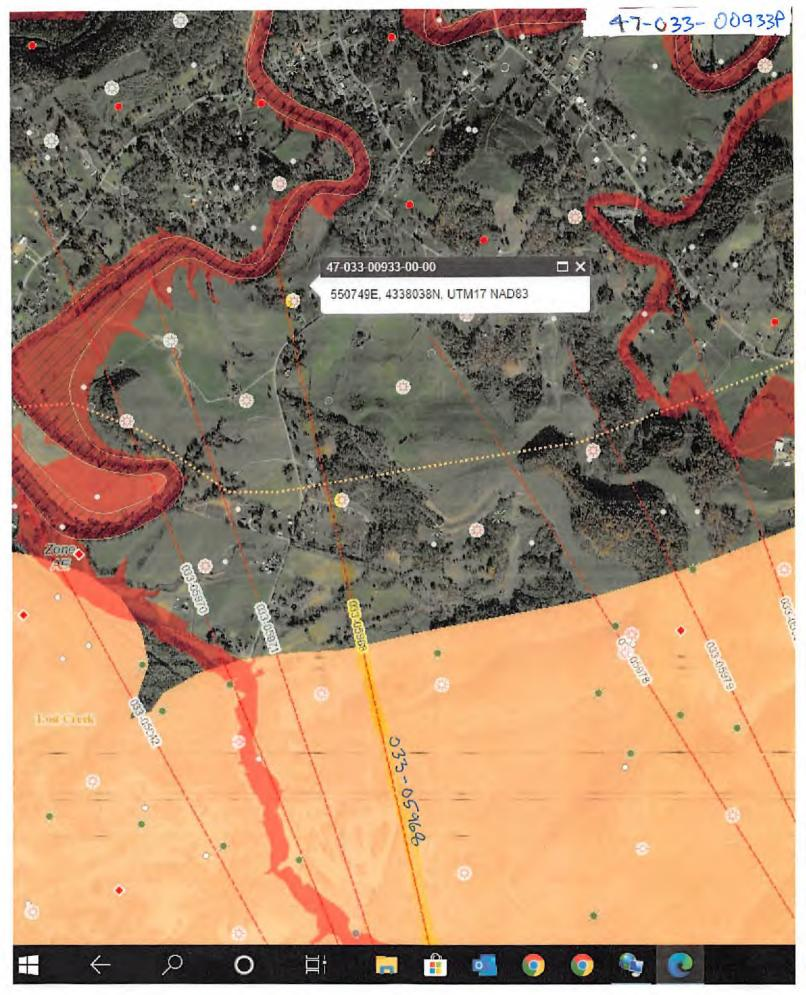
the following requirements: 1. Datum: NAD 1983, 2 height above mean set 2. Accuracy to Datum – 3. Data Collection Meth Survey grade GPS: Pos Re Mapping Grade GPS X:	ea level (MSL) — me - 3.05 meters , hod: st Processed Differer al-Time Differentia Post Processed Differer he topography may this data is correct tion required by law and Gas.	ential I ferential X ntial p showing the well to the best of my k v and the regulation	ers, Altitude of FEB WV D Environn I location. nowledge and	ECEIVED of Oil and Gas 0 1 2022 Department of mental Protection
the following requirements: 1. Datum: NAD 1983, 2 height above mean se 2. Accuracy to Datum - 3. Data Collection Meth Survey grade GPS: Pos Re Mapping Grade GPS X: 4. Letter size copy of t I the undersigned, hereby certify belief and shows all the information.	ea level (MSL) — me-3.05 meters , hod: st Processed Differentia Post Processed Differentia Post Processed Differentia Real-Time Differentia Real-Time Differentia topography may this data is correct tion required by law	ential ferential X ntial p showing the well to the best of my k	ers, Altitude of FEB WV D Environn I location. nowledge and	ECEIVED of Oil and Gas 0 1 2022
the following requirements: 1. Datum: NAD 1983, 2 height above mean set 2. Accuracy to Datum – 3. Data Collection Meth Survey grade GPS: Pos Re Mapping Grade GPS X:	ea level (MSL) — me - 3.05 meters , nod: st Processed Differe al-Time Differentia Post Processed Diff Real-Time Differer	eters. ential I ferential X ntial	ers, Altitude ^{Office} FEB WV D Environn	ECEIVED of Oil and Gas 0 1 2022
the following requirements: 1. Datum: NAD 1983, 2 height above mean se 2. Accuracy to Datum - 3. Data Collection Meth Survey grade GPS: Pos	ea level (MSL) — me - 3.05 meters , hod: st Processed Differe al-Time Differentia	eters	ers, Altitude ^{Office} FEB wv b	ECEIVED of Oil and Gas 0 1 2022
the following requirements: 1. Datum: NAD 1983, 2 height above mean se 2. Accuracy to Datum - 3. Data Collection Meth Survey grade GPS: Pos	ea level (MSL) — me - 3.05 meters , hod: st Processed Differe al-Time Differentia	eters	ers, Altitude ^{Office} FEB wv b	ECEIVED of Oil and Gas 0 1 2022
the following requirements: 1. Datum: NAD 1983, 2 height above mean so 2. Accuracy to Datum - 3. Data Collection Meth	ea level (MSL) — me - 3.05 meters . nod:	eters.	ers, Altitude ^{Office} FEB wv b	ECEIVED of Oil and Gas 0 1 2022
the following requirements: 1. Datum: NAD 1983, 2 height above mean se 2. Accuracy to Datum -	ea level (MSL) - me		ers, Altitude Office	ECEIVED of Oil and Gas
the following requirements:	Zone: 17 North, Cod	ordinate Units: met		ECEIVED
The Responsible Party named ab preparing a new well location pl above well. The Office of Oil an	at for a plugging pe	ermit or assigned Al	PI number on the that do not meet	
UTM GPS EASTING: 550,	748.91	GPS ELEVATION	_{DN:} 1,052	-
UTM GPS NORTHING: 4,3			4 0 0 0 1	
ROYALTY OWNER: Dive		uction LLC		-
SURFACE OWNER: Divo	reified Produ	uction LLC	1001	-
SURFACE OWNER: Larry	D. Myers F	Revocable T	rust	
QUADRANGLE: Weston				-
COUNTY: Harrison				
RESPONSIBLE PARTY NAM	AE: Diversife	d Productio	n LLC	
	and the same		93-44-870	-
API: 47-033-00933 FARM NAME: Hiram M		WELL NO	A-547	





RECEIVED
Office of Oil and Gas

WV Department of Environmental Protection



02/18/2022