WW-7	
8-30-06	)
West Virginia Department of H Office of Oil a WELL LOCATION	and Gas
<sub>АРІ:</sub> 47-039-00042	WELL NO.: Hardy, F. 4066
FARM NAME:	
RESPONSIBLE PARTY NAME: Pillar E	nergy LLC
	DISTRICT: Louden
QUADRANGLE: Charleston Wes	
SURFACE OWNER: Kanawha Stat	
ROYALTY OWNER: Hardy Oil & Gas LL	
UTM GPS NORTHING: 4231397.2	
110015 5	GPS ELEVATION: 1144

The Responsible Party named above has chosen to submit GPS coordinates in lieu of preparing a new well location plat for a plugging permit or assigned API number on the above well. The Office of Oil and Gas will not accept GPS coordinates that do not meet the following requirements:

- 1. Datum: NAD 1983, Zone: 17 North, Coordinate Units: meters, Altitude: height above mean sea level (MSL) meters.
- 2. Accuracy to Datum 3.05 meters
- 3. Data Collection Method:

Survey grade GPS \_\_\_\_: Post Processed Differential \_

Real-Time Differential

Mapping Grade GPS <u>/</u>: Post Processed Differential \_\_\_\_\_

Real-Time Differential

4.	Letter size copy of the topography map showing the well location.
I the und	ersigned, hereby certify this data is correct to the best of my knowledge and
belief and	d shows all the information required by law and the regulations issued and
prescribe	d by the Office of Oil and Gas.

Signature

CEO Title

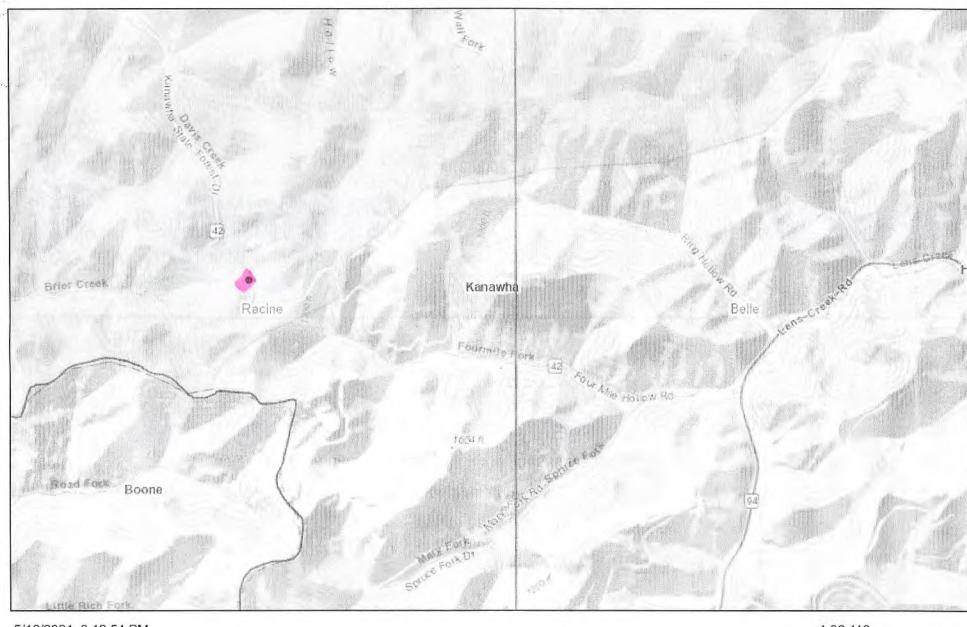
5/13/2021

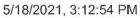
Date

07/02/2021

4

## WVGES - Topo Map Index






7.5' Quadrangles

Labels (7.5' Quadrangles)

State Boundary

Counties

County Labels



VITA, West Virginia GIS, Esri, HERE, Garmin, INCREMENT P. USGS, METI/ NASA, EPA, USDA, West Virginia Geological and Economic Survey

> West Virginia Geological and Economic Survey (WVGES) 2020