

west virginia department of environmental protection

Office of Oil and Gas 601 57th Street, S.E. Charleston, WV 25304 (304) 926-0450 fax: (304) 926-0452

Harold D. Ward, Cabinet Secretary www.dep.wv.gov

Monday, June 14, 2021
WELL WORK PLUGGING PERMIT
Vertical Plugging

PILLAR ENERGY, LLC 1244 MARTINS BRANCH RD CHARLESTON, WV 25312

Re:

Permit approval for A-10 47-039-00954-00-00

This well work permit is evidence of permission granted to perform the specified well work at the location described on the attached pages and located on the attached plat, subject to the provisions of Chapter 22 of the West Virginia Code of 1931, as amended, and all rules and regulations promulgated thereunder, and to any additional specific conditions and provisions outlined in the pages attached hereto. Notification shall be given by the operator to the Oil and Gas Inspector at least 24 hours prior to the construction of roads, locations, and/or pits for any permitted work. In addition, the well operator shall notify the same inspector 24 hours before any actual well work is commenced and prior to running and cementing casing. Spills or emergency discharges must be promptly reported by the operator to 1-800-642-3074 and to the Oil and Gas Inspector.

Upon completion of the plugging well work, the above named operator will reclaim the site according to the provisions of WV Code 22-6-30. Please be advised that form WR-38, Affidavit of Plugging and Filling Well, is to be submitted to this office within 90 days of completion of permitted well work, as should form WR-34 Discharge Monitoring Report within 30 days of discharge of pits, if applicable. Failure to abide by all statutory and regulatory provisions governing all duties and operations hereunder may result in suspension or revocation of this permit and, in addition, may result in civil and/or criminal penalties being imposed upon the operators.

Per 35 CSR 4-5.2.g this permit will expire in two (2) years from the issue date unless permitted well work is commenced. If there are any questions, please feel free to contact me at (304) 926-0450.

James A. Martin Chief

Operator's Well Number: A-10

Farm Name: JONES, H. C., ETAL

U.S. WELL NUMBER: 47-039-00954-00-00

Vertical Plugging Date Issued: 6/14/2021

PERMIT CONDITIONS

West Virginia Code § 22-6-11 allows the Office of Oil and Gas to place specific conditions upon this permit. Permit conditions have the same effect as law. Failure to adhere to the specified permit conditions may result in enforcement action.

CONDITIONS

- 1. All pits must be lined with a minimum of 20 mil thickness synthetic liner.
- 2. In the event of an accident or explosion causing loss of life or serious personal injury in or about the well or while working on the well, the well operator or its contractor shall give notice, stating the particulars of the accident or explosion, to the oil and gas inspector and the Chief within twenty-four (24) hours.
- 3. Well work activities shall not constitute a hazard to the safety of persons.
- 4. This well is under a consent order and must be plugged within two years of the date of issuance of this permit.

WW-4B Rev. 2/01

1) Date April 20	_,	2021
2) Operator's		
Well No. Jones-A-10		
3) API Well No. 47-039		- 00954

STATE OF WEST VIRGINIA DEPARTMENT OF ENVIRONMENTAL PROTECTION OFFICE OF OIL AND GAS

	OFFICE OF	OII AND GAS
	APPLICATION FOR A PER	MIT TO PLUG AND ABANDON
4)	Well Type: Oil X/ Gas/ Liqui	d injection/ Waste disposal/
	(If "Gas, Production X or Un	derground storage) Deep/ Shallow
51	Location: Elevation 656.5	Watershed Lower Kanawha
٥,	District Poca	
	District 1000	County tand Quadrangle terraine
6)	Well Operator Pillar Energy LLC	7)Designated Agent
	Address 1244 Martins Branch Rd	Address
	Charleston, WV 25312	
8)	.	
	Name Terry Urban	Name To be determined
	Address PO Box 1207	Address
	Clendenin, WV 25045	
	SAH and COAL-	for to core with Cenut whom zones in cluding Elevetive Freshwater Zones
		RECEIVED Office of Oil and Gas
		MAY 1 0 2021
		WV Department of Environmental Protection

11.740093073

RECEIVED.

1202 0 T AM

WV Department of Environmental Protection

Jones A-10 API# 47-039-00954 Elevation: 656' GL

Latitude/Longitude: 38.569211, -81.5645

Jones A-10 Well Data (Drilled 08/1942)

Casing:

10-3/4" Conductor Csg @ 72'GL POOH to 30' after setting 6"

8-5/8" Surface Csg @ 433' GL - POOH after setting 6"

7" Production Csg @ 1487' GL - Tacked in w/ 10 sks cement (bailed)

2-3/8" Production Tbg w/ rods & pump @ 1560' GL

TD:

1563'

Perforations:

Open Hole F/ 1487' - T/ 1563'

Coal:

N/A 10'. 40'

Fresh Water Shows: Salt Water Shows:

1095' & 1117'

Gas/Oil Shows:

1156', 1160', 1525'-27', & 1553'-59'

Jones A-10 Procedure:

1. Notify State Inspector, Terry Urban – (304)-549-5915 - <u>Terry.W.Urban@wv.gov</u> 24 hours prior to commencing operations.

2. Prep Jones A-10 location.

3. MIRU service rig, steel pits, and other ancillary equipment.

RECEIVED
Office of Oil and Gas

MAY 1 0 2021

4. TOOH w/ rods & tbg.

Perform csg Freepoint test on 7".

6. RIH w/ work string to 50-75' below 7" csg depth.

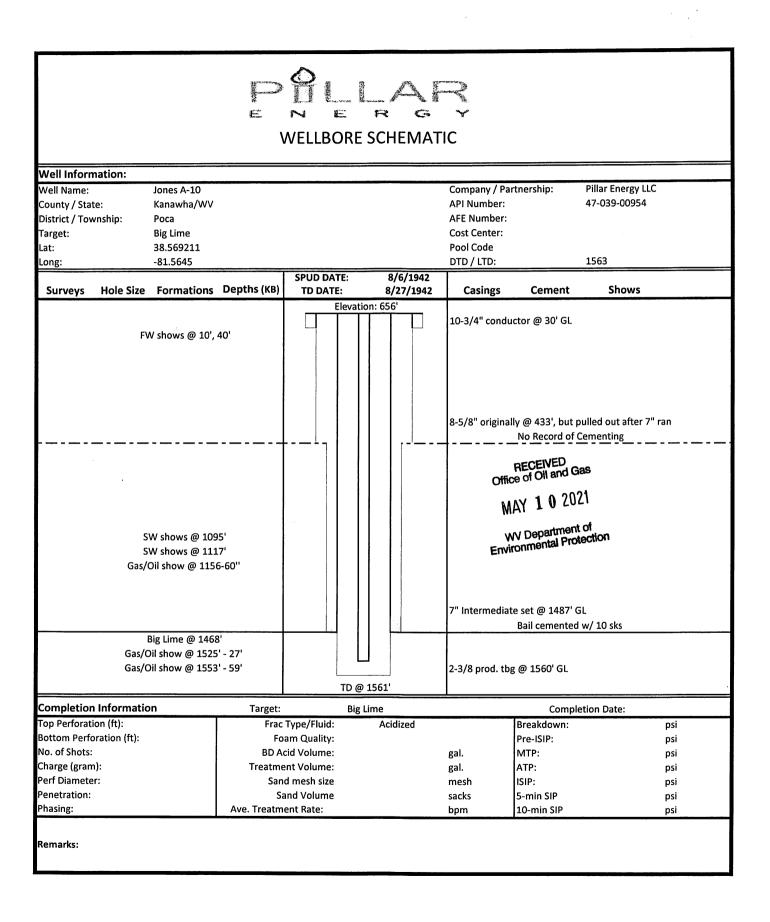
WV Department of Environmental Protection

7. Pump 5 BBI 6% gel.

8. Set 150' cement plug F/ 1550' T/ 1400'. (Csg shoe @ 1487').

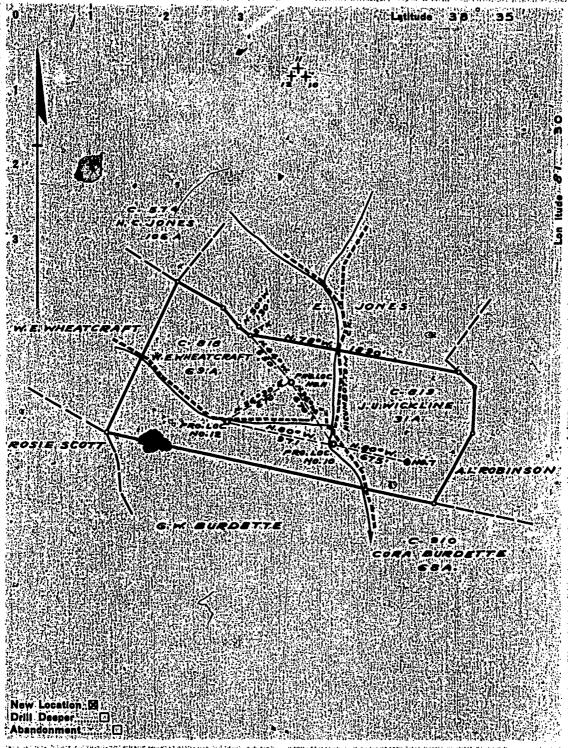
- 9. TOOH to 1000', WOC 8 hrs, RIH & tag plug, add cement if needed.
- 10. Circulate 6% gel from TOC to surface.
- 11. 7" Casing will be ripped and removed from well bore where free. The following cement plugs set will be set, with the order depending on where casing is free and able to be removed. Cement plugs will be tagged 8 hrs after pumping, with 6% gel spotted between each plug.
 - a. 100' plug across from casing rip, 50' below and 50' above rip.
 - b. 200' plug F/ 1200' T/ 1000'. Perforations required at 1200', 1150', & 1100' if 7" csg is still present.
 - c. 100' plug F/700' T/600'. Perforations required at 700' if 7" csg is still present.
 - d. 100' surface plug F/ 100' T/ surface. Perforations required at 100' & 50' if 7" csg is still present.
- 12. Erect a monument to WV DEP specifications (CSR 35-4-5.5 sub "b").
- 13. Reclaim location and roads to WV DEP Specifications.

And the 510.21



streather.

06/18/2021



Company COLUMBIAN CA

Address BOX 873 CMARESTON W.YA

Farm HOMER: FT L

Tract Acres 274 Lease Ne.

Well (Farm) No. 10 - 11 - 12 Serial No.

Elevation (Spirit Level) 7 - 0

Quadrangle KENNA SE

County KAN WHA District POC

STATE OF WEST VIRGINIA DEPARTMENT OF MINES OIL AND GAS DIVISION CHARLESTON

WELL LOCATION MAP

e Denotes location of well on United States Topographic Mape, lecale 1 to 82,500, latitude and longitude lines being represented

						470	3 9 0 0
	Pomi 96-)		DEPARTME	West Virginia NT OF MIN			
	NOTICE	of Propo	*	ATION O		o gas Wi	CEIVED 1948-10 Gas
	Money Co Jane	n, W. Va. a à Norio Be d		7		MAY 0 Wy Deb Environmen	I 0 2021
	Delbers Co Je		Jane Je Ye		MANE OF WELL	OPERATOR	1966101
		Ro Via OPERATOR OR COAL OW!	(4) (20) (4)		July 25, Proposed 1		19 18
	C. C. Blackel	ADDRESS ADDRESS ASSESS ASSES ASSESS ASSES ASSESS ASSESS ASSESS ASSESS ASSES ASSE	eskablya Sakablya	\ <u></u>	Posts		District
3	CY	THE & MINERAL RIGHT		Well N	35		
	The unde	rsigned well opers	or is entitled a	AND CONTRACTOR	· American	arm or tract of	
0.	Golum	ing fee title theret	1000	de by	Co. James,	ded on the 151	, to • ; •
	Book St.	page d plat was prepare	d by a compete		of the County C	0	
	and County about and marks. The unders	ve named, determin igned well operator said form or tract	ed by survey ar is informed a	id courses and o nd believes the	listances from t	wo permanent p perators operati	oints, or ing beds
	aries of the sam Coal operators o The above a desire to make t	e, who have mappe r coal owners (if a named coal operato o such proposed loc	d their working my) above names as or coal owner ation or which	gs and filed thei ed as addressees rs (if any) are they are requir	r maps as requir notified that a ed to make by S	ed by law, excep ny objections the ection 3 of said	ting the ney may Code if
	that forms for promptly on red	well at said propos be received by, or f otice and accompan use in making su ucst and that all so	ch objections v ch objections m	vill be furnished but set forth as	d to them by the definitely as is	e Department o	of Mines sible the
	posed location a	nds on which such bould be moved to paragraph is to b is notice and the	overcome same	Marian de la companya			
	named coal oper	day with the mail	rs at their aboung or delivery	re shown respect	the Department	tuy=	= Delore,
	treather a long to the contraction of the contracti	10 10 10 10 10 10 10 10 10 10 10 10 10 1			O. W. Ven wat or z 1916	Posten, Su	p°t.
	Theo, B. Doly Familia Chirling	Constitution of the consti	Address of Well Operate		erlosten, cnv os et Tirrinia	TOWN	
	Great of a state of the control of t	Fil no such object for and social ith issue to the well by the coal operators	tions be filed or said plat by the operator a drilling to the location.	he found by the	department of m	ines, within said posed location, the plat; that no o	period of o depart- bjections
	Approved and the	well operator author	ized to proceed t	o drill at said loc	kan-95		
			•		1		

KAN-954 PERMIT NUMBER 06/18/2021

4.5			N. 18 (1872)	200	45.73.00
1	NO MARKET	31071413	100		
1 OI	r vyp c	S DIVISI	OU WIN	21.5	4371
	2.34 . 25:	3, 17, 3	1. 11. 11.	35.00	
DEHV	RTMEN	THOR	MINES:	(1) 7-34-5	$\sim KV$
50 S 37 37 10	4.50	1. 1. 1. 1. 1. 1. 1. 1. 1. 1. 1. 1. 1. 1	g entrick.		(ASS) (3)

1.		NVC01		20.45
950	il or	44170	ATHORY	
			,,,,,,,,,,,	.,,,,,,,,,,,,,,,,,,,,,,,,,,,,,,,,,,,,,,

/18/2021

NOTICE OF PROPOSED LOCATION OF OIL AND GAS WELL

GENTENTS

Control of the party and p County , C. Tun Der Habit Of Minis

Obarleston W. Va.

C. Tun Der Habit Of Minis

Obarleston W. Va.

C. Tun Der Habit Of Minis

C. Tun Der Habit Of Minis

C. Tun Der Habit Of Minis

Annual Minis

Cont Office of Minis

Cont Office

riencist. The undersigned well operator is entitled to drill upon the above named farm or tract of land for The Court of the C

in the oldes of the County Clerk for said County in Columbian Comeri Comeri Comering and recorded on the Asia, day oil and gas, having fee title filerele, (or as the ease neat be) under granters was dated the 160 made by to

whook

The enclosed plat was prepared by a competent engined; and shows the proposed location of a well
to be drilled for oil and gas; by the undersigned well courses and algebrases rous two permanent points, or
and County above named determined by survey and courses and algebrases rous two permanent points, or
the date of the county and the courses and algebrases are two permanent points, or
the date of the county and the course of the course of the county of the course of the county of the county of the course of the county of the course of the county of

The undersigned well operator is informed and believes there the up, coal operators operating bods of each bound the property of the bound of the property of the point of the

above named con operators or coal owners (11 any) are notified that any objections they may distributed to the coal operators or coal owners (12 any) are notified that any objections they may distributed to the coal operators of the coal operators in they may be the coal operators of the coal operators are an advantaged of almost within tent when their respective in copy of the coal operators are for the coers, of the coardination of almost within tent with the coardination of almost and coal operators are further notified in copy of the coardination of almost an area in making such by cettons will be furnished to the operators are further notified are area in making any objections and the coardinates of the coardinates of the coardinates are assembly as the transfer of the next paragraph is for the completed only in Department at only of delivered to the above at their coal operators of the coardinates are assembly as the coardinates of the coardinates are assembly as the property of the coardinates are assembly as an interesting the coardinates are assembly as the property of the coardinates are assembly as an interesting the coardinates.

reathle Reed & I. M.)
12113 Grant Street
Charleston, N., Ya. wire dreamon DA e de la come de por gorgeo. Controla come de carria Controla come de carria

A DESCRIPTION OF THE PROPERTY

And the first objections be alse or be tennishly the department of pulpes within said period of property is the special of the department of pulpes within said period of the special period of the special of the special operator of the lines of special proposed itention, the department of the leading period the filling of special pist, that we objections as operators to the lead therefore by the department, and that the result is not object of the lines of special proposed in the lines of special partment, and that the result is not object on the lines of special proposed in the lines of special partment, and that the result is not object on the lines of special partment, and that the result is not object on the lines of special partment, and that the result is not object on the lines of special partment, and that the result is not object on the lines of special partment, and that the result is not object on the lines of special partment, and the lines of special partment.

WW-4A Revised 6-07

1)	Date:	04/20/2021			
2)	Operator's V	Well Number			
Jone	es A-10				
3)	API Well No	.: 47 -	039	_	00954

STATE OF WEST VIRGINIA DEPARTMENT OF ENVIRONMENTAL PROTECTION, OFFICE OF OIL AND GAS NOTICE OF APPLICATION TO PLUG AND ABANDON A WELL

4) Surfa (a) Na Addro		n Run Rd.	5) (a) C	oal Operator Name Address	N/A
(b) Na Addre	ame	20020		(b) Coal Owr Name Address	ner(s) with Declaration
(c) Na Addre				Name Address	
6) Inspec Addre		25045		(c) Coal Less Name Address	eee with Declaration
Telepl	none 304-549-5915				

TO THE PERSONS NAMED ABOVE: You should have received this Form and the following documents:

- (1) The application to Plug and Abandon a Well on Form WW-4B, which sets out the parties involved in the work and describes the well its and the plugging work order; and
- (2) The plat (surveyor's map) showing the well location on Form WW-6.

The reason you received these documents is that you have rights regarding the application which are summarized in the instructions on the reverses side. However, you are not required to take any action at all.

Take notice that under Chapter 22-6 of the West Virginia Code, the undersigned well operator proposes to file or has filed this Notice and Application and accompanying documents for a permit to plug and abandon a well with the Chief of the Office of Oil and Gas, West Virginia Department of Environmental Protection, with respect to the well at the location described on the attached Application and depicted on the attached Form WW-6. Copies of this Notice, the Application, and the plat have been mailed by registered or certified mail or delivered by hand to the person(s) named above (or by publication in certain circumstances) on or before the day of mailing or delivery to the Chief.

Well Operator
By:
Its:
President

Address

1244 Martins Branch Rd
Charleston, WV 25312

Telephone

Pillar Energy LLC
Office of Oil and Gas

MAY 1 0 2021

WV Department of
Environmental Protection

Subscribed and sworn before me this

day of

HBK:1 500

OFFICIAL SEAL
NOTARY PUBLIC
STATE OF WEST VIRGINIA
Anita E. Kirk
783 Stringers Branch Road
Peytona, WV 25154

My Commission Expires June 9, 2024

Oil and Gas Privacy Notice

My Commission Expires

The Office of Oil and Gas processes your personal information, such as name, address and phone number, as a part of our regulatory duties. Your personal information may be disclosed to other State agencies or third parties in the normal course of business or as needed to comply with statutory or regulatory requirements, including Freedom of Information Act requests. Our office will appropriately secure your personal information. If you have any questions about our use of your personal information, please contact DEP's Chief Privacy Officer at depprivacyoffier@wv.gov.

RECEIVED

1893 0 T YAM

WV Department of Environmental Protection

Environmental Protection

OFFICIAL SEAL

OFFICIAL SEAL

NOTARY PUBLIC

STATE OF WEST VIRGINIA

Anna E Airk

783 Stringers Branch Road

Peytona, VAV 25154

ONY Commission Expires June 9, 2024

06/18/2021

Jones A-10 4703900954

405	U.S. Postal Service [™] CERTIFIED MAIL [®] REC Domestic Mail Only	and the second second second second
5 4	For delivery information, visit our website	at www.usps.com*.
0001 0462	Certified Mail Fee \$ 3.60 Extra Services & Fees (check box, add fee as appropriate) The turn Receipt (hardcopy) Return Receipt (electronic) Certified Mail Restricted Delivery Adult Signature Required Adult Signature Restricted Delivery \$	Postmark 4 Tiere
1810	Postage \$ 1.40 Total Postage and Fees \$ 7.85	NAME ALLE
7020	Jeffrey A Slater 627 Hicumbottom Rud Rd Charleston WV 25320 PS Form 3800, April 2015 PSN 7530-02-000-9047	See Reverse for Instructions

RECEIVED Office of Oil and Gas

MAY 1 0 2021

WV Department of Environmental Protection WW-9 (5/16)

API Number 47 -	039	_00954
Operator's Well No	٥.	.1

STATE OF WEST VIRGINIA DEPARTMENT OF ENVIRONMENTAL PROTECTION OFFICE OF OIL AND GAS

FLUIDS/ CUTTINGS DISPOSAL & RECLAMATION PLAN

Pill 5 - LLO	TOTAL & RECLAMATION TEAM
	OP Code
Watershed (HUC 10) Lower Kanawha	Quadrangle Romance uplete the proposed well work? Yes No
Do you anticipate using more than 5,000 bbls of water to com	
Will a pit be used? Yes No No If so, please describe anticipated pit waste:	\mathcal{I}
	No If so, what ml.?
Proposed Disposal Method For Treated Pit Wastes:	
Land Application (if selected prov Underground Injection (UIC Pern	nit Number)
Reuse (at API Number	
Off Site Disposal (Supply form W Other (Explain No pit to be built, Ar	W-9 for disposal location) ny well effluent will be contained in tanks and properly disposed offsite
Will closed loop systembe used? If so, describe:	
Drilling medium anticipated for this well (vertical and horizon	ntal)? Air, freshwater, oil based, etc.
-If oil based, what type? Synthetic, petroleum, etc	
Additives to be used in drilling medium?	
Drill cuttings disposal method? Leave in pit, landfill, remove	d offsite, etc. At discretion of contractor.
-If left in pit and plan to solidify what medium will b	be used? (cement, lime, sawdust)
-Landfill or offsite name/permit number?	
West Virginia solid waste facility. The notice shall be provide where it was properly disposed	d Gas of any load of drill cuttings or associated waste rejected at any ed within 24 hours of rejection and the permittee shall also disclose
on April 1, 2016, by the Office of Oil and Gas of the West V provisions of the permit are enforceable by law. Violations of or regulation can lead to enforcement action. I certify under penalty of law that I have personal application form and all attachments thereto and that, based on	d conditions of the GENERAL WATER POLLUTION PERMIT issued Virginia Department of Environmental Protection. I understand that the fany term or condition of the general permit and/or other applicable law lly examined and am familiar with the information submitted on this n my inquiry of those individuals immediately responsible for obtaining rate, and complete. I am aware that there are significant penalties for or imprisonment. Office of Oil and Gas
Company Official Signature	MAY 1 0 2021
Company Official (Typed Name) Jeff Isner	_ WV Department of
Company Official Title President	Environmental Protection
Subscribed and sworn before me this 23 day of My commission expires 30	Notary Public STATE OF WEST VIRGINIA Anita E. Kirk 783 Stringers Branch Road Peytona, WV 25154 My Commission Expires June 9, 2024 My Commission Expires June 9, 2024

AEDEIVED mice of Oil and Geo

4816 8 1 YAM

VV Department or covincemental Protection

OFFICIAL SEAL
NOTARY PUBLIC
STATE OF WEST VIRGINIA
Anita E. Kirk
783 Stringers Branch Road
Peytona. WV 25154
My Cornrission Expires June 9, 2024
My Cornrission Expires June 9, 2024

	Acres Disturbed 2	.00 Preveg etation pl	₁ 6.5
Lime according to PH test	Tons/acre or to corre	ect to pH 7.0	
Fertilizer type 10-20-20			
Fertilizer amount 500		lbs/acre	
_{Mulch} Hay or Strav	v 2	Tons/acre	
		Seed Mixtures	
Tempora	ary	Permai	nent
Seed Type	lbs/acre	Seed Type	lbs/acre
Orchard Grass	25	Orchard Grass	25
Birdsfoot Treefoil	15	Birdsfoot Treefoil	15
Ladino Clover	10	Ladino Clover	10
Photocopied section of involved /.	.5' topograpnic sneet		
Photocopied section of involved 7. Plan Approved by:			
Photocopied section of involved 7. Plan Approved by: Comments			
Plan Approved by:			
Plan Approved by:			
Plan Approved by:			RECEIVED Office of Oil and Gas
Plan Approved by:			
Plan Approved by:		Date: 5-10.21	Office of Oil and G

WW-9- GPP Rev. 5/16

NIA

I	Page	1	of	2
API Number 47 -	039		00954	
Operator's Well No				

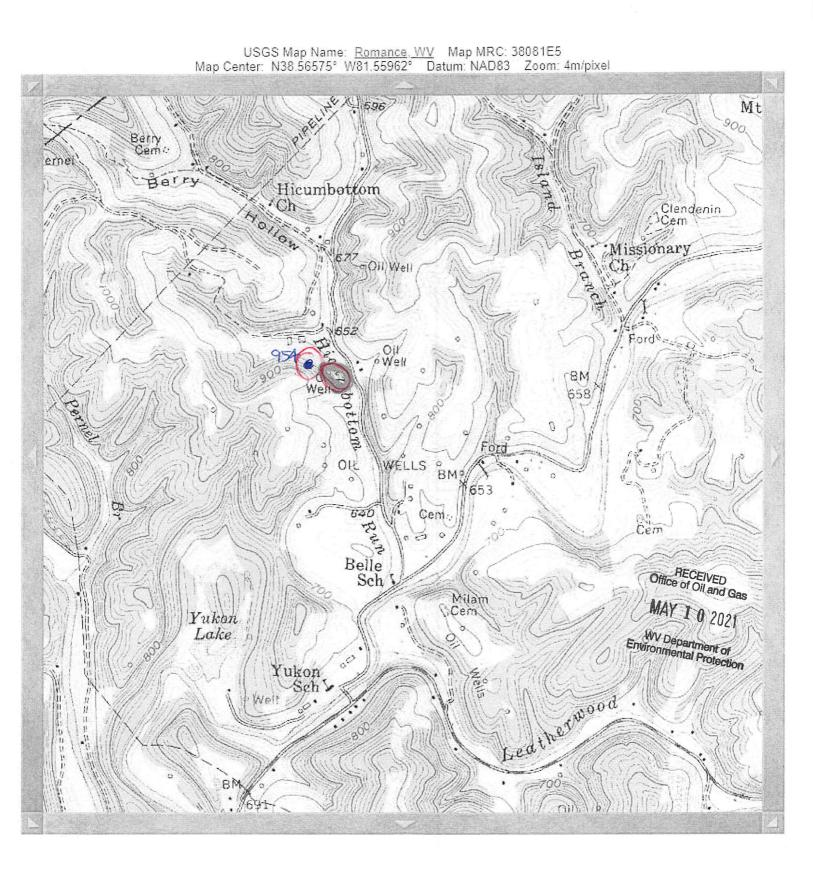
STATE OF WEST VIRGINIA DEPARTMENT OF ENVIRONMENTAL PROTECTION OFFICE OF OIL AND GAS GROUNDWATER PROTECTION PLAN

	The	
Operator Name: Pillar Energy LLC		
Watershed (HUC 10):	Quad: Romance	
Farm Name: 247		
 List the procedures used for the treatment and dischar groundwater. 	rge of fluids. Include a list of all operations	that could contaminate the
Plugging of shallow well. All residual fluids proper disposal	will be captured in portable flowb	ack tanks for
Describe procedures and equipment used to protect groups.	oundwater quality from the list of potential c	contaminant sources above.
Plugging of shallow well. All residual fluids proper disposal	will be captured in portable flowb	ack tanks for
 List the closest water body, distance to closest water discharge area. 	er body, and distance from closest Well He	ead Protection Area to the
Closest Water Body: Hicumbottom Run 628	8'+	
Summarize all activities at your facility that are alread	y regulated for groundwater protection.	
		RECEIVED Office of Oil and Gas
		MAY 1 0 2021
L		WV Department of Environmental Protection

5. Discuss any existing groundwater quality data for your facility or an adjacent property.

WW-9- GPP Rev. 5/16	N/A	Page API Number 47 - 039 Operator's Well No	2 of 2 - 00954
6. Provide a statement that no waste	material will be used for deicing or	fill material on the property.	,
			·
7. Describe the groundwater protect provide direction on how to preven	ion instruction and training to be nt groundwater contamination.	provided to the employees. Job j	procedures shall
8. Provide provisions and frequency	for inspections of all GPP elements	and equipment.	
Signature:			RECEIVED Office of Oil and Gas
Date:			MAY 1 0 2021

WV Department of Environmental Protection



WW-7 8-30-06



West Virginia Department of Environmental Protection Office of Oil and Gas

WELL LOCATION	N FURM: GPS	
API: 47-039-00954	_{well no.:} Jones A	-10
FARM NAME: Homer C. Jones		
RESPONSIBLE PARTY NAME: Trevor	L. Schaffer	
COUNTY: Kanawha	_ _{DISTRICT:} Poca	
QUADRANGLE: Romance		
SURFACE OWNER: Slater, Jeffery	/ A.	
ROYALTY OWNER: Multiple (atta	ched)	3
UTM GPS NORTHING: 4269123.30		
UTM GPS EASTING: 450824.00		50
The Responsible Party named above has chosen preparing a new well location plat for a plugging above well. The Office of Oil and Gas will not a the following requirements: 1. Datum: NAD 1983, Zone: 17 North, height above mean sea level (MSL) – 2. Accuracy to Datum – 3.05 meters 3. Data Collection Method: Survey grade GPS: Post Processed Difference of the	g permit or assigned API number of eccept GPS coordinates that do not Coordinate Units: meters, Altitude meters.	n the meet
Real-Time Differen		RECEIVED Office of Oil and Gas
Mapping Grade GPS: Post Processed I		MAY 1 0 2021
4. Letter size copy of the topography: I the undersigned, hereby certify this data is corr belief and shows all the information required by prescribed by the Office of Oil and Gas.	map showing the well location. Er ect to the best of my knowledge an	
Pour 1 Shaller CO	4/20/20)21
Signature	Title Date	

District: 24 - POCA County: 20 - KANAWHA NRA#: 20 - 2416160834

SCHEDULE 1.

Well / Lease Name:

0000010502 / JONES #9

Producer Name:

PILLAR ENERGY LLC

Address:

1244 MARTINS BRANCH RD

DBA, Attn, Agent:

KAREN JONES

Land Book Acreage:

163

CHARLESTON

State:

25312

Phone: 681-205-8599 EXT 106

Email: karen.jones@pillarenergy.com

Lease Acreage:

163

Number of Wells:

SCHEDULE 2.

Production Information Calendar Year 2019

Well Status	API Number	Initial Prod. Date	Total BBLs	Total MCF	Total Oil Receipts	Total Gas Receipts	W/I Oil Receipts	W/I Gas Receipts	Producing Prod. Formation Days
Active	00834	09/01/1941	0	0	0	0	0	0	BIG LIME 365
				Totals	0	0	0	0	

County: 20 - KANAWHA District: 24 - POCA NRA #: 20 - 2416160834

County: 20 - NAMAMMA			District. 24 - 1 COX		1110111. 20 2110100004	
SCHEDULE 3.						
Owner's Name			Address	Code	Interest	Income
0000010502 - JONES #3			1244 MARTINS BRANCH RD CHARLESTON, WV 25312	WI	0.8750000000	0
BERRY, KATHERINE L		_	6161 ISLA STREET W MELBOURNE, FL 32904	RI	0.0026250000	0
BLACKSHIRE, GENEVA E	D Ges	WAN Department of Environmental Protection	33 RIVERMOUNT LANE CHARLESTON, WV 25312	RI	0.0114000000	0
BLANKENSHIP, VIRGINIA D	CEIVE FOIL BI	V Departm	PO BOX 2308 MYRTLE BEACH, SC 295782308	RI	0.0241780000	0
BURDETTE, CASTELLA F	Offic	MAI WV D Environn	NO ADDRESS SISSONVILLE, WV 25320	RI	0.0022200000	0
BURDETTE, FREDA			5 UPPER DARTMOUTH AVE CHARLESTON, WV 25301	RI	0.0007366600	0
BURDETTE, LEWIS E			8133 SISSONVILLE DRIVE SISSONVILLE, WV 25320	RI	0.0007366600	0
BURDETTE, RONALD J			4925 SPENCER ROAD LEROY, WV 25252	RI	0.0007366600	0
COMER, MABEL				RI	0.0022200000	0
ERSKINE, RONALD D			C/O LISA FISHER GUARDIAN 1633 FRANKLIN AVE CHARLESTON, WV 25311-2122	RI	0.0008815000	0
GILLISPIE, LORENA K			2 WALNUT COURT DUNBAR, WV 250641723	RI	0.0017630000	0

County: 20 - KANAWHA	District: 24 - POCA		NRA #: 20 - 2416160834	
GOOD, MARGARET	BOX 5 ADVENT, WV 25231	RI	0.0001430000	0
HAGUE, THOMAS G	7429 CINNAMON DRIVE INDIANAPOLIS, IN 46237 Office of Oil and Gas WA Department of WA DO BOX 427	RI	0.0022100000	0
HARDING, GLADYS	7429 CINNAMON DRIVE INDIANAPOLIS, IN 46237 606 SILL AVENUE CUYAHOGA FALLS, OH 44221 MAY 1 0 2021 WAY Department of MAY 1 0 2021 WAY DEPARTMENT OF THE COUNTY OF THE CO	RI	0.0001430000	0
HOLLAR, YVONNE M	PO BOX 427 HURRICANE, WV 25526	RI	0.0001124300	0
JACKSON, CHARLES A	7 DUNE RIDGE LANE ISLE OF PALMS, SC 29451	RI	0.0022500000	0
JACKSON, JAMES A	2025 HUBER ROAD CHARLESTON, WV 25314	RI	0.0005630000	0
JACKSON, JOHN D	8677 SYLVAN DRIVE MELBOURNE, FL 32904	RI	0.0042220000	0
JACKSON, LARRY A	1614 FIDDLERS MARSH DRIVE MT PLEASANT, SC 29464	RI	0.0005630000	0
JONES, CHARLES W	1036 RED OAK STREET CHARLESTON, WV 25302	RI	0.0026250200	0
JONES, ERNIE E	DEWAYNE H JONES EXEC	RI	0.0023580000	0
JONES, MARIE B	710 JEFFERSON ROAD SOUTH CHARLESTON, WV 25309	RI	0.0241780000	0
JONES, ROBERT L	5400 BIG TYLER RD VILLAGE HILL BLDG 4 APT 102 CROSS LANES, WV 25313	RI	0.0026250000	0

County: 20 - KANAWHA	District: 24 - POCA		NRA#: 20 - 2416160834	
JOPLIN, THELMA	796 DAYTON STREET AKRON, OH 44310	RI	0.0001430000	0
MAGAW, REX R	RT 2 BOX 112 HURRICANE, WV 25526	stection IN	0.0011100000	0
MAGAW, WAYNE R	1247 CONIFER COVE LANE WEBSTER, NY 14580	WV Department of Environmental Protection 図 図 図	0.0011100000	0
MATHEWS, IRENE	6161 ISLA STREET W MELBOURNE, FL 32904	W E	0.0026250000	0
MCLAUGHLIN, LORI L	PO BOX 691261 STOCKTON, CA 95269	RI	0.0023580000	0
MOLES, JAMES E	PO BOX 23 POCA, WV 25159	RI	0.0001124300	0
MOLES, ROBERT H	3500 WASHINGTON ST W CHARLESTON, WV 25387	RI	0.0001124300	. 0
MOLES, STEPHEN	1347 PLEASANTDALE RD KINGWOOD, WV 26537	RI	0.0001124300	0
MOLES, VIRGINIA E	502 SILVER OAKS DR NITRO, WV 25143	RI	0.0001124300	0
MYERS, ELMER	BOX 170 CICERONE RT	RI	0.0001430000	0
MYERS, JAMES	SISSONVILLE, WV 25320 BOX 189A CICERONE RT	RI	0.0001430000	0
MYERS, KAYLA	SISSONVILLE, WV 25320	RI	0.0001440000	0

		NRA#: 20 - 2416160834	
400 BUNDY AVE EAST CANTON, OH 44730	RI	0.0001430000	0
629 TWP ROAD BOX 150 SULLIVAN, OH 44880	RI RI	0.0001430000	0
EIVED OII and G	ntal Prote	0.0001430000	0
BOX 82B LOONEYVILLE, WV 25259	WV Dep	0.0001430000	0
207 MAPLE STREET N RIPLEY, WV 25271	RI	0.0001430000	0
1794 FOX LAKE ROAD ORVILLE, OH 44667	RI	0.0002630000	0
124 S MAIN STREET RITTMAN, OH 44270	RI	0.0002630000	0
,	RI	0.0002630000	0
r	RI	0.0002630000	0
140 STERLING STREET CRESTON, OH 44217	RI	0.0002630000	0
20 HORSESHOE BEND ROAD CHARLESTON, WV 25320	RI	0.0015740000	0
5400 BIG TYLER RD 2201 CROSS LANES, WV 25313	RI	0.0001124300	0
	EAST CANTON, OH 44730 629 TWP ROAD BOX 150 SULLIVAN, OH 44880 BOX 82B LOONEYVILLE, WV 25259 207 MAPLE STREET N RIPLEY, WV 25271 1794 FOX LAKE ROAD ORVILLE, OH 44667 124 S MAIN STREET RITTMAN, OH 44270 140 STERLING STREET CRESTON, OH 44217 20 HORSESHOE BEND ROAD CHARLESTON, WV 25320 5400 BIG TYLER RD 2201	EAST CANTON, OH 44730 629 TWP ROAD BOX 150 SULLIVAN, OH 44880 BOX 82B LOONEYVILLE, WV 25259 207 MAPLE STREET N RIPLEY, WV 25271 1794 FOX LAKE ROAD ORVILLE, OH 44667 124 S MAIN STREET RITTMAN, OH 44270 RI 140 STERLING STREET CRESTON, OH 44217 20 HORSESHOE BEND ROAD CHARLESTON, WV 25320 5400 BIG TYLER RD 2201 RI RI RI RI RI RI RI RI RI R	EAST CANTON, OH 44730 629 TWP ROAD BOX 150 SULLIVAN, OH 44880 RI 0.0001430000 RI 0.0001430000 RI 0.0001430000 RI 0.0001430000 RI 0.0002630000 RI 0.00026300000 RI 0.00026300000 RI 0.00026300000 RI 0.00026300000 RI 0.00015740000 RI 0.00015740000 RI 0.00015740000 RI 0.0001124300

County: 20 - KANAWHA	District: 24 - POCA		N	NRA#: 20 - 2416160834	
PLEVA, JEANETTE M	PO BOX 137 TAD, WV 25201	1 U ∠U∠I partment of intal Protection	RI	0.0008994200	0
PORTER, MARIE	, WO	LU 2 Departme nental Pr	RI	0.0022200000	0
SKAGGS, VELMA	446 WESTMORELAND DRIVE STEPHENS CITY, VA 226552558	MAY I ww Dep Environmen	RI	0.0022200000	0
SMITH, KATHERYN A	•		RI	0.0002630000	0
SOULSBY, NELLE E	C/O DAVID SOULSBY 138 LESLIE PLACE SCOTT DEPOT, WW 25560		RI	0.0008815000	0
WHEATCRAFT, BARRY	113 ACORN DRIVE CHARLESTON, WV 25312		RI	0.0015740000	0
WHEELHOUSE, CAROLYN D	1000 EVEREST STREET CLERMONT, FL 34711		RI	0.0155100000	0
			Totals:	1.000000000	0