

west virginia department of environmental protection

Office of Oil and Gas 601 57<sup>th</sup> Street, S.E. Charleston, WV 25304 (304) 926-0450 fax: (304) 926-0452

Harold D. Ward, Cabinet Secretary www.dep.wv.gov

Monday, May 3, 2021 WELL WORK PERMIT Horizontal 6A / New Drill

HG ENERGY II APPALACHIA, LLC 5260 DUPONT ROAD

PARKERSBURG, WV 26101

Re: Permit approval for EVANS 1213 N-4H 47-041-05720-00-00

This well work permit is evidence of permission granted to perform the specified well work at the location described on the attached pages and located on the attached plat, subject to the provisions of Chapter 22 of the West Virginia Code of 1931, as amended, and all rules and regulations promulgated thereunder, and to any additional specific conditions and provisions outlined in the pages attached hereto. Notification shall be given by the operator to the Oil and Gas Inspector at least 24 hours prior to the construction of roads, locations, and/or pits for any permitted work. In addition, the well operator shall notify the same inspector 24 hours before any actual well work is commenced and prior to running and cementing casing. Spills or emergency discharges must be promptly reported by the operator to 1-800-642-3074 and to the Oil and Gas Inspector.

Please be advised that form WR-35, Well Operators Report of Well Work is to be submitted to this office within 90 days of completion of permitted well work, as should form WR-34 Discharge Monitoring Report within 30 days of discharge of pits, if applicable. Failure to abide by all statutory and regulatory provisions governing all duties and operations hereunder may result in suspension or revocation of this permit and, in addition, may result in civil and/or criminal penalties being imposed upon the operators.

Per 35 CSR 4-5.2.g this permit will expire in two (2) years from the issue date unless permitted well work is commenced. If there are any questions, please feel free to contact me at (304) 926-0450.

Chief

Operator's Well Number: EVANS 1213 N-441 Farm Name: JAMES M. & SUZANNE L. E U.S. WELL NUMBER: 47-041-05720-00-00 Horizontal 6A New Drill Date Issued: 5/3/2021

Promoting a healthy environment,

# PERMIT CONDITIONS

West Virginia Code § 22-6A-8(d) allows the Office of Oil and Gas to place specific conditions upon this permit. Permit conditions have the same effect as law. <u>Failure to adhere to the specified permit</u> conditions may result in enforcement action.

### CONDITIONS

- 1. This proposed activity may require permit coverage from the United States Army Corps of Engineers (USACE). Through this permit, you are hereby being advised to consult with USACE regarding this proposed activity.
- 2. If the operator encounters an unanticipated void, or an anticipated void at an unanticipated depth, the operator shall notify the inspector within 24 hours. Modifications to the casing program may be necessary to comply with W. Va. Code § 22-6A-5a (12), which requires drilling to a minimum depth of thirty feet below the bottom of the void, and installing a minimum of twenty (20) feet of casing. Under no circumstance should the operator drill more than one hundred (100) feet below the bottom of the void or install less than twenty (20) feet of casing below the bottom of the void.
- 3. When compacting fills, each lift before compaction shall not be more than 12 inches in height, and the moisture content of the fill material shall be within limits as determined by the Standard Proctor Density test of the actual soils used in specific engineered fill, ASTM D698, Standard Test Method for Laboratory Compaction Characteristics of Soil Using Standard Effort, to achieve 95 % compaction of the optimum density. Each lift shall be tested for compaction, with a minimum of two tests per lift per acre of fill. All test results shall be maintained on site and available for review.
- 4. Operator shall install signage per § 22-6A-8g (6) (B) at all source water locations included in their approved water management plan within 24 hours of water management plan activation.
- 5. Oil and gas water supply wells will be registered with the Office of Oil and Gas and all such wells will be constructed and plugged in accordance with the standards of the Bureau for Public Health set forth in its Legislative rule entitled *Water Well Regulations*, 64 C.S.R. 19. Operator is to contact the Bureau of Public Health regarding permit requirements. In lieu of plugging, the operator may transfer the well to the surface owner upon agreement of the parties. All drinking water wells within fifteen hundred feet of the water supply well shall be flow tested by the operator upon request of the drinking well owner prior to operating the water supply well.
- 6. Pursuant to the requirements pertaining to the sampling of domestic water supply wells/springs the operator shall, no later than thirty (30) days after receipt of analytical data provide a written copy to the Chief and any of the users who may have requested such analyses.
- 7. 24 hours prior to the initiation of the completion process the operator shall notify the Chief or his designee.
- 8. During the completion process the operator shall monitor annular pressures and report any anomaly noticed to the chief or his designee immediately.
- 9. If any explosion or other accident causing loss of life or serious personal injury occurs in or about a well or well work on a well, the well operator or its contractor shall give notice, stating the particulars of the explosion or accident, to the oil and gas inspector and the Chief, within 24 hours of said accident.
- 10. During the casing and cementing process, in the event cement does not return to the surface, the oil and gas inspector shall be notified within 24 hours.

# **PERMIT CONDITIONS**

11. The operator shall provide to the Office of Oil and Gas the dates of each of the following within 30 days of their occurrence: completion of construction of the well pad, commencement of drilling, cessation of drilling, completion of any other permitted well work, and completion of the well. Such notice shall be provided by sending an email to DEPOOGNotify@wv.gov.

WW-6B (04/15) API NO. 47-\_\_\_\_

OPERATOR WELL NO. Evans 1213 N-4H Well Pad Name: Evans 1213

# STATE OF WEST VIRGINIA DEPARTMENT OF ENVIRONMENTAL PROTECTION, OFFICE OF OIL AND GAS WELL WORK PERMIT APPLICATION

1) Well Operator: HG Energy	y II Appalachia, L	494519932	Lewis	Freeman	Camden 7.5'
		Operator ID	County	District	Quadrangle
2) Operator's Well Number: E	vans 1213 N-4H	Well F	Pad Name: E	vans 1213	
3) Farm Name/Surface Owner:	James & Suzanne	Evans Public R	oad Access:	Mare Run Rd	at CR 10/9
4) Elevation, current ground:	1233' E	levation, propose	ed post-constr	ruction: 1227'	
5) Well Type (a) Gas <u>x</u> Other	Oil	Ur	derground S	torage	
(b)If Gas Sh	allow x	Deep			
He	orizontal x				
6) Existing Pad: Yes or No No	0		_		0 1 -71 -71
<ol> <li>Proposed Target Formation( Marcellus at 6709'/6791' and</li> </ol>		E		ed Pressure(s):	BS 1-26-21
8) Proposed Total Vertical Dep	oth: 6760'				
9) Formation at Total Vertical		S			
10) Proposed Total Measured I	Depth: 21,878'				
11) Proposed Horizontal Leg L	ength: 13,407'				
12) Approximate Fresh Water	Strata Depths:	60', 136', 151'	, 200'	_	
13) Method to Determine Fresh	h Water Depths:	Nearest offset v	vell data, (47	7-041-01847, 1	786, 1233)
14) Approximate Saltwater De	pths: None found				
15) Approximate Coal Seam D	epths: 220', 445', 650	",800', 805' (Surface o	asing is being ext	ended to cover the co	al in the DTI Storage Field)
16) Approximate Depth to Pos			12000		
17) Does Proposed well location directly overlying or adjacent t		ms Yes		No X	
(a) If Yes, provide Mine Info	: Name:				
	Depth:				
	Seam:				
	Owner:				

Page 1 of 3



API NO. 47-\_\_\_\_-OPERATOR WELL NO. Evans 1213 N-4H Well Pad Name: Evans 1213

WW-6B (04/15)

# 18)

# CASING AND TUBING PROGRAM

TYPE	<u>Size</u> (in)	<u>New</u> <u>or</u> <u>Used</u>	Grade	<u>Weight per ft.</u> <u>(lb/ft)</u>	<u>FOOTAGE: For</u> <u>Drilling (ft)</u>	INTERVALS: Left in Well (ft)	<u>CEMENT:</u> <u>Fill-up</u> (Cu. Ft.)/CTS
Conductor	30"	New	LS	157.5	120'	120'	Drilled In
Fresh Water/Coal	20"	NEW	J-55	94	1100'	1100'	CTS
Intermediate 1	13 3/8"	NEW	J-55 BTC	68	2100'	2100'	CTS
Intermediate 2	9 5/8"	NEW	J-55 BTC	40	2900'	2900'	CTS
Production	5 1/2"	NEW	P-110 HP	23	21878'	21878'	CTS
Tubing					1		
Liners							

# B.S. 1-26-21

					P		-
ТҮРЕ	Size (in)	<u>Wellbore</u> Diameter (in)	<u>Wall</u> <u>Thickness</u> <u>(in)</u>	<u>Burst Pressure</u> (psi)	Anticipated Max. Internal Pressure (psi)	<u>Cement</u> <u>Type</u>	<u>Cement</u> <u>Yield</u> (cu. ft./k)
Conductor	30"	30"	.500				Drilled In
Fresh Water/Coal	20"	26"	.438	2110	1200	Type 1, Class A	40 % excess yield = 1.20, CTS
Intermediate 1	13 3/8"	17 1/2"	.480	3450		Type 1/Class A	Lead 40% excess. Tail 0% excess
Intermediate 2	9 5/8"	12 1/4"	.395	3950		Type 1/Class A	Lead 40% excess, Tail 0% Excess Les
Production	5 1/2"	8 1/2"	.415	16240	12500	Type 1/ClassA	20% excess yield = 1.19, trail yield 1.94
Tubing							
Liners							

# PACKERS

Kind:	
Sizes:	
Depths Set:	
	BECEIVED

Office of Oil and Gas

FEB 2 2 2021

WV Department of Environmental Protection



19) Describe proposed well work, including the drilling and plugging back of any pilot hole:

Drill the vertical depth to the Marcellus at an estimated total vertical depth of approximately 6760 feet. Drill horizontal leg to estimated 13,407' lateral length, 21,878' TMD. Hydraulically fracture, stimulate and be capable of producing from the Marcellus Formation. Should we encounter an unanticipated void in the coal, we will install a minimum of 20' of casing below the void but not more than 100' below the void, set a basket and grout to surface. We plan to run an ACP above the Gantz/Dominion Storage interval to aid in sealing off and isolating the storage interval.

20) Describe fracturing/stimulating methods in detail, including anticipated max pressure and max rate:

The stimulation will be completed with multiple stages divided over the lateral length of the well. Stage spacing is dependent upon engineering design. Slickwater fracturing technique will be utilized on each stage using sand, water, and chemicals. See attached list. Maximum pressure not to exceed 12,500 psi.

21) Total Area to be disturbed, including roads, stockpile area, pits, etc., (acres): 14.36 acres

22) Area to be disturbed for well pad only, less access road (acres): 6.26 acres

23) Describe centralizer placement for each casing string:


No centralizers will be used with conductor casing. Freshwater/Coal. - centralized every 3 joints to surface. Intermediate 1 - bow Spring on every joint, will also be running ACP for isolating storage zone Intermediate 2 - bow Spring on every joint, will also be number to 100 from surface. Intermediate 2 - bow Spring on every surface and the new of the pure to surface. Run 1 spin

mediate 2 - Bow Spring on first 2 joints then every third joint to 100° from surface. uction - Run 1 spiral centralizer every 5 joints from the top of the curve to surface. Run 1 spiral centralizer every 3 joints from the 1st 5.5° long joint to the top of the curve

## 24) Describe all cement additives associated with each cement type:

Conductor +VIA, Casing to be drilled in w/ Dual Rotary Rig. Fresh Water/Coal - 15.6 ppg PNE-1 + 3% bwoc CaQL 40% Excess / Tail: 15.9 ppg PNE-1 + 2.5% bwoc CaQL zero% Excess. CTS Intermediate 2 - Lead: 15.4 ppg PNE-1 + 2.5% bwoc CaQL 40% Excess. Tail: 15.9 ppg, PNE-1 + 2.5% bwoc CaQL zero% Excess. CTS Production - Lead: 15.4 ppg POZ:-PNE-1 + 2.5% bwoc CaQL 40% Excess. Tail: 15.9 ppg, PNE-1 + 2.5% bwoc CaQL zero% Excess. CTS Production - Lead: 14.5 ppg POZ:-PNE-1 + 0.3% bwoc CACL + 0.75 gal/sk FP13L + 0.3% bwoc MPA170, Tail: 14.8 ppg PNE-1 + 0.35% bwoc R3 + 0.75 gal/sk FP13L + 50% bwoc ASCA1 + 0.5% bwoc MPA170 20% Excess, Lead Yield=1.19, Tail Yield=1.94, CTS

## 25) Proposed borehole conditioning procedures:





+

÷

# HG Energy II Appalachia, LLC Evans 1213 Well Pad (N-1H, N-2H, N-3H, S-4H, S-5H, S-6H) Cement Additives

	Material Type	etteren ettere	CAS # Ingredient name	%	CAS number
		portland cement with	Portland cement:	90 - 100	65997-15-1
		early compressive	Calcium oxide	1-5	1305-78-8 1309-48-4
		strength properties.	Magnesium oxide Crystalline silica: Quartz (SiO2)	1-5	14808-60-7
Premium NE-1	Portland Cement		Al Annual and a force!		1
		Commonly called gel, it is		1.00	loss and the
		a clay material used as a	Ingredient name	%	CAS number 1302-78-9
		cement extender and to	bentonite Crystalline silica: Quartz (SIO2)	90 - 100 5 - 10	14808-60-7
		control excessive free		A. Microsoft	
entonite	Extender	water.			
	And a state of the				
		A powdered, flaked or pelletized material used	Ingredient name	%	CAS number
		to decrease thickening	Calcium chloride	90 - 100	10043-52-4
		time and increase the rate			
Jahren Chlanda	Accelerator	of strength development			
lcium Chloride	Accelerator				
		Graded (3/8 to 3/4 inch)	Ingredient name	%	CAS number
		cellophane flakes used as a lost circulation material.	No hazardous ingredient		
ello Flake	Lost Circulation	a lost disculation material.			
	deserve and when				
		FP-13L is a clear liquid			
		organic phosphate			
		antifoaming agent used in	Terrer Street energy	1%	CAS number
		cementing operations. It	Ingredient name Tributyl phosphate	90 - 100	126-73-8
		is very effective minimizing air	Tribuly prospriate		
		entrapment and			
		preventing foaming			
		tendencies of latex			
0,121	Foam Preventer	systems.			
P-13L	Poarn Prevencer		In one direct in the	%	CAS number
		Used to retard cement	Ingredient name Sucrose	90 - 100	57-50-1
Granulated Sugar	Retarder	returns at surface.		1.2.1.5	Parteria
		A proprietary product			
		that provides expansive properties and improves			
		bonding at low to	Ingredient name	%	CAS number
		moderate	Calcium magnesium oxide	90 - 100	37247-91-9
		temperatures.			
C-1		Multi-purpose polymer			
		additive used to control	Ingredient name	%	CAS number
		free fluid, fluid loss,	No hazardous ingredient		
104 170	Continue	rheology, and gas			
MPA-170	Gas Migration	migration.			
		A synthetic pozzolan,			
		(primarily Silicon Dioxide).			
		When blended with cement, Pozzolan can be			A
		When blended with cement, Pozzolan can be used to create	Ingredient name	CEIVED 5 10	CAS number
		cement, Pozzolan can be used to create lightweight cement		CEIVED 5-10	CAS number 14808-60-7 1305-78-8
		cement, Pozzolan can be used to create lightweight cement slurries used as either a	Crystalline silica: Quartz (SIO2) RE Calcium oxide Office of	f Oil and	14808-60-7
		cement, Pozzolan can be used to create lightweight cement	Crystalline silica: Quartz (SIO2) RE Calcium oxide Office of		14808-60-7
		cement, Pozzolan can be used to create lightweight cement slurries used as either a filler slurry or a sulfate	Crystalline silica: Quartz (SIO2) Office o Calcium oxide	celved f Oil and 학생 2 2 2021	14808-60-7
oz (Fly Ash)	Base	cement, Pazzolan can be used to create lightweight cement slurries used as either a filler slurry or a sulfate resistant completion	Crystalline silica: Quartz (SIO2) Office o Calcium oxide	celved f Oil and 학생 2 2 2021	14808-60-7
oz (Fly Ash)	Base	cement, Pazzolan can be used to create lightweight cement slurries used as either a filler slurry or a sulfate resistant completion cement.	Crystalline silica: Quartz (SIO2) Office o Calcium oxide	f Oil and	14808-60-7
oz (Fly Ash)	Base	cement, Pazzolan can be used to create lightweight cement slurries used as either a filler slurry or a sulfate resistant completion	Crystalline silica: Quartz (SIO2) Office o Calcium oxide	celved f Oil and 학생 2 2 2021	14808-60-7
oz (Fly Ash)	Base	cement, Pozzolan can be used to create lightweight cement slurries used as either a filler slurry or a sulfate resistant completion cement. A low temperature retarder used in a wide range of slurry	Crystalline silica: Quartz (SiO2) Office of FEB	2 2 2021	14808-60-7 1305-78-8
Poz (Fly Ash)	Base	cement, Pazzolan can be used to create lightweight cernent slurries used as either a filler slurry or a sulfate resistant completion cement. A low temperature retarder used in a wide range of slurry formulations to extend	Crystalline silica: Quartz (SIO2) Office of Calcium oxide Office of FEB WV De Environm Ingredient name Organic acid sait	2 2 2021	14808-60-7 1305-78-8 CAS number
		cement, Pozzolan can be used to create lightweight cement slurries used as either a filler slurry or a sulfate resistant completion cement. A low temperature retarder used in a wide range of slurry	Crystalline silica: Quartz (SIO2) Office of Calcium oxide Office of FEB WV De Environm Ingredient name Organic acid sait	2 2 2021	14808-60-7 1305-78-8 CAS number
	Base Retarder	cement, Pazzolan can be used to create lightweight cernent slurries used as either a filler slurry or a sulfate resistant completion cement. A low temperature retarder used in a wide range of slurry formulations to extend	Crystalline stilca: Quartz (SIO2) Office o Calcium oxide Office o FEB WV De Environm Ingredient name Organic acid sait	2 2 2021	14808-60-7 1305-78-8 CAS number Trade secret.
		cement, Pazzolan can be used to create lightweight cernent slurries used as either a filler slurry or a sulfate resistant completion cement. A low temperature retarder used in a wide range of slurry formulations to extend	Crystalline stilca: Quartz (SIO2) Office o Calcium oxide Office o FEB WV De Environm Ingredient name Organic acid sait	2 2 2021 epartment of ental Protection	CAS number Trade secret.
		cement, Pazzolan can be used to create lightweight cernent slurries used as either a filler slurry or a sulfate resistant completion cement. A low temperature retarder used in a wide range of slurry formulations to extend	Crystalline silica: Quartz (SIO2) Office o Calcium oxide Office o FEB WV De Environm Ingredient name Organic acid sait	2 2 2021	14808-60-7           1305-78-8           CAS number           Trade secret.           CAS number           111-76-2
Poz (Fly Ash) 3-3		cement, Pazzolan can be used to create lightweight cernent slurries used as either a filler slurry or a sulfate resistant completion cement. A low temperature retarder used in a wide range of slurry formulations to extend	Crystalline silica: Quartz (SIO2) Calcium oxide FEB WV De Environm Ingredient name Organic acid sait Ingredient name 2-Butoxyethanol Proprietary surfactant D-Glucopyranose, oilgomeric, C10-16-alkyl glycosides	2         2         2021           epartment of ental Protection         %           40 - 50         %           20 - 30 10 - 20 5 - 10         %	CAS number Trade secret.
		cement, Pazzolan can be used to create lightweight cernent slurries used as either a filler slurry or a sulfate resistant completion cement. A low temperature retarder used in a wide range of slurry formulations to extend the slurry thickening time.	Crystalline silica: Quartz (SIO2) Office o Calcium oxide Office o FEB WV De Environm Ingredient name Organic acid sait Ingredient name 2-Butoxyethanol Propietary surfactant D-Glucopyranose, oilgomeric, C10-16-alkyl glycosides Alkylarytsulfonate amine sait	2         2         2021           sparment of ental Protection         %           40 - 50         %	14808-60-7           1305-78-8           CAS number           Trade secret.           CAS number           111-76-2           Trade secret.

ERGY										1213 I Marcellus Sha Lewis Cor		05720		
					-		1213 N	I-4H SH	Ĺ	14	205092.25N 17780	21.99E		
Ground E	levat	ion		1227.	6'		1213	N-4H LF	0	14	206623.74N 17810	18.77E		
Azı	n			340.52	9°		1213 N	-4H BH	Ľ	14	219259.51N 17765	53.77E		
WELLBORE	DIAGR	AM	HOLE	CASING	GEOLOGY	TOP	BASE	MUD	CEMENT	CENTRALIZERS	CONDITIONING	COMMENTS		
disadanat.	-							· · · · · · · · · · · · · · · · · · ·						
			.30"	30" 157.5#				AID	N/A, Casing to be drilled	N/A	Ensure the hole is clean at	Conductor casing = 0.5" w		
		x	.30*	LS	Conductor	0	120	AIR	in w/ Dual Rotary Rig	N/A	TD.	thickness		
				20"	Fresh Water	13.0 ppg FIAL=1 + 378	Centralized every 3	Once casing is at setting depth, circulate a minimum	Surface casing = 0.438" w					
		x	X	X	26"	20" 94# J-55	Kittaning Coal	800	805	AIR	bwoc CaCl 40% Excess	joints to surface	of one hole volume with Fresh Water prior to	thickness Burst=2110 psi
					Fresh Water Protection	0	1100		Yield=1.20 / CTS		pumping cement.	Bullet 2119 par		
	0.5				Little Lime	1474	1494		Lead: 15.4 ppg PNE-1 +	Bow Spring on every joint	Once casing is at setting	·		
				13-3/8" 68# J-55 BTC	Big Lime	1524	1594	AIR / KCL	2.5% bwoc CaCl 40% Excess / Tail: 15.9		depth, Circulate and condition at TD. Circulate a minimum of one hole	Intermediate casing = 0.480		
		x	17.5"		Injun / Gantz (Storage)	1594 / 1866	1692 / 1926	Salt Polymer	ppg PNE-1 + 2.5% bwoc	*will also be running ACP for isolating		wall thickness Burst=3450 psi		
	1				Intermediate 1	0	2100	1 cijino.	CaCl zero% Excess. CTS	storage zone*	volume prior to pumping cement.			
x		x	-		Fifty / Thirty Foot	1978 / 2075	1998 / 2102		Land dE dama DNE da		Once casing is at setting			
					Gordon Stray / Gordon	2120/2156	2154 / 2232	AIR / KCL	Lead: 15.4 ppg PNE-1 + 2.5% bwoc CaCl	Bow Spring on first 2 9 joints then every third	depth, Circulate and	Intermediate casing = 0.39		
		×	12.25"	9-5/8" 40# J-55 BTC	5th Sand	2369	2409	9 Salt Polymer Polymer CaCl	the second se		condition mud at TD. Circulate a minimum of one	wall thickness		
x					Bayard / Warren	2449 / 2771	2479 / 2796				hole volume prior to pumping cement.			
					Intermediate 2	0	2900		zero% Excess. CTS					
x	x				Speechley	3076	3096							
			8.75" Vertical		Balltown	3286	3346	AIR /	and the second					
		1	6.75 Venical	-	Benson	4386	4411	9.0ppg SOBM	Lead: 14.5 ppg POZ:PNE-1 + 0.3%	top of the curve to surface.				
									bwoc R3 + 1% bwoc	aunace.				
					Rhinestreet	6009	6279		EC1 + 0.75 gal/sk FP13L + 0.3% bwoc		Once on bottom/TD with casing, circulate at max			
				5.4/01	Cashaqua	6279	6379		MPA170		allowable pump rate for at	Production casing = 0.41 wall thickness		
×m	X	0		5-1/2" 23#	Middlesex	6379	6411	11.5ppg-	Tail: 14.8 ppg PNE-1 + 0.35% bwoc R3 + 0.75		least 2x bottoms up, or until returns and pump	Burst=16240 psi		
Win	旧	Office of C	8.5" Curve	P-110 HP	West River	6411	6482	12.5ppg SOBM	gal/sk FP13L + 50%	Due d seizel sesterliner	pressures indicate the hole is clean. Circulate a	Note:Actual centralizer		
	B	REC		CDC HTQ	Burkett	6482	6492	SOBM	bwoc ASCA1 + 0.5% bwoc MPA170	Run 1 spiral centralizer every 3 joints from the	minimum of one hole	schedules may be change due to hole conditions		
lepi	00	00			Tully Limestone	6492	6600	0	20% Excess	1st 5.5" long joint to the				
E In	00	OIL and			Hamilton	6600	6753		Lead Yield=1.19 Tail Yield=1.94	top of the curve.	cement.			
oro	202				Marcellus	6709	6791	11.5ppg-	CTS					
Department of mental Protection	22	Gas	8.5" Lateral		TMD / TVD (Production)	21877	6760	12.5ppg SOBM						
XE	X		v	X	Onondaga V	6791 ×	1	V	×	×	x	X		
	L	10.0.00	X	X		X		Х	X	X	A .			
		LP @ 676	50' TVD / 8471' MD			8.5" Hole - Cement 5-1/2" 23# P-110				+/-134	06' ft Lateral	TD @ +/-6760' TVD +/-21877' MD		
X		-	Х	Х	X	Х		Х	Х	X	Х	X=centralizers		

API Number 47 -

Operator's Well No. Evans 1213 N-4H

### STATE OF WEST VIRGINIA DEPARTMENT OF ENVIRONMENTAL PROTECTION OFFICE OF OIL AND GAS

### FLUIDS/ CUTTINGS DISPOSAL & RECLAMATION PLAN

Operator Name HG Energy II Appalachia, LLC	OP Code 494501907
Watershed (HUC 10) Middle West Fork Creek	Quadrangle Big Isaac 7.5'
Do you anticipate using more than 5,000 bbls of water to co Will a pit be used? Yes <u>No</u> No If so, please describe anticipated pit waste: NA	omplete the proposed well work? Yes No
Will a synthetic liner be used in the pit? Yes Proposed Disposal Method For Treated Pit Wastes	No If so, what ml.?
Land Application	
Underground Injection (UIC Pe	rmit Number)
Reuse (at API Number TBD - At m	ext anticipated well
Off Site Disposal (Supply form)	WW-9 for disposal location)
Other (Explain	
Will closed loon system he used? If so describe: Yes, cuttings	and fluids will be collected in a closed loop system, re-used or hauled to an approved disposal site or landfill.

Drilling medium anticipated for this well (vertical and horizontal)? Air, freshwater, oil based, etc. Vertical-Air, Air(KCL, Air(SOBM, Horizontal-SOBM

-If oil based, what type? Synthetic, petroleum, etc. Synthetic

Additives to be used in drilling medium? Water, Soap, KCI, Barite, Base Oil, Wetting Agents

Drill cuttings disposal method? Leave in pit, landfill, removed offsite, etc. Approved Landfill

-If left in pit and plan to solidify what medium will be used? (cement, lime, sawdust) NA

-Landfill or offsite name/permit number? See Attached

Permittee shall provide written notice to the Office of Oil and Gas of any load of drill cuttings or associated waste rejected at any West Virginia solid waste facility. The notice shall be provided within 24 hours of rejection and the permittee shall also disclose where it was properly disposed.

I certify that I understand and agree to the terms and conditions of the GENERAL WATER POLLUTION PERMIT issued on August 1, 2005, by the Office of Oil and Gas of the West Virginia Department of Environmental Protection. I understand that the provisions of the permit are enforceable by law. Violations of any term or condition of the general permit and/or other applicable law or regulation can lead to enforcement action.

I certify under penalty of law that I have personally examined and am familiar with the information submitted on this application form and all attachments thereto and that, based on my inquiry of those individuals immediately responsible for obtaining the information, I believe that the information is true, accurate, and complete. I am aware that there are significant penalties for submitting false information, including the possibility of fine or imprisonment.

Company Official Signature Diane White	RECEIVED Office of Oil and Gas
Company Official (Typed Name) Diane White Company Official Title Agent	FEB 2 2 2021
Subscribed and sworn before me this 19th day of January	WV Department of Environmental Protection , 20 21
Casard Boachin My commission expires 7 31 2022	Notary Public OFFICIAL SEAL STATE OF WEST VIRGINIA NOTARY PUBLIC CASSIDY A. BOARDMAN 5301 130 570 772 021

Form	WW-9

HC Energy II Appalachia LLC

# Operator's Well No. Evans 1213 N-4H

ment: Acres Disturbed 14.36	Prevegetation pF	I
3 Tons/acre or to correct to pH	6.5	
-20-20		
500 <sub>It</sub>	os/acre	
2 <sub>Tons/</sub>	acre	
<u>See</u> mporary	The second s	nent
lbs/acre	Seed Type	lbs/acre
40	Tall Fescue	40
5	Ladino Clover	5
	3 Tons/acre or to correct to pH 20-20 500 It 2 Tons/ <u>See</u> mporary Ibs/acre 40	3 Tons/acre or to correct to pH       6.5         20-20       500         20-20       Ibs/acre         2 Tons/acre       Seed Mixtures         Perma         Ibs/acre         Seed Mixtures         Perma         Ibs/acre         Seed Type         40       Tall Fescue

Attach:

Maps(s) of road, location, pit and proposed area for land application (unless engineered plans including this info have been provided). If water from the pit will be land applied, include dimensions (L x W x D) of the pit, and dimensions (L x W), and area in acreage, of the land application area.

Photocopied section of involved 7.5' topographic sheet.

Baux

Plan Approved by:

Comments: Pre-seed/mulch as soon as reasonably possible per regulation.

# Upgrade E&S if needed per WV DEP E&S manual.

Title: Oil & Gas Inspector

Date: 1-26-21

Office of Oil and Gas

Field Reviewed?

) Yes (

) No

WV Department of Environmental Protection

05/07/2021

# **Cuttings Disposal/Site Water**

# Cuttings --Haul off Company:

Eap Industries, Inc. DOT # 0876278 1575 Smith Two State Rd. Atlasburg, PA 15004 1-888-294-5227

Waste Management 200 Rangos Lane Washington, PA 15301 724-222-3272

Environmental Coordination Services & Recycling (ECS&R) 3237 US Highway 19 Cochranton, PA 16314 814-425-7773

Disposal Locations:

Apex Environnemental, LLC Permit # 06-08438 11 County Road 78 Amsterdam, OH 43903 740-543-4389

Westmoreland Waste, LLC Permit # 100277 111 Conner Lane Belle Vernon, PA 15012 724-929-7694

Sycamore Landfill Inc. Permit #R30-079001 05-2010 4301 Sycamore Ridge Road Hurricane, WV 25526 304-562-2611

Max Environnemental Technologies, Inc. Facility Permit # PAD004835146 / 301071, 233 Max Lane Yukon, PA 25968 724-722-3500

Max Environnemental Technologies, Inc. Facility Permit # PAD05087072 / 301359 200 Max Drive Bulger, PA 15019 724-796-1571

Waste Management Kelly Run Permit # 100663 1901 Park Side Drive Elizabeth, PA 15037 412-384-7569

Waste Management South Hills (Arnoni) Permit # 100592 3100 Hill Road Ubrary, PA 15129 724-348-7013 412-384-7569

Waste Management Arden Permit # 100172 200 Rangos Lane Washington, PA 15301 724-222-3272

Waste Management Meadowfill Permit # 1032 1488 Dawson Drive Bridgeport, WV 26330

Brooke County Landfill Permit # SWF-103-97 / WV 0109029 Rd 2 Box 410 Colliers, WV 26035 304-748-0014 05/07/2021

RECEIVED Office of Oil and Gas

FEB 2 2 2021

WV Department of Environmental Protection

. . .

Wetzel County Landfill Permit # SWF-1021-97 / WV 0109185 Rt 1 Box 156A New Martinsville, WV 26035 304-455-3800

Energy Solutions, LLC Permit # UT 2300249 423 West 300 South Suite 200 Salt Lake City, UT 84101

Energy Solutions Services, Inc. Permit # R-73006-L24 1560 Bear Creek Road Oak Ridge, TN 37830

Northern A-1 Environnemental Services Permit ID MID020906814 3947 US 131 North, PO Box 1030 Kalkaska, MI 49646 231-258-9961

Water Haul off Companies:

Dynamic Structures, Clear Creek DOT # 720485 3790 State Route 7 New Waterford, OH 44445 330-892-0164

Nabors Completion & Production Services Co. PO Box 975682 Dallas, TX 75397-5682

Select Energy Services, LLC PO Box 203997 Dallas, TX 75320-3997

Nuverra Environmental Solutions 11942 Veterans Memorial Highway Masontown, WV 26542

Mustang Olifield Services LLC PO Box 739 St. Clairsville, OH 43950

Wilson's Outdoor Services, LLC 456 Cracraft Road Washington, PA 15301

**Disposal Locations:** 

Solidification Waste Management, Arden Landfill Permit # 100172 200 Rangos Lane Washington, PA 15301 724-225-1589

Solidification/Incineration Soil Remediation, Inc. Permit # 02-20753 6065 Arrel-Smith Road Lowelville, OH 44436 330-536-6825

Adams #1 (Buckeye Brine, LLC) Permit # 34-031-2-7177 23986 Airport Road Coshocton, OH 43812 740-575-4484 512-478-6545 CMS of Dalaware Inc. DBA CMS Olifield Serv 301 Commerce Drive Moorestown, NJ 08057

Force, Inc. 1380 Rte. 286 Hwy. E, Suite 303 Indiana, PA 15701

Solo Construction P.O. Box 544 St. Mary's, WV 26170

Equipment Transport 1 Tyler Court Carlisie, PA 17015

Myers Well Service, ...... 2001 Ballpark Court Export, PA 15632

Burns Drilling & Excavating 618 Crabappie Road P.O. Box Wind Ridge, PA 15380 RECEIVED Office of Oil and Gas

FEB 2 2 2021

WV Department of Environmental Protection

•

Nichlos 1-A (SWIW #13) Permit # 3862 300 Cherrington Pkwy, Suite 200 Coraopolis, PA 15108 412-829-7275

Groselle (SWIW #34) Permit # 4096 Rt. 88 Garrettsville, OH 713-275-4816

Kemble 1-D Well Permit # 8780 7675 East Pike Norwich, Oh 43767 614-648-8898 740-796-6495

05/07/2021

Adams #2 (Buckeye Brine, LLC) 2205 Westover Road Austin Tx 78703 Permit # 34-031-2-7178 740-575-4484 512-478-6545

Adams #3 (Buckeye Brine, LLC) Permlt #34-031-2-7241-00-00 2630 Exposition, Suite 117 Austin, TX 78703 512-478-6545

Mozena #1 Well (SWIW # 13) Permit # 34-157-2-5511-00-00 5367 E. State Street Newcomerstown, OH 43832 740-763-3966

Goff SWD #1 (SWIW # 27) Permit # 84-119-2-8776-000 300 Cherrington Pkwy, Suite 200 Coraopolis, PA 15108 412-329-7275

SOS D#1 (SWIW #12) Permit # 34-059-2-4202-00-00 Silcor Oilfield Services, Inc. 2939 Hubbard Road Youngstown, PH 44505

Dudley #1 UIC (SWIW #1) Permit # 34-121-2-2459-00-00 Select Energy Services, LLC 7994 S. Pleasants Hwy St. Marys, WV 26170 304-665-2652; OH UIC #1 Bu keye UIC Barnesville 1 & 2 CNX Gas Corr., any, LLC 1000 Consol Energy Drive Permit # 34-013-2-0609-00-00 Permit # 34-013-2-0614-00-00 304-323-6568

US Steele 11385 Permit # 47-001-00561 200 Evergreen Drive Waynesburg, PA 15730 304-323-6568

. .....

Chapin #7 UIC (SWIW #7) Permit # 34-083-2-4197-00-00 Elkhead Gas& Oil Company 12163 Marne Rd. NE Newark, OH 43055 740-763-3966

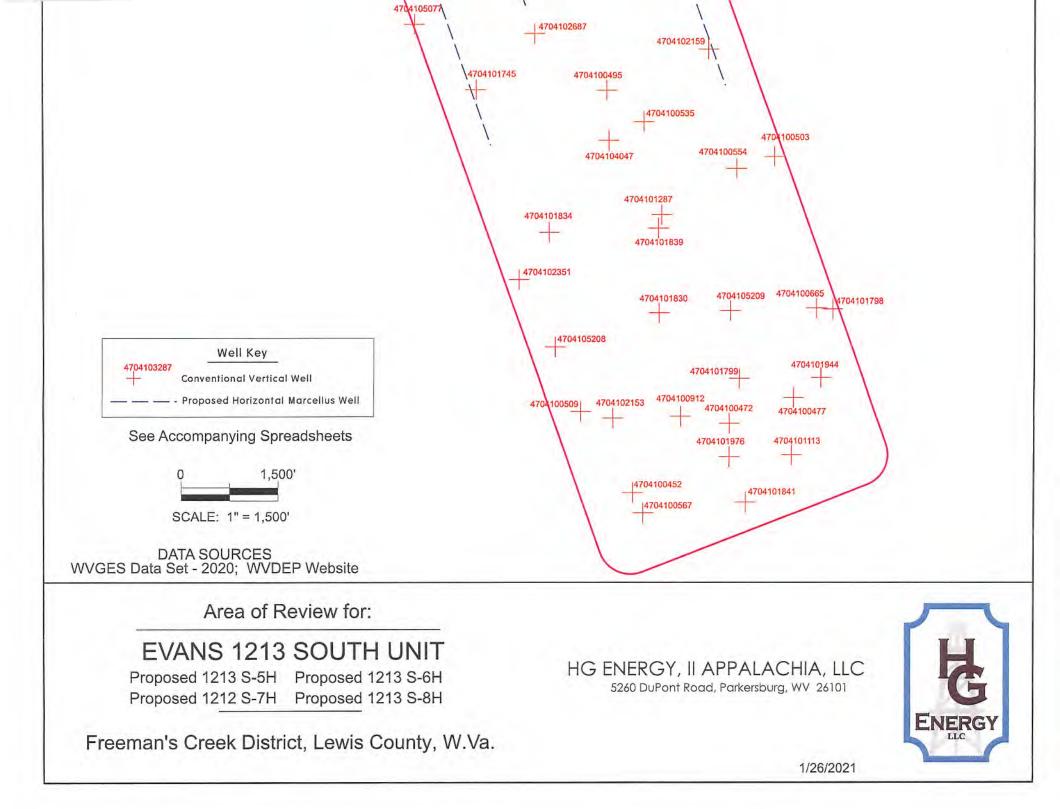
Office of Oil and Gas

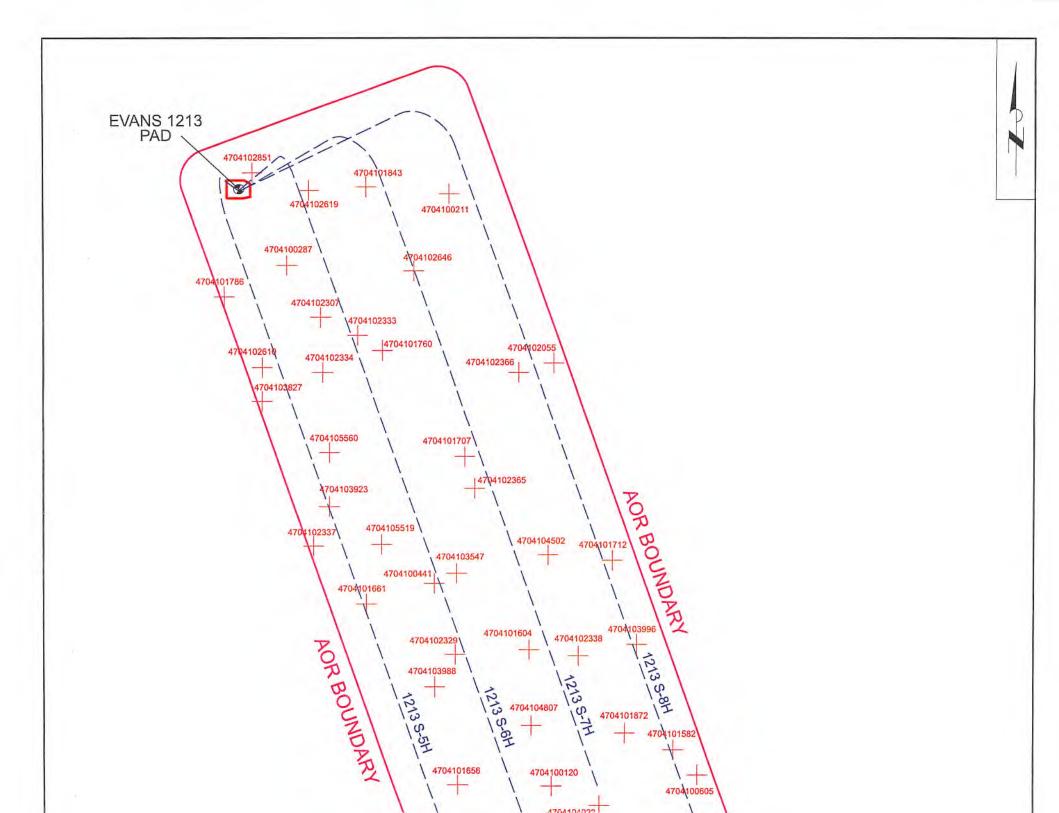
··· FEB 2 2 2021

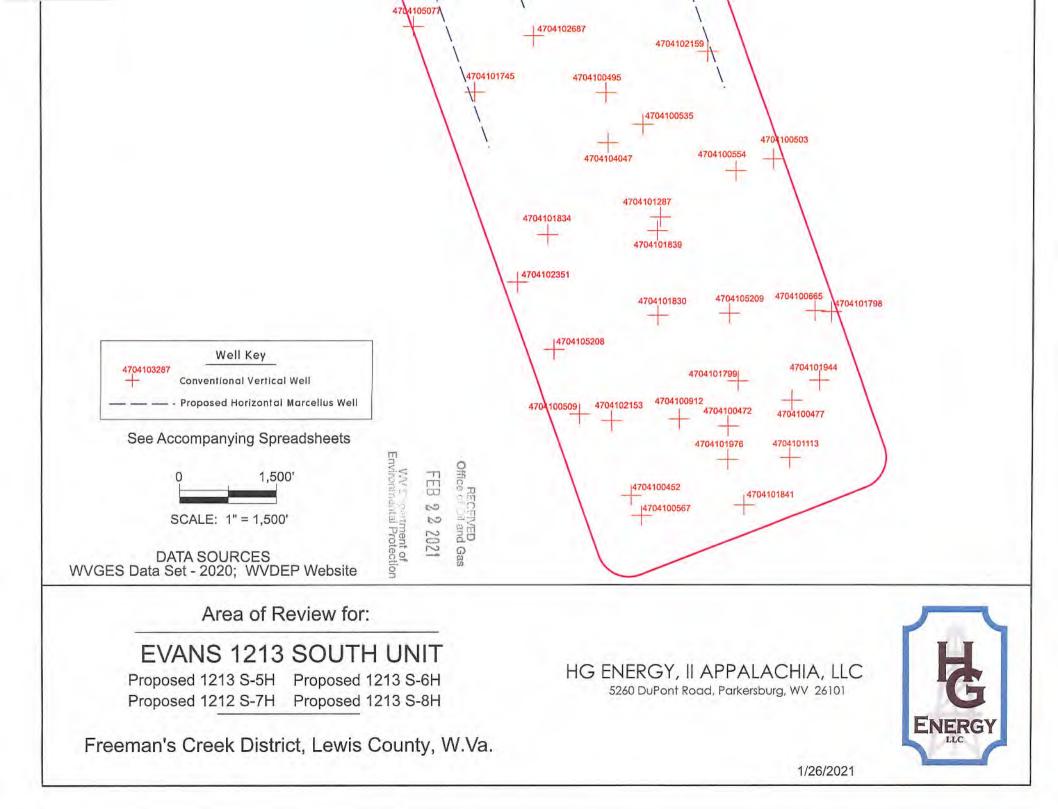
WV Department of Environmental Protection

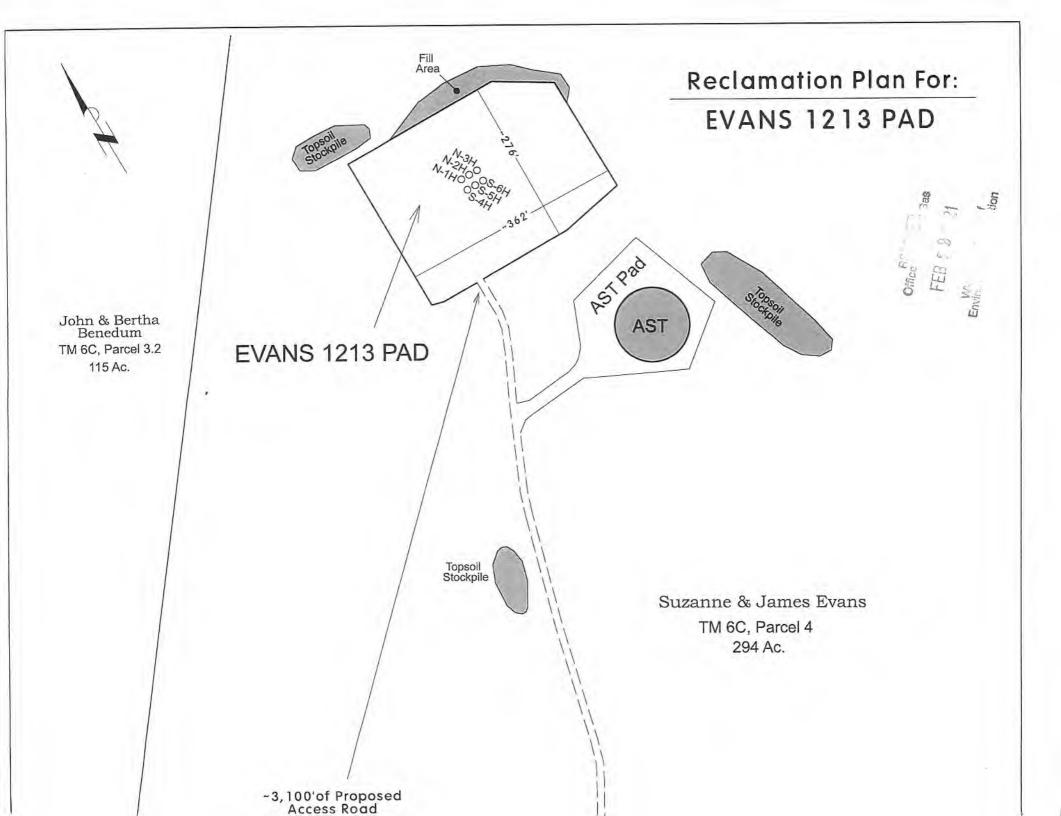
05/07/2021

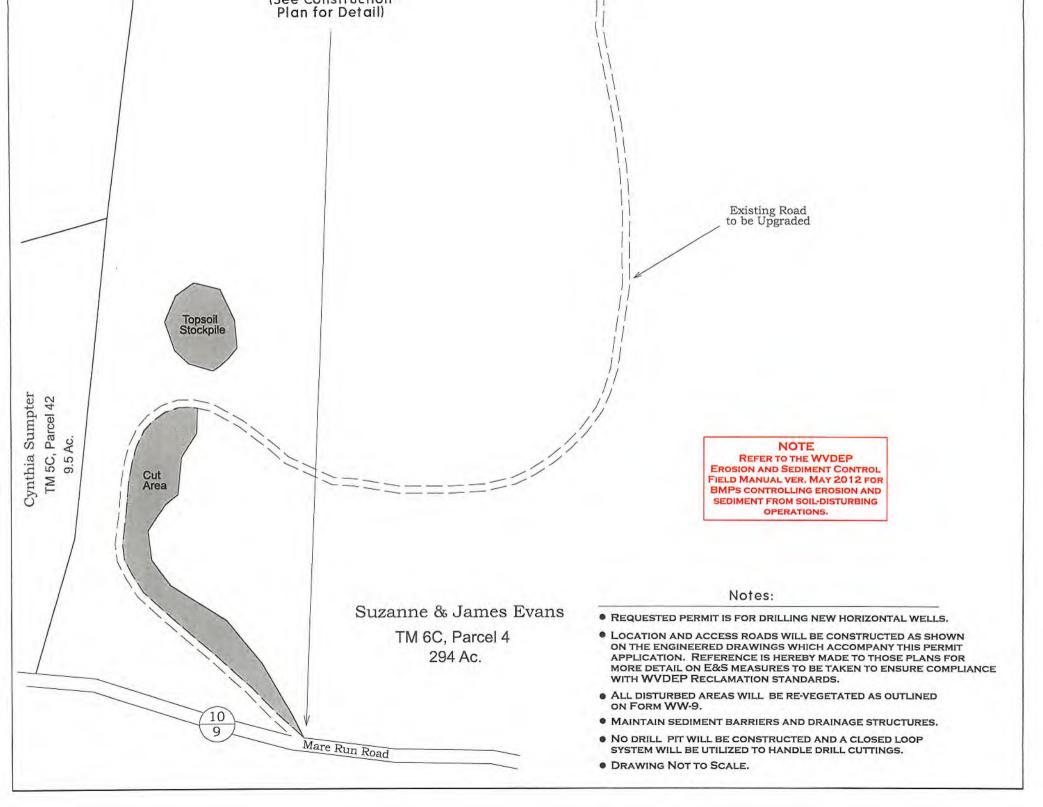












			EVA	EXISTING WELLS LOCATED WITHIN NS 1213 SOUTH UNIT AND PROPOS			3H			
СТ	API	COUNTY	FARM	OPERATOR NAME	FORMATION NAME	WELL TYPE	TVD	STATUS	LATITUDE	LONGITUDE
1	4704100120	Lewis	J W Norris	Dominion Energy Transmission, Inc.	Big Injun (Grnbr)	Dry w/ Gas Show	1642	PLUGGED	39.089997	-80.498156
2	4704100211	Lewis	J S Morris	Dominion Energy Transmission, Inc.	Hampshire Grp	Storage	2010	ACTIVE	39,115375	-80.503538
3	4704100287	Lewis	M C Burnside	Dominion Energy Transmission, Inc.	Fifth	Storage	2322	ACTIVE	39.112338	-80.512384
4	4704100441	Lewis	Pearl Stalnaker 1	UNKNOWN	Up Devonian	Gas	2440	ABANDONED	39.098698	-80.504468
5	4704100452	Lewis	Lyle Randolph et al	Diversified Resources, Inc.	Hampshire Grp	Gas w/ Oil Show	1885	ACTIVE	39.067474	-80.493864
6	4704100472	Lewis	J L J Bailey Heirs 1	Deran Resources, Inc.	Price Fm & equivs	Gas	1413	ACTIVE	39.070419	-80,488579
7	4704100477	Lewis	Judson Bailey 1	Law, David W.	Big Injun (Grnbr)	not available	1.1.1	ABANDONED	39.071500	-80.485059
8	4704100495	Lewis	S H Bailey 1	David Bowyer	Price Fm & equivs	Gas w/ Oil Show	1456	ACTIVE	39.084700	-80.495140
9	4704100503	Lewis	J J Bailey 2	Geo Energy,LLC	Price Fm & equivs	Gas w/ Oil Show	1385	ACTIVE	39.081831	-80,486044
10	4704100509	Lewis	V Green	LuRay Land, Inc.	Hampshire Grp	Dry w/ Gas Show	2629	PLUGGED	39.070954	-80.496657
11	4704100535	Lewis	S H Bailey 2	David Bowyer	Price Fm & equivs	Gas	1427	ACTIVE	39.083337	-80.493134
12	4704100554	Lewis	Douglas Butcher Hrs 1	Lippizan Petroleum, Inc.	Price Fm & equivs	Gas	1477	ACTIVE	39.081324	-80.488106
13	4704100567	Lewis	V Green	LuRay Land, Inc.	Undf PRICE blw INJN	Gas	1554	PLUGGED	39.066604	-80.493306
14	4704100605	Lewis	L Reger	Bower, Hall and Wetzel	Price Fm & equivs	Gas	1781	PLUGGED	39.090446	-80.490179
15	4704100665	Lewis	J L J Bailey Heirs 2	Deran Resources, Inc.	Price Fm & equivs	Gas	1481	ACTIVE	39.075325	-80,483775
16	4704100912	Lewis	T Lee Hudkins	Alliance Petroleum Co. LLC	Big Injun (Grnbr)	Gas	1536	ACTIVE	39.070727	-80.491227
17	4704101113	Lewis	Lester Linger	Alliance Petroleum Co. LLC	Big Injun (Grnbr)	Gas	1586	ACTIVE	39.069055	-80.485195
18	4704101287	Lewis	T L Hudkins	Charity Gas, Inc.	Undf PRICE blw INJN	Gas	1686	ABANDONED	39.079366	-80.492196
19	4704101582	Lewis	James R/Mary L Myers	Alliance Petroleum Co. LLC	Greenland Gap Fm	Gas	4520	ACTIVE	39.091520	-80.491493
20	4704101604	Lewis	William J. Roff	Alliance Petroleum Co. LLC	Brallier	Gas	4300	ACTIVE	39.095839	-80.499322
21	4704101656	Lewis	James R. Myers	Alliance Petroleum Co. LLC	Benson	Gas	4226	ACTIVE	39.090080	-80,503268
22	4704101661	Lewis	James H Hall Trst	Dominion Energy Transmission, Inc.	Greenland Gap Fm	Gas	4393	ACTIVE	39.097816	-80.508177
23	4704101707	Lewis	Abram Gaston	Dominion Energy Transmission, Inc.	Benson	Gas	4230	ACTIVE	39.104124	-80.502768
24	4704101745	Lewis	J W Kemper	Alliance Petroleum Co. LLC	Benson	Gas	4511	ACTIVE	39.084753	-80.502277
25	4704101760	Lewis	L E Gall	Dominion Energy Transmission, Inc.	Benson	Gas	4380	ACTIVE	39.108664	-80.507231
26	4704101786	Lewis	James Morrow Evans	Dominion Energy Transmission, Inc.	Greenland Gap Fm	Gas	4450	ACTIVE	39,111007	-80.515806
27	4704101798	Lewis	J L Bailey Heirs	Ross & Wharton Gas Co., Inc.	Benson	Gas	4302	ACTIVE	39.075283	-80.482886
28	4704101799	Lewis	J L Bailey Heirs	James B. Lambert	Benson	Gas	4280	ABANDONED	39.072326	-80.488037
29	4704101830	Lewis	T Lee Hudkins 2	Greylock Conventional, LLC	Benson	Gas	4247	ACTIVE	39.075160	-80.492380
30	4704101834	Lewis	T Lee Hudkins 1	Greylock Conventional, LLC	Benson	Gas	4400	ACTIVE	39.078640	-80.498335
31	4704101839	Lewis	T Lee Hudkins 3	Greylock Conventional, LLC	Benson	Gas	4386	ACTIVE	39.078785	-80.492382
32	4704101841	Lewis	E L/M S Wolfe	Braxton Oil & Gas Corp.	Benson	Gas	4375	ACTIVE	39.067039	-80.487725
33	4704101843	Lewis	Tomas R Zinn etal	Dominion Energy Transmission Inc. 🔊	Greenland Gap Fm	Gas	4545	ACTIVE	39.115681	80.508049

ED End Gas 2021 Protection

34	4704101872	Lewis	J W Norris	Alliance Petroleum Co. LLC	Oriskany	Gas	7425	ACTIVE	39.092249	-80.494135
35	4704101944	Lewis	Judson Bailey 2	Clem Energy LLC	Benson	Gas	4232	ACTIVE	39.072344	-80.483562
36	4704101976	Lewis	Judson Bailey 3	Clem Energy LLC	Benson	Gas	4381	ACTIVE	39.068988	-80.488601
37	4704102055	Lewis	Abram Gaston	Dominion Energy Transmission, Inc.	Benson	Gas	4125	ACTIVE	39,108099	-80,497903
38	4704102153	Lewis	Cassie G Smith 2	Alliance Petroleum Co. LLC	Benson	Gas	4403	ACTIVE	39.072344	-80.483562
39	4704102159	Lewis	W Reger	Greylock Conventional, LLC	Benson	Gas	4289	ACTIVE	39.070669	-80.494920
40	4704102307	Lewis	Suzanne Lynn Evans	Dominion Energy Transmission, Inc.	not available	Gas		PLUGGED	39.110100	-80.510566
41	4704102329	Lewis	Frank McKinley	Alliance Petroleum Co. LLC	Hampshire Grp	Gas	2153	ACTIVE	39.095653	-80.503351
42	4704102333	Lewis	L Gall	Dominion Energy Transmission, Inc.	Hampshire Grp	Storage	2355	ACTIVE	39.109317	-80.508566
43	4704102334	Lewis	L E Gall	Dominion Energy Transmission, Inc.	Hampshire Grp	Gas	2281	ACTIVE	39.107746	-80.510473
44	4704102337	Lewis	M Hall	Dominion Energy Transmission, Inc.	Hampshire Grp	Gas	2318	ACTIVE	39,100322	-80.511015
45	4704102338	Lewis	J Norris	Alliance Petroleum Co. LLC	not available	not available	128.24	ACTIVE	39.095558	-80.496643
46	4704102351	Lewis	T Hudkins	Alliance Petroleum Co. LLC	not available	Gas	1 B	ACTIVE	39.07661	-80.500003
47	4704102365	Lewis	Abram Gaston	Dominion Energy Transmission, Inc.	Hampshire Grp	Gas	1868	PLUGGED	39.102759	-80.50223
48	4704102366	Lewis	A Gaston	Dominion Energy Transmission, Inc.	not available	Gas	1.14	ACTIVE	39.107701	-80,49982
49	4704102610	Lewis	L H Evans	Consolidated Gas Supply Corp.	Fifth	Dry w/ Gas Show	2270	ABANDONED	39.107979	-80.51377
50	4704102619	Lewis	J S Norris	Dominion Energy Transmission, Inc.	not available	Storage		ACTIVE	39.115546	80.51116
51	4704102646	Lewis	Abram Gaston	Dominion Energy Transmission, Inc.	not available	Storage		ACTIVE	39.112062	-80.50549
52	4704102687	Lewis	J Peter Bailey 1	Alliance Petroleum Co. LLC	Benson	Gas	4550	ACTIVE	39.087123	-80.49905
53	4704102851	Lewis	M C Burnside	Dominion Energy Transmission, Inc.	not available	Storage	1 4 -	ACTIVE	39,116315	80.514242
54	4704103547	Lewis	John Butcher 1	Schultz Run Gas Co.	Benson	Gas w/ Oil Show	4602	ACTIVE	39.112062	-80.50549
55	4704103827	Lewis	Bernard B Jerden	OWS Acquisition Co. LLC	Brallier	Gas	5884	ACTIVE	39.106529	-80.51377
56	4704103923	Lewis	Steve Hall	Enervest Operating, LLC	Benson	Gas	4267	ACTIVE	39.087123	-80.49905
57	4704103988	Lewis	Charles Hall	Enervest Operating, LLC	Greenland Gap Fm	Gas	4532	ACTIVE	39.094268	-80.50448
58	4704103996	Lewis	William Roff	Enervest Operating, LLC	Greenland Gap Fm	Gas	4182	ACTIVE	39.096044	-80.49343
59	4704104022	Lewis	Thorne E Cayton	Enervest Operating, LLC	Greenland Gap Fm	Gas	4595	ACTIVE	39.089146	-80.49554
60	4704104047	Lewis	Thorne Cayton	Enervest Operating, LLC	Greenland Gap Fm	Gas	4353	ACTIVE	39.082554	-80.49504
61	4704104502	Lewis	Scott A Carpenter	Dominion Energy Transmission, Inc.	Greenland Gap Fm	Gas	4520	ACTIVE	39.099886	-80.49826
62	4704104807	Lewis	James R Myers	Alliance Petroleum Co. LLC	Greenland Gap Fm	Gas	4278	ACTIVE	39,092589	-80.49923
63	4704105077	Lewis	James R Myers	Alliance Petroleum Co. LLC	Alexander	Gas	4411	ACTIVE	39,087557	-80.50557
64	4704105208	Lewis	David Stanley McNemar	Alliance Petroleum Co. LLC	Misc Sands-BNSN/BRLR	Gas	4460	ACTIVE	39.073723	-80.49804
65	4704105209	Lewis	Charles F Sumpter	Alliance Petroleum Co. LLC	Misc Sands-BNSN/BRLR	Gas	4450	ACTIVE	39.075239	-80.48849
66	4704105209	Lewis	James H Hall Trust	Dominion Energy Transmission, Inc.	Greenland Gap Fm	Gas	4410	ACTIVE	39.100372	-80,50732
67	4704105560	Lewis	National Timber Partners WV 2	Alliance Petroleum Co. LLC C C C	Greenland Gap Fm	Gas	3518	ACTIVE	39.104323	-80.51012
01	4704105500	Lewis	National timber Faithers WV Z	Alliance Petroleum co. Lico o oto		S WELL WITH TVD > 4,50			NOTES SURVEYED	

SOURCE: WVGES DATASET (2020) and WVDEP WEBSITE AND FIELD SURVEYS

and Gas 2021 Protection

Cory on Q : 2/22/21

HG Energy II Appalachia, LLC

# Site Safety Plan

Evans 1213 Well Pad 368 Mare Run Road Weston Lewis County, WV 26452

August 2020: Version 1

For Submission to West Virginia Department of Environmental Protection, Office of Oil and Gas

HG Energy II Appalachia, LLC

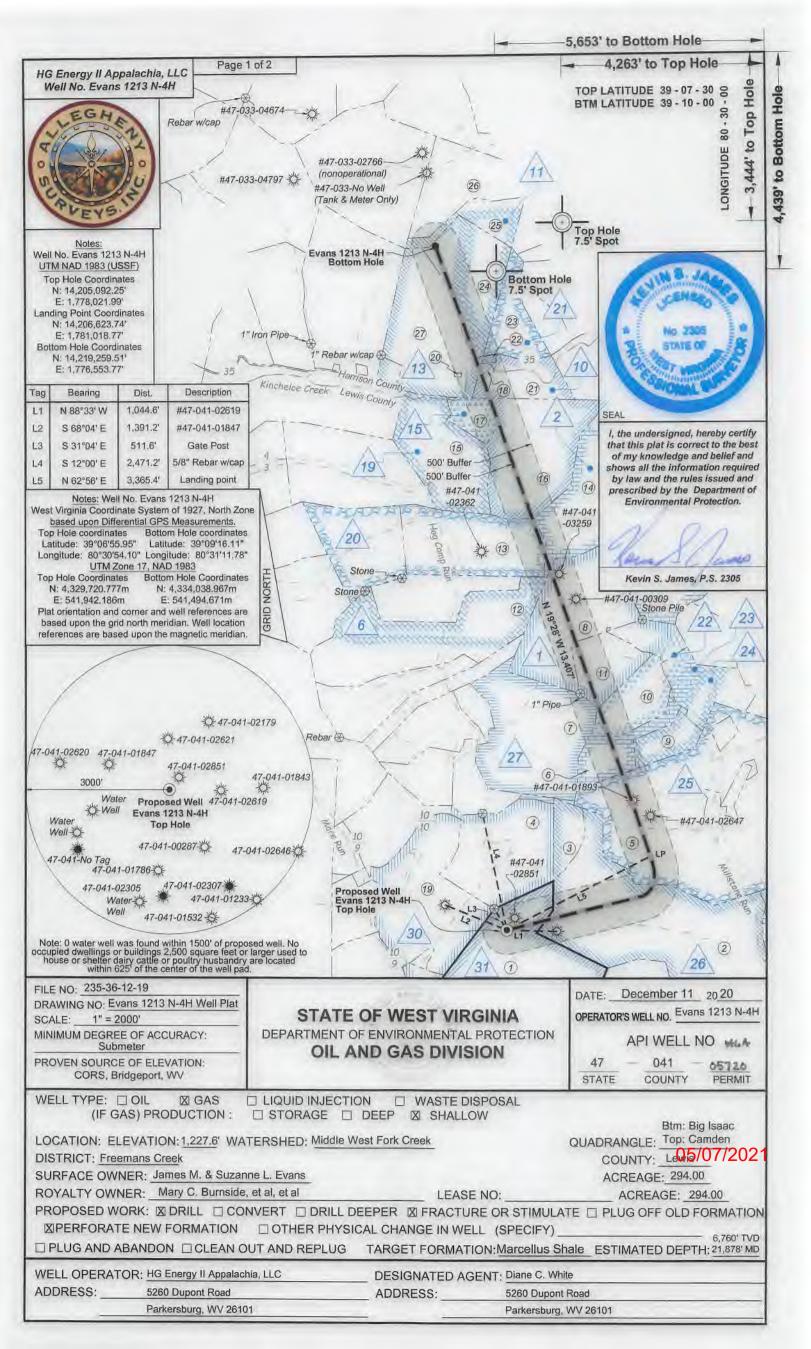
5260 Dupont Road

Parkersburg, WV 26101

RECEIVED Office of Oil and Gas

FEB 2 2 2021

WV Department of Environmental Protection



HG Energy II Appalachia, LLC Well No. Evans 1213 N-4H Page 2 of 2	THE PROPERTY OF THE PROPERTY O
Well Location References Not to Scale 5/8" Rebar 427720 477. H235 5/8" Rebar Proposed Well Evans 1213 N-4H	IDLease1Carrie Dillin, et al2Alvadore Hughes, et al6Clara Queen, et vir, et al10W.H. Coffindaffer, et al11W.W. Paugh, et al13Robert T. Paugh, et al16E. Maxine Moffelt, et al19Robert J. Paugh, et al20W.T. Highland, et al21Lizzie B. Conley22A.H. Reed, et al23A.H. Reed, et al24A.H. Reed, et al25Edwin Gaston, et al
Evans 1213 S-5H       O       -       O       Evans 1213 N-1H         Evans 1213 S-5H       O       -       O       Evans 1213 N-2H         Evans 1213 S-5H       O       0       56       O       Evans 1213 N-2H         Evans 1213 S-7H       O       0       56       O       Evans 1213 N-2H         Evans 1213 S-7H       O       0       80       O       Evans 1213 N-3H         Evans 1213 S-7H       O       O       S6       O       O       S6         Evans 1213 S-8H       O       O       S6       O       S6       S6       S6         Evans 1213 S-8H       O       O       S6       S6	Lewis Co Freeman Creek Dist.           30         J.S. Hall, et ux           31         Mary C. Burnside, et al           32         31           33         Mary C. Burnside, et al           34         Mary C. Burnside, et al           35         Mary C. Burnside, et al           36         C/4           37         Owner           38         Bk/Pg           39         Ac.           30         Carence C. Thacker, et al           36         C/2           36         C/2           36         C/2           31         Burnside, et al           31         Burnside, et al           31         Burnside, et al           32         GC/2           33         C/2           34         Phillip E. Burnside, et al           36         G/22           32         Mann Family Trust           33         GC/22           340         G8           340         G8           340 <td< th=""></td<>
Legend ● Proposed gas well ◆ Well Reference, as noted ⊗ Monument, as noted ☆ Existing Well, as noted ★ Existing Plugged Well, as noted ☆ Digitized Well, as noted ← Creek or Drain Existing Road	8         6B / 18         Berlin Family Irrevocable Trust         743 / 893         100.00           9         6B / 12         Edward E. Garrett, et al         429 / 245         27.75           10         6B / 14         Edward E. Garrett, et al         429 / 245         30.00           11         6B / 15         Edward E. Garrett, et al         429 / 245         30.75           12         6B / 5         James C. Garrett, et al         621 / 578         136.00           13         6B / 4         Edward Earl Garrett, et al         621 / 578         136.00           13         6B / 4         Edward Earl Garrett, et al         429 / 245         92.50           14         6B / 21         Mark D. Roles         W50 / 769         195.91           15         6B / 2         Edward & Theresa M. Paugh (L/E)         746 / 831         78.25           16         6B / 3         Eric & Kathy Beevers         509 / 197         99.00           17         6B / 1         Edward & Theresa M. Paugh (L/E)         746 / 828         17.00           18         6B / 51         Douglas L. & Donna S. Nolan         662 / 44         115.00           19         6C / 3.2         John K. Burnside & 666 / 44         115.00           19
Surface boundary (approx.) Adjoiner surface tracts (approx.) FILE NO: 235-36-12-19 DRAWING NO: Evans 1213 N-4H Well Plat SCALE: 1" = 2000' MINIMUM DEGREE OF ACCURACY: Submeter PROVEN SOURCE OF ELEVATION: CORS, Bridgeport, WV	25       422/34.1       Mark J. Coffindaffer, et al       W180/415       24.07         26       422/34       Terry Bostardi, et al       1617/374       66.56         27       442/9       Edward R. & Theresa M. Paugh       1419/648       90.49         DATE: December 11       20.20         OPERATOR'S WELL NO. Evans 1213 N-4H         DATE: December 11       20.20         OPERATOR'S WELL NO. Evans 1213 N-4H         API WELL NO         OPERATOR'S WELL NO. Evans 1213 N-4H         API WELL NO         ATTE       041         STATE
	COUNTY: Lew5/07/202 ACREAGE: 294.00 a, et al, et al LEASE NO: ACREAGE: 294.00 NVERT DRILL DEEPER IN FRACTURE OR STIMULATE PLUG OFF OLD FORMATION OTHER PHYSICAL CHANGE IN WELL (SPECIFY) 6 760' D/D
WELL OPERATOR: HG Energy II Appalace ADDRESS: 5260 Dupont Road Parkersburg, WV 261	ADDRESS: 5260 Dupont Road

Operator's Well No. \_ Evans 1213 N-4H

## INFORMATION SUPPLIED UNDER WEST VIRGINIA CODE Chapter 22, Article 6A, Section 5(a)(5) IN LIEU OF FILING LEASE(S) AND OTHER CONTINUING CONTRACT(S)

Under the oath required to make the verification on page 1 of this Notice and Application, I depose and say that I am the person who signed the Notice and Application for the Applicant, and that –

- (1) the tract of land is the same tract described in this Application, partly or wholly depicted in the accompanying plat, and described in the Construction and Reclamation Plan;
- (2) the parties and recordation data (if recorded) for lease(s) or other continuing contract(s) by which the Applicant claims the right to extract, produce or market the oil or gas are as follows:

Lease Name or				
Number	Grantor, Lessor, etc.	Grantee, Lessee, etc.	Royalty	Book/Page

\*\*See Attached Sheets\*\*

### Acknowledgement of Possible Permitting/Approval In Addition to the Office of Oil and Gas

The permit applicant for the proposed well work addressed in this application hereby acknowledges the possibility of the need for permits and/or approvals from local, state, or federal entities in addition to the DEP, Office of Oil and Gas, including but not limited to the following:

- WV Division of Water and Waste Management
- WV Division of Natural Resources WV Division of Highways
- U.S. Army Corps of Engineers
- U.S. Fish and Wildlife Service
- County Floodplain Coordinator

WV Department of The applicant further acknowledges that any Office of Oil and Gas permit in no way override with the approvement of nullifies the need for other permits/approvals that may be necessary and further affirms that all needed permits/approvals should be acquired from the appropriate authority before the affected activity is initiated.

Well Operator:	HG Energy II	Appalachia, LLC	
By:	Diane White	Diane White	
Its:	Accountant		

Page 1 of \_\_\_\_

RECEIVED Office of Oil and Gas

FEB 2 2 2021

WW-6A1 (5/13)

### HG Energy II Appalachia - Evans 1213 N-4H Lease Chain

1213N Tract	LEGACY LEASE NUMBER	TAX MAP	LEASE NO MBER	GRANTOR/LESSOR	GRANTEE/LESSEE	ROYALTY	DEED BOOK	PAGE
		g0	202 Projent	MARY C. BURNSIDE AND JOHN L. BURNSIDE, HER HUSBAND	A. W. WOODFORD AND GEO. E. MCGUIRE	NOT LESS THAN 1/8	33	431
		a H		GEO. E. MCGUIRE	A. W. WOODFORD	ASSIGNMENT	Unrecorded	Unrecorded
		E C		A. W. WOODFORD	J. M. GUFFEY AND J. H. GALEY	ASSIGNMENT	33	515
		<u>5</u>	FEB 2 2 WV Departr Environmental	J. M. GUFFEY AND J. H. GALEY	THE PHILADELPHIA COMPANY OF WEST VIRGINIA	ASSIGNMENT	44	583
		шо И о	A D D D D D D D D D D D D D D D D D D D	THE PHILADELPHIA COMPANY OF WEST VIRGINIA	THE PITTSBURGH AND WEST VIRGINIA GAS COMPANY	ASSIGNMENT	125	379
			L H ≷p	THE PHILADELPHIA COMPANY OF WEST VIRGINIA	THE PITTSBURGH AND WEST VIRGINIA GAS COMPANY	DEED	125	371
		Offic		THE PITTSBURGH AND WEST VIRGINIA GAS COMPANY	EQUITABLE GAS COMPANY	DEED	216	185
		-	Ш Ц	EQUITABLE GAS COMPANY AND PHILADELPHIA OIL COMPANY	HOPE NATURAL GAS COMPANY	ASSIGNMENT	246	192
				HOPE NATURAL GAS COMPANY	CONSOLIDATED GAS SUPPLY CORPORATION	CONFIRMATORY DEED	294	89
				CONSOLIDATED GAS SUPPLY CORPORATION	CONSOLIDATED GAS TRANSMISSION CORPORATION	ASSIGNMENT	425	127
			Q100759000	CONSOLIDATED GAS TRANSMISSION CORPORATION	CNG TRANSMISSION CORPORATION	MERGER/NAME CHANGE	WVSOS	
21	FK052229	03-005C-0043-0000	053436	CNG TRANSMISSION CORPORATION	DOMINION TRANSMISSION, INC.	MERGER/NAME CHANGE	WVSOS	
31	FRUJZZZ	03-006C-0004-0000	053307	DOMINION TRANSMISSION, INC.	CNX GAS COMPANY LLC	MEMORANDUM OF FARMOUT AGREEMENT	672	154
			000000	CNX GAS COMPANY LLC	NOBLE ENERGY, INC.	LIMITED PARTIAL ASSIGNMENT (50%)	684	57
				DOMINION TRANSMISSION, INC.	CNX GAS COMPANY LLC AND NOBLE ENERGY, INC.	PARTIAL ASSIGNMENT (32%)	712	848
				CNX GAS COMPANY LLC	NOBLE ENERGY, INC.	ASSIGNMENT	717	1
				NOBLE ENERGY, INC.	HG ENERGY II APPALACHIA, LLC	ASSIGNMENT	722	170
				DOMINION TRANSMISSION, INC.	DOMINION ENERGY TRANSMISSION, INC.	MERGER/NAME CHANGE	WVSOS	
						SECOND AMENDMENT TO MEMORANDUM OF		
				DOMINION ENERGY TRANSMISSION, INC.	HG ENERGY II APPALACHIA, LLC	FARMOUT AGREEMENT	723	499
				DOMINION ENERGY TRANSMISSION, INC.		THIRD AMENDMENT TO MEMORANDUM OF	/23	
				DOMINION ENERGY TRANSMISSION, INC.	HG ENERGY II APPALACHIA, LLC	FARMOUT AGREEMENT	734	558
				DOMINION ENERGY TRANSMISSION, INC.	HG ENERGY II APPALACHIA, LLC	ASSIGNMENT (68%)	736	220
				J. S. NORRIS	SOUTH PENN OIL COMPANY	NOT LESS THAN 1/8	42	121
				SOUTH PENN OIL COMPANY	HOPE NATURAL GAS COMPANY	ASSIGNMENT	85	121
				HOPE NATURAL GAS COMPANY	RESERVE GAS COMPANY	ASSIGNMENT	79	370
				RESERVE GAS COMPANY	HOPE NATURAL GAS COMPANY	CONFIRMATORY DEED	155	202
				HOPE NATURAL GAS COMPANY	CONSOLIDATED GAS SUPPLY CORPORATION	CONFIRMATORY DEED	294	89
				CONSOLIDATED GAS SUPPLY CORPORATION	CONSOLIDATED GAS TRANSMISSION CORPORATION	ASSIGNMENT	425	127
				CONSOLIDATED GAS TRANSMISSION CORPORATION	CNG TRANSMISSION CORPORATION	MERGER/NAME CHANGE	WVSOS	
				CNG TRANSMISSION CORPORATION	DOMINION TRANSMISSION, INC.	MERGER/NAME CHANGE	WVSOS	
				DOMINION TRANSMISSION, INC.	CNX GAS COMPANY LLC	MEMORANDUM OF FARMOUT AGREEMENT	672	154
				CNX GAS COMPANY LLC	NOBLE ENERGY, INC.	LIMITED PARTIAL ASSIGNMENT (50%)	684	57
		03-006C-0021-0000		DOMINION TRANSMISSION, INC.	CNX GAS COMPANY LLC AND NOBLE ENERGY, INC.	PARTIAL ASSIGNMENT (32%)	712	848
26	FK053129	03-006C-0002-0000	Q100767000	CNX GAS COMPANY LLC	NOBLE ENERGY, INC.	ASSIGNMENT	717	1
		03-006C-0019-0000		NOBLE ENERGY, INC.	HG ENERGY II APPALACHIA, LLC	ASSIGNMENT	722	139
				NOBLE ENERGY, INC.	HG ENERGY II APPALACHIA, LLC	ASSIGNMENT	722	135
				DOMINON TRANSMISSION, INC.	DOMINION ENERGY TRANSMISSION, INC.	MERGER/NAME CHANGE	WVSOS	170
				DOMINION ENERGY TRANSMISSION, INC.	HG ENERGY II APPALACHIA, LLC	AMENDED AND RESTATED PARTIAL ASSIGNMENT	723	527
						SECOND AMENDMENT TO MEMORANDUM OF		
				DOMINION ENERGY TRANSMISSION, INC.	HG ENERGY II APPALACHIA, LLC	FARMOUT AGREEMENT	723	499
				· · · · · · · · · · · · · · · · · · ·		THIRD AMENDMENT TO MEMORANDUM OF		
				DOMINION ENERGY TRANSMISSION, INC.	HG ENERGY II APPALACHIA, LLC	FARMOUT AGREEMENT	734	558
				DOMINION ENERGY TRANSMISSION, INC.	HG ENERGY II APPALACHIA, LLC	ASSIGNMENT (68%)	736	220
				EDWIN GASTON AND LAURA L GASTON, HUSBAND; CLARK GASTON AND IDA GASTON, HIS WIFE; W. GASTON AND SUSAN GASTON, HIS				
				WIFE; I. V. GASTON	RESERVE GAS COMPANY	NOT LESS THAN 1/8	71	318
				RESERVE GAS COMPANY	HOPE NATURAL GAS COMPANY	ASSIGNMENT	155	202
				HOPE NATURAL GAS COMPANY	CONSOLIDATED GAS SUPPLY CORPORATION	CONFIRMATORY DEED	294	89
1	1	1	1	CONSOLIDATED GAS SUPPLY CORPORATION	CONSOLIDATED GAS TRANSMISSION CORPORATION	ASSIGNMENT	425	127

				CONSOLIDATED GAS TRANSMISSION CORPORATION	CNG TRANSMISSION CORPORATION	MERGER/NAME CHANGE	wvsos	
		Mapped as		CNG TRANSMISSION CORPORATION	DOMINION TRANSMISSION, INC.	MERGER/NAME CHANGE	WVSOS	
		03-006B-0029-0000;		DOMINION TRANSMISSION, INC.	CNX GAS COMPANY LLC	MEMORANDUM OF FARMOUT AGREEMENT	672	154
		03-006B-0048-0000,		CNX GAS COMPANY LLC	NOBLE ENERGY, INC.	LIMITED PARTIAL ASSIGNMENT (50%)	684	57
		03-006C-0022-0000	Q100387000/	DOMINION TRANSMISSION, INC.	CNX GAS COMPANY LLC AND NOBLE ENERGY, INC.	PARTIAL ASSIGNMENT (32%)	712	848
25	FK053267	Assessed as	FEEHGII0066	CNX GAS COMPANY LLC	NOBLE ENERGY, INC.	ASSIGNMENT	717	1
		03-006C-0022-0000,		NOBLE ENERGY, INC.	HG ENERGY II APPALACHIA, LLC	ASSIGNMENT	722	139
		03-006C-0022-0001,		NOBLE ENERGY, INC.	HG ENERGY II APPALACHIA, LLC	ASSIGNMENT	722	135
		03-006C-0058-0000,		DOMINION TRANSMISSION, INC.		MERGER/NAME CHANGE	WVSOS	1/0
		03-006C-0061-0000				SECOND AMENDMENT TO MEMORANDUM OF		
				DOMINION ENERGY TRANSMISSION, INC.		FARMOUT AGREEMENT	723	499
				Dominion Energy managements			- 725	
				DOMINION ENERGY TRANSMISSION, INC.	HG ENERGY II APPALACHIA, LLC	AMENDED AND RESTATED PARTIAL ASSIGNMENT	723	527
						THIRD AMENDMENT TO MEMORANDUM OF	125	
				DOMINION ENERGY TRANSMISSION, INC.		FARMOUT AGREEMENT	734	558
				DOMINION ENERGY TRANSMISSION, INC.	HG ENERGY II APPALACHIA, LLC	ASSIGNMENT (68%)	734	220
				A. H. REED, WIDOWER; BERTIE R. FLETCHER AND RALPH FLETCHER,	<u> </u>		/30	
				HER HUSBAND; MADGE R. BARBE AND WEAVER BARBE, HER	Ë E			
				HUSBAND; AND H. MAY TAYLOR	HOPE NATURAL GAS COMPANY	NOT LESS THAN 1/8	215	261
				CHARLES M. GARRETT AND DELPHIA GARRETT, HIS WIFE	HOPE NATURAL GAS COMPANY	NOT LESS THAN 1/8	215	251 326
				HOPE NATURAL GAS COMPANY	CONSOLIDATED GAS SUPPLY CORPORATION	CONFIRMATORY DEED	216	326
				CONSOLIDATED GAS SUPPLY CORPORATION	CONSOLIDATED GAS TRANSMISSION CORPORATION	ASSIGNMENT	425	127
				CONSOLIDATED GAS TRANSMISSION CORPORATION	CNG TRANSMISSION CORPORATION	MERGER/NAME CHANGE	WVSOS	
				CNG TRANSMISSION CORPORATION	DOMINION TRANSMISSION CONTONNION	MERGER/NAME CHANGE		
				DOMINION TRANSMISSION, INC.	CNX GAS COMPANY LLC	MEMORANDUM OF FARMOUT AGREEMENT	672	154
				CNX GAS COMPANY LLC	NOBLE ENERGY, INC.	LIMITED PARTIAL ASSIGNMENT (50%)	684	57
	FK062375	03-006B-0011-0000		DOMINION TRANSMISSION, INC.	CNX GAS COMPANY LLC AND NOBLE ENERGY, INC.	PARTIAL ASSIGNMENT (32%)	712	848
23	FK062961	P/O 03-006B-0013-0000		CNX GAS COMPANY LLC	NOBLE ENERGY, INC.	ASSIGNMENT	712	
	FR002501	170 03-0000-0013 0000		NOBLE ENERGY, INC.	HG ENERGY II APPALACHIA, LLC	ASSIGNMENT	722	139
				NOBLE ENERGY, INC.	HG ENERGY II APPALACHIA, LLC	ASSIGNMENT	722	135
				DOMINION TRANSMISSION, INC.	DOMINION ENERGY TRANSMISSION, INC.	MERGER/NAME CHANGE	WVSOS	
						SECOND AMENDMENT TO MEMORANDUM OF		
				DOMINION ENERGY TRANSMISSION, INC.	HG ENERGY II APPALACHIA, LLC	FARMOUT AGREEMENT	723	499
				DOMINION ENERGY TRANSMISSION, INC.	HG ENERGY II APPALACHIA, LLC	AMENDED AND RESTATED PARTIAL ASSIGNMENT	723	527
				· · · · · · · · · · · · · · · · · · ·		THIRD AMENDMENT TO MEMORANDUM OF		
				DOMINION ENERGY TRANSMISSION, INC.	HG ENERGY II APPALACHIA, LLC	FARMOUT AGREEMENT	734	558
				DOMINION ENERGY TRANSMISSION, INC.	HG ENERGY II APPALACHIA, LLC	ASSIGNMENT (68%)	736	220
				A. H. REED, WIDOWER; BERTIE R. FLETCHER AND RALPH FLETCHER,				
				HER HUSBAND; MADGE R. BARBE AND WEAVER BARBE, HER				1
				HUSBAND	HOPE NATURAL GAS COMPANY	NOT LESS THAN 1/8	215	244
				HOPE NATURAL GAS COMPANY	CONSOLIDATED GAS SUPPLY CORPORATION	CONFIRMATORY DEED	294	89
				CONSOLIDATED GAS SUPPLY CORPORATION	CONSOLIDATED GAS TRANSMISSION CORPORATION	ASSIGNMENT	425	127
				CONSOLIDATED GAS TRANSMISSION CORPORATION	CNG TRANSMISSION CORPORATION	MERGER/NAME CHANGE	WVSOS	
				CNG TRANSMISSION CORPORATION	DOMINION TRANSMISSION, INC.	MERGER/NAME CHANGE	WVSOS	
				DOMINION TRANSMISSION, INC.	CNX GAS COMPANY LLC	MEMORANDUM OF FARMOUT AGREEMENT	672	154
				CNX GAS COMPANY LLC	NOBLE ENERGY, INC.	LIMITED PARTIAL ASSIGNMENT (50%)	684	57
	FK108073	03-006B-0014-0000		DOMINION TRANSMISSION, INC.	CNX GAS COMPANY LLC AND NOBLE ENERGY, INC.	PARTIAL ASSIGNMENT (32%)	712	848
22	LV100012	p/o 03-006B-0013-0000	Q100940000	CNX GAS COMPANY LLC	NOBLE ENERGY, INC.	ASSIGNMENT	717	1
		p/o 03-006B-0016-0000		NOBLE ENERGY, INC.	HG ENERGY II APPALACHIA, LLC	ASSIGNMENT	722	139
				NOBLE ENERGY, INC.	HG ENERGY II APPALACHIA, LLC	ASSIGNMENT	722	170
				DOMINION TRANSMISSION, INC.	DOMINION ENERGY TRANSMISSION, INC.	MERGER/NAME CHANGE	WVSOS	
1						SECOND AMENDMENT TO MEMORANDUM OF		
				DOMINION ENERGY TRANSMISSION, INC.	HG ENERGY II APPALACHIA, LLC	FARMOUT AGREEMENT	723	499
1						J		
				DOMINION ENERGY TRANSMISSION, INC.	HG ENERGY II APPALACHIA, LLC	AMENDED AND RESTATED PARTIAL ASSIGNMENT	723	527
1		1	1			THIRD AMENDMENT TO MEMORANDUM OF		
1				DOMINION ENERGY TRANSMISSION, INC.	HG ENERGY II APPALACHIA, LLC	FARMOUT AGREEMENT	734	558

1		I I		DOMINION ENERGY TRANSMISSION, INC.	HG ENERGY II APPALACHIA, LLC	ASSIGNMENT (68%)	736	220
				STEPHEN P. QUEEN AND V. C. QUEEN, HIS WIFE	RESERVE GAS COMPANY	NOT LESS THAN 1/8	68	297
				RESERVE GAS COMPANY	HOPE NATURAL GAS COMPANY	CONFIRMATORY DEED	155	202
				HOPE NATURAL GAS COMPANY	CONSOLIDATED GAS SUPPLY CORPORATION	CONFIRMATORY DEED	294	89
				CONSOLIDATED GAS SUPPLY CORPORATION	CONSOLIDATED GAS TRANSMISSION CORPORATION	ASSIGNMENT	425	127
				CONSOLIDATED GAS TRANSMISSION CORPORATION	CNG TRANSMISSION CORPORATION	MERGER/NAME CHANGE	WVSOS	
				CNG TRANSMISSION CORPORATION	DOMINION TRANSMISSION, INC.	MERGER/NAME CHANGE	WVSOS	
				DOMINION TRANSMISSION, INC.	CNX GAS COMPANY LLC	MEMORANDUM OF FARMOUT AGREEMENT	672	154
				CNX GAS COMPANY LLC	NOBLE ENERGY, INC.	LIMITED PARTIAL ASSIGNMENT (50%)	684	57
	FK088078	03-006B-0010-0000		DOMINION TRANSMISSION, INC.	CNX GAS COMPANY LLC	NOT LESS THAN 1/8	692	570
27	FK053253	p/o 03-006C-0003-0000	Q100485000	DOMINION TRANSMISSION, INC.	CNX GAS COMPANY LLC AND NOBLE ENERGY, INC.	PARTIAL ASSIGNMENT (32%)	712	848
	FRUSSZSS	p/0 03-000C-0003-0000		CNX GAS COMPANY LLC	NOBLE ENERGY, INC.	ASSIGNMENT	717	1
				NOBLE ENERGY, INC.	HG ENERGY II APPALACHIA, LLC	ASSIGNMENT	722	139
				DOMINION TRANSMISSION, INC.		MERGER/NAME CHANGE	WVSOS	
					DOMINION ENERGY TRANSMISSION 小弦. 〇 花苔 山 田 マ 定立	SECOND AMENDMENT TO MEMORANDUM OF		
				DOMINION ENERGY TRANSMISSION, INC.		FARMOUT AGREEMENT	723	499
		1 1		bommon Energy managing inc.		THIRD AMENDMENT TO MEMORANDUM OF		
				DOMINION ENERGY TRANSMISSION, INC.		FARMOUT AGREEMENT	734	558
				DOMINION ENERGY TRANSMISSION, INC.		ASSIGNMENT (68%)	736	220
				CARRIE DILLIN, SINGLE; HARVEY DILLON, ATTORNEY-IN-FACT FOR:				
				HAROLD DILLON, EDNA C. DILLON, HERBERT DILLON AND JANICE	Envi			
				DILLON, HIS WIFE; HELEN DILLON BROWN AND CHARLES BROWN, HER				
				HUSBAND; GLORIA DILLON, WIFE OF HARVEY DILLON	W. B. BERRY	NOT LESS THAN 1/8	386	369
				W. B. BERRY	BERRY ENERGY CONSULTANTS & MANAGERS, INC.	ASSIGNMENT	398	561
				BERRY ENERGY CONSULTANTS & MANAGERS, INC.	J & J ENTERPRISES, INC	ASSIGNMENT	688	669
		03-006B-0018-0000,		J & J ENTERPRISES, INC	EASTERN AMERICAN ENERGY CORPORATION	CONFIRMATORY DEED	479	154
1	FK065437	03-006B-0015-000,	Q102365000	EASTERN AMERICAN ENERGY CORPORATION	ENERGY CORPORATION OF AMERICA	CONFIRMATORY DEED	641	184
		p/o 03-006B-0016-0000		ENERGY CORPORATION OF AMERICA	CNX GAS COMPANY LLC	PARTIAL ASSIGNMENT	697	320
				CNX GAS COMPANY LLC	NOBLE ENERGY, INC.	ASSIGNMENT	684	57
				NOBLE ENERGY, INC.	HG ENERGY II APPALACHIA, LLC	ASSIGNMENT	722	139
				NOBLE ENERGY, INC.	HG ENERGY II APPALACHIA, LLC	ASSIGNMENT	722	170
				ENERGY CORPORATION OF AMERICA	Greylock Production, LLC	ASSIGNMENT	725	53
		1		Greylock Production, LLC	HG ENERGY II APPALACHIA, LLC	PARTIAL TERM ASSIGNMENT	763	368
				ALVADOR HUGHES, WIDOWER; MARIE HUGHES, WIFE OF PAUL HUGHES; ICIE L. LAW, WIDOW; PAUL HUGHES, A MARRIED MAN; ALDA DAVIS. WIDOW; ALDA DAVIS, ATTORNEY-IN-FACT FOR LAWRENCE A. HUGHES; LAWRENCE A. HUGHS AND GLENNA F. HUGHES, HIS WIFE;				
				AND HENRIETTA HUGHES, WIDOW	HOPE NATURAL GAS COMPANY	NOT LESS THAN 1/8	220	346
				HOPE NATURAL GAS COMPANY	CONSOLIDATED GAS SUPPLY CORPORATION	CONFIRMATORY DEED	294	89
				CONSOLIDATED GAS SUPPLY CORPORATION	CONSOLIDATED GAS TRANSMISSION CORPORATION	ASSIGNMENT	425	127
				CONSOLIDATED GAS TRANSMISSION CORPORATION	CNG TRANSMISSION CORPORATION	MERGER/NAME CHANGE	WVSOS	
				CNG TRANSMISSION CORPORATION	DOMINION TRANSMISSION, INC.	MERGER/NAME CHANGE	WVSOS	
		03-006B-0019-0001,		DOMINION TRANSMISSION, INC.	CNX GAS COMPANY LLC	MEMORANDUM OF FARMOUT AGREEMENT	672	154
2	FK064222	03-006B-0020-0001,	Q101054000	CNX GAS COMPANY LLC	NOBLE ENERGY, INC.	LIMITED PARTIAL ASSIGNMENT (50%)	684	57
		p/o 03-006B-0021-0000		DOMINION TRANSMISSION, INC.	CNX GAS COMPANY LLC AND NOBLE ENERGY, INC.	PARTIAL ASSIGNMENT (32%)	712	848
				CNX GAS COMPANY LLC	NOBLE ENERGY, INC.	ASSIGNMENT	717	1
				NOBLE ENERGY, INC.	HG ENERGY II APPALACHIA, LLC	ASSIGNMENT	722	139
				DOMINION TRANSMISSION, INC.	DOMINION ENERGY TRANSMISSION, INC.	MERGER/NAME CHANGE	WVSOS	
						SECOND AMENDMENT TO MEMORANDUM OF		
				DOMINION ENERGY TRANSMISSION, INC.	HG ENERGY II APPALACHIA, LLC	FARMOUT AGREEMENT	723	499
				DOMINION ENERGY TRANSMISSION, INC.	HG ENERGY II APPALACHIA, LLC	AMENDED AND RESTATED PARTIAL ASSIGNMENT	723	527
	1					THIRD AMENDMENT TO MEMORANDUM OF	734	
				DOMINION ENERGY TRANSMISSION, INC.	HG ENERGY II APPALACHIA, LLC HG ENERGY II APPALACHIA, LLC	FARMOUT AGREEMENT ASSIGNMENT (68%)	734	558 220
				DOMINION ENERGY TRANSMISSION, INC.			/30	220

						1								
				W. T. HIGHLAND AND DESSIE HIGHLAND, HIS WIFE; G. B. HIGHLAND;										
				HATTIE THOMPSON AND ARTHUR THOMPSON, HER HUSBAND;										
				HOMER HIGHLAND AND LILLIE HIGHLAND, HIS WIFE; AND, CARRIE										
				HIGHLAND	RESERVE GAS COMPANY	NOT LESS THAN 1/8	65	335						
				RESERVE GAS COMPANY	HOPE NATURAL GAS COMPANY	ASSIGNMENT	155	202						
				HOPE NATURAL GAS COMPANY	CONSOLIDATED GAS SUPPLY CORPORATION	CONFIRMATORY DEED	294	89						
				CONSOLIDATED GAS SUPPLY CORPORATION	CONSOLIDATED GAS TRANSMISSION CORPORATION	ASSIGNMENT	425	127						
				CONSOLIDATED GAS TRANSMISSION CORPORATION	CNG TRANSMISSION CORPORATION	MERGER/NAME CHANGE	WVSOS							
				CNG TRANSMISSION CORPORATION	DOMINION TRANSMISSION, INC.	MERGER/NAME CHANGE	WVSOS							
		03-006B-0004-0000		DOMINION TRANSMISSION, INC.	CNX GAS COMPANY LLC	MEMORANDUM OF FARMOUT AGREEMENT	672	154						
20	FK053261	03-005B-0036-0000	Q100487000	CNX GAS COMPANY LLC	NOBLE ENERGY, INC.	LIMITED PARTIAL ASSIGNMENT (50%)	684	57						
				DOMINION TRANSMISSION, INC.	CNX GAS COMPANY LLC AND NOBLE ENDRGY	PARTIAL ASSIGNMENT (32%)	712	848						
				CNX GAS COMPANY LLC	CNX GAS COMPANY LLC AND NOBLE ENERGY 가 한 가 가 가 가 가 가 가 가 가 가 가 가 가 가 가 가 가	ASSIGNMENT	717	1						
				NOBLE ENERGY, INC.	HG ENERGY II APPALACHIA, LLC	ASSIGNMENT	722	170						
				DOMINION TRANSMISSION, INC.	DOMINION ENERGY TRANSMISSION, ALC CO	MERGER/NAME CHANGE	WVSOS							
						SECOND AMENDMENT TO MEMORANDUM OF								
				DOMINION ENERGY TRANSMISSION, INC.	HG ENERGY II APPALACHIA, LLC	FARMOUT AGREEMENT	723	499						
						THIRD AMENDMENT TO MEMORANDUM OF								
				DOMINION ENERGY TRANSMISSION, INC.		FARMOUT AGREEMENT	734	558						
				DOMINION ENERGY TRANSMISSION, INC.	HG ENERGY II APPALACHIA, LLC	ASSIGNMENT (68%)	736	220						
				W. H. COFFINDAFFER AND MAXIE COFFINDAFFER, HIS WIFE; C. CLYDE COFFINDAFFER AND HAZEL COFFINDAFFER, HIS WIFE; R. S. COFFINDAFFER AND BEULAH B. COFFINDAFFER, HIS WIFE; ELVA CURREY AND H. T. CURREY, HER HUSBAND; BERTHA COFFINDAFFER, WIDOW; C. Z. COFFINDAFFER AND PAULINE E. COFFINDAFFER, HIS										
										WIFE; WINNIE WILLIAMS AND L. T. WILLIAMS, HER HUSBAND; J.G. TIMBERLAKE, TRUSTER OFFICER, THE UNION NATIONAL BANK OF CLARKSBURG, GUARDIAN FOR JAMES R. RODGERS, A MINER; MARY LEE GIBSON AND CRAMER M. GIBSON, HER HUSBAND; TAYLOR COFFINDAFFER AND VIRGINIA B. COFFINDAFFER, HIS WIFE; MARY H. COFFINDAFFER, WIDOW; AND E. WAYNE COFFINDAFFER AND LAURA R. COFFINDAFFER, HIS WIFE	HOPE NATURAL GAS COMPANY	NOT LESS THAN 1/8	HARRISON 743 LEWIS 229	273 439
							HARRISON 903	179						
				HOPE NATURAL GAS COMPANY	CONSOLIDATED GAS SUPPLY CORPORATION	CONFIRMATORY DEED	LEWIS 294	89						
		20-0442-0012-0000,					HARRISON 1136	250						
	FK065365	p/o 20-0442-0012-0001, 03-		CONSOLIDATED GAS SUPPLY CORPORATION	CONSOLIDATED GAS TRANSMISSION CORPORATION	ASSIGNMENT	LEWIS 425	127						
10	FK065365-1	006B-0003-0000,	Q100604000	CONSOLIDATED GAS TRANSMISSION CORPORATION	CNG TRANSMISSION CORPORATION	MERGER/NAME CHANGE	51	795						
	FK065365-2	03-06B-0004-0000		CNG TRANSMISSION CORPORATION	DOMINION TRANSMISSION, INC.	MERGER/NAME CHANGE	58	362						
							HARRISON 1522	33						
				DOMINION TRANSMISSION, INC.	CNX GAS COMPANY LLC	MEMORANDUM OF FARMOUT AGREEMENT	LEWIS 672	154 499						
				DOMINION TRANSMISSION, INC.	CNX GAS COMPANY LLC	POWER OF ATTORNEY	1524							
							HARRISON 1543	1235						
				CNX GAS COMPANY LLC	NOBLE ENERGY, INC.	LIMITED PARTIAL ASSIGNMENT (50%)	LEWIS 684	57						
				DOMINION TRANSMISSION, INC.	CNX GAS COMPANY LLC AND NOBLE ENERGY	PARTIAL ASSIGNMENT (32%)	1576	125						
				CNX GAS COMPANY LLC	NOBLE ENERGY, INC.	ASSIGNMENT	1584	942						
				NOBLE ENERGY, INC.	HG ENERGY II APPALACHIA, LLC		1600	660						
				DOMINION TRANSMISSION, INC.	DOMINION ENERGY TRANSMISSION, INC.	MERGER/NAME CHANGE	N/A HARRISON 1601	N/A 581						
						SECOND AMENDMENT TO MEMORANDUM OF								
				DOMINION ENERGY TRANSMISSION, INC.	HG ENERGY II APPALACHIA, LLC	FARMOUT AGREEMENT	LEWIS 723	499 962						
						RATIFICATION AND CLARIFICATION OF PRIOR	HARRISON 1616							
				NOBLE ENERGY, INC.	HG ENERGY II APPALACHIA, LLC		LEWIS 723	527						
						THIRD AMENDMENT TO MEMORANDUM OF	HARRISON 1621	962						
				DOMINION ENERGY TRANSMISSION, INC.	HG ENERGY II APPALACHIA, LLC	FARMOUT AGREEMENT ASSIGNMENT (68%)	LEWIS 734 736	558 220						
		I İ		DOMINION ENERGY TRANSMISSION, INC.	HG ENERGY II APPALACHIA, LLC		/30	220						

		Γ		Т				
l				E. MAXINE MOFFETT, A MARRIED WOMAN; E. MAXINE MOFFETT, AS				
ľ				ATTORNEY-IN-FACT FOR CARRIE H. STALNAKER; MARIE HUGHES,		1		
1				WIDOW; KATHRYN HUGES, SINGLE; GUY BROWN AND OCIE BROWN,				
ł				HIS WIFE; AND, LORA L. PYLES AND HENRY T. PYLES, HER HUSBAND	CONSOLIDATED GAS SUPPLY CORPORATION	NOT LESS THAN 1/8	346	734
ł				CONSOLIDATED GAS SUPPLY CORPORATION	CONSOLIDATED GAS TRANSMISSION CORPORATION	ASSIGNMENT	425	127
1				CONSOLIDATED GAS TRANSMISSION CORPORATION	CNG DEVELOPMENT COMPANY	ASSIGNMENT	432	633
I		1 1		CNG DEVELOPMENT COMPANY	CONSOLIDATED GAS TRANSMISSION CORPORATION	ASSIGNMENT	453	696
				CONSOLIDATED GAS TRANSMISSION CORPORATION	CNG TRANSMISSION CORPORATION	MERGER/NAME CHANGE	WVSOS	
				CNG TRANSMISSION CORPORATION	DOMINION TRANSMISSION, INC.	MERGER/NAME CHANGE	WVSOS	
15	FK097992	03-006B-0001-0000	Q10033200	DOMINION TRANSMISSION, INC.	CNX GAS COMPANY LLC	MEMORANDUM OF FARMOUT AGREEMENT	672	154
				CNX GAS COMPANY LLC	NOBLE ENERGY, INC.	LIMITED PARTIAL ASSIGNMENT (50%)	684	57
				DOMINION TRANSMISSION, INC.	CNX GAS COMPANY LLC AND NOBLE PREGY, RC.	PARTIAL ASSIGNMENT (32%)	712	848
				CNX GAS COMPANY LLC	NOBLE ENERGY, INC.	ASSIGNMENT	717	1
				NOBLE ENERGY, INC.	HG ENERGY II APPALACHIA, LLC	ASSIGNMENT	722	139
				DOMINION TRANSMISSION, INC.		MERGER/NAME CHANGE	WVSOS	
		1				SECOND AMENDMENT TO MEMORANDUM OF		400
				DOMINION TRANSMISSION, INC.	HG ENERGY II APPALACHIA, LLC	FARMOUT AGREEMENT	723	499
						THIRD AMENDMENT TO MEMORANDUM OF	724	550
				DOMINION TRANSMISSION, INC.	HG ENERGY II APPALACHIA, LLC		734	558 220
				DOMINION ENERGY TRANSMISSION, INC.	HG ENERGY II APPALACHIA, LLC	ASSIGNMENT (68%)	736	
				ROBERT T. PAUGH AND THEODOSIA F. PAUGH, HIS WIFE	HOPE NATURAL GAS COMPANY	NOT LESS THAN 1/8	740	31
				HOPE NATURAL GAS COMPANY	CONSOLIDATED GAS SUPPLY CORPORATION	CONFIRMATORY DEED	903	179
				CONSOLIDATED GAS SUPPLY CORPORATION	CONSOLIDATED GAS TRANSMISSION CORPORATION	ASSIGNMENT	1136	250
				CONSOLIDATED GAS TRANSMISSION CORPORATION	CNG TRANSMISSION CORPORATION	MERGER/NAME CHANGE	51	795
		20-0442-0009-0000		CNG TRANSMISSION CORPORATION	DOMINION TRANSMISSION, INC.	MERGER/NAME CHANGE	58	362 33
				DOMINION TRANSMISSION, INC.	CNX GAS COMPANY LLC	MEMORANDUM OF FARMOUT AGREEMENT	1522	33
				DOMINON TRANSMISSION, INC.	CNX GAS COMPANY LLC	FIRST AMENDMENT OF FARMOUT AGREEMENT	1524	491
		20-0442-0009-0001	0400724000	CNX GAS COMPANY LLC	NOBLE ENERGY, INC.	LIMITED PARTIAL ASSIGNMENT (50%)	1543	1235
13	FK065217	20-0442-00090002	Q100724000	DOMINION TRANSMISSION, INC.	CNX GAS COMPANY LLC NOBLE ENERGY, INC.	PARTIAL ASSIGNMENT (32%)	1576	125
		p/o 20-0442-0010-0000 p/o		CNX GAS COMPANY LLC	NOBLE ENERGY, INC.	ASSIGNMENT	1584	942
		20-0442-0034- 0001		NOBLE ENERGY, INC.	HG ENERGY II APPALACHIA, LLC	ASSIGNMENT	1600	692
				DOMINION TRANSMISSION, INC.	DOMINION ENERGY TRANSMISSION, INC.	MERGER/NAME CHANGE	WVSOS	
				DOMINION ENERGY TRANSMISSION, INC.	HG ENERGY II APPALACHIA, LLC	SECOND AMENDMENT TO MEMORANDUM OF FARMOUT AGREEMENT	1601	581
						THIRD AMENDMENT TO MEMORANDUM OF		
				DOMINION ENERGY TRANSMISSION, INC.	HG ENERGY II APPALACHIA, LLC	FARMOUT AGREEMENT	1621	1295
				DOMINION ENERGY TRANSMISSION, INC.	HG ENERGY II APPALACHIA, LLC	ASSIGNMENT (68%)	1637	1081
				LIZZIE B. CONLEY	HOPE NATURAL GAS COMPANY	NOT LESS THAN 1/8	740	39
				HOPE NATURAL GAS COMPANY	CONSOLIDATED GAS SUPPLY CORPORATION	CONFIRMATORY DEED	294	89
		1		CONSOLIDATED GAS SUPPLY CORPORATION	CONSOLIDATED GAS TRANSMISSION CORPORATION	ASSIGNMENT	1136	250
				CONSOLIDATED GAS TRANSMISSION CORPORATION	CNG TRANSMISSION CORPORATION	MERGER/NAME CHANGE	51	795
				CNG TRANSMISSION CORPORATION	DOMINION TRANSMISSION, INC.	MERGER/NAME CHANGE	58	362
				DOMINION TRANSMISSION, INC.	CNX GAS COMPANY LLC	MEMORANDUM OF FARMOUT AGREEMENT	1522	33
				DOMINION TRANSMISSION, INC.	CNX GAS COMPANY LLC	FIRST AMENDMENT OF FARMOUT AGREEMENT	1524	491
						SECOND AMENDMENT TO MEMORANDUM OF		
				DOMINION TRANSMISSION, INC.	HG ENERGY II APPALACHIA, LLC	FARMOUT AGREEMENT	1601	581
	1	1				THIRD AMENDMENT TO MEMORANDUM OF		
21	FK065215	20-0442-0011-0000	Q100601000	DOMINION TRANSMISSION, INC.	HG ENERGY II APPALACHIA, LLC	FARMOUT AGREEMENT	1621	1295
				CNX GAS COMPANY LLC	NOBLE ENERGY, INC.	LIMITED PARTIAL ASSIGNMENT (50%)	1543	1235
	1			DOMINION TRANSMISSION, INC.	CNX GAS COMPANY LLC AND NOBLE ENERGY, INC.	PARTIAL ASSIGNMENT (32%)	1576	125
				DOMINION TRANSMISSION, INC.	HG ENERGY II APPALACHIA, LLC	AMENDED AND RESTATED PARTIAL ASSIGNMENT	1601	581
				CNX GAS COMPANY LLC	NOBLE ENERGY, INC.	ASSIGNMENT	1584	942
				NOBLE ENERGY, INC.	HG ENERGY II APPALACHIA, LLC	ASSIGNMENT	1600	660

	N			and the second se		RATIFICATION AND CLARIFICATION OF PRIOR CONVEYANCES	1616	9
				NOBLE ENERGY, INC.	HG ENERGY II APPALACHIA, LLC	ASSIGNMENT (68%)	736	
	-	1		DOMINION ENERGY TRANSMISSION, INC.	HG ENERGY II APPALACHIA, LLC		740	
				W.W. PAUGH AND VIRGINIA S. PAUGH, HIS WIFE	HOPE NATURAL GAS COMPANY	NOT LESS THAN 1/8	903	_
	1 C C C C C C C C C C C C C C C C C C C			HOPE NATURAL GAS COMPANY	CONSOLIDATED GAS SUPPLY CORPORATION	CONFIRMATORY DEED	1136	
				CONSOLIDATED GAS SUPPLY CORPORATION	CONSOLIDATED GAS TRANSMISSION CORPORATION	ASSIGNMENT	51	
				CONSOLIDATED GAS TRANSMISSION CORPORATION	CNG TRANSMISSION CORPORATION	MERGER/NAME CHANGE	51	_
				CNG TRANSMISSION CORPORATION	DOMINION TRANSMISSION, INC.	MERGER/NAME CHANGE	T.7	
				DOMINION TRANSMISSION, INC.		MEMORANDUM OF FARMOUT AGREEMENT	1522	
	1.1			DOMINION TRANSMISSION, INC.	CNX GAS COMPANY LLC	POWER OF ATTORNEY	1524	
		1		DOMINON TRANSMISSION, INC.	CNX GAS COMPANY LLC	FIRST AMENDMENT OF FARMOUT AGREEMENT	1524	
		p/o 20-0422-0009-0000,		CNX GAS COMPANY LLC	NOBLE ENERGY, INC. Wo	LIMITED PARTIAL ASSIGNMENT (50%)	1543	
11	FK065218	p/o 20-0422-0010-000,	Q100602000	DOMINION TRANSMISSION, INC.	CNX GAS COMPANY LLC NOBLE ENERGY, INC.	PARTIAL ASSIGNMENT (32%)	1576	
	and total of	p/o 20-0422-0034-0001		CNX GAS COMPANY LLC	NOBLE ENERGY, INC.	ASSIGNMENT	1584	1
		Production of the second s		NOBLE ENERGY, INC.	HG ENERGY II APPALACHIA, LLC	ASSIGNMENT	1600	1
				DOMINION TRANSMISSION, INC.	DOMINION ENERGY TRANSMISSION, INC.	MERGER/NAME CHANGE	N/A	1.1
				DOMINION ENERGY TRANSMISSION, INC.	HG ENERGY II APPALACHIA, LLC	SECOND AMENDMENT TO MEMORANDUM OF FARMOUT AGREEMENT	1601	
				NOBLE ENERGY, INC.	HG ENERGY II APPALACHIA, LLC	RATIFICATION AND CLARIFICATION OF PRIOR CONVEYANCES	1616	
				DOMINION ENERGY TRANSMISSION, INC.	HG ENERGY II APPALACHIA, LLC	THIRD AMENDMENT TO MEMORANDUM OF FARMOUT AGREEMENT	1621	1
				DOMINION ENERGY TRANSMISSION, INC.	HG ENERGY II APPALACHIA, LLC	ASSIGNMENT (68%)	1637	-
	-			BETTY A. COFFINDAFFER	ANTERO RESOURCES APPALACHIAN CORPORATION	NOT LESS THAN 1/8	1499	
				THOMAS A. TRICOT	ANTERO RESOURCES APPALACHIAN CORPORATION	NOT LESS THAN 1/8	1499	
				WADE H, COFFINDAFFER III	ANTERO RESOURCES APPALACHIAN CORPORATION	NOT LESS THAN 1/8	1502	-
		VI		CONNIE SUE FERRELL	ANTERO RESOURCES APPALACHIAN CORPORATION	NOT LESS THAN 1/8	1502	
				DEBRA COFFINDAFFER STANSBURY OYLER	ANTERO RESOURCES APPALACHIAN CORPORATION	NOT LESS THAN 1/8	1503	
				SANDRA JO HARDWAY	ANTERO RESOURCES APPALACHIAN CORPORATION	NOT LESS THAN 1/8	1504	
				JACKIE LYN GEAR	ANTERO RESOURCES APPALACHIAN CORPORATION	NOT LESS THAN 1/8	1504	
				MARK JEFFREY COFFINDAFFER	ANTERO RESOURCES APPALACHIAN CORPORATION	NOT LESS THAN 1/8	1503	
	Contraction of the local distance of the loc	20-0422-0034-0000		DIANA C. ESTEVE	ANTERO RESOURCES APPALACHIAN CORPORATION	NOT LESS THAN 1/8	1504	
12	FK065218	p/o 20-0422-0034-0000		JANE ANN BARTON	ANTERO RESOURCES APPALACHIAN CORPORATION	NOT LESS THAN 1/8	1504	
		p/0 20-0422-0034-0001		TRICOT FAMILY REVOCABLE LIVING TRUST	ANTERO RESOURCES APPALACHIAN CORPORATION	NOT LESS THAN 1/8	1601	
				TIMOTHY SANGER	ANTERO RESOURCES APPALACHIAN CORPORATION	NOT LESS THAN 1/8	1685	
				ANTERO RESOURCES APPALACHIAN CORPORATION	ANTERO RESOURCES CORPORATION	MERGER/NAME CHANGE	2	
					HG ENERGY II APPALACHIA, LLC	NOT LESS THAN 1/8	1685	
				STEPHEN SANGER	HG ENERGY II APPALACHIA, LLC	NOT LESS THAN 1/8	1687	_
		1		MICHELE SANGER	HG ENERGY II APPALACHIA, LLC	NOT LESS THAN 1/8	1687	
				STEVE SHAHEEN		NOT LESS THAN 1/8	1687	
				CHRISTOPHER SHAHEEN	HG ENERGY II APPALACHIA, LLC	PARTIAL ASSIGNMENT	1007	
-				ANTERO RESOURCES CORPORATION	HG ENERGY II APPALACHIA, LLC	PARTIAL ASSIGNVICENT		_



HG Energy, LLC 5260 Dupont Road Parkersburg, WV 26101 (304) 420-1100 - Office (304) 863-3172 - Fax

January 27, 2021

Kelly Kees WV DEP Division of Oil & Gas 601 57<sup>th</sup> Street Charleston, WV 25304

RE: Drilling Under Roads – Evans 1213 N-4H Freemans Creek District, Lewis County West Virginia

Dear Ms. Kees:

HG Energy II Appalachia, LLC, is submitting the attached application for a new well work permit for the Evans 1213 well pad. As an authorized representative, I certify HG Energy II Appalachia, LLC, has the right to drill, stimulate, extract, produce and market the oil, gas or condensate for all leases through which the Evans 1213 laterals will drill through including any and all roads crossed under as identified on the attached survey plat.

Should you have any questions or desire further information, please contact me at <u>dwhite@hgenergyllc.com</u> or 304-420-1119.

Very truly yours,

Diane White

Diane C. White

Enclosures

Office of Oil and class

FEB 2 2 2021

W Department or Environmental Protection

05/07/2021

# STATE OF WEST VIRGINIA DEPARTMENT OF ENVIRONMENTAL PROTECTION, OFFICE OF OIL AND GAS <u>NOTICE CERTIFICATION</u>

Date of Notice Certification: 01/27/2021

API No. 47-	A
<b>Operator's Well No</b>	Evans 1213 N-4H
Well Pad Name: E	vans Well Pad

#### Notice has been given:

Pursuant to the provisions in West Virginia Code § 22-6A, the Operator has provided the required parties with the Notice Forms listed below for the tract of land as follows:

State:	West Virginia	- UTM NAD 83	Easting:	541942.2	
County:	Lewis	- UTMINAD 83	Northing:	4329720.8	
District:	Freemans Creek	Public Road Ac	cess:	Mare Run Road / CR 109	
Quadrangle:	Big-Issae WV 7.5's Canden	Generally used t	farm name:	Evans	
Watershed:	Middle West Fork Creek				

Pursuant to West Virginia Code § 22-6A-7(b), every permit application filed under this section shall be on a form as may be prescribed by the secretary, shall be verified and shall contain the following information: (14) A certification from the operator that (i) it has provided the owners of the surface described in subdivisions (1), (2) and (4), subsection (b), section ten of this article, the information required by subsections (b) and (c), section sixteen of this article; (ii) that the requirement was deemed satisfied as a result of giving the surface owner notice of entry to survey pursuant to subsection (a), section ten of this article six-a; or (iii) the notice requirements of subsection (b), section sixteen of this article were waived in writing by the surface owner; and Pursuant to West Virginia Code § 22-6A-11(b), the applicant shall tender proof of and certify to the secretary that the notice requirements of section ten of this article by the applicant.

Pursuant to West Virginia Code § 22-6A, the Operator has attached proof to this Notice Certification that the Operator has properly served the required parties with the following: *PLEASE CHECK ALL THAT APPLY	OOG OFFICE USE ONLY
□ 1. NOTICE OF SEISMIC ACTIVITY or ■ NOTICE NOT REQUIRED BECAUSE NO SEISMIC ACTIVITY WAS CONDUCTED	RECEIVED/ NOT REQUIRED
□ 2. NOTICE OF ENTRY FOR PLAT SURVEY or ■ NO PLAT SURVEY WAS CONDUCTED	RECEIVED
3. NOTICE OF INTENT TO DRILL or NOTICE NOT REQUIRED BECAUSE NOTICE OF ENTRY FOR PLAT SURVEY WAS CONDUCTED or	RECEIVED/ NOT REQUIRED
WRITTEN WAIVER BY SURFACE OWNER (PLEASE ATTACH)	
4. NOTICE OF PLANNED OPERATION	RECEIVED
5. PUBLIC NOTICE	RECEIVED
6. NOTICE OF APPLICATION	RECEIVED

### **Required Attachments:**

The Operator shall attach to this Notice Certification Form all Notice Forms and Certifications of Notice that have been provided to the required parties and/or any associated written waivers. For the Public Notice, the operator shall attach a copy of the Class II Legal Advertisement with publication date verification or the associated Affidavit of Publication. The attached Notice Forms and Certifications of Notice shall serve as proof that the required parties have been noticed as required under West Virginia Code § 22-6A. Pursuant to West Virginia Code § 22-6A-11(b), the Certification of Notice to the person may be made by affidavit of personal service, the return receipt card or other postal receipt for certified mailing.

FEB 2 2 2021 Environment 05/07/2021

### Certification of Notice is hereby given:

Well Operator:	HG II Appalachia, LLC		Address:	5260 Dupont Road	
By:	Diane White	Diane white		Parkersburg, WV 26101	
Its:	Agent 304-420-1119		Facsimile: Email:	304-863-3172	
Telephone:				dwhite@hgenergyllc.com	

OFFICIAL SEAL	Subscribed and sworn before me this 27th day of Janu	iary, 2021
NOTARY PUBLIC. STATE OF WEST VIRGINIA MARK J SCHALL H G Energy LLC	alle	Notary Public
PO Box 5519, Vienna, WV 26105 My Commission Exp/res November 2, 2021	My Commission Expires $n/2/2021$	

#### Oil and Gas Privacy Notice:

The Office of Oil and Gas processes your personal information, such as name, address and telephone number, as part of our regulatory duties. Your personal information may be disclosed to other State agencies or third parties in the normal course of business or as needed to comply with statutory or regulatory requirements, including Freedom of Information Act requests. Our office will appropriately secure your personal information. If you have any questions about our use or your personal information, please contact DEP's Chief Privacy Officer at <u>depprivacyofficer@wv.gov</u>.

Office of Qil and Gas

FEB 2 2 2021 WV Der 05/07/2021 WW-6A (9-13)

## STATE OF WEST VIRGINIA DEPARTMENT OF ENVIRONMENTAL PROTECTION, OFFICE OF OIL AND GAS NOTICE OF APPLICATION

Notice Time Requirement: notice shall be provided no later than the filing date of permit application.

Date of Notice: 02/11/2	Date Permit Applicatio	on Filed: 02/21/2021
Notice of:		
PERMIT FOR A WELL WORK		ATE OF APPROVAL FOR THE ICTION OF AN IMPOUNDMENT OR PIT
Delivery method pur	suant to West Virginia Code	e § 22-6A-10(b)
PERSONAL SERVICE	REGISTERED MAIL	METHOD OF DELIVERY THAT REQUIRES A RECEIPT OR SIGNATURE CONFIRMATION
certificate of approval f registered mail or by an sediment control plan r the surface of the tract o oil and gas leasehold be described in the erosion operator or lessee, in th more coal seams; (4) T well work, if the surfac impoundment or pit as	for the construction of an impor- by method of delivery that requi- equired by section seven of this on which the well is or is propo- ting developed by the proposed in and sediment control plan sub- e event the tract of land on whi- the owners of record of the surfa- e tract is to be used for the place described in section nine of thi	the filing date of the application, the applicant for a permit for any well work or for a undment or pit as required by this article shall deliver, by personal service or by ires a receipt or signature confirmation, copies of the application, the erosion and s article, and the well plat to each of the following persons: (1) The owners of record of osed to be located; (2) The owners of record of the surface tract or tracts overlying the d well work, if the surface tract is to be used for roads or other land disturbance as pomitted pursuant to subsection (c), section seven of this article; (3) The coal owner, ich the well proposed to be drilled is located [sic] is known to be underlain by one or face tract or tracts overlying the oil and gas leasehold being developed by the proposed cement, construction, enlargement, alteration, repair, removal or abandonment of any is article; (5) Any surface owner or water purveyor who is known to the applicant to ad within one thousand five hundred feet of the center of the well pad which is used to

have a water well, spring or water supply source located within one thousand five hundred feet of the center of the provide water for consumption by humans or domestic animals; and (6) The operator of any natural gas storage field within which the proposed well work activity is to take place. (c)(1) If more than three tenants in common or other co-owners of interests described in subsection (b) of this section hold interests in the lands, the applicant may serve the documents required upon the person described in the records of the sheriff required to be maintained pursuant to section eight, article one, chapter eleven-a of this code. (2) Notwithstanding any provision of this article to the contrary, notice to a lien holder is not notice to a landowner, unless the lien holder is the landowner. W. Va. Code R. § 35-8-5.7.a requires, in part, that the operator shall also provide the Well Site Safety Plan ("WSSP") to the surface owner and any water purveyor or surface owner subject to notice and water testing as provided in section 15 of this rule.

Application Notice WSSP Notice E&S Plan Notice Well Plat Notice is hereby provided to:

SURFACE OWNER(s)	COAL OWNER OR LESSEE		
Name: Suzanne & James Evans (pad, road, water)	Name: NA		
Address: 1064 38th Street	Address:		
Parkersburg, WV 26104			
Name:	COAL OPERATOR		
Address:	Name: NA		
	Address:		
□ SURFACE OWNER(s) (Road and/or Other Disturbance)			
Name:	□ SURFACE OWNER OF WATER WELL		
Address:	AND/OR WATER PURVEYOR(s)		
	Name:		
Name:	Address:		
Address:			
	☑ OPERATOR OF ANY NATURAL GAS STORAGE FIELD		
□ SURFACE OWNER(s) (Impoundments or Pits)	Name: Dominion Energy Transmission - Attn: Ronald Waldren		
Name:	Address: 925 White Oaks Blvd		
Address:	Bridgeport, WV 26330		
	*Please attach additional forms if necessary Office of Diracial Company		

FEB 22 Environmental Francisco

Guschen

### Notice is hereby given:

Pursuant to West Virginia Code § 22-6A-10(b), notice is hereby given that the undersigned well operator has applied for a permit for well work or for a certificate of approval for the construction of an impoundment or pit.

### This Notice Shall Include:

Pursuant to W. Va. Code § 22-6A-10(b), this notice shall include: (1) copies of the application; (2) the erosion and sediment control plan required by section seven of this article; and (3) the well plat.

Pursuant to W. Va. Code § 22-6A-10(f), this notice shall include: (1) a statement of the time limits for filing written comments; (2) who may file written comments; (3) the name and address of the secretary for the purpose of filing the comments and obtaining additional information; and (4) a statement that the persons may request, at the time of submitting written comments, notice of the permit decision and a list of persons qualified to test water.

Pursuant to W. Va. Code R. § 35-8-5.7.a, the operator shall provide the Well Site Safety Plan to the surface owner and any water purveyor or surface owner subject to notice and water testing as provided in section 15 of this rule.

Pursuant to W. Va. Code R. § 35-8-15.2.c, this notice shall: (1) contain a statement of the surface owner's and water purveyor's right to request sampling and analysis; (2) advise the surface owner and water purveyor of the rebuttable presumption for contamination or deprivation of a fresh water source or supply; advise the surface owner and water purveyor that refusal to allow the operator to conduct a pre-drilling water well test constitutes a method to rebut the presumption of liability; (3) advise the surface owner and water purveyor of his or her independent right to sample and analyze any water supply at his or her own expense; advise the surface owner and water purveyor whether or not the operator will utilize an independent laboratory to analyze any sample; and (4) advise the surface owner and or water purveyor that he or she can obtain from the Chief a list of water testing laboratories in the subject area capable of and qualified to test water supplies in accordance with standard acceptable methods.

Additional information related to horizontal drilling may be obtained from the Secretary, at the WV Department of Environmental Protection headquarters, located at 601 57th Street, SE, Charleston, WV 25304 (304-926-0450) or by visiting www.dep.wv.gov/oiland-gas/pages/default.aspx.

### Well Location Restrictions

Pursuant to W. Va. Code § 22-6A-12, Wells may not be drilled within two hundred fifty feet measured horizontally from any existing water well or developed spring used for human or domestic animal consumption. The center of well pads may not be located within six hundred twenty-five feet of an occupied dwelling structure, or a building two thousand five hundred square feet or larger used to house or shelter dairy cattle or poultry husbandry. This limitation is applicable to those wells, developed springs, dwellings or agricultural buildings that existed on the date a notice to the surface owner of planned entry for surveying or staking as provided in section ten of this article or a notice of intent to drill a horizontal well as provided in subsection (b), section sixteen of this article was provided, whichever occurs first, and to any dwelling under construction prior to that date. This limitation may be waived by written consent of the surface owner transmitted to the department and recorded in the real property records maintained by the clerk of the county commission for the county in which such property is located. Furthermore, the well operator may be granted a variance by the secretary from these distance restrictions upon submission of a plan which identifies the sufficient measures, facilities or practices to be employed during well site construction, drilling and operations. The variance, if granted, shall include terms and conditions the department requires to ensure the safety and protection of affected persons and property. The terms and conditions may include insurance, bonding and indemnification, as well as technical requirements. (b) No well pad may be prepared or well drilled within one hundred feet measured horizontally from any perennial stream, natural or artificial lake, pond or reservoir, or a wetland, or within three hundred feet of a naturally reproducing trout stream. No well pad may be located within one thousand feet of a surface or ground water intake of a public water supply. The distance from the public water supply as identified by the department shall be measured as follows: (1) For a surface water intake on a lake or reservoir, the distance shall be measured from the boundary of the lake or reservoir. (2) For a surface water intake on a flowing stream, the distance shall be measured from a semicircular radius extending upstream of the surface water intake. (3) For a groundwater source, the distance shall be measured from the wellhead or spring. The department may, in its discretion, waive these distance restrictions upon submission of a plan identifying sufficient measures, facilities or practices to be employed during well site construction, drilling and operations to protect the waters of the state. A waiver, if granted, shall impose any permit conditions as the secretary considers necessary. (c) Notwithstanding the foregoing provisions of this section, nothing contained in this section prevents an operator from conducting the activities permitted or authorized by a Clean Water Act Section 404 permit or other approval from the United States Army Corps of Engineers within any waters of the state or within the restricted areas referenced in this section. (d) The well location restrictions set forth in this section shall not apply to any well on a multiple well pad if at least one of the wells was permitted prior to the effective date of this article. (e) The secretary shall, by December 31, 2012, report to the Legislature on the noise, light, dust and volatile organic compounds generated by the drilling of horizontal wells as they relate to the well location restrictions regarding occupied dwelling structures pursuant to this section. Upon a finding, if any by the secretary that the well location restrictions regarding occupied dwelling structures are inadequate or otherwise require alteration to address the items



WW-6A (8-13)

OPERATOR WELL NO. Evans 1213 N2H - S8H Well Pad Name: Evans 1213

examined in the study required by this subsection, the secretary shall have the authority to propose for promulgation legislative rules establishing guidelines and procedures regarding reasonable levels of noise, light, dust and volatile organic compounds relating to drilling horizontal wells, including reasonable means of mitigating such factors, if necessary.

## Water Well Testing:

Pursuant to West Virginia Code § 22-6A-10(d), notification shall be made, with respect to surface landowners identified in subsection (b) or water purveyors identified in subdivision (5), subsection (b) of this section, of the opportunity for testing their water well. The operator shall provide an analysis to such surface landowner or water purveyor at their request.

## Water Testing Laboratories:

Pursuant to West Virginia Code § 22-6A-10(i), persons entitled to notice pursuant to subsection (b) of this section may contact the department to ascertain the names and locations of water testing laboratories in the subject area capable and qualified to test water supplies in accordance with standard accepted methods. In compiling that list of names the department shall consult with the state Bureau for Public Health and local health departments. A surface owner and water purveyor has an independent right to sample and analyze any water supply at his or her own expense. The laboratory utilized by the operator shall be approved by the agency as being certified and capable of performing sample analyses in accordance with this section.

## Rebuttable Presumption for Contamination or Deprivation of a Fresh Water Source or Supply:

W. Va. Code § 22-6A-18 requires that (b) unless rebutted by one of the defenses established in subsection (c) of this section, in any action for contamination or deprivation of a fresh water source or supply within one thousand five hundred feet of the center of the well pad for horizontal well, there is a rebuttable presumption that the drilling and the oil or gas well or either was the proximate cause of the contamination or deprivation of the fresh water source or supply. (c) In order to rebut the presumption of liability established in subsection (b) of this section, the operator must prove by a preponderance of the evidence one of the following defenses: (1) The pollution existed prior to the drilling or alteration activity as determined by a predrilling or prealteration water well test. (2) The landowner or water purveyor refused to allow the operator access to the property to conduct a predrilling or prealteration water well test. (3) The water supply is not within one thousand five hundred feet of the well. (4) The pollution occurred more than six months after completion of drilling or alteration activities. (5) The pollution occurred as the result of some cause other than the drilling or alteration activity. (d) Any operator electing to preserve its defenses under subdivision (1), subsection (c) of this section shall retain the services of an independent certified laboratory to conduct the predrilling or prealteration water well test. A copy of the results of the test shall be submitted to the department and the surface owner or water purveyor in a manner prescribed by the secretary. (e) Any operator shall replace the water supply of an owner of interest in real property who obtains all or part of that owner's supply of water for domestic, agricultural, industrial or other legitimate use from an underground or surface source with a comparable water supply where the secretary determines that the water supply has been affected by contamination, diminution or interruption proximately caused by the oil or gas operation, unless waived in writing by that owner. (f) The secretary may order the operator conducting the oil or gas operation to: (1) Provide an emergency drinking water supply within twenty-four hours; (2) Provide temporary water supply within seventy-two hours; (3) Within thirty days begin activities to establish a permanent water supply or submit a proposal to the secretary outlining the measures and timetables to be used in establishing a permanent supply. The total time in providing a permanent water supply may not exceed two years. If the operator demonstrates that providing a permanent replacement water supply cannot be completed within two years, the secretary may extend the time frame on case-by-case basis; and (4) Pay all reasonable costs incurred by the real property owner in securing a water supply. (g) A person as described in subsection (b) of this section aggrieved under the provisions of subsections (b), (e) or (f) of this section may seek relief in court... (i) Notwithstanding the denial of the operator of responsibility for the damage to the real property owner's water supply or the status of any appeal on determination of liability for the damage to the real property owner's water supply, the operator may not discontinue providing the required water service until authorized to do so by the secretary or a court of competent jurisdiction.

## Written Comment:

Pursuant to West Virginia Code § 22-6A-11(a), all persons described in subsection (b), section ten of this article may file written comments with the secretary as to the location or construction of the applicant's proposed well work within thirty days after the application is filed with the secretary. All persons described in West Virginia Code § 22-6A-10(b) may file written comments as to the location or construction of the applicant's proposed well work to the Secretary at:

Chief, Office of Oil and Gas Department of Environmental Protection 601 57<sup>th</sup> St. SE Charleston, WV 25304 (304) 926-0450

RECEIVED Office of Oil and Gas

Such persons may request, at the time of submitting written comments, notice of the permit decision and a list of begans qualified to test water. NOTE: YOU ARE NOT REQUIRED TO FILE ANY COMMENT.

WDepartment of Environmental Protocol 05/07/2021

WW-6A (8-13)

#### API NO. 47-04 - 05720 OPERATOR WELL NO. Evans 1213 N2H-S8H Well Pad Name: Evans 1213

#### Time Limits and Methods for Filing Comments.

The law requires these materials to be served on or before the date the operator files its Application. You have **THIRTY (30) DAYS** after the filing date to file your comments. Comments must be filed in person or received in the mail by the Chief's office by the time stated above. You may call the Chief's office to be sure of the date. Check with your postmaster to ensure adequate delivery time or to arrange special expedited handling. If you have been contacted by the well operator and you have signed a "voluntary statement of no objection" to the planned work described in these materials, then the permit may be issued at any time.

Pursuant to West Virginia Code § 22-6A-11(c)(2), Any objections of the affected coal operators and coal seam owners and lessees shall be addressed through the processes and procedures that exist under sections fifteen, seventeen and forty, article six of this chapter, as applicable and as incorporated into this article by section five of this article. The written comments filed by the parties entitled to notice under subdivisions (1), (2), (4), (5) and (6), subsection (b), section ten of this article shall be considered by the secretary in the permit issuance process, but the parties are not entitled to participate in the processes and proceedings that exist under sections fifteen, seventeen or forty, article six of this chapter, as applicable and as incorporated into this article by section five of this article.

#### **Comment Requirements**

Your comments must be in writing and include your name, address and telephone number, the well operator's name and well number and the approximate location of the proposed well site including district and county from the application. You may add other documents, such as sketches, maps or photographs to support your comments.

Disclaimer: All comments received will be placed on our web site http://www.dep.wv.gov/oil-and-gas/Horizontal-

<u>Permits/Pages/default.aspx</u> and the applicant will automatically be forwarded an email notice that such comments have been submitted. The applicant will be expected to provide a response to comments submitted by any surface owner, water purveyor or natural gas storage operator noticed within the application.

#### Permit Denial or Condition

The Chief has the power to deny or condition a well work permit. Pursuant to West Virginia Code § 22-6A-8(d), the permit may not be issued or be conditioned, including conditions with respect to the location of the well and access roads prior to issuance if the director determines that:

- (1) The proposed well work will constitute a hazard to the safety of persons;
- (2) The plan for soil erosion and sediment control is not adequate or effective;
- (3) Damage would occur to publicly owned lands or resources; or
- (4) The proposed well work fails to protect fresh water sources or supplies.

A permit may also be denied under West Virginia Code § 22-6A-7(k), the secretary shall deny the issuance of a permit if the secretary determines that the applicant has committed a substantial violation of a previously issued permit for a horizontal well, including the applicable erosion and sediment control plan associated with the previously issued permit, or a substantial violation of one or more of the rules promulgated under this article, and in each instance has failed to abate or seek review of the violation within the time prescribed by the secretary pursuant to the provisions of subdivisions (1) and (2), subsection (a), section five of this article and the rules promulgated hereunder, which time may not be unreasonable.

Pursuant to West Virginia Code § 22-6A-10(g), any person entitled to submit written comments to the secretary pursuant to subsection (a), section eleven of this article, shall also be entitled to receive from the secretary a copy of the permit as issued or a copy of the order modifying or denying the permit if the person requests receipt of them as a part of the written comments submitted concerning the permit application. Such persons may request, at the time of submitting written comments, notice of the permit decision and a list of persons qualified to test water.

Office of Columns FEB 2 2 2021 Environmental DE/01 05/07/2021

API NO. 47-04	1-05720
a second s	ELL NO. Evans 1213 N2H -S8H
Well Pad Name:	Evans 1213

10

#### Notice is hereby given by:

Well Operator:	HG Energy II Appalachia, LLC
Telephone:	304-420-1119
Email:	dwhite@hgenergyllc.com

Address: 5260 Dupont Road Parkersburg, WV 26101 Facsimile: 304-863-2172

#### Oil and Gas Privacy Notice:

The Office of Oil and Gas processes your personal information, such as name, address and telephone number, as part of our regulatory duties. Your personal information may be disclosed to other State agencies or third parties in the normal course of business or as needed to comply with statutory or regulatory requirements, including Freedom of Information Act requests. Our office will appropriately secure your personal information. If you have any questions about our use or your personal information, please contact DEP's Chief Privacy Officer at <u>depprivacyofficer@wv.gov</u>.

( and	OFFICIAL SEAL
目標電影	STATE OF WEST VIRGINIA
CHEMICANDE	NOTARY PUBLIC
New York	CASSIDY A. BOARDMAN
	5301 13th Ave Vienna MAV setor
	My Commission Expires July 31, 2022

Subscribed and sworn before me this <u>11th</u> day of February	,2021 .
Coverindy Benal	_ Notary Public
My Commission Expires 7/31/2022	

Office of Cit and Gi FEB 2 2 2021 and Gas Environmental Pro05/07/2021



**HG Energy**, LLC 5260 Dupont Road Parkersburg, WV 26101 (304) 420-1100 - Office (304) 863-3172 - Fax

February 11, 2021

Suzanne & James Evans 1064 38th Street Parkersburg, WV 26104

Evans 1213 N-2H thru S-8H Well Work Permit Application - Notification RE: Freemans Creek District, Lewis County West Virginia

Dear Mr. and Mrs. Evans:

Enclosed are copies of various application papers that we will be filing with the West Virginia Department of Environmental Protection (WVDEP), Office of Oil and Gas. A well work permit is being requested for the above-referenced well.

Pursuant to WV Code Chapter 22B, Article 6, you are receiving copies of this correspondence because the well or other anticipated disturbance is located on your surface property. Your rights as a surface owner (road) are detailed in the enclosed permit application papers.

No action on your part is required. If you have any questions or comments regarding this application, you may call this office at (304) 420-1119 or email at dwhite@hgenergyllc.com.

Very truly yours,

Diane White

Diane C. White

Enclosures

Office of O WV Depertment of Environmental Protection

05/07/2021

## **Diane White**

From: Sent: To: Subject:

Diane White Wednesday, September 2, 2020 4:14 PM Vicki Hoops Water Sampling/Testing for the Evans 1213 Well Pad

Vicki,

There is one surface owner for the 1213 well pad and access road. They have three water sources they would like tested. I'm assuming you'll have to call for an appointment so they can identify the water sources they want tested. See below for information.

Suzanne and James Evans 1064 38<sup>th</sup> Street Parkersburg, WV 26104 Parcel 21-3-6c-4 304-482-7452 (Dale Evans)

Thanks, Diane

Diane C. White



HG Energy, LLC 5260 Dupont Road Parkersburg, WV 26101 304-420-1119 (O) 304-482-0108 (C) dwhite@hgenergyllc.com https://hgenergyllc.com

> Office of Oil and Gas FEB 2 2 2021 Environmental Profit

05/07/2021

Evans 1213



VICTORIA L. HOOPS, PRESIDENT

COMPANY: H.G. ENERGY, LLC. DATE/TIME SAMPLED: 10-20-20 1430 DATE TIME RECEIVED: 10-20-20 1400

SAMPLE ID: EVANS WELL #1

SAMPLED BY: L. GARLITZ

LABORATORY ID: HGE 201020-1

PARAMETER	TEST RESULTS	UNITS	METHOD	METHOD DETECTION LIMIT	MINIMUM REPORTING LIMIT	DATE/TIME ANALYZED	ANALYST
FIELD pH	7.4	units				10-20-20 1430	LG
FIELD TEMP	15.8	۳C				10-20-20 1430	LG
FIELD COND	485	μmhos				10-20-20 1430	LG
pH O	6.8	units	SM 22nd 4500 H B	.1	210.	10-21-20 1117	HN
Fe	5.11	mg L	EPA 200.7 Rev 4.4-1994	.05	.25	10-22-20 1523	DB
TDS	267	mg/L	USGS 1-1750-85	4	4	10-21-20 2241	EK
CI-	5.70	mg/L	EPA 300.0 Rev 2.1-1993	1.0	1.0	10-22-20 2244	DC
MBAS	U	mg L	SM22 <sup>nd</sup> 5540C	.02	.04	10-21-20 2126	SW
·		1		52			1

\*Client Provided

\*\*See Attached. The following results meet or exceed requirements and standards set forth by the certifying authority except where noted. Data Qualifiers

Analyte found in reagent blank. Indicates possible reagent or background contamination. В

Estimated Reported value exceeded calibration range. E

Reported value is an estimate because concentration is less than reporting limit. 1

Precision not determined. PND

Sample results rejected because of gross deficiencies in QC or method performance. Re-sampling and or re-analysis is necessary. R Office of Oil and Gas

RND Recovery not determined.

Compound was analyzed for, but not detected. U

Out of holding. Time does not meet 40 CFR 136/141 compliance. 0

This result is not supported by our certification ID. Т

Does not meet 40 CFR 136/141 compliance. A

Does not meet 47 CSR 32 compliance. C

Narrative:

Approved



VICTORIA L. HOOPS, PRESIDENT

FEB 2 2 2021

W Department of ronmental Protection

COMPANY: H.G. ENERGY, LLC.

EVANS WELL #2

DATE/TIME SAMPLED: 10-20-20 1445 DATE TIME RECEIVED: 10-20-20 1400

SAMPLED BY: L. GARLITZ

SAMPLE ID:

HGE 201020-2 LABORATORY ID:

PARAMETER	TEST RESULTS	UNITS	METHOD	METHOD DETECTION LIMIT	MINIMUM REPORTING LIMIT	DATE/TIME ANALYZED	ANALYST
FIELD pH	7.5	units		1	1	10-20-20 1445	LG
FIELD TEMP	15.5	°C	a course too an			10-20-20 1445	LG
FIELD COND	628	μmhos				10-20-20 1445	LG
pH O	7.0	units	SM 22nd 4500 H B	,1	210.	10-21-20 1117	HN
Fe	.39	mg/L	EPA 200.7 Rev 4.4-1994	.05	.25	10-22-20 1523	DB
TDS	353	mg L	USGS 1-1750-85	4	4	10-21-20 2241	EK
Cl	4.20	mg/L	EPA 300.0 Rev 2.1-1993	1.0	1.0	10-22-20 2244	DC
MBAS	U	mg/L	SM22 <sup>nd</sup> 5540C	.02	.04	10-21-20 2126	SW
'. '.d							

\*Client Provided

\*\*See Attached. The following results meet or exceed requirements and standards set forth by the certifying authority except where noted. Data Qualifiers

Analyte found in reagent blank. Indicates possible reagent or background contamination. В

Estimated Reported value exceeded calibration range. E

Reported value is an estimate because concentration is less than reporting limit. J

PND

Precision not determined. Sample results rejected because of gross deficiencies in QC or method performance. Re-sampling and or re-analysis is necessary. RECEIVED Unlice of Oil and Gas R RND

Compound was analyzed for, but not detected. U

Out of holding. Time does not meet 40 CFR 136 141 compliance. 0

T This result is not supported by our certification ID.

Does not meet 40 CFR 136 141 compliance. A

C Does not meet 47 CSR 32 compliance.

Narrative:

Approved



VICTORIA L. HOOPS, PRESIDENT

H.G. ENERGY, LLC. COMPANY:

SAMPLE ID: HAUGHT

SAMPLED BY: L. GARLITZ

DATE TIME SAMPLED: 10-20-20 1250 10-20-20 1400 DATE TIME RECEIVED: LABORATORY ID: HGE 201020-3

PARAMETER	TEST RESULTS	UNITS	METHOD	METHOD DETECTION LIMIT	MINIMUM REPORTING LIMIT	DATE/TIME ANALYZED	ANALYST
FIELD pH	7,1	units		1		10-20-20 1250	LG
FIELD TEMP	16.2	°C		-		10-20-20 1250	LG
FIELD COND	449	μmhos				10-20-20 1250	LG
pH O	7.1	units	SM 22nd 4500 H B	.1	210.	10-21-20 1117	HN
Fe	U	mg L	EPA 200.7 Rev 4.4-1994	.05	.25	10-22-20 1523	DB
TDS	252	mg/L	USGS 1-1750-85	4	4	10-21-20 2241	EK
Cŀ	14.1	mg/L	EPA 300.0 Rev 2.1-1993	1.0	1.0	10-22-20 2244	DC
MBAS	Ŭ	mg/L	SM22 <sup>nd</sup> 5540C	.02	.04	10-21-20 2126	SW

\*Client Provided

\*\*See Attached. The following results meet or exceed requirements and standards set forth by the certifying authority except where noted. Data Qualifiers

Analyte found in reagent blank. Indicates possible reagent or background contamination. В

Estimated Reported value exceeded calibration range. E

Reported value is an estimate because concentration is less than reporting limit. 1

PND

Precision not determined. Sample results rejected because of gross deficiencies in QC or method performance. Re-sampling and or re-analysis is necessar GECEIVED and Gas R

RND

Compound was analyzed for, but not detected. U

Out of holding. Time does not meet 40 CFR 136 141 compliance. 0

This result is not supported by our certification ID. Т

Does not meet 40 CFR 136/141 compliance. A

С Does not meet 47 CSR 32 compliance.

Narrative:

Approved

FEB 2 2 2021 WV Department of Frommental Protection

139 1085 20

STURM															STU	RM E			MENTAL				STUR		ONMENTA	SERVI	CES	
ENVIROI	YA	(12	N	TA	L										BRU	SHY	FOR	KR					610 D :	STREET	ON, WV 2			ü
SERVICE	,s																304-6 -623-	6552		DRE	SSES		FAX: 3	E: 304-744 04-744-78 BELOW	866	25303 034 034	202	n id er Hødel
REPORT TO: Client Name:	HG EN	ERGY								BILL	TO:	Cile	nt Na	ame:								÷	-			IECE of Cil	PG-1OF	0. 27
Address:													Addr	ess:												Office of	FEB	Environme.
City/State/Zip:	_			_		_						Cityl	State	/Zip:	_											010	Ц.	Viro
Contact Person:											Co	intac	t Per	son:												-		ц.
Telephone Number:										1						-		-		FAX		-				÷.		
Email Address:		1							_					ess:				_						- Analla - An		-		
Sampler Name: (Print) Sampler Signature:		YGARL	nz	7	-				-	-	Purc RN A			BE #:		Fin	ndard	-		-			-	-		1 DAY	2 54	Y 3 DAY
Project Name.	-		0	zen	_			-	-	10	PERI AU	RUU		tivit:		-		sche	duled; surcha	1045 m	u soolu	Pleas	e Cher	k One		TDAT	T	T SDAT
Special Reporting:		Email	Results			Fax Res	ults		-						-	-	st i fiste		e Needed	iges in	a obbia	// 1045	ic once	a one		l	1	L
a particular surpluming			ITE SAM	PLE	GRAB	SAMPLE		PRESER	VATIN	VE	1	0	MATI	RIX	-1		_		ALYZE FOR:			7						
Sample ID / Description	START DATE	START TIME	END DATE	END TIME	DATE	TIME	Ice OTHER	HCI	NaOH H <sub>2</sub> SO <sub>4</sub> Plastic	H <sub>2</sub> SO <sub>4</sub> Glass	HNO3	Groundwater Wastewater	Drinking Water	Sludge Solt	Other (specify): Predrili				FREQUENCY			# of Bottles	Fletd pH	Flow (gpm, cfs, mgd) circle one	Field Conductivity	Field DO	Field Chlorins (mgl. or ugl.) circle ans	Field Temp (F° o/ C°) circle one
Evans (w-1)		-	1	1.	10/20/20	230 pm	x								x			1		_		3	7.4	1.2	485	1		15.8
Evans (w-2)					10/20/20	245 pm													· · · · ·		1	3	7.5		628			15.5
Evans (w-3)				-	10/20/20	300 pm				$\square$		_	$\downarrow$	_						2		0	•					_
		-		1					_	$\square$	11	+	11		-					-					1			
	-	-			1	-			_	$\square$		-	11	-	_		_								-	-	-	
	-	<u> </u>	-	-				_	-	+		-	++	_	_			-	-			-		-				
		-	-			-				+			+		_	$\vdash$		-		-								-
	-			-						++		+-	++			$\vdash$		-		-	$\vdash$	-		-				
		-		-				_		+			╋╋					-		-				-				-
Comments		1	1	-	1	1						_			1	4	Labor	aton	Comment	s:		1	1	6		1	<u> </u>	-l
																	Te	mpe	rature Upon	Recei	ol.		5					
Relinquistra by:	1	Date	TT	ime	Received		tained i	orsye	ears			T	Dat	le	Tin	18	BC	nues	Preserved?			6	2		N			
film	107	0/2020	14	100		1	1	1				1	0:00	202	140	D			ot working			lo mell						
Relinquished by:	6	Date		īme	Received	by.	-	-	-			f	Dat		Tin		hnu	ip no	រា សារសារពិ	10 8	LUESS	to well						
1 - A																												

STURM ENVIRON	TIN	15,	N1	<b>r</b> A	L										B	RUS	HY F	ORK	NMENTA ROAD VV 26330		V		610 D S SO, CH	ARLEST	NMENTA DN, WV 2		3	(u~);
SERVICE																		04-623 523-65 N			ESSES		FAX: 30	:: 304-744 )4-744-78 BELOW		CENED	2 2021	Prove C
REPORT TO: Client Name: 1		RGY								BI	LTO	): c														RE Ce of	PGAQF	WN Department of Environmental Protect
Address:				_																					_	- 0	L.	V/V iron
City/State/Zip:																												Env
Contact Person:	-		a								1	Cont	tact F	erso	n:							-	minim			-		
Telephone Number:			_				_	-041			Tele											-						
Email Address:	1. AT.	1.000		-			-								_											-		
Sampler Name: (Print)	LARRY	GARL	TZ	4						۰.	TURN		ase C		_		Stand	lard					-			1 DAY	2 DAY	3 DAY
Sampler Signature:	9	in .	-	9	_	-	-				TURN	PUN	OUN	2 1 100					heduled; sur	charges	may apoly	Pleas	e Chec	k One				T
Project Name Special Reporting:		Email F	lasuits	-		Fax Res	ults									-			ate Needed									
opecial Reporting.			TE SAMP	21 F		AMPLE	1	PRE	SERV	TIVE	-	T	M	ATRI	(	-	-	A	NALYZE FO	R:		7						_
Sample ID / Description	START DATE	START TIME	END DATE	END TIME	DATE	TIME	Ice	OTHER	HCI NaOH	H <sub>2</sub> SO <sub>4</sub> Plastic	None None	HNO3 Groundwater	Wastewater	Sludge	Soll Other (specify):	Predrill			FREQUENCY			# of Bottles	Field pH	Flow (gpm, cfs, mgd) circle ane	Field Conductivity	Field DO	Field Chloring(ing/L or ugiL) circle one	Field Temp (F° er C°) circle one
Haught (w)		11.44			10/20/20	1250 pm	×						$\square$			X	_	11	_			3	7.1		449	-		16.2
		Nor-18						1-																				
		-	-						++	$\vdash$		-	++	_	$\vdash$	+	+	++	-	++					-			-
				-			++		++		+	+	+	+	$\left  + \right $	+	-		-				-		-	-		-
12x		-		-	-		++			$\vdash$	+	+	+	+	++	+			-	++	++	-			-			
	_		-	-			++		++	$\vdash$		+	-	+	+	+	+	++		++				-	-	-	-	
Comments Relinquisher By:	D	ale	   7	ïme	Received	cords r	etain	ed for	5 yea	rs		-		Date	1	Time		Tem	perature U perature U es Preserv	on Rec	eipt:	<	0		N			_
2-1 pm	10/2	p/2020	1.1		-			2	4	_	-		10	20.2			_											
Relinquished bu	D	ale	T	îme	Received	l by.								Date		Tim	e									_		

## STATE OF WEST VIRGINIA DEPARTMENT OF ENVIRONMENTAL PROTECTION, OFFICE OF OIL AND GAS <u>NOTICE OF INTENT TO DRILL</u>

Pursuant to W. Va. Code § 22-6A-16(b), the Notice of Intent to Drill is only required if the notice requirements of W. Va. Code § 22-6A-10(a) have NOT been met or if the Notice of Intent to Drill requirement has NOT been waived in writing by the surface owner.

 Notice Time Requirement: Notice shall be provided at least TEN (10) days prior to filing a permit application.

 Date of Notice:
 02/10/2021

 Date Permit Application Filed:
 02/20/2021

Delivery method pursuant to West Virginia Code § 22-6A-16(b)

HAND	CERTIFIED MAIL
DELIVERY	RETURN RECEIPT REQUESTED

Pursuant to W. Va. Code § 22-6A-16(b), at least ten days prior to filing a permit application, an operator shall, by certified mail return receipt requested or hand delivery, give the surface owner notice of its intent to enter upon the surface owner's land for the purpose of drilling a horizontal well: *Provided*, That notice given pursuant to subsection (a), section ten of this article satisfies the requirements of this subsection as of the date the notice was provided to the surface owner: *Provided*, *however*, That the notice requirements of this subsection may be waived in writing by the surface owner. The notice, if required, shall include the name, address, telephone number, and if available, facsimile number and electronic mail address of the operator and the operator's authorized representative.

#### Notice is hereby provided to the SURFACE OWNER(s):

Name:	Suzanne & James Evans	Name:
Address:	1064 38th Street	Address:
	Parkersburg, WV 26104	

#### Notice is hereby given:

Pursuant to West Virginia Code § 22-6A-16(b), notice is hereby given that the undersigned well operator has an intent to enter upon the surface owner's land for the purpose of drilling a horizontal well on the tract of land as follows:

State:	West Virginia	1/03/31/15 03	Easting:	541933.0				
County:	Lewis	UTM NAD 83	Northing:	4329720.8				
District:	Freemans Creek	Public Road Acc	cess:	Mare Run Road/CR 10/9				
Quadrangle:	Big Isaac WV 7.5' CAMORN	Generally used f	farm name:	Evans				
Watershed	Middle West Fork Creek							

#### This Notice Shall Include:

Pursuant to West Virginia Code § 22-6A-16(b), this notice shall include the name, address, telephone number, and if available, facsimile number and electronic mail address of the operator and the operator's authorized representative. Additional information related to horizontal drilling may be obtained from the Secretary, at the WV Department of Environmental Protection headquarters, located at 601 57<sup>th</sup> Street, SE, Charleston, WV 25304 (304-926-0450) or by visiting <u>www.dep.wv.gov/oil-and-gas/pages/default.aspx</u>.

#### Notice is hereby given by:

Well Operator:	HG Energy II Appalachia, LLC	Authorized Representative:	Diane White Diane White
Address:	5260 Dupont Road	Address:	5260 Dupont Road
	Parkersburg, WV 26101		Parkersburg, WV 26101
Telephone:	304-420-1119	Telephone:	304-420-1119
Email:	dwhite@hgenergyllc.com	Email:	dwhite@hgenergyllc.com
Facsimile:	304-863-3172	Facsimile:	304-863-3172

#### Oil and Gas Privacy Notice:

The Office of Oil and Gas processes your personal information, such as name, address and telephone number, as part of our regulatory duties. Your personal information may be disclosed to other State agencies or third parties in the normal course of business or as needed to comply with statutory or regulatory requirements, including Freedom of Information Act requests. Our office will appropriately secure your personal information. If you have any questions about our use or your personal information, please contact DEP's Chief Privacy Officer at <u>depprivacyofficer@wv.gov</u>.



#### STATE OF WEST VIRGINIA DEPARTMENT OF ENVIRONMENTAL PROTECTION, OFFICE OF OIL AND GAS NOTICE OF PLANNED OPERATION

Notice Time Requirement: notice shall be provided no later than the filing date of permit application. Date of Notice: 02/11/2021 Date Permit Application Filed: 02/21/2021

Delivery method pursuant to West Virginia Code § 22-6A-16(c)

Ħ	CERTIFIED MAIL	HAND
	RETURN RECEIPT REQUESTED	DELIVERY

Pursuant to W. Va. Code § 22-6A-16(c), no later than the date for filing the permit application, an operator shall, by certified mail return receipt requested or hand delivery, give the surface owner whose land will be used for the drilling of a horizontal well notice of the planned operation. The notice required by this subsection shall include: (1) A copy of this code section; (2) The information required to be provided by subsection (b), section ten of this article to a surface owner whose land will be used in conjunction with the drilling of a horizontal well; and (3) A proposed surface use and compensation agreement containing an offer of compensation for damages to the surface affected by oil and gas operations to the extent the damages are compensable under article six-b of this chapter. (d) The notices required by this section shall be given to the surface owner at the address listed in the records of the sheriff at the time of notice.

#### Notice is hereby provided to the SURFACE OWNER(s)

Name:	Suzanne & James Evans	×	Name:	
Address:	1064 38th Street	V	Address:	
	Parkersburg, WV 26104		0.002	

#### Notice is hereby given:

Pursuant to West Virginia Code § 22-6A-16(c), notice is hereby given that the undersigned well operator has developed a planned operation on the surface owner's land for the purpose of drilling a horizontal well on the tract of land as follows:

State:	West Virginia	LITMANIA D 92	Easting:	541933.0	
County:	Lewis	UTM NAD 83	Northing:	4329720.8	
District:	Freemans Creek	Public Road Acc	ess:	Mare Run Road / CR 10/9	
Quadrangle:	Big-Isone WV 7.5' Canden	Generally used f	arm name:	Evans	
Watershed:	Middle West Fork Creek				

#### This Notice Shall Include:

Pursuant to West Virginia Code § 22-6A-16(c), this notice shall include: (1)A copy of this code section; (2) The information required to be provided by **W. Va. Code** § 22-6A-10(b) to a surface owner whose land will be used in conjunction with the drilling of a horizontal well; and (3) A proposed surface use and compensation agreement containing an offer of compensation for damages to the surface affected by oil and gas operations to the extent the damages are compensable under article six-b of this chapter. Additional information related to horizontal drilling may be obtained from the Secretary, at the WV Department of Environmental Protection headquarters, located at 601 57<sup>th</sup> Street, SE, Charleston, WV 25304 (304-926-0450) or by visiting <u>www.dep.wv.gov/oil-and-gas/pages/default.aspx</u>.

Well Operator:	HG Energy II Appalachia, LLC	Address:	5260 Dupont Road	
Telephone:	304-420-1119		Parkersburg, WV 26101	
Email:	dwhite@hgenergyllc.com	Facsimile:	304-863-3172	

#### **Oil and Gas Privacy Notice:**

The Office of Oil and Gas processes your personal information, such as name, address and telephone number, as part of our regulatory duties. Your personal information may be disclosed to other State agencies or third parties in the normal course of business or as needed to comply with statutory or regulatory requirements, including Freedom of Information Act requests. Our office will appropriately secure your personal information. If you have any questions about our use or your personal information, please contact DEP's Chief Privacy Officer at <u>depprivacyofficer@wv.gov</u>.

FEB 2 2 2021

Environmental / 05/07/2021

4704105720



## WEST VIRGINIA DEPARTMENT OF TRANSPORTATION

# **Division of Highways**

1900 Kanawha Boulevard East • Building Five • Room 110 Charleston, West Virginia 25305-0430 • (304) 558-3505

Byrd E. White, III Secretary of Transportation/ Commissioner of Highways

January 26, 2021

Jimmy Wriston, P. E. Deputy Secretary/ Deputy Commissioner

James A. Martin, Chief Office of Oil and Gas Department of Environmental Protection 601 57<sup>th</sup> Street, SE Charleston, WV 25304

Subject: DOH Permit for the Evans 1213 Pad, Lewis County Evans 1213 N-4H Well Site

Dear Mr. Martin,

This well site will be accessed from a DOH permit #07-2020-0314 which has been issued to HG Energy II Appalachia, LLC for access to the State Road for a well site located off Lewis County Route 10/9 SLS MP 0.38.

This operator is in compliance with §22-6A-20 of the WV Code. Operator has signed a STATEWIDE OIL AND GAS ROAD MAINTENANCE BONDING AGREEMENT and provided the required Bond. This operator is currently in compliance with the DOH OIL AND GAS POLICY dated October 1, 2018. This letter is valid for permitting purposes for one year from the date of this letter.

Very Truly Yours,

any K. Clayton

Gary K. Clayton, P.E. Regional Maintenance Engineer Central Office O&G Coordinator

Office of Oil and Gas

FEB 2 2 2021

Environmental Bent of 05/07/2021

Cc: Diane White HG Energy, LLC. CH, OM, D-7 File

E.E.O./AFFIRMATIVE ACTION EMPLOYER

## HG Energy II Appalachia, LLC List of Frac Additives by Chemical Name and CAS # Evans 1213 Well Pad (N-1H to N-4H, S-5H to S-8H)

Chemical Name	CAS #	Multiple CAS #'s
Pro Shale Slik 405	Mixture	68551-12-2
		7647-14-5
		12125-02-9
		64742-47-8
Pro Hib II	Mixture	68412-54-4
		68607-28-3
		107-21-1
		111-76-2
		67-56-1
		107-19-7
Silica Sand and Ground Sand	Mixture	14808-60-7
		1344-28-1
		1309-37-1
		13463-67-7
Hydrochloric Acid 22 DEG BE	7647-01-0	
	64742.06.7	
PROGEL - 4.5	64742-96-7	
BIO CLEAR 2000	Mixture	25322-68-3
		10222-01-2
SCALE CLEAR SI 112	107-21-1	
PROBREAK 4	Mixture	57-50-1
		107-21-1
Sulfamic Acid	5329-14-6	
PRO - Flow - 102-N	Mixture	67-63-0
		68439-45-2
		2687-96-9
PROGEL - 4	9000-30-0	

RECEIVED Office of Oil and Gas

FEB 2 2 2021

WV Department of Environmental Protection

