

west virginia department of environmental protection

Office of Oil and Gas 601 57th Street, S.E. Charleston, WV 25304 (304) 926-0450 fax: (304) 926-0452

Harold D. Ward, Cabinet Secretary www.dep.wv.gov

Tuesday, April 26, 2022 WELL WORK PLUGGING PERMIT Vertical Plugging

HG ENERGY, LLC 5260 DUPONT ROAD PARKERSBURG, WV 26101

Re:

Permit approval for 4 47-043-01516-00-00

This well work permit is evidence of permission granted to perform the specified well work at the location described on the attached pages and located on the attached plat, subject to the provisions of Chapter 22 of the West Virginia Code of 1931, as amended, and all rules and regulations promulgated thereunder, and to any additional specific conditions and provisions outlined in the pages attached hereto. Notification shall be given by the operator to the Oil and Gas Inspector at least 24 hours prior to the construction of roads, locations, and/or pits for any permitted work. In addition, the well operator shall notify the same inspector 24 hours before any actual well work is commenced and prior to running and cementing casing. Spills or emergency discharges must be promptly reported by the operator to 1-800-642-3074 and to the Oil and Gas Inspector.

Upon completion of the plugging well work, the above named operator will reclaim the site according to the provisions of WV Code 22-6-30. Please be advised that form WR-38, Affidavit of Plugging and Filling Well, is to be submitted to this office within 90 days of completion of permitted well work, as should form WR-34 Discharge Monitoring Report within 30 days of discharge of pits, if applicable. Failure to abide by all statutory and regulatory provisions governing all duties and operations hereunder may result in suspension or revocation of this permit and, in addition, may result in civil and/or criminal penalties being imposed upon the operators.

Per 35 CSR 4-5.2.g this permit will expire in two (2) years from the issue date unless permitted well work is commenced. If there are any questions, please feel free to contact me at (304) 926-0450.

Operator's Well Number:

CAMPBELL, XENIL E. Farm Name:

U.S. WELL NUMBER:

47-043-01516-00-00

Vertical

Plugging

Date Issued: 4/26/2022

PERMIT CONDITIONS

West Virginia Code § 22-6-11 allows the Office of Oil and Gas to place specific conditions upon this permit. Permit conditions have the same effect as law. Failure to adhere to the specified permit conditions may result in enforcement action.

CONDITIONS

- 1. All pits must be lined with a minimum of 20 mil thickness synthetic liner.
- 2. In the event of an accident or explosion causing loss of life or serious personal injury in or about the well or while working on the well, the well operator or its contractor shall give notice, stating the particulars of the accident or explosion, to the oil and gas inspector and the Chief within twenty-four (24) hours.
- 3. Well work activities shall not constitute a hazard to the safety of persons.

04/29/2022

WW-4B Rev. 2/01

1) Dat	e Febru	,	20 22			
2) Operator's						
Wel	l No.	X E Can	npbell 4			
3)API	Well	No.	47-043		- 01516	100

STATE OF WEST VIRGINIA DEPARTMENT OF ENVIRONMENTAL PROTECTION OFFICE OF OIL AND GAS

	OFFICE OF	OIL AND GAS
	APPLICATION FOR A PERM	MIT TO PLUG AND ABANDON
4)	Well Type: Oil _x _/ Gas/ Liquid	d injection/ Waste disposal/
- /	(If "Gas, Production or Unc	derground storage) Deep/ Shallow_X
5)	Location: Elevation 713.65'	Watershed Joe's Creek
	District Duval	County_Lincoln Quadrangle_Garretts Bend 7.5
	LIC Energy LIC	Diane White
6)	Well Operator Address Address HG Energy, LLC 5260 Dupont Road	7) Designated Agent Diane White Address 5260 Dupont Road
	Parkersburg, WV 26101	Parkersburg, WV 26101
	rancies ang, iv ze ie i	
8)	Oil and Gas Inspector to be notified	9) Plugging Contractor
•	Name Terry Urban	NameTo Be Determined Upon Approval of the Permit
	Address PO Box 1207	Address
	Clendenin, WV 25045	
10)	Work Order: The work order for the mann	ner of plugging this well is as follows:
10/	**See next page for plugging manne	
	Occ next page for plagging manne	
		a F v
	E .	
	,	
	6% Gel between cement plugs	
	Erect monument with API # per D	EP specifications
	Elect monament with a 1 ii por b	Zi opodineatione
	w.	
		a
-		
Not:	ification must be given to the district of	il and gas inspector 24 hours before permitted
	c can commence.	/
TAT = -1	k order approved by inspector	1/W Date 3-72)
WOL	dider approved by inspector	

WW-4B Page 2 02/02/22

Manners of Plugging

X E Campbell #4

47-043-01516

Elev: 934.9' 708

TD: 2262'

8 5/8" csng: 129.35' -CTS

4 1/2 csng: 2255.86'- 50 sks 50/50 Pozmix

Plug No 1- 2190'-2090'

Plug No 2- 1835'-1660'

Free point, cut, pull 4 1/2" csng - est 950'

Plug No 3- 1000'-950' (adjust for cut)

Plug No 4- 180'-0'

Erect monument w/ API # per DEP specifications

6% gel between cement plugs

TOC OF 4/2" MAY BE 2 2000; IF SO ADJUST ACCORDINGLY. GWM

> RECEIVED Office of Oil and Gas

MAR 1 4 2022

WV Department of Environmental Protection

Cement All Oil E GAS, FORMATIONS
Including Elevation Salt & Coal Freshwah

04/29/2022

OG-10 Rev. - 9-71 DEPARTMENT OF MINES OIL & GAS DIVISION Oil and Gas Division DEFT. OF MINES Rotary_ WELL: RECORD Recycling-Comb. QuadrangleSt. Albans . 15 Water Flood___ 'Storage Permit No. Lin-1516 Disposal Company PENNZOIL COMPANY Cement fill up Used in · Left : Casing and Address P. O. Box 1588: Parkeraburg. Dilling in Well . Cu. st. (Sks.). Farm Xenil E. Campbell Locition (water) Joe's Creek Elev 1706-65 Well No. County Lincoln District - Dreval The surface of tract is owned in fee by Dolores: " Maxine Cruey 129.35 Address 505 Alexander St. Cedar Grove W. Mineral rights, are owned by Xenil E. Campbell Agent Address 1604 Harket St. Pksbg. #ks/ 50/50 Poz-Drilling Co Drilling, C Initial open Low. <u> ட்ட</u>்cu. ft. per day_ Final production hrs. before test. Well open --Well treatment details: Attach copy of cementing record. Add: 566 bble. lease crude and Treated perfs. 20.000\$ 20/40 sd 2207-2223 · (20 holes) Coal was encountered at Feet Fresh water Producing Sand • Remarks Substructure 20 Clay 20. . 285 Reck 285 930 Shale 930 1433 .Salt Sand Office of Oil and Gas Shale ... 1483 ... 1511: Little Lime . 1483 Pencil Cave 1517 Big Lime 1701 McCrady Shale, 1718 W Department of Pocono Injun: 1718 1784 Wronmental Protection Shale : 1784 1850 Weir Sand 1850 1926. 2176 Shale . Coffee Shale 2200 2222 Berea 2200 Total Depth

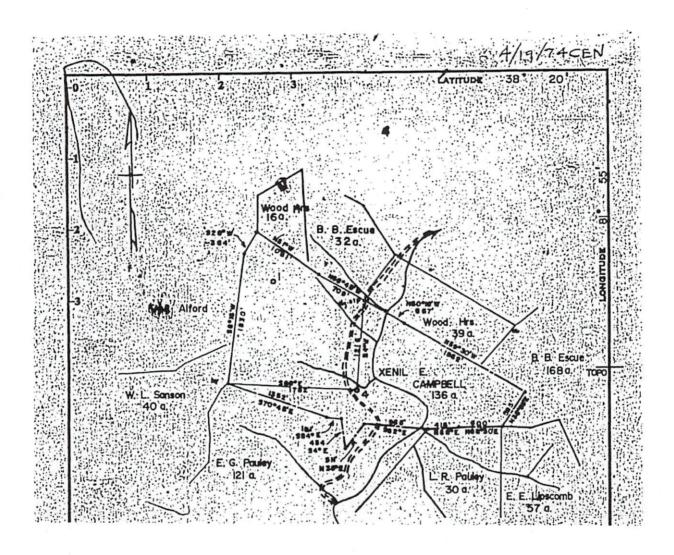
Indicates Electric Log topi in the remarks sectioni

PENNZOIL COMPANY Well Completion Report

RECEIVED
Office of Oil and Gas

MAR 1 4 2022

XENIL E. CAMPBELL Well No	4 New Well_xWV Department of
County: Lincoln	State: West Virginia
Pool Name: Griffithsville Northeast Pool No	57 Elevation 713.65' KB:KK
	Depth: From to
Date Drilled In: April 25, 1974 Pays	: Oil: From to
Original Total Depth: 2262'	
Plug Back Depth: 2227'	Gas: From to to
<u>Production</u> <u>Initial</u> <u>Present</u>	<u>After Fracture</u>
0i1	
Gas	
8-5/8" Surface Csg. set @ 129' KB: & Gr. H-40 New: Us	sed Wt. 20# Collars ST&C
Cement Reg. Neat Amount 75 Sacks Plug Down	
4-1/2" Production Csg. set @ 2255' KB:GK Gr. K-55 New	
Cement 50/50 Posmix Amount 50 Sacks Plug Down	, and the second
Larged has D. L. C.	Date: April 26, 1974
Logs Used: Gamma Ray-Comp. Density-Caliper	:
Perforated by: McCullough	Date:May 4, 1974
Perforations: 2207'-2223' - 4 holes/ft 20 hole	
Treatment Data	
Fluid Sand Acid Solvent Gel	Breaking Fluid F.R. N.E. Agent Loss Agent Agent
Type	
Amount 566 20,000 500 4	
Breakdown Pressure: 1400 Treating Pressure: Max.	3000 Min. 2750 Avg. 2800
Avg. Inj. Rate 23.5 BPM ISIP 1650 @	AM:PM 5 min. SIP 1500
10 min. SIP 1400 15 min. SIP 1300	Other 2 hr. SIP 1150#
EQUIPMENT USED	
Service Company: Dowell	ННР 1592
By: Jamal A. Awwad Da	te Fractured: 5/4/74 04/29/2022



RECEIVED Office of Oil and Gas

MAR 1 4 2022

WV Department of Environmental Protection

				4/19/74	CEN
0 1	2		CATITUDE	38 20	
No. 1					
\	是"杨林"。	•			
					10
2	Wood Ars	B. Escue			· RO
		320	1		
					E The
3 Spec Alford	>		BOW W		- ₹
-	O A A	XX	Wood: Hrs.	\searrow	
. At 2			1000	B B E	CJE.
		XENIL	CAMPBELL		того
W. L. Sonson 40 a	\$70°.8	**	36 a	1	
	ig/ 984° E	1	THE ME SO		
	E. G. Pausey	111/1	$\langle \ \ \ \rangle$	/	
3-/	. 121 a	= //	L R Pality	\prec	
		//		E. E. Lloscom	b ;;;
		$\left\langle \cdot \cdot$	3		
		\mathbf{N}_{i}			
					经验
Surf. Dolores Maxine Crusy					
505 Alexander St. Cedar Grove W. Va.		d Came 1 10	200		
25039	Source of Horse	E.G. Paule	y No I. Elev	705.17	
	I, the understance	d, haveby cortify the	this map is correct	t to the best of a	sy know-
Fracture	and regulations	of the oil and gas	section of the min	by paragraph 6 o	Virginia.
Drill Deeper) lies	No. 124W Sens	rest N 8	9 1/ W	79
Company	OIL COMPANY	- · · · · · · · · · · · · · · · · · · ·	TATE OF WEST		
Address P.O. Box 1588,	Parkersburg, W. Vs. 261		OIL AND GAS	DIVISION	3.05\\ 2.
Farm XENIL E CAMPE	Lease No. 39923				
Well (I'arm) INO.	Serial INO.	WEL	L LOCAT		
Elevation (Spirit Level) 7	15		LE NO. 0	<u>1-1576</u>	
Cause LINCOLN	District DUVAL	+ Denc	tes location of we	to 62.500. let	ates tude
Surveyor CURT Surveyor's Registration No.	IS A. LUCAS	and los	gitude lines bei	g represented	. P. J.
Surveyor's Registration No.	Prawing No.	— Deno	tes one inch space	s on border lis	e of
Date 4-19-74			tracing.		

WW-4A Revised 6-07

February 2, 2022 1) Date: 2) Operator's Well Number X E Campbell #4

3) API Well No.: 47 -

01516 043

STATE OF WEST VIRGINIA

4) Surfa	ace Own	er(s) to be served:	5) ((a) Coal Operate			
(a) N	ame	Darlene Walker, et all		Name			
Addr	ess	474 Joe's Creek Road		Address			
		Sod, WV 25564	2				
(b) N	ame			(b) Coal O	wner(s) with Declarati	on	
Addr	ess			Name	NA		
				Address	-	,	
				3.7		1	
(c) N	ame			Name			
Addr	ess			- Address			
6) Inspec	ctor	Terry Urban			essee with Declaration		
Addre	ess	P O Box 1207	1111	Name		. *	
		Clendenin, WV 25045	110	Address			
	1	304-549-5915					
Telep	hone	004 040 0010					
TO TH	(1) The apwell it	RSONS NAME pplication to Plug and s and the plugging wor lat (surveyor's map) sh	Abandon a Well on l rk order; and owing the well location	Form WW-4B, which	ceived this Form and the	ved in the work and descri	bes the
TO TH	(1) The ay well it (2) The p. The reason y However, you Take notice accompanying the Application, we have the Application of th	pplication to Plug and is and the plugging wor lat (surveyor's map) show ou received these document are not required to take that under Chapter 22-6 cmg documents for a permit	Abandon a Well on lark order; and owing the well location ents is that you have rigany action at all. of the West Virginia Code to plug and abandon a the location described of the mailed by registered or the location described of the mailed by registered.	Form WW-4B, which on on Form WW-6. The appearance of the undersigned well with the Chief of the attached Applied or certified mail or	ceived this Form and the	wed in the work and descri in the instructions on the rever as filed this Notice and Applica Virginia Department of Enviro ed Form WW-6. Copies of this (s) named above (or by public	bes the ses side. Tion and findental s Notice,
TO TH	(1) The ay well it (2) The p. The reason y However, you Take notice accompanying the Application, we have the Application of th	pplication to Plug and s and the plugging wor lat (surveyor's map) show are not required to take that under Chapter 22-6 on g documents for a permit with respect to the well at ion, and the plat have be	Abandon a Well on lark order; and owing the well location ents is that you have rigany action at all. of the West Virginia Code to plug and abandon a the location described of the mailed by registered or mailed by registered.	Form WW-4B, which on on Form WW-6. The appearance of the undersigned well with the Chief of the attached Applied or certified mail or	ch sets out the parties involuded in the parties involuded in the parties involuded in the parties involuded in the office of Oil and Gas, West retion and depicted on the attach	wed in the work and descri in the instructions on the rever as filed this Notice and Applies Virginia Department of Enviro	bes the ses side. Tion and findental s Notice,
TO TH	(1) The ay well it (2) The p. The reason y However, you Take notice accompanying the Application, we have the Application of th	pplication to Plug and s and the plugging wor lat (surveyor's map) show are not required to take that under Chapter 22-6 on g documents for a permit with respect to the well at ion, and the plat have be	Abandon a Well on lark order; and owing the well location ents is that you have rigany action at all. of the West Virginia Code to plug and abandon a the location described oven mailed by registered e day of mailing or delivered.	Form WW-4B, which on on Form WW-6. It is getter that appeared by the undersigned we well with the Chief of on the attached Application or certified mail or ery to the Chief.	ch sets out the parties involuded in the parties involuded in the parties involuded in the parties involuded in the office of Oil and Gas, West retion and depicted on the attach	wed in the work and descri in the instructions on the rever as filed this Notice and Applica Virginia Department of Enviro ed Form WW-6. Copies of this (s) named above (or by public	bes the ses side. Tion and Sintential s Notice,
TO TH	(1) The ay well it (2) The p. The reason y However, you Take notice accompanying the Application, we have the Application of th	pplication to Plug and s and the plugging wor lat (surveyor's map) show are not required to take that under Chapter 22-6 on g documents for a permit with respect to the well at ion, and the plat have be	Abandon a Well on lark order; and owing the well location ents is that you have rigany action at all. of the West Virginia Code to plug and abandon a the location described of the mailed by registered enday of mailing or delivery well Operator	Form WW-4B, which on on Form WW-6. It is ghts regarding the applied the undersigned would with the Chief of the attached Applied or certified mail or ery to the Chief.	ch sets out the parties invol- olication which are summarized a ell operator proposes to file or ha of the Office of Oil and Gas, West eation and depicted on the attached delivered by hand to the person	wed in the work and descri in the instructions on the rever as filed this Notice and Applica Virginia Department of Enviro ed Form WW-6. Copies of this (s) named above for by public WV Departmental Properties	bes the ses side. Tion and findental s Notice,
TO TH	(1) The ay well it (2) The p. The reason y However, you Take notice accompanying the Application, we have the Application of th	pplication to Plug and s and the plugging wor lat (surveyor's map) show are not required to take that under Chapter 22-6 on g documents for a permit with respect to the well at ion, and the plat have be	Abandon a Well on lark order; and owing the well location ents is that you have rigany action at all. If the West Virginia Code to plug and abandon a the location described of the mailed by registered ents and the location described of the well of mailing or delivered well of the	Form WW-4B, which on on Form WW-6. The control of the application of the application of the attached Application of the attached mail or certified mail or c	ch sets out the parties involuded in the parties involuded in the parties involuded in the parties involuded in the office of Oil and Gas, West retion and depicted on the attach	in the instructions on the reversals filed this Notice and Applications of the Privitor of Environmental Privitor of Privitor	bes the ses side. Tion and Sintential s Notice,
TO TH	(1) The as well it (2) The plant (2) The plant (2) The plant (3) Take notice accompanying Protection, with Applicate certain circum (3) OFFICE (4) The point (4) The plant	pplication to Plug and is and the plugging work lat (surveyor's map) shows are not required to take that under Chapter 22-6 cmg documents for a permit with respect to the well at ion, and the plat have be mistances) on or before the	Abandon a Well on lark order; and owing the well location ents is that you have rigany action at all. If the West Virginia Code to plug and abandon a the location described of the location described of the mailed by registered eday of mailing or deliver. Well Operator By: Its:	Form WW-4B, which on on Form WW-6. The second of the application of the application of the attached Application of the attached mail or certified mail or ce	ch sets out the parties involudication which are summarized to the Office of Oil and Gas, West cation and depicted on the attached delivered by hand to the person Diana Whate	in the instructions on the reversals filed this Notice and Applies Virginia Department of Edwird ed Form WW-6. Copies of this (s) named above for by public WV Departmental Profice of	bes the ses side. Don and online as less than the ses side. Solice, solice, solice, in the ses side.
TO TH	(1) The as well it (2) The plant of the reason yellowever, you take notice accompanying Protection, we happlicate certain circum of the Applicate certain cert	pplication to Plug and is and the plugging work lat (surveyor's map) shows are not required to take that under Chapter 22-6 cmg documents for a permit with respect to the well at ion, and the plat have be mstances) on or before the well at the control of the well at ion, and the plat have be mstances) on or before the well at ion.	Abandon a Well on lark order; and owing the well location ents is that you have rigany action at all. If the West Virginia Code to plug and abandon a the location described of the mailed by registered ents and the location described of the well of mailing or delivered well of the	Form WW-4B, which on on Form WW-6. It is ghats regarding the appear of the undersigned with the Chief of the attached Applied or certified mail or ery to the Chief. HG Energy, LLC Diane White Agent 5260 Dupont Road	ch sets out the parties involudication which are summarized to the Office of Oil and Gas, West cation and depicted on the attached delivered by hand to the person Diana Whate	wed in the work and descri in the instructions on the rever as filed this Notice and Applica Virginia Department of Enviro ed Form WW-6. Copies of this (s) named above for by public WV Departmental Pro-	bes the ses side. From and sind and sind and side and sid
TO TH	(1) The arm well it (2) The plant of the reason yellowever, you take notice accompanying Protection, when Applicate certain circum of the Applicate certain ci	pplication to Plug and is and the plugging work lat (surveyor's map) shows are not required to take that under Chapter 22-6 cmg documents for a permit with respect to the well at ion, and the plat have be mistances) on or before the	Abandon a Well on lark order; and owing the well location ents is that you have rigany action at all. If the West Virginia Code to plug and abandon a the location described of the location described of the mailed by registered eday of mailing or deliver. Well Operator By: Its:	Form WW-4B, which on on Form WW-6. The second of the application of the application of the attached Application of the attached mail or certified mail or ce	ch sets out the parties involudication which are summarized to the Office of Oil and Gas, West cation and depicted on the attached delivered by hand to the person Diana Whate	in the instructions on the reversals filed this Notice and Applies Virginia Department of Edwird ed Form WW-6. Copies of this (s) named above for by public WV Departmental Profice of	bes the ses side. From and sindental s Notice, 20102 in ent of rotection CEIVED

My Commission Expires Oil and Gas Privacy Notice

The Office of Oil and Gas processes your personal information, such as name, address and phone number, as a part of our regulatory duties. Your personal information may be disclosed to other State agencies or third parties in the normal course of business or as needed to comply with statutory or regulatory requirements, including Freedom of Information Act requests. Our office will appropriately secure your personal information. If you have any questions about our use of your personal information, please contact DEP's Chief Privacy Officer at depprivacyoffier@wv.gov. 04/29/2022



HG Energy, LLC 5260 Dupont Road Parkersburg, WV 26101 (304) 420-1100 - Office (304) 863-3172 - Fax

February 2, 2022

Darlene Walker, et al 474 Joe's Creek Road Sod, WV 25564

RE:

X E Campbell No. 4 (47-043-01516)

Duval District, Lincoln County

West Virginia

Dear Landowner:

Enclosed are copies of various application papers that we have filed with the West Virginia Department of Environmental Protection (WVDEP), Office of Oil and Gas. A well work permit is being requested for the above-referenced well.

Pursuant to WV Code Chapter 22B, Article 6, you are receiving copies of this correspondence because the well or other anticipated disturbance is located on your surface property. Your rights as a landowner are detailed in the enclosed permit application papers.

No action on your part is required. If you have any questions or comments regarding this application, you may call this office at (304) 420-1119 or email at dwhite@hgenergyllc.com.

Very truly yours,

Diane White

Diane C. White

Enclosures

пj	U.S. Postal Service™ CERTIFIED MAIL® RECEIPT Domestic Mail Only
312	For delivery information, visit our website at www.usps.com
П	OF FICIAL SBURG
	Certified Mail Fee
ᄓ	For delivery information, visit our website at www.usps.com. Certified Mail Fee S Extra Services & Fees (check box, add fee at appropriate)
0000	
	Return Receipt (hardcopy) Return Receipt (electronic) S Postmark
	Return Receipt (electronic) Certified Mail Restricted Delivery Adult Signature Required Return Receipt (electronic) The Postmark Receipt (electronic) The Postmark The Pos
2000	Adult Signature Required \$
	Postage
2720	5
7	Total Postage and Fees
	Sent To
F	Darlene Walker et al.
7021	Street and Apt. No., or PO Box No. 474 Joe's Creek Road
1~	City State 7/P+4®
	50d WV 25564
	PS Form 3800, April 2015 PSN 7530-02-000-9047 See Reverse for Instructions

RECEIVED Office of Oil and Gas

MAR 1 4 2022

WV Department of Environmental Protection

4704301516

SURFACE OWNER WAIVER

Operator's Well Number

X E Campbell No. 4

INSTRUCTIONS TO SURFACE OWNERS NAMED ON PAGE WW4-A

The well operator named on page WW-4A is applying for a permit from the State to plug and abandon a well. (Note: If the surface tract is owned by more than three persons, then these materials were served on you because your name appeared on the Sheriff's tax ticket on the land or because you actually occupy the surface tract. In either case, you may be the only owner who will actually receive these materials.) See Chapter 22 of the West Virginia Code. Well work permits are valid for 24 months. If you do not own any interest in the surface tract, please forward these materials to the true owner immediately if you know who it is. Also, please notify the well operator and the Office of Oil and Gas.

NOTE: YOU ARE NOT REQUIRED TO FILE ANY COMMENT. WHERE TO FILE COMMENTS AND OBTAIN ADDITIONAL INFORMATION:

Chief, Office of Oil and Gas
Department of Environmental Protection
601 57th St. SE
Charleston, WV 25304
(304) 926-0450

Time Limits and methods for filing comments. The law requires these materials to be served on or before the date the operator files his Application. You have FIVE (5) DAYS after the filing date to file your comments. Comments must be filed in person or received in the mail by the Chief's office by the time stated above. You may call the Chief's office to be sure of the date. Check with your postmaster to ensure adequate delivery time or to arrange special expedited handling. If you have been contacted by the well operator and you have signed a "voluntary statement of no objection" to the planned work described in these materials, then the permit may be issued at any time.

<u>Comments must be in writing.</u> Your comments must include your name, address and telephone number, the well operator's name and well number and the approximate location of the proposed well site including district and county from the application. You may add other documents, such as sketches, maps or photographs to support your comments.

The Chief has the power to deny or condition a well work permit based on comments on the following grounds:

- 1) The proposed well work will constitute a hazard to the safety of persons.
- 2) The soil erosion and sediment control plan is not adequate or effective;
- 3) Damage would occur to publicly owned lands or resources;
- 4) The proposed well work fails to protect fresh water sources or supplies;
- 5) The applicant has committed a substantial violation of a previous permit or a substantial violation of one or more of the rules promulgated under Chapter 22, and has failed to abate or seek review of the violation...".

If you want a copy of the permit as it is issued or a copy of the order denying the permit, you should request a copy from the Chief.

VOLUNTARY STATEMENT OF NO OBJECTION

I hereby state that I have read the instructions to surface owners and that I have received copies of a Notice and Application For A Permit To Plug And Abandon on Forms WW-4A and WW-4B, and a survey plat.

I further state that I have no of	ojection	to the planned	i work	described in these materials,	and I have no
objection to a permit being issued on thos	e mater	ials.			
FOR EXECUTION BY A NATURAL PER	RSON			FOR EXECUTION BY A CO	DRPORATION,
ETC.				RECEIVED Office of Oil and Gas	
	Date	Na	ame _	MAD 1 4 2022	
Signature		Ву	7	MAR 1 4 2022	
-		Its	· _		Date
				Environmental Protection	7
				Signature	04729/2022

WW-9 (5/16)

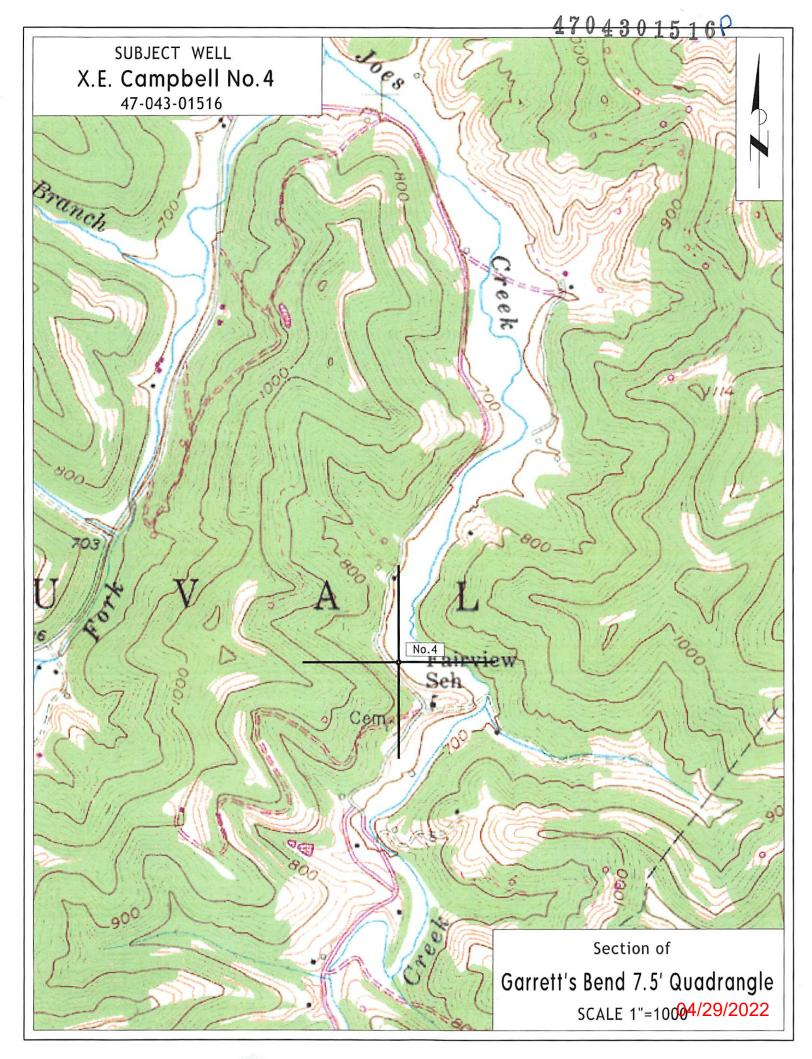
API Number 47	043	_ 01516	
Operator's Well N	lo.		

STATE OF WEST VIRGINIA DEPARTMENT OF ENVIRONMENTAL PROTECTION OFFICE OF OIL AND GAS

FLUIDS/ CUTTINGS DISPOSAL & RECLAMATION PLAN

HO Faces HO	OD COLO 404407049
Operator Name HG Energy, LLC	OP Code 494497948
	Quadrangle Garrett's Bend 7.5'
Do you anticipate using more than 5,000 bbls of water to complete	e the proposed well work? Yes No
Will a pit be used? Yes No✓	¥
If so, please describe anticipated pit waste:	
	No / If so, what ml.?
Proposed Disposal Method For Treated Pit Wastes:	
Land Application (if selected provide a	A CONTRACTOR OF THE CONTRACTOR
Reuse (at API Number	(umber)
Off Site Disposal (Supply form WW-9	for disposal location)
Other (Explain Any well effluent will be con	stained in tanks until disposed of off site at an approved disposal facility.
Will closed loop system be used? If so, describe: No	
Drilling medium anticipated for this well (vertical and horizontal)	? Air, freshwater, oil based, etc. NA
-If oil based, what type? Synthetic, petroleum, etc. NA	
Additives to be used in drilling medium? NA	RECEIVED Office of Oil and Gas
Drill cuttings disposal method? Leave in pit, landfill, removed of	fsite, etc. NA MAR 1 4 2022
-If left in pit and plan to solidify what medium will be us	ed? (cement, lime, sawdust) NA
-Landfill or offsite name/permit number? If applicable, to be	be determined upon approval of the plugging permit WW Department of Environmental Protection
Permittee shall provide written notice to the Office of Oil and Gas West Virginia solid waste facility. The notice shall be provided with where it was properly disposed.	
on April 1, 2016, by the Office of Oil and Gas of the West Virgin provisions of the permit are enforceable by law. Violations of any or regulation can lead to enforcement action. I certify under penalty of law that I have personally e application form and all attachments thereto and that, based on my the information, I believe that the information is true, accurate, submitting false information, including the possibility of fine or in Company Official Signature Diane White	nditions of the GENERAL WATER POLLUTION PERMIT issued in Department of Environmental Protection. I understand that the verm or condition of the general permit and/or other applicable law examined and am familiar with the information submitted on this inquiry of those individuals immediately responsible for obtaining and complete. I am aware that there are significant penalties for imprisonment.
Subscribed and sworn before me this 2nd day of FE	erruaey 2022
Subscribed and sworn before me this 2nd day of FE Consider Second My commission expires 7 31 2022	Notary Public OFFICIAL SEAL STATE OF WEST VIRGINIA NOTARY PUBLIC CASSIDY A BOARDMAN 5301 13th DAI 29/2022 My Commission Expires July 31, 2022

roini w w-5			Operator's W	ell No.	
Proposed Revegetation Treat	ment: Acres Disturbe	d 0.5 Acres	Preveg etation pl	Ι	
	3 Tons/acre or to c				
Fertilizer type 10)/20/20				
Fertilizer amount_		500 lbs/acre	•		
Mulch_Straw		2 Tons/acre			
		Seed Mixture	<u>s</u>		
Te	mporary	3	Perma	nent	
Seed Type	lbs/acre		Seed Type	lbs/acre	
Tall Fescue	40	Tal	Fescue	40	
Ladino Clover	5	Lac	lino Clover	5	
	2				
maps(s) of road, location, provided). If water from the (L, W), and area in acres, of Photocopied section of invo	the land application a	rea.	ne, include dimensions (L,	w, b) of the pit, and di	mensions
Thotoopica become of any	11				CEIVED
	1/W				FOII and Gas
Plan Approved by:				MAR	1 4 2022
Comments:				WV De Environm	epariment of ental Protecti
			4		g #0
	Ser.		æ		
8					
		N .			*
		9			
Title: Izzita	Aldr	Date:	3-7-20		_
Field Pavioused?) Vec	()No			



West Virginia Department of Environmental Protection Office of Oil & Gas

WELL LOCATION FORM: GPS

API: 47-	043 - 01516	WELL NO:4	
FARM NAME:	Xenil E. Campbell		
RESPONSIBLE PARTY N	HG Energy, LLC		
COUNTY:	Lincoln	DISTRICT: D	uval
QUADRANGLE:	Garrett's Bend 7.5'		
SURFACE OWNER:	Darlene Walker et al.		
ROYALTY OWNER:	HG Energy, LLC et al.		
UTM GPS NORTHING:	4,236,796		
UTM GPS EASTING:	419,902	GPS ELEVATION:	(708.5') 216 m.
 Datum: NA height above Accuracy to Data Collection 	GPS coordinates that do not meet the AD 1983, Zone:17 North, Coordinate we mean sea level (MSL) - meters. To Datum - 3.05 meters action Method: The Post Processed Differential action of the processed Differential action.	te Units: meters, Altitude:	
Mapping Grade	Real-Time Differential GPS X Post Processed Differential Real-Time Differential		Office of Oil and Gas
•	certify this data is correct to the best formation required by law and the re f Oil and Gas.	٠	WV Dep. of Environmental Protectio
Diane White	Diane C. White	Designated Agent	
Signature		Title	
Decemb	er 15, 2021		
Date			



Stansberry, Wade A <wade.a.stansberry@wv.gov>

Plugging Vertical Well Work Permit API: 47-043-01516 & 47-043-01809)

1 message

Stansberry, Wade A <wade.a.stansberry@wv.gov>

Tue, Apr 26, 2022 at 1:30 PM

To: Diane White dwhite <a href="mailto:J

I have attached a copy of the newly issued well permit number. This will serve as your copy.

47-043-01516 - 4

47-043-01809 - 4

If you have any questions, then please contact us here at the Office of Oil and Gas.

Thank you,

Wade A. Stansberry

Environmental Resource Specialist 3

West Virginia Department of Environmental Protection

Office of Oil & Gas

601 57th St. SE

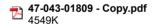
Charleston, WV 25304

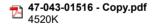
(304) 926-0499 ext. 41115

(304) 926-0452 fax

Wade.A.Stansberry@wv.gov

4 attachments







43-01809 IR-8.pdf 257K