

west virginia department of environmental protection

Office of Oil and Gas 601 57th Street, S.E. Charleston, WV 25304 (304) 926-0450 fax: (304) 926-0452

Harold D. Ward, Cabinet Secretary www.dep.wv.gov

Tuesday, August 24, 2021 WELL WORK PLUGGING PERMIT Vertical Plugging

CONSOLIDATION COAL COMPANY 1 BRIDGE STREET MONONGAH, WV 265540000

Re: Permit approval for 4285 47-049-01113-00-00

This well work permit is evidence of permission granted to perform the specified well work at the location described on the attached pages and located on the attached plat, subject to the provisions of Chapter 22 of the West Virginia Code of 1931, as amended, and all rules and regulations promulgated thereunder, and to any additional specific conditions and provisions outlined in the pages attached hereto. Notification shall be given by the operator to the Oil and Gas Inspector at least 24 hours prior to the construction of roads, locations, and/or pits for any permitted work. In addition, the well operator shall notify the same inspector 24 hours before any actual well work is commenced and prior to running and cementing casing. Spills or emergency discharges must be promptly reported by the operator to 1-800-642-3074 and to the Oil and Gas Inspector.

Upon completion of the plugging well work, the above named operator will reclaim the site according to the provisions of WV Code 22-6-30. Please be advised that form WR-38, Affidavit of Plugging and Filling Well, is to be submitted to this office within 90 days of completion of permitted well work, as should form WR-34 Discharge Monitoring Report within 30 days of discharge of pits, if applicable. Failure to abide by all statutory and regulatory provisions governing all duties and operations hereunder may result in suspension or revocation of this permit and, in addition, may result in civil and/or criminal penalties being imposed upon the operators.

Per 35 CSR 4-5.2.g this permit will expire in two (2) years from the issue date unless permitted well work is commenced. If there are any questions, please feel free to contact me at (304) 926-0450.

Martin Iames A Chief

Operator's Well Number: 4285 Farm Name: ANNETTE M. SPEERHAS U.S. WELL NUMBER: 47-049-01113-00-00 Vertical Plugging Date Issued: 8/24/2021

Promoting a healthy environment.



PERMIT CONDITIONS

West Virginia Code § 22-6-11 allows the Office of Oil and Gas to place specific conditions upon this permit. Permit conditions have the same effect as law. <u>Failure to adhere to the specified</u> permit conditions may result in enforcement action.

CONDITIONS

1. All pits must be lined with a minimum of 20 mil thickness synthetic liner.

T

- 2. In the event of an accident or explosion causing loss of life or serious personal injury in or about the well or while working on the well, the well operator or its contractor shall give notice, stating the particulars of the accident or explosion, to the oil and gas inspector and the Chief within twenty-four (24) hours.
- 3. Well work activities shall not constitute a hazard to the safety of persons.
- 4. This well is under a consent order and must be plugged within two years of the date of issuance of this permit.

47-049-0113P

WW-4 Rev.	B 2/01	1) Date JULY 28 , 20 21 2) Operator's Well No. 4285 3) API Well No. 47- 049 - 01113
	DEPARTMENT OF ENVI	WEST VIRGINIA IRONMENTAL PROTECTION FOIL AND GAS
	APPLICATION FOR A PER	RMIT TO PLUG AND ABANDON
4)	Well Type: Oil/ Gas _ X _/ Liqu:	id injection/ Waste disposal/
	(If "Gas, Production or Ur	nderground storage) Deep/ Shallow
5)	Location: Elevation 1243.92'	Watershed CAMPBELL RUN OF PYLES FORK OF BUFFALO CREE
5)	Location: Elevation <u>1243.92</u> District <u>MANNINGTON</u>	
	District MANNINGTON	County MARION Quadrangle MANNINGTON W.V/
	District MANNINGTON	County MARION Quadrangle MANNINGTON W.V/
	District MANNINGTON	County MARION Quadrangle MANNINGTON W.V/
	District MANNINGTON Well Operator Address 1 BRIDGE STREET MONONGAH, WV 26554 Oil and Gas Inspector to be notified	County MARION Quadrangle MANNINGTON W.V/ 7) Designated Agent DAVID RODDY Address 1 BRIDGE STREET MONONGAH, WV 26554 9) Plugging Contractor
6)	District MANNINGTON Well Operator Address 1 BRIDGE STREET MONONGAH, WV 26554	County MARION Quadrangle MANNINGTON W.V/ 7) Designated Agent DAVID RODDY Address 1 BRIDGE STREET MONONGAH, WV 26554

10) Work Order: The work order for the manner of plugging this well is as follows:

EXHIBIT No 1, SEE (NO MINE THROUGH)

RECEIVED Office of Oil and Gas

AUG 16 2021

WV Department of Environmental Protection

Notification must be given to the district oil and gas inspector 24 hours before permitted work can commence.

Duyen Ham 8/10/21 Work order approved by inspector Date

08/27/2021

EXHIBIT NO.1

From the experience and technology developed since 1970 in plugging oil and gas wells for mining through, Consolidation Coal's Northern West Virginia Operations will utilize the following method to plug all future wells.

SOLID PLUG METHOD

- (a) If active well: clean out to total depth and plug back according to state regulations to a minimum of 200 feet below lowest minable coal seam.
- (b) If abandoned well: clean out to first plug 200 feet below lowest minable coal seam.
 - (c) Circulate through tubing or drill steel an expanding Class A cement plug from a minimum of 200 feet below minable coal seam to a point 100 feet above minable coal.

Circulate through tubing or drill steel an expanding Class A cement plug from 100 feet above coal seam to surface.

A monument will be installed with API No. and stating "solid plug".

RECEIVED Office of Oil and Gas

47-049-01113P

AUG 16 2021



47	-049	0111	3 P

WW-4A		1) I	Date:	JULY 28, 2021
Revised 6-07		2) (Operator's Well Numb	4285
		3) A	PI Well No.: 47 -	049 - 01113
D	EPARTMENT OF ENVIR <u>NOTICE 0F APPI</u>	STATE OF WEST VIR ONMENTAL PROTEC LICATION TO PLUG A	TION, OFFICE OF	
 Surface Ow (a) Name 	mer(s) to be served: ANNETTE M. SPEERHAS	5) (a) Coal Operat Name	or Consolidat	in Cal Company
Address	293 PLEASANTVIEW DR.	Address	1 BRIDGE STREET	
muicos	MIDLAND, PA 15059	Address	MONONGAH, WV 26554	1
(b) Name		(b) Coal ()wner(s) with Declara	
Address		Name		
		Address	-	
(c) Name		Name		
Address		Address		
6) Inspector	BRYAN HARRIS	(c) Coal L	essee with Declaratio	n
Address	P.O. BOX 157	Name		
	VOLGA, WV 26238	Address		
Telephone	(304) 553-6087			

TO THE PERSONS NAMED ABOVE: You should have received this Form and the following documents:

- The application to Plug and Abandon a Well on Form WW-4B, which sets out the parties involved in the work and describes the (1)well its and the plugging work order; and
- The plat (surveyor's map) showing the well location on Form WW-6. (2)

The reason you received these documents is that you have rights regarding the application which are summarized in the instructions on the reverses side. However, you are not required to take any action at all.

Take notice that under Chapter 22-6 of the West Virginia Code, the undersigned well operator proposes to file or has filed this Notice and Application and accompanying documents for a permit to plug and abandon a well with the Chief of the Office of Oil and Gas, West Virginia Department of Environmental Protection, with respect to the well at the location described on the attached Application and depicted on the attached Form WW-6 Copies of this Notice, the Application, and the plat have been mailed by registered or certified mail or delivered by hand to the person(s) named above (or by publication in certain circumstances) on or before the day of mailing or delivery to the Chief.


DATILIAL SEL - NUTARY PUBLIC	Well Operator By:	DAVID RODDY	
STATE OF WEST VINUMIA	Its:	PROJECT ENGINEER	
BICHARD WALTON	Address	1 BRIDGE STREET	
BRIDGEPORT, WV 26330 My Commission Expires June 20, 2022		MONONGAH, WV 26554	
My Commission Expires June 20, 200	Telephone	(304) 534-4748	
Subscribed and sworn before the th	is for de		

Environmental Protection

The Office of Oil and Gas processes your personal information, such as name, address and phone number, as a part of our regulatory duties. Your personal information may be disclosed to other State agencies or third parties in the normal course of business or as needed to comply with statutory or regulatory requirements, including Freedom of Information Act requests. Our office will appropriately secure your personal information. If you have any questions about our use of your personal information, please contact DEP's Chief Privacy Officer at depprivacyoffier@wv.gov.



47-049-01113P



RECEIVED Office of Oil and Gas

AUG 1 6 2021

WV Department of Environmental Protection

08/27/2021

W	W-	4B
---	----	----

API No.	47-049-01113 -
Farm Name	
Well No.	4285

INSTRUCTIONS TO COAL OPERATORS OWNERS AND LESSEE

The well operator named on the obverse side of WW-4 (B) is about to abandon the well described in the enclosed materials and will commence the work of plugging and abandoning said well on the date the inspector is notified. Which date shall not be less then five days after the day on which this notice and application so mailed is received, or in due course should be received by the Department of Environmental Protection Office of Oil & Gas.

This notice and application is given to you in order that your respective representatives may be present at the plugging and filling of said well. You are further notified that whether you are represented or not the operator will proceed to plug and fill said well in the manner required by Section 24, Article 6, Chapter 22 of the Code and given in detail on obverse side of this application.

NOTE: If you wish this well to be plugged according to 22-6-24(d) then as per Regulation 35CSR4-13.9 you must complete and return to this office on form OB-16 "Request by Coal Operator, Owner, or Lessee for plugging" prior to the issuance of this plugging permit.

WAIVER

The undersigned coal operator ____/ owner ____/ lessee ____/ of the coal under this well location has examined this proposed plugging work order. The undersigned has no objection to the work proposed to be done at this location, provided, the well operator has complied with all applicable requirements of the West Virginia Code and the governing regulations.

Date: 8-2-21

I A Roll By: THED RODPY Its Pesignented Agent

RECEIVED Office of Oil and Gas

AUG 16 2021

WV Department of Environmental Protection

08/27/2021

WW-9 API Number 47 - 049 01113 (5/16) Operator's Well No. 4455
STATE OF WEST VIRGINIA DEPARTMENT OF ENVIRONMENTAL PROTECTION OFFICE OF OIL AND GAS FLUIDS/ CUTTINGS DISPOSAL & RECLAMATION PLAN Operator Name
Watershed (HUC 10) CAMPBELL RUN OF PYLES FORK OF BUFFALO CREEK Quadrangle MANNINGTON W.VA
Do you anticipate using more than 5,000 bbls of water to complete the proposed well work? Yes No Will a pit be used? Yes No If so, please describe anticipated pit waste:
Will a synthetic liner be used in the pit? Yes No 🖌 If so, what ml.?
Proposed Disposal Method For Treated Pit Wastes:
 Land Application (if selected provide a completed form WW-9-GPP) Underground Injection (UIC Permit Number) Reuse (at API Number) Off Site Disposal (Supply form WW-9 for disposal location) Other (Explain
Will closed loop systembe used? If so, describe: Yes. Gel circulated from tank thru well bore and returned to tank
Drilling medium anticipated for this well (vertical and horizontal)? Air, freshwater, oil based, etc. Gel or Cement
-If oil based, what type? Synthetic, petroleum, etc
Additives to be used in drilling medium? Bentonite, Bicarbonate of Soda
Drill cuttings disposal method? Leave in pit, landfill, removed offsite, etc. Shaker cutting buried on site.
-If left in pit and plan to solidify what medium will be used? (cement, lime, sawdust) N/A
-Landfill or offsite name/permit number? <u>N/A</u>
Permittee shall provide written notice to the Office of Oil and Gas of any load of drill cuttings or associated waste rejected at any West Virginia solid waste facility. The notice shall be provided within 24 hours of rejection and the permittee shall also disclose where it was properly disposed.
I certify that I understand and agree to the terms and conditions of the GENERAL WATER POLLUTION PERMIT issued on April 1, 2016, by the Office of Oil and Gas of the West Virginia Department of Environmental Protection. I understand that the provisions of the permit are enforceable by law. Violations of any term or condition of the general permit and/or other applicable law or regulation can lead to enforcement action. I certify under penalty of law that I have personally examined and am familiar with the information submitted on this application form and all attachments thereto and that, based on my inquiry of those individuals immediately responsible for o btaining the information, I believe that the information is true, accurate, and complete. I am aware that there are significant penalties for

submitting false information, including the possibility of fine or imprisonment.	
Company Official Signature	RECEIVED Office of Oil and Gas
Company Official (Typed Name) David Roddy	AUG 1 6 2021
Company Official Title Project Engineer	
	WV Department of Environmental Protection
Subscribed and sworn before me this 2 day of day of	, 20 <u>}</u>
RWD	Notary Public
My commission expires June Loy LOFF	STATE OF WEST VIRGINIA RICHARD WALTEN 441 BROADWAY AVENUE BROGEPORT W 21330 My Commission Expires June 20, 2022
	A State of the sta

Consolidation Coal Company Northern West Virginia Operations 1 Bridge Street Monongah, WV 26554

phone: 304-534-4748 fax: 304-534-4739 e-mail: ronnieharsh@consolenergy.com web: www.coalsource.com

*Name: RONNIE HARSH *title: Project Engineer

April. 7, 2014

Department of Environmental Protection Office of Oil and Gas 601 57th Street, SE Charleston, WV 25304-2345 Phone: (304) 926-0499 Far: (304) 926-0452

To Whom It May Concern:

As per the Department of Environmental Protection, Office of Oil and Gas request, Consolidation Coal Company, Northern West Virginia Operations, submits the following procedures utilizing pit waste.

Upon submitting a well work application (without general permit for Oil and Gas Pit Waste Discharge Application), Consolidation Coal Company, Northern West Virginia Operations, will construct no pits, but instead will use mud tanks to contain all drilling muds.

Once the well is completed, that material (minus the cave material) will be trucked to the next well to be plugged or to DEP impoundment facilities number U-78-83, U-104-83, or U-1011-93.

Sincerely,

Roma Nend

Ronnie Harsh Project Engineer

RECEIVED Office of Oil and Gas

AUG 16 2021

WV Department of Environmental Protection

Form WW-9		Operator's We	ell No. 4285
Proposed Revegetation Treatm	ent: Acres Disturbed 1	Preveg etation pH	
Lime 3	Tons/acre or to correct	to pH <u>6.0</u>	
Fertilizer type 10-20	-20 or equivalent		
Fertilizer amount 500)	lbs/acre	
Mulch_2		Tons/acre	
		Seed Mixtures	
Tem	porary	Perman	ent
Seed Type	lbs/acre	Seed Type	lbs/acre
See Attachment	160	See Attachment	100

Attach:

Maps(s) of road, location, pit and proposed area for land application (unless engineered plans including this info have been provided). If water from the pit will be land applied, provide water volume, include dimensions (L, W, D) of the pit, and dimensions (L, W), and area in acres, of the land application area.

Photocopied section of involved 7.5' topographic sheet.

Plan Approved by: Buyen Harm	
Comments:	······································
- 1	2'
Fitle: Inspector Date: 8/10/	Z BECEIVED Office of Oil and Ga
Field Reviewed? ()Yes ()No	AUG 16 200



2-049-0113P

HARD

25

DORM

.

NOTICE TO CONSUMERS "Notice: Arbitration/conciliation/mediation required by soveral states. Under the seed laws of soveral states, rebitation, mediation, or conditation is required as a proroguistic to maintaining a logal action based upon the takens of seed, to which this notice is stached, to produce as represented. The notice is stached, to produce as represented. The consumer fuels is a complexit (swom for AR, FL, IN, MS, SG, TX, WA; signed chy CA, ID, ND, SC) along with the nequired ting los (where applicable) with the Commissioner/Director/Secretary of Agriculture, Seed Commissioner (Director Secretary of Agriculture) Colour within such time is to permit respondent of the crops, plants, a trace by the discontrated service within exchange from them. designated agency and the seedsman from whom the Based was purchased. A copy of the complaint shall be wont to the setter by cartiled or registered mail or an otherwise provided by state statue."

NOTICE TO BUYER WE WARRANT THAT SEEDS WE SRL WILL CONFORM TO TK2 LABEL DESCRIPTION RECURED UNDER STATE AND REDERAL LAWS, WITHIN RECORDED TO LEPANCES, WE WITHIN RECORNZED TOLERANCES. WE NAKE NO WARRANTIES, BORDESSED ON INFLIED, OF MERCHANTABILITY, HTNESS FOR PURPOSE, OR OTHERMISE, WHICH WOULD EXTEND BEYOND SUCH DESCRETICHS, AND IN ANY EVENT OLD DESCRETICHS, AND IN ANY EVENT OLD UABILITY FOR BREACH OF ANY WARRANTY OR CONTRACT WITH RESPECT TO SUCH SEED IS LIMITED TO THE PURCHASE PHIOE OF SUCH SEEDS.

SEMINOLE

:

MIXTURE-COASTAL SEED 2015 LOT NO:7M1000 CROP: .58 INERT: 1 INERT: 1.56 HEED SEED: .26 UARIETY MAGNUM POTOMAC 08G OR OR 29 11 90 85 - 200 19639213-LINN NOT STATED 0Ŕ ČŔ 85 85 CLIMAX NDT STATEO 85.60 83.00 60.00 .00 Crin Crin

0Ŕ

Heno Treatments

RYEGRASS

ATING MATERIAL RENNIAL RYEGRASS

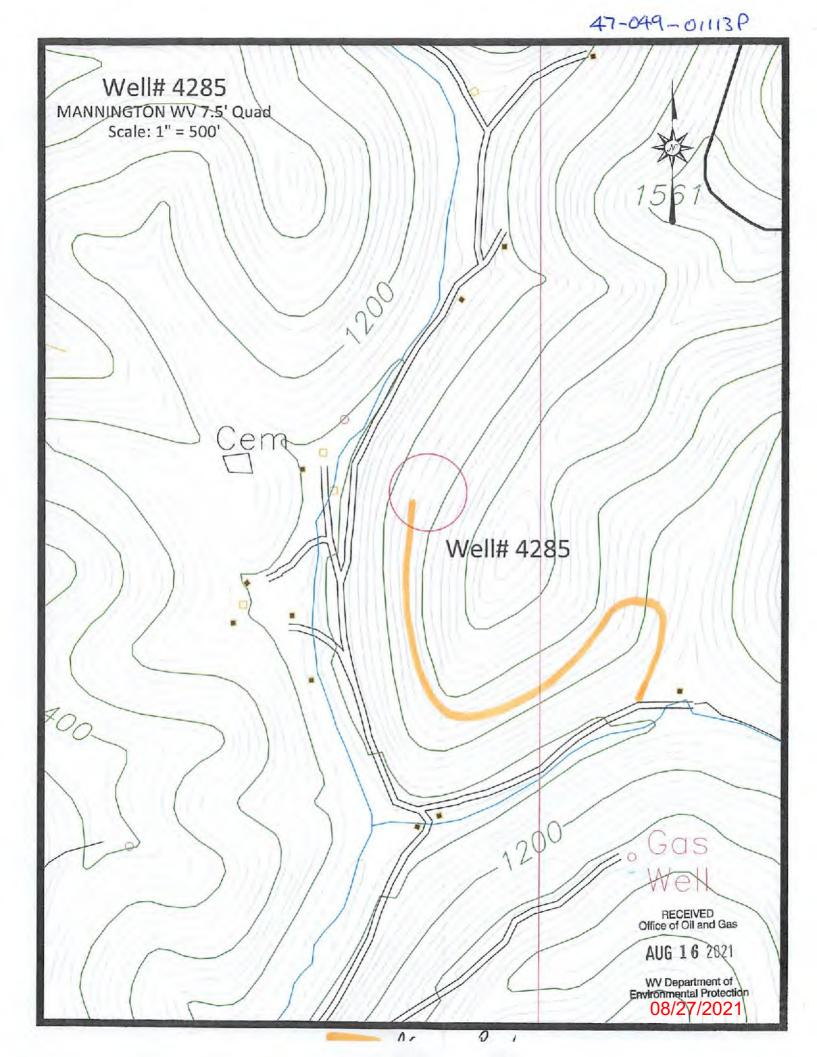
CLOVER CORTING MATERIAL TIMOTHY BIROSFOOT TREFOIL CONTING MATERIAL LADING CLOVER CONTING MATERIAL

NOXIOUS WEEDS PER LO

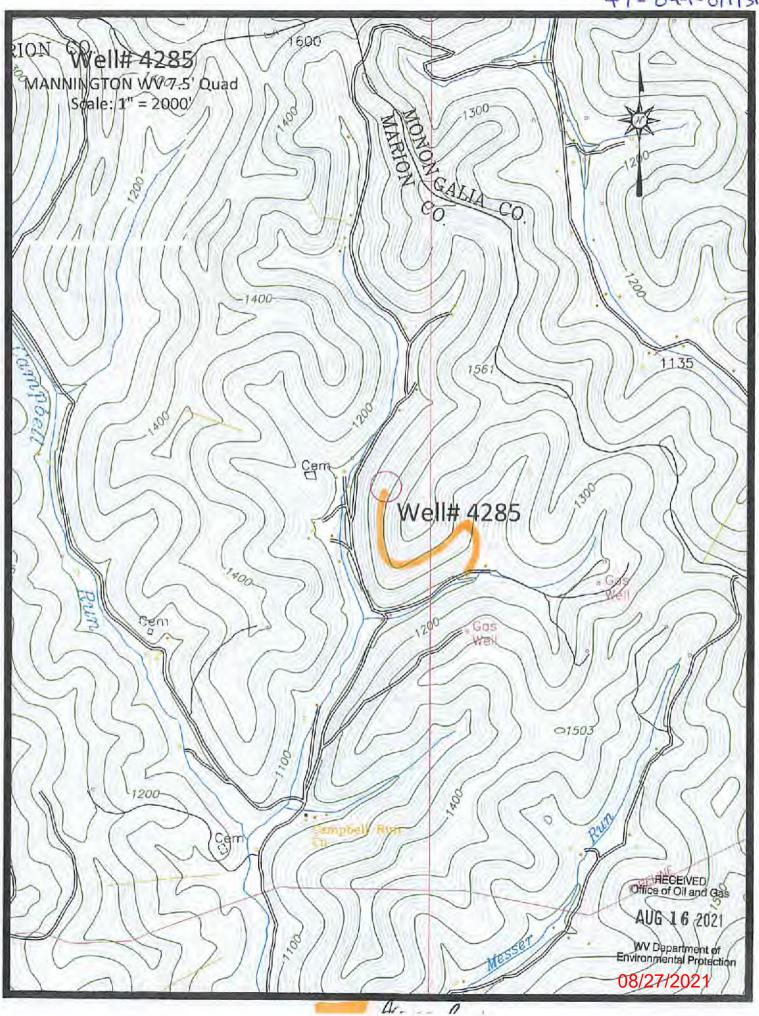
RECEIVED Office of Oil and Gas

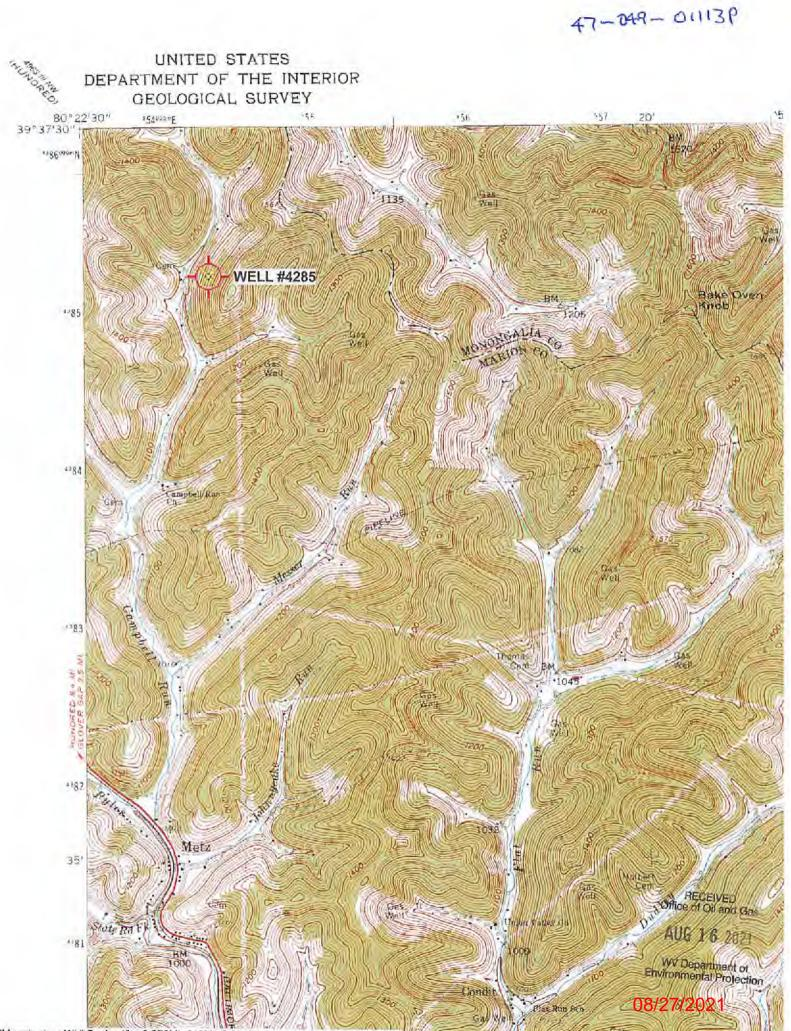
AUG 16 2021

WV Department of Environmental Protection



47-049-01113P





"Mannington: WV" Scale: 1" = 0.379Mi 610Mi 2.000Et 1.Mi = 2.640" 1 cm = 240Mi

WW-7 8-30-06						
West	Virginia I	Department of H		tal Pro	otection	
		Office of Oil a				
		LL LOCATION	FORM: GP	100		
API:	47-049	9-01113	WELL NO .:	42	285	-
FARM NA	ME: J.L.	DULANEY	nentidatic	m for	1 600	Cherry V.
RESPONS	IBLE PARTY	NAME: WEST VIR	GINIA LAND F	RESOU	RCES INC	pany
COUNTY:	MADIC	No. a contraction of the second se	DISTRICT:	ANN	INGTON	J
			DISTRICT:			-
QUADRAM	NGLE: IVIA	NNINGTON	W.VA			-
SURFACE	OWNER: A	NNETTE M. S	SPEERHAS	S		
						-
ROYALTY	OWNER:	1 005 000				-
UTM GPS	NORTHING:	4,385,392 m	1		1243'	
UTM CDS	EASTING:	554,458 m	GPS ELEVA	TION.	379 m	
preparing a	new well locati	ed above has chosen t on plat for a plugging Dil and Gas will not ac	permit or assigned	d API nu	umber on the	
the followin	ig requirements	:				
		983, Zone: 17 North, C can sea level (MSL) –		meters, A	Altitude:	
2. /	Accuracy to Da	tum – 3.05 meters				
	Data Collection	Method: : Post Processed Diffe	montial			
Survey		Real-Time Different				
Mapping	g Grade GPS	: Post Processed D	ifferential			
		Real-Time Differ	ential	1	Off	RECEIVED fice of Oil and (
I the unders belief and sl	igned, hereby c	y of the topography n ertify this data is corre formation required by 1	nap showing the	v know	ledge and	UG 16 202 V Department of onmental Protect
X	378	Professio	onal Surveyor	JUI	LY 28, 202	1
Signature	1		Title		Date	-
1	1				00	27/2021



Stansberry, Wade A <wade.a.stansberry@wv.gov>

Plugging Vertical Well Work Permit (API: 47-049-01113)

1 message

 Stansberry, Wade A <wade.a.stansberry@wv.gov>
 Wed, Aug 25, 2021 at 8:58 AM

 To: Jay Hores <jayhores@coalsource.com>, David Roddy <davidroddy@coalsource.com>, "Harris, Bryan O"

 <bryan.o.harris@wv.gov>, Mark Trach <mtrach@wvassessor.com>

I have attached a copy of the newly issued well permit number, "4285", API: (47-049-01113). This will serve as your copy.

If you have any questions, then please contact us here at the Office of Oil and Gas.

Thank you,

Wade A. Stansberry

Environmental Resource Specialist 3

West Virginia Department of Environmental Protection

Office of Oil & Gas

601 57th St. SE

Charleston, WV 25304

(304) 926-0499 ext. 41115

(304) 926-0452 fax

Wade.A.Stansberry@wv.gov

2 attachments

▶ 47-049-01113 - Copy.pdf 1195K

Pariable IR-8 Blank.pdf 157K