

west virginia department of environmental protection

Office of Oil and Gas 601 57th Street, S.E. Charleston, WV 25304 (304) 926-0450 fax: (304) 926-0452

Austin Caperton, Cabinet Secretary www.dep.wv.gov

Tuesday, July 31, 2018 WELL WORK PLUGGING PERMIT Vertical Plugging

CONSOLIDATION COAL COMPANY 1 BRIDGE STREET

MONONGAH, WV 265540000

Re: Permit approval for R-284 47-049-02483-00-00

This well work permit is evidence of permission granted to perform the specified well work at the location described on the attached pages and located on the attached plat, subject to the provisions of Chapter 22 of the West Virginia Code of 1931, as amended, and all rules and regulations promulgated thereunder, and to any additional specific conditions and provisions outlined in the pages attached hereto. Notification shall be given by the operator to the Oil and Gas Inspector at least 24 hours prior to the construction of roads, locations, and/or pits for any permitted work. In addition, the well operator shall notify the same inspector 24 hours before any actual well work is commenced and prior to running and cementing casing. Spills or emergency discharges must be promptly reported by the operator to 1-800-642-3074 and to the Oil and Gas Inspector.

Upon completion of the plugging well work, the above named operator will reclaim the site according to the provisions of WV Code 22-6-30. Please be advised that form WR-38, Affidavit of Plugging and Filling Well, is to be submitted to this office within 90 days of completion of permitted well work, as should form WR-34 Discharge Monitoring Report within 30 days of discharge of pits, if applicable. Failure to abide by all statutory and regulatory provisions governing all duties and operations hereunder may result in suspension or revocation of this permit and, in addition, may result in civil and/or criminal penalties being imposed upon the operators.

Per 35 CSR 4-5.2.g this permit will expire in two (2) years from the issue date unless permitted well work is commenced. If there are any questions, please feel free to contact me at (304) 926-0450.

James A. Martin Chief

Operator's Well Number: Farm Name: U.S. WELL NUMBER: Vertical Date Issued: 7/31/2018 R-284 STEPHEN M. DAVIS 47-049-02483-00-00 Plugging 7/31/2018

Promoting a healthy environment.

PERMIT CONDITIONS

West Virginia Code §22-6-11 allows the Office of Oil and Gas to place specific conditions upon this permit. Permit conditions have the same effect as law. <u>Failure to adhere to the specified permit conditions may result in enforcement action.</u>

CONDITIONS

1. All pits must be lined with a minimum of 20 mil thickness synthetic liner.

I

- 2. In the event of an accident or explosion causing loss of life or serious personal injury in or about the well or while working on the well, the well operator or its contractor shall give notice, stating the particulars of the accident or explosion, to the oil and gas inspector and the Chief within twenty-four (24) hours.
- 3. Well work activities shall not constitute a hazard to the safety of persons.

	47-049-024836
	ORIGINAL API NO. WAS
	47-049-72136
	77-041-12130
WW-4B Rev. 2/01	1) Date JULY 9 , 20 18
	2)Operator's Well No. R-264
	3) API Well No. 47- 649 - 72136
DEPARTMENT OF ENVIS	EST VIRGINIA RONMENTAL PROTECTION OIL AND GAS
APPLICATION FOR A PERM	ait to plug and abandon
4) Well Type: Oil X / Gas / Liquid	injection / Waste disposal /
(If "Gas, Production or Unc	ierground storage) Deep/ Shallow
5) Location: Elevation 1145.38	Watershed BUFFALO CREEK
District MANNINGTON	County MARION Quadrangle GLOVER GAP, WV 7.5
6) Well Operator CONSOLIDATION COAL COMPANY	7) Designated Agent DAVID RODDY
Address 1 BRIDGE STREET	Address 1 BRIDGE STREET
MONONGAH, WV 26554	MONONGAH, WV 26554
8) Oil and Gas Inspector to be notified Name SAM WARD	
Address P.O. BOX 2327	Name Address
BUCKHANNON, WV 26201	

10) Work Order: The work order for the manner of plugging this well is as follows:

SEE EXHIBIT NO. 1

5

MSHA IDI C EXEMPTION

Notification must be given to the district oil and gas inspector 24 hours before permitted work can commence.

50 DWarth Date 7/13/2018 Work order approved by inspector

08/03/2018

EXHIBIT NO.1

From the experience and technology developed since 1970 in plugging oil and gas wells for mining through, Consolidation Coal's Northern West Virginia Operations will utilize the following method to plug all future wells.

SOLID PLUG METHOD

- -(a) If active well: clean out to total depth and plug back according to state regulations to a minimum of 200 feet below lowest minable coal seam.
- (b) If abandoned well: clean out to first plug 200 feet below lowest minable coal
 - (c) Circulate through tubing or drill steel an expanding Class A cement plug from a minimum of 200 feet below minable coal seam to a point 100 feet above minable coal.

7113/2018

Circulate through tubing or drill steel an expanding Class A cement plug from 100 feet above coal seam to surface.

A monument will be installed with API No. and stating "solid plug".

47-049-024830

U.S. Department of Labor

Mine Safety and Health Administration 4015 Wilson Boulevard Arlington, Virginia 22203-1934



JUL 13 2001

In the matter of Consolidation Coal Company Robinson Run No. 95 I.D. No. 46-01318 MSHA LOIC EVENTION Petition for Modification

Docket No. M-2001-015-C

PROPOSED DECISION AND ORDER

On February 6, 2001, a petition was filed seeking a modification of the application of 30 CFR 75.1700 to Petitioner's Robinson Run No. 95 Mine. The Petitioner alleges that the alternative method outlined in the petition will at all times guarantee no less than the same measure of protection afforded by the standard.

The alternative method proposed by the petitioner is similar to that approved under similar petitions for modification with the exception of certain terms and conditions. Specifically, the District Manager has the authority to allow mining within 300 feet without plugging, and to accept wells cleaned and plugged prior to the effective date of this Order if the plugging methods are documented and meet the terms and conditions of this Order.

MSHA personnel conducted an investigation of the petition and filed a report of their findings and recommendations with the Administrator for Coal Mine Safety and Health. After a careful review of the entire record, including the petition and MSHA's investigative report and recommendation, this Proposed Decision and Order (PDO) is issued.

Finding of Fact and Conclusion of Law

The alternative method proposed by the Petitioner (as amended by MSHA) will at all times guarantee no less than the same measure of protection afforded the miners under 30 CFR 75.1700.

The petitioner reports that more than 550 oil and gas wells have been plugged and more than 475 plugged wells have been successfully mined through since the company first received modifications to the application of the standard at several of its other mines. Further, the petitioner adopted the special terms and condition MSHA imposed in Docket No. M-1990-066-C for the Shoemaker Mine. The petitioner plans to clean out and plug all wells including those with existing plugging affidavits, prior to mining through. Typically, the wells are less than 2000 feet deep. The Robinson Run No. 95 Mine is extracting coal on the Pittsburgh Coal Seam. There are old workings on the coal seams above, and coal seams which are greater than 24 inches thick both above and below the current mine workings at various locations. Generally, the Pittsburgh Coal Seam is 200 to 700 feet from the surface depending upon the topography. The majority of the wells which will be plugged were drilled before 1930 prior to enactment of any drilling or plugging standards. Also, many of the well were abandoned before federal or state regulations became effective.

Unless the existing records show that an abandoned well was plugged using techniques equivalent to this proposed decision and order's terms and condition, and that information is submitted and accepted in accordance with Paragraph 2(s) as providing the required level of safety by the District Manager, the well shall be again cleaned, inadequate plugging materials drilled out and the well plugged in accordance with the terms and conditions of this proposed decision and order before such wells may be cut through or approached within the allowed limits. The summary information provided by the petition suggests that special attention to securing and interpreting the suite of drill logs required by Paragraph 1(a)(4) is needed to ensure that, at a minimum, the expanding cement plug extends from at least 200 feet below the lowest minable seam through 100 feet above the highest minable seam, unless the seams are separated by an interval greater than 300 feet, in which case each seam may be plugged individually.

On the basis of the petition and the findings of MSHA's investigation, Consolidation Coal Company is granted a modification of the application of 30 CFR 75.1700 to its Robinson Run No. 95 Mine. The mine is currently plugging and cutting through oil and gas wells using the special terms and conditions granted in the Proposed Decision and Order for Docket No. M-1979-261-C finalized August 18, 1980. This PDO will supercede the terms and conditions of that Order when it becomes effective.

ORDER

Wherefore, pursuant to the authority delegated by the Secretary of Labor to the Administrator for Coal Mine Safety and Health, and pursuant to Section 101(c) of the Federal Mine Safety and Health Act of 1977, 30 U.S.C., sec. 811(c), it is ordered that Consolidation Coal Company's Petition for Modification of the application of 30 CFR 75.1700 at the Robinson Run No. 95 Mine is hereby: GRANTED, for mining through or near (whenever the safety barrier diameter is reduced to a distance less than the District Manager would approve pursuant to Section 75.1700) plugged oil or gas wells penetrating the Pittsburgh seam and other minable coal seams, conditioned upon compliance with the following terms and conditions:

- Procedures to be utilized when plugging oil or gas wells.
 - a. <u>Cleaning out and preparing oil and gas wells</u>. Prior to plugging an oil or gas well, the following procedure shall be followed:
 - (1) A diligent effort shall be made to clean the borehole to the original total depth. If this depth cannot be reached, the borehole shall be cleaned out to a depth which would permit the placement of at least 200 feet of expanding cement below the base of the lowest minable coal bed.
 - (2) When cleaning the borehole, a diligent effort shall be made to remove all the casing in the borehole. If it is not possible to remove all casing, the casing which remains shall be perforated, or ripped, at intervals spaced close enough to permit expanding cement slurry to infiltrate the annulus between the casing and the borehole wall for a distance of at least 200 feet below the base of the lowest minable coal bed.
 - (3) If the cleaned-out borehole produces gas, a mechanical bridge plug shall be placed in the borehole in a competent stratum at least 200 feet below the base of the lowest minable coal bed, but above the top of the uppermost hydrocarbon-producing stratum. If it is not possible to set a mechanical bridge plug, a substantial brush plug may be used in place of the mechanical bridge plug.
 - (4) A suite of logs shall be made consisting of a caliper survey, directional deviation survey, and log(s) suitable for determining the top and bottom of the lowest minable coal bed and

potential hydrocarbon producing strata and the location for the bridge plug.

- (5) If the uppermost hydrocarbon-producing stratum is within 200 feet of the base of the lowest minable coal bed, properly placed mechanical bridge plugs or a suitable brush plug described in Subparagraph (a) (3) shall be used to isolate the hydrocarbon producing stratum from the expanding cement plug. Nevertheless, a minimum of 200 feet of expanding cement shall be placed below the lowest minable coal bed.
- (6) The wellbore shall be completely filled and circulated with a gel that inhibits any flow of gas, supports the walls of the borehole, and increases the density of the expanding cement. This gel shall be pumped through open-end tubing run to a point approximately 20 feet above the bottom of the cleaned out area of the borehole or bridge plug.
- b. <u>Plugging oil or gas wells to the surface.</u> The following procedures shall be utilized when plugging gas or oil wells to the surface:
 - (1)A cement plug shall be set in the wellbore by pumping an expanding cement slurry down the tubing to displace the gel and fill the borehole to the surface. (As an alternative, the cement slurry may be pumped down the tubing so that the borehole is filled with Portland cement or a Portland cement-fly ash mixture from a point approximately 100 feet above the top of the lowest minable coal bed to the surface with an expanding cement plug extending from at least 200 feet below the lowest minable coal bed to the bottom of the Portland cement.) There shall be at least 200 feet of expanding cement below the base of the lowest minable coal bed.
 - (2) A small quantity of steel turnings, or other small magnetic particles, shall be embedded in the top of the cement near the surface to serve as a permanent magnetic monument of the borehole.

- c. <u>Plugging oil or gas wells using the vent pipe</u> <u>method.</u> The following procedures shall be utilized when using the vent pipe method for plugging oil and gas wells:
 - (1) A 4½-inch or larger vent pipe shall be run into the wellbore to a depth of 100 feet below the lowest minable coal bed and swedged to a smaller diameter pipe, if desired, which will extend to a point approximately 20 feet above the bottom of the cleaned out area of the borehole or bridge plug.
 - (2) A cement plug shall be set in the wellbore by pumping an expanding cement slurry, Portland cement, or a Portland cement-fly ash mixture down the tubing to displace the gel so that the borehole is filled with cement. The borehole and the vent pipe shall be filled with expanding cement for a minimum of 200 feet below the base of the lowest minable coal bed. The top of the expanding cement shall extend upward to a point approximately 100 feet above the top of the lowest minable coal bed.
 - (3) All fluid shall be evacuated from the vent pipe to facilitate testing for gases. During the evacuation of fluid, the expanding cement shall not be disturbed.
 - (4) The top of the vent pipe shall be protected to prevent liquids or solids from entering the wellbore, but permit ready access to the full internal diameter of the vent pipe when necessary.
- d. <u>Plugging oil and gas wells for use as degasifica-</u> <u>tion boreholes.</u> The following procedures shall be utilized when plugging oil or gas wells for subsequent use as degasification boreholes:
 - A cement plug shall be set in the wellbore by pumping an expanding cement slurry down the tubing to displace the gel and provide at least 200 feet of expanding cement below the lowest minable coal bed. The top of the

expanding cement shall extend upward to a point above the top of the coal bed being mined. This distance shall be based on the average height of the roof strata breakage for the mine.

- (2) To facilitate methane drainage, degasification casing of suitable diameter, slotted or perforated throughout its lower 150 to 200 feet, shall be set in the borehole to a point 10 to 30 feet above the top of the expanding cement.
- (3) The annulus between the degasification casing and the borehole wall shall be cemented from a point immediately above the slots or perforations to the surface.
- (4) The degasification casing shall be cleaned out for its total length.
- (5) The top of the degasification casing shall be fitted with a wellhead equipped as required by the District Manager. Such equipment may include check valves, shut-in valves, sampling port, flame arrestor equipment, and security fencing.
- 2. The following cut-through procedures (a-t) apply whenever the petitioner reduces the safety barrier diameter to a distance less than the District Manager would approve pursuant to Section 75.1700 or proceeds with an intent to cut through a plugged well:
 - a. Prior to reducing the safety barrier to a distance less than the District Manager would approve pursuant to Section 75.1700 or proceeding with an intent to cut through a plugged well, the operator shall notify the District Manager or his designee.
 - b. The MSHA District Manager or designee may conduct a conference prior to mining through any plugged well to review and approve the specific procedures for mining through the well. Representatives of the operator, the representative of the miners, and the appropriate State agency shall be informed, within a reasonable time prior to the conference, and be given an opportunity to attend

and participate. This meeting may be called by the operator.

- c. Mining in close proximity to or through a plugged well shall be done on a shift approved by the District Manager or designee.
- d. The District Manager or designee, representative of the miners, and the appropriate State agency shall be notified by the operator in sufficient time prior to the mining through operation in order to have an opportunity to have representatives present.
- e. When using continuous mining equipment, drivage sights shall be installed at the last open crosscut near the place to be mined to ensure intersection of the well. The drivage sites shall not be more than 50 feet from the well. When using longwall mining methods, drivage sights shall be installed on 10-foot centers for a distance of 50 feet in advance of the well bore. The drivage sights shall be installed in the headgate and tailgate.
- f. Firefighting equipment, including fire extinguishers, rock dust, and sufficient fire hose to reach the working face area of the mining through shall be available when either the conventional or continuous mining method is used. The fire hose shall be located in the last open crosscut of the entry or room. All fire hoses shall be ready for operation during the mining through.
- g. Sufficient supplies of roof support and ventilation materials shall be available and located at the last open crosscut. In addition, an emergency plug and/or plugs shall be available in the immediate area of the cut through.
- h. The quantity of air required by the approved mine ventilation plan, but not less than 6,000 cubic feet of air per minute for scrubber equipped continuous miners or not less than 9,000 cubic feet per minute for continuous miner sections using auxiliary fans or line brattice only, shall be used to ventilate the working face during the mining through operation. The quantity of air

required by the ventilation plan, but not less than 30,000 cfm, shall reach the working face of each future longwall during the mine-through operation.

- i. Equipment shall be checked for permissibility and serviced on the shift prior to mining through the well.
- j. The methane monitor(s) on the continuous mining machine or the longwall shear and face shall be calibrated on the shift prior to mining through the well.
- k. When mining is in progress, tests for methane shall be made with a hand-held methane detector at least every 10 minutes from the time that mining with the continuous mining machine is within 30 feet of the well until the well is intersected and immediately prior to mining through. When mining with longwall mining equipment, the tests for methane shall be made at least every 10 minutes when the longwall face is within 10 feet of the well. During the actual cutting through process, no individual shall be allowed on the return side until mining through has been completed and the area has been examined and declared safe.
- 1. When using continuous mining methods, the working place shall be free from accumulations of coal dust and coal spillages, and rock dust shall be placed on the roof, rib and floor to within 20 feet of the face when mining through or near the well on the shift or shifts during which the cut through will occur. On longwall sections rock dusting shall be conducted and placed on the roof, rib, and floor up to both headgate and tailgate gob.
- m. When the wellbore is intersected, all equipment shall be deenergized and the place thoroughly examined and determined safe before mining is resumed. Any well casing shall be removed and no open flame shall be permitted in the area until adequate ventilation has been established around the wellbore.

- n. After a well has been intersected and the working place determined safe, mining shall continue inby the well a sufficient distance to permit adequate ventilation around the area of the wellbore.
- o. No person shall be permitted in the area of the mining through operation except those actually engaged in the operation, company personnel, representatives of the miners, personnel from MSHA, and personnel from the appropriate State agency.
- p. The mining through operation shall be under the direct supervision of a certified official. Instructions concerning the mining through operation shall be issued only by the certified official in charge.
- q. MSHA personnel may interrupt or halt the mining through operation when it is necessary for the safety of the miners.
- r. A copy of the petition shall be maintained at the mine and be available to the miners.
- s. The Petitioner shall file a plugging affidavit setting forth the persons who participated in the work, a description of the plugging work, and a certification by the Petitioner that the well has been plugged as described.
- t. Within 60 days after this PDO becomes final, the Petitioner shall submit proposed revisions for its approved 30 CFR Part 48 training plan to the Coal Mine Safety and Health District Manager. These proposed revisions shall include initial and refresher training regarding compliance with the terms and conditions stated in the PDO.

Any party to this action desiring a hearing on this matter must file in accordance with 30 CFR 44.14, within 30 days. The request for hearing must be filed with the Administrator for Coal Mine Safety and Health, 4015 Wilson Boulevard, Arlington, Virginia 22203.

If a hearing is requested, the request shall contain a concise summary of position on the issues of fact or law desired to be raised by the party requesting the hearing, including specific objections to the proposed decision. A party other than Petitioner who has requested a hearing shall also comment upon all issues of fact or law presented in the petition, and any party to this action requesting a hearing may indicate a desired hearing site. If no request for a hearing is filed within 30 days after service thereof, the Decision and Order will become final and must be posted by the operator on the mine bulletin board at the mine.

Michael U./ Lawless Deputy Administrator for Coal Mine Safety and Health

Certificate of Service

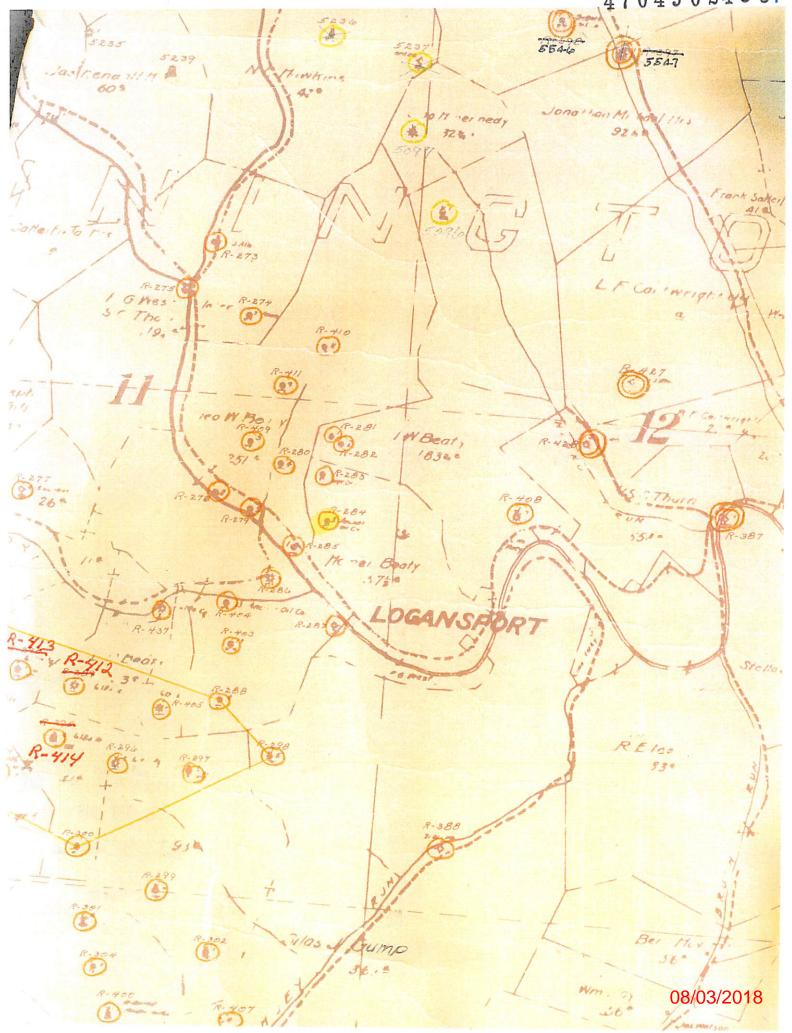
I hereby certify that a copy of this proposed decision was served personally or mailed, postage prepaid, this 13th day of Tuli , 2001 to: Robert M. Vukas, Esq. CONSOL, Inc. Consol Plaza 1800 Washington Road Pittsburgh, Pennsylvania 15241-1421 Addressee of Record Ms. Joyce A. Hanula Mr. James Siko, Superintendent United Mine Workers Consolidation Coal Company of America Robinson Run No. 95 8315 Lee Highway RT. 2, Box 152 Fairfax, Virginia 22031-2215 Mannington, West Virginia 26582

IAN 7. Les

Mine Safety and Health Technician

cc: Mr. Ronald L. Harris

4704902483P



4704902483 P

WW-4A Revised 6-07	RECEIVED Office of Oil and Gas JUL 16 2018	1) Da 2) Op	te: erator's Well Num	JULY 9, 2018 ber R-284
	WV Department of Environmental Protectio	an 3) API	Well No.: 47 -	
DI	EPARTMENT OF ENVIRO <u>NOTICE 0F APPLI</u>	STATE OF WEST VIRGI ONMENTAL PROTECT ICATION TO PLUG AN	ION, OFFICE OF	
4) Surface Ow	ner(s) to be served:	5) (a) Coal Operator		
(a) Name	STEPHEN M. DAVIS	/ Name	CONSOLIDATION CO.	AL CO.
Address	1524 BUFFALO BRINK RD	Address	1 BRIDGE STREET	·
	MANNINGTON, WV 26582		MONONGAH, WV 265	54
(b) Name		(b) Coal Ow	ner(s) with Declar	ration
Address		Name		
		Address		
(c) Name Address		Name Address	-	
6) Inspector	SAM WARD		see with Declarati	ion
Address	P.O. BOX 2327	Name		
	BUCKHANNON, WV 26201	Address	-	
Telephone	(304) 389-7583			
 The well The reason However, y 	its and the plugging work order; an plat (surveyor's map) showing the w you received these documents is that you you are not required to take any action at	Well on Form WW-4B, which d vell location on Form WW-6. ou have rights regarding the applica all.	sets out the parties in ation which are summariz	the following documents: avolved in the work and describes the red in the instructions on the reverses side. r has filed this Notice and Application and

Take notice that under Chapter 22-6 of the West Virginia Code, the undersigned well operator proposes to file or has filed this Notice and Application and accompanying documents for a permit to plug and abandon a well with the Chief of the Office of Oil and Gas, West Virginia Department of Environmental Protection, with respect to the well at the location described on the attached Application and depicted on the attached Form WW-6. Copies of this Notice, the Application, and the plat have been mailed by registered or certified mail or delivered by hand to the person(s) named above (or by publication in certain circumstances) on or before the day of mailing or delivery to the Chief.

V	Vell Operator	CONSOLIDATION COAL COMPANY
F	By:	DAVID RODDY
I	ts:	PROJECT ENGINEER
P	ddress	1 BRIDGE STREET
		MONONGAH, WV 26554
Т	elephone	(304) 534-4748
Subscribed and sworn before me this My Commission Expires	9th De	ay of Auly ROB OFFICIAL SEAL Notary Public, State of West Virginia JANET L LIEVING 199 Broadview Avenue Fairniont, WV 26554 My commission expires June 13, 2024

The Office of Oil and Gas processes your personal information, such as name, address and phone number, as a part of our regulatory duties. Your personal information may be disclosed to other State agencies or third parties in the normal course of business or as needed to comply with statutory or regulatory requirements, including Freedom of Information Act requests. Our office will appropriately secure your personal information. If you have any questions about our use of your personal information, please contact DEP's Chief Privacy Officer at <u>depprivacyoffier@wv.gov</u>.

47-049-02483P

08/03/2018

Operator's Well No. STATE OF WEST VIRGINIA DEPARTMENT OF ENVIRONMENTAL PROTECTION OFFICE OF OIL AND GAS FLUIDS/ CUTTINCS DISPOSAL & RECLAMATION PLAN Operator Name_Consolidation Coal Company OP Code 10950 Watershed (HUC 10) BUFFALO CREEK Quadrangle GLOVER GAP, WV 7.5' Do you anticipate using more than 5,000 bbls of water to complete the proposed well work? Yes No Will a pit be used? Yes No ✓ Will a synthetic liner be used in the pit? Yes No ✓	
DEPARTMENT OF ENVIRONMENTAL PROTECTION OFFICE OF OIL AND GAS FLUIDS/ CUTTINGS DISPOSAL & RECLAMATION PLAN Operator Name Consolidation Coal Company Watershed (HUC 10) BUFFALO CREEK Quadrangle GLOVER GAP, WV 7.5' Do you anticipate using more than 5,000 bbls of water to complete the proposed well work? Yes No Will a pit be used? Yes No If so, please describe anticipated pit waste: Will a synthetic liner be used in the pit? Yes No Will a synthetic liner be used in the pit? Yes No No No No No No If so, what ml.?	
Operator Name_Consolidation Coal Company OP Code 10950 Watershed (HUC 10)_BUFFALO CREEK Quadrangle_GLOVER GAP, WV 7.5' Do you anticipate using more than 5,000 bbls of water to complete the proposed well work? Yes No Will a pit be used? Yes No If so, please describe anticipated pit waste: No Will a synthetic liner be used in the pit? Yes No	
Watershed (HUC 10) BUFFALO CREEK Quadrangle GLOVER GAP, WV 7.5' Do you anticipate using more than 5,000 bbls of water to complete the proposed well work? Yes No Will a pit be used? Yes No If so, please describe anticipated pit waste: Will a synthetic liner be used in the pit? Yes No If so, what ml.?	
Do you anticipate using more than 5,000 bbls of water to complete the proposed well work? Yes No V Will a pit be used? Yes No V If so, please describe anticipated pit waste: Will a synthetic liner be used in the pit? Yes No V If so, what ml.?	
Will a synthetic liner be used in the pit? Yes No V If so, what ml.?	
Will a synthetic liner be used in the pit? Yes No V If so, what ml.?	
Brannad Discont Mathematical Strength and St	
Proposed Disposal Method For Treated Pit Wastes:	.0
Proposed Disposal Method For Treated Pit Wastes: Land Application (if selected provide a completed form WW-9-GPP) Underground Injection (UIC Permit Number Reuse (at API Number)	10
Off Site Disposal (Supply form WW-9 for disposal location) Other (Explain Tanks, see attached letter	
Will closed loop systembe used? If so, describe: Yes. Gel circulated from tank thru well bore and returned to tank	
Drilling medium anticipated for this well (vertical and horizontal)? Air, freshwater, oil based, etc. Gel or Cement	
-If oil based, what type? Synthetic, petroleum, etc.	
Additives to be used in drilling medium? Bentonite, Bicarbonate of Soda	
Drill cuttings disposal method? Leave in pit, landfill, removed offsite, etc. Shaker cutting buried on site.	
-If left in pit and plan to solidify what medium will be used? (cement, lime, sawdust) N/A	
-Landfill or offsite name/permit number? N/A	
Permittee shall provide written notice to the Office of Office of Office of Office of Office	
Permittee shall provide written notice to the Office of Oil and Cas of any load of drill cuttings or associated waste rejected at any West Virginia solid waste facility. The notice shall be provided within 24 hours of rejection and the permittee shall also disclose where it was properly disposed.	

I certify that I understand and agree to the terms and conditions of the GENERAL WATER POLLUTION PERMIT issued on April 1, 2016, by the Office of Oil and Gas of the West Virginia Department of Environmental Protection. I understand that the

provisions of the permit are enforceable by law. Violations of any term or condition of the general permit and/or other applicable law or regulation can lead to enforcement action. I certify under penalty of law that I have personally applied and a second secon

I certify under penalty of law that I have personally examined and am familiar with the information submitted on this application form and all attachments thereto and that, based on my inquiry of those individuals immediately responsible for obtaining the information, I believe that the information is true, accurate, and complete. I am aware that there are significant penalties for submitting false information, including the possibility of fine or imprisonment.

Company Official Signature	ID RODDY		
Company Official Title Project Engine	and the second s		
ubscribed and sworn before me this	9th day of (Daily	OFFICIAL SEAL Notary Public, State of West Vin JANET L LIEVING 199 Broadview Avanue Fairmont, WV 26554 My commission expires June 13,

47-099-02483P

Form WW-9

Proposed Revegetation Trea	tment: Acres Disturbed	1	
Lime 3	Tons/acre or to con	Preveg ctation	рН
Fertilizer type 10-2	20-20 or equivalent		
Fertilizer amount 50		lbs/acre	
Mulch 2			
Tem	porary	Seed Mixtures	
Seed Type	lbs/acre	Perma	ient
ee Attachment	100	Seed Type	lbs/acre
		See Attachment	100
ne(c) of months	d proposed area for land a	pplication (unless engineered plane in the	
ps(s) of road, location, pit and vided). If water from the pit w W), and area in acres, of the l tocopied section of involved	7.5' topographic sheet.	pplication (unless engineered plans includin ide water volume, include dimensions (L, W	, by of the pit, and dimension
tocopied section of involved	i i manon uica.		, by of the pit, and dimension
aps(s) of road, location, pit and vided). If water from the pit w W), and area in acres, of the l tocopied section of involved	7.5' topographic sheet.		, by of the pit, and dimension
aps(s) of road, location, pit and vided). If water from the pit w W), and area in acres, of the l tocopied section of involved	7.5' topographic sheet.		, by of the pit, and dimension
aps(s) of road, location, pit and vided). If water from the pit w W), and area in acres, of the l tocopied section of involved	7.5' topographic sheet.		, by of the pit, and dimension
aps(s) of road, location, pit and vided). If water from the pit w W), and area in acres, of the l tocopied section of involved	7.5' topographic sheet.		, by of the pit, and dimension
aps(s) of road, location, pit and vided). If water from the pit w W), and area in acres, of the l tocopied section of involved	7.5' topographic sheet.		, by of the pit, and dimension
ps(s) of road, location, pit and vided). If water from the pit v W), and area in acres, of the l tocopied section of involved	7.5' topographic sheet.		, by of the pit, and dimension

08/03/2018

4704902483P

Consolidation Coal Company Northern West Virginia Operations 1 Bridge Street Monongah, WV 26554

 phone:
 304-534-4748

 fax:
 304-534-4739

 e-mail:
 ronnieharsh@consolenergy.com

 web:
 www.coalsource.com

*Name: RONNIE HARSH *title: Project Engineer

April. 7, 2014

Department of Environmental Protection Office of Oil and Gas 601 57th Street, SE Charleston, WV 25304-2345 Phone: (304) 926-0499 Far: (304) 926-0452

To Whom It May Concern:

As per the Department of Environmental Protection, Office of Oil and Gas request, Consolidation Coal Company, Northern West Virginia Operations, submits the following procedures utilizing pit waste.

Upon submitting a well work application (without general permit for Oil and Gas Pit Waste Discharge Application), Consolidation Coal Company, Northern West Virginia Operations, will construct no pits, but instead will use mud tanks to contain all drilling muds.

Once the well is completed, that material (minus the cave material) will be trucked to the next well to be plugged or to DEP impoundment facilities number U-78-83, U-104-83, or U-1011-93.

Sincerely,

Nund

Ronnie Harsh Project Engineer

RECEIVED Office of Oil and Gas

JUL 16 2018

WV Department of Environmental Protection

08/03/2018

HARD

00

.00 7.00 25.00 .00

25

90 85

85 85

85 83

60

11.35 8.00 19.60 5.40 9.60 9.60 1.91 3.17 1.70

DORM

10

ORG OR OR

0Ŕ CR

Crin Crin

OŔ

NOTICE TO CONSUMERS "Notice: Arbitration/conciliation/mediation required by several states. Under the seed laws of several states, arbitration, mediation, or conciliation is required as a prorequisite to maintaining a legal action based upon the failure of seed, to which this notice is attached, to produce as represented. The consumer Shall be a complaint (sworn for AR, FL, IN, MS, SC, TX, WA; signed only CA, ID, ND, SD) along with the required ting fee (where applicable) with the Commissionar/Director/Secretary of Agriculture, Seed Commissioner (IN), or Chief Agriculture! Officer within such time as to permit inspection of the crops, plants, or trees by the designated agency and the seedsman from whom the seed was purchased. A copy of the complaint shall be sent to the seller by certified or registered mail or as otherwise provided by state statue.

2

NOTICE TO BUYER WE WARRANT THAT SEEDS WE SELL WILL CONFORM TO THE LABEL DESCRIPTION REQUIRED UNDER STATE AND FEDERAL LAWS. WITHIN RECOGNIZED TOLEPANCES. WE MAKE NO WARRANTIES, EXPRESSED OR IMPLIED, OF MERCHANTABILITY, FITNESS FOR PURPOSE, OR OTHERWISE, WHICH WOULD EXTEND BEYOND SUCH DESCRIPTIONS, AND IN ANY EVENT OUR LIABILITY FOR BREACH OF ANY WARRANTY OR CONTRACT WITH RESPECT TO SUCH SEED IS LIMITED TO THE PURCHASE PHICE OF SUCH SEEDS.

MIXTURE-CORSTRL SEED 2015 LOT NO:7M1000 CROP: 58 INERT: INERT: 1.56 WEED SEED: .26 KIND ANNUAL RYEGRASS ORCHARDGRASS COATING MATERIAL PERENNIAL RYEGRASS OLOUFR VARIETY MAGNUM POTOMAC

• 1064 E MAIN HWY 60 HOUSE *2 • MOREHEAD KY 40351 • AMS * 4923

CONTING MHERIAL TIMOTHY BIRDSFOOT TREFOIL CONTING MATERIAL LADING CLOVER CONTING MATERIAL	

CLOVER COATING MATERIAL

LINN NOT STATED CLIMRX NOT STATED SEMINOLE

Memo Treatments

NOXIOUS WEEDS PER LB:

RECEIVED Office of Oil and Gas

JUL 16 2018

WV Department of Environmental Protection 018

WW-9- GPP Rev. 5/16

N/A

Page _____ of _____ API Number 47 - ____049 - ____72136 Operator's Well No.____________

STATE OF WEST VIRGINIA DEPARTMENT OF ENVIRONMENTAL PROTECTION OFFICE OF OIL AND GAS GROUNDWATER PROTECTION PLAN

Operator Name: CONSOLIDATION COAL COMPANY

Watershed (HUC 10): BUFFALO CREEK

Quad:_GLOVER GAP, WV 7.5

Farm Name:

1. List the procedures used for the treatment and discharge of fluids. Include a list of all operations that could contaminate the groundwater.

2. Describe procedures and equipment used to protect groundwater quality from the list of potential contaminant sources above.

3. List the closest water body, distance to closest water body, and distance from closest Well Head Protection Area to the discharge area.

4. Summarize all activities at your facility that are already regulated for groundwater protection.

RECEIVED Office of Oil and Gas JUL 16 2018

5. Discuss any existing groundwater quality data for your facility or an adjacent property.

WW-9- GPP Rev. 5/16 Page of API Number 47 - 049 - 72136 Operator's Well No. $R \sim 294$

6. Provide a statement that no waste material will be used for deicing or fill material on the property.

7. Describe the groundwater protection instruction and training to be provided to the employees. Job procedures shall provide direction on how to prevent groundwater contamination.

8. Provide provisions and frequency for inspections of all GPP elements and equipment.

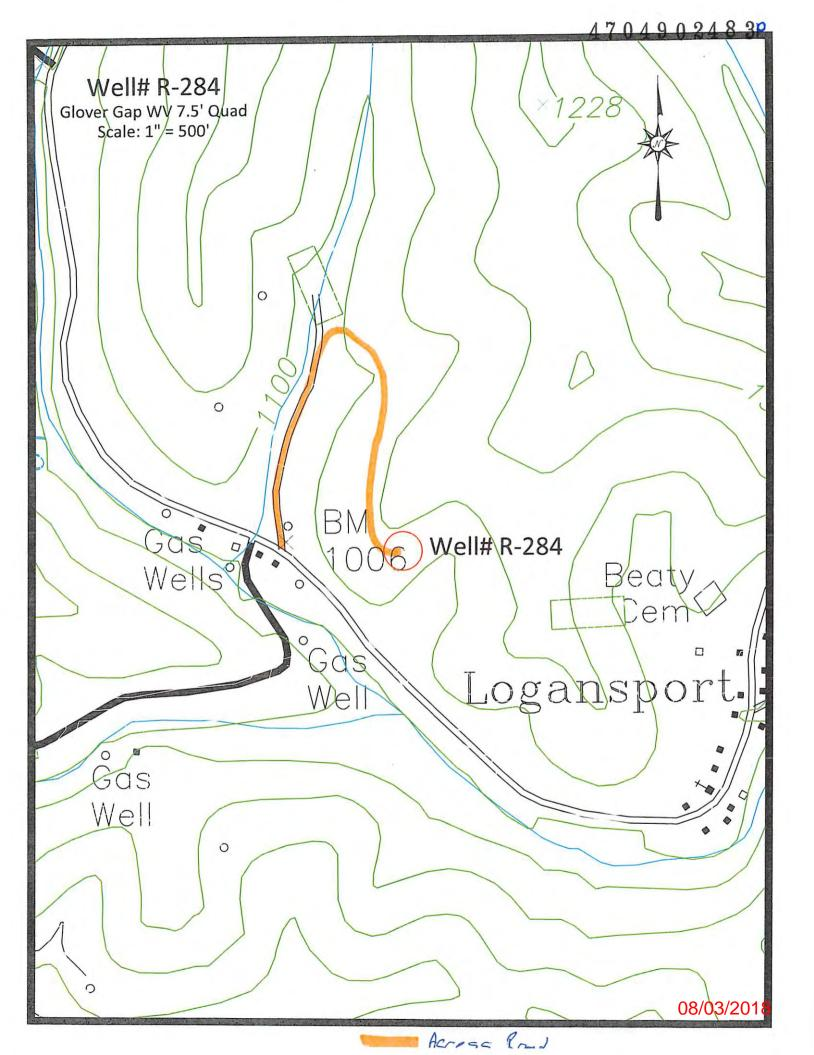
Signature:

Date: _____

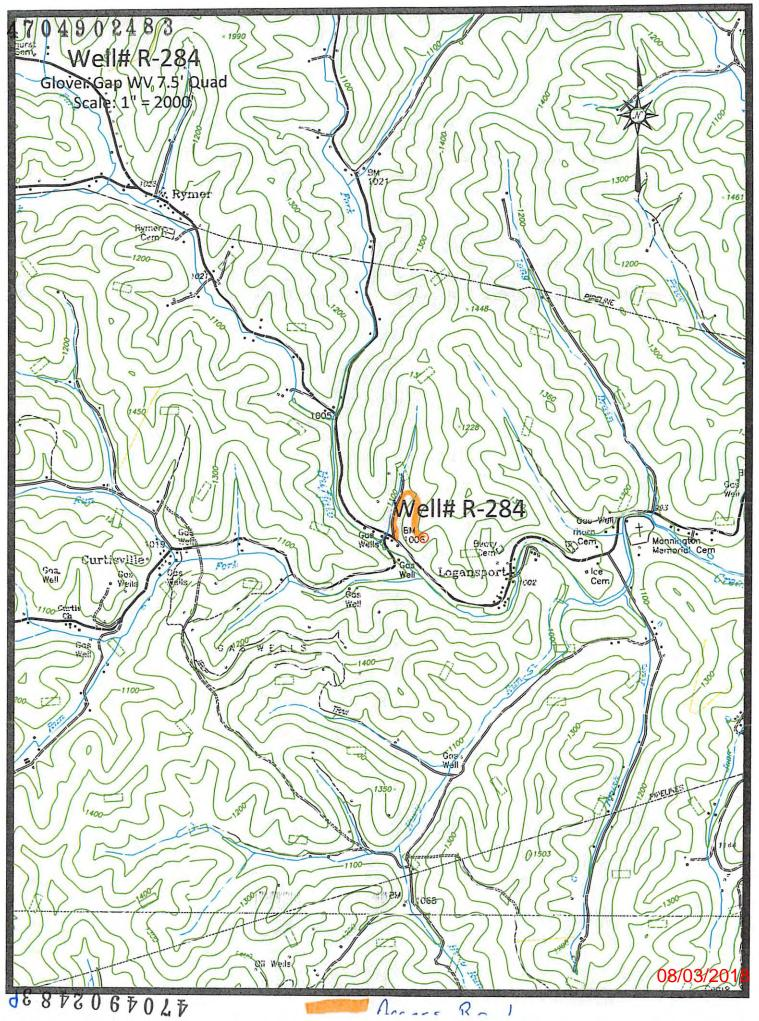
RECEIVED Office of Oil and Gas

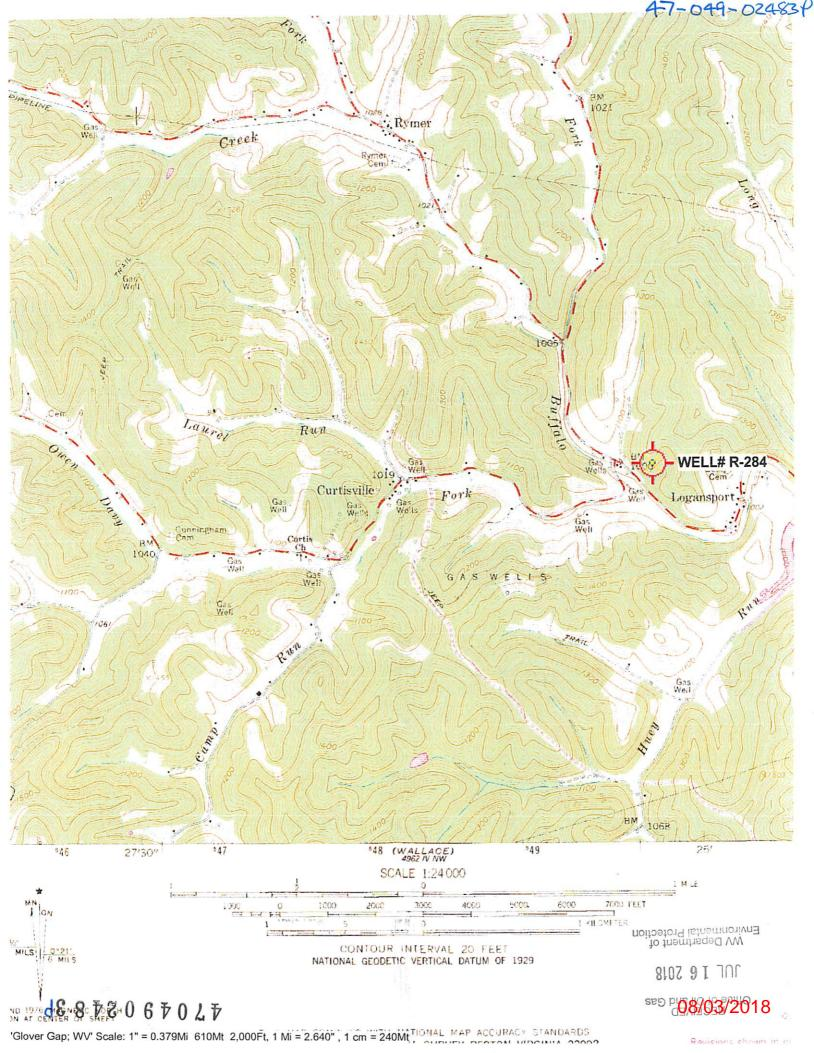
JUL 16 2018

WV Department of Environmental P09/09/2018



47-049-02483P





WW-7 8-30-06			
0.0000			
West V	Office	nt of Environmental of Oil and Gas TION FORM: GPS	Protection
API:	47-049-72136	WELL NO.:	R-284
FARM NAM	E: HOMER BE	ATTY #2	
		ONSOLIDATION COAI	L COMPANY
COUNTY:	MARION	district: MA	
OUADRANG	LE: GLOVER O	GAP WV 7.5'	
	WNER: STEPHEN	NIN. DAVIS	
SURFACE O		NIM. DAVIS	
SURFACE O ROYALTY C	OWNER:	,824 m	
	OWNER: DRTHING:4,374		_{on:} 349 m

above well. The Office of Oil and Gas will not accept GPS coordinates that do not meet the following requirements:

- 1. Datum: NAD 1983, Zone: 17 North, Coordinate Units: meters, Altitude: height above mean sea level (MSL) - meters.
- 2. Accuracy to Datum - 3.05 meters
- 3. Data Collection Method:

Survey grade GPS × : Post Processed Differential

Real-Time Differential X

Mapping Grade GPS ____: Post Processed Differential

Real-Time Differential

4. Letter size copy of the topography map showing the well location. I the undersigned, hereby certify this data is correct to the best of my knowledge and belief and shows all the information required by law and the regulations issued and prescribed by the Office of Oil and Gas.

Signature

Professional Surveyor

JULY 9, 2018

Date

RECEIVED Office of Oil and Gas

JUL 1 6 2018

WV Department of Environmental Protection

