

west virginia department of environmental protection

Office of Oil and Gas 601 57th Street, S.E. Charleston, WV 25304 (304) 926-0450 fax: (304) 926-0452

Harold D. Ward, Cabinet Secretary www.dep.wv.gov

Monday, March 15, 2021 WELL WORK PLUGGING PERMIT Coal Bed Methane Well Plugging

CNX GAS COMPANY LLC 1000 CONSOL ENERGY DR CANONSBURG, PA 15370

Re:

Permit approval for 4N GOB

47-051-01027-00-00

This well work permit is evidence of permission granted to perform the specified well work at the location described on the attached pages and located on the attached plat, subject to the provisions of Chapter 22 of the West Virginia Code of 1931, as amended, and all rules and regulations promulgated thereunder, and to any additional specific conditions and provisions outlined in the pages attached hereto. Notification shall be given by the operator to the Oil and Gas Inspector at least 24 hours prior to the construction of roads, locations, and/or pits for any permitted work. In addition, the well operator shall notify the same inspector 24 hours before any actual well work is commenced and prior to running and cementing casing. Spills or emergency discharges must be promptly reported by the operator to 1-800-642-3074 and to the Oil and Gas Inspector.

Upon completion of the plugging well work, the above named operator will reclaim the site according to the provisions of WV Code 22-6-30. Please be advised that form WR-38, Affidavit of Plugging and Filling Well, is to be submitted to this office within 90 days of completion of permitted well work, as should form WR-34 Discharge Monitoring Report within 30 days of discharge of pits, if applicable. Failure to abide by all statutory and regulatory provisions governing all duties and operations hereunder may result in suspension or revocation of this permit and, in addition, may result in civil and/or criminal penalties being imposed upon the operators.

Per 35 CSR 4-5.2.g this permit will expire in two (2) years from the issue date unless permitted well work is commenced. If there are any questions, please feel free to contact me at (304) 926-0450.

> James A. Martin Chief

Operator's Well Number: 4N GOB

Farm Name: WAYT, DONALD

U.S. WELL NUMBER: 47-051-01027-00-00

Coal Bed Methane Well Plugging

Date Issued: 3/15/2021

I

PERMIT CONDITIONS

West Virginia Code § 22-6-11 allows the Office of Oil and Gas to place specific conditions upon this permit. Permit conditions have the same effect as law. Failure to adhere to the specified permit conditions may result in enforcement action.

CONDITIONS

- 1. All pits must be lined with a minimum of 20 mil thickness synthetic liner.
- 2. In the event of an accident or explosion causing loss of life or serious personal injury in or about the well or while working on the well, the well operator or its contractor shall give notice, stating the particulars of the accident or explosion, to the oil and gas inspector and the Chief within twenty-four (24) hours.
- 3. Well work activities shall not constitute a hazard to the safety of persons.
- 4. This well is under a consent order and must be plugged within two years of the date of issuance of this permit.

1) Date 12-1	47	0	$5,1_20_21$	02	7
2) Operator's	s				
Well No. 4	l				
3) API Well	No.	<u> 17 – o</u>	51 — 01027		

STATE OF WEST VIRGINIA DEPARTMENT OF ENVIRONMENTAL PROTECTION OFFICE OF OIL AND GAS

APPLICATION FOR A PERMIT TO PLUG AND ABANDON

4.			
4)	Well Type: Oil/ Gas x/ Liqui		
	(If "Gas, Production \times or Un	derground storage _) Deep/ Shallow*
5)	Location: Elevation 1276	Watershed Hog Run	
٥,	District Washington	County Marshall	Quadrangle Powhattan point
	DISCITCE	County	Quadrangle
6)	Well Operator CNX Gas Company LLC	7)Designated Ager	n+ Anthony Kendziora
٠,	Address 1000 Consol Energy Dr.		ss 1000 Consol Energy Dr
	Canonsburg, PA 15317	1144201	Canonsburg PA 15317
8)	Oil and Gas Inspector to be notified	9)Plugging Contra	actor
·	Name James Nicholson		I Drilling East LLC
	Address P.O. Box 44		Gums springs road
	Moundsville, WV 26041		rgantown WV 26508
			RECEIVED Office of Oil and Gas
			DEC 1 0 2020
			WV Department of
			Environmental Protection
Noti work	fication must be given to the district of can commence.	il and gas inspecto	or 24 hours before permitte
Work	order approved by inspector	iloban	Date 12/7/2020
			03/19/2021

API#: 47-051-01027 📍

County: Marshall

District: Franklin

Elevation: 1276'

Wayt (4N GOB) Proposed Plugging and Abandonment Procedure

- 1. Run in with gauge ring and find TD along with hole size. (Make call to CNX if tagging high to come up with game plan)
- 2. Once TD has been reached, Run Collar Locator and determine bottom of 4 1/2" casing
- 3. Once bottom of casing has been located RIH with bridge plug and set in bottom joint of casing
- 4. Once CIBP has been set load hole with water and Bond Log 4 1/2" casing. If cement top is found to not be at surface notify CNX and prepare to pull uncemented casing.
- 5. If cement on 4 1/2" is at surface or once uncemented has been pulled prepare to cement well to surface
- 6. TIH with work string to CIBP and cement well to surface
- 7. TOOH w/ work string and top off well with cement
- 8. Install 6"x14' monument (10' below grade, 4' above grade). Monument must contain API#, Well Name, Company Name and Date Plugged

Note: All cement will be Class A. All spacers will be 6% gel


RECEIVED
Office of Oil and Gas

DEC 1 0 2020

WV Department of Environmental Protection

Wayt 4N GOB

Franklin District, Marshall WV
Original Completion:?
API #47-051-01027
Elevation = 1276'



RECEIVED Office of Oil and Gas

DEC 1 0 2020

WV Department of Environmental Protection

TD @ (841')

FORM WW-5B (8/1998)

Page 1 of 4

STATE OF WEST VIRGINIA DEPARTMENT OF ENVIRONMENTAL PROTECTION, OFFICE OF OIL AND GAS COALBED METHANE PERMIT APPLICATION 5 / 3 , 5 -5 -8

1) Well	Operator: _0	CNX Gas Company LLC 2) Well Name Well No 4N GOB	
3) Opera	ator's Well l	Number 4N GOB 4) Elevation 1275.61'	
5) Well	Type: (a	a) Oil / or Gas / b) If Gas: Production / Underground Storage / CBMX / Deep / Shallow X /	_/
6) Propo	osed Target l	Formation(s): Pittsburgh Coal Seam Mine Methane	The state of the s
7) Propo	osed Total D	epth: 841'	in or or or or of
		sh Water Strata Depths: Not Known	m 17 2005
		Water Depths: Not Known	Morning Procession
10)	Approxin	nate Coal Seam Depths: See attached predict	
11)	Does Lan	d Contain Coal Seams Tributary to Active Mines? Yes X / No/	
12)	(a) Page 1	roposed Well Work: Convert an existing ventilation borehole (Well No. 4N GOB ucing CBM Gob well.	
(b)	If Stimula No Stimu	ation Proposed, Describe Means to be Used to Stimulate Well:lation	
13)	(a) D §	oes the proposed operation plan to convert an existing well (as defined in W. Va. (22-6-1) or a vertical ventilation hole to a coalbed methane well? Yes X_/ No	Code /
	(b) If anticipate	yes, please attach to this Application a list of all formations from which production d and a description of any plans to plug any portion of the well. (See Attachment	n is 13b).
14)	pr	Vill the proposed coalbed methane well be completed in some but not all coal seam roduction (except for a gob well or vent hole proposed to be converted to a well)? Yes/ No/ N/A	s for
(b)	If yes, pleaworkable	ase attach to this Application a plan and design for the well which will protect allocal seams which will be penetrated by the well.	RECEIVED Office of Oil and Gas
15)	(a) Do su	oes the proposed operation include horizontal drilling of a well commenced on the irface? Yes/ No X _/ En	WV Department of vironmental Protection
(b)	If yes, plea	ase attach to this Application a description of such operations, including both the	

vertical and horizontal alignment and extent of the well from the surface to total depth.

03/19/20210.

51.01027

HOLE:	ESTIMATED	ESTIMATED	ESTIM?	
4N GOB	EASTING	NORTHING	ELEVAT	
	1647619	493858	1290	
SEAM	DEPTH FROM (FEET)	DEPTH TO (FEET)	ELEVATION (TOSE)	THICKNESS (FEET)
TOPO	0.00	0.00	1290.00	0.00
SW	763.15	759.35	526.85	3.80
RC	821.10	820.20	468.90	0.90
*PG	846.70	841.40	443.30	5.30

^{*} Coal seam subject to coalbed methane production.

09:44:24

02/27/06

RECEIVED
Office of Oil and Gas

DEC 1 0 2020

WV Department of Environmental Protection

CNX GAS COMPANY LLC 47051010274

51-01027

CBM-4N GOB

EXISTING CASING

PROPOSED PLUGGING AND ABANDONMENT SCHEMATIC

SURFACE

HYDRAULIC CEMENT (CLASS A) PITTSBURGH SEAM 41/2" CASIING @ 841"

RECEIVED Office of Oil and Gas

DEC 10 2020

WV Department of Environmental Protection

TOTAL DEPTH - 841'

NOT TO SCALE

3/6/06

PACKERS:

Page 4 of 4

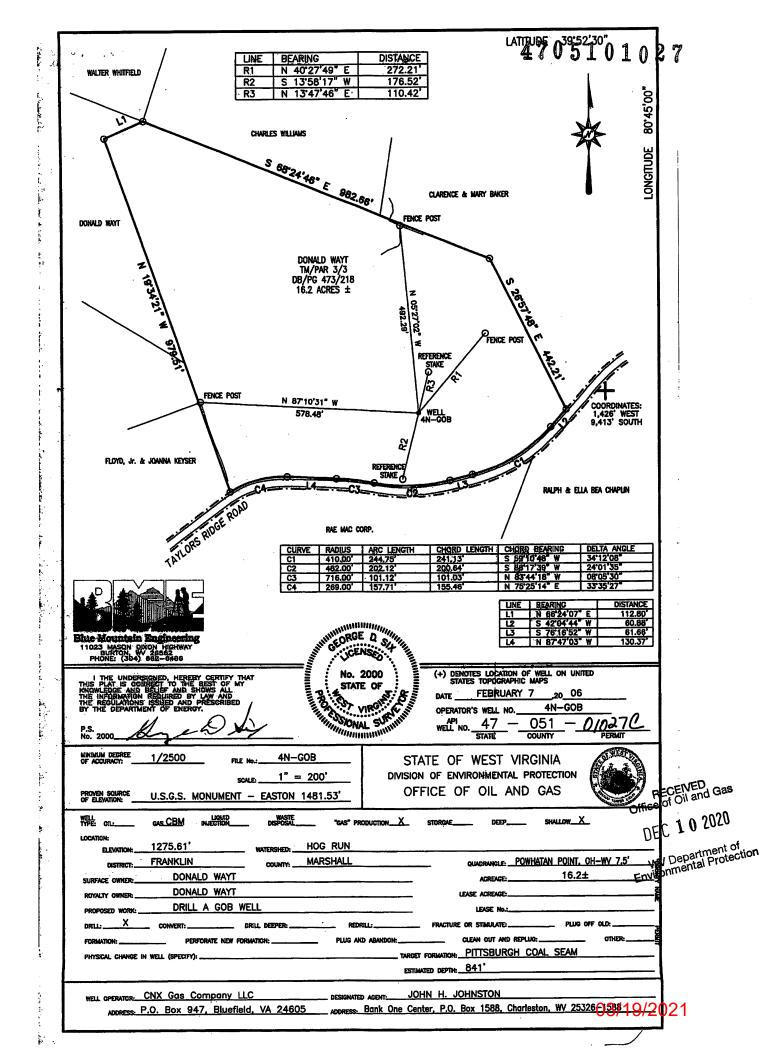
4705101027

CASING AND TUBING PROGRAM

TYPE	SPECIFICA	TIONS	FOOTAGE INTERVALS		CEMENT		a
	Size	Grade	Weight per ft.	For Drilling	Left in Well	Fill-up (cu. ft.)	
Conductor	4 1/2"				841'	150 sks	
Fresh Water	4 1/2"				841'	150 sks	No de
Coal	4 1/2"				841'	150 sks	04
Intermediate						<i>P</i> .	3
Production	4 1/2"				841'	150 sks	·
Tubing							
Liners							

For Office of Oil and Gas Use Only	
Fee(s) paid: Well Work Permit Reclamation Fund	WPCP
Plat WW-9 WW-5B Bond (Type)	Agent





01027

WW-4A Revised 6-07

1)	Date:	12-1-2020	· ·	•	
2)	Operator's	Well Number			_
4N					

3) API Well No.: 47 - 051

STATE OF WEST VIRGINIA DEPARTMENT OF ENVIRONMENTAL PROTECTION, OFFICE OF OIL AND GAS NOTICE OF APPLICATION TO PLUG AND ABANDON A WELL


4) Surface Owner(s) to be served: (a) Name Address Address 47-18 Typous Mays Pal. Address (b) Coal Owner(s) with Declaration Name Address (c) Name Address Address (d) Name Address (e) Coal Lessee with Declaration Name Address Telephone 70 THE PERSONS NAMED ABOVE: You should have received this Form and the following documents: (1) The application to Plug and Abandon a Well on Form WW-4B, which sets out the parties involved in the work and describes the well its and the plugging work order; and (2) The plut (surveyor map) showing the well location on Form WW-6. The reason you received these documents is that you have rights regarding the application which are summarized in the instructions on the reverses side However, you are not required to take any action at all. Take notice that under Capate 22-6 of the West Virginia Code, the undersigned well operator proposes to file or has filed this Notice and Application as accompanying documents for a permit to plug and abundon a well with the Chef of the Office of Oil and disa, West Virginia Deputratent of Environment Protection, with respect to the well at the location described on the standard despited on the anached from WW-6. Capies of this Notic the Application, and the plat have been mailed by registered or certified mail or califored by hand to the permon(s) samed above (or by publication as accompanying documents for a permit to plug and abundon as well with the Chef of the Office of Oil and disa, West Virginia Deputratent of Environment the Application, with respect to the well at the location described on the standard despited on the anached from WW-6. Capies of this Notic the Application, and the plat have been mailed by registered or certified mail or califored by hand to the permon(s) samed above (or by publication as the permon of the permon of the		NOTICE 0	F APPLICATI	ON TO PLUG AN	ND ABANDON A WEL	<u>L</u>
(a) Name Address Address Constituent Co	4) Surface Own	ner(s) to be served:	/ 5)	(a) Coal Operator	•	
(b) Name Address (c) Name Address (d) Name Address (e) Name Address (f) Inspector Address (g) Coal Lessee with Declaration Address (g) Coal Lessee Addr			$\sqrt{}$			
(b) Name Address TO THE PERSONS NAMED ABOVE: You should have received this Form and the following documents: (1) The application to Plug and Abandon a Well on Form WW-4B, which sets out the parties involved in the work and describes the well list and the plugging work order; and (2) The plat (surveyor's map) showing the well location on Form WW-6. The reason you received these documents is that you have rights regarding the application which are summarized in the instructions on the reverses sid However, you are not required to take any action at all. Take notice that under Chapter 22-6 of the West Virginia Code, the undersigned well operator proposes to file or has flied this Notice and Application and accompanying documents for a permit to plug and abandon a well with the Chief of the Office of Oil and Gas, West Virginia Department of Environment Protection, with respect to the well at the location described on the attached Application and depicted on the attached Form WW-6. Copies of this Notice of the Address Tool Consultation of delivered by hand to the person(s) named above (or by publication and Address Tool Consultation December 24-8-8-00 Address Tool Consultati	Address	4716 Taylors Ridge Rd.		 Address		
Address P.O. Box 44 Name Address P.O. Box 44 Name Montrollin, WV 25041 Address P.O. Box 44 Name Address P.O. Box 44 Name Montrollin, WV 25041 Address P.O. Box 44 Name Montrollin, WV 25041 Address Montrollin, WV 25041		Proctor, WV 26055				
Address Fo. 8244 Name Mountowill, WV 20541 Address Telephone 304-552-3874 TO THE PERSONS NAMED ABOVE: You should have received this Form and the following documents: (1) The application to Plug and Abandon a Well on Form WW-4B, which sets out the parties involved in the work and describes the well its and the plugging work order; and (2) The plat (curveyor's map) showing the well location on Form WW-6. The reason your received these documents is that you have rights regarding the application which are summarized in the instructions on the reverses side However, you are not required to take any action at all. Take notice that under Chapter 22-6 of the West Virginia Code, the undersigned well operator proposes to file or has filed this Notice and Application and seconganying documents for a pennit to play and shabadon a well with the Chief of the Office of Oil and Gas, West Virginia Department of Environment Protection, with respect to the well at the location described on the attached Application and the plat have been mailed by registered or certified mail or delivered by hand to the person(s) named above (or by publication and certain circumstances) on or before the day of mailing or delivery to the Chief. Well Operator Telephone Well Operator Telephone Telephone Commonweight of Pennsylvenia - Notary Seal Woll Operator Telephone Address Commonweight of Pennsylvenia - Notary Seal Woll Operator Telephone Commonweight of Pennsylvenia - Notary Seal Woll Operator Telephone Telephone Commonweight of Pennsylvenia - Notary Seal Woll Operator Telephone Telephone Commonweight of Pennsylvenia - Notary Seal Woll Operator Telephone Telephone Telephone Commonweight of Pennsylvenia - Notary Seal Woll Operator Vol. I. Smith, Notary Public Wolliana County Wy Commission Expires Commonweight of Pennsylvenia - Notary Seal Woll Operator	(b) Name			(b) Coal Ow	mer(s) with Declaration	
(c) Name Address Address					··· /	
(c) Name Address Address Address Address F.O. Box 44 Name Address P.O. Box 44 Name Address Telephone Monotive distriction of Plug and Abandon a Well on Form WW-4B, which sets out the parties involved in the work and describes the well its and the plugging work order; and (2) The plat (surveyor's map) showing the well location on Form WW-4B, which sets out the parties involved in the work and describes the well its and the plugging work order; and (2) The plat (surveyor's map) showing the well location on Form WW-6. The reason you received these documents is that you have rights regarding the application which are summarized in the instructions on the reverses side However, you are not required to take any action at all. Take notice that under Chapter 22-6 of the West Virginia Code, the undersigned well operator proposes to file or has filed this Notice and Application and accompanying documents for a permit to plug and abandon a well with the Chief of the Office of Coll and Gas, West Virginia Department of Environment Protection, with respect to the well at the location described on the attached Application and depicted on the attached Form WW-6. Copies of this Notice and Application and the plat have been mailed by registered or certified mail or delivered by hand to the person(s) named above (or by publication certain circumstances) on or before the day of mailing or delivery to the Chief. Well Operator Telephone Well Operator Telephone Te						
(c) Name Address Address						
Address Address Address Address P.O. 8x 44 Name Moundwide, WV 25041 Telephone To the Persons name Above: You should have received this Form and the following documents: (1) The application to Plug and Abandon a Well on Form WW-4B, which sets out the parties involved in the work and describes the well its and the plugging work order; and (2) The plat (surveyor's map) showing the well location on Form WW-6. The reason you received these documents is that you have rights regarding the application which are summarized in the instructions on the reverses sid However, you are not required to take any action at all. Take notice that under Chapter 22-6 of the West Virginia Code, the undersigned well operator proposes to file or has filed this Notice and Application and accompanying documents for a permit to plug and abandon a well with the Chief of the Office of Oil and Gas, West Virginia Department of Environment Protection, with respect to the well at the location described on the attached Application and depicted on the attached Application on the plat have been mailed by registered or certified mail or delivered by hand to the person(s) named above (or by publication certain circumstances) on or before the day of mailing or delivery to the Chief. Well Operator By: Raymord Hoon Telephone Office of Oil and Cas Privacy Notice My Commission Expires Commonwesith of Pennsylvania - Notary Seal Vicki L. Smith, Notary Public Formonnessith of Pennsylvania - Notary Seal Vicki L. Smith, Notary Public Commonwesith of Pennsylvania - Notary Seal Vicki L. Smith, Notary Public The Office of Oil and Gas processes your personal (familysis) on particular State agencies or third parties in the normal course of business or as needed to comply with statutors or work and the parties in the normal course of the success of third parties in the normal course of the success or third parties in the normal course of the success or third parties in the normal course of the success or third parties in the normal course of	(c) Name			Nama		
6) Inspector Address P.D. Box 44 Mounderstille, INV 26641 Telephone 304-852-3874 TO THE PERSONS NAMED ABOVE: You should have received this Form and the following documents: (1) The application to Plug and Abandon a Well on Form WW-4B, which sets out the parties involved in the work and describes the well its and the plugging work order; and (2) The plat (surveyor's map) showing the well location on Form WW-6. The reason you received these documents is that you have rights regarding the application which are summarized in the instructions on the reverses sident However, you are not required to take any action at all. Take notice that under Chapter 22-6 of the West Virginia Code, the undersigned well operator proposes to file or has filed this Notice and Application and accompanying documents for a permit to plug and abandon a well with the Chief of the Office of Oil and Gas, West Virginia Department of Environment Protection, with respect to the well at the location described on the attached Application and depicted on the attached Form WW-6. Copies of this Notic the Application, and the plat have been mailed by registered or certified mail or delivered by hand to the person(s) named above (or by publication certain circumstances) on or before the day of mailing or delivery to the Chief. Well Operator Well Operator Well Operator Telephone Well Operator Vicki L. Smith, Notary Public Indiana County My commission Expires Commonwesith of Pennsylvania - Notary Seal Vicki L. Smith, Notary Public Indiana County My commission expires June 19, 2022 My Operatment of our regulatory duties. Your personal information applications as needed to comply with statutors as a part of our regulatory duties. Your personal information applications are a general to county with statutors as a part of our regulatory duties. Your personal information applications are presented as a general or on third parties in the normal course of	• •					
Address P.O. Box 44 Mounday-We, WV 250041 Telephone To the persons name and the following documents: (1) The application to Flug and Abandon a Well on Form WW-4B, which sets out the parties involved in the work and describes the well its and the plugging work order; and (2) The plat (surveyor's map) showing the well location on Form WW-6. The reason you received these documents is that you have rights regarding the application which are summarized in the instructions on the reverses side However, you are not required to take any action at all. Take notice that under Chapter 22-6 of the West Virginia Code, the undersigned well operator proposes to file or has filed this Notice and Application an accompanying documents for a permit to plug and abandon a well with the Chief of the Office of Oil and Gas, West Virginia Department of Environment Protection, with respect to the well at the location described on the attached Application and accompanying documents for a permit to plug and abandon a well with the Chief of the Office of Oil and Gas, West Virginia Department of Environment Protection, with respect to the well at the location described on the attached Application and accompanying documents for a permit to plug and abandon a well with the Chief of the Office of Oil and Gas, West Virginia Department of Environment Protection, with respect to the well at the location described on the attached Application and accompanying documents for a permit to plug and abandon a well with the Chief of the Office of Oil and Gas, West Organization, and the plat have been mailed by registered or certified mail or delivered by hand to the person(s) named above (or by publication certain circumstances) on or before the day of mailing or delivery to the Chief. Well Operator Experiment of Commonwealth of Pennsylvania - Notary Seal Vicki L. Smith, Notary Public Vicki L. Smith, Notary Public Indiana County Wy commission expires June 19, 2022 Wy Department of Commonwealth of Pennsylvania - Notary Seal Vicki L. Smith, Nota				Address		
Address P.O. Box 44 Moundaville, WV 250041 Tellephone PERSONS NAMED ABOVE: You should have received this Form and the following documents: (1) The application to Plug and Abandon a Well on Form WW-4B, which sets out the parties involved in the work and describes the well its and the plugging work order; and (2) The plat (surveyor's map) showing the well location on Form WW-6. The reason you received these documents is that you have rights regarding the application which are summarized in the instructions on the reverses side However, you are not required to take any action at all. Take notice that under Chapter 22-6 of the West Virginia Code, the undersigned well operator proposes to file or has filed this Notice and Application are accompanying documents for a permit to plug and abandon a well with the Chief of the Office of Oil and Gas, West Virginia Department of Environment Protection, with respect to the well at the location described on the attached Application and depicted on the attached Form WW-6. Copies of this Notice the Application, and the plat have been mailed by registered or certified mail or delivered by hand to the person(s) named above (or by publication certain circumstances) on or before the day of mailing or delivery to the Chief. Well Operator By: Semice Project Manager Address Occasion Occasion	6) Inspector	James Nicholson		(a) Coal I oa	ugoo with Docloration	
To the persons name and the following documents: (1) The application to Plug and Abandon a Well on Form WW-4B, which sets out the parties involved in the work and describes the well its and the plugging work order; and (2) The plat (surveyor's map) showing the well location on Form WW-6. The reason you received these documents is that you have rights regarding the application which are summarized in the instructions on the reverses sident However, you are not required to take any action at all. Take notice that under Chapter 22-6 of the West Virginia Code, the undersigned well operator proposes to file or has filed this Notice and Application and accompanying documents for a permit to plug and abandon a well with the Chief of the Office of Oil and Gas, West Virginia Department of Environment Protection, with respect to the well at the location described on the attached Application and depicted on the attached Form WW-6. Copies of this Notic hete Application, and the plat have been mailed by registered or certified mail or delivered by hand to the person(s) named above (or by publication certain circumstances) on or before the day of mailing or delivery to the Chief. Well Operator By: Raymord Hoon Well Operator By: Raymord Hoon Telephone Canonabure, PA 15317 Telephone Commonwealth of Penneytvania - Notary Seal Vicki L. Smith, Notary Public Indiana County My Commission Expires Commonwealth of Penneytvania - Notary Seal Vicki L. Smith, Notary Public Indiana County My Commission expires June 19, 2022 The Office of Oil and Gas processes your personal Enformation expires June 19, 2022 The Office of Oil and Gas processes your personal Enformation expires June 19, 2022 The Office of Oil and Gas processes your personal Enformation expires June 19, 2022 The Office of Oil and Gas processes your personal Enformation expires June 19, 2022 The Office of Oil and Gas proce	_				see with Declaration	
TO THE PERSONS NAMED ABOVE: You should have received this Form and the following documents: (1) The application to Plug and Abandon a Well on Form WW-4B, which sets out the parties involved in the work and describes the well its and the plugging work order; and (2) The plat (surveyor's map) showing the well location on Form WW-6. The reason you received these documents is that you have rights regarding the application which are summarized in the instructions on the reverses side However, you are not required to take any action at all. Take notice that under Chapter 22-6 of the West Virginia Code, the undersigned well operator proposes to file or has filed this Notice and Application as accompanying documents for a permit to plug and abandon a well with the Chief of the Office of Oil and Gas, West Virginia Department of Environment Protection, with respect to the well at the location described on the attached Application and depicted on the attached Form WW-6. Copies of this Notice the Application, and the plat have been mailed by registered or certified mail or delivered by hand to the person(s) named above (or by publication certain circumstances) on or before the day of mailing or delivery to the Chief. Well Operator Well Operator Well Operator Telephone Well Operator Cencensory PA 15317 Telephone Telephone Office of Oil and Gas Office of Oil and Gas Work of Pannaylvania - Notary Public Indiana Country (19, 2022 Work of Pannaylvania - Notary Public Indiana Country (19, 2022 Work of Pannaylvania - Notary Public Indiana Country (19, 2022 The Office of Oil and Gas processes your personal definition of other State agencies or third parties in the normal course of the other state agencies or third parties in the normal course of the other state agencies or third parties in the normal course of the other state agencies or third parties in the normal course of the other state agencies or third parties in the normal course of the other state agencies or third parties in the normal course of the coun	11441055					
TO THE PERSONS NAMED ABOVE: You should have received this Form and the following documents: (1) The application to Plug and Abandon a Well on Form WW-4B, which sets out the parties involved in the work and describes the well its and the plugging work order; and (2) The plat (surveyor's map) showing the well location on Form WW-6. The reason you received these documents is that you have rights regarding the application which are summarized in the instructions on the reverses sid However, you are not required to take any action at all. Take notice that under Chapter 22-6 of the West Virginia Code, the undersigned well operator proposes to file or has filed this Notice and Application an accompanying documents for a permit to plug and abandon a well with the Chief of the Office of Oil and Gas, West Virginia Department of Environment Protection, with respect to the well at the location described on the attached Application and depicted on the attached Form WW-6. Copies of this Notic the Application, and the plat have been mailed by registered or certified mail or delivered by hand to the person(s) named above (or by publication certain circumstances) on or before the day of mailing or delivery to the Chief. Well Operator By: Well Operator By: Senior Project Manager Address 1000 Consol Energy Dr Canonishum, PA 1 13317 Telephone Odice of Oil and Gas Protection Wy Commission Expires Commonwealth of Pannaytvania - Notary Sest Vicki Smith, Notary Public Indiana Courty Wy Commission expires June 19, 2022 Wy Department of our Environmental Protection Indiana Courty Wy Commission expires as needed to comply with statutory or event settled settled as the agencies or third parties in the normal course of the state agencies or third parties in the normal course of the course of the protection of the parties of the parties in the normal course of the course of the course of the parties in the normal course of the	Telenhone			Address		
(1) The application to Plug and Abandon a Well on Form WW-4B, which sets out the parties involved in the work and describes the well its and the plugging work order; and (2) The plat (surveyor's map) showing the well location on Form WW-6. The reason you received these documents is that you have rights regarding the application which are summarized in the instructions on the reverses side However, you are not required to take any action at all. Take notice that under Chapter 22-6 of the West Virginia Code, the undersigned well operator proposes to file or has filed this Notice and Application and accompanying documents for a permit to plug and abandon a well with the Chief of the Office of Oil and Gas, West Virginia Department of Environment Protection, with respect to the well at the location described on the attached Application and depicted on the attached Form WW-6. Copies of this Notice that Application, and the plat have been mailed by registered or certified mail or delivered by hand to the person(s) named above (or by publication certain circumstances) on or before the day of mailing or delivery to the Chief. Well Operator ON Canonsburg, PA 15317 Telephone Well Operator Canonsburg, PA 15317 Telephone Telephone On Consol Energy Dr Canonsburg, PA 15317 Telephone Telephone ON Otary Public Oil and Gas Privacy Notice The Office of Oil and Gas processes your personal formatission expires June 19, 2022 The Office of Oil and Gas processes your personal formatission expires June 19, 2022 The Office of Oil and Gas processes your personal formatission number 1155912 The Office of Oil and Gas processes your personal formatission and promatical protection state agencies or third parties in the normal course of the other State agencies or third parties in the normal course of the other State agencies or third parties in the normal course of the other State agencies or third parties in the normal course of the other state agencies or third parties in the normal course of the other state agencies or	relephone					
By: Raymond Hoon Its: Senior Project Manager Address 1000 Consol Energy Dr Canonsburg, PA 15317 Telephone 724-485-4000 Office of Oil and Gas Subscribed and sworn before me this 200 day of December 2020 My Commission Expires Commonwealth of Pennsylvania - Notary Public Indiana County My commission expires Join 19, 2022 The Office of Oil and Gas processes your personal information expires June 19, 2022 The Office of Oil and Gas processes your personal information expires June 19, 2022 The Office of Oil and Gas processes your personal information expires June 19, 2022 The Office of Oil and Gas processes your personal information expires June 19, 2022 The Office of Oil and Gas processes your personal information expires June 19, 2022 The Office of Oil and Gas processes your personal information expires June 19, 2022 The Office of Oil and Gas processes your personal information expires June 19, 2022 The Office of Oil and Gas processes your personal information expires June 19, 2022 The Office of Oil and Gas processes your personal information expires June 19, 2022 The Office of Oil and Gas processes your personal information expires June 19, 2022 The Office of Oil and Gas processes your personal information expires June 19, 2022 The Office of Oil and Gas processes your personal information expires June 19, 2022 The Office of Oil and Gas processes your personal information expires June 19, 2022 The Office of Oil and Gas processes your personal information expires June 19, 2022 The Office of Oil and Gas processes your personal information expires June 19, 2022 The Office of Oil and Gas processes your personal information expires June 19, 2022 The Office of Oil and Gas processes your personal information expires June 19, 2022 The Office of Oil and Gas processes your personal information expires June 19, 2022 The Office of Oil and Gas processes your personal information expires June 19, 2022 The Office of Oil and Gas processes your personal information expires June 19, 2022 The Office of Oil	The reason y However, you Take notice to accompanyin Protection, w the Applicati	you received these document of are not required to take and that under Chapter 22-6 of ag documents for a permit to rith respect to the well at the ion, and the plat have been	nts is that you have ring action at all. the West Virginia Cooping and abandon a location described on mailed by registered	ghts regarding the applicate, the undersigned well of well with the Chief of the on the attached Application of the certified mail or deligible.	operator proposes to file or has file to Office of Oil and Gas, West Virg	ed this Notice and Application and initial Department of Environmental
By: Raymond Hoon Its: Senior Project Manager Address 1000 Consol Energy Dr Canonsburg, PA 15317 Telephone 724-485-4000 Subscribed and sworn before me this 2 D day of December 2020 My Commission Expires Commonwealth of Pennsylvania - Notary Public Indiana County My commission expires June 19, 2022 The Office of Oil and Gas processes your personal Commission expires June 19, 2022 The Office of Oil and Gas processes your personal Commission expires June 19, 2022 The Office of Oil and Gas processes your personal Commission number 1155912 regulatory duties. Your personal information Manager Pennsylvania - Notary Public Indiana County My commission expires June 19, 2022 The Office of Oil and Gas processes your personal Commission number 1155912 regulatory duties. Your personal information Manager Pennsylvania - Notary Public Indiana Course of business or as needed to comply with statutory or regulatory regulatory accordance of the Pennsylvania - Notary Public Indiana Course of Pennsylvani			Wall Onomatou	CNIV Con One and the		
Its: Address Address Its: Senior Project Manager Address 1000 Consol Energy Dr Canonsburg, PA 15317 Telephone Te					7 11	
Address 1000 Consol Energy Dr Canonsburg, PA 15317 RECEIVED Office of Oil and Gas			· · · · · · · · · · · · · · · · · · ·		Cagnot for	
Telephone						
Subscribed and sworn before me this 3 day of December 2020 My Commission Expires Commonwealth of Pennsylvania - Notary Public Indiana County My commission expires June 19, 2022 The Office of Oil and Gas processes your personal information switch as number 1155912 regulatory duties. Your personal information manager beausylvania - Scale as and phone number, as a part of our business or as needed to comply with statutory or regulatory or regu			Audress			
Subscribed and sworn before me this 3 day of December 2020 My Commission Expires Commonwealth of Pennsylvania - Notary Public Notary Public Indiana County My commission expires June 19, 2022 The Office of Oil and Gas processes your personal Commission number 1155912 regulatory duties. Your personal information Manney Regulatory are as needed to comply with statutory or regulatory or regulatory regulatory regulatory regulatory or regulatory			Talanhana			BECEIVED GAS
Subscribed and sworn before me this day of Subscribed and sworn before me this day of Subscribed and sworn before me this day of Subscribed 2010 My Commission Expires Commonwealth of Pennsylvania - Notary Public Vicki L. Smith, Notary Public Indiana County My commission expires June 19, 2022 The Office of Oil and Gas processes your personal Commission number 1155912 regulatory duties. Your personal information manner Regulatory association of Notary Public Indiana County My commission expires June 19, 2022 The Office of Oil and Gas processes your personal Commission number 1155912 regulatory duties. Your personal information manner Regulatory or regulatory regula			relephone	724-465-4000		Office of Oil all
My Commission Expires Commonwealth of Pennsylvania - Notary Seal. Vicki L. Smith, Notary Public Indiana County My commission expires June 19, 2022 The Office of Oil and Gas processes your personal Commission number 1155912 regulatory duties. Your personal information Manuer Decression of Notary Public regulatory duties. Your personal information Manuer Decression of Notary Public Indiana County My commission expires June 19, 2022 The Office of Oil and Gas processes your personal Commission number 1155912 regulatory duties. Your personal information Manuer Decression of Notary Public Indiana County My commission expires June 19, 2022 The Office of Oil and Gas processes your personal Commission number 1155912 regulatory duties. Your personal information Manuer Decression of Notary Public Indiana County My commission expires June 19, 2022 The Office of Oil and Gas processes your personal Commission number 1155912 regulatory duties. Your personal information Manuer Decression of Notary Public Indiana County My commission expires June 19, 2022 The Office of Oil and Gas processes your personal Commission number 1155912 regulatory duties. Your personal information Manuer Decression of Notary Public Indiana County My commission expires June 19, 2022 The Office of Oil and Gas processes your personal Commission number 1155912	Subscribed and s	worn pefore me this	3 ED q	ay of Decem		4
Oil and Gas Privacy Notice Vicki L. Smith, Notary Public Indiana County My commission expires June 19, 2022 The Office of Oil and Gas processes your personal Commission number 1155912 regulatory duties. Your personal information Manney Redused to other State agencies or third parties in the normal course of business or as needed to comply with statutory or regulatory reg	My Commission I	Expires	, , , , , , , , , , , , , , , , , , ,	of Donneylyania - Notary	Seal.	Environmental
My commission expires June 19, 2022 The Office of Oil and Gas processes your personal Commission number 1155912 regulatory duties. Your personal information Manney Regulatory and processes and phone number, as a part of our business or as needed to comply with statutory or regulatory	•		l Vicki L.	Smith, Notary Public		
The Office of Oil and Gas processes your personal Commission number 1155912 regulatory duties. Your personal information of the construction of Normal and Personal information of the construction of Normal Course of business or as needed to comply with statutory or regulatory regulator	Oil and Gas Privacy	v Notice	Ì tr	idiana County	22	
business or as needed to comply with statutory or regulatory regul	The Office of Ott	10				
office will appropriately secure your personal information. If you have any questions about our use of your personal information, please contact DEP's Chief Privacy Officer at depprivacyoffier@wv.gov.	business or as need office will appropri	Your personal inform ed to comply with sta ately secure your per	natio Manberbeens atutory or regular csonal information	tory requirements, i	ncluding Freedom of Infor	mation Act requests. Our

OHICE STORY END CHAS

VRV Department of Environmental Protection

Commonisells of Pennsylvania - Notary Sopi.
Victor I. Scatth, Notary Public
Indiana County
My commission expires June 19, 2072
Commission cumber 1155912
According to Supplement of Notarias





Office of Oil and Gas

DEC 10 2020

WW Department of Environmental Protection

WW-9 (5/16)

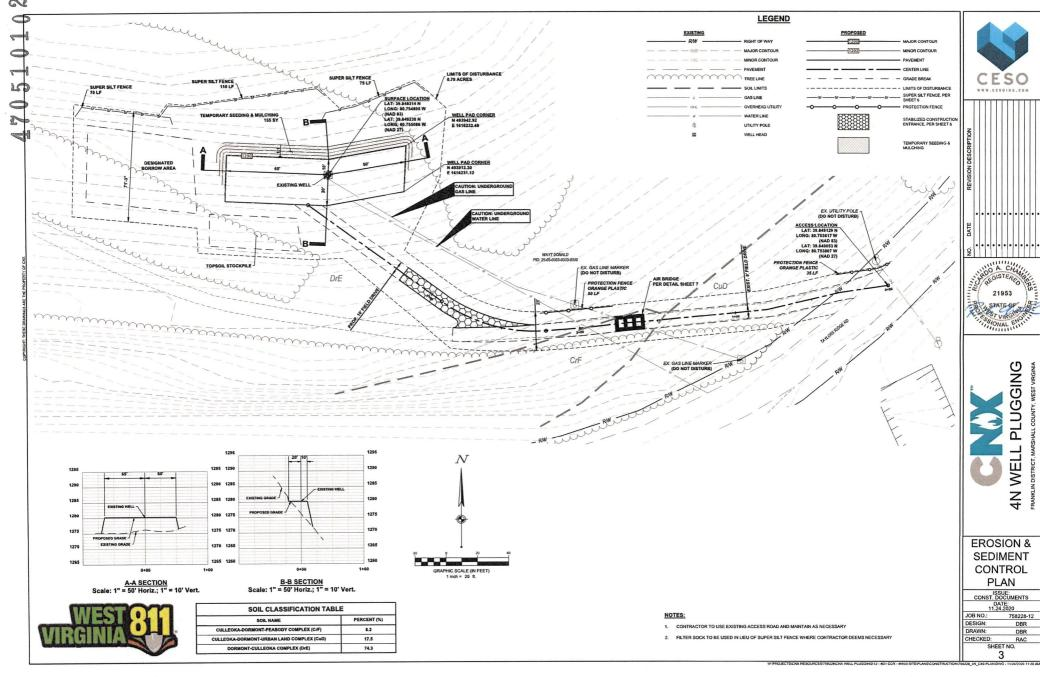
API Number 47 -	051	_ 01027	
Operator's Well No	. 4N		

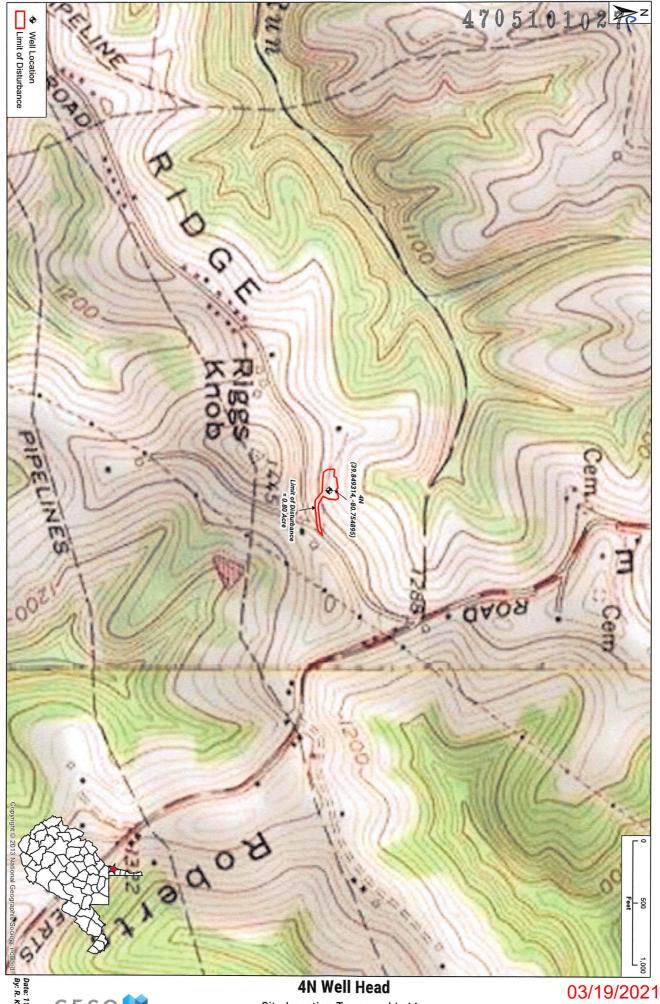
STATE OF WEST VIRGINIA DEPARTMENT OF ENVIRONMENTAL PROTECTION OFFICE OF OIL AND GAS

FLUIDS/ CUTTINGS DISPOSAL & RECLAMATION PLAN

Operator Name_CNX Gas Company, LLC	OP Code 494458046
Watershed (HUC 10)_Hog Run	Quadrangle Powhatan Point
	ols of water to complete the proposed well work? Yes No
Will a pit be used? Yes No _	ANY WELL EFFLUENT WILL BE CONTAINED
If so, please describe anticipated p	it waste: IN TANKS BEFORE DISPOSING OFF SITE, gan
Will a synthetic liner be used in th	e pit? Yes No If so, what ml.?
Proposed Disposal Method For Tr	eated Pit Wastes:
Land Application	n (if selected provide a completed form WW-9-GPP)
Underground Inj Reuse (at API N	ection (UIC Permit Number)
	l (Supply form WW-9 for disposal location)
	Waste Management or Ryan Environmental will use Vacuum trucks and properly dispose of any fluid or waste return
Will closed loop systembe used? If so, dea	
Drilling medium anticipated for this well (v	ertical and horizontal)? Air, freshwater, oil based, etc
-If oil based, what type? Synthetic	c, petroleum, etc. na
Additives to be used in drilling medium?	na
Drill cuttings disposal method? Leave in pi	t, landfill, removed offsite, etc
	hat medium will be used? (cement, lime, sawdust) na
-Landfill or offsite name/permit nu	mber? na
Permittee shall provide written notice to the	Office of Oil and Gas of any load of drill cuttings or associated waste rejected at any see shall be provided within 24 hours of rejection and the permittee shall also disclose
provisions of the permit are enforceable by a or regulation can lead to enforcement action. I certify under penalty of law that application form and all attachments thereto the information, I believe that the informat submitting false information, including the part of the information of the province of the information of the province of the provin	t I have personally examined and am familiar with the information submitted on this and that, based on my inquiry of those individuals immediately responsible for obtaining ion is true, accurate, and complete. I am aware that there are significant penalties for possibility of fine or imprisonment.
(Typed Hame)	Office of Office
Company Official Title Senior Project Manager	DEC 1 0 2020
	RD My Department of Environmental Protection
Subscribed and sworn before me this 3	day of December, 2020 Environmental
Ach I Smith	Commonwealth of Pennsylvania - Notary Seal Notary Public
My commission expires	Indiana County My commission expires June 19, 2022 Commission number 1155912
	Member, Pennsylvania Association of Notaries

Proposed Revegetation Treat			tion pH
		ect to pH	
Fertilizer type 10-2	20-20 or equivalent		
Fertilizer amount 50	00	lbs/acre	
Mulch_ hay or strav	v 2	Tons/acre	
		Seed Mixtures	
Ter	mporary	P	ermanent
Seed Type	lbs/acre	Seed Type	lbs/acre
Tall Fescue	40	Tall Fescue	40
Landino Clover	5	Landino Clover	5
Maps(s) of road, location, pit provided). If water from the p	pit will be land applied, pr	nd application (unless engineered plans rovide water volume, include dimension	
Maps(s) of road, location, pit provided). If water from the p(L, W), and area in acres, of the Photocopied section of involved.	pit will be land applied, pithe land application area. ved 7.5' topographic sheet	rovide water volume, include dimension	
Maps(s) of road, location, pit provided). If water from the p(L, W), and area in acres, of the Photocopied section of involved the provided section of involved by:	pit will be land applied, pithe land application area. ved 7.5' topographic sheet	rovide water volume, include dimension	
Maps(s) of road, location, pit provided). If water from the p(L, W), and area in acres, of the Photocopied section of involved the provided by:	pit will be land applied, pithe land application area. ved 7.5' topographic sheet	rovide water volume, include dimension	
Maps(s) of road, location, pit provided). If water from the p(L, W), and area in acres, of the Photocopied section of involved the provided by:	pit will be land applied, pithe land application area. ved 7.5' topographic sheet	rovide water volume, include dimension	
Maps(s) of road, location, pit provided). If water from the p(L, W), and area in acres, of the Photocopied section of involved the provided section of involved by:	pit will be land applied, pithe land application area. ved 7.5' topographic sheet	rovide water volume, include dimension	
	pit will be land applied, pithe land application area. ved 7.5' topographic sheet	rovide water volume, include dimension	
Maps(s) of road, location, pit provided). If water from the p(L, W), and area in acres, of the Photocopied section of involved the provided section of involved by:	pit will be land applied, pithe land application area. ved 7.5' topographic sheet	rovide water volume, include dimension	ns (L, W, D) of the pit, and dimension
Maps(s) of road, location, pit provided). If water from the p(L, W), and area in acres, of the Photocopied section of involved by:	pit will be land applied, pithe land application area. ved 7.5' topographic sheet	rovide water volume, include dimension	RECEIVED Office of Oil and Gas
Maps(s) of road, location, pit provided). If water from the p(L, W), and area in acres, of the Photocopied section of involved the provided section of involved by:	pit will be land applied, pithe land application area. ved 7.5' topographic sheet	rovide water volume, include dimension	ns (L, W, D) of the pit, and dimension





te: 11/19/2(

CESO



West Virginia Department of Environmental Protection Office of Oil and Gas

WELL LUCATIO	N FURM: GPS		
_{API:} 4705101027	WELL NO.:_4	N	
FARM NAME: Donald Wayt			
RESPONSIBLE PARTY NAME: CNX			_
COUNTY: Marshall	_ district: Wa	ashington	
QUADRANGLE: Powhatan			_
SURFACE OWNER: Donald Wayt			
ROYALTY OWNER: Donald Wayt			
UTM GPS NORTHING: 4411061.50	<u>-</u>		
UTM GPS EASTING: 520968.02	GPS ELEVAT	_{ION:} 1276.2	5_
The Responsible Party named above has chosen preparing a new well location plat for a pluggin above well. The Office of Oil and Gas will not a the following requirements: 1. Datum: NAD 1983, Zone: 17 North, height above mean sea level (MSL) - 2. Accuracy to Datum - 3.05 meters 3. Data Collection Method: Survey grade GPSX: Post Processed Diff	g permit or assigned A accept GPS coordinate Coordinate Units: me – meters.	API number on the es that do not mee	
Real-Time Differe	ential X	O ^c	RECEIVED ffice of Oil and Gas
Mapping Grade GPS: Post Processed	Differential		DEC 1 0 2020
Real-Time Diff		_	WV Department of vironmental Protection
4. Letter size copy of the topography I the undersigned, hereby certify this data is conbelief and shows all the information required by prescribed by the Office of Oil and Gas.	rect to the best of my	knowledge and	Wollenging
Manufloon Project	MAMAGER	12-3-20	
Signature	Title	Date 03/	— 19/2021