

west virginia department of environmental protection

Office of Oil and Gas 601 57th Street, S.E. Charleston, WV 25304 (304) 926-0450 fax: (304) 926-0452

Harold D. Ward, Cabinet Secretary www.dep.wv.gov

Tuesday, March 22, 2022 WELL WORK PLUGGING PERMIT Coal Bed Methane Well Plugging

MONUMENT OIL & GAS, LLC 929 CHARLESTON RD. SPENCER, WV 25276

Re: Permit approval for 4A2 47-051-01084-00-00

This well work permit is evidence of permission granted to perform the specified well work at the location described on the attached pages and located on the attached plat, subject to the provisions of Chapter 22 of the West Virginia Code of 1931, as amended, and all rules and regulations promulgated thereunder, and to any additional specific conditions and provisions outlined in the pages attached hereto. Notification shall be given by the operator to the Oil and Gas Inspector at least 24 hours prior to the construction of roads, locations, and/or pits for any permitted work. In addition, the well operator shall notify the same inspector 24 hours before any actual well work is commenced and prior to running and cementing casing. Spills or emergency discharges must be promptly reported by the operator to 1-800-642-3074 and to the Oil and Gas Inspector.

Upon completion of the plugging well work, the above named operator will reclaim the site according to the provisions of WV Code 22-6-30. Please be advised that form WR-38, Affidavit of Plugging and Filling Well, is to be submitted to this office within 90 days of completion of permitted well work, as should form WR-34 Discharge Monitoring Report within 30 days of discharge of pits, if applicable. Failure to abide by all statutory and regulatory provisions governing all duties and operations hereunder may result in suspension or revocation of this permit and, in addition, may result in civil and/or criminal penalties being imposed upon the operators.

Per 35 CSR 4-5.2.g this permit will expire in two (2) years from the issue date unless permitted well work is commenced. If there are any questions, please feel free to contact me at (304) 926-0450.

Operator's Well Number: 4A2 Farm Name: U.S. WELL NUMBER: 47-051-01084-00-00 Coal Bed Methane Well Plugging Date Issued: 3/22/2022

MORRIS, CARROLL & ANNA

Promoting a healthy environment.

PERMIT CONDITIONS

West Virginia Code § 22-6-11 allows the Office of Oil and Gas to place specific conditions upon this permit. Permit conditions have the same effect as law. Failure to adhere to the specified permit conditions may result in enforcement action.

CONDITIONS

- 1. All pits must be lined with a minimum of 20 mil thickness synthetic liner.
- 2. In the event of an accident or explosion causing loss of life or serious personal injury in or about the well or while working on the well, the well operator or its contractor shall give notice, stating the particulars of the accident or explosion, to the oil and gas inspector and the Chief within twenty-four (24) hours.
- 3. Well work activities shall not constitute a hazard to the safety of persons.

_		
	Gormania, WV 26720	Spencer, WV 25276
	Address P.O. Box 108	Address 929 Charleston Road
07	Name Gayne Knitowski	Name Contractor Services Inc. of WV
8)	Oil and Gas Inspector to be notified	9) Plugging Contractor
	Spencer, WV 25276	
•	Address 929 Charleston Rd.	Address
6)	Well Operator Monument Oil & Gas LLC	7)Designated Agent
	District Llberty	County Marshall Quadrangle Glen Easton
5)	Location: Elevation 11180	Watershed Tributary to Maggoty Run
	(II "Gas, Production X or Un	derground storage) Deep/ ShallowX
4)	Well Type: Oil/ Gas X/ Liqui	
		MIT TO PLUG AND ABANDON A COAL BED METHANE WELL
		OIL AND GAS
		EST VIRGINIA RONMENTAL PROTECTION
		5/AE1 WEII NO. 47-51 - 104
		Well No. 4A2 3) API Well No. 47-51 - 1054
WW-4 Rev.	B 2/01	1) Date FMarch 2 , 2022 2) Operator's
		4705101084

10) Work Order: The work order for the manner of plugging this well is as follows: See Attached.

No Well Records- Plat only-shows depth 886'

RECEIVED Office of Oil and Gas

MAR 7 2022

WV Department of Environmental Protection

Notification must be given to the district oil and gas inspector 24 hours before permitted work can commence.

					Gayne	Digitally signed by Gayne Knitowski		
Work	order	approved	by	inspector	Knitowski	Date: 2022.03.07 08:38:19 -05'00'	Date	3-7-2022

Vell:	4A2		
County:	Marshall		
API#	047-051-01084		
	Plug and Abandon Weil		
Nell Desi	gn;		
	-		
rocedure	Notify WV DEP 48 hours prior to commencement of operations.		
	Setup containment and necessary ECD's		
	Move in Rig up Equipment		
	Pull tubing if present		
	Dump pea gravel or set CIBP		
	Trip in hole with tubing, set Cement Plug TD to surface, TOOH		
	Install monument, rig down move off		
	Remove containment and unneeded ECD's		
		Gayne Digitally signed by Gayne Knitowski	
		Gayne Geyne Knitowski Knitowski Date 2022.03.07	
		RECEIVED Office of Oil and Gas	
		MAR 7 2022	
		MAR ZUZZ	
		WV Department of	
		Environmental Protection	n

-

4705101084 SI-01084-C



CNX Gas Company LLC 2481 John Nash Blvd. Buefield, WV 24701 304-323-6515

October 26, 2007

Gene Smith Office of Oil and Gas 601 57th St. Charleston, WV 25304

RE: Permit Application for the Conversion of 4A2 and 5A2 Ventilation Holes CBM Wells

Mr. Smith,

Enclosed are applications to convert existing vertical ventilation holes to CBM gob wells. The proof of publication as well as any green cards will be forwarded to your office upon receipt. If you have any questions please call Ken Kormendy @ 276-988-1020. Your consideration is appreciated.

Regards,

Ken Korneud

Ken Kormendy Supervisor Environmental Permitting



OCT 292007

WV Department of Environmental Protection

file: w/enclosures

SLOLOGY UNDERLIES IT ALL "Pipeline"	Select County: (051) Ma Enter Permit #: 1084 Get Data Reset	Calcon Calcon	datatypes: '(Check All) ation C Production ner/Completion Strallgraphy /Show:Water C Logs	☑ Plugging ☑ Sample ☑ Btrn Hole Loc	Table Descriptions County Code Translations Permit-Numbering Series Usage Notes Contect Information Disclaimer WVGES Mein "Pipeline-Plus" New
WV Geological & Economic Survey:	THI	Vell: County = 084	051 Permit = Rep	ort Time: Tuesday, M	arch 01, 2022 3:49.30 PM
Location Information: View Map					
API COUNTY PERMIT TAX DIS	TRICT QUAD 75 QUAD 15	LAT DD LON DD U	ME UTMN		
4705101084 Marshall 1084 unknown	unknown unknown		THE OTHER		
There is no Bottom Hole Location da	ta for this well				
There is no Owner/Completion data	for this well				
There is no Owner/Completion data	for this well				
There is no Pay data for this well					
Production Gas Information: (Volume	as in Mcf)				
API PRODUCING OPERATOR PI	RD YEAR ANN GAS JAN	FEB MAR APR MAY	JUN JUL AUG SEP OCT N	OV DCM	
4705101084 CNX Gas Co. LLC (North) 4705101084 CNX Gas Co. LLC (North)	2018 0 0	0 0 0 0	0 0 0 0 0	0 0	
4705101084 CNX Gas Co. LLC (North)	2019 0 0 2020 0 0		0 0 0 0 0	0 0	
			0 0 0 0 0	0 0	
Production Oil Information: (Volumes	in Bbl) ** some operato	ors may have reporte	d NGL under Oil		
API PRODUCING_OPERATOR PI	RD_YEAR ANN_OIL JAN F	EB MAR APR MAY	UN JUL AUG SEP OCT NO	V DCM	
4705101084 CNX Gas Co. LLC (North) 4705101084 CNX Gas Co. LLC (North)	2018 0 0	0 0 0 0	0 0 0 0 0	0 0	
4705101084 CNX Gas Co. LLC (North)	2019 0 0 2020 0 0		0 0 0 0 0	0 0	
	2020 0 0	0 0 0 0	0 0 0 0 0	0 0	
Production NGL Information: (Volume	es in Bbl) ** some opera	ators may have repo	ted NGL under Oil		
API PRODUCING OPERATOR PR	D YEAR ANN NGL JAN	FEB MAR APR MAY	JUN JUL AUG SEP OCT NO	N/ DCH	
14705101064 CNA Gas CO. LLC (NORI)	2018 0 0	0 0 0 0	0 0 0 0 0 0	0 0	
4705101084 CNX Gas Co. LLC (North)	2019 0 0	0 0 0 0	0 0 0 0 0	õ õ	
4705101084 CNX Gas Co. LLC (North)	2020 0 0	0 0 0 0	0 0 0 0 0	0 0	
Production Water Information: (Volum	les in Gallons)				
API PRODUCING_OPERATOR PE		FEB MAR APR MAY			
4705101084 CNX Gas Co. LLC (North)	2018 0 0	FEB MAR APR MAY		OV DCM	
4705101084 CNX Gas Co. LLC (North)	2019 0 0	0 0 0 0	0 0 0 0 0		
4705101084 CNX Gas Co. LLC (North)	2020 0 0	0 0 0 0	0 0 0 0 0		
There is no Stratigraphy data for this	woll				

There is no Stratigraphy data for this well

There is no Wireline (E-Log) data for this well

There is no Plugging data for this well

There is no Sample data for this well

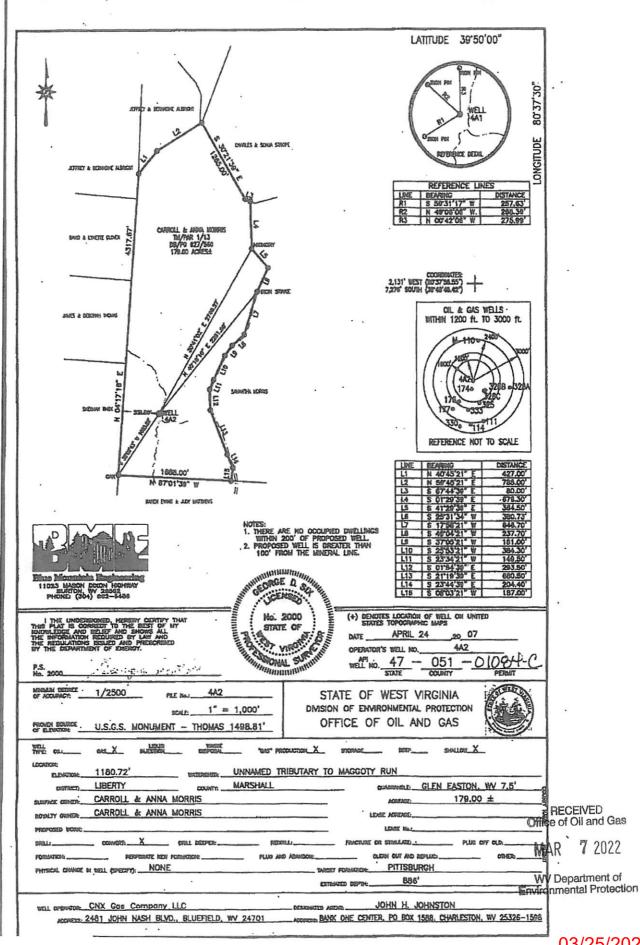
RECEIVED Office of Oil and Gas

MAR 7 2022

WV Department of Environmental Protection

03/25/2022

47051010840



03/25/2022

WW-4A Revised 6-07	RECEIVED Office of Oil and Gas	1) Date: March 2, 2022 2) Operator's Well Number
	MAR 7 2022	4A2
DE	WV Department of Environmental Protection PARTMENT OF ENVIRON	3) API Well No.: 47 · 051 · 001084 TATE OF WEST VIRGINIA IMENTAL PROTECTION, OFFICE OF OIL AND GAS ATION TO PLUG AND ABANDON A WELL A CBM WELL .
4) Surface Own	er(s) to be served:	5) (a) Coal Operator
(a) Name	Anna D. Morris	Name
Address	2779 New Bethel Rd.	Address
	Cameron, WV 26033	
(b) Name		(b) Coal Owner(s) with Declaration
Address		Name McElroy Coal Company Murray Energy
		Address Land Dept.
		46226 National Rd.
(c) Name		Name St. Clairsville, OH 43950
Address		Address
6) Inspector	Gayne Knitowski	(c) Coal Lessee with Declaration
Address	P.O. Box 108	Name
	Gormania, WV 26720	Address
Telephone	304-548-8171	

TO THE PERSONS NAMED ABOVE: You should have received this Form and the following documents:

- (1) The application to Plug and Abandon a Well on Form WW-4B, which sets out the parties involved in the work and describes the well its and the plugging work order; and
- (2) The plat (surveyor's map) showing the well location on Form WW-6.

The reason you received these documents is that you have rights regarding the application which are summarized in the instructions on the reverses side. However, you are not required to take any action at all.

Take notice that under Chapter 22-6 of the West Virginia Code, the undersigned well operator proposes to file or has filed this Notice and Application and accompanying documents for a permit to plug and abandon a well with the Chief of the Office of Oil and Gas, West Virginia Department of Environmental Protection, with respect to the well at the location described on the attached Application and depicted on the attached Form WW-6. Copies of this Notice, the Application, and the plat have been mailed by registered or certified mail or delivered by hand to the person(s) named above (or by publication in certain circumstances) on or before the day of mailing or delivery to the Chief.

OFFICIAL SEAL Well Operator	Monument Qil & Gas, LLC
NOTARY PUBLIC Hy:	Managing Member
STATE OF WEST VIRGINIA Its:	929 Charleston Road
David N Brannon Aldress	Spencer, WV 25276
Chice, WV 25235	304-927-5033
Subscribed and sworn before me this da	ay of March 2022 2022 Notary Public

Oil and Gas Privacy Notice

The Office of Oil and Gas processes your personal information, such as name, address and phone number, as a part of our regulatory duties. Your personal information may be disclosed to other State agencies or third parties in the normal course of business or as needed to comply with statutory or regulatory requirements, including Freedom of Information Act requests. Our office will appropriately secure your personal information. If you have any questions about our use of your personal information, please contact DEP's Chief Privacy Officer at <u>depprivacyoffier@wy.gov</u>.

Yoy Charleston Koad Spencer, WV 25276 FIRST-CLASS US PC ZIP 252 02 7H 1202 2720 0001 2947 7786 000131 Anna D. Morns 2779 New Bethel Road Cameron, WV 26033 RECEIVED Office of Oil and Gas 7 2022 MAR WV Department of Environmental Protection 3/1/2020 U.S. Postal Service **CERTIFIED MAIL® RECEIPT** 7786 Domestic Mail Only For delivery information, visit our website at www.usps.com OF 2+1 Certified Mail Fee u See Reverse for Instructions Extra Services & Fees (check box, add fee as appropriat Return Receipt (hardcopy) TOOD Return Receipt (electronic) Postmark For delivery information, visit our website at www.usps.com LE! Cartifled Mail Restricted Daliver Here Postmark Here Adult Signature Required S Adult Signature Restricted Del 2720 Postage ERTIFIED MAIL[®] RECEIPT Total Postage and Fees 7057 WV 24033 Sent To Anna D. Morns Street and Apt. No. or POBOX NO. 2779 New Bethel City, Stale, 219-18 ethel Road 7509-02-02-0747 Koad Smom Services & Fees (check box, add fee as a State_ZIP+4° Comercon, WV 26033 Form 3600, April 2015 PSN 755002:002:007 Postal Service () CERTIFIED N Domestic Itali Only Adult Signature Restricted Delivery Certified Meil Restricted Delivery 11 P or PO Receipt (hardcopy) Adult Signature Required otal Postage and Fees 3 11 Anna. leturn Receipt (els eet and Apt. No. ¹S Form 3800, ed Mail Ś F State. leturn F 2 Ō Ē 9877 74P5 2000 0575 2507 03/25/2022

N

SURFACE OWNER WAIVER

Operator's Well Number

4A2

INSTRUCTIONS TO SURFACE OWNERS NAMED ON PAGE WW4-A

The well operator named on page WW-4A is applying for a permit from the State to plug and abandon a well. (Note: If the surface tract is owned by more than three persons, then these materials were served on you because your name appeared on the Sheriff's tax ticket on the land or because you actually occupy the surface tract. In either case, you may be the only owner who will actually receive these materials.) See Chapter 22 of the West Virginia Code. Well work permits are valid for 24 months. If you do not own any interest in the surface tract, please forward these materials to the true owner immediately if you know who it is. Also, please notify the well operator and the Office of Oil and Gas.

NOTE: YOU ARE NOT REQUIRED TO FILE ANY COMMENT. WHERE TO FILE COMMENTS AND OBTAIN ADDITIONAL INFORMATION:

Chief, Office of Oil and Gas Department of Environmental Protection 601 57th St. SE Charleston, WV 25304 (304) 926-0450

Time Limits and methods for filing comments. The law requires these materials to be served on or before the date the operator files his Application. You have FIVE (5) DAYS after the filing date to file your comments. Comments must be filed in person or received in the mail by the Chief's office by the time stated above. You may call the Chief's office to be sure of the date. Check with your postmaster to ensure adequate delivery time or to arrange special expedited handling. If you have been contacted by the well operator and you have signed a "voluntary statement of no objection" to the planned work described in these materials, then the permit may be issued at any time.

<u>Comments must be in writing.</u> Your comments must include your name, address and telephone number, the well operator's name and well number and the approximate location of the proposed well site including district and county from the application. You may add other documents, such as sketches, maps or photographs to support your comments.

The Chief has the power to deny or condition a well work permit based on comments on the following grounds:

- 1) The proposed well work will constitute a hazard to the safety of persons.
- 2) The soil erosion and sediment control plan is not adequate or effective;
- 3) Damage would occur to publicly owned lands or resources;
- 4) The proposed well work fails to protect fresh water sources or supplies;

Environmental Protection

5) The applicant has committed a substantial violation of a previous permit or a substantial violation of one or more of the rules promulgated under Chapter 22, and has failed to abate or seek review of the violation...".

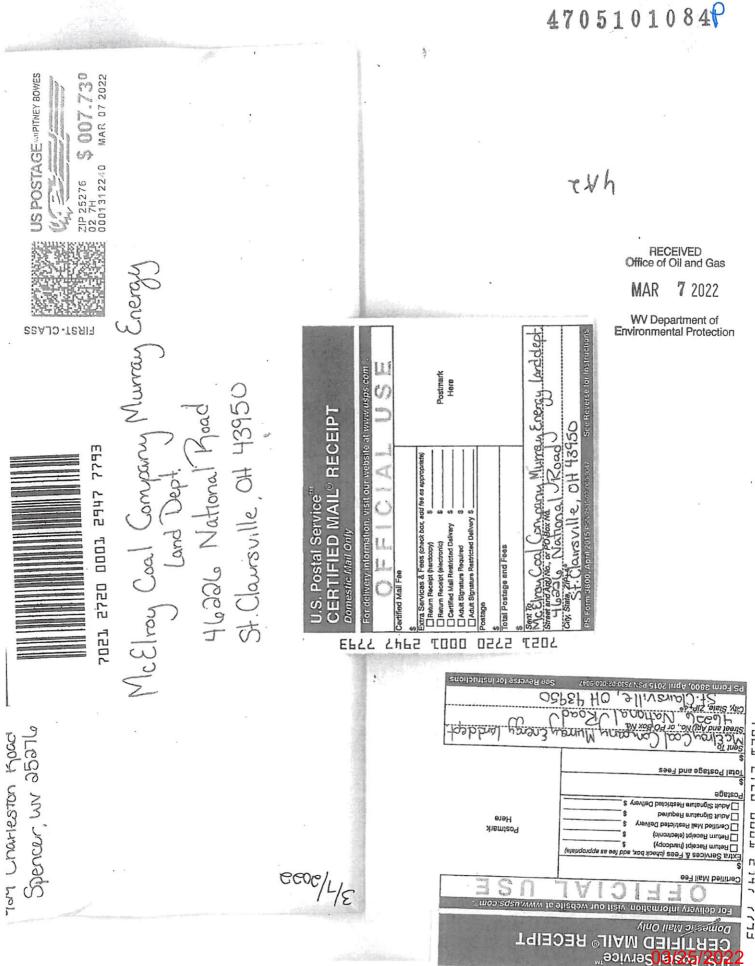
If you want a copy of the permit as it is issued or a copy of the order denying the permit, you should request a copy from the Chief.

VOLUNTARY STATEMENT OF NO OBJECTION

I hereby state that I have read the instructions to surface owners and that I have received copies of a Notice and Application For A Permit To Plug And Abandon on Forms WW-4A and WW-4B, and a survey plat.

I further state that I have no objection to the planned work described in these materials, and I have no objection to a permit being issued on those materials. FOR EXECUTION BY A NATURAL PERSON FOR EXECUTION BY A CORPORATION, ETC.

	Date	Name		
Signature		By		
	RECEIVED	Its		Date
	Office of Oil and Gas	Signature	aturo	Date
	MAR 7 2022	DIGI		Date
	WV Department of			03/25/2022



Г С

API No.	47-051-1084				
Farm Name	Carroll	ł	Anna	Morns	
Well No.	4A2				

INSTRUCTIONS TO COAL OPERATORS OWNERS AND LESSEE

The well operator named on the obverse side of WW-4 (B) is about to abandon the well described in the enclosed materials and will commence the work of plugging and abandoning said well on the date the inspector is notified. Which date shall not be less then five days after the day on which this notice and application so mailed is received, or in due course should be received by the Department of Environmental Protection Office of Oil & Gas.

This notice and application is given to you in order that your respective representatives may be present at the plugging and filling of said well. You are further notified that whether you are represented or not the operator will proceed to plug and fill said well in the manner required by Section 24, Article 6, Chapter 22 of the Code and given in detail on obverse side of this application.

NOTE: If you wish this well to be plugged according to 22-6-24(d) then as per Regulation 35CSR4-13.9 you must complete and return to this office on form OB-16 "Request by Coal Operator, Owner, or Lessee for plugging" prior to the issuance of this plugging permit.

WAIVER

The undersigned coal operator ____/ owner ____/ lessee ____/ of the coal under this well location has examined this proposed plugging work order. The undersigned has no objection to the work proposed to be done at this location, provided, the well operator has complied with all applicable requirements of the West Virginia Code and the governing regulations.

Date: _____

Ву: _____

Its _____

RECEIVED Office of Oil and Gas

MAR 7 2022

WV Department of Environmental Protection

WW-4B

	47051010847
	PI Number 47 - 051 _ 01084 perator's Well No $4A2$
STATE OF WEST VIRGINIA DEPARTMENT OF ENVIRONMENTAL P OFFICE OF OIL AND GAS FLUIDS/ CUTTINGS DISPOSAL & RECLAM	
Operator Name_Monument Oil & Gas LLC	OP Code 494527461
Watershed (HUC 10) Tributary Maggoty Run Quadrangle _C	Cameron
If so, please describe anticipated pit waste:	D W TANKS AND DISPOSED BRLY, GAVM
	o, what ml.?
Proposed Disposal Method For Treated Pit Wastes: Land Application (if selected provide a completed form " Underground Injection (UIC Permit Number Reuse (at API Number Off Site Disposal (Supply form WW-9 for disposal local Other (Explain)) tion)
Will closed loop system be used? If so, describe: N/A	
Drilling medium anticipated for this well (vertical and horizontal)? Air, freshwater,	, oil based, etc. N/A
-If oil based, what type? Synthetic, petroleum, etc. N/A	
Additives to be used in drilling medium? N/A	
Drill cuttings disposal method? Leave in pit, landfill, removed offsite, etcNA	
-If left in pit and plan to solidify what medium will be used? (cement, lime	e, sawdust) N/A
Permittee shall provide written notice to the Office of Oil and Gas of any load of dri West Virginia solid waste facility. The notice shall be provided within 24 hours of r where it was properly disposed.	ill cuttings or associated waste rejected at any ejection and the permittee shall also disclose
I certify that I understand and agree to the terms and conditions of the GER on April 1, 2016, by the Office of Oil and Gas of the West Virginia Department of provisions of the permit are enforceable by law. Violations of any term or condition or regulation can lead to enforcement action. I certify under penalty of law that I have personally examined and am application form and all attachments thereto and that, based on my inquiry of those i the information, I believe that the information is true, accurate, and complete. I a submitting false information, including the possibility of fine or imprisonment.	Environmental Protection. I understand that the of the general permit and/or other applicable law familiar with the information submitted on this individuals immediately responsible for obtaining am aware that there are significant penalties for
Company Official Signature	OFFICIAL SEAL NOTARY PUBLIC
Company Official (Typed Name) J. Scott Freshwater	STATE OF WEST VIRGINIA
Company Official Title Managing Member	59 Deco Lane Chloe, WV 25235
Subscribed shid swop before me this 3rd day of March	, 20 22
Havid N. Brannen	Notary Public RECEIVED

My commission expires Decembry 14, 2022

MAR 7 2022

WV Department of Environmental Protection 03/25/2022 Form WW-9

.

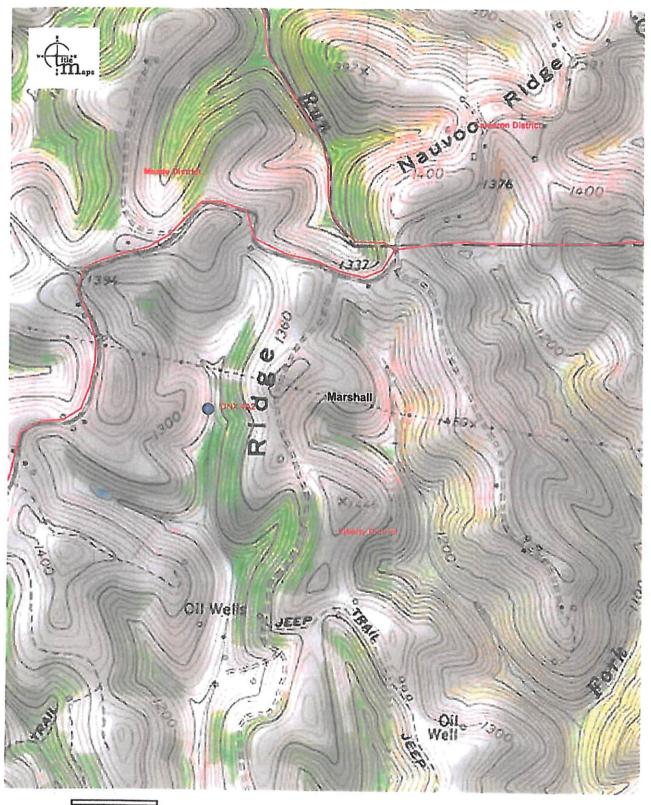
4705101084 P

Operator's Well No. 4A2

		Preveg etation	ipn
Lime 3	Tons/acre or to correct	to pH 6.5	
Fertilizer type			
Fertilizer amount 0.	25	ibs/acre	
Mulch Hay	2	Tons/acre	
		Seed Mixtures	
Ter	nporary	Per	manent
Seed Type	lbs/acre	Seed Type	lbs/acre
Orchard Grass	25	Ladino Clover	5
Red Top Clover	15	KY 31	40
		•	······································
laps(s) of road, location, pit rovided). If water from the p , W), and area in acres, of t	it will be land applied, provi he land application area.	application (unless engineered plans inc ide water volume, include dimensions (chuding this info have been L, W, D) of the pit, and dimension
laps(s) of road, location, pit rovided). If water from the p , W), and area in acres, of t hotocopied section of involv	it will be land applied, provi he land application area. red 7.5' topographic sheet.	ide water volume, include dimensions (chuding this info have been L, W, D) of the pit, and dimension
Apps(s) of road, location, pit rovided). If water from the p ., W), and area in acres, of the hotocopied section of involv han Approved by:	it will be land applied, provi he land application area. red 7.5' topographic sheet.	ide water volume, include dimensions (L, W, D) of the pit, and dimensior
aps(s) of road, location, pit rovided). If water from the p , W), and area in acres, of the hotocopied section of involv an Approved by:	it will be land applied, provi he land application area. red 7.5' topographic sheet.	ide water volume, include dimensions (L, W, D) of the pit, and dimension
aps(s) of road, location, pit ovided). If water from the p , W), and area in acres, of t notocopied section of involv an Approved by:Gayne K	it will be land applied, provi he land application area. red 7.5' topographic sheet.	ide water volume, include dimensions (L, W, D) of the pit, and dimension RECEIVED Office of Oil and
aps(s) of road, location, pit rovided). If water from the p , W), and area in acres, of the notocopied section of involv an Approved by:	it will be land applied, provi he land application area. red 7.5' topographic sheet.	ide water volume, include dimensions (L, W, D) of the pit, and dimension RECEIVED Office of Oil and MAR 7 20
aps(s) of road, location, pit ovided). If water from the p , W), and area in acres, of t notocopied section of involv an Approved by:Gayne K	it will be land applied, provi he land application area. red 7.5' topographic sheet.	ide water volume, include dimensions (L, W, D) of the pit, and dimension RECEIVED Office of Oil and
aps(s) of road, location, pit rovided). If water from the p , W), and area in acres, of the hotocopied section of involv an Approved by:	it will be land applied, provi he land application area. red 7.5' topographic sheet.	ide water volume, include dimensions (L, W, D) of the pit, and dimension RECEIVED Office of Oil and MAR 7 20.
Apps(s) of road, location, pit rovided). If water from the p ., W), and area in acres, of the hotocopied section of involv han Approved by:	it will be land applied, provi he land application area. red 7.5' topographic sheet.	ide water volume, include dimensions (L, W, D) of the pit, and dimension RECEIVED Office of Oil and MAR 7 20.
Attach: Maps(s) of road, location, pit rovided). If water from the p L, W), and area in acres, of the hotocopied section of involv lan Approved by: Gayne K comments:	it will be land applied, provi he land application area. red 7.5' topographic sheet.	ide water volume, include dimensions (L, W, D) of the pit, and dimension RECEIVED Office of Oil and MAR 7 20.
Apps(s) of road, location, pit rovided). If water from the p , W), and area in acres, of t hotocopied section of involv han Approved by:Gayne K	it will be land applied, provi he land application area. red 7.5' topographic sheet.	ide water volume, include dimensions (L, W, D) of the pit, and dimension RECEIVED Office of Oil and MAR 7 20.

4705101084

CNX 4A2



1000ft

Approximate Scale 1:12,000

RECE2/2022 - 12:44:41 PM Office of Oil and Gas

MAR 7 2022

WV Department of Environmental Protection Disclaimer: The map information shown is from various sources including but not limited to tax maps and state and federal egency web sites. The map information does not represent and should not be relied upon as a land survey or legal depiction of the property or information shown. Titls Maps LLC does not warrant the secoursey or correctness of the map information shown hereon.

03/25/2022

WW-7 8-30-06	
West Virginia Departmen	t of Environmental Protection
Office of	f Oil and Gas
WELL LOCAT	FION FORM: GPS
_{API:} 47-051-01084	WELL NO.: 4A2
FARM NAME: Carroll & Anna	
RESPONSIBLE PARTY NAME: MO	nument Oil & Gas LLC
	DISTRICT: Liberty
QUADRANGLE: Glen Easton	
SURFACE OWNER: Carroll & A	nna Morris
ROYALTY OWNER: Carroll & A	nna Morris
UTM GPS NORTHING: 4407118	
UTM GPS EASTING: 531455	GPS ELEVATION: 1180

The Responsible Party named above has chosen to submit GPS coordinates in lieu of preparing a new well location plat for a plugging permit or assigned API number on the above well. The Office of Oil and Gas will not accept GPS coordinates that do not meet the following requirements:

- 1. Datum: NAD 1983, Zone: 17 North, Coordinate Units: meters, Altitude: height above mean sea level (MSL) meters.
- 2. Accuracy to Datum 3.05 meters

3. Data Collectio	n Method:
Survey grade GPS	_: Post Processed Differential
	Real-Time Differential
Mapping Grade GPS	: Post Processed Differential
	Real-Time Differential

4. Letter size copy of the topography map showing the well location. I the undersigned, hereby certify this data is correct to the best of my knowledge and belief and shows all the information required by law and the regulations issued and prescribed by the Office of Oil and Gas.

Nion	Land Manager	03/02/22
Signature	Title	Date

RECEIVED Office of Oil and Gas

WV Department of Environmental Protection

7 2022

MAR



Stansberry, Wade A <wade.a.stansberry@wv.gov>

Plugging Vertical Well Work Permit API: 47-051-01084)

1 message

 Stansberry, Wade A <wade.a.stansberry@wv.gov>
 Tue, Mar 22, 2022 at 2:20 PM

 To: Doug Douglass <ddouglass@reserveoilandgas.com>, Eric Buzzard <ebuzzard@marshallcountywv.org>, "Gayne J. Knitowski"

 <gayne.j.knitowski@wv.gov>

I have attached a copy of the newly issued well permit number. This will serve as your copy.

47-051-01084 - 4A2

If you have any questions, then please contact us here at the Office of Oil and Gas.

Thank you,

Wade A. Stansberry Environmental Resource Specialist 3 West Virginia Department of Environmental Protection Office of Oil & Gas 601 57th St. SE Charleston, WV 25304 (304) 926-0499 ext. 41115 (304) 926-0452 fax Wade.A.Stansberry@wv.gov

2 attachments

₩ 47-051-01084 - Copy.pdf 3096K

