

west virginia department of environmental protection

Office of Oil and Gas 601 57<sup>th</sup> Street, S.E. Charleston, WV 25304 (304) 926-0450 fax: (304) 926-0452

Jim Justice, Governor Austin Caperton, Cabinet Secretary www.dep.wv.gov

### PERMIT MODIFICATION APPROVAL Horizontal 6A / New Drill

### TUG HILL OPERATING, LLC 1320 SOUTH UNIVERSITY DRIVE, SUITE 500

### FORT WORTH, TX 76107

# Re: Permit Modification Approval for HEAVEN HILL UNIT 2-5 HM 47-051-01884-00-00

Extending lateral length and bottom hole location

### TUG HILL OPERATING, LLC

The Office of Oil and Gas has reviewed the attached permit modification for the above referenced permit. The attached modification has been approved and well work may begin. Please be reminded that the oil and gas inspector is to be notified twenty-four (24) hours before permitted well work is commenced.

If there are any questions, please feel free to contact me at (304) 926-0450.

James A. Martin Chief

Operator's Well Number: HEAVEN HILL UNIT 2-5 HM Farm Name: CHARLES R. HAGEDORN, JR., ET AL U.S. WELL NUMBER: 47-051-01884-00-00 Horizontal 6A / New Drill Date Issued: 3/24/2017

Promoting a healthy environment.

4705101884 Mil

Page 1 of 3 03/24/2017

API NO. 47-051 - 01884

OPERATOR WELL NO. Heaven Hill Unit 2-5HM Well Pad Name: Heaven Hill Unit 2

### STATE OF WEST VIRGINIA DEPARTMENT OF ENVIRONMENTAL PROTECTION, OFFICE OF OIL AND GAS WELL WORK PERMIT APPLICATION

1) Well Operator: Tug Hill Op	perating, LLC	494510851	Marshall	Meade	Glen Easton 7.5'
· · ·		Operator ID	County	District	Quadrangle
2) Operator's Well Number: He	eaven Hill Unit	2-5HM Well Pa	ad Name: Hea	aven Hill Uni	t 2
3) Farm Name/Surface Owner:	Charles R. Hagedor	n, Jr., et ux Public Ro	ad Access: BI	ake Ridge F	Rd (Co. Rt. 21/3)
4) Elevation, current ground:	1350'	Elevation, proposed	l post-construc	tion: 1331'	
5) Well Type (a) Gas X Other	Oil _	Une	lerground Stor	age	
(b)If Gas Sha	allow <u>x</u>	Deep			
And the second	rizontal X		1	n 3/1	0 (17
6) Existing Pad: Yes or No No			-		
7) Proposed Target Formation(s		1			of opprove 2000 and
Marcellus is the target formation	at a depth of 66	39' - 6751', thickness	of 52' and anticip	bated pressure	e of approx. 3800 psi
8) Proposed Total Vertical Dept	th: 6,851'				
9) Formation at Total Vertical D	Depth: Onondo	oga			
10) Proposed Total Measured D	epth: 15,084	de .			
11) Proposed Horizontal Leg Le	ength: 7,745'				
12) Approximate Fresh Water S	trata Depths:	70', 1066'	_		
13) Method to Determine Fresh	Water Depths:	Offset well reports or r	noticeable flow at t	he flowline or w	hen need to start soaping
14) Approximate Saltwater Dep	ths: 2167'			_	
15) Approximate Coal Seam De	pths: Sewickly	/ Coal - 969' and F	ittsburgh Coa	al - 1059'	
16) Approximate Depth to Possi	ible Void (coal i	mine, karst, other):	None anticipa	ated	
17) Does Proposed well location directly overlying or adjacent to		N N	N	0	
(a) If Yes, provide Mine Info:	Name: Ma	rshall County Coa	I Co. / Marsha	all County M	ine
	the second se	59' TVD and 300' s	subsea level		
	Seam: Pitt	sburgh #8			
	Owner: Mu	rray Energy / Cons	solidated Coa	I Co.	

WW-6B (04/15)

4705101884

API NO. 47- 051 01884 OPERATOR WELL NO. Heaven Hill Unit 2-5HM

Well Pad Name: Heaven Hill Unit 2

WW-6B (04/15)

18)

### CASING AND TUBING PROGRAM

ТҮРЕ	<u>Size</u> (in)	<u>New</u> <u>or</u> <u>Used</u>	Grade	<u>Weight per ft.</u> (lb/ft)	<u>FOOTAGE: For</u> <u>Drilling (ft)</u>	INTERVALS: Left in Well (ft)	<u>CEMENT:</u> <u>Fill-up</u> (Cu. Ft.)/CTS
Conductor	30"	NEW	BW	BW	125'	120'	259FT^3(CTS)
Fresh Water	13 3/8"	NEW	H40	48#	1,130'	1,120'	1128ft^3(CTS)
Coal	13 3/8"	NEW	H40	48#	1,130'	1,120'	1128ft^3(CTS)
Intermediate	9 5/8"	NEW	J55	36#	2,815'	2,805'	919ft^3(CTS)
Production	5 1/2"	NEW	P110	20#	15,084'	15,084'	3856ft^3(CTS)
Tubing	2 3/8"	NEW	N80	4.7#		6,536'	
Liners	N/A						

Ju 3/10/17

ТҮРЕ	Size (in)	<u>Wellbore</u> Diameter (in)	<u>Wall</u> <u>Thickness</u> <u>(in)</u>	<u>Burst Pressure</u> (psi)	Anticipated Max. Internal Pressure (psi)	<u>Cement</u> <u>Type</u>	<u>Cement</u> <u>Yield</u> (cu. ft./k)
Conductor	30"	36"	1.0	2,333	1,866	CLASS A	1.2
Fresh Water	13 3/8"	17 1/2"	.33	1,730	1,384	SEE #24	1.2
Coal	13 3/8"	17 1/2"	.33	1,730	1,384	SEE#24	1.2
Intermediate	9 5/8"	12 1/4"	.352	3,520	2,816	SEE#24	1.33
Production	5 1/2"	8 7/8_8 3/4	.361	12,640	10,112	SEE#24	1.17/1.19
Tubing	2 3/8"		.19	11,200	8960		
Liners	N/A						

### PACKERS

Kind:	N/A	
Sizes:	N/A	FENED GO
Depths Set:	N/A	21 Oil 2001
		MAR 15 LOT
		in Departmine
		<i>C</i> -1
		Page 2 of 3.

WW-6B (10/14)



su 3/10/17

19) Describe proposed well work, including the drilling and plugging back of any pilot hole:

Drill through the Marcellus and TD Pilot Hole 100' into the Onondaga. Log vertical section and run a solid cement plug back to proposed KOP. Drill curve and lateral per proposed well plan, run and cement production casing. Perform CBL from 60 deg to surface, make cleanout run, and stimulate.

20) Describe fracturing/stimulating methods in detail, including anticipated max pressure and max rate:

Well to be completed with approximately 19,362,500 lb proppant and 299,358 bbl of water. Max rate = 80 bpm; max psi = 9,000#.

21) Total Area to be disturbed, including roads, stockpile area, pits, etc., (acres): 32.98

22) Area to be disturbed for well pad only, less access road (acres): 4.57

23) Describe centralizer placement for each casing string:

Will run 3 centralizers on surface casing at equal distance. Intermediate will have 1 centralizer every other joint. Production casing will have one centralizer every other joint in lateral, one centralizer every joint through curve, one centralizer every other joint to surface.

24) Describe all cement additives associated with each cement type:

```
      Sfc - Premium NE-1 + 2
      CaCl; Int1 - Premium NE-1 + 1.5
      CaCL + Flake; Int2 - Lead: Premium NE-1 + 5
      BA-90 + .85
      R-3 +

      3
      KCl + .75 gals/100sk FP-13L + 1
      MPA-170 Tail: Premium NE-1 + .1
      R-3 + 5
      KCl + 1
      CD-32 + .4
      FL-52 + .2
      ASA-301

      + .6
      Sodium Metasilicate; Kick Plug - Class H Cement + 1
      CD-32 + .7
      Sodium Metasilicate + .1
      R-3 + .75 gal/100 sk FP-13L;

      Prod - Lead: 50:50
      (Poz:Class H) + .3
      R-3 + .3
      MPA-250 + .75 gal/100sk FP-13L Tail: 25:75 (Poz:Class H) + .3
      R-3 + .3

      MPA-250 + .375 gal/100sk FP-13L
      *See Attachment
      *See Attachment
```

25) Proposed borehole conditioning procedures:

Will circulate a minimum of 3 hours at TD, short trip to curve, circulate bottoms up, check for flow, POOH

\*Note: Attach additional sheets as needed.

Page 3 of 3 03/24/2017

### **Conductor and Surface Casing Cement:**

Premium NE-1 + 2% CaCl -Premium NE-1 – Class A Portland API Spec -CaCl – Calcium Chloride

### Intermediate Casing:

Premium NE-1 + 1.5% CaCL + Flake -Premium NE-1 – Class A Portland API spec -CaCl – Calcium Chloride -CelloFlake

### Intermediate Casing 2:

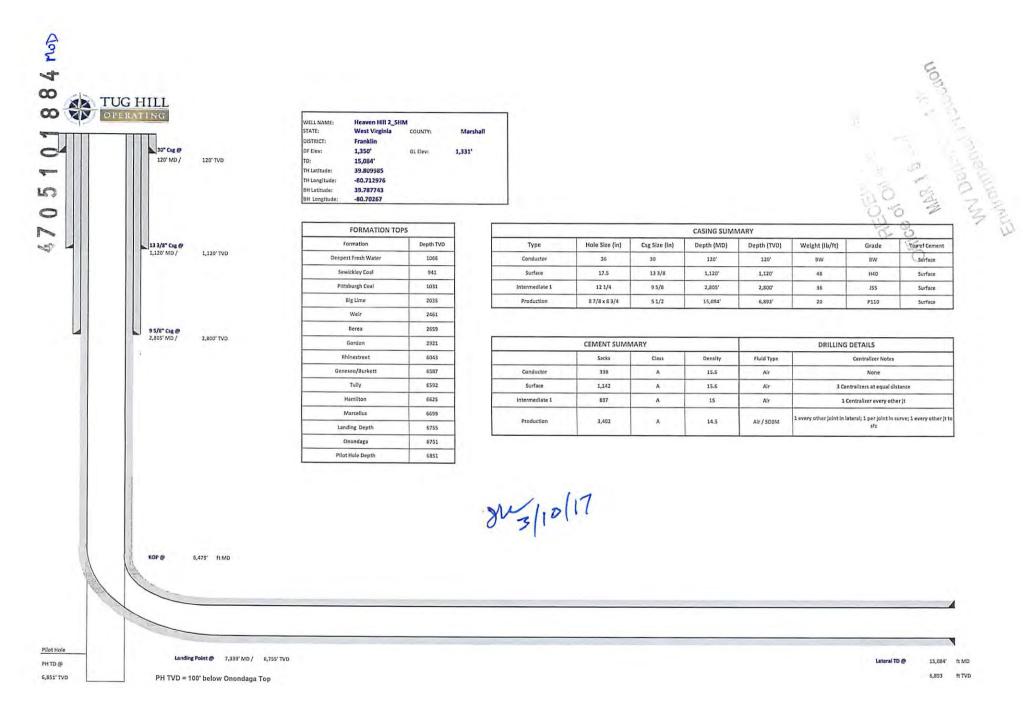
Lead: Premium NE-1 + 5% BA-90 + .85% R-3 + 3% KCl + .75 gals/100sk FP-13L + 1% MPA-170 <u>Tail</u>: Premium NE-1 + .1% R-3 + 5% KCl + 1% CD-32 + .4% FL-52 + .2% ASA-301 + .6% Sodium Metasilicate -Premium NE-1 - Class A Portland API spec -BA-90 - Gas Migration Mitigator -R-3 - Cement Retarder -KCl - Potassium Chloride -FP-13L - Anti-Foaming Agent -MPA-170 - Gelling Agent -CD-32 - Dispersant -FL-52 - Fluid Loss Agent -ASA-301 - Free Water Control Agent -Sodium Metasilicate - Extending Agent

### Kick Off Plug:

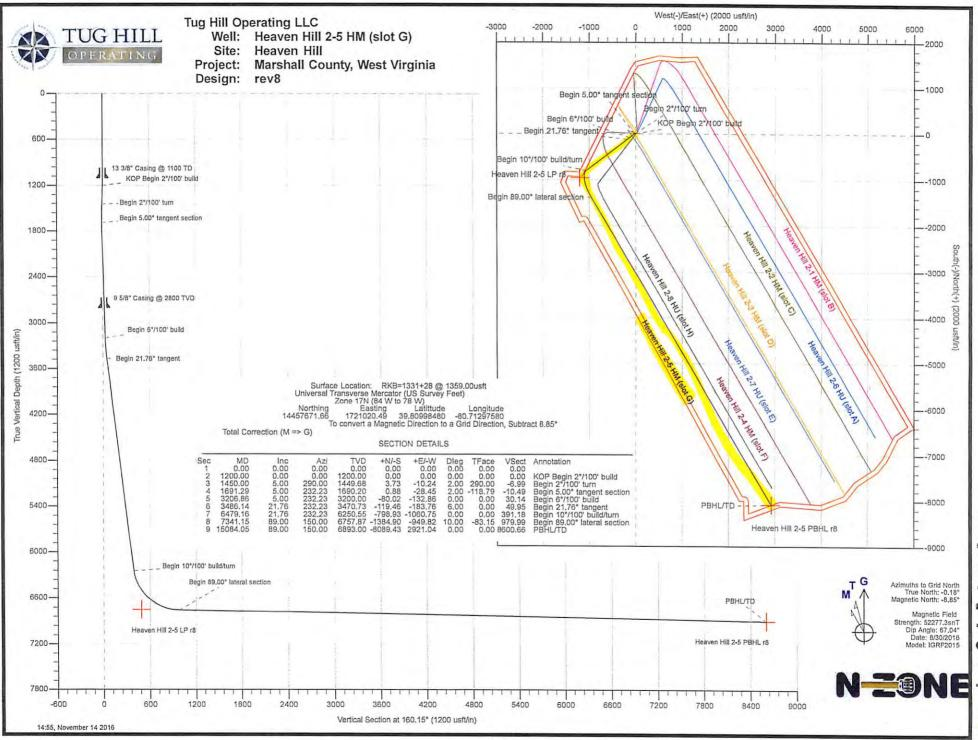
Class H Cement + 1% CD-32 + .7% Sodium Metasilicate + .1% R-3 + .75 gal/100sk FP-13L -CD-32 - Dispersant -Sodium Metasilicate - Extending Agent -R-3 - Cement Retarder -FP-13L - Anti-Foaming Agent

### **Production Casing Cement:**

<u>Lead</u>: 50:50 (Poz:Class H) + .3% R-3 + .3% MPA-250 + .75 gal/100sk FP-13L <u>Tail</u>: 25:75 (Poz:Class H) + .3% R-3 + .3% MPA-250 + .375 gal/100sk FP-13L -R-3 – Cement Retarder -MPA-250 – Gelling Agent -FP-13L – Anti-Foaming Agent



.



0 UT and the 0 diame. 00 8 4

-

FON



### Planning Report - Geographic

## 4705101884

Database: Company: Project: Site: Well: Wellbore: Design:	Tug H Mars Heav Heav	ul2216dt Hill Operating L hall County, W ren Hill ren Hill 2-5 HM nal Hole	est Virginia		TVD Refe MD Refe North Re	rence:		Well Heaven Hil RKB=1331+28 ( RKB=1331+28 ( Grid Minimum Curvat	@ 1359.00us @ 1359.00us	ft
Project	Marsh	all County, We	st Virginia					- Miner M		and the last
Map System: Geo Datum: Map Zone:	NAD83	al Transverse I West Virginia - 'N (84 W to 78		urvey Feet)	System Da	atum:	м	ean Sea Level		
Site	Heave	n Hill								
Site Position: From: Position Uncert		/Long 0.0	North Eastir 00 usft Slot R			7,660.30 usft 0,974.97 usft 13-3/16 "	Latitude: Longitude: Grid Converg	jence:		39.80995400 -80.71313800 0.18 °
Well	Heaver	n Hill 2-5 HM (s	slot G)		1.14.15		1.00			
Well Position	+N/-S +E/-W			orthing: sting:		14,457,671.66 1,721,020.48		itude: ngitude:		39.80998480 -80.71297580
Position Uncert	tainty	0	0.00 usft W	ellhead Elevati	on:		Gro	ound Level:		1,331.00 usft
Wellbore	Origin	al Hole			1000					
Magnetics	Ма	odel Name	Sampl	e Date	Declina (°)		Dip A ('	Angle °)		Strength InT)
		IGRF2015	1	8/30/2016		-8.66		67.04		52,277
Design	rev8	1								
Audit Notes:										
Version:			Phase	e: P	LAN	Tie	On Depth:		0.00	
Vertical Section	1:	I	Depth From (T\ (usft)	/D)	+N/-S (usft)		:/-W sft)		ection (°)	
			0.00		0.00	0.	.00	16	0.15	
Plan Sections	JE TO									
Measured Depth (usft)	Inclination (°)	Azimuth (°)	Vertical Depth (usft)	+N/-S (usft)	+E/-W (usft)	Dogleg Rate (°/100usft)	Build Rate (°/100usft)	Turn Rate (°/100usft)	TFO (°)	Target
0.00	0.00	0.00	0.00	0.00	0.00	0.00	0.00	0.00	0.00	
1,200.00	0.00	0.00	1,200.00	0.00	0.00	0.00	0.00	0.00	0.00	
1,450.00	5.00	290.00	1,449.68	3.73	-10.24	2.00	2.00	0.00	290.00	
1,691.29	5.00	232.23	1,690.20	0.88	-28.45	2.00	0.00	-23.94	-118.79	
3,206.86	5.00	232.23	3,200.00	-80.02	-132.86	0.00	0.00	0.00	0.00	
3,486.14	21.76	232.23	3,470.73	-119.46	-183.76	6.00	6.00	0.00	0.00	
6,479.17	21.76	232.23	6,250.55	-798.93	-1,060.75	0.00	0.00	0.00	0.00	
7,341.15	89.00	150.00	6,757.87	-1,384.90	-949.82	10.00	7.80	-9.54	-83.15	
	89.00	150.00	6,893.00	-8,089.43	2,921.04	0.00	0.00	0.00		Heaven Hill 2-5 PBHL



Planning Report - Geographic

DB Jul2216dt Local Co-ordinate Reference: Well Heaven Hill 2-5 HM (slot G) Tug Hill Operating LLC TVD Reference: RKB=1331+28 @ 1359.00usft Marshall County, West Virginia MD Reference: RKB=1331+28 @ 1359.00usft Heaven Hill Grid North Reference: Heaven Hill 2-5 HM (slot G) Survey Calculation Method: Minimum Curvature Original Hole rev8

### **Planned Survey**

Database:

Company:

Project:

Wellbore:

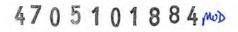
Design:

Site:

Well:

Measured Depth (usft)	Inclination (°)	Azimuth (°)	Vertical Depth (usft)	+N/-S (usft)	+E/-W (usft)	Map Northing (usft)	Map Easting (usft)	Latitude	Longitude
0.00	0.00	0.00	0.00	0.00	0.00	14,457,671.66	1,721,020.48	39.80998480	-80.71297580
100.00	0.00	0.00	100.00	0.00	0.00	14,457,671.66	1,721,020.48	39,80998480	-80.71297580
200.00	0.00	0.00	200.00	0.00	0.00	14,457,671.66	1,721,020.48	39,80998480	-80.71297580
300.00	0.00	0.00	300.00	0.00	0.00	14,457,671.66	1,721,020.48	39,80998480	-80,71297580
400.00	0.00	0.00	400.00	0.00	0.00	14,457,671.66	1,721,020.48	39,80998480	-80.71297580
500.00	0.00	0.00	500.00	0.00	0.00	14,457,671.66	1,721,020.48	39,80998480	-80.71297580
600.00	0.00	0.00	600.00	0.00	0.00	14,457,671.66	1,721,020.48	39,80998480	-80.71297580
700.00	0.00	0.00	700.00	0.00	0.00	14,457,671.66	1,721,020.48	39.80998480	-80.71297580
800.00	0.00	0.00	800.00	0.00	0.00	14,457,671.66	1,721,020.48	39.80998480	-80.71297580
900.00	0.00	0.00	900.00	0.00	0.00	14,457,671.66	1,721,020.48	39.80998480	-80.71297580
1,000.00	0.00	0.00	1,000.00	0.00	0.00	14,457,671.66	1,721,020.48	39.80998480	-80.71297580
1,100.00	0.00	0.00	1,100.00	0.00	0.00	14,457,671.66	1,721,020.48	39.80998480	-80.71297580
1,200.00	0.00	0.00	1,200.00	0.00	0.00	14,457,671.66	1,721,020.48	39.80998480	-80.71297580
	in 2°/100' bui					- directed mean			
1,300.00	2.00	290.00	1,299.98	0.60	-1.64	14,457,672.26	1,721,018.84	39.80998646	-80.71298163
1,400.00	4.00	290.00	1,399.84	2.39	-6.56	14,457,674.05	1,721,013.93	39.80999141	-80.71299912
1,450.00	5.00	290.00	1,449.68	3.73	-10.24	14,457,675.39	1,721,010.24	39.80999513	-80.71301224
		290.00	1,445.00	5.75	-10.24	14,407,070.00	1,721,010.24	33.00333313	-00.71001224
and the second se	100' turn	070.04	1 100 51	170	11.07	44 457 070 45	1 701 000 01	39.80999808	-80.71302657
1,500.00	4.60	279.01	1,499.51	4.79	-14.27	14,457,676.45	1,721,006.21		
1,600.00	4.42	253.47	1,599.21	4.32	-21.93	14,457,675.98	1,720,998.55	39.80999686	-80.71305384
1,691.29	5.00	232.23	1,690.20	0.88	-28.45	14,457,672.55	1,720,992.04	39.80998748	-80.71307709
	00° tangent se	A Designed to a second to be a secon							
1,700.00	5.00	232.23	1,698.87	0.42	-29.05	14,457,672.08	1,720,991.44	39,80998621	-80,71307923
1,800.00	5.00	232.23	1,798.49	-4.92	-35.94	14,457,666.74	1,720,984.55	39.80997161	-80.71310382
1,900.00	5.00	232.23	1,898.11	-10.26	-42.83	14,457,661.41	1,720,977.66	39.80995701	-80.71312842
2,000.00	5.00	232.23	1,997.73	-15.60	-49.72	14,457,656.07	1,720,970.77	39.80994241	-80.71315301
2,100.00	5.00	232.23	2,097.35	-20.94	-56.61	14,457,650.73	1,720,963.88	39.80992781	-80.71317760
2,200.00	5.00	232.23	2,196.97	-26.27	-63.49	14,457,645.39	1,720,956.99	39.80991321	-80.71320220
2,300.00	5.00	232.23	2,296.59	-31.61	-70.38	14,457,640.05	1,720,950.10	39.80989861	-80.71322679
2,400.00	5.00	232.23	2,396.21	-36.95	-77.27	14,457,634.71	1,720,943.21	39.80988401	-80.71325138
2,500.00	5.00	232.23	2,495.83	-42.29	-84.16	14,457,629.38	1,720,936.32	39.80986941	-80.71327598
2,600.00	5.00	232.23	2,595.45	-47.63	-91.05	14,457,624.04	1,720,929.43	39.80985481	-80.71330057
2,700.00	5.00	232.23	2,695.07	-52.96	-97.94	14,457,618.70	1,720,922.54	39.80984021	-80.71332516
2,800.00	5.00	232.23	2,794.69	-58.30	-104.83	14,457,613.36	1,720,915.65	39.80982561	-80.71334976
2,900.00	5.00	232.23	2,894.31	-63.64	-111.72	14,457,608.02	1,720,908.76	39.80981101	-80.71337435
3,000.00	5.00	232.23	2,993.93	-68.98	-118.61	14,457,602.68	1,720,901.87	39.80979641	-80.71339894
3,100.00	5.00	232.23	3,093.55	-74.32	-125.50	14,457,597.35	1,720,894.98	39.80978181	-80.71342354
3,200.00	5.00	232.23	3,193.17	-79.66	-132.39	14,457,592.01	1,720,888.09	39.80976721	-80,71344813
3,206.86	5.00	232.23	3,200.00	-80.02	-132.86	14,457,591.64	1,720,887.62	39.80976621	-80.71344982
Begin 6°/	100' build								
3,300.00	10.59	232.23	3,292.24	-87.76	-142.84	14,457,583.91	1,720,877.64	39.80974506	-80.71348545
3,400.00	16.59	232.23	3,389.40	-102.14	-161.41	14,457,569.53	1,720,859.08	39.80970573	-80.71355171
3,486.14	21.76	232.23	3,470.73	-119.46	-183.76	14,457,552.21	1,720,836.72	39,80965836	-80.71363152
Begin 21	76° tangent								
3,500.00	21.76	232,23	3,483.61	-122.61	-187.82	14,457,549.06	1,720,832.66	39.80964975	-80.71364601
3,600.00	21.76	232.23	3,576.48	-145.31	-217.12	14,457,526.36	1,720,803.36	39.80958766	-80,71375061
3,700.00	21.76	232.23	3,669.36	-168.01	-246.43	14,457,503.65	1,720,774.06	39.80952557	-80,71385520
3,800.00	21.76	232.23	3,762.24	-190,71	-275.73	14,457,480.95	1,720,744.76	39.80946349	-80.71395980
3,900.00	21.76	232.23	3,855.11	-213.41	-305.03	14,457,458.25	1,720,715.46	39.80940140	-80.71406440
4,000.00	21.76	232.23	3,947.99	-236.12	-334.33	14,457,435.55	1,720,686.16	39.80933931	-80.71416899
4,100.00	21.76	232.23	4,040.87	-258.82	-363.63	14,457,412.85	1,720,656.85	39.80927722	-80.71427359
4,200.00	21.76	232.23	4,133.74	-281.52	-392.93	14,457,390.14	1,720,627.55	39.80921513	-80.71437818
4,300.00	21.76	232.23	4,226.62	-304.22	-422.23	14,457,367.44	1,720,598.25	39.80915304	-80.71448278
4,400.00	21.76	232.23	4,319.50	-326.92	-451.53	14,457,344.74	1,720,568.95	39.80909096	-80.71458737

COMPASS 5000.1 Build 81B



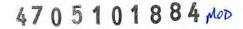


Database: Company: Project: Site: Well:	DB Jul2216dt Tug Hill Operating LLC Marshall County, West Virginia Heaven Hill Heaven Hill 2-5 HM (slot G)	Local Co-ordinate Reference: TVD Reference: MD Reference: North Reference: Survey Calculation Method:	Well Heaven Hill 2-5 HM (slot G) RKB=1331+28 @ 1359.00usft RKB=1331+28 @ 1359.00usft Grid Minimum Curvature
Wellbore:	Original Hole		,
Design:	rev8		

### Planned Survey

Measured Depth (usft)	Inclination (°)	Azimuth (°)	Vertical Depth (usft)	+N/-S (usft)	+E/-W (usft)	Map Northing (usft)	Map Easting (usft)	Latitude	Longitude
4,500.00	21.76	232.23	4,412.37	-349.63	-480.83	14,457,322.04	1,720,539.65	39.80902887	-80,7146919
4,600.00	21.76	232.23	4,505.25	-372.33	-510.14	14,457,299.34	1,720,510.35	39,80896678	-80.7147965
4,700.00	21.76	232.23	4,598.13	-395.03	-539,44	14,457,276.63	1,720,481.05	39,80890469	-80,714901
4,800.00	21.76	232.23	4,691.00	-417.73	-568.74	14,457,253.93	1,720,451.75	39.80884260	-80.7150057
4,900.00	21.76	232.23	4,783.88	-440.43	-598.04	14,457,231.23	1,720,422.44	39.80878051	-80.7151103
5,000.00	21.76	232.23	4,876.76	-463.13	-627.34	14,457,208.53	1,720,393.14	39.80871842	-80.7152149
5,100.00	21.76	232.23	4,969.63	-485.84	-656.64	14,457,185.83	1,720,363.84	39.80865633	-80.7153195
5,200.00	21.76	232.23	5,062.51	-508.54	-685.94	14,457,163.12	1,720,334.54	39.80859424	-80.715424
5,300.00	21.76	232.23	5,155.38	-531.24	-715.24	14,457,140.42	1,720,305.24	39.80853215	-80.715528
5,400.00	21.76	232.23	5,248.26	-553.94	-744.55	14,457,117.72	1,720,275.94	39.80847006	-80.715633
5,500.00	21.76	232.23	5,341.14	-576.64	-773.85	14,457,095.02	1,720,246.64	39.80840797	-80.715737
5,600.00	21.76	232.23	5,434.01	-599.35	-803.15	14,457,072.32	1,720,217.34	39.80834588	-80.715842
5,700.00	21.76	232.23	5,526.89	-622.05	-832.45	14,457,049.61	1,720,188.03	39.80828379	-80.715947
5,800.00	21.76	232.23	5,619.77	-644.75	-861.75	14,457,026.91	1,720,158.73	39.80822170	-80.716051
5,900.00	21.76	232.23	5,712.64	-667.45	-891.05	14,457,004.21	1,720,129.43	39,80815961	-80,716156
6,000.00	21.76	232.23	5,805.52	-690.15	-920.35	14,456,981.51	1,720,100.13	39.80809752	-80.716260
6,100.00	21.76	232.23	5,898.40	-712.86	-949.65	14,456,958.81	1,720,070.83	39,80803543	-80.716365
6,200.00	21.76	232.23	5,991.27	-735.56	-978.96	14,456,936.10	1,720,041.53	39.80797334	-80.716470
6,300.00	21.76	232.23	6,084.15	-758.26	-1,008.26	14,456,913.40	1,720,012.23	39.80791125	-80.716574
6,400.00	21.76	232.23	6,177.03	-780.96	-1,037.56	14,456,890.70	1,719,982.93	39.80784916	-80,716679
6,479,17	21.76	232.23	6,250.55	-798.93	-1,060.75	14,456,872.73	1,719,959.73	39.80780001	-80.716762
	"/100' build/tu					CHARACTER		13.377.51 6.3.6.63	
6,500.00	22.10	226.73	6,269.88	-803.99	-1,066.66	14,456,867.68	1,719,953.82	39.80778619	-80,716783
6,600.00	25.98	203.91	6,361.39	-836.99	-1,089.29	14,456,834.67	1,719,931.19	39.80769575	-80.716864
6,700.00	32.43	188.13	6,448.76	-883.68	-1,101,99	14,456,787.98	1,719,918.49	39.80756764	-80.716909
6,800.00	40.23	177.50	6,529.33	-942.64	-1,104.38	14,456,729.02	1,719,916.10	39.80740573	-80,716918
6,900.00	48.73	169.93	6,600.67	-1,012.08	-1,096.38	14,456,659.58	1,719,924.10	39.80721497	-80,716891
7,000.00	57.60	164.15	6,660.60	-1,089.89	-1,078.24	14,456,581.78	1,719,942.25	39.80700113	-80.716827
7,100.00	66.69	159.42	6,707.30	-1,173.70	-1,050.50	14,456,497.96	1,719,969.98	39.80677072	-80.716729
7,200.00	75.90	155.31	6,739.35	-1,260.97	-1,014.02	14,456,410.69	1,720,006.47	39.80653073	-80.716600
7,300.00	85.17	151.52	6,755.78	-1,349.05	-969.89	14,456,322.62	1,720,050.59	39.80628847	-80.716444
7,341.15	89.00	150.00	6,757.87	-1,384.90	-949.82	14,456,286.76	1,720,070.67	39.80618983	-80.716373
	.00° lateral se								
7,400.00	89.00	150.00	6,758.89	-1,435.86	-920.40	14,456,235.81	1,720,100.09	39.80604963	-80.716269
7,500.00	89.00	150.00	6,760.64	-1,522.45	-870.41	14,456,149.22	1,720,150.08	39.80581140	-80.716092
7,600.00	89.00	150.00	6,762.39	-1,609.04	-820.41	14,456,062.63	1,720,200.07	39.80557317	-80.715915
7,700.00	89.00	150.00	6,764.13	-1,695.63	-770.42	14,455,976.04	1,720,250.06	39.80533494	-80.715738
7,800.00	89.00	150.00	6,765.88	-1,782.22	-720.43	14,455,889.45	1,720,300.06	39.80509671	-80.715561
7,900.00	89.00	150.00	6,767.62	-1,868.81	-670.44	14,455,802.86	1,720,350.05	39.80485847	-80.715384
8,000.00	89.00	150.00	6,769.37	-1,955.39	-620.44	14,455,716.27	1,720,400.04	39.80462024	-80.715207
8,100.00	89.00	150.00	6,771.11	-2,041.98	-570.45	14,455,629.68	1,720,450.03	39.80438201	-80.715030
8,200.00	89.00	150.00	6,772.86	-2,128.57	-520.46	14,455,543.09	1,720,500.03	39.80414377	-80.714853
8,300.00	89.00	150.00	6,774.60	-2,215.16	-470.47	14,455,456.50	1,720,550.02	39.80390554	-80.714676
8,400.00	89.00	150.00	6,776.35	-2,301.75	-420.47	14,455,369.91	1,720,600.01	39.80366731	-80.714499
8,500.00	89.00	150.00	6,778.09	-2,388.34	-370.48	14,455,283.32	1,720,650.00	39.80342907	-80.714322
8,600.00	89.00	150.00	6,779.84	-2,474.93	-320.49	14,455,196.73	1,720,700.00	39.80319084	-80.714145
8,700.00	89.00	150.00	6,781.58	-2,561.52	-270.50	14,455,110.14	1,720,749.99	39,80295260	-80.713968
8,800.00	89.00	150.00	6,783.33	-2,648.11	-220.50	14,455,023.55	1,720,799.98	39.80271437	-80,713791
8,900.00	89.00	150.00	6,785.07	-2,734.70	-170.51	14,454,936.96	1,720,849.97	39.80247613	-80,713614
9,000.00	89.00	150.00	6,786.82	-2,821.29	-120.52	14,454,850.38	1,720,899.96	39.80223790	-80.713437
9,100.00	89.00	150.00	6,788.56	-2,907.88	-70.53	14,454,763.79	1,720,949.96	39.80199966	-80.713260
9,200.00	89.00	150.00	6,790.31	-2,994.47	-20.53	14,454,677.20	1,720,999.95	39.80176142	-80.713083
9,300.00	89.00	150.00	6,792.05	-3,081.06	29.46	14,454,590.61	1,721,049.94	39.80152319	-80,712906
9,400.00	89.00	150.00	6,793.80	-3,167.65	79.45	14,454,504.02	1,721,099.93	39.80128495	-80.712729

COMPASS 5000.1 Build 81B





Site:

**Planned Survey** Measured

Map

Мар

Database: DB Jul2216dt Local Co-ordinate Reference: Company: Tug Hill Operating LLC TVD Reference: Project: Marshall County, West Virginia **MD Reference:** Heaven Hill North Reference: Well. Heaven Hill 2-5 HM (slot G) Survey Calculation Method: Wellbore: **Original Hole** Design: rev8

Vertical

Well Heaven Hill 2-5 HM (slot G) RKB=1331+28 @ 1359.00usft RKB=1331+28 @ 1359.00usft Grid Minimum Curvature

#### Depth Inclination Azimuth Depth +N/-S +E/-W Northing Easting (usft) (usft) (usft) (usft) (usft) (usft) (°) (°) Latitude Longitude 9,500.00 89.00 150.00 6,795,55 -3,254.24 129.44 14,454,417.43 1,721,149.93 39,80104671 -80.71255209 9,600.00 89.00 150.00 6.797.29 -3.340.82 179.43 14 454 330.84 1,721,199.92 39,80080848 -80.71237509 9,700.00 89.00 150.00 6,799.04 -3,427.41 229.43 39.80057024 -80,71219808 14,454,244.25 1,721,249.91 89.00 150.00 6.800.78 -3.514.00 279.42 39,80033200 -80.71202108 9,800.00 14,454,157,66 1,721,299,90 9,900,00 89.00 150.00 6,802.53 -3.600.59 329.41 14,454,071.07 1,721,349.90 39.80009376 -80.71184408 89.00 6.804.27 379.40 39,79985552 -80,71166708 10,000,00 150.00 -3,687.1814,453,984.48 1,721,399.89 10,100.00 89.00 150.00 6.806.02 -3,773.77 429.40 14,453,897.89 1,721,449.88 39,79961729 -80,71149009 10.200.00 89.00 150.00 6.807.76 -3.860.36 479.39 14,453,811.30 1,721,499.87 39,79937905 -80,71131309 89.00 6,809.51 -3,946.95 529.38 -80.71113610 10.300.00 150.00 14,453,724,71 1,721,549.87 39.79914081 10,400.00 89.00 150.00 6,811.25 -4,033.54 579.37 14,453,638.12 39.79890257 -80.71095910 1.721,599.86 10 500 00 89.00 150.00 6813 00 -4 120 13 629.37 14,453,551,54 1.721.649.85 39,79866433 -80,71078211 6,814.74 10,600.00 89.00 150.00 -4,206.72 679.36 14,453,464.95 1,721,699.84 39.79842609 -80.71060512 10,700.00 89.00 150 00 6 816 49 -4 293 31 729.35 14,453,378,36 1.721.749.84 39,79818785 -80.71042813 10,800.00 89.00 150.00 6.818.23 -4.379.90 779.34 14,453,291.77 1,721,799.83 39.79794961 -80.71025114 10,900.00 89.00 150.00 6.819.98 -4,466.49 829 34 14,453,205.18 1,721,849.82 39,79771137 -80,71007415 11,000.00 89.00 150.00 6,821.72 -4.553.08 879.33 14,453,118.59 1,721,899.81 39,79747313 -80.70989717 11,100.00 89 00 150.00 6 823 47 -4,639,66 929.32 14 453 032 00 1.721.949.80 39 79723488 -80,70972018 89.00 150.00 6,825.21 -4,726.25 979.31 14,452,945.41 1,721,999.80 39.79699664 -80.70954320 11,200.00 11,300.00 89.00 150.00 6.826.96 -4,812.84 1,029.31 14,452,858.82 1,722,049.79 39,79675840 -80,70936622 11,400.00 89.00 150.00 6,828,70 -4.899.43 1,079,30 14,452,772.23 39,79652016 -80.70918923 1,722,099,78 11,500.00 89.00 150.00 6,830.45 -4,986.02 1,129.29 14,452,685.64 1,722,149.77 39.79628192 -80.70901225 -80,70883527 89.00 150.00 6.832.20 -5.072.61 1,179,28 14 452 599 05 39,79604367 11,600,00 1 722 199 77 11,700.00 89.00 150.00 6.833.94 -5.159.20 1,229.28 14,452,512.46 1,722,249.76 39,79580543 -80,70865830 11,800.00 89.00 150.00 6.835.69 -5.245.791,279.27 14,452,425.87 1,722,299.75 39.79556719 -80.70848132 11,900.00 89.00 150.00 6.837.43 -5,332.38 1,329.26 14,452,339.28 1,722,349.74 39,79532894 -80,70830435 12,000.00 89.00 150.00 6.839.18 -5.418.97 1.379.25 14,452,252.70 1,722,399.74 39,79509070 -80,70812737 12,100.00 89.00 150.00 6,840.92 -5,505.56 1,429.24 14,452,166.11 1,722,449.73 39.79485245 -80.70795040 12,200.00 89.00 150.00 6,842.67 -5,592.15 1,479.24 14,452,079.52 1,722,499.72 39.79461421 -80.70777343 12 300.00 89.00 150.00 6.844.41 -5.678.74 1.529.23 14,451,992,93 1,722,549,71 39,79437596 -80.70759646 12,400.00 89.00 150.00 6,846.16 -5,765.33 1,579.22 14,451,906.34 39.79413772 -80.70741949 1,722,599.71 -80.70724252 12,500.00 89.00 150.00 6.847.90 -5.851.92 1.629.21 14,451,819,75 1.722.649.70 39,79389947 6,849.65 1,679.21 39.79366123 -80.70706555 12,600,00 89.00 150.00 -5.938.50 14.451.733.16 1.722.699.69 1,729,20 -80,70688859 12,700,00 89.00 150.00 6.851.39 -6.025.0914,451,646.57 1,722,749.68 39,79342298 12,800.00 89.00 150.00 6.853.14 -6.111.68 1.779.19 14,451,559,98 1,722,799.68 39,79318474 -80,70671162 12,900.00 89.00 150.00 6.854.88 -6.198.271.829,18 14.451.473.39 1,722,849,67 39,79294649 -80,70653466 89.00 150.00 6,856.63 -6,284.86 1,879.18 14,451,386.80 39.79270824 -80,70635770 13,000,00 1,722,899,66 13,100.00 89.00 150.00 6,858.37 -6,371.45 1,929.17 14,451,300.21 1,722,949.65 39.79247000 -80,70618074 1 979 16 39,79223175 -80.70600378 89.00 150.00 6 860 12 -6 458.04 14.451.213.62 1 722 999 64 13 200.00 2,029.15 39.79199350 -80.70582682 13,300.00 89.00 150.00 6,861.86 -6,544.63 14,451,127.03 1,723,049.64 14,451,040.44 -80.70564986 2 079.15 1,723,099,63 39,79175525 13,400.00 89.00 150.00 6 863 61 -6.631.22 13,500.00 89.00 150.00 6.865.35 -6.717.81 2,129.14 14,450,953,85 1.723.149.62 39.79151701 -80.70547291 -80.70529595 2,179,13 6.867.10 14.450.867.27 39.79127876 13,600.00 89.00 150.00 -6.804.401,723,199.61 13,700.00 89.00 150.00 6,868.85 -6.890.99 2,229.12 14,450,780.68 1,723,249.61 39.79104051 -80.70511900 2 279 12 39 79080226 -80.70494205 13.800.00 89.00 150.00 6 870 59 -6 977 58 14 450 694 09 1 723 299 60 13,900.00 89.00 150.00 6.872.34 -7.064.17 2,329.11 14,450,607.50 1,723,349.59 39.79056401 -80.70476509 -80.70458815 14,000.00 89.00 150.00 6.874.08 -7.150.762.379.10 14,450,520,91 1,723,399.58 39 79032576

COMPASS 5000.1 Build 81B

39.79008751

39.78984926

39.78961101

39,78937276

39.78913451

39.78889626

39.78865801

39.78841976

39.78818150

-80.70441120

-80.70423425

-80.70405730

-80,70388036

-80,70370341

-80.70352647

-80.70334953

-80,70317259

-80.70299565

14,100.00

14,200.00

14.300.00

14,400.00

14.500.00

14,600.00 14,700.00

14,800.00

89.00

89.00

89.00

89.00

89.00

89.00

89.00

89.00

89.00

150.00

150.00

150.00

150.00

150.00

150.00

150.00

150.00

150.00

6,875.83

6,877.57

6,879.32

6,881.06

6,882.81

6,884.55

6,886.30

6,888.04

6,889.79

-7,237.35

-7,323.93

-7,410.52

-7,497.11

-7,583.70

-7.670.29

-7.756.88

-7,843.47

-7,930.06

2,429.09

2,479.08

2,529.08

2,579.07

2,629.06

2,679.05

2,729.05

2,779.04

2,829.03

14,450,434,32

14,450,347.73

14,450,261.14

14,450,174.55

14,450,087.96

14,450,001.37

14,449,914,78

14,449,828.19

14,449,741.60

1,723,449.58

1,723,499.57

1,723,549.56

1,723,599.55

1,723,649.55

1,723,699.54

1.723.749.53

1,723,799.52

1,723,849.52





### Planning Report - Geographic

Database:	DB Jul2216dt	Local Co-ordinate Reference:	Well Heaven Hill 2-5 HM (slot G)
Company:	Tug Hill Operating LLC	TVD Reference:	RKB=1331+28 @ 1359.00usft
Project:	Marshall County, West Virginia	MD Reference:	RKB=1331+28 @ 1359.00usft
Site:	Heaven Hill	North Reference:	Grid
Well:	Heaven Hill 2-5 HM (slot G)	Survey Calculation Method:	Minimum Curvature
Wellbore:	Original Hole		
Design:	rev8		

### Planned Survey

Measured Depth (usft)	Inclination (°)	Azimuth (°)	Vertical Depth (usft)	+N/-S (usft)	+E/-W (usft)	Map Northing (usft)	Map Easting (usft)	Latitude	Longitude
15,000.00	89.00	150.00	6,891.53	-8,016.65	2,879.02	14,449,655.01	1,723,899.51	39.78794325	-80.7028187
15,084.05	89.00	150.00	6,893.00	-8,089.43	2,921.04	14,449,582.24	1,723,941.53	39.78774300	-80.7026700
PBHL/TD									

#### Design Targets **Target Name** - hit/miss target Dip Angle Dip Dir. TVD +N/-S +E/-W Northing Easting - Shape (usft) (usft) (°) (°) (usft) (usft) (usft) Latitude Longitude 14,456,717.90 39.80737600 0.00 6,749.00 -1,198.43 -80.71725400 Heaven Hill 2-5 LP r8 0.00 -953.76 1,719,822.05 - plan misses target center by 185.95usft at 6925.07usft MD (6616.84 TVD, -1030.89 N, -1092.77 E) - Point Heaven Hill 2-5 PBHL r8 0.00 0.00 6,893.00 -8,089.43 2,921.04 14,449,582.24 1,723,941.53 39.78774300 -80.70267000 plan hits target center Point

asing Points						
	Measured Depth (usft)	Vertical Depth (usft)		Name	Casing Diameter (")	Hole Diameter (")
	1,100.00	1,100.00	13 3/8" Casing @ 1100 TD		13-3/8	17-1/2
	2,805.33	2,800.00	9 5/8" Casing @ 2800 TVD		9-5/8	12-1/4

### Plan Annotations

Measured	Vertical	Local Coor	dinates	
Depth (usft)	Depth (usft)	+N/-S (usft)	+E/-W (usft)	Comment
1,200.00	1,200.00	0.00	0.00	KOP Begin 2°/100' build
1,450.00	1,449.68	3.73	-10.24	Begin 2°/100' turn
1,691.29	1,690.20	0.88	-28.45	Begin 5.00° tangent section
3,206.86	3,200.00	-80.02	-132.86	Begin 6°/100' build
3,486.14	3,470.73	-119.46	-183.76	Begin 21.76° tangent
6,479.17	6,250.55	-798.93	-1,060.75	Begin 10°/100' build/turn
7,341.15	6,757.87	-1,384.90	-949.82	Begin 89.00° lateral section
15,084.05	6,893.00	-8.089.43	2,921.04	PBHL/TD



# Well Site Safety Plan Tug Hill Operating, LLC

Well Name: Heaven Hill Unit 2-5HM Pad Location: Heaven Hill Unit 2 Marshall County, West Virginia

> UTM (meters), NAD83, Zone 17: NORTHING -4,406,707.1 EASTING -524,568.1

> > March 2017

### 4705101884

Operator's Well No. Heaven Hill Unit 2-5HM

### Area of Review

### Sources of information to Support 35CSR8 - 5.11: 9.3 et seq.

Description of process to identify potential pathways for well communication during hydraulic fracturing activities.

Data Sources Reviewed:

1. IHS Well Data service: Public nationwide data service that pulls directly from State agency Oil and Gas databases

2. Farm Maps

3. Topo Maps: Recent and older (contact WVGES)

4. Check with DPS

Contacted Devin Ducoeur 724-705-0444, <u>dducoeur@dpslandservices.com</u> DPS GIS (12/19/2016) to have him make maps of the wellbores with his information. DPS utilizes WVGES maps for their mapping seems it as the best publicly available. See attached map he provided.

Request maps for:

1. Wellbore with IHS All Wells Layer

2. Map with Farm lines overlain and any well spots identified on Farm Maps

3. More recent (1970s vintage) topos and older topos

Discussion with Phil Dinterman WVGES GIS Department (7/15/2016)

- WVGES has plotted every well spot they have access to and are aware of with that contains a coordinate. 30000, 70000, and 90000 series wells are available via the WVGES online map. Some locations aren't great due to vintage and manipulation of maps through time
- 30000 series any well drilled prior to 1929 APIs were not assigned to original wells
- 70000 series Well spots pulled from old Farm line maps that the WVGES has access to
- 90000 series Any sources that the WVGES has access that shows a well spot but has no
  additional supporting information. DEP does not have 90000 series on their maps.
- There can be duplication between wells in the 3 series
- Phil indicated that other Operators are providing a screenshot of the WVGES map with their planned well and using that for permits

Page 1 of 3

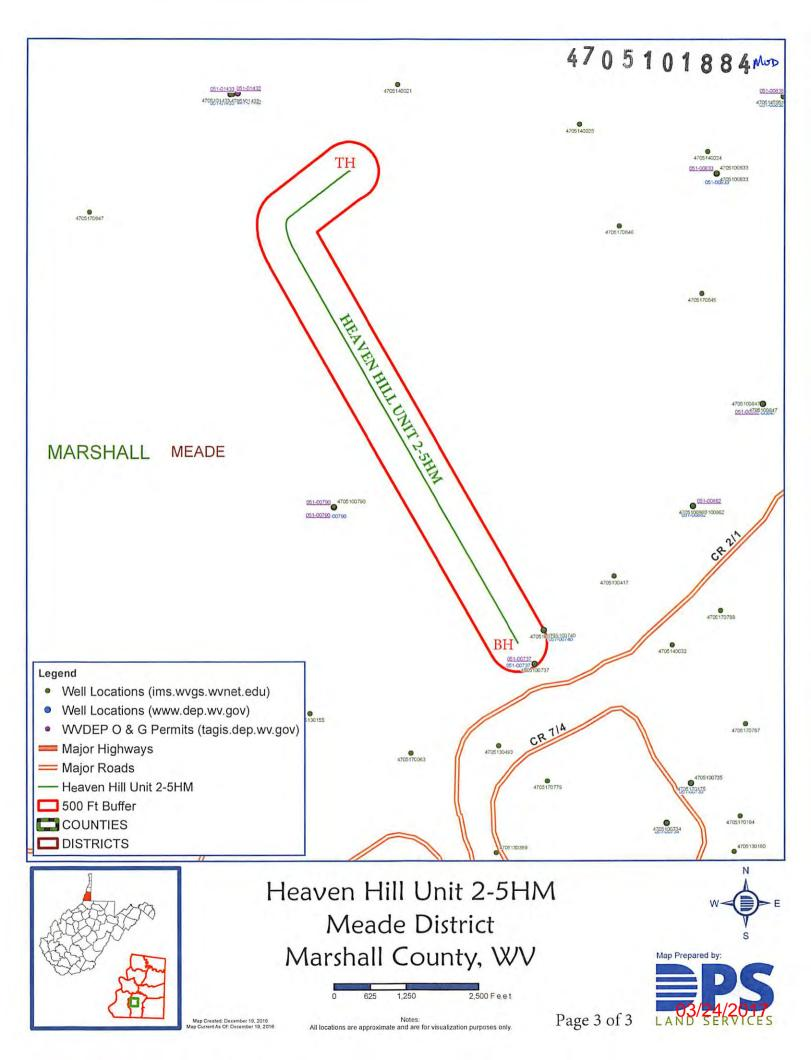
## 4705101884 Morb

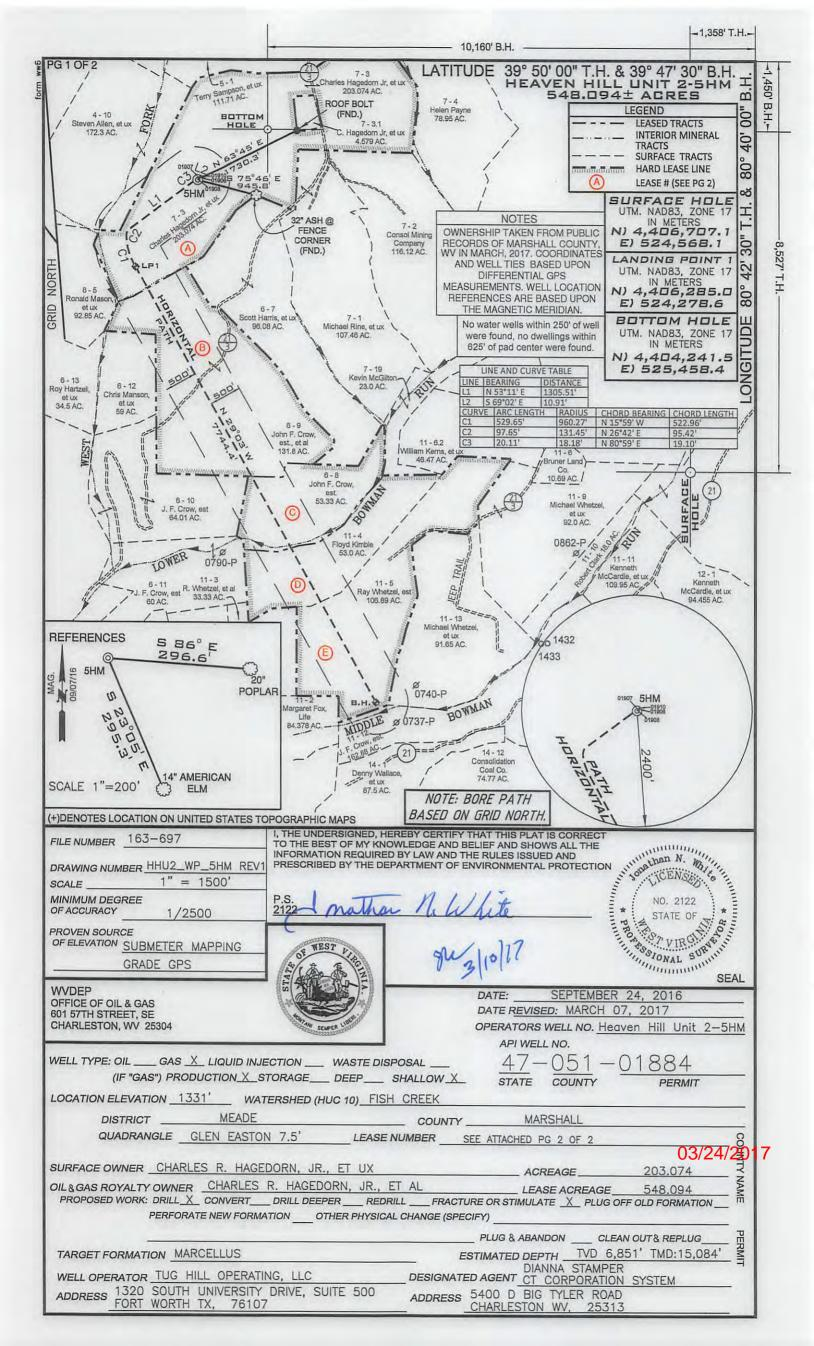
### Permit well - Heaven Hill Unit 2-5HM

Wells within 500' Buffer

Note: Well spots depicted on Area of Review map (page 3) are derived from State held coordinates. The spots may differ from those depicted on the Well Plat because the Plat locations represent actual field surveyed locations. Please refer to the Plat for surveyed well spots

API Number	Operator Name	Total Donth	Perforated	Producing zones not	Is this well "known or reasonably expected to penetrate a depth that could be within the range of Fracture propagation"? 1000' is max limit I would assign to wells that might be within in range of fracture propagation	Commonte
API Number	Operator Name	Total Depth	Fms	perforated	range of fracture propagation Unknown but unlikely,	Comments
4705100740	McElroy Coal Co	2780	Unknown	Unknown	Appears to be an old, shallow well.	Old well, records are incomplete. Plugged in 1993
4705100737	McElroy Coal Co	Unknown	Unknown	Unknown	Unknown but unlikely, Appears to be an old, shallow well.	Old well, records are incomplete. Plugged in 1992
"Pipeline" WV Geological & Ec Location Information	Enter Permit #:	Reset	I Loca I Own I Pay/	er/Completion 🗹 Stretigraphy Show/Water 🗹 Logs	Prugging     Service     Service	
There is no Botto	m Hole Location data		smeron 39.7684	09 -80.70067 525612.3 440431	10	
Owner Informatio API CMP_I 4705100740 11/15/ 4705100740 1/4/	n: DT SUFFIX STATU: 1994 Original Loc Complet 1993 Plugging Complet	s SURFACE_OW	NER WELL	NUM CO_NUM LEASE LEASE	LINUM MINERAL OWN OPERATOR AT Manufacturers Li McElroy Coal Co	COMPLETION PROP_VD PROP_TRG
	mation: DT SPUD_DT ELEV D 1904 10/13/1904 1113 5 1993 12/28/1992 1112 G			DEEPEST_FMT INITIAL_CLAS		CMP MTHD TVD TMD NEW FTG G
4705100740 1/4/ There is no Pay o		round Level		Unclassified	unclassified Dry unknown not available unknown	unknown
And the second second second	uction Gas data for this			ave reported NGL under O		
and the second se			and the second se	have reported NGL under		
And the second second second second	graphy data for this we					
Plugging Informat API PLG 0 4705100740 1/4/19	ine (E-Log) data for thi	is well				
the second se	ble data for this well					
WV Geological & Eco		and the second sec			Well: County = 51 Permit = 0	00737
Location Informatio	on: View Map			and the second se	tion. County off chine	
API COUNT 4705100737 Marshell	V DEDMIT TAY DISTRICT	QUAD_75 QUAD_1 Glen Easton Cameron	5 LAT_DD LON 39.786814 -80.7	DD UTME UTMN 01433 525564.7 4404138.8		
	Hole Location data for t	his well				
Owner Information API CMP_D 4705100737 7/23/199 4705100737 -/-/-	T SUFFIX STATUS	SURFACE_OWNER	WELL_NUM CO_N M27-() 568/N	568)	AL_OWN OPERATOR_AT_COMPLETION PI McElroy Coal Company McElroy Coal Company	ROP_VD PROP_TRGT_FM TFM_EST_PR
Completion Inform API CMP_D1 4705100737 7/23/199 4705100737 -/-/-	ation: SPUD_DT ELEV DATUM 2 6/26/1992 1048 Ground -I-I-	FIELD DEEPE	ST_FM DEEPEST	FMT INITIAL_CLASS FINAL_CL/ unclassified unclassified	ASS TYPE RIG CMP_MTHD TVD not available unknown unknown not available unknown unknown	TMD NEW_FTG G_BEF G_AFT O_BEF
There is no Pay da	ta for this well					
	tion Gas data for this we		m may being se	noted NGL under Oil		
E Contraction of the second	tion Oil data for this well tion NGL data for this we					
	raphy data for this well					
There is no Wirelin	e (E-Log) data for this w	eli				
Plugging Information	DEPTH_PBT					
There is no Sample						
so as to identify and which the permittee active, plugged, aba of the surface locati hundred feet (500') potential of uninten reasonably expectec propagation. The de	iew The permittee shall l evaluate potential condui shall provide to the Offic indoned, and undocument on of the well that is the s radius of the lateral sectic ded fracture propagation. I to penetrate a depth that stail shall include at a mim (s) and producing zones	its for unintended f e with the applicati ted wells within a 3 ubject of the new a on of the wellbore s The report shall de could be within the imum the API num	racture propagati ion for well work five hundred feet pplication and w hall be considere tail those wells the range of the frace	on, a report of . All existing (500') radius ithin a five d for the uat are known of ture		Page 2 of 3





1013505       A       9-73       RALPH E. WELLMAN       686       412         1013506       A       9-73       CHARLES R HAGEDORN JR.       816       423         1013608       A       9-73       CHARLES R HAGEDORN JR.       816       423         10147051073.1       A       9-73       TREIEMERY ICE TURY. TRENERY INC.       898       513         10147051073.1       B       9-69       FLANREY ICE TURY. TRENERY INC.       718       326         101475510       B       9-69       FLANREY INC.       718       326         1015511       B       9-69       FLANREY INC.       718       336         1015512       B       9-69       FLANRE PHELYS FT VIR.       718       336         1015512       B       9-69       FLANRE KIELCZEWSKI       718       344         1015512       B       9-69       FLANRE KIELCZEWSKI       718       345         1015512       B       9-69       TIMOTHY CROW       726       582         1015512       B       9-69       TIMOTHY CROW       726       582         1015512       B       9-69       TIMOTHY CROW       718       326         1015512       B	Lease	<u>No. T</u>	ag	Parcel	Oil & Gas Royalty Owner	Deed Book	Deed Page	•
10*195608         A         9-73         CHAPLES R HARGEORN J.C.         816         423           10*77951073.1         A         9-73         PATRIOT RESTORATIONS LLC         808         618           10*77951073.1         A         9-73         PATRIOT RESTORATIONS LLC         678         330           10*15510         B         9-64         ELAINE PHEPS ET VIR         718         326           10*15511         B         9-69         FRANCES COFFEY         718         328           10*15512         B         9-69         FRANCES COFFEY         718         336           10*15513         B         9-69         LPAUL CROW         716         336           10*15513         B         9-69         IAWI CROW         718         347           10*15513         B         9-69         IAMINE R GARY GELLORW         718         347           10*15513         B         9-69         IAMINE R GARY GELLORW         726         582           10*47051.123.1         B         9-69         ILOYO GEARER         865         389           10*15513         B         9-69         ILOYO GEARER         718         326           10*15511         C         9-64 </td <td></td> <td></td> <td>Α</td> <td></td> <td></td> <td>686</td> <td>412</td> <td></td>			Α			686	412	
10*47051.073.1         A         9-7.3         VENANGO 21ST CENTURY ENERGY INC.         888         618           10*47051.073.2         A         9-7.3         TRIENERGY HOLDINGS, LLC.         908         541.           10*47051.073.2         A         9-7.3         TRIENERGY HOLDINGS, LLC.         808         541.           10*1551.3         B         9-6-9         ELAINE PHELPS ET VIR.         718         326.           10*1551.3         B         9-6-9         FRANCES COFFEY         718         326.           10*1551.3         B         9-6-9         LPALL OROW         716         336.           10*1551.6         B         9-6-9         DESIRE L CROW         718.         334.           10*1551.8         B         9-6-9         IONN CROW         726.         580.           10*1551.8         B         9-6-9         IONN CROW         726.         582.           10*1551.8         B         9-6-9         HOLLDAY         718.         347.           10*1551.8         B         9-6-9         HOLLDAY         718.         326.           10*1552.0         B         9-6-9         HOLLDAY         718.         326.           10*1551.5         C							281	
10*47051.073.2         A         9-7.3         PATRIOT RESTORATIONS LLC         90.6         541           10*47051.073.2         A         9-7.3         TURINERGY HOLDINGS, LLC         878         330           10*1551         B         9-6-9         ELAINE PRILPS ET VIR         718         326           10*1551         B         9-6-9         FRANCES COFFEY         718         326           10*1551         B         9-6-9         LFAUL CROW         718         334           10*15515         B         9-6-9         LFAUL CROW         718         334           10*15516         B         9-6-9         DLANK GELLINER & GANY GELINER         718         344           10*15517         B         9-6-9         DLANK GELLINER & GANY GELINER         718         347           10*15518         B         9-6-9         LLOND AVAID ACQUELINE         718         347           10*15519         B         9-6-9         LLOND AVAID ACQUELINE         718         347           10*15510         C         9-6-8         TIMOTHY CROW         726         582           10*15511         C         9-6-8         LANNE P HOLLDAY AND JACQUELINE         718         326           10*155								
10*47051.073.3         A         9-7.3         TRIENERGY HCLIMES, LLC         678         330           10*1551.0         B         9-6.9         ELAINE PHELPS IT VIN         718         326           10*1551.1         B         9-6.9         DAVID E GROW         718         326           10*1551.3         B         9-6.9         LPAUC ROW         718         330           10*1551.3         B         9-6.9         DESME CROW         718         334           10*1551.3         B         9-6.9         DESME CROW         718         334           10*1551.8         B         9-6.9         DESME CROW         718         347           10*1551.8         B         9-6.9         IAMES P HOLIDAY AND JACQUELINE         718         347           10*1551.8         B         9-6.9         IAMES P HOLIDAY AND JACQUELINE         718         326           10*1551.3         B         9-6.9         IAMES P HOLIDAY AND JACQUELINE         718         326           10*1551.3         C         9-6.4         PAUL CROW         718         326           10*1551.3         C         9-6.4         FAMARES COFFY         718         326           10*1551.5         C								
10*15510         B         9-6-9         ELAINE PHELPS ET VIR         71.8         326           10*15511         B         9-6-9         FRANCES COFFEY         71.8         328           10*15512         B         9-6-9         FRANCES COFFEY         71.8         336           10*15513         B         9-6-9         LPAUL CROW         71.6         336           10*15513         B         9-6-9         LPAUL CROW         71.8         334           10*15513         B         9-6-9         IDANUE GELINER & GAN' GELINER         71.8         345           10*15513         B         9-6-9         IDANUE OROW         72.6         582           10*15513         B         9-6-9         ILMOVD G BAKER         71.8         347           10*15513         B         9-6-9         ILMOVD G BAKER         71.8         326           10*1521         C         9-6-8         DAVID E CROW         71.8         326           10*15513         C         9-6-8         DAVID E CROW         71.8         326           10*15512         C         9-6-8         DAVID E CROW         71.8         336           10*15512         C         9-6-8         DAVID A								
10*15511         8         9-6-9         PRANCES COFFY         718         376           10*15512         8         9-6-9         RRANCES COFFY         718         330           10*15513         8         9-6-9         LFAUL CROW         718         336           10*15515         8         9-6-9         DESME CROW         718         334           10*15515         8         9-6-9         DOSE MARE KIELCROW         718         344           10*15513         8         9-6-9         DONNE GELINER & GARY GELINER         718         347           10*15513         8         9-6-9         JONN CROW         726         582           10*15513         8         9-6-9         TIMOTHY CROW         726         582           10*47051.123.1         8         9-6-9         HOLIDAY         718         326           10*47051.123.2         8         9-6-9         HOLIDAY         718         326           10*45513         C         9-6-8         FRANCES COFFY         718         336           10*15514         C         9-6-8         DAVID E CROW         718         336           10*15515         C         9-6-8         DAVID E CROW         <			-					
10*15512       B       9-6-9       FRANCES COFFEY       718       328         10*15513       B       9-6-9       LAY KEYS       718       330         10*15514       B       9-6-9       LPAUL CROW       716       336         10*15515       B       9-6-9       DESIRE L CROW       718       334         10*15518       B       9-6-9       DIANNE GELINER & GARY GELINER       718       345         10*15518       B       9-6-9       JAMES P HOLIDAY AND JACQUELINE       718       347         10*15518       B       9-6-9       TIMOTHY CROW       726       582         10*47051.122.1       B       9-6-9       TIMOTHY CROW       726       582         10*47051.123.2       B       9-6-9       TIMOTHY CROW       718       326         10*15510       C       9-6-8       ELAINE PHEIPS ET VIR       718       326         10*15513       C       9-6-8       DESINE L CROW       718       336         10*15514       C       9-6-8       DESINE L CROW       718       334         10*15515       C       9-6-8       DESINE L CROW       718       334         10*15516       C       9-6-8 <td></td> <td></td> <td></td> <td></td> <td></td> <td></td> <td></td> <td></td>								
10*15513       B       9-6-9       KAY KEYES       718       330         10*15514       B       9-6-9       LFAUL (ROW       716       336         10*15515       B       9-6-9       DESIRE L (ROW       718       334         10*15516       B       9-6-9       DIANNE GELIRER & GAY GELINER       718       334         10*15518       B       9-6-9       DIANNE GELINER & GAY GELINER       718       347         10*15518       B       9-6-9       LICOVO       726       580         10*15510       B       9-6-9       LICOVO G BAKER       865       389         10*15513       C       9-6-8       ENNET MODI JAND JACQUELINE       873       143         10*15513       C       9-6-8       ENAMES ET VIR       718       326         10*15513       C       9-6-8       RANCES COFFY       718       336         10*15513       C       9-6-8       LPAUL CROW       718       334         10*15513       C       9-6-8       LPAUL CROW       718       334         10*15513       C       9-6-8       LPAUL CROW       718       334         10*15515       C       9-6-8       LOROW <td></td> <td></td> <td>_</td> <td></td> <td></td> <td></td> <td></td> <td></td>			_					
10*15514         B         9-6-9         L PAUL CROW         716         336           10*15515         B         9-6-9         DESIRE L CROW         718         334           10*15516         B         9-6-9         DASINE CROW         718         334           10*15517         B         9-6-9         DANNE GELINER & GARY GELINER         718         345           10*15518         B         9-6-9         JAMES P HOLLDAY AND JACQUELINE         718         347           10*15520         B         9-6-9         ILOYD G BAKER         865         389           10*15510         C         9-6-8         DAVID CROW         726         582           10*15511         C         9-6-8         DAVID CROW         718         326           10*15512         C         9-6-8         DAVID CROW         718         336           10*15513         C         9-6-8         DESIRE L CROW         718         334           10*15514         C         9-6-8         DESIRE L CROW         718         334           10*15515         C         9-6-8         IAMES P HOLLDAY         718         345           10*15515         C         9-6-8         IAVIDAY AND JA			_					
10*15515         B         9-6-9         DESIRE L CROW         718         334           10*15516         B         9-6-9         DANNE GEULNER & GARY GELLNER         718         334           10*15517         B         9-6-9         JAMES P HOLIDAY AND JACQUELINE         718         347           10*15518         B         9-6-9         JOHIN CROW         726         580           10*15519         B         9-6-9         IIONO CROW         726         582           10*15510         C         9-6-9         IIONO CROW         726         582           10*47051.122.1         B         9-6-9         IIONO CROW         718         326           10*15510         C         9-6-8         ELNIN FRLIPS TVIR         718         326           10*15511         C         9-6-8         DAVID E CROW         718         336           10*15512         C         9-6-8         DAVID E CROW         718         334           10*15512         C         9-6-8         DAVID E CROW         718         334           10*15512         C         9-6-8         IAMEN FILICROW         718         345           10*15512         C         9-6-8         IAMEN F			_					
10*15516         B         9-6-9         ROSE MARIE KIELGCZEWSKI         718         334           10*15517         B         9-6-9         DIANNE CELLNER & GARY GELINER         718         345           10*15518         B         9-6-9         JAMES P HOLLIDAY         718         347           10*15520         B         9-6-9         TIMOTIM CROW         726         582           10*15520         B         9-6-9         TIMOTIM CROW         726         582           10*17051.123.2         B         9-6-9         TIMOTIM CROW         726         582           10*47051.123.2         B         9-6-9         TIMOTIM CROW         718         326           10*15510         C         9-6-8         ELAINE PHELPS ET VIR         718         326           10*15511         C         9-6-8         DAVID E CROW         718         336           10*15513         C         9-6-8         DAVID E CROW         718         336           10*15513         C         9-6-8         DESIRE L CROW         718         334           10*15513         C         9-6-8         IDAVID E CROW         726         580           10*15515         C         9-6-8			_					
10*15517         B         9-6-9         JANNE GELINER & GARY GELINER         71.8         345           10*15518         B         9-6-9         JANNE GELINER & GARY GELINER         71.8         347           10*15510         B         9-6-9         JOHN CROW         726         582           10*15520         B         9-6-9         TIMOTHY CROW         726         582           10*15520         B         9-6-9         JANES P HOLIDAY AND JACQUELINE         865         389           10*15511         C         9-6-8         ELAINE PHELPS ET VIR         718         326           10*15512         C         9-6-8         LOYD G BAKER         718         336           10*15513         C         9-6-8         LAVUE CROW         718         334           10*15514         C         9-6-8         LAVUE GURAW GELINER & GARY GELINER         718         334           10*15515         C         9-6-8         LAVE GURAW GELINER & GARY GELINER         718         345           10*15515         C         9-6-8         JANE GURAW GELINER & GARY GELINER         718         347           10*15520         C         9-6-8         JOHN CROW         726         580 <td< td=""><td></td><td></td><td></td><td></td><td></td><td></td><td></td><td></td></td<>								
Image: Second								
10*15518         8         9-6-3         HOLLDAY         718         347           10*15520         8         9-6-4         JOHN CROW         726         580           10*15520         8         9-6-9         TLIMOTHY CROW         726         582           10*47051.123.1         8         9-6-9         LLOYD 6 BAKER         865         389           10*15520         C         9-6-8         ELAINE PHELPS ET VIR         718         326           10*15511         C         9-6-8         DAVID E CROW         718         336           10*15513         C         9-6-8         FRANCES COFFEY         718         336           10*15514         C         9-6-8         DESIRE L CROW         718         334           10*15515         C         9-6-8         DESIRE L CROW         718         347           10*15516         C         9-6-8         DANNE GILINER & GARY GELLNER & CARDY         718         347           10*15520         C         9-6-8         JOHN CROW         726         582           10*15520         C         9-6-8         JOHN CROW         726         582           10*15520         C         9-6-8         JOHN CROW	10 1001/		-	505		/10		
10*15519         B         9-6-9         JOHN CROW         726         580           10*15520         B         9-6-9         TIMOTHY CROW         726         582           10*47051.123.2         B         9-6-9         LUCYO G BAKER         865         389           10*47051.123.2         B         9-6-9         HOLIDAY         873         143           10*15510         C         9-6-8         ELAINE PHEIPS ET VIR         718         326           10*15511         C         9-6-8         DAVID E CROW         718         336           10*15512         C         9-6-8         LPAUL CROW         718         334           10*15513         C         9-6-8         ROSE MARIE KIELGCZEWSKI         718         345           10*15513         C         9-6-8         JOHNNE GELLVER         718         347           10*15514         C         9-6-8         JOHNNE GELLVER         718         347           10*15512         C         9-6-8         JOHNNE GELLVER         718         347           10*15520         C         9-6-8         JOHN CROW         726         580           10*15520         C         9-6-8         JOLNDAY AND JACQUELUEN	10*15518		B	9-6-9		718	347	
10*15520         B         9-6-9         TIMOTHY CROW         726         582           10*47051.123.1         B         9-6-9         LLOYD G BAKER         865         389           10*47051.123.2         B         9-6-9         LOUDAY AND JACQUELINE         873         143           10*15510         C         9-6-8         ELAINE PHELPS ET VIR         718         326           10*15511         C         9-6-8         DAVID E CROW         718         336           10*15513         C         9-6-8         LAVID E CROW         718         336           10*15513         C         9-6-8         DESIRE L CROW         718         334           10*15516         C         9-6-8         DIANE GELINER & GARY GELINER         718         345           10*15513         C         9-6-8         DIANNE GELINER & GARY GELINER         718         347           10*15513         C         9-6-8         JOHN CROW         726         580           10*15520         C         9-6-8         TIMOTHY CROW         726         582           10*15520         C         9-6-8         ANIN MADISON         782         114           10*15522         C         9-6-8 <td></td> <td></td> <td>B</td> <td>9-6-9</td> <td></td> <td>726</td> <td>590</td> <td></td>			B	9-6-9		726	590	
10*47051.123.1         B         9-6-9         LLOYD G BAKER         265         389           10*47051.123.2         B         9-6-9         JAMES P HOLLIDAY AND JACQUELINE HOLLDAY         873         143           10*15510         C         9-6-8         ELAINE PHELPS ET VIR         718         326           10*15511         C         9-6-8         FRANCES COFFEY         718         326           10*15513         C         9-6-8         KAY KEYES         718         336           10*15515         C         9-6-8         ROSE MARIE KIEGCZEWSKI         718         334           10*15516         C         9-6-8         JOHNNE GELINER & GARY GELINER         718         345           10*15517         C         9-6-8         JOHNNE GELINER & GARY GELINER         718         345           10*15518         C         9-6-8         JOHNN CROW         726         582           10*15520         C         9-6-8         JOHNC ROW         726         582           10*15520         C         9-6-8         JOYCE HOPE JARMON         782         348           10*15520         C         9-6-8         JOANN INTLECHT REGOVES         783         114           10*15520			_					
10*47051.123.2         B         9-6-9         JAMES P HOLIDAY AND JACQUELINE HULIDAY         873         143           10*15510         C         9-6-8         ELAINE PHELPS ET VIR         718         326           10*15511         C         9-6-8         ELAINE PHELPS ET VIR         718         326           10*15513         C         9-6-8         FRANCES COFFEY         718         336           10*15513         C         9-6-8         RAY KEYES         718         336           10*15514         C         9-6-8         ROE MARE KIEGCZEWSKI         718         334           10*15515         C         9-6-8         DIANNE GELINER & GARY GELLNER         718         345           10*15516         C         9-6-8         DIANNE GELINER & GARY GELLNER         718         3447           10*15517         C         9-6-8         JOHN CROW         726         580           10*15520         C         9-6-8         JOHN CROW         726         580           10*15520         C         9-6-8         JOYCE HOPE JARMON         782         343           10*15530         C         9-6-8         JOHN LIDAY         782         119           10*15532         C<			-					
10*47051.123.2         b         9-5-3         HOLLIDAY         873         143           10*15510         C         9-6-8         ELAINE PHELPS ET VIR         71.8         326           10*15511         C         9-6-8         FRANCES COFFEY         71.8         328           10*15512         C         9-6-8         KAY KEYES         71.8         336           10*15514         C         9-6-8         LPAUL CROW         71.8         336           10*15514         C         9-6-8         DESIRE L CROW         71.8         334           10*15514         C         9-6-8         DESIRE L CROW         71.8         345           10*15515         C         9-6-8         DAMES P HOLLIDAY         71.8         345           10*15519         C         9-6-8         JOHN CROW         726         582           10*15520         C         9-6-8         TIMOTHY CROW         726         582           10*15520         C         9-6-8         CYNTHIA GAY BURNS         782         114           10*15520         C         9-6-8         ANN MADISON         782         341           10*15530         C         9-6-8         ALTA BELL KAY			_				202	
10*15510         C         9-6-8         ELAINE PHELPS ET VIR         71.8         326           10*15511         C         9-6-8         DAVID E CROW         71.8         376           10*15512         C         9-6-8         FRANCES COFFEY         71.8         336           10*15513         C         9-6-8         LPAUL CROW         71.8         336           10*15515         C         9-6-8         DESIRE L CROW         71.8         334           10*15515         C         9-6-8         DESIRE L CROW         71.8         334           10*15516         C         9-6-8         DIAINE GELINER & GARY GELINER         71.8         345           10*15517         C         9-6-8         JOHIN CROW         726         580           10*15520         C         9-6-8         JOHN CROW         726         582           10*15520         C         9-6-8         JOYC ANLERN CRADOCK         782         329           10*15521         C         9-6-8         FLOY CARLEEN CRADOCK         782         346           10*15522         C         9-6-8         ANN MADISON         783         141           10*15522         C         9-6-8         ALTA	10*47051	123.2	В	9-6-9	-	873	143	
10*15311         C         9-6-8         DAVID E CROW         713         376           10*15512         C         9-6-8         FRANCES COFFEY         718         330           10*15513         C         9-6-8         LPAUL CROW         718         336           10*15514         C         9-6-8         LPAUL CROW         718         334           10*15515         C         9-6-8         DESIRE L CROW         718         334           10*15516         C         9-6-8         DANNE GELINER & GARY GELINER         718         344           10*15517         C         9-6-8         JOHN CROW         726         580           10*15519         C         9-6-8         IAMNE OROW         726         582           10*15520         C         9-6-8         TIMOTHY CROW         726         582           10*15520         C         9-6-8         FLOY CARLEEN CRADDOCK         782         348           10*15520         C         9-6-8         FLOY CARLEEN CRADDOCK         782         342           10*15530         C         9-6-8         ANN MADISON         783         176           10*15531         C         9-6-8         ALURA L MORGAN			с	9-6-8		718	326	
10*15512         C         9-6-8         FRANCES COFFEY         7.18         328           10*15513         C         9-6-8         LPAUL CROW         718         336           10*15515         C         9-6-8         LPAUL CROW         718         336           10*15515         C         9-6-8         ROSE MARIE KIELGCZEWSKI         718         334           10*15517         C         9-6-8         ROSE MARIE KIELGCZEWSKI         718         345           10*15516         C         9-6-8         DIANNE GELLNER & GARY GELLNER         718         347           10*15510         C         9-6-8         JOHN CROW         726         580           10*15520         C         9-6-8         JOYC ROW         726         582           10*15520         C         9-6-8         JOYC ARLEEN CRADDOCK         782         348           10*15520         C         9-6-8         FLOYDEN E GROVES         783         141           10*15531         C         9-6-8         JO ANN LITTLEFIELD         783         141           10*15532         C         9-6-8         ALTA BELL KAY         782         139           10*15533         C         9-6-8         <								
10*15513         C         9-6-8         KAY KEYES         713         330           10*15514         C         9-6-8         L PAUL CROW         718         336           10*15515         C         9-6-8         DESIRE L CROW         718         334           10*15515         C         9-6-8         DESIRE L CROW         718         334           10*15516         C         9-6-8         DANNE GELINER & GARY GELINER         718         345           10*15516         C         9-6-8         IAMES P HOLLIDAY AND JACQUELINE HOLLDAY         718         347           10*15519         C         9-6-8         IOHIN CROW         726         582           10*15520         C         9-6-8         IOYCE HOPE JARMON         782         134           10*15520         C         9-6-8         IOYCE HOPE JARMON         782         348           10*15520         C         9-6-8         FLOY CARLEEN CRADDOCK         783         176           10*15530         C         9-6-8         JOANN LITTLEFIELD         783         141           10*15531         C         9-6-8         ALTA BELL KAY         782         139           10*15532         C         9-6-8<								
10*15514       C       9-6-8       LPAUL CROW       718       336         10*15515       C       9-6-8       DESIRE L CROW       718       334         10*15517       C       9-6-8       ROSE MARIE KIEGCZEWSKI       718       334         10*15517       C       9-6-8       IANNE GELLNER & GARY GELLNER       718       345         10*15518       C       9-6-8       JOHN CROW       726       580         10*15519       C       9-6-8       TIMOTHY CROW       726       582         10*15520       C       9-6-8       TIMOTHY CROW       726       582         10*15520       C       9-6-8       FLOY CARLEN CRADDOCK       782       329         10*15522       C       9-6-8       FLOY CARLEN CRADDOCK       782       348         10*15523       C       9-6-8       ANN MADISON       783       176         10*15531       C       9-6-8       ALTA BELL KAY       782       89         10*15532       C       9-6-8       ALTA BELL KAY       782       19         10*15533       C       9-6-8       JENTE FLEWIS       782       129         10*15533       C       9-6-8       JENET								
10*15515         C         9-6-8         DESIRE L CROW         718         334           10*15517         C         9-6-8         ROSE MARIE KIELGCZEWSKI         718         354           10*15517         C         9-6-8         DIANNE GELLNER & GARY GELLNER         718         345           10*15517         C         9-6-8         DIANNE GELLNER & GARY GELLNER         718         345           10*15520         C         9-6-8         JOHN CROW         726         582           10*15520         C         9-6-8         TIMOTHY CROW         726         582           10*15520         C         9-6-8         LOYCE HOPE JARMON         782         314           10*15520         C         9-6-8         LOYCE HOPE JARMON         782         329           10*15520         C         9-6-8         JOANN LITTLEFIELD         783         141           10*15531         C         9-6-8         ALATA BELL KAY         782         88           10*15532         C         9-6-8         MARIE KAY         782         199           10*15533         C         9-6-8         JAREI MORGAN         782         119           10*15533         C         9-6-8	10*15514							
10*15516         C         9-6-8         ROSE MARIE KIELGCZEWSKI         718         354           10*15517         C         9-6-8         DIANNE GELLNER & GARY GELLNER         718         345           10*15517         C         9-6-8         DIANNE GELLNER & GARY GELLNER         718         345           10*15518         C         9-6-8         JOHN CROW         726         580           10*15520         C         9-6-8         TIMOTHY CROW         726         582           10*15520         C         9-6-8         JOYCE HOPE JARMON         782         329           10*15521         C         9-6-8         FLOY CARLEEN CRADDOCK         782         348           10*15522         C         9-6-8         FLOY CARLEEN CRADDOCK         783         114           10*15530         C         9-6-8         ALTA BELL KAY         782         389           10*15531         C         9-6-8         LAURA L MORGAN         782         109           10*15532         C         9-6-8         MERRIET E LEWIS         782         125           10*15533         C         9-6-8         MERRIET E LEWIS         782         125           10*15533         C			c					
10*15517         C         9-6-8         DIANNE GELLNER & GARY GELLNER         71.8         345           10*15518         C         9-6-8         JAMES P HOLLIDAY AND JACQUELINE HOLLIDAY         71.8         347           10*15519         C         9-6-8         JOHN CROW         72.6         580           10*15520         C         9-6-8         TIMOTHY CROW         72.6         582           10*15520         C         9-6-8         CYNTHIA GAY BURNS         782         114           10*15527         C         9-6-8         JOYCE HOPE JARMON         782         348           10*15528         C         9-6-8         FLOY CARLEEN CRADDOCK         782         348           10*15530         C         9-6-8         JO ANN LITTLEFIELD         783         141           10*15531         C         9-6-8         LAURA L MORGAN         782         119           10*15533         C         9-6-8         LAURA L MORGAN         782         125           10*15533         C         9-6-8         MERIET E LEWIS         782         125           10*15535         C         9-6-8         JAMIE C BOREN         797         331           10*15534         C	10*15516		С					
$10^{+15518}$ C9-6-8JAMES P HOLLIDAY AND JACQUELINE HOLLIDAY718347 $10^{+15519}$ C9-6-8JOHN CROW726580 $10^{+15520}$ C9-6-8TIMOTHY CROW726582 $10^{+15526}$ C9-6-8CYNTHIA GAY BURNS782114 $10^{+15526}$ C9-6-8JOYCE HOPE JARMON782329 $10^{+15528}$ C9-6-8FLOY CARLEEN CRADDOCK782348 $10^{+15520}$ C9-6-8JO ANN LITTLEPIELD783141 $10^{+15530}$ C9-6-8JO ANN LITTLEPIELD783141 $10^{+15531}$ C9-6-8ANN MADISON782109 $10^{+15532}$ C9-6-8LAURA L MORGAN782109 $10^{+15532}$ C9-6-8MERNET E LEWIS782109 $10^{+15532}$ C9-6-8JAFFTE HAMAR792213 $10^{+15532}$ C9-6-8JAMES P HALLOWRY783208 $10^{+15532}$ C9-6-8JAMES E BOREN797331 $10^{+15539}$ C9-6-8WILLIAM K HAVINS800144 $10^{+15549}$ C9-6-8CHARLOTTE PRICKETT783143 $10^{+15549}$ C9-6-8CRAIG STURMAN782135 $10^{+15549}$ C9-6-8JOHN FRANK STURMAN782135 $10^{+15549}$ C9-6-8JAMES P HOLLIDAY873143 $10^{+15549}$ C9-6-8 <td>10*15517</td> <td></td> <td>С</td> <td>9-6-8</td> <td></td> <td></td> <td></td> <td></td>	10*15517		С	9-6-8				
10*15518         C         9-6-8         HOLLIDAY         7.18         347           10*15519         C         9-6-8         JOHN CROW         726         580           10*15520         C         9-6-8         TIMOTHY CROW         726         582           10*15520         C         9-6-8         CYNTHIA GAY BURNS         782         114           10*15527         C         9-6-8         JOYCE HOPE JARMON         782         329           10*15528         C         9-6-8         FLOY CARLEEN CRADDOCK         782         348           10*15520         C         9-6-8         FLOY CARLEEN CRADDOCK         783         141           10*15530         C         9-6-8         FLOYDEN S GROVES         783         619           10*15531         C         9-6-8         LAURA L MORGAN         782         109           10*15532         C         9-6-8         MERNIET E LEWIS         782         125           10*15533         C         9-6-8         JAMIE E BOREN         797         331           10*15533         C         9-6-8         JAMIE E BOREN         797         331           10*15539         C         9-6-8         REBECCA BELL L				0.00				
10*15520         C         9-6-8         TIMOTHY CROW         726         552           10*15526         C         9-6-8         CYNTHIA GAY BURNS         782         114           10*15527         C         9-6-8         JOYCE HOPE JARMON         782         329           10*15528         C         9-6-8         JOYCE HOPE JARMON         782         348           10*15528         C         9-6-8         FLOY CARLEEN CRADDOCK         782         348           10*15520         C         9-6-8         JO ANN LITTLEFIELD         783         141           10*15530         C         9-6-8         ALTA BELL KAY         782         89           10*15533         C         9-6-8         ALURA L MORGAN         782         119           10*15533         C         9-6-8         MURLIAM RIAL DENMAN         782         109           10*15535         C         9-6-8         MERIET E LEWIS         783         208           10*15538         C         9-6-8         CHARLOTTE L LOWRY         783         208           10*15539         C         9-6-8         CHARLOTTE PRICKETT         783         191           10*15540         C         9-6-8	10*15518		C	9-6-8		718	347	
10*15526         C         9-6-8         CYNTHA GAY BURNS         782         114           10*15527         C         9-6-8         JOYCE HOPE JARMON         782         329           10*15528         C         9-6-8         FLOY CARLEEN CRADDOCK         782         348           10*15529         C         9-6-8         FLOY CARLEEN CRADDOCK         782         348           10*15530         C         9-6-8         JO ANN MADISON         783         141           10*15531         C         9-6-8         JO ANN INTICEPIELD         783         619           10*15532         C         9-6-8         ALTA BELL KAY         782         89           10*15533         C         9-6-8         MURA L MORGAN         782         119           10*15535         C         9-6-8         MERTIE L LEWIS         782         125           10*15536         C         9-6-8         JAMIE C BOREN         797         331           10*15537         C         9-6-8         REBECCA BELL LEVESQUE         800         515           10*15538         C         9-6-8         WILLIAM H AVINS         800         144           10*15530         C         9-6-8	10*15519		С	9-6-8	JOHN CROW	726	580	
10*15527         C         9-6-8         JOYCE HOPE JARMON         782         329           10*15528         C         9-6-8         FLOY CARLEEN CRADDOCK         782         348           10*15529         C         9-6-8         ANN MADISON         783         176           10*15530         C         9-6-8         JO ANN IITLEFIELD         783         141           10*15531         C         9-6-8         FLOYDENE S GROVES         783         619           10*15532         C         9-6-8         ALTA BELL KAY         782         89           10*15532         C         9-6-8         HAURA L MORGAN         782         119           10*15533         C         9-6-8         MERNET E LEWIS         782         125           10*15534         C         9-6-8         MERNET E LOWRY         783         203           10*15537         C         9-6-8         CHARLOTTE LOWRY         783         104           10*15537         C         9-6-8         MILIAM K HAVINS         800         144           10*15538         C         9-6-8         REBECCA BELL LEVESQUE         800         515           10*15540         C         9-6-8         CRA	10*15520		С	9-6-8	TIMOTHY CROW		582	
10*15528         C         9-6-8         FLOY CARLEEN CRADDOCK         782         348           10*15529         C         9-6-8         ANN MADISON         783         176           10*15529         C         9-6-8         JO ANN LITTLEFIELD         783         141           10*15531         C         9-6-8         JO ANN LITTLEFIELD         783         141           10*15532         C         9-6-8         ALTA BELL KAY         782         89           10*15532         C         9-6-8         ALTA BELL KAY         782         199           10*15533         C         9-6-8         HAURA L MORGAN         782         119           10*15535         C         9-6-8         MERRIET E LEWIS         782         125           10*15536         C         9-6-8         JEFFIE HAMAR         792         213           10*15537         C         9-6-8         CHARLOTTE L LOWRY         783         208           10*15537         C         9-6-8         CHARLOTTE PRICKETT         783         191           10*15540         C         9-6-8         CHARLOTTE PRICKETT         783         191           10*15550         C         9-6-8         CHAR	10*15526		С	9-6-8	CYNTHIA GAY BURNS	782	114	
10*15528         C         9-6-8         FLOY CARLEEN CRADDOCK         782         348           10*15529         C         9-6-8         ANN MADISON         783         176           10*15530         C         9-6-8         JO ANN LITTLEFIELD         783         141           10*15531         C         9-6-8         FLOYDENE'S GROVES         783         619           10*15532         C         9-6-8         ALTA BELL KAY         782         89           10*15533         C         9-6-8         LAURA L MORGAN         782         119           10*15533         C         9-6-8         MERNIET E LEWIS         782         125           10*15536         C         9-6-8         MERNIET E LEWIS         782         125           10*15537         C         9-6-8         JAFFIE HAMAR         792         213           10*15537         C         9-6-8         MERNIET E LOWRY         783         208           10*15538         C         9-6-8         MERLIAM K HAVINS         800         144           10*15540         C         9-6-8         REBECCA BELL LEVESQUE         800         515           10*15550         C         9-6-8         CRAI	10*15527		С	9-6-8	JOYCE HOPE JARMON	782	329	
10*15530         C         9-6-8         JO ANN LITTLEFIELD         783         141           10*15531         C         9-6-8         FLOYDENE S GROVES         783         619           10*15532         C         9-6-8         ALTA BELL KAY         782         89           10*15533         C         9-6-8         LAURA L MORGAN         782         119           10*15533         C         9-6-8         WILLIAM RIAL DENMAN         782         109           10*15535         C         9-6-8         MERRIET E LEWIS         782         125           10*15536         C         9-6-8         JAMIE C BOREN         797         331           10*15537         C         9-6-8         CHARLOTTE LOWRY         783         208           10*15538         C         9-6-8         JAMIE C BOREN         797         331           10*15539         C         9-6-8         WILLIAM K HAVINS         800         515           10*15540         C         9-6-8         CHARLOTTE PRICKETT         783         191           10*15550         C         9-6-8         CHARLOTTE RICKETT         782         140           10*47051.123.1         C         9-6-8 <t< td=""><td>10*15528</td><td></td><td>С</td><td>9-6-8</td><td>FLOY CARLEEN CRADDOCK</td><td>782</td><td></td><td></td></t<>	10*15528		С	9-6-8	FLOY CARLEEN CRADDOCK	782		
10*15531       C       9-6-8       FLOYDENE S GROVES       783       619         10*15532       C       9-6-8       ALTA BELL KAY       782       89         10*15533       C       9-6-8       LAURA L MORGAN       782       119         10*15533       C       9-6-8       WILLIAM RIAL DENMAN       782       109         10*15534       C       9-6-8       WILLIAM RIAL DENMAN       782       109         10*15535       C       9-6-8       MERRIET E LEWIS       782       125         10*15536       C       9-6-8       JEFFIE HAMAR       792       213         10*15538       C       9-6-8       GRALOTTE L LOWRY       783       208         10*15538       C       9-6-8       JAMIE C BOREN       797       331         10*15530       C       9-6-8       REBECCA BELL LEVESQUE       800       515         10*15540       C       9-6-8       CHARLOTTE PRICKETT       783       191         10*15550       C       9-6-8       CRAIG STURMAN       782       145         10*15551       C       9-6-8       JANIE E STURMAN       782       140         10*47051.123.1       C       9-6-8 <td>10*15529</td> <td></td> <td>С</td> <td>9-6-8</td> <td>ANN MADISON</td> <td>783</td> <td>176</td> <td></td>	10*15529		С	9-6-8	ANN MADISON	783	176	
10*15532       C       9-6-8       ALTA BELL KAY       782       89         10*15533       C       9-6-8       LAURA L MORGAN       782       119         10*15534       C       9-6-8       WILLIAM RIAL DENMAN       782       109         10*15535       C       9-6-8       WILLIAM RIAL DENMAN       782       109         10*15536       C       9-6-8       MERRIET E LEWIS       782       125         10*15536       C       9-6-8       JEFFIE HAMAR       792       213         10*15537       C       9-6-8       CHARLOTTE L LOWRY       783       208         10*15538       C       9-6-8       WILLIAM K HAVINS       800       144         10*15539       C       9-6-8       WILLIAM K HAVINS       800       515         10*15548       C       9-6-8       CHARLOTTE PRICKETT       783       191         10*15549       C       9-6-8       CRAIG STURMAN       782       130         10*15550       C       9-6-8       JANIE E STURMAN       782       130         10*15551       C       9-6-8       JANIE E STURMAN       782       140         10*47051.123.2       C       9-6-8	10*15530		С	9-6-8	JO ANN LITTLEFIELD	783	141	
10*15533         C         9-6-8         LAURA LMORGAN         782         119           10*15534         C         9-6-8         WILLIAM RIAL DENMAN         782         109           10*15535         C         9-6-8         WILLIAM RIAL DENMAN         782         125           10*15536         C         9-6-8         MERRIET E LEWIS         782         125           10*15536         C         9-6-8         JEFFIE HAMAR         792         213           10*15537         C         9-6-8         CHARLOTTE L LOWRY         783         208           10*15538         C         9-6-8         CHARLOTTE L LOWRY         783         208           10*15539         C         9-6-8         WILLIAM K HAVINS         800         144           10*15540         C         9-6-8         REBECCA BELL LEVESQUE         800         515           10*15549         C         9-6-8         WILLIAM H STURMAN         782         145           10*15550         C         9-6-8         JANIE E STURMAN         782         130           10*15552         C         9-6-8         JANIE E STURMAN         782         143           10*15551         C         9-6-8	10*15531		С	9-6-8	FLOYDENE S GROVES	783	619	
10*15534       C       9-6-8       WILLIAM RIAL DENMAN       782       109         10*15535       C       9-6-8       MERRIET E LEWIS       782       125         10*15536       C       9-6-8       JEFFIE HAMAR       792       213         10*15537       C       9-6-8       CHARLOTTE L LOWRY       783       208         10*15538       C       9-6-8       CHARLOTTE L LOWRY       783       208         10*15539       C       9-6-8       CHARLOTTE L LOWRY       783       208         10*15539       C       9-6-8       WILLIAM K HAVINS       800       144         10*15540       C       9-6-8       REBECCA BELL LEVESQUE       800       515         10*15549       C       9-6-8       CHARLOTTE PRICKETT       783       191         10*15550       C       9-6-8       CRAIG STURMAN       782       130         10*15551       C       9-6-8       JAINE E STURMAN       782       140         10*15552       C       9-6-8       JAINE E STURMAN       782       140         10*47051.123.1       C       9-6-8       JAINE P HOLLIDAY       873       143         10*15584       E       9-	10*15532		С	9-6-8	ALTA BELL KAY	782	89	
10*15535       C       9-6-8       MERRIET E LEWIS       782       125         10*15536       C       9-6-8       JEFFIE HAMAR       792       213         10*15537       C       9-6-8       CHARLOTTE L LOWRY       783       208         10*15538       C       9-6-8       CHARLOTTE L LOWRY       783       208         10*15538       C       9-6-8       JAMIE C BOREN       797       331         10*15539       C       9-6-8       WILLIAM K HAVINS       800       144         10*15540       C       9-6-8       REBECCA BELL LEVESQUE       800       515         10*15540       C       9-6-8       CHARLOTTE PRICKETT       783       191         10*15540       C       9-6-8       CHARLOTTE PRICKETT       783       191         10*15550       C       9-6-8       CRAIG STURMAN       782       130         10*15551       C       9-6-8       JANIE E STURMAN       782       130         10*15552       C       9-6-8       JAMES P HOLLIDAY AND JACQUELINE HOLLIDAY       873       143         10*47051.123.1       C       9-6-8       JAMES P HOLLIDAY       686       239         10*15584 <td< td=""><td>10*15533</td><td></td><td>С</td><td>9-6-8</td><td>LAURA L MORGAN</td><td>782</td><td>119</td><td></td></td<>	10*15533		С	9-6-8	LAURA L MORGAN	782	119	
10*15536       C       9-6-8       JEFFIE HAMAR       792       213         10*15537       C       9-6-8       CHARLOTTE L LOWRY       783       208         10*15538       C       9-6-8       JAMIE C BOREN       797       331         10*15539       C       9-6-8       WILLIAM K HAVINS       800       144         10*15540       C       9-6-8       REBECCA BELL LEVESQUE       800       515         10*15548       C       9-6-8       CHARLOTTE PRICKETT       783       191         10*15549       C       9-6-8       CRAIG STURMAN       782       145         10*15550       C       9-6-8       JANIE E STURMAN       782       130         10*15551       C       9-6-8       JANIE E STURMAN       782       135         10*15552       C       9-6-8       JANIE E STURMAN       782       140         10*47051.123.1       C       9-6-8       LLOYD G BAKER       865       389         10*47051.123.2       C       9-6-8       HOLLIDAY AND JACQUELINE HOLLIDAY       873       143         10*16517       D       9-11-4       RHDK INVESTMENTS       907       550         10*15584       E	10*15534		С	9-6-8	WILLIAM RIAL DENMAN	782	109	
10*15537       C       9-6-8       CHARLOTTE L LOWRY       783       208         10*15538       C       9-6-8       JAMIE C BOREN       797       331         10*15539       C       9-6-8       WILLIAM K HAVINS       800       144         10*15539       C       9-6-8       REBECCA BELL LEVESQUE       800       515         10*15540       C       9-6-8       CHARLOTTE PRICKETT       783       191         10*15549       C       9-6-8       CHARLOTTE PRICKETT       783       191         10*15549       C       9-6-8       CHARLOTTE PRICKETT       783       191         10*15550       C       9-6-8       CRAIG STURMAN       782       130         10*15551       C       9-6-8       JOHN FRANK STURMAN       782       130         10*15552       C       9-6-8       JOHN FRANK STURMAN       782       140         10*47051.123.1       C       9-6-8       LOYD G BAKER       865       389         10*47051.123.2       C       9-6-8       JAMES P HOLLIDAY AND JACQUELINE HOLLIDAY       873       143         10*15584       E       9-11-5       VICKIE MASON       686       239         10*15585				-	MERRIET E LEWIS	782	125	
10*15538       C       9-6-8       JAMIE C BOREN       797       331         10*15539       C       9-6-8       WILLIAM K HAVINS       800       144         10*15540       C       9-6-8       REBECCA BELL LEVESQUE       800       515         10*15548       C       9-6-8       CHARLOTTE PRICKETT       783       191         10*15549       C       9-6-8       CHARLOTTE PRICKETT       782       145         10*15550       C       9-6-8       CRAIG STURMAN       782       130         10*15551       C       9-6-8       JOHN FRANK STURMAN       782       135         10*15552       C       9-6-8       JANIE E STURMAN       782       140         10*47051.123.1       C       9-6-8       LLOYD G BAKER       865       389         10*47051.123.2       C       9-6-8       LLOYD G BAKER       865       389         10*47051.123.2       C       9-6-8       HOLLIDAY AND JACQUELINE HOLLIDAY       873       143         10*15584       E       9-11-5       VICKIE MASON       686       239         10*15587       E       9-11-5       MARY A SOUTH       690       615         10*15587       E<			c	9-6-8	JEFFIE HAMAR	792	213	
10*15539       C       9-6-8       WILLIAM K HAVINS       800       144         10*15540       C       9-6-8       REBECCA BELL LEVESQUE       800       515         10*15548       C       9-6-8       CHARLOTTE PRICKETT       783       191         10*15549       C       9-6-8       WILLIAM H STURMAN       782       145         10*15550       C       9-6-8       WILLIAM H STURMAN       782       130         10*15551       C       9-6-8       CRAIG STURMAN       782       135         10*15552       C       9-6-8       JOHN FRANK STURMAN       782       140         10*47051.123.1       C       9-6-8       LLOYD G BAKER       865       389         10*47051.123.2       C       9-6-8       LLOYD G BAKER       865       389         10*47051.123.2       C       9-6-8       LLOYD G BAKER       865       389         10*15584       E       9-11-4       RHDK INVESTMENTS       907       550         10*15585       E       9-11-5       MARX A SOUTH       690       615         10*15587       E       9-11-5       RABERT L WHETZAL       693       571         10*15588       E			С	9-6-8	CHARLOTTE L LOWRY	783	208	
10*15540       C       9-6-8       REBECCA BELL LEVESQUE       800       515         10*15548       C       9-6-8       CHARLOTTE PRICKETT       783       191         10*15548       C       9-6-8       CHARLOTTE PRICKETT       783       191         10*15549       C       9-6-8       WILLIAM H STURMAN       782       145         10*15550       C       9-6-8       CRAIG STURMAN       782       130         10*15551       C       9-6-8       JOHIN FRANK STURMAN       782       135         10*15552       C       9-6-8       JANIE E STURMAN       782       140         10*47051.123.1       C       9-6-8       LLOYD G BAKER       865       389         10*47051.123.2       C       9-6-8       HOLLIDAY AND JACQUELINE HOLLIDAY       873       143         10*16517       D       9-11-4       RHDK INVESTMENTS       907       550         10*15584       E       9-11-5       VICKIE MASON       686       239         10*15587       E       9-11-5       MARY A SOUTH       690       615         10*15588       E       9-11-5       RAY A WHETZAL       693       571         10*15589       E			С	9-6-8	JAMIE C BOREN	797	331	
10*15548       C       9-6-8       CHARLOTTE PRICKETT       783       191         10*15549       C       9-6-8       WILLIAM H STURMAN       782       145         10*15550       C       9-6-8       CRAIG STURMAN       782       130         10*15551       C       9-6-8       CRAIG STURMAN       782       130         10*15552       C       9-6-8       JANIE E STURMAN       782       140         10*15552       C       9-6-8       JANIE E STURMAN       782       140         10*47051.123.1       C       9-6-8       LLOYD G BAKER       865       389         10*47051.123.2       C       9-6-8       LLOYD G BAKER       865       389         10*47051.123.2       C       9-6-8       HOLLIDAY       873       143         10*15584       E       9-11-5       VICKIE MASON       686       239         10*15585       E       9-11-5       NARY A SOUTH       690       615         10*15586       E       9-11-5       ROBERT L WHETZAL       687       147         10*15588       E       9-11-5       RAY A WHETZAL JR       690       559         10*15589       E       9-11-5			С	9-6-8	WILLIAM K HAVINS	800	144	
10*15549       C       9-6-8       WILLIAM H STURMAN       782       145         10*15550       C       9-6-8       CRAIG STURMAN       782       130         10*15551       C       9-6-8       JOHN FRANK STURMAN       782       130         10*15551       C       9-6-8       JOHN FRANK STURMAN       782       135         10*15552       C       9-6-8       JANIE E STURMAN       782       140         10*47051.123.1       C       9-6-8       LLOYD G BAKER       865       389         10*47051.123.2       C       9-6-8       JAMES P HOLLIDAY AND JACQUELINE HOLLIDAY       873       143         10*16517       D       9-11-4       RHDK INVESTMENTS       907       550         10*15584       E       9-11-5       VICKIE MASON       686       239         10*15585       E       9-11-5       MARY A SOUTH       690       615         10*15587       E       9-11-5       RAY A WHETZAL       693       571         10*15588       E       9-11-5       RAY A WHETZAL       693       576         10*15589       E       9-11-5       MARK L WHETZAL       693       576         10*15589       E <td></td> <td></td> <td></td> <td></td> <td>REBECCA BELL LEVESQUE</td> <td>800</td> <td>515</td> <td></td>					REBECCA BELL LEVESQUE	800	515	
10*15550         C         9-6-8         CRAIG STURMAN         782         130           10*15551         C         9-6-8         JOHN FRANK STURMAN         782         135           10*15551         C         9-6-8         JOHN FRANK STURMAN         782         135           10*15552         C         9-6-8         JANIE E STURMAN         782         140           10*47051.123.1         C         9-6-8         LLOYD G BAKER         865         389           10*47051.123.2         C         9-6-8         JAMES P HOLLIDAY AND JACQUELINE HOLLIDAY         873         143           10*16517         D         9-11-4         RHDK INVESTMENTS         907         550           10*15584         E         9-11-5         VICKIE MASON         686         239           10*15585         E         9-11-5         SHARON L WHETZAL         687         147           10*15586         E         9-11-5         ROBERT L WHETZAL         687         147           10*15587         E         9-11-5         ROBERT L WHETZAL         693         571           10*15589         E         9-11-5         MARK L WHETZAL         693         571           10*15589         E			c		CHARLOTTE PRICKETT	783	191	
10*15551         C         9-6-8         JOHN FRANK STURMAN         782         135           10*15552         C         9-6-8         JANIE E STURMAN         782         140           10*47051.123.1         C         9-6-8         LLOYD G BAKER         865         389           10*47051.123.2         C         9-6-8         LLOYD G BAKER         865         389           10*47051.123.2         C         9-6-8         JAMES P HOLLIDAY AND JACQUELINE HOLLIDAY         873         143           10*16517         D         9-11-4         RHDK INVESTMENTS         907         550           10*15584         E         9-11-5         VICKIE MASON         686         239           10*15586         E         9-11-5         SHARON L WHETZAL         687         147           10*15587         E         9-11-5         ROBERT L WHETZAL         690         559           10*15588         E         9-11-5         RAY A WHETZAL JR         693         571           10*15589         E         9-11-5         MARK L WHETZAL         693         576           10*47051.108.1         E         9-11-5         MARK L WHETZEL         885         51					WILLIAM H STURMAN	782	145	
10*15552         C         9-6-8         JANIE E STURMAN         782         140           10*47051.123.1         C         9-6-8         LLOYD G BAKER         865         389           10*47051.123.2         C         9-6-8         JAMES P HOLLIDAY AND JACQUELINE HOLLIDAY         873         143           10*16517         D         9-11-4         RHDK INVESTMENTS         907         550           10*15584         E         9-11-5         VICKIE MASON         686         239           10*15585         E         9-11-5         SHARON L WHETZAL         687         147           10*15586         E         9-11-5         ROBERT L WHETZAL         690         615           10*15587         E         9-11-5         ROBERT L WHETZAL         693         571           10*15588         E         9-11-5         RAY A WHETZAL JR         693         571           10*15589         E         9-11-5         MARK L WHETZAL         693         576           10*47051.108.1         E         9-11-5         MARK L WHETZEL         885         51						782	130	
10*47051.123.1       C       9-6-8       LLOYD G BAKER       865       389         10*47051.123.2       C       9-6-8       JAMES P HOLLIDAY AND JACQUELINE HOLLIDAY       873       143         10*16517       D       9-11-4       RHDK INVESTMENTS       907       550         10*15584       E       9-11-5       VICKIE MASON       686       239         10*15585       E       9-11-5       SHARON L WHETZAL       687       147         10*15586       E       9-11-5       MARY A SOUTH       690       615         10*15587       E       9-11-5       ROBERT L WHETZAL       690       559         10*15588       E       9-11-5       RAY A WHETZAL JR       693       571         10*15589       E       9-11-5       MARK L WHETZAL       693       576         10*15589       E       9-11-5       MARK L WHETZAL       693       576         10*47051.108.1       E       9-11-5       MICHAEL A WHETZEL       885       51			_			782	135	
10*47051.123.2         C         9-6-8         JAMES P HOLLIDAY AND JACQUELINE HOLLIDAY         873         143           10*16517         D         9-11-4         RHDK INVESTMENTS         907         550           10*15584         E         9-11-5         VICKIE MASON         686         239           10*15585         E         9-11-5         SHARON L WHETZAL         687         147           10*15586         E         9-11-5         MARY A SOUTH         690         615           10*15587         E         9-11-5         ROBERT L WHETZAL         690         559           10*15588         E         9-11-5         RAY A WHETZAL JR         693         571           10*15589         E         9-11-5         MARK L WHETZAL         693         576           10*15589         E         9-11-5         MARK L WHETZAL         693         576           10*47051.108.1         E         9-11-5         MICHAEL A WHETZEL         885         51						782	140	
10*47051.123.2       C       9-6-8       HOLLIDAY       873       143         10*16517       D       9-11-4       RHDK INVESTMENTS       907       550         10*15584       E       9-11-5       VICKIE MASON       686       239         10*15585       E       9-11-5       SHARON L WHETZAL       687       147         10*15586       E       9-11-5       MARY A SOUTH       690       615         10*15587       E       9-11-5       ROBERT L WHETZAL       690       559         10*15588       E       9-11-5       RAY A WHETZAL JR       693       571         10*15589       E       9-11-5       MARK L WHETZAL       693       576         10*15589       E       9-11-5       MARK L WHETZAL       693       576         10*47051.108.1       E       9-11-5       MICHAEL A WHETZEL       885       51	10*47051	123.1	<u>c</u> [	9-6-8		865	389	
10*47051.123.2       HOLLIDAY       0.00       100         10*16517       D       9-11-4       RHDK INVESTMENTS       907       550         10*16517       D       9-11-5       VICKIE MASON       686       239         10*15584       E       9-11-5       SHARON L WHETZAL       687       147         10*15586       E       9-11-5       MARY A SOUTH       690       615         10*15587       E       9-11-5       ROBERT L WHETZAL       690       559         10*15588       E       9-11-5       RAY A WHETZAL JR       693       571         10*15589       E       9-11-5       MARK L WHETZAL       693       576         10*15589       E       9-11-5       MARK L WHETZAL       693       576         10*47051.108.1       E       9-11-5       MICHAEL A WHETZEL       885       51			c [	9-6-8	•	873	142	
10*15584         E         9-11-5         VICKIE MASON         686         239           10*15585         E         9-11-5         SHARON L WHETZAL         687         147           10*15586         E         9-11-5         SHARON L WHETZAL         687         147           10*15586         E         9-11-5         MARY A SOUTH         690         615           10*15587         E         9-11-5         ROBERT L WHETZAL         690         559           10*15588         E         9-11-5         RAY A WHETZAL JR         693         571           10*15589         E         9-11-5         MARK L WHETZAL         693         576           10*47051.108.1         E         9-11-5         MICHAEL A WHETZEL         885         51		123.2				075	140	
10*15585         E         9-11-5         SHARON L WHETZAL         687         147           10*15586         E         9-11-5         MARY A SOUTH         690         615           10*15587         E         9-11-5         ROBERT L WHETZAL         690         559           10*15588         E         9-11-5         RAY A WHETZAL JR         693         571           10*15589         E         9-11-5         MARK L WHETZAL 693         576           10*47051.108.1         E         9-11-5         MICHAEL A WHETZEL         885         51					RHDK INVESTMENTS	907	550	
10*15586         E         9-11-5         MARY A SOUTH         690         615           10*15587         E         9-11-5         ROBERT L WHETZAL         690         559           10*15588         E         9-11-5         RAY A WHETZAL JR         693         571           10*15589         E         9-11-5         MARK L WHETZAL G93         576           10*47051.108.1         E         9-11-5         MICHAEL A WHETZEL         885         51			-			686	239	
10*15587         E         9-11-5         ROBERT L WHETZAL         690         559           10*15588         E         9-11-5         RAY A WHETZAL JR         693         571           10*15589         E         9-11-5         MARK L WHETZAL         693         576           10*47051.108.1         E         9-11-5         MICHAEL A WHETZEL         885         51			_			687	147	
10*15588         E         9-11-5         RAY A WHETZAL JR         693         571           10*15589         E         9-11-5         MARK L WHETZAL         693         576           10*47051.108.1         E         9-11-5         MICHAEL A WHETZEL         885         51					MARY A SOUTH	690	615	03/24
10*15589         E         9-11-5         MARK L WHETZAL         693         576           10*47051.108.1         E         9-11-5         MICHAEL A WHETZEL         885         51					ROBERT L WHETZAL	690	559	
10*47051.108.1 E 9-11-5 MICHAEL A WHETZEL 885 51			E	9-11-5	RAY A WHETZAL JR	693	571	
			E	9-11-5	MARK L WHETZAL	693	576	
10*47051.108.5 E 9-11-5 BRENDA J WHETZEL 885 55				,		885	51	
	10*47051	108.5	E	9-11-5	BRENDA J WHETZEL	885	55	

WW-6A1 (5/13) Operator's Well No. Heaven Hill Unit 2-5HM

### INFORMATION SUPPLIED UNDER WEST VIRGINIA CODE Chapter 22, Article 6A, Section 5(a)(5) IN LIEU OF FILING LEASE(S) AND OTHER CONTINUING CONTRACT(S)

Under the oath required to make the verification on page 1 of this Notice and Application, 1 depose and say that I am the person who signed the Notice and Application for the Applicant, and that –

- (1) the tract of land is the same tract described in this Application, partly or wholly depicted in the accompanying plat, and described in the Construction and Reclamation Plan;
- (2) the parties and recordation data (if recorded) for lease(s) or other continuing contract(s) by which the Applicant claims the right to extract, produce or market the oil or gas are as follows:

Lease Name or				
Number	Grantor, Lessor, etc.	Grantee, Lessee, etc.	Royalty	Book/Page

\*See attached

### Acknowledgement of Possible Permitting/Approval In Addition to the Office of Oil and Gas

The permit applicant for the proposed well work addressed in this application hereby acknowledges the possibility of the need for permits and/or approvals from local, state, or federal entities in addition to the DEP, Office of Oil and Gas, including but not limited to the following:

- WV Division of Water and Waste Management
- WV Division of Natural Resources WV Division of Highways
- U.S. Army Corps of Engineers
- U.S. Fish and Wildlife Service
- County Floodplain Coordinator

The applicant further acknowledges that any Office of Oil and Gas permit in no way overrides, replaces, or nullifies the need for other permits/approvals that may be necessary and further affirms that all needed permits/approvals should be acquired from the appropriate authority before the affected activity is initiated.

Well Operator:	Tug Hill Operating	, LLC Office G
By:	Jonathan White	~ mather White
Its:	Regulatory Analys	- Appalachia Region
		Environmental File Soft
		Environne Page 1 of 2

ant Q/


### 4705101884 MOD

ease Name or No.	Tag	Parcel	Grantor, Lessor, ect.	Grantee, Lessee, ect.	Royalty	Deed	Book/Pg	Assignment	Assignment	Assignment
0*15505	A	9-7-3	RALPH E. WELLMAN	TH EXPLORATION LLC	1/8+	686	412	N/A	N/A	N/A
<b>0*15521</b>	A	9-7-3	VENANGO 21ST CENTURY ENERGY INC	TRIENERGY HOLDINGS, LLC	1/8+	722	281	Tri Energy to NPAR: 24/195	NPAR to Chevron: 756/332	Chevron to Tug Hill: 36/14
0*15608	A	9-7-3	CHARLES R HAGEDORN JR	CHEVRON USA INC	1/8+	816	423	N/A	N/A	Chevron to Tug Hill: 36/14
•47051.073.1	A	9-7-3	VENANGO 21ST CENTURY ENERGY INC	TH EXPLORATION LLC	1/8+	888	618	N/A	N/A	N/A
0*47051.073.2	A	9-7-3	PATRIOT RESTORATIONS LLC	TH EXPLORATION LLC	1/8+	908	541	N/A	N/A	N/A
0°47051.073.3	A	9-7-3	TRIENERGY HOLDINGS, LLC	TH EXPLORATION LLC	1/8+	878	330	N/A	N/A	N/A
0*15510	В	9-6-9	ELAINE PHELPS ET VIR	TRIENERGY HOLDINGS, LLC	1/8+	718	326	Tri Energy to NPAR: 24/430	NPAR to Chevron: 756/332	Chevron to Tug Hill: 36/1
0*15511	в	9-6-9	DAVID E CROW	TRIENERGY HOLDINGS, LLC	1/8+	718	376	Tri Energy to NPAR: 25/463	NPAR to Chevron: 756/332	Chevron to Tug Hill: 36/1
*15512	в	9-6-9	FRANCES COFFEY	TRIENERGY HOLDINGS, LLC	1/8+	718	328	Tri Energy to NPAR: 24/430	NPAR to Chevron: 756/332	Chevron to Tug Hill: 36/1
•15513	в	9-6-9	KAY KEYES	TRIENERGY HOLDINGS, LLC	1/8+	718	330	Tri Energy to NPAR: 24/430	NPAR to Chevron: 756/332	Chevron to Tug Hill: 36/1
0*15514	в	9-6-9	L PAUL CROW	TRIENERGY HOLDINGS, LLC	1/8+	716	336	Tri Energy to NPAR: 24/430	NPAR to Chevron: 756/332	Chevron to Tug Hill: 36/1
0*15515	в	9-6-9	DESIRE L CROW	TRIENERGY HOLDINGS, LLC	1/8+	718	334	Tri Energy to NPAR: 24/430	NPAR to Chevron: 756/332	Chevron to Tug Hill: 36/1
)*15516	в	9-6-9	ROSE MARIE KIELGCZEWSKI	TRIENERGY HOLDINGS, LLC	1/8+	718	354	Tri Energy to NPAR: 24/430	NPAR to Chevron: 756/332	Chevron to Tug Hill: 36/1
	в	9-6-9	DIANNE GELLNER & GARY GELLNER	TRIENERGY HOLDINGS, LLC	1/8+	718	345	Tri Energy to NPAR: 24/430	NPAR to Chevron: 756/332	Chevron to Tug Hill: 36/1
0*15517	в	9-6-9	JAMES P HOLLIDAY AND JACQUELINE	TRIENERGY HOLDINGS, LLC	1/8+	718	347	Tri Energy to NPAR: 24/430	NPAR to Chevron: 756/332	Chevron to Tug Hill: 36/1
0*15518	в	9-6-9	HOLLIDAY JOHN CROW	TRIENERGY HOLDINGS, LLC	1/8+	726	580	Tri Energy to NPAR: 25/449	NPAR to Chevron: 756/332	Chevron to Tug Hill: 36/1
0*15519	в		TIMOTHY CROW	TRIENERGY HOLDINGS, LLC	1/8+	726	582	Tri Energy to NPAR: 25/449	NPAR to Chevron: 756/332	Chevron to Tug Hill: 36/1
0*15520	в	9-6-9	LLOYD G BAKER	TH EXPLORATION LLC	1/8+	865	389	N/A	N/A	N/A
0*47051.123.1	в	9-6-9	JAMES P HOLLIDAY AND JACQUELINE	TH EXPLORATION LLC	1/8+	873	143	N/A	N/A	N/A
0*47051.123.2	c		HOLLIDAY ELAINE PHELPS ET VIR	TRIENERGY HOLDINGS, LLC	1/8+	718	326	Tri Energy to NPAR: 24/430	NPAR to Chevron: 756/332	Chevron to Tug Hill: 36/1
•15510	c		DAVID E CROW	TRIENERGY HOLDINGS, LLC	1/8+	718	376	Tri Energy to NPAR: 25/463	NPAR to Chevron: 756/332	Chevron to Tug Hill: 36/1
•15511	c		FRANCES COFFEY	TRIENERGY HOLDINGS, LLC	1/8+	718	328	Tri Energy to NPAR: 24/430	NPAR to Chevron: 756/332	Chevron to Tug Hill: 36/2
)*15512	c		KAY KEYES	TRIENERGY HOLDINGS, LLC	1/8+	718	330	Tri Energy to NPAR: 24/430	NPAR to Chevron: 756/332	Chevron to Tug Hill: 36/1
0*15513	c		L PAUL CROW	TRIENERGY HOLDINGS, LLC	1/8+	718	336	Tri Energy to NPAR: 24/430	NPAR to Chevron: 756/332	Chevron to Tug Hill: 36/1
•15514	c			TRIENERGY HOLDINGS, LLC	1/8+	718	334	Tri Energy to NPAR: 24/430	NPAR to Chevron: 756/332	Chevron to Tug Hill: 36/3
*15515					1/8+	718	354	Tri Energy to NPAR: 24/430	NPAR to Chevron: 756/332	Chevron to Tug Hill: 36/
)*15516	c				1/8+	718	345		NPAR to Chevron: 756/332	Chevron to Tug Hill: 36/2
0*15517	c		DIANNE GELLNER & GARY GELLNER JAMES P HOLLIDAY AND JACQUELINE	TRIENERGY HOLDINGS, LLC		718	345	Tri Energy to NPAR: 24/430	NPAR to Chevron: 756/332	Chevron to Tug Hill: 36/:
0*15518	c	9-6-8	HOLLIDAY	TRIENERGY HOLDINGS, LLC	1/8+	_		Tri Energy to NPAR: 24/430	•	
0*15519	C		JOHN CROW	TRIENERGY HOLDINGS, LLC	1/8+	726	580	Tri Energy to NPAR: 25/449	NPAR to Chevron: 756/332	Chevron to Tug Hill: 36/
0*15520	c		TIMOTHY CROW	TRIENERGY HOLDINGS, LLC	1/8+	726	582	Tri Energy to NPAR: 25/449	NPAR to Chevron: 756/332	Chevron to Tug Hill: 36/:
0*15526	c	9-6-8	CYNTHIA GAY BURNS	CHEVRON USA INC	1/8+	782	114	N/A	N/A	Chevron to Tug Hill: 36/:
0*15527	c	9-6-8	JOYCE HOPE JARMON	CHEVRON USA INC	1/8+	782	329	N/A	N/A	Chevron to Tug Hill: 36/
0*15528	c	9-6-8	FLOY CARLEEN CRADDOCK	CHEVRON USA INC	1/8+	782	348	N/A	N/A	Chevron to Tug Hill: 36/
0*15529	c	9-6-8	ANN MADISON	CHEVRON USA INC	1/8+	783	176	N/A	N/A	Chevron to Tug Hill: 36/
0*15530	c	9-6-8	JO ANN UTTLEFIELD	CHEVRON USA INC	1/8+	783	141	N/A	N/A	Chevron to Tug Hill: 36/
0*15531	c	9-6-8	FLOYDENE S GROVES	CHEVRON USA INC	1/8+	783	619	N/A	N/A	Chevron to Tug Hill: 36/3
0*15532	c	9-6-8	ALTA BELL KAY	CHEVRON USA INC	1/8+	782	89	N/A	N/A	Chevron to Tug Hill: 36/
0*15533	c	9-6-8	LAURA L MORGAN	CHEVRON USA INC	1/8+	782	119	N/A	N/A	Chevron to Tug Hill: 36/
0*15534	c	9-6-8	WILLIAM RIAL DENMAN	CHEVRON USA INC	1/8+	782	109	N/A	N/A	Chevron to Tug Hill: 36/
0*15535	c	9-6-8	MERRIET E LEWIS	CHEVRON USA INC	1/8+	782	125	N/A	N/A	Chevron to Tug Hill: 36/
)*15536	c	9-6-8	JEFFIE HAMAR	CHEVRON USA INC	1/8+	792	213	N/A	DEUT N/A	Chevron to Tug Hill: 36/
0*15537	c	9-6-8	CHARLOTTE L LOWRY	CHEVRON USA INC	1/8+	783	208	N/A	e of O'N/A	Chevron to Tug Hill: 36/
0*15538	c	9-6-8	JAMIE C BOREN	CHEVRON USA INC	1/8+	797	331	· · · · · · · · · · · · · · · · · · ·		Chevron to Tug Hill: 36/
	c	9-6-8		CHEVRON USA INC	1/8+	800	144	N/A	NAR WAR	Chevron to Tug Hill: 36/ Chevron to Tug Hill: 36/
0*15539					1/8+			N/A		

03/24/2017 Page 2 of 3

### 4705101884

Lease Name or No.	Tag	Parcel	Grantor, Lessor, ect.	Grantee, Lessee, ect.	Royalty	Deed	Book/Pg	Assignment	Assignment	Assignment
10*15548	c	9-6-8	CHARLOTTE PRICKETT	CHEVRON USA INC	1/8+	783	191	N/A	N/A	Chevron to Tug Hill: 36/148
10*15549	с	9-6-8	WILLIAM H STURMAN	CHEVRON USA INC	1/8+	782	145	N/A	N/A	Chevron to Tug Hill: 36/148
10*15550	с	9-6-8	CRAIG STURMAN	CHEVRON USA INC	1/8+	782	130	N/A	N/A	Chevron to Tug Hill: 36/148
10*15551	с	9-6-8	JOHN FRANK STURMAN	CHEVRON USA INC	1/8+	782	135	N/A	N/A	Chevron to Tug Hill: 36/148
10*15552	c	9-6-8	JANIE E STURMAN	CHEVRON USA INC	1/8+	782	140	N/A	N/A	Chevron to Tug Hill: 36/148
10*47051.123.1	c	9-6-8	LLOYD G BAKER	TH EXPLORATION LLC	1/8+	865	389	N/A	N/A	N/A
10*47051.123.2	с	9-6-8	JAMES P HOLLIDAY AND JACQUELINE HOLLIDAY	TH EXPLORATION LLC	1/8+	873	143	N/A	N/A	N/A
10*16517	D	9-11-4	RHDK INVESTMENTS	TH EXPLORATION LLC	0.16	907	550	N/A	N/A	N/A
10*15584	E	9-11-5	VICKIE MASON	CHESAPEAKE APPALACHIA LLC	1/8+	686	239	N/A	Chesapeake to Chevron: 30/461	Chevron to Tug Hill: 36/148
10*15585	E	9-11-5	SHARON L WHETZAL	CHESAPEAKE APPALACHIA LLC	1/8+	687	147	N/A	Chesapeake to Chevron: 30/461	Chevron to Tug Hill: 36/148
10°15586	E	9-11-5	MARY A SOUTH	CHESAPEAKE APPALACHIA LLC	1/8+	690	615	N/A	Chesapeake to Chevron: 30/461	Chevron to Tug Hill: 36/148
10*15587	E	9-11-5	ROBERT L WHETZAL	CHESAPEAKE APPALACHIA LLC	1/8+	690	559	N/A	Chesapeake to Chevron: 30/461	Chevron to Tug Hill: 36/148
10°15588	E	9-11-5	RAY A WHETZAL JR	CHESAPEAKE APPALACHIA LLC	1/8+	693	571	N/A	Chesapeake to Chevron: 30/461	Chevron to Tug Hill: 36/148
10*15589	E	9-11-5	MARK L WHETZAL	CHESAPEAKE APPALACHIA LLC	1/8+	693	576	N/A	Chesapeake to Chevron: 30/461	Chevron to Tug Hill: 36/148
10*47051.108.1	E	9-11-5	MICHAEL A WHETZEL	TH EXPLORATION LLC	1/8+	885	51	N/A	N/A	N/A
10*47051.108.5	E	9-11-5	BRENDA J WHETZEL	TH EXPLORATION LLC	1/8+	885	55	N/A	N/A	N/A





### 4705101884 mob

STATE OF TEXAS § § SS COUNTY OF TARRANT §

On this <u>18th</u> day of <u>October</u>, 2016, before mc, the undersigned authority, personally appeared David D. Kalish ("Affiant") who being first duly sworn under oath, deposes and saith:

AFFIDAVIT

- 1. TH Exploration, LLC, TH Exploration II, LLC and TH Exploration III, LLC are wholly owned subsidiaries of THQ Appalachia I, LLC.
- Tug Hill Operating, LLC provides oil and gas operations services to THQ Appalachia I, LLC under an Operating Services Agreement dated July 23, 2014.
- David D. Kalish, the Affiant, is the Vice President of Tug Hill Operating, LLC, THQ Appalachia I, LLC, TH Exploration, LLC, TH Exploration II, LLC and TH Exploration III, LLC, and;
- 3. Tug Hill Operating, LLC is authorized to operate and maintain the assets owned by THQ Appalachia I, LLC, including, as referenced above, TH Exploration, LLC, TH Exploration II, LLC, and TH Exploration III, LLC, including oil and gas leases, wells, pipelines, surface facilities, and other all other assets that support the business of THQ Appalachia I, LLC, and;
- 4. Specifically, Tug Hill Operating, LLC is authorized to submit and obtain well work permits and carry out all activities pursuant to such work permits for assets owned by TH Exploration, LLC, TH Exploration II, LLC, TH Exploration III, LLC.

IN WITNESS WHEREOF, we have hereunto set our hands and seals this 18th day of 0ctober \_\_\_\_\_, 2016.

FURTHER, AFFIANT SAITH NOT.

David D. Kulil Affiant: David D. Kalish	JURAT	Carol S Hausht METZEL County 10:29:27 Instrument No 212095 Date Recorded 10/20/20 Book-Page 119-291 Recording Fee \$5.00 Additional \$6.00
STATE OF TEXAS § § SS		16 16
COUNTY OF TARRANT §		ŝ
Sworn and subscribed to (or affirmed) before me on th		
		5 2017
IN WITNESS WHEREOF, I hereunto set my hand and	d official seal. $\sum_{n \in \mathcal{N}} 1^n$	ی م
	My Commission Expires: 10 - 05 - 2	oppent"
AOBIN BOCK	Signature/Notary Public:	BUCHEOLOS
Kotary Public, State of Texas Comm. Expires 10-05-2020 Notary ID 129153380	Name/Notary Public (Print): Robin	Bock

### 03/24/2017

ı

### BUDK 0036 PAGE 0148

STATE OF WEST VIRGINIA § SCOUNTY OF MARSHALL § Jan Pest MARSHALL County 12:43:01 PM Instrument Na 1404876 Date Recorded 05/20/2016 Document Type ASN Pages Recorded 20 Book-Page 36-148 Recording Fee \$20.00 Additional \$8.00

THIS ASSIGNMENT AND CONVEYANCE (the "<u>Assignment</u>") is made and entered into this 17th day of May, 2016 (the "<u>Effective Date</u>"), by and between CHEVRON U.S.A. INC. (hereinafter "<u>Assigner</u>") and TH EXPLORATION, LLC (hereinafter "<u>Assignee</u>") pursuant to the terms of that certain Acreage Trade Agreement between the Assignor and the Assignee dated May 2, 2016 (the "<u>Acreage Trade Agreement</u>"). Capitalized terms used but not defined herein and defined in the Acreage Trade Agreement shall have the meanings given to such terms in the Acreage Trade Agreement.

ASSIGNMENT AND CONVEYANCE

#### WITNESSETH:

WHEREAS, Assignor desires to assign, set over, and transfer to Assignee all of Assignor's right, title, and interest in and to those certain Oil and Gas Leases situated in Marshall County, West Virginia, as described in Exhibit "A", and as depicted in Exhibits "A-1" and "A-2", attached hereto and made a part hereof (hereinafter the "Leases"); and

WHEREAS, Assignor desires to assign, set over, and transfer to Assignee all of Assignor's right, title, and interest in and to the Leases as described below.

NOW, THEREFORE, for good and valuable consideration, the receipt and sufficiency of which are hereby acknowledged, and subject to the limited warranties, restrictions and conditions hereinafter mentioned, the parties hereto, intending to be legally bound, do covenant and agree as follows:

1. <u>Assignment</u>. Assignor does hereby grant, bargain, sell, convey, deliver, assign, set over and transfer, as of the Effective Date, to Assignee, its respective successors and assigns, forever, all of Assignor's right, title and interest in and to the Leases, and the lands covered thereby, together with all rights incident thereto and appurtenances thereon, except that Assignor accepts and reserves from this Assignment the Chevron ORRI previously conveyed to Assignor and as described in that certain Memorandum of Assignment of Oil and Gas Lease Interests dated November 6, 2012 by and between Cornell Holdings Incorporated and Chevron U.S.A. Inc., which is recorded at Book 0028, Page 0239 in the Office of the County Clerk of Marshall County, West Virginia.

TO HAVE AND TO HOLD such right, title and interest in and to the Leases unto Assignee or its designee, and their respective successors and assigns, forever, in accordance with the provisions of this Assignment.

2. <u>Special Warranty</u>. Assignor represents and warrants that Assignor has not conveyed or otherwise encumbered (other than Permitted Encumbrances) its interest in the Conveyed Interests since the time that Assignor obtained its interests in the Leases. Assignor does covenant, promise and agree, to and with the Assignee, its respective successors and assigns, to forever specially warrant and defend the title to the Leases or portions thereof included under this Assignment, unto the Assignee and its respective successors and assigns, against the lawful claims of Assignor, and all persons claiming, or to claim, the same or any part thereof, by, through or under Assignor.

ı

OR. CO OF OIL AND OR. CO OF OIL AND MAR 152017 VIV DEFORTUNE COMMON Environmental Lookenson

03/24/2017

#### ASSIGNMENT, BILL OF SALE AND CONVEYANCE

CHEVRON PO BOX 611

STATE OF WEST VIRGINIA ş

COUNTY OF MARSHALL §

THIS ASSIGNMENT, BILL OF SALE AND CONVEYANCE (this "Assignment"), dated effective as of December 1, 2013 at 7:00 a.m. Central Time (the "Effective Time"), is made by CHESAPEAKE APPALACHIA, L.L.C., an Oklahoma limited liability company ("Assignor") to CHEVRON U.S.A. INC., a Pennsylvania corporation

("Assignee"). This Assignment is executed and delivered in connection with and pursuant to the terms of that certain Acreage Trade Agreement between Assignor and Assignee dated December 16, 2013 (the "Swap Agreement"). Capitalized terms used and not otherwise defined herein shall have the meanings assigned to such terms in the Swap Agreement.

Assignment. For and in consideration of Ten Dollars (\$10.00) and other good and 1. valuable consideration, the receipt and sufficiency of which are hereby acknowledged, Assignor does hereby GRANT, BARGAIN, SELL, CONVEY, ASSIGN, TRANSFER, SET OVER, AND DELIVER unto Assignee, all of Assignor's right, title, and interest in and to the following, subject to the terms and reservations hereof and specifically LESS AND EXCEPT the Excluded Assets (as hereinafter defined): all oil, gas and mineral leases (or portions thereof) described in Exhibit "A" attached hereto and made a part hereof, whether producing or nonproducing (the "Leases"), and all easements to the extent appurtenant thereto, and all operating rights, Working Interests, Net Revenue Interests, and other rights to Petroleum Substances thereunder (collectively, the "Properties").

It is the intent of Assignor to convey and this Assignment hereby conveys to Assignee, subject to the reservations and conditions herein contained, from and after the Effective Time, Assignor's interest in the Properties, regardless of errors in description, any incorrect or misspelled names, or any transcribed or incorrect recording references.

TO HAVE AND TO HOLD all and singular such Properties together with all rights, titles, interests, estates, remedies, powers, and privileges thereunto appertaining unto Assignee and Assignee's successors and assigns forever; subject to Permitted Encumbrances and the Swap Agreement.

Each Assignor agrees to warrant and forever defend title to such Assignor's interest in the Properties unto Assignce against the claims and demands of all persons claiming, or to claim the same, or any part thereof, by, through or under Assignor, but not otherwise.

Excluded Assets. Assignor specifically excepts from this Assignment and reserves unto 2. itself all of its right, title and interest in and to the following (the "Excluded Assets"): (a) Assignor's minute books and financial, tax and legal records (other than title records); (b) all of Assignor's and its Affiliates' proprietary computer software, patents, trade secrets, copyrights,

1

Jan Pest MARSHALL County 11:17:49 AM Instrument No 1355565 Date Recorded 02/03/2014 Document Type ASN Pages Recorded 33 30 - 461Book-Pase Recording Fee \$33.00 \$9.00 Additional

**4705101884**~~> AB 24/196

**Image Print** 

Page 2 of 2

MID024 PMI0196 State of west virginia :

COUNTY OF MARSHALL

ASSIGNMENT OF OIL & GAS LEASES

KNOW ALL MEN BY THESE PRESENTS THAT

TRIENERGY HOLDINGS, LLC 412 Beaver Street, 2<sup>ed</sup> floor Sowiekloy, PA 15143 ("Assignor")

for and in consideration of Ten Dollars (\$10.00) and other valuable consideration, the receipt and sufficiency of which is hereby acknowledged, does hereby sell, assign, convey, humsfer and set over unio:

NPAR, LLC 6802 W. Snowville Rd., Suite B Brecksville, OH 44141 ("Assignee")

A 100% WORKING INTEREST IN AND TO THOSE CERTAIN OIL AND GAS LEASES IN MARSHALL COUNTY, WEST VIRGINIA SET FORTH ON EMHELIT "A", ATTACHED HERETO AND MADE A PART HEREOF (EACH INDIVIDUALLY A "LEASE" AND COLLECTIVELY THE "LEASES"); BUT EXCEPTING AND RESERVING UNTO ASSIGNOR IN AND TO EACH LEASE AN OVERHIDING ROYALITY EQUAL TO THE DIFFERENCE BETWEEN 20% AND THE LESSOR'S BOYALITY PROVIDED IN EACH LEASE, ON A LEASE BY LEASE BASIS. IN ALL OIL, GAS, COALEED METHANE GAS AND ASSOCIATED HYDROCARBONS FRODUCED, SAVED AND SOLD FROM THE LEASES, SUBJECT TO A PROPORTIONATE REDUCTION BASED ON PARTIAL LEASENOLD INTEREST, AS DESCRIBED BELOW.

Assigner's overriding royalty interest reserved hareunder shall be calculated and paid in the same manner as the Lessor's royalty provided for in the subject LEASE. Furthermore, if any LEASE covers less than a fail mineral interest in the leads described therein or if Assigner owns less than a full interest in a given LEASE, then Assigner's overriding royalty related thereto shall be proportionately reduced accordingly.

Assigner covenants with and warrants to Assignee, its successors and assigns, that Assigner is the lawful owner of the Interests in each LEASE, that Assigner has good and right authority to sell and convey the same, and that the LEASES are free and clear of all encumbrances by, through or under Assigner.

Assignce, by the acceptance of this Assignment, hereby agrees to be bound by and fulfill all of the terms, conditions, limitations and coverants of the each LEASE. Assigner's overriding rayally reserved interest horizonder shall extend to any and all extensions or renowals of cath LEASE that may be sequined by Assigned, it successors and assigns.

This Assignment shall extend end inure to the benefit of Assigner's and Assignee's respective heirs, executors, administrators, successors and assigns.

IN WITNESS WHEREOF, THE UNDERSIGNED HAVE SIGNED AND MADE DULY EFFECTIVE THIS DISTRUMENT THIS 2 1 AV OF MARCH, 2011.

Witness:

ASSIG) THESERGY HOLDENGS, LLC

Joseph II. Bojalad President and Managing Partner

ASSIGNEE AB I EGAL CH

NPAR. LLC Gardon O. Youri **Chiof Executive Officer** 

RECEIVED Office of Oil and Cos MAR 1 5 2017 MAR 1 5 2017 MV Dependentist Providential

http://129.71.117.225/printframe.aspx

Pages Omitted

ASN 24/430

a a shir

### BOROO24 PAGE 0430 STATE OF WEST VIRGINIA :

COUNTY OF MARSHALL

#### ASSIGNMENT OF OIL & GAS LEASES

### KNOW ALL MEN BY THESE PRESENTS THAT

TRIENERGY HOLDINGS, LLC 412 Beaver Street, 211 Hoor Sewickley, PA 15143

("Assignor")

for and in consideration of Ten Dollars (\$10.00) and other valuable consideration, the receipt and sufficiency of which is hereby acknowledged, does hereby sell, assign, convey, transfer and set over unto:

NPAR, LLC
NPAR, LLC 6802 W. Snowville Kd., Suite E
Brecksville, OH 44141
("Assignee")

A 100% WORKING INTEREST IN AND TO THOSE CERTAIN OIL AND GAS LEASES IN MARSHALL COUNTY, WEST VIRGINIA SET FORTH ON EXHIBIT "A", ATTACHED THEREOF (BACH INDIVIDUALLY A "LEASE" AND COLLECTIVELY THE "LEASES"); BUT EXCEPTING AND RESERVING UNTO ASSIGNOR IN AND TO FACH LEASE AN OVERBIDING ROYALTY FOULT TO THE DIFFERENCE BETWEEN 20% AND THE LESSOR'S ROYALTY PROVIDED IN FACH LEASE, ON A LEASE BY LEASE BASIS; BUT IN NO EVENT SHALL ASSIGNOR'S OVERRIDING ROYALTY BE GREATER THAN FOUR PERCENT OF 8/8THS (4% of 8/8<sup>th</sup>) OR LESS THAN TWO PERCENT OF 9/8THS (2% of 8/6<sup>th</sup>) IN ALL OIL, GAS, COALBED METHANE GAS AND ASSOCIATED HYDROCARBONS PRODUCED, SAVED AND SOLD FROM THE LEASES, SUBJECT TO A PROPORTIONATE REDUCTION BASED ON PARTIAL LEASEHOLD INTEREST, AS DESCRIBED BELOW.

Assignor's overriding royalty interest reserved hereunder shall be calculated and paid in the same manner as the Lessor's royalty provided for in the subject LEASE. Furthermore, if any LEASE covers less than a full mineral interest in the lands described therein or if Assignor owns less than a full interest in a given LEASE, then Assignor's overriding royalty related thereto shall be proportionately reduced accordingly.

Assignor covenants with and warrants to Assignee, its successors and assigns, that Assignor is the lawful owner of the interests in each LEASE, that Assignor has good and right authority to soll and convey the same, and that the LEASES are free and clear of all encumbrances by, through or under Assignor.

Assignee, by the acceptance of this Assignment, hereby agrees to be bound by and fulfill all of the terms, conditions, limitations and covenants of the each LEASE. Assigner's overriding royalty reserved interest hereunder shall extend to any and all extensions or renewals of each LEASE that may be acquired by Assignee, it successors and assigns.

This Assignment shall extend and inure to the benefit of Assignor's and Assigned's respective heiss executors, administrators, successors and assigns.

IN WITNESS WHEREOF, THE UNDERSIGNED HAVE SIGNED AND MADE DULY EFFECTIVE THIS

Witness	ASSIGNOR, TRIENERGY HOLDINGS, LLC RECEVENCE HOLDINGS, LLC Data Recarded 06/13/2011 DODACH 1988 Pages Recarded 13 Book Page 24-430
	Joseph E. Bojalad President and Managing Partner Additional \$7.00
ASSIGNEE	ASSIGNEE MAN
Witness:	MARTINE MARTINE

المحبين

4705101884mm

ASN 25/463 BOOK 0025 MGE 0463

STATE OF WEST VIRGINIA:

COUNTY OF MARSHALL

ASSIGNMENT OF OIL & GAS LEASES

### KNOW ALL MEN BY THESE PRESENTS THAT

### TRIENERGY HOLDINGS, LLC 412 Beaver Street, 2<sup>nd</sup> floor Scwickley, PA 15143 ("Assignor")

for and in consideration of Ten Dollars (\$10.00) and other valuable consideration, the receipt and sufficiency of which is hereby acknowledged, does hereby sell, assign, convey, transfer and set over unto:

#### NPAR, LLC 6802 W. Snowville Rd., Suite E Brecksville, OH 44141

("Assignee")

A 100% WORKING INTEREST IN AND TO THOSE CERTAIN OIL AND GAS LEASES IN MARSHALL COUNTY, WEST VIRGINIA SET FORTH ON EXHIBIT "A", ATTACHED HERETO AND MADE A PART HEREOF (EACH INDIVIDUALLY A "LEASE" AND COLLECTIVELY THE "LEASES"); BUT EXCEPTING AND RESERVING UNTO ASSIGNOR IN AND TO EACH LEASE AN OVERRIDING ROYALTY EDUCAT. THE DIFFERENCE HETWEEN 20% AND THE HESSOR'S ROYALTY PROVIDED IN EACH LEASE, ON A LEASE BY LEASE BASIS; BUT IN NO EVEN'S SHALL ASSIGNOR'S OVERRIDING ROYALTY BE GREATER THAN FOUR-PERCENT OF SMATHS. 15% OF METHANE GAS AND ASSOCIATED HYDROCARDIONS PRODUCED, SAVED AND SOLD FROM THE LEASES, SUBJECT TO A PROPORTIONATE REDUCTION BASED ON PARTIAL LEASEHOLD INTEREST, AS DESCRIBED BELOW.

Assignor's overriding royalty interest reserved hereunder shall be calculated and paid in the same manner as the Lessor's royalty provided for in the subject LEASE. Furthermore, if any LEASE covers less than a full mineral interest in the lands described therein or if Assignor owns less than a full interest in a given LEASE, then Assignor's overriding royalty related thereto shall be proportionately reduced accordingly.

Assignor covenants with and warrants to Assignee, its successors and assigns, that Assignor is the lawful owner of the interests in each LEASE, that Assignor has good and right authority to sell and convey the same, and that the LEASES are free and clear of all encumbrances by, through or under Assignor.

Assignee, by the acceptance of this Assignment, hereby agrees to be bound by and fulfill all of the terms, conditions, limitations and covenants of the each LEASE. Assigner's overriding royalty interest reserved hereunder shall extend to any and all extensions or renewals of each LEASE that may be acquired by Assignee, it successors and assigns.

This Assignment shall extend and inure to the benefit of Assignor's and Assignee's respective heirs, executors, administrators, successors and assigns.

IN WITNESS WHEREOF, THE UNDERSIGNED HAVE SIGNED AND MADE DULY BFPECTIVE THIS, INSTRUMENT THIS 312 DAY OF HUMAN - 2011

10X 89 10XLEY, PA 15143-0089 ASSIGNOB YHOLDINGS, LLC Witness: HOLDINGS, Rtur គ្គ Joseph E. Bojalad Jan Pest President and Managing Partner KARSHALL County 12:50:36 FN Instrument Ho 1308986 Date Recorded 08/04/2011 Docusent Type ASH Pages Recorded 10 ASSIGNEE Book-Page 25-463 Wilness: Recording Fee \$10.00 NPAR, LLC 'Additional \$7.00 8/5/2011 8/5/2011 WN DE Gordon O. Yonel Chief Executive Officer 03/24/2017

A Pages Omitted

### 4705101884m

ALE WASKED

ASN 25/449

STATE OF WEST VIRGINIA:

ASSIG

COUNTY OF MARSHALL

ASSIGNMENT OF OIL & GAS LEASES

MAX0025 MAE0449

### KNOW ALL MEN BY THESE PRESENTS THAT

### TRIENERGY HOLDINGS, LLC 412 Beaver Street, 2<sup>nd</sup> floor Sewickley, PA 15143 ("Assignor")

for and in consideration of Ten Dollars (\$10.00) and other valuable consideration, the receipt and sufficiency of which is hereby acknowledged, does hereby sell, assign, convey, transfer and set over unto:

NPAR, LLC. 6802 W. Snowville Rd., Suite E Brecksville, OH 44141 ("Assignee")

A 100% WORKING INTEREST IN AND TO THOSE CERTAIN OIL AND GAS LEASES IN MARSHALL COUNTY; WEST VIRGINIA SET FORTH ON EXHIBIT "A", ATTACHED HERETO AND MADE A PART HEREOF (EACH INDIVIDUALLY A "LEASE" AND COLLECTIVELY THE "LEASES"); BUT EXCEPTING AND RESERVING UNTO ASSIGNOR IN AND TO FACH LEASE AN OVERRIDING ROYALTY EQUAL TO THE DIFFERENCE BETWEEN 20% AND THE LESSOR'S ROYALTY PROVIDED IN FACH LEASE, ON A LEASE BY LEASE BASIS; BUT IN NO EVENT SHALL ASSIGNOR'S OVERRIDING ROYALTY BE CREATER THAN FOUR PERCENT OF 8/8THS (2% of 8/8<sup>th</sup>) IN ALL OIL, GAS, COALBED METHANE GAS AND ASSOCIATED HYDROCARBONS PRODUCED, SAVED AND SOLD FROM THE LEASES, SUBJECT TO A PROPORTIONATE REDUCTION BASED ON PARTIAL LEASEHOLD INTEREST, AS DESCRIBED BELOW..

Assignor's overriding royalty interest reserved hereunder shall be calculated and paid in the same manner as the Lessor's royalty provided for in the subject LEASE. Furthermore, if any LEASE covers less than a full mineral interest in the lands described therein or if Assignor owns less than a full interest in a given LEASE, then Assignor's overriding royalty related thereto shall be proportionately reduced accordingly.

Assignor covenants with and warrants to Assignee, its successors and assigns, that Assignor is the lawful owner of the interests in each LEASE, that Assignor has good and right authority to sell and convey the same, and that the LEASES are free and clear of all encumbrances by, through or under Assignor.


Assignee, by the acceptance of this Assignment, hereby agrees to be bound by and fulfill all of the terms, conditions, limitations and covenants of the each LEASE. Assignor's overriding royalty interest reserved hereunder shall extend to any and all extensions or renewals of each LEASE that may be acquired by Assignee, it successors and assigns.

This Assignment shall extend and inure to the benefit of Assignor's and Assigneo's respective heirs, executors, administrators, successors and assigns.

IN WITNESS WHEREOF, THE UNDERSIGNED HAVE SIGNED AND MADE DULY EFFECTIVE THIS

ICALEY, PA 15143-008 Y HOLDINGS, LLC Witness: HOLDING, E Joseph E. Bojalad Jan Pest President and Managing Partner NARSHALL County 12:48:53 FK Instrument Ho 1308985 PRECEIVI DIFICE OF OIL AND MAR 15 201 3/2014 DEParts Prote Date. Recorded 08/04/201 Document Type as ASSIGNEE Pages Recorded 14 Book-Page 25-449 Witness: Recording Fee \$14.00 Additional \$7.00 atrup h Div Gordon O. Yonci Environmenta **Chief Executive Officer** 03/24/2017

ages Omitud



•

03/24/2017

#### BOOK BAGEINSS 32

JIH BOURBEAU LAND SERVICE THC 11106 ST HMY 18 DUHNEAUT LAKE , PA 16316-3620

LUMYCHUI LMR

Jan Pest MARSHALL County 10:52:20 AM Instrument No 1317416 Date Recorded 01/26/2012 Document Type 086 Pages Recorded 65 Rock-Page 756-332 Recurding Fee \$65.00 Additional \$12,00

MARSHALL COUNTY, WEST VIROINIA

JUK0756 MDE0332

### CONVEYANCE Additional \$12.

This Conveyance (this "<u>Conveyance</u>") is dated as of August 5, 2011 (the "<u>Execution</u> <u>Date</u>"), by and between NPAR, LLC, a Delaware limited liability company ("<u>Grantor</u>"), on the one part, and Chevron U.S.A. Inc., a Pennsylvania corporation ("<u>Grantee</u>"), on the other part. Each of Grantor and Grantee are sometimes referred to herein individually as a "<u>Party</u>" and collectively as the "<u>Parties</u>."

Capitalized terms used but not defined herein shall have the respective meanings set forth in that certain Purchase and Sale Agreement (the "<u>PSA</u>"), dated as of July 6, 2011, by and between Grantor and Grantee.

#### ARTICLE I CONVEYANCE

Section 1.1 <u>Conveyance</u>. Subject to the terms and conditions hereof, with effect as of 7:00 a.m.; Eastern Time, on April 1, 2011 (the "<u>Effective Date</u>"), Grantor, for and in consideration of the sum of Ten Dollars (\$10.00) cash and other good and valuable consideration, the receipt and sufficiency of which are hereby acknowledged, hereby sells, transfers and conveys unto Grantee, and Grantee hereby accepts from Grantor, all of Grantor's right, title and interest in and to the following (collectively the "<u>Assets</u>"; but excepting and excluding, in all such instances, the Excluded Assets):

(a) All oil and gas leases, oil, gas and mineral leases, subleases and other leaseholds, royalties, overriding royaltics, net profits interests, mineral fee interests, carried interests and other rights to Hydrocarbons in place owned by Grantor in the Asset Areas, including those that are identified on <u>Exhibit A-1</u> (collectively, the "Leases"), subject to the depth limitations and other restrictions that may be set forth in the Leases;

(b) All pooled, communitized or unitized acreage which includes all or a part of any Lease (the "<u>Units</u>"), and all tenements, hereditaments and appurtenances belonging to the Leases and Units;

(c) All oil, gas, water, carbon dioxide or injection wells located on the Leases or Units, whether producing, shut-in or temporarily abandoned, including the interests in the wells shown on Exhibit A-2 (the "Wells");

(d) All flowlines, pipelines, gathering systems and appurtenances thereto located on the Leases or Units or used, or held for use, in connection with the operation of the

ſ

1111865779.1



March 13, 2017

WV Department of Environmental Protection Office of Oil & Gas 601 57<sup>th</sup> Street, SE Charleston, WV 25304 Attention: Laura Cooper

RE: Heaven Hill Unit 2-5HM

Subject: County Route 21/3 Road Crossing Letter

Dear Laura:

Tug Hill Operating, LLC (THO) hereby submits this letter as confirmation that THO has obtained the right to drill, extract and produce the minerals under Marshall County Route 21/3 in the area reflected on the Heaven Hill Unit 2-5HM well plat. THO has conducted a full title search in the relevant Court House to confirm its ownership under said County Route and is not currently aware of any recorded document that would suggest an ownership other than THO.

If your office has any questions or concerns regarding the contents of this letter, please do not hesitate to contact me directly at 304-689-7676, or by email at Jwhite@tug-hillop.com.

Sincerely,

onattan N. White

Jonathan White Regulatory Analyst – Appalachia Region Cell 304-689-7676 Email: jwhite@tug-hillop.com

Office of Officiance MAR 15201

4705101884



March 13, 2017

MS LAURA ADKINS WVDEP OFFICE OF OIL & GAS 601 57<sup>TH</sup> STREET SE CHARLESTON WV 25304-2345

VIA FEDEX

RE: Heaven Hill Unit 2-5HM – API No. 47-051-01884-00-00 – Meade District, Marshall County Request for Permit Modification Review and Approval (Lengthen lateral and revise bottom hole location)

Dear Laura:

Tug Hill Operating, LLC ("THO") would like to respectfully request a permit modification review of the above referenced and permitted well. THO is requesting to extend the length of the horizontal lateral resulting in a change to the bottom hole location ("BHL"). Please note that the revised BHL will require drilling through new leases; the revised Form WW-6A1 is enclosed, along with the following documents, which have been approved, if applicable, by the Department's Oil and Gas Inspector:

- **Revised Form WW-6A1** 
  - Includes two new leases (Tags "D"+"E") along revised lateral path and BHL
- **Revised Form WW-6B** 
  - 7) Revised formation depth
  - 8) Revised TVD
  - 18) Revised footage for drilling, intervals left in well and cement fill-up 0 RECEIVED
    - 13 3/8"
    - ×. 5 1/2"
- WW-6B WBD
  - Changed TVD
    - 13 3/8" н,
    - KOP .
    - **Pilot Hole**
    - Landing Point н.
  - Casing summary 0
    - Changed TVD and MD
      - Surface
      - Production
  - o Cement summary

Office of Oil and Gas

MAR 1 5 2017

WV Department of

Environmentel Fransision



- **Changed Sacks** .
  - Surface
  - . Production
- WW-6B revised well design and plan
- **Revised Well Site Safety Plan** 
  - CD with SSP PDF file
  - Hard copy of signed cover page
    - R. Revised the following items
      - Cover page and date
      - Updated site directions ٥
      - Well plat
      - Collision avoidance Updated spider map .
      - WW-6B .
      - Cement and casing program
      - WBD .
      - . Emergency notification list
- Water Management Plan modification made due the extending of the lateral (please forward)
- Area of review revised due to the extending of the lateral
- County and State Route mineral extraction letter, which was added to clarify that the laterals . revised location doesn't cross any new County Routes only County Route 21/3 as previously submitted.
- Revised Mylar Well plat
  - Extended lateral and BHL
  - o Lease acreage
  - TVD and MD

Please let me know if you have any questions, or require any additional information. Thank you in advance for your consideration of THO's permit modification request.

Sincerely,

matter White

RECEIVED Office of Oil and Gas

MAR 1 5 2.17

Environment

2 Page

03/24/2017

Jonathan White **Regulatory Analyst** 

Enclosures