

west virginia department of environmental protection

Office of Oil and Gas 601 57th Street, S.E. Charleston, WV 25304 (304) 926-0450 fax: (304) 926-0452

Jim Justice , Governor Austin Caperton , Cabinet Secretary www.dep.wv.gov

Wednesday, September 13, 2017 WELL WORK PERMIT Horizontal 6A / New Drill

TUG HILL OPERATING, LLC 550 BAILEY AVENUE, SUITE 510

FORT WORTH, TX 76107

Re: Permit approval for HEAVEN HILL 3-4HM 47-051-01947-00-00

This well work permit is evidence of permission granted to perform the specified well work at the location described on the attached pages and located on the attached plat, subject to the provisions of Chapter 22 of the West Virginia Code of 1931, as amended, and all rules and regulations promulgated thereunder, and to any additional specific conditions and provisions outlined in the pages attached hereto. Notification shall be given by the operator to the Oil and Gas Inspector at least 24 hours prior to the construction of roads, locations, and/or pits for any permitted work. In addition, the well operator shall notify the same inspector 24 hours before any actual well work is commenced and prior to running and cementing casing. Spills or emergency discharges must be promptly reported by the operator to 1-800-642-3074 and to the Oil and Gas Inspector.

Please be advised that form WR-35, Well Operators Report of Well Work is to be submitted to this office within 90 days of completion of permitted well work, as should form WR-34 Discharge Monitoring Report within 30 days of discharge of pits, if applicable. Failure to abide by all statutory and regulatory provisions governing all duties and operations hereunder may result in suspension or revocation of this permit and, in addition, may result in civil and/or criminal penalties being imposed upon the operators.

Per 35 CSR 4-5.2.g this permit will expire in two (2) years from the issue date unless permitted well work is commenced. If there are any questions, please feel free to contact me at (304) 926-0450.

James A. Martin Chief

Operator's Well Number: HEAVEN HILL 3-4HM Farm Name: RICKY L. WHITLATCH U.S. WELL NUMBER: 47-051-01947-00-00 Horizontal 6A / New Drill Date Issued: 9/13/2017

Promoting a healthy environment.

PERMIT CONDITIONS

047-051-01947

West Virginia Code § 22-6A-8(d) allows the Office of Oil and Gas to place specific conditions upon this permit. Permit conditions have the same effect as law. Failure to adhere to the specified permit conditions may result in enforcement action.

CONDITIONS

- This proposed activity may require permit coverage from the United States Army Corps of Engineers (USACE). Through this permit, you are hereby being advised to consult with USACE regarding this proposed activity.
- 2. If the operator encounters an unanticipated void, or an anticipated void at an unanticipated depth, the operator shall notify the inspector within 24 hours. Modifications to the casing program may be necessary to comply with W. Va. Code § 22-6A-5a (12), which requires drilling to a minimum depth of thirty feet below the bottom of the void, and installing a minimum of twenty (20) feet of casing. Under no circumstance should the operator drill more than one hundred (100) feet below the bottom of the void or install less than twenty (20) feet of casing below the bottom of the void.
- 3. When compacting fills, each lift before compaction shall not be more than 12 inches in height, and the moisture content of the fill material shall be within limits as determined by the Standard Proctor Density test of the actual soils used in specific engineered fill, ASTM D698, Standard Test Method for Laboratory Compaction Characteristics of Soil Using Standard Effort, to achieve 95 % compaction of the optimum density. Each lift shall be tested for compaction, with a minimum of two tests per lift per acre of fill. All test results shall be maintained on site and available for review.
- 4. Operator shall install signage per § 22-6A-8g (6) (B) at all source water locations included in their approved water management plan within 24 hours of water management plan activation.
- 5. Oil and gas water supply wells will be registered with the Office of Oil and Gas and all such wells will be constructed and plugged in accordance with the standards of the Bureau for Public Health set forth in its Legislative rule entitled *Water Well Regulations*, 64 C.S.R. 19. Operator is to contact the Bureau of Public Health regarding permit requirements. In lieu of plugging, the operator may transfer the well to the surface owner upon agreement of the parties. All drinking water wells within fifteen hundred feet of the water supply well shall be flow tested by the operator upon request of the drinking well owner prior to operating the water supply well.
- 6. Pursuant to the requirements pertaining to the sampling of domestic water supply wells/springs the operator shall, no later than thirty (30) days after receipt of analytical data provide a written copy to the Chief and any of the users who may have requested such analyses.
- 7. 24 hours prior to the initiation of the completion process the operator shall notify the Chief or his designee.
- 8. During the completion process the operator shall monitor annular pressures and report any anomaly noticed to the chief or his designee immediately.
- 9. If any explosion or other accident causing loss of life or serious personal injury occurs in or about a well or well work on a well, the well operator or its contractor shall give notice, stating the particulars of the explosion or accident, to the oil and gas inspector and the Chief, within 24 hours of said accident.
- 10. During the casing and cementing process, in the event cement does not return to the surface, the oil and gas inspector shall be notified within 24 hours.

API Number:

PERMIT CONDITIONS

.

047-051-01947

11. The operator shall provide to the Office of Oil and Gas the dates of each of the following within 30 days of their occurrence: completion of construction of the well pad, commencement of drilling, cessation of drilling, completion of any other permitted well work, and completion of the well. Such notice shall be provided by sending an email to DEPOOGNotify@wv.gov.

4705101947

WW-6B (04/15)

•

API NO. 47- 051 -OPERATOR WELL NO. Heaven Hill 3-4HM

Well Pad Name: Heaven Hill 3

STATE OF WEST VIRGINIA DEPARTMENT OF ENVIRONMENTAL PROTECTION, OFFICE OF OIL AND GAS WELL WORK PERMIT APPLICATION

1) Well Operator:	Tug Hill O	perating, LL	.C	494510851	Marshall	Meade	Glen Easton 7.5'
				Operator ID	County	District	Quadrangle
2) Operator's Wel	l Number: <u>H</u>	eaven Hill 3	-4HM	Well Pad	Name: Heave	en Hill 3	
3) Farm Name/Su	rface Owner:	Ricky L. W	/hitlato	h Public Road	d Access: Yea	ter Land C	R 21/11
4) Elevation, curre	ent ground:	1344'	Ele	evation, proposed j	post-construction	on: <u>1326'</u>	
5) Well Type (a) Gas <u>X</u>	(Dil	Unde	rground Storag	e	
O	ther						
(b)If Gas Sh	allow <u>x</u>		Deep			
	Ho	orizontal <u>X</u>			Ju 7/5	17	
6) Existing Pad: Y	es or No No)					
	•			pated Thickness a	-		
Marcellus is the t	arget formatio	n at a depth o	f 6724 -	- 6776' thickness of 5	52' and anticipate	ed pressure o	of approx. 3800 psi
8) Proposed Total	Vertical Dep	th: 6,876'		·			
9) Formation at To	otal Vertical I	Depth: One	ondaga	a			
10) Proposed Tota	l Measured I	Depth: <u>19,4</u>	414'	- <u></u> .			
11) Proposed Hori	zontal Leg L	ength: <u>12,2</u>	268'				
12) Approximate I	Fresh Water S	Strata Depths	S:	70', 1038'			·····-
13) Method to Det	ermine Fresh	Water Dept	ths: 0	ffset well reports or not	ticeable flow at the	flowline or wh	en need to start soaping
14) Approximate S	Saltwater Dep	oths: 2,167	t 	······			
15) Approximate	Coal Seam D	epths: Sew	ickly C	coal - 946' and Pit	tsburgh Coal ·	1031'	
16) Approximate 1	Depth to Poss	sible Void (c	oal mi	ne, karst, other): <u>1</u>	None anticipat	ed	
17) Does Proposed directly overlying					No		
(a) If Yes, provid	le Mine Info:	Name:	Marsł	nall County Coal	Co. / Marshall	County Mi	ne
· · · · · · · ·		Depth:	1031'	TVD and 313' su	ibsea level	· <u>· · · · · · · · · · · · · · · · · · </u>	
		Seam:	Pittsb	ourgh #8			·····
		Owner:	Murra	ay Energy / Conso	olidated Coal (Co.	

API NO. 47-_051 ____ OPERATOR WELL NO. _Heaven Hill 3-4HM Well Pad Name: _Heaven Hill 3

WW-6B (04/15)

18)

CASING AND TUBING PROGRAM

TYPE	Size (in)	<u>New</u> or <u>Used</u>	<u>Grade</u>	<u>Weight per ft.</u> (lb/ft)	<u>FOOTAGE: For</u> <u>Drilling (ft)</u>	INTERVALS: Left in Well (ft)	<u>CEMENT:</u> <u>Fill-up</u> <u>(Cu. Ft.)/CTS</u>
Conductor	30"	NEW	BW	BW	125'	120'	259FT^3(CTS)
Fresh Water	13 3/8"	NEW	H40	48#	1,130'	1,120'	1128ft^3(CTS)
Coal	13 3/8"	NEW	H40	48#	1,130'	1,120'	1128ft^3(CTS)
Intermediate	9 5/8"	NEW	J55	36#	2,810'	2,800'	917ft^3(CTS)
Production	5 1/2"	NEW	P110	20#	19,414'	19,404'	4943ft^3(CTS)
Tubing	2 3/8"	NEW	N80	4.7#		6,251'	
Liners		L					

Ju 1/5/17

TYPE	Size (in)	<u>Wellbore</u> Diameter (in)	<u>Wall</u> <u>Thickness</u> <u>(in)</u>	<u>Burst Pressure</u> (psi)	Anticipated Max. Internal Pressure (psi)	<u>Cement</u> <u>Type</u>	<u>Cement</u> <u>Yield</u> (cu. ft./k)
Conductor	30"	36"	1.0	2,333	1,866	CLASS A	1.2
Fresh Water	13 3/8"	17 1/2"	.33	1,730	1,384	SEE #24	1.2
Coal	13 3/8"	17 1/2"	.33	1,730	1,384	SEE#24	1.2
Intermediate	9 5/8"	12 1/4"	.352	3,520	2,816	SEE#24	1.19
Production	5 1/2"	8 7/8_8 3/4	.361	12,640	10,112	SEE#24	1.17/1.19
Tubing	2 3/8"		.19	11,200	8,960		
Liners							

PACKERS

Kind:	N/A	· · · · · · · · · · · · · · · · · · ·	
Sizes:	N/A		
Depths Set:	N/A		

WW-6B (10/14) API NO. 47-<u>051</u>-OPERATOR WELL NO. <u>Heaven Hill 3-4HM</u> Well Pad Name: Heaven Hill 3

19) Describe proposed well work, including the drilling and plugging back of any pilot hole:

Drill through the Marcellus and TD Pilot Hole 100' into the Onondaga. Log vertical section and run a solid cement plug back to proposed KOP. Drill curve and lateral per proposed well plan, run and cement production casing. Perform CBL from 60 deg to surface, make cleanout run, and stimulate.

20) Describe fracturing/stimulating methods in detail, including anticipated max pressure and max rate:

Well to be completed with approximately 30,670,000 lb prop and approximately 474,181 bbl of water. Max rate = 80 bpm; max psi = 9,000#.

21) Total Area to be disturbed, including roads, stockpile area, pits, etc., (acres): 18.43

22) Area to be disturbed for well pad only, less access road (acres): 7.15

23) Describe centralizer placement for each casing string:

Will run 3 centralizers on surface casing at equal distance. Intermediate will have 1 centralizer every other joint. Production casing will have one centralizer every other joint in lateral, one centralizer every joint through curve, one centralizer every other joint to surface.

24) Describe all cement additives associated with each cement type:

*See Attachment

25) Proposed borehole conditioning procedures:

Will circulate a minimum of 3 hours at TD, short trip to curve, circulate bottoms up, check for flow, POOH

*Note: Attach additional sheets as needed.

WW-6B Attachment to #24

Conductor, Coal and Fresh Water Casing Cement:

Premium NE-1 + 2% CaCl

-Premium NE-1 – Class A Portland API Spec -CaCl – Calcium Chloride

Intermediate Casing:

Premium NE-1 + 2% bwoc CaC1₂ + 46.5% Fresh Water -Premium NE-1 – Class A Portland API spec -CaCl₂ – Calcium Chloride -Cello Flake – Fluid Loss Preventer

Kick Off Plug:

Class H Cement + 1% CD-32 + .7% Sodium Metasilicate + .1% R-3 + .75 gal/100sk FP-13L + 38% Fresh Water -Class H – Increased Compressive Strength Cement -Sodium Metasilicate – Free Water Control; Early Strength Additive -R-3 – Cement Retarder -FP-13L – Anti-Foaming Agent -CaCl₂ – Calcium Chloride -Cello Flake – Fluid Loss Preventer

Production Casing Cement:

<u>Lead</u>: 50:50 (Poz:Premium NE-1) + .2% R-3 + .2% MPA-170 + .75 gal/100sk FP-13L <u>Tail</u>: Premium NE-1 + .1% bwoc ASA-301 + 60lb/sk ASCA-1 + .35% bwoc BA-10A + .25% bwoc MPA-170, 44 lb sack + .5% bwoc R-3 + .75 gals/100sk FP-13L

-Poz – Fly Ash -Premium NE-1 – Class A Portland API spec -R-3 – Cement Retarder -MPA-170 – Gelling Agent -FP-13L – Anti-Foaming Agent -ASA-301 – Free Water Control Agent -BA-10A – Bonding Agent -ASCA-1 – Solubility Additive

4705101947

Operator's Well No. Heaven Hill 3-4HM

Area of Review

Sources of information to Support 35CSR8 - 5.11: 9.3 et seq.

Description of process to identify potential pathways for well communication during hydraulic fracturing activities.

Data Sources Reviewed:

1. IHS Well Data service: Public nationwide data service that pulls directly from State agency Oil and Gas databases

2. Farm Maps

3. Topo Maps: Recent and older (contact WVGES)

4. Check with DPS

Contacted Devin Ducoeur 724-705-0444, <u>dducoeur@dpslandservices.com</u> DPS GIS (12/19/2016) to have him make maps of the wellbores with his information. DPS utilizes WVGES maps for their mapping seems it as the best publicly available. See attached map he provided.

Request maps for:

1. Wellbore with IHS All Wells Layer

2. Map with Farm lines overlain and any well spots identified on Farm Maps

3. More recent (1970s vintage) topos and older topos

Discussion with Phil Dinterman WVGES GIS Department (7/15/2016)

- WVGES has plotted every well spot they have access to and are aware of with that contains a coordinate. 30000, 70000, and 90000 series wells are available via the WVGES online map. Some locations aren't great due to vintage and manipulation of maps through time
- 30000 series any well drilled prior to 1929 APIs were not assigned to original wells
- 70000 series Well spots pulled from old Farm line maps that the WVGES has access to
- 90000 series Any sources that the WVGES has access that shows a well spot but has no additional supporting information. DEP does not have 90000 series on their maps.
- There can be duplication between wells in the 3 series
- Phil indicated that other Operators are providing a screenshot of the WVGES map with their planned well and using that for permits

Page 1 of 5

OFFICE OF DIL AND GAS JUL OF 2017


Permit well - Heaven Hill 3-4HM

Wells within 500' Buffer

Note: Well spots depicted on Area of Review map (page 3) are derived from State held coordinates. The spots may differ from those depicted on the Well Plat because the Plat locations represent actual field surveyed locations. Please refer to the Plat for surveyed well spots

API Number	Operator Name	Total Depth	Perforated Fms	Producing zones not perforated	Is this well "known or reasonably expected to penetrate a depth that could be within the range of Fracture propagation"? 1000' is max limit I would assign to wells that might be within in range of fracture propagation	Comments
					Unknown but unlikely,	
4705170645	Unknown	Unknown	Unknown	Unknown	Probably an old shallow well Unknown but unlikely,	Old well, records are incomplete
4705100847	McElroy Coal Co.	Unknown	Unknown	Unknown	well	Well records are incomplete, plug date 2/18/2000
	Here Matural Con				Unknown but unlikely,	Well records are incomplete, plug
4705100846	Hope Natural Gas Co.	Unknown	Unknown	Unknown	well Unknown but unlikely,	Well records are incomplete, plug date 12/12/1999
4705100855	Hope Natural Gas Co.	Unknown	Unknown	Unknown		Old well, records are incomplete, plug date 10/10/2000
4705100593	McElroy Coal Co.	2521	Gordon	Unknown	No. TVD depth of well is too shallow to be within Range of potential Fracture propagation from Marcellus wells	Plug date 2/20/2004
	Hope Natural Gas		Unknown, likley		No. TVD depth of well is too shallow to be within Range of potential Fracture propagation	
4705170160	Co.	2470	Gordon	Unknown	from Marcellus wells	Well Records are incomplete
WVGES	Select County: (051) Marsha Enter Permit #: 70645 Get Data Reset	Select datatyp		Plugging Usage Notes y Sample Disclaimer	alasora Janoa C	
"Pipeline"		Cor of stration		Bim Hole Loc VINGES Man		
WV Geological & Economic S	Anw Man	We	I: County = 51	Permit = 70645	Report Time: The	
Wy Gesiopical & Economic S ocation Information: V PP COUNTY PERI 765170645 Marshail 7054 here is no Bottom Hole		We	I: County = 51	Permit = 70645	Report Time: The	
WV Gesopial & Economic S ocation Information: <u>V</u> Pr COUNTY PER 705170645 Marsaell 7064 here is no Bottom Hole	Any Map MIT TAX DISTRICT QUAD_75 IS Mease Gien Easten Location data for this well	Wel QUAD_15 LAT_DO LO Cameron 39.804238 -8	I: County = 51	Permit = 70645		
WV Gesopical & Economic B ocation Information: <u>V</u> UP COUNTY PERI TOTOLOGY METATA TO DURING COUNTY PERI TOTOLOGY AND TOTOLOGY DURING COUNTY OF TOTOLOGY COUNTY OF TOTOLOGY COUNTY OF TOTOLOGY COUNTY OF TOTOLOGY COUNTY OF TOTOLOGY	View Map MIT TAX DISTRICT QUAD 75 9 Messe Grien Estion Location data for this well FIX STATUS SURFACE OWNE own Prov Map EJ Jones	Wel GUAD_15 LAY_DO LC Cameron 30 804238 -8 IR WELL_NUM CO_NUM 1275	I: County = 61	MINERAL_OWN OPERATOR_AT_COMP		
WV Gesopies & Economic B ocation Information: COUNTY PERI To COUNTY PERI STORED & Market To COUNTY PERI To To COUNTY PERI To TO COUNTY TO TO TO TO TO TO COUNTY TO T	Ann Yac, District Guad, 74 MY Yac, District Guad, 74 S Massa Gan Baston Location data for this well Fix Status Suliface_owne on Prov Map E Jones Or Filey Datum Field Def	Wel GUAD_15 LAY_DO LC Cameron 30 804238 -8 IR WELL_NUM CO_NUM 1275	I: County = 51	MINERAL_OWN OPERATOR_AT_COMP	LETION PROP_V	
WV Gesopical & Economic B ocation Information: <u>V</u> UP COUNTY PERI TOTOLOGY METATA TO DURING COUNTY PERI TOTOLOGY AND TOTOLOGY DURING COUNTY OF TOTOLOGY COUNTY OF TOTOLOGY COUNTY OF TOTOLOGY COUNTY OF TOTOLOGY COUNTY OF TOTOLOGY	Any Map MY TAX (DISTRICT GUAD_75 5 Mass Gine Bation Location data for this well Fix STATUS SURFACE_OWNE on Provide Elicent C_DT ELEV DATUM FIELD DEE this well	Wel GUAD_15 LAY_DO LC Cameron 30 804238 -8 IR WELL_NUM CO_NUM 1275	I: County = 51	Permit = 70645	LETION PROP_V	
WV Gesopial & Economic B ocation Information: COUNTY PERI To COUNTY PERI COUNTY PERI TO TOTAL AND COUNTY PERI TO TOTAL AND COUNTY OF THE TO COUNTY COUNTY OF THE TO COUNTY OF THE NET TOTAL AND THE TOTAL TO COUNTY OF THE NET TOTAL AND THE TOTAL	Any Map MY TAX (DISTRICT GUAD_75 5 Mass Gine Bation Location data for this well Fix STATUS SURFACE_OWNE on Provide Elicent C_DT ELEV DATUM FIELD DEE this well	Wei GUAD_15 LAY_DO LC General 30 804238 -8 IR WELL_NUM CO_NUM 1273 SPEST_FM DEEPEST_FM	I: County = 51	MINERAL_OWN OPERATOR_AT_COMP MINERAL_OWN OPERATOR_AT_COMP UNDERAT_CAISS TYPE RIG CMP_ Caissified net symbols connear owner	LETION PROP_V	
WV Gesogical & Economic 8 ocation Information: V VI COUNTY PERI 725170645 Manhael 7054 here is no Bottom Hole Winer Information: VI TOMA Sector Sector VI COMPONING AND AND AND VI COMPONING AND AND VI COMPONING AND AND AND NAME OF Sector here is no Production C here is no Production C	Any Map MIT TAX (DISTRICT GUAD_75 5 Wass Guar Baston Location data for this well FIX STATUS SURFACE_OWNE on Prov Was E Jonas 0_DT ELEV DATUM FIELD DEF this well Bas data for this well	Wei GUAD_15 LAT_DD LC Carreron 30 504238 -8 IR WELL_NUM CO_MUN 1273 EFEST_FM DEEPEST_FM Operators may have r	I: County = 51	Permit = 70645	LETION PROP_V	
WV Gesogical & Economic 8 ocation Information: V VI COUNTY PERI 725170645 Manhael 7054 here is no Bottom Hole Winer Information: VI TOMA Sector Sector VI COMPONING AND AND AND VI COMPONING AND AND VI COMPONING AND AND AND NAME OF Sector here is no Production C here is no Production C	Any Map MIT TAX (DISTRICT GUAD_75 5 Verse Gare Earlon Calcolation data for this well Fix STATUS SURFACE_OWNE Cont Ficty DATUM Fields DEF this well Sas data for this well Di data for this well ** some IGL data for this well ** some	Wei GUAD_15 LAT_DD LC Carreron 30 504238 -8 IR WELL_NUM CO_MUN 1273 EFEST_FM DEEPEST_FM Operators may have r	I: County = 51	Permit = 70645	LETION PROP_V	
WV Gesopial & Bonnens B ocation Information: V VI COUNTY PERI 725170645 Manhael 7054 here is no Bottom Hole where Information: VI COMPONENT SUPP 725170645 Michael Andrew VI COMPONENT SUPP Net State State State here is no Production C here is no Production N	Any Map MIT TAX (DISTRICT GUAD_75 5 Vesse Gan Estion Calcolation data for this well Fix STATUS SURFACE_OWNE on Prov Map EJJones 0_DT ELEV DATUM FIELD DEF this well Sas data for this well ** some IGL data for this well	Wei GUAD_15 LAT_DD LC Carreron 30 504238 -8 IR WELL_NUM CO_MUN 1273 EFEST_FM DEEPEST_FM Operators may have r	I: County = 51	Permit = 70645	LETION PROP_V	
WV Gesegiai & Economis B ocation Information: V VI COUNTY PERI 725170645 Marinae: 7054 here is no Bottom Hole where Information: VI COMP DT SWF 725170645 Microsoft SWF Total Teleform VI CMP DT SWF here is no Production C here is no Production N here is no Pstubgraphy	Any Map MIT TAX (DISTRICT GUAD_75 5 Vesse Gan Easten Case Easten Case Control data for this well Any TATUS SURFACE Control on Prov Map E Jones O_DT ELEV DATUM FIELD DEF this well Di data for this well ** some IGL data for this well ** some data for this well Log) data for this well Log) data for this well	Wei GUAD_15 LAT_DD LC Carreron 30 504238 -8 IR WELL_NUM CO_MUN 1273 EFEST_FM DEEPEST_FM Operators may have r	I: County = 51	Permit = 70645	LETION PROP_V	

OFFICE OF OIL AND GAS JUL OF 2017



OFFICE OF OTH AND

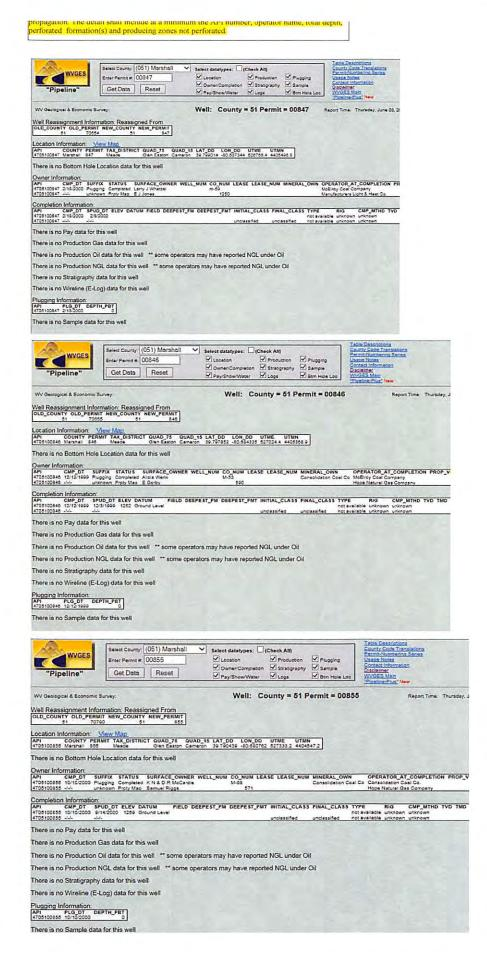
6.00

201

6

1100

Page 2 of 5



RECEIVED Office of Oil and Gas

JUL 07 2017

WV Department of Environmental Protection

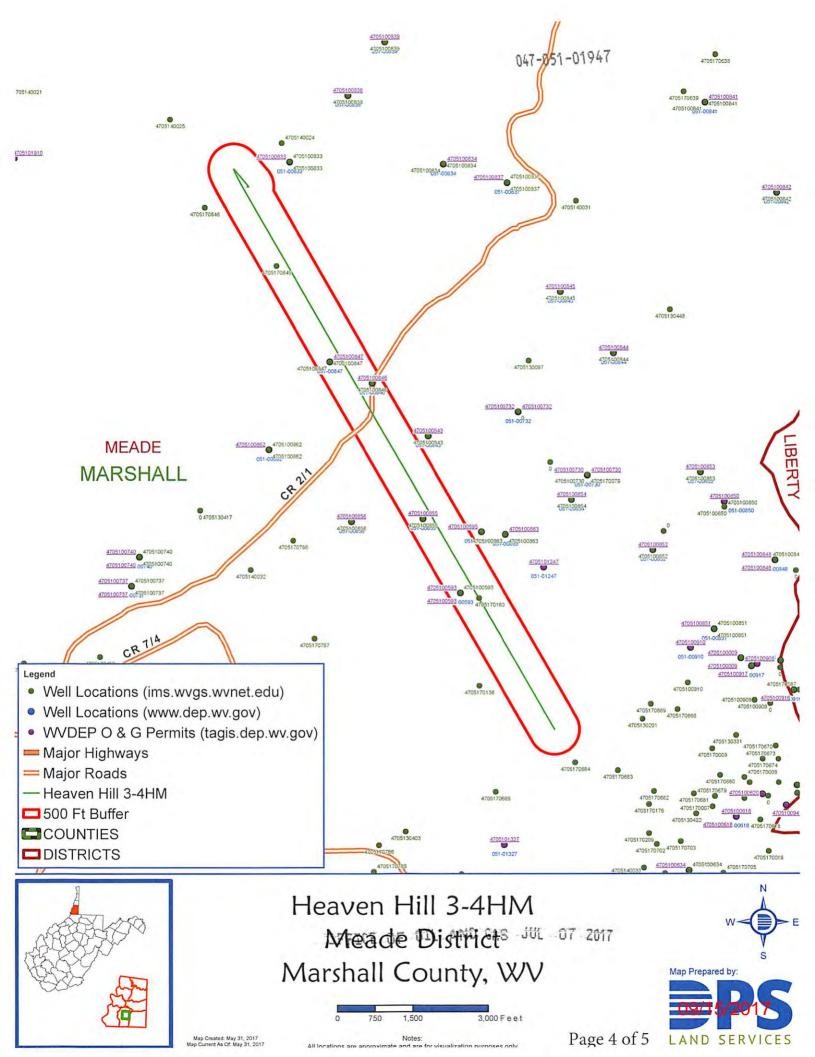
Swint County (051) Marshall Sebet desarper: Cross All Cross All "Pipeline" Sebet County (051) Marshall Sebet desarper: Cross All Cross All "Pipeline" Cost Data Reset Sebet County (051) Marshall Cost Control of Con	
W/ Geological & Economic Survey Well: County = 51 Permit = 00593 Report Time Trunkley, June 08, 2017 127:32 PM	
Location Information: View Mod API COURTY FERMIT TAX_DISTRICT GUAD_TS GUAD_TS LAT_DD LON_DD UTME UTMM 12/512/05/31 Warmel 520 Means Genergin, 19/76/31 40 671127 6275010 44240274	
There is no Bottom Hole Location data for this well	
Overeinformation: An CHAP of Suffix Status Suffixed over the Suffixed over the Suffixed And Suffixed S	
Completion Information. NM Cear OF SMPUD OF EAV DATUM FIELD DEEPEST / ME DEEPEST / MET MITAL, CLASS TIMAL, CLASS TYPE R00 CMP_MTHD TVD TF 4728100381 10.51924	
There is no Pay data for this well	
There is no Production NGL data for this well ** some operators may have reported NGL under Oil	
There is no Stratgraphy data for this well	
There is no Wireline (E-Log) data for this well Plugging Information: API PLG_OF DEFTN_PET ATTOTOTOS 200004	
There is no Sample data for this well	
WVGES Select County: [051] Marshall Select datatypes: [Check All) Tatch Describers Providence Sature Marshall Tatch Describers Providence Sature Marshall Content formations Content formations "Pippeline" Select County: [051] Marshall Select datatypes: [Check All) Entry Parmit #, [20160 Entry Parmit #, [20160 Entry Parmit #, [20160 [20160 [20160 [20160 [20160 [20160 [20100	
WV Geological & Economic Survey: Well: County = 51 Permit = 70160 Report Time: Thursday, June 08, 2017 2 ft	1
Location Information: <u>View Map</u> API COUNTY FERMIT TAX_DISTRICT GUAD_75 GUAD_15 LAT_DO LON OD UTME UTMN C20210100 Marsham 70100 Marsha Glan Essan Carrann 20.78500 40.070513 3 4454005 7	4
There is no Bottom Hole Location data for this well	1
Owner Information:	1
API CMP_DT SUFFIX STATUS SUFFACE_OWNER WELL_NUM CO NUM LEASE LEASE_NUM MINERAL_OWN OPERATOR_AT_COMPLETION PROP_VO PROP_TRGT_FM L'2021T0100 Coignet Completed John W Week M-43 Weeking Natural OIL CO. The	1
Completion Information: API CMP_OT SPUD_OT ELEV DATUM FIELD DEEPEST_FM DEEPEST_FMT INITIAL_CLASS FINAL_CLASS TYPE Rig CMP_MTHD TVD TMD NEW_FTG G_BEF 1760170100 - 0.4	}
There is no Pay data for this well	i i i i i i i i i i i i i i i i i i i
There is no Production Gas data for this well	
There is no Production Oil data for this well ** some operators may have reported NGL under Oil	
There is no Production NGL data for this well ** some operators may have reported NGL under Oil	
There is no Stratigraphy data for this well	e
There is no Wireline (E-Log) data for this well	
There is no Plugging data for this well	
There is no Sample data for this well	

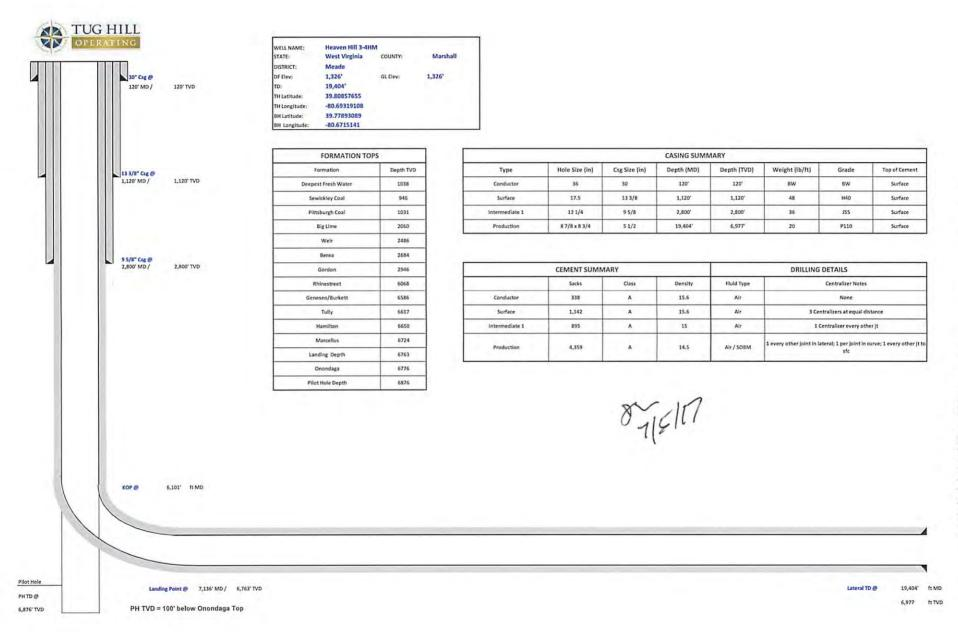
Page 4 of 5

OFFICE OF OIL AND GAS JUL OF 2017

ANNY

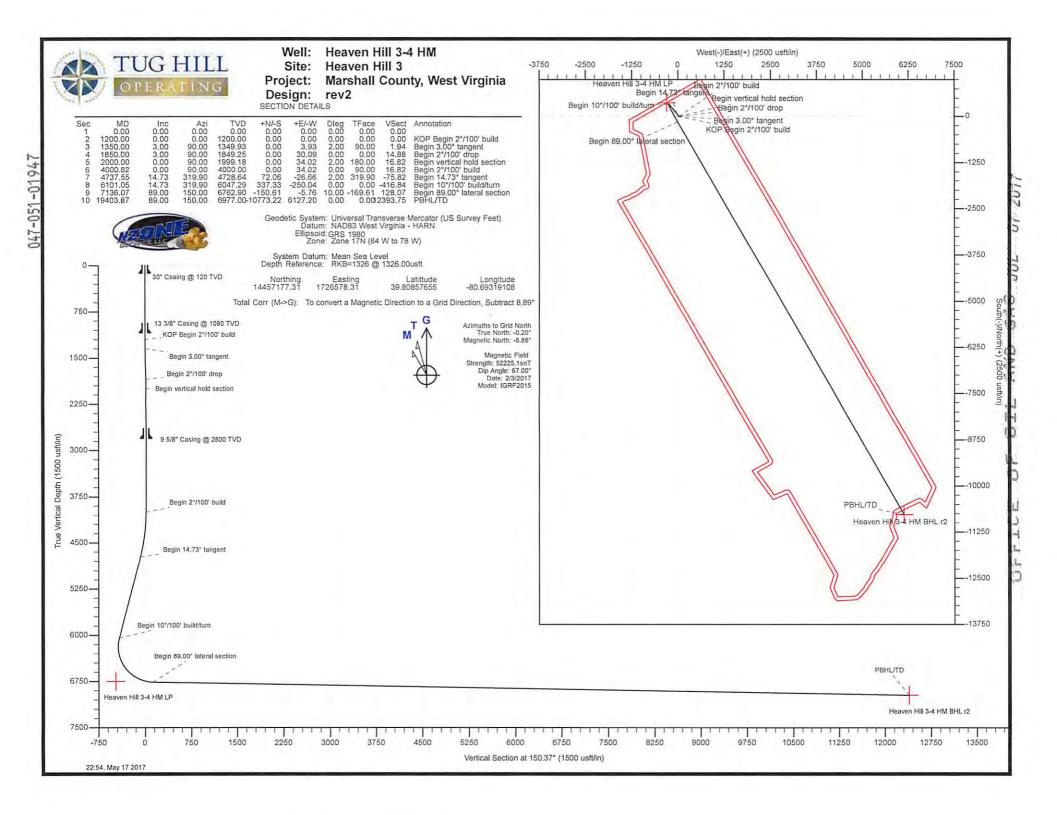
OFFICE OF DIL AND GAS JUL OF 2017





OFFICE OF OIL AND GAS JUL OF 2017

047-051-01947





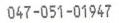
Planning Report - Geographic

047-051-01947

Database: Company: Project: Site: Well: Wellbore: Design:	DB_Jul2216dt_ Tug Hill Operat Marshall Count Heaven Hill 3-4 Original Hole rev2	ing LLC y, West Virgin	ia	TVD Ref MD Refe North R			RKB=132	ven Hill 3-4 H 6 @ 1326.00 6 @ 1326.00 Curvature	usft	
Project	Marshall County	, West Virginia	3	and a state of the		and starting t				1
Geo Datum:	Universal Transve NAD83 West Virg Zone 17N (84 W t	inia - HARN	(US Survey Feet)	System D	Datum:		Mean Sea L	evel		
Site	Heaven Hill 3			1.20						
Site Position: From: Position Uncertainty:	Lat/Long		Northing: Easting: Slot Radius:		57,178.77 usft 26,571.98 usft 13-3/16 "	Latitude Longitu Grid Co				39.80858066 -80.69321366 0.20
Well	Heaven Hill 3-4 H	HM								
Well Position	+N/-S +E/-W	0.00 usft 0.00 usft	Northing: Easting:		14,457,177.3 1,726,578.3		Latitude: Longitude:			39.8085765 -80.6931910
Position Uncertainty		0.00 usft	Wellhead Ele	vation:	0.0	0 usft	Ground Leve	d:		1,326.00 ust
Wellbore	Original Hole									. In the second s
Magnetics	Model Name	9	Sample Date		nation °)		Dip Angle (°)		Field Strength (nT)	
	IGRF	2015	2/3/2017		-8.69		67	.00	52,225.0594	0637
Design	rev2									
Audit Notes: Version:			Phase:	PLAN	ті	e On Dep	th:	0.00		
Vertical Section:		and the second se	om (TVD) sft)	+N/-S (usft)		E/-W usft)		Direction (°)		
		0.	00	0.00	C	0.00		150.37		
Plan Survey Tool Pro		Date 5/17/20	017							
Depth From (usft)	Depth To (usft) Si	urvey (Wellbo	re)	Tool Name		Rema	rks			
1 0.00	19,403.87 re	v2 (Original H	ole)	MWD MWD - Star	ndard					



Planning Report - Geographic



Database:	DB_Jul2216dt_v14	Local Co-ordinate Reference:	Well Heaven Hill 3-4 HM
Company:	Tug Hill Operating LLC	TVD Reference:	RKB=1326 @ 1326.00usft
Project:	Marshall County, West Virginia	MD Reference:	RKB=1326 @ 1326.00usft
Site:	Heaven Hill 3	North Reference:	Grid
Well:	Heaven Hill 3-4 HM	Survey Calculation Method:	Minimum Curvature
Wellbore:	Original Hole		
Design:	rev2		

Plan Sections

Measured Depth (usft)	Inclination (°)	Azimuth (°)	Vertical Depth (usft)	+N/-S (usft)	+E/-W (usft)	Dogleg Rate (°/100usft)	Build Rate (°/100usft)	Turn Rate (°/100usft)	TFO (°)	Target
(usit)	0		(usit)	(usic)	(usit)	(modulity	(710000510)	(110000510)	0	langer
0.00	0.00	0.00	0.00	0.00	0.00	0.00	0.00	0.00	0.00	
1,200.00	0.00	0.00	1,200.00	0.00	0.00	0.00	0.00	0.00	0.00	
1,350.00	3.00	90.00	1,349.93	0.00	3.93	2.00	2.00	0.00	90.00	
1,850.00	3.00	90.00	1,849.25	0.00	30.09	0.00	0.00	0.00	0.00	
2,000.00	0.00	90.00	1,999.18	0.00	34.02	2.00	-2.00	0.00	180.00	
4,000.82	0.00	90.00	4,000.00	0.00	34.02	0.00	0.00	0.00	90.00	
4,737.55	14.73	319.90	4,728.64	72.06	-26.66	2.00	2.00	0.00	319.90	
6,101.05	14.73	319.90	6,047.29	337.33	-250.04	0.00	0.00	0.00	0.00	
7,136.07	89.00	150.00	6,762.90	-150.61	-5.76	10.00	7.18	-16.42	-169.61	
19,403.87	89.00	150.00	6,977.00	-10.773.22	6,127.20	0.00	0.00	0.00	0.00	Heaven Hill 3-4 HM

OFFICE OF OIL AND GAS JUL OF 2017

1500



Planning Report - Geographic

Database:	DB_Jul2216dt_v14	Local Co-ordinate Reference:	Well Heaven Hill 3-4 HM
Company:	Tug Hill Operating LLC	TVD Reference:	RKB=1326 @ 1326.00usft
Project:	Marshall County, West Virginia	MD Reference:	RKB=1326 @ 1326.00usft
Site:	Heaven Hill 3	North Reference:	Grid
Well:	Heaven Hill 3-4 HM	Survey Calculation Method:	Minimum Curvature
Wellbore:	Original Hole		
Design:	rev2		

Planned Survey

Depth	Inclination	Azimuth	Vertical Depth	+N/-S	+E/-W	Map Northing	Map Easting		
(usft)	(°)	(°)	(usft)	(usft)	(usft)	(usft)	(usft)	Latitude	Longitude
0.00	0.00	0.00	0.00	0.00	0.00	14,457,177.31	1,726,578.31	39.80857655	-80.6931
100.00	0.00	0.00	100.00	0.00	0.00	14,457,177.31	1,726,578.31	39.80857655	-80.6931
200.00	0.00	0.00	200.00	0.00	0.00	14,457,177.31	1,726,578.31	39.80857655	-80.6931
300.00	0.00	0.00	300.00	0.00	0.00	14,457,177.31	1,726,578.31	39.80857655	-80.6931
400.00	0.00	0.00	400.00	0.00	0.00	14,457,177.31	1,726,578.31	39,80857655	-80.6931
500.00	0.00	0.00	500.00	0.00	0.00	14,457,177.31	1,726,578.31	39,80857655	-80.6931
600.00	0.00	0.00	600.00	0.00	0.00	14,457,177.31	1,726,578.31	39.80857655	-80.6931
700.00	0.00	0.00	700.00	0.00	0.00	14,457,177.31	1,726,578.31	39.80857655	-80.6931
800.00	0.00	0.00	800.00	0.00	0.00	14,457,177.31	1,726,578.31	39.80857655	-80.6931
900.00	0.00	0.00	900.00	0.00	0.00	14,457,177.31	1,726,578.31	39.80857655	-80.6931
1,000.00	0.00	0.00	1,000.00	0.00	0.00	14,457,177.31	1,726,578.31	39.80857655	-80.6931
1,100.00	0.00	0.00	1,100.00	0.00	0.00	14,457,177.31	1,726,578.31	39.80857655	-80.6931
1,200.00	0.00	0.00	1,200.00	0.00	0.00	14,457,177.31	1,726,578.31	39.80857655	-80.6931
KOP Bec	jin 2°/100' bui	ld							
1,300.00	2.00	90.00	1,299.98	0.00	1.75	14,457,177.31	1,726,580.06	39.80857654	-80.6931
1,350.00	3.00	90.00	1,349.93	0.00	3.93	14,457,177.31	1,726,582.24	39.80857651	-80.6931
	00° tangent								
1,400.00	3.00	90.00	1,399.86	0.00	6.54	14,457,177.31	1,726,584.86	39.80857649	-80.6931
1,500.00	3.00	90.00	1,499.73	0.00	11.78	14,457,177.31	1,726,590.09	39.80857644	-80.6931
1,600.00	3.00	90.00	1,599.59	0.00	17.01	14,457,177.31	1,726,595.32	39.80857639	-80.6931
1,700.00	3.00	90.00	1,699.45	0.00	22.24	14,457,177.31	1,726,600.56	39.80857634	-80.6931
1,800.00	3.00	90.00	1,799.31	0.00	27.48	14,457,177.31	1,726,605.79	39.80857629	-80.6930
1.850.00	3.00	90.00	1,849.25	0.00	30.09	14,457,177.31	1,726,608.41	39.80857627	-80.6930
	/100' drop	00.00	1,010.20	0.00	00.00	11,107,111,01	1,7 20,000111		
1,900.00	2.00	90.00	1,899.20	0.00	32.28	14,457,177.31	1,726,610.59	39.80857625	-80.6930
2,000.00	0.00	90.00	1,999.18	0.00	34.02	14,457,177.31	1,726,612.33	39.80857623	-80.6930
			1,555.10	0.00	04.02	14,407,177.01	1,720,012.00	00.00007020	00.0000
2,100.00	ertical hold se 0.00	0.00	2,099.18	0.00	34.02	14,457,177.31	1,726,612.33	39.80857623	-80.6930
	0.00	0.00	2,199.18	0.00	34.02	14,457,177.31	1,726,612.33	39.80857623	-80.6930
2,200.00	0.00	0.00	2,199.18	0.00	34.02	14,457,177.31	1,726,612.33	39.80857623	-80.6930
	0.00	0.00	2,299.18	0.00	34.02	14,457,177.31	1,726,612.33	39.80857623	-80.6930
2,400.00	0.00	0.00	2,399.18	0.00	34.02	14,457,177.31	1,726,612.33	39.80857623	-80.6930
2,500.00	0.00	0.00	2,499.18	0.00	34.02	14,457,177.31	1,726,612.33	39.80857623	-80.6930
2,600.00		0.00		0.00	34.02	14,457,177.31	1,726,612.33	39.80857623	-80.6930
2,700.00	0.00	0.00	2,699.18	0.00	34.02	14,457,177.31	1,726,612.33	39.80857623	-80.6930
2,800.00	0.00		2,799.18					39.80857623	-80.6930
2,900.00	0.00	0.00	2,899.18	0.00	34.02	14,457,177.31	1,726,612.33	39.80857623	-80.6930
3,000.00	0.00	0.00	2,999.18	0.00	34.02	14,457,177.31	1,726,612.33 1,726,612.33	39.80857623	-80.6930
3,100.00	0.00	0.00	3,099.18	0.00	34.02	14,457,177.31			-80.6930
3,200.00	0.00	0.00	3,199.18	0.00	34.02	14,457,177.31	1,726,612.33	39.80857623 39.80857623	-80.6930
3,300.00	0.00	0.00	3,299.18	0.00	34.02	14,457,177.31	1,726,612.33	39.80857623	-80.6930
3,400.00	0.00	0.00	3,399.18	0.00	34.02	14,457,177.31	1,726,612.33 1,726,612.33		-80.6930
3,500.00	0.00	0.00	3,499.18	0.00	34.02 34.02	14,457,177.31 14,457,177.31		39.80857623 39.80857623	-80.6930
3,600.00	0.00	0.00	3,599.18	0.00			1,726,612.33		
3,700.00	0.00	0.00	3,699.18	0.00	34.02	14,457,177.31	1,726,612.33	39.80857623	-80.6930 -80.6930
3,800.00	0.00	0.00	3,799.18	0.00	34.02	14,457,177.31		39.80857623 39.80857623	-80.6930
3,900.00	0.00	0.00	3,899.18	0.00	34.02	14,457,177.31	1,726,612.33		-80.6930
4,000.00	0.00	0.00	3,999.18	0.00	34.02	14,457,177.31	1,726,612.33	39.80857623	-80.6930
4,000.82	0.00	0.00	4,000.00	0.00	34.02	14,457,177.31	1,726,612.33	39.80857623	-00.0930
	/100' build						1 700 011 00	00 00057005	
4,100.00	1.98	319.90	4,099.16	1.31	32.91	14,457,178.63	1,726,611.23	39.80857985	-80.6930
4,200.00	3.98	319.90	4,199.02	5.29	29.56	14,457,182.61	1,726,607.87	39.80859081	-80.6930
4,300.00	5.98	319,90	4,298.63	11.94	23.97	14,457,189.25	1,726,602.28	39.80860911	-80.6931
4,400.00	7.98	319.90	4,397.89	21.24	16.14	14,457,198.55	1,726,594.45	39.80863473	-80.6931
4,500.00	9.98	319.90	4,496.66	33.18	6.08	14,457,210.50	1,726,584.39	39.80866762	-80.6931

5/17/2017 10:56:56PM

COMPASS 5000.14 Build 85 09/15/2017



Planning Report - Geographic

047-051-01947

Database: Company:	DB_Jul2216dt_v14 Tug Hill Operating LLC	Local Co-ordinate Reference: TVD Reference:	Well Heaven Hill 3-4 HM RKB=1326 @ 1326.00usft
Project:	Marshall County, West Virginia	MD Reference:	RKB=1326 @ 1326.00usft
Site:	Heaven Hill 3	North Reference:	Grid
Well:	Heaven Hill 3-4 HM	Survey Calculation Method:	Minimum Curvature
Wellbore:	Original Hole		
Design:	rev2		

Planned Survey

Measured Depth	Inclination	Azimuth	Vertical Depth (usft)	+N/-S	+E/-W	Map Northing (usft)	Map Easting (usft)		
(usft)	(°)	(°)	(usit)	(usft)	(usft)			Latitude	Longitude
4,600.00	11.98	319.90	4,594.82	47.76	-6.19	14,457,225.07	1,726,572.12	39.80870776	-80.6932125
4,700.00	13.98	319.90	4,692.26	64.94	-20.66	14,457,242.25	1,726,557.65	39.80875509	-80.69326387
4,737.55	14.73	319.90	4,728.63	72.06	-26.66	14,457,249.38	1,726,551.65	39.80877471	-80.69328514
Begin 14	4.73° tangent								
4,800.00	14.73	319.90	4,789.03	84.21	-36.89	14,457,261.53	1,726,541.42	39.80880817	-80.69332143
4,900.00	14.73	319.90	4,885.74	103.67	-53.28	14,457,280.98	1,726,525.04	39.80886175	-80.69337952
5,000.00	14.73	319.90	4,982.45	123.12	-69.66	14,457,300.44	1,726,508.65	39.80891533	-80.69343762
5,100.00	14.73	319.90	5,079.16	142.58	-86.04	14,457,319.89	1,726,492.27	39.80896892	-80.69349572
5,200.00	14.73	319.90	5,175.88	162.03	-102.43	14,457,339.35	1,726,475.89	39.80902250	-80.69355382
5,300.00	14.73	319.90	5,272.59	181.49	-118.81	14,457,358.80	1,726,459.50	39.80907608	-80.69361192
5,400.00	14.73	319.90	5,369.30	200.94	-135.19	14,457,378.26	1,726,443.12	39,80912966	-80.69367002
5,500.00	14.73	319.90	5,466.01	220.40	-151.57	14,457,397.71	1,726,426.74	39.80918325	-80.6937281
5,600.00	14.73	319.90	5,562.72	239.85	-167.96	14,457,417.17	1,726,410.36	39.80923683	-80.6937862
5,700.00	14.73	319.90	5,659.43	259.31	-184.34	14,457,436.62	1,726,393.97	39.80929041	-80.6938443
5,800.00	14.73	319.90	5,756.14	278.76	-200.72	14,457,456.08	1,726,377.59	39.80934399	-80.6939024
5,900.00	14.73	319.90	5,852.86	298.22	-217.11	14,457,475.53	1,726,361.21	39.80939758	-80.6939605
6,000.00	14.73	319.90	5,949.57	317.67	-233.49	14,457,494.99	1,726,344.82	39.80945116	-80.6940186
6,100.00	14.73	319.90	6,046.28	337.13	-249.87	14,457,514.44	1,726,328.44	39.80950474	-80.6940767
6,101.05	14.73	319.90	6,047.29	337.33	-250.04	14,457,514.65	1,726,328.27	39.80950530	-80.6940773
	0°/100' build/tu				1000				
6,200.00	5.30	300.31	6,144.65	349.30	-262.13	14,457,526.61	1,726,316.19	39.80953827	-80.6941202
6,300.00	6.00	175.87	6,244.41	346.41	-265.75	14,457,523.72	1,726,312.56	39.80953038	-80.6941331
6,400.00	15.61	159.41	6,342.54	328.56	-260.63	14,457,505.87	1,726,317.68	39.80948131	-80.6941151
6,500.00	25.52	155.47	6,436.06	296.29	-246.92	14,457,473.60	1,726,331.39	39.80939255	-80.6940667
6,600.00	35.48	153.65	6,522.12	250.57	-225.04	14,457,427.89	1,726,353.27	39.80926680	-80.6939893
6,700.00	45.45	152.54	6,598.11	192.80	-195.66	14,457,370.12	1,726,382.65	39.80910788	-80.6938854
6,800.00	55.43	151.77	6,661.71	124.74	-159.66	14,457,302.05	1,726,418.65	39.80892061	-80.6937580
6,900.00	65.42	151.16	6,711.00	48.44	-118.15	14,457,225.75	1,726,460.17	39.80871069	-80.6936111
7,000.00	75.41	150.64	6,744.48	-33.77	-72.37	14,457,143.54	1,726,505.94	39.80848449	-80.6934491
7,100.00	85.40	150.17	6,761.13	-119.39	-23.73	14,457,057.92	1,726,554.59	39.80824889	-80.6932770
7,136.07	89.00	150.00	6,762.90	-150.61	-5.76	14,457,026.70	1,726,572.55	39.80816298	-80.6932134
	9.00° lateral se								
7,200.00	89.00	150.00	6,764.01	-205.97	26.20	14,456,971.34	1,726,604.51	39.80801066	-80.6931003
7,300.00	89.00	150.00	6,765.76	-292.56	76.19	14,456,884.75	1,726,654.50	39.80777239	-80.6929233
7,400.00	89.00	150.00	6,767.50	-379.15	126.18	14,456,798.16	1,726,704.50	39.80753413	-80.6927464
7,500.00	89.00	150.00	6,769.25	-465.74	176.18	14,456,711.57	1,726,754.49	39,80729586	-80.6925694
7,600.00	89.00	150.00	6,770.99	-552.33	226.17	14,456,624.98	1,726,804.48	39.80705759	-80.6923925
7,700.00	89.00	150.00	6,772.74 6,774.48	-638.92	276.16	14,456,538.40	1,726,854.47	39,80681932	-80.6922155 -80.6920386
7,800.00	89.00 89.00	150.00 150.00	6,776.23	-725.51 -812.10	326.15 376.15	14,456,451.81 14,456,365.22	1,726,904.47 1,726,954.46	39.80658106 39.80634279	-80.692038616
7,900.00			6,777.98	-898.69	426.14			39.80610452	-80.6916847
8,000.00	89.00 89.00	150.00 150.00	6,779.72	-985.28	426.14	14,456,278.63 14,456,192.04	1,727,004.45 1,727,054.44	39.80586625	-80.6915077
8,100.00 8,200.00	89.00	150.00	6,781.47	-1,071.86	526.12	14,456,105.45	1,727,104.43	39.80562798	-80.6913308
									-80.6911538
8,300.00	89.00	150.00	6,783.21 6,784.96	-1,158.45	576.11 626.11	14,456,018.86 14,455,932.27	1,727,154.43 1,727,204.42	39.80538971 39.80515144	-80.6909769
8,400.00 8,500.00	89.00 89.00	150.00 150.00	6,786.70	-1,245.04 -1,331.63	676.10	14,455,845.68	1,727,254.41	39.80491317	-80.6908000
8,600.00	89.00	150.00	6,788.45	-1,418.22	726.09	14,455,759.09	1,727,304.40	39.80467490	-80.6906230
8,700.00		150.00	6,790.19	-1,504.81	776.08	14,455,672.50	1,727,354.40	39.80443663	-80.6904461
8,800.00	89.00	150.00	6,791.94	-1,591.40	826.08	14,455,585.91	1,727,404.39	39.80419836	-80.6902692
8,900.00	89.00	150.00	6,793.68	-1,677.99	876.07	14,455,499.32	1,727,454.38	39.80396009	-80.6900922
9,000.00	89.00	150.00	6,795.43	-1,764.58	926.06	14,455,412.73	1,727,504.37	39.80372182	-80.6899153
9,100.00	89.00	150.00	6,797.17	-1,851.17	976.05	14,455,326.14	1,727,554.37	39.80348355	-80.6897384
9,200.00	89.00	150.00	6,798.92	-1,937.76	1,026.05	14,455,239.56	1,727,604.36	39.80324528	-80.6895614
9,300.00	89.00	150.00	6,800.66	-2,024.35	1,076.04	14,455,152.97	1,727,654.35	39.80300700	-80.6893845

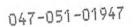
5/17/2017 10:56:56PM

Page 4

COMPASS 5000.14 Build 85

OFFICE OF OIL AND GAS JUL OF 2017 09/15/2017





DB_Jul2216dt_v14 Well Heaven Hill 3-4 HM Database: Local Co-ordinate Reference: Tug Hill Operating LLC Company: TVD Reference: RKB=1326 @ 1326.00usft Marshall County, West Virginia Project: MD Reference: RKB=1326 @ 1326.00usft Site: Heaven Hill 3 North Reference: Grid Well: Heaven Hill 3-4 HM Minimum Curvature Survey Calculation Method: Wellbore: Original Hole rev2 Design:

Planned Survey

Measure Depth (usft)	Inclination	Azimuth (°)	Vertical Depth (usft)	+N/-S (usft)	+E/-W (usft)	Map Northing (usft)	Map Easting (usft)	Latitude	Longitude
				-2,110.94	1,126.03	14,455,066.38	1,727,704.34	39.80276873	-80.68920761
9,400			6,802.41 6,804.15	-2,110.94	1,126.03	14,455,000.38	1,727,754.34	39.80253046	-80.68903068
9,600			6,805.90	-2,284.12	1,170.02	14,454,893.20	1,727,804.33	39.80229219	-80.68885376
					1,226.02	14,454,895.20		39.80205391	-80.68867683
9,700			6,807.64 6,809.39	-2,370.70 -2,457.29	1,326.00	14,454,720.02	1,727,854.32 1,727,904.31	39.80181564	-80.68849991
9,800			6,811.13	-2,457.29	1,326.00	14,454,633.43	1,727,954.31	39.80157737	-80.68832299
			6,812.88	-2,630.47	1,375.99	14,454,546.84	1,728,004.30	39.80133909	-80.68814607
10,000									-80.68796915
10,100			6,814.63	-2,717.06	1,475.98	14,454,460.25	1,728,054.29	39.80110082 39.80086254	-80.68779223
10,200			6,816.37	-2,803.65 -2,890.24	1,525.97	14,454,373.66		39.80062427	-80.68761531
10,300			6,818.12	Contraction of the	1,575.96	14,454,287.07	1,728,154.27	39.80038599	-80.68743839
			6,819.86	-2,976.83	1,625.95	14,454,200.48	1,728,204.27	39.80014772	-80.68726148
10,500			6,821.61	-3,063.42	1,675.95	14,454,113.89		39.79990944	-80.68708457
10,600			6,823.35	-3,150.01		14,454,027.30	1,728,304.25		-80.68690765
10,700			6,825.10	-3,236.60	1,775.93	14,453,940.71	1,728,354.24	39.79967117	-80.68673074
10,800			6,826.84	-3,323.19	1,825.92	14,453,854.13	1,728,404.24	39.79943289	-80.68655383
10,900			6,828.59	-3,409.78	1,875.92	14,453,767.54	1,728,454.23	39.79919461	
11,000			6,830.33	-3,496.37	1,925.91	14,453,680.95	1,728,504.22	39.79895634	-80.68637692
11,100			6,832.08	-3,582.96	1,975.90	14,453,594.36	1,728,554.21	39.79871806	-80.68620002
11,200			6,833.82	-3,669.54	2,025.89	14,453,507.77	1,728,604,21	39.79847978	-80.68602311
11,300			6,835.57	-3,756.13	2,075.89	14,453,421.18	1,728,654.20	39.79824151	-80.68584621
11,400			6,837.31	-3,842.72	2,125.88	14,453,334.59	1,728,704.19	39.79800323	-80.68566930
11,500			6,839.06	-3,929.31	2,175.87	14,453,248.00	1,728,754.18	39.79776495	-80.68549240
11,600			6,840.80	-4,015.90	2,225.86	14,453,161.41	1,728,804.18	39.79752667	-80.68531550
11,700			6,842.55	-4,102.49	2,275.86	14,453,074.82	1,728,854.17	39.79728839	-80.68513860
11,800			6,844.29	-4,189.08	2,325.85	14,452,988.23	1,728,904.16	39.79705011	-80.68496170
11,900			6,846.04	-4,275.67	2,375.84	14,452,901.64	1,728,954.15	39.79681183	-80.68478480
12,000			6,847.78	-4,362.26	2,425.83	14,452,815.05	1,729,004.15	39.79657356	-80.68460790
12,100			6,849.53	-4,448.85	2,475.83	14,452,728.46	1,729,054.14	39.79633528	-80.68443101
12,200			6,851.28	-4,535.44	2,525.82	14,452,641.87	1,729,104.13	39.79609700	-80.68425412
12,300			6,853.02	-4,622.03	2,575.81	14,452,555.29	1,729,154.12	39.79585872	-80.68407722
12,400			6,854.77	-4,708.62	2,625.80	14,452,468.70	1,729,204.12	39,79562043	-80.68390033
12,500				-4,795.21	2,675.79	14,452,382.11	1,729,254.11	39.79538215	-80.68372344
12,600				-4,881.80	2,725.79	14,452,295.52	1,729,304.10	39.79514387	-80.68354655
12,700			6,860.00	-4,968.39	2,775.78	14,452,208.93	1,729,354.09	39.79490559	-80.68336966
12,800			6,861.75	-5,054.97	2,825.77	14,452,122.34	1,729,404.08	39.79466731	-80.68319278
12,900			6,863.49	-5,141.56	2,875.76	14,452,035.75	1,729,454.08	39.79442903	-80.68301589
13,000			6,865.24	-5,228.15	2,925.76	14,451,949.16	1,729,504.07	39.79419075	-80.68283901
13,100			6,866.98	-5,314.74	2,975.75	14,451,862.57	1,729,554.06	39.79395246	-80.68266212
13,200			6,868.73	-5,401.33	3,025.74	14,451,775.98	1,729,604.05	39.79371418	-80.68248524
13,300			6,870.47	-5,487.92	3,075.73	14,451,689.39	1,729,654.05	39.79347590	-80.68230836
13,400				-5,574.51	3,125.73	14,451,602.80	1,729,704.04	39.79323761	-80.68213148
13,500				-5,661.10	3,175.72	14,451,516.21	1,729,754.03	39.79299933	-80.68195460
13,600	0.00 89.00	0 150.00	6,875.71	-5,747.69	3,225.71	14,451,429.62	1,729,804.02	39.79276105	-80.68177773
13,700	0.00 89.00	150.00	6,877.45	-5,834.28	3,275.70	14,451,343.03	1,729,854.02	39.79252276	-80.68160085
13,800	0.00 89.00	150.00	6,879.20	-5,920.87	3,325.70	14,451,256.44	1,729,904.01	39.79228448	-80.68142398
13,900	0.00 89.00	150.00	6,880.94	-6,007.46	3,375.69	14,451,169.86	1,729,954.00	39.79204619	-80.68124710
14,000	0.00 89.00	0 150.00	6,882.69	-6,094.05	3,425.68	14,451,083.27	1,730,003.99	39.79180791	-80.68107023
14,100	0.00 89.00	0 150.00	6,884.43	-6,180.64	3,475.67	14,450,996.68	1,730,053.99	39.79156962	-80.68089336
14,200				-6,267.23	3,525.67	14,450,910.09	1,730,103.98	39.79133134	-80.68071649
14,300	0.00 89.00	0 150.00	6,887.93	-6,353.81	3,575.66	14,450,823.50	1,730,153.97	39.79109305	-80.68053962
14,400				-6,440.40	3,625.65	14,450,736.91	1,730,203.96	39.79085477	-80.68036275
14,500	0.00 89.00	0 150.00		-6,526.99	3,675.64	14,450,650.32	1,730,253.96	39.79061648	-80.68018589
14,600	0.00 89.00	0 150.00	6,893.16	-6,613.58	3,725.63	14,450,563.73	1,730,303.95	39.79037819	-80.68000902
14,700				-6,700.17	3,775.63	14,450,477.14	1,730,353.94	39.79013991	-80.67983216
14,800	0.00 89.00	0 150.00	6,896.65	-6,786.76	3,825.62	14,450,390.55	1,730,403.93	39.78990162	-80.67965530

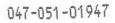
5/17/2017 10:56:56PM

Page 5

COMPASS 5000.14 Build 85

OFFICE OF OIL AND GAS JUL OF 2017





Database: Company: Project: Site: Well: Wellbore: Design:	DB_Jul2216dt_v14 Tug Hill Operating LLC Marshall County, West Virginia Heaven Hill 3 Heaven Hill 3-4 HM Original Hole rev2	Local Co-ordinate Reference: TVD Reference: MD Reference: North Reference: Survey Calculation Method:	Well Heaven Hill 3-4 HM RKB=1326 @ 1326.00usft RKB=1326 @ 1326.00usft Grid Minimum Curvature	
---	--	---	--	--

Planned Survey

15,000.00 89 15,100.00 89 15,200.00 89 15,300.00 89 15,300.00 89 15,400.00 89 15,500.00 89 15,500.00 89 15,600.00 89 15,700.00 89 15,900.00 89 16,000.00 89 16,000.00 89 16,100.00 89 16,200.00 89 16,300.00 89 16,400.00 89 16,500.00 89 16,600.00 89 16,700.00 89 16,800.00 89 16,900.00 89 16,900.00 89 16,900.00 89 16,900.00 89 16,900.00 89 16,900.00 89 16,900.00 89 16,900.00 89	.00 150.00 .00 150.00	6,900.14 6,901.89 6,903.63 6,905.38 6,907.12 6,908.87 6,910.61 6,912.36 6,914.10 6,915.85 6,917.59 6,919.34 6,921.08 6,922.83 6,922.83 6,922.83 6,928.07 6,929.81 6,931.56 6,933.30 6,935.05	-6,873.35 -6,959.94 -7,046,53 -7,133.12 -7,219.71 -7,306.30 -7,392.89 -7,479.48 -7,566.07 -7,652.66 -7,739.24 -7,825.83 -7,912.42 -7,999.01 -8,085.60 -8,172.19 -8,258.78 -8,345.37 -8,345.37 -8,431.96 -8,518.55 -8,605.14 -8,691.73	3,875.61 3,925.60 3,975.60 4,025.59 4,075.58 4,125.57 4,125.57 4,225.56 4,275.55 4,325.54 4,375.54 4,375.54 4,425.53 4,475.52 4,575.51 4,675.51 4,675.49 4,725.48 4,775.47 4,825.47 4,875.46	14,450,303.96 14,450,217.37 14,450,130.78 14,450,044.19 14,449,957.60 14,449,871.02 14,449,784.43 14,449,697.84 14,449,611.25 14,449,611.25 14,449,438.07 14,449,438.07 14,449,264.89 14,449,264.89 14,449,015.12 14,448,918.53 14,448,831.94 14,448,658.76 14,448,658.76	1,730,453.92 1,730,553.91 1,730,653.99 1,730,653.89 1,730,703.89 1,730,703.89 1,730,753.88 1,730,803.87 1,730,853.86 1,730,903.86 1,730,953.85 1,731,003.84 1,731,053.83 1,731,103.83 1,731,153.82 1,731,203.81 1,731,253.80 1,731,303.80 1,731,353.79 1,731,403.78	39.78966333 39.78942504 39.78918676 39.78894847 39.78871018 39.78847189 39.78823360 39.78799531 39.78775702 39.78751873 39.78728044 39.78704215 39.78680386 39.78656557 39.786632728 39.78668899 39.78585070 39.78551240 39.78513582	-80.67947844 -80.67930154 -80.67912477 -80.67894784 -80.67877100 -80.67859413 -80.67859413 -80.6784044 -80.67806354 -80.67770984 -80.67770984 -80.67775320 -80.67775320 -80.67775522 -80.67761983 -80.67647194 -80.67647194 -80.67629514 -80.6762183
15,100.00 89 15,200.00 89 15,300.00 89 15,400.00 89 15,500.00 89 15,500.00 89 15,500.00 89 15,600.00 89 15,700.00 89 15,900.00 89 15,900.00 89 16,000.00 89 16,100.00 89 16,200.00 89 16,400.00 89 16,500.00 89 16,600.00 89 16,700.00 89 16,800.00 89 17,000.00 89 17,000.00 89 17,200.00 89 17,500.00 89 17,600.00 89 17,600.00 89 17,700.00 89 17,800.00 89 17,900.00 89 17,900.00 89	.00 150.00 .00 150.00	6,901.89 6,903.63 6,905.38 6,907.12 6,908.87 6,910.61 6,912.36 6,914.10 6,915.85 6,917.59 6,919.34 6,921.08 6,922.83 6,922.83 6,922.83 6,926.32 6,928.07 6,929.81 6,931.56 6,933.30 6,935.05	-7,046.53 -7,133.12 -7,219.71 -7,306.30 -7,392.89 -7,479.48 -7,566.07 -7,652.66 -7,739.24 -7,825.83 -7,912.42 -7,999.01 -8,085.60 -8,172.19 -8,258.78 -8,345.37 -8,431.96 -8,518.55 -8,605.14	3,975.60 4,025.59 4,075.58 4,125.57 4,125.57 4,225.56 4,275.55 4,325.54 4,375.54 4,375.54 4,425.53 4,475.52 4,525.51 4,625.50 4,675.49 4,725.48 4,775.47 4,825.47 4,875.46	14,450,130.78 14,450,044.19 14,449,957.60 14,449,871.02 14,449,784.43 14,449,697.84 14,449,611.25 14,449,611.25 14,449,524.66 14,449,351.48 14,449,264.89 14,449,091.71 14,449,005.12 14,448,918.53 14,448,831.94 14,448,745.35 14,448,658.76	1,730,553,91 1,730,603,90 1,730,653,89 1,730,703,89 1,730,753,88 1,730,803,87 1,730,853,86 1,730,903,86 1,730,953,85 1,731,003,84 1,731,053,83 1,731,103,83 1,731,153,82 1,731,203,81 1,731,253,80 1,731,303,80 1,731,353,79 1,731,403,78	39.78918676 39.78894847 39.78871018 39.78847189 39.78823360 39.78799531 39.78775702 39.78751873 39.78728044 39.78704215 39.78680386 39.78656557 39.78603869 39.786608899 39.78585070 39.78561240 39.78537411 39.78513582	-80.67912472 -80.67894786 -80.67877100 -80.67859413 -80.6782404 -80.67806355 -80.677806356 -80.677808674 -80.6775330 -80.6775330 -80.6775932 -80.6775932 -80.677682566 -80.67664882 -80.67647192 -80.67647192
15,200,00 89 15,300,00 89 15,400,00 89 15,500,00 89 15,500,00 89 15,600,00 89 15,700,00 89 15,900,00 89 15,900,00 89 16,000,00 89 16,000,00 89 16,200,00 89 16,200,00 89 16,500,00 89 16,600,00 89 16,700,00 89 16,700,00 89 17,000,00 89 17,000,00 89 17,200,00 89 17,500,00 89 17,600,00 89 17,600,00 89 17,600,00 89 17,700,00 89 17,800,00 89 17,800,00 89 17,900,00 89 17,900,00 89	.00 150.00 .00 150.00	6,903.63 6,905.38 6,907.12 6,908.87 6,910.61 6,912.36 6,914.10 6,915.85 6,917.59 6,919.34 6,921.08 6,922.83 6,922.83 6,922.83 6,926.32 6,928.07 6,929.81 6,931.56 6,933.30 6,935.05	-7,133.12 -7,219.71 -7,306.30 -7,392.89 -7,479.48 -7,566.07 -7,652.66 -7,739.24 -7,825.83 -7,912.42 -7,999.01 -8,085.60 -8,172.19 -8,258.78 -8,345.37 -8,431.96 -8,518.55 -8,605.14	4,025.59 4,075.58 4,125.57 4,125.57 4,225.56 4,275.55 4,325.54 4,375.54 4,425.53 4,475.52 4,525.51 4,625.50 4,675.49 4,725.48 4,775.47 4,825.47 4,825.47	14,450,044.19 14,449,957.60 14,449,871.02 14,449,784.43 14,449,697.84 14,449,611.25 14,449,524.66 14,449,438.07 14,449,351.48 14,449,264.89 14,449,091.71 14,449,091.71 14,449,091.71 14,448,918.53 14,448,831.94 14,448,745.35 14,448,658.76	1,730,603,90 1,730,653,89 1,730,703,89 1,730,753,88 1,730,803,87 1,730,853,86 1,730,903,86 1,730,953,85 1,731,003,84 1,731,053,83 1,731,103,83 1,731,103,83 1,731,103,81 1,731,253,80 1,731,303,80 1,731,353,79 1,731,403,78	39.78894847 39.78871018 39.78847189 39.78823360 39.78799531 39.78775702 39.78775702 39.78728044 39.78704215 39.78680386 39.78656557 39.7865032728 39.78608899 39.78585070 39.78561240 39.78537411 39.78513582	-80.67894786 -80.67877100 -80.67859411 -80.67859411 -80.67824044 -80.677808355 -80.6777088674 -80.67770986 -80.677753304 -80.677753304 -80.6777532 -80.67770925 -80.677682566 -80.67664885 -80.67647198 -80.67647198
15,300.00 89 15,400.00 89 15,500.00 89 15,500.00 89 15,600.00 89 15,700.00 89 15,900.00 89 15,900.00 89 16,000.00 89 16,000.00 89 16,100.00 89 16,200.00 89 16,300.00 89 16,500.00 89 16,600.00 89 16,700.00 89 16,800.00 89 17,000.00 89 17,000.00 89 17,200.00 89 17,500.00 89 17,600.00 89 17,600.00 89 17,600.00 89 17,700.00 89 17,800.00 89 17,900.00 89 17,900.00 89	.00 150.00 .00 150.00	6,905.38 6,907.12 6,908.87 6,910.61 6,912.36 6,914.10 6,915.85 6,917.59 6,919.34 6,921.08 6,922.83 6,922.83 6,924.58 6,928.07 6,929.81 6,931.56 6,933.30 6,935.05	-7,219.71 -7,306.30 -7,392.89 -7,479.48 -7,566.07 -7,652.66 -7,739.24 -7,825.83 -7,912.42 -7,999.01 -8,085.60 -8,172.19 -8,258.78 -8,345.37 -8,431.96 -8,518.55 -8,605.14	4,075.58 4,125.57 4,125.57 4,225.56 4,275.55 4,325.54 4,375.54 4,425.53 4,475.52 4,525.51 4,625.50 4,675.49 4,725.48 4,775.47 4,825.47 4,875.46	14,449,957.60 14,449,871.02 14,449,784.43 14,449,697.84 14,449,611.25 14,449,524.66 14,449,438.07 14,449,438.07 14,449,264.89 14,449,264.89 14,449,075.12 14,449,005.12 14,448,918.53 14,448,831.94 14,448,745.35 14,448,658.76	1,730,653,89 1,730,703,89 1,730,753,88 1,730,803,87 1,730,853,86 1,730,903,86 1,730,953,85 1,731,003,84 1,731,053,83 1,731,103,83 1,731,153,82 1,731,203,81 1,731,253,80 1,731,303,80 1,731,353,79 1,731,403,78	39.78871018 39.78847189 39.78799531 39.78799531 39.78775702 39.78751873 39.78728044 39.78704215 39.7860386 39.78656557 39.78656557 39.786632728 39.786608899 39.78585070 39.78581240 39.78537411 39.78513582	-80.67877100 -80.67859413 -80.67841730 -80.67824044 -80.67806353 -80.67778867 -80.6777988 -80.6775330 -80.6775330 -80.6775520 -80.67717933 -80.67760256 -80.6764883 -80.67647193 -80.67647193
15,400.00 89 15,500.00 89 15,600.00 89 15,700.00 89 15,700.00 89 15,800.00 89 15,900.00 89 16,000.00 89 16,100.00 89 16,200.00 89 16,300.00 89 16,400.00 89 16,500.00 89 16,600.00 89 16,600.00 89 16,700.00 89 17,000.00 89 17,000.00 89 17,000.00 89 17,500.00 89 17,500.00 89 17,600.00 89 17,600.00 89 17,700.00 89 17,700.00 89 17,700.00 89 17,700.00 89 17,900.00 89 17,900.00 89	.00 150.00 .00 150.00	6,907.12 6,908.87 6,910.61 6,912.36 6,914.10 6,915.85 6,917.59 6,919.34 6,921.08 6,922.83 6,922.83 6,924.58 6,928.07 6,929.81 6,931.56 6,933.30 6,935.05	-7,306.30 -7,392.89 -7,479.48 -7,566.07 -7,652.66 -7,739.24 -7,825.83 -7,912.42 -7,999.01 -8,085.60 -8,172.19 -8,258.78 -8,345.37 -8,431.96 -8,518.55 -8,605.14	4,125.57 4,175.57 4,225.56 4,275.55 4,325.54 4,375.54 4,425.53 4,475.52 4,525.51 4,625.50 4,675.49 4,725.48 4,775.47 4,825.47 4,875.46	14,449,871.02 14,449,784.43 14,449,697.84 14,449,611.25 14,449,524.66 14,449,438.07 14,449,351.48 14,449,264.89 14,449,051.71 14,449,005.12 14,448,918.53 14,448,831.94 14,448,745.35 14,448,658.76	1,730,703,89 1,730,753,88 1,730,803,87 1,730,853,86 1,730,903,86 1,730,953,85 1,731,003,84 1,731,053,83 1,731,103,83 1,731,153,82 1,731,253,80 1,731,253,80 1,731,303,80 1,731,353,79 1,731,403,78	39.78847189 39.78799531 39.78799531 39.78775702 39.78751873 39.78728044 39.78704215 39.78650386 39.78656557 39.78656557 39.786608899 39.7858070 39.78581240 39.78537411 39.78513582	-80.67859413 -80.67841730 -80.67824044 -80.67806359 -80.677788674 -80.6777988 -80.67753304 -80.6775520 -80.67715933 -80.6770257 -80.677602576 -80.67664880 -80.67664880 -80.67647190 -80.67629514
15,500.00 89 15,600.00 89 15,600.00 89 15,700.00 89 15,800.00 89 15,900.00 89 16,000.00 89 16,100.00 89 16,200.00 89 16,200.00 89 16,400.00 89 16,500.00 89 16,600.00 89 16,700.00 89 16,800.00 89 17,000.00 89 17,000.00 89 17,000.00 89 17,500.00 89 17,500.00 89 17,500.00 89 17,600.00 89 17,600.00 89 17,700.00 89 17,800.00 89 17,900.00 89 17,900.00 89	.00 150.00 .00 150.00	6,908.87 6,910.61 6,912.36 6,914.10 6,915.85 6,917.59 6,919.34 6,921.08 6,922.83 6,924.58 6,924.58 6,924.58 6,928.07 6,929.81 6,931.56 6,933.30 6,935.05	-7,392.89 -7,479.48 -7,566.07 -7,652.66 -7,739.24 -7,825.83 -7,912.42 -7,999.01 -8,085.60 -8,172.19 -8,258.78 -8,345.37 -8,431.96 -8,518.55 -8,605.14	4,175.57 4,225.56 4,275.55 4,325.54 4,375.54 4,425.53 4,475.52 4,525.51 4,625.50 4,675.49 4,7725.48 4,775.47 4,825.47 4,875.46	14,449,784.43 14,449,697.84 14,449,611.25 14,449,524.66 14,449,438.07 14,449,351.48 14,449,264.89 14,449,017.71 14,449,005.12 14,448,918.53 14,448,831.94 14,448,745.35 14,448,658.76	1,730,753,88 1,730,803,87 1,730,853,86 1,730,903,86 1,730,953,85 1,731,003,84 1,731,053,83 1,731,103,83 1,731,153,82 1,731,203,81 1,731,253,80 1,731,253,80 1,731,303,80 1,731,353,79 1,731,403,78	39.78823360 39.78799531 39.78775702 39.78751873 39.78728044 39.78704215 39.78656357 39.78656557 39.78656557 39.786632728 39.78668899 39.7858070 39.78581240 39.78537411 39.78513582	-80.67841730 -80.6782404 -80.67806350 -80.67788674 -80.67778304 -80.67735620 -80.67735620 -80.677017930 -80.6770257 -80.67642560 -80.67664880 -80.67647190 -80.67629514
15,600.00 89 15,700.00 89 15,800.00 89 15,900.00 89 16,000.00 89 16,000.00 89 16,100.00 89 16,200.00 89 16,200.00 89 16,300.00 89 16,400.00 89 16,500.00 89 16,700.00 89 16,800.00 89 16,900.00 89 17,000.00 89 17,000.00 89 17,000.00 89 17,500.00 89 17,600.00 89 17,600.00 89 17,600.00 89 17,600.00 89 17,700.00 89 17,800.00 89 17,800.00 89 17,900.00 89	.00 150.00 .00 150.00 .00 150.00 .00 150.00 .00 150.00 .00 150.00 .00 150.00 .00 150.00 .00 150.00 .00 150.00 .00 150.00 .00 150.00 .00 150.00 .00 150.00 .00 150.00 .00 150.00 .00 150.00 .00 150.00 .00 150.00 .00 150.00	6,910.61 6,912.36 6,914.10 6,915.85 6,917.59 6,919.34 6,921.08 6,922.83 6,924.58 6,924.58 6,924.58 6,928.07 6,929.81 6,931.56 6,933.30 6,935.05	-7,479.48 -7,566.07 -7,652.66 -7,739.24 -7,825.83 -7,912.42 -7,999.01 -8,085.60 -8,172.19 -8,258.78 -8,345.37 -8,431.96 -8,518.55 -8,605.14	4,225.56 4,275.55 4,325.54 4,375.54 4,425.53 4,475.52 4,525.51 4,575.51 4,625.50 4,675.49 4,725.48 4,775.47 4,825.47 4,875.46	14,449,697.84 14,449,611.25 14,449,524.66 14,449,438.07 14,449,351.48 14,449,264.89 14,449,178.30 14,449,091.71 14,449,005.12 14,448,918.53 14,448,831.94 14,448,8745.35 14,448,658.76	1,730,803,87 1,730,853,86 1,730,903,86 1,730,953,85 1,731,003,84 1,731,053,83 1,731,103,83 1,731,153,82 1,731,203,81 1,731,253,80 1,731,253,80 1,731,303,80 1,731,353,79 1,731,403,78	39.78799531 39.78775702 39.78751873 39.78728044 39.78704215 39.78650386 39.78656557 39.78656557 39.786585728 39.78608899 39.78585070 39.78561240 39.785513582	-80.6782404 -80.6780635 -80.6778867 -80.6778867 -80.677330 -80.6773562 -80.6770552 -80.677025 -80.676025 -80.676488 -80.6764719 -80.6764719
15,600.00 89 15,700.00 89 15,800.00 89 15,900.00 89 16,000.00 89 16,100.00 89 16,200.00 89 16,200.00 89 16,200.00 89 16,400.00 89 16,500.00 89 16,600.00 89 16,700.00 89 16,800.00 89 16,900.00 89 17,000.00 89 17,000.00 89 17,000.00 89 17,500.00 89 17,600.00 89 17,600.00 89 17,600.00 89 17,600.00 89 17,700.00 89 17,800.00 89 17,800.00 89 17,900.00 89	.00 150.00 .00 150.00 .00 150.00 .00 150.00 .00 150.00 .00 150.00 .00 150.00 .00 150.00 .00 150.00 .00 150.00 .00 150.00 .00 150.00 .00 150.00 .00 150.00 .00 150.00 .00 150.00 .00 150.00 .00 150.00	6,912.36 6,914.10 6,915.85 6,917.59 6,919.34 6,922.83 6,924.58 6,924.58 6,924.58 6,928.07 6,928.81 6,931.56 6,933.30 6,935.05	-7,566.07 -7,652.66 -7,739.24 -7,825.83 -7,912.42 -7,999.01 -8,085.60 -8,172.19 -8,258.78 -8,345.37 -8,431.96 -8,518.55 -8,605.14	4,225.56 4,275.55 4,325.54 4,375.54 4,425.53 4,475.52 4,525.51 4,575.51 4,625.50 4,675.49 4,725.48 4,775.47 4,825.47 4,875.46	14,449,697.84 14,449,611.25 14,449,524.66 14,449,438.07 14,449,351.48 14,449,264.89 14,449,178.30 14,449,091.71 14,449,005.12 14,448,918.53 14,448,831.94 14,448,8745.35 14,448,658.76	1,730,853.86 1,730,903.86 1,730,953.85 1,731,003.84 1,731,053.83 1,731,103.83 1,731,103.83 1,731,153.82 1,731,203.81 1,731,253.80 1,731,303.80 1,731,353.79 1,731,403.78	39.78775702 39.78751873 39.78728044 39.78704215 39.78680386 39.7865557 39.78632728 39.78608899 39.78585070 39.78581240 39.78537411 39.78513582	-80.6782404 -80.6780635 -80.6778867 -80.6778867 -80.677330 -80.6773562 -80.6770552 -80.677025 -80.676025 -80.676488 -80.6764719 -80.6764719
15,700.00 89 15,800.00 89 15,900.00 89 16,000.00 89 16,000.00 89 16,200.00 89 16,300.00 89 16,300.00 89 16,300.00 89 16,500.00 89 16,500.00 89 16,600.00 89 16,700.00 89 16,900.00 89 17,000.00 89 17,000.00 89 17,300.00 89 17,500.00 89 17,500.00 89 17,600.00 89 17,500.00 89 17,500.00 89 17,700.00 89 17,800.00 89 17,900.00 89	.00 150.00 .00 150.00 .00 150.00 .00 150.00 .00 150.00 .00 150.00 .00 150.00 .00 150.00 .00 150.00 .00 150.00 .00 150.00 .00 150.00 .00 150.00 .00 150.00 .00 150.00 .00 150.00 .00 150.00	6,914.10 6,915.85 6,917.59 6,919.34 6,922.83 6,924.58 6,924.58 6,924.58 6,928.07 6,928.81 6,931.56 6,933.30 6,935.05	-7,652.66 -7,739.24 -7,825.83 -7,912.42 -7,999.01 -8,085.60 -8,172.19 -8,258.78 -8,345.37 -8,431.96 -8,518.55 -8,605.14	4,325.54 4,375.54 4,425.53 4,475.52 4,525.51 4,575.51 4,625.50 4,675.49 4,725.48 4,775.47 4,825.47 4,825.47 4,875.46	14,449,524.66 14,449,438.07 14,449,351.48 14,449,264.89 14,449,178.30 14,449,091.71 14,449,005.12 14,448,918.53 14,448,831.94 14,448,745.35 14,448,658.76	1,730,903.86 1,730,953.85 1,731,003.84 1,731,053.83 1,731,103.83 1,731,153.82 1,731,203.81 1,731,253.80 1,731,303.80 1,731,353.79 1,731,403.78	39.78751873 39.78728044 39.78704215 39.78680386 39.78656557 39.786582728 39.78608899 39.78585070 39.78561240 39.785513582	-80.67788674 -80.67770989 -80.67753304 -80.67735620 -80.67717933 -80.6770025 -80.67682560 -80.67664882 -80.67664882 -80.67647199 -80.67629514
15,800.00 89 15,900.00 89 16,000.00 89 16,100.00 89 16,200.00 89 16,300.00 89 16,300.00 89 16,400.00 89 16,500.00 89 16,600.00 89 16,600.00 89 16,700.00 89 16,900.00 89 17,000.00 89 17,100.00 89 17,300.00 89 17,500.00 89 17,600.00 89 17,600.00 89 17,600.00 89 17,600.00 89 17,600.00 89 17,700.00 89 17,800.00 89 17,900.00 89	.00 150.00 .00 150.00 .00 150.00 .00 150.00 .00 150.00 .00 150.00 .00 150.00 .00 150.00 .00 150.00 .00 150.00 .00 150.00 .00 150.00 .00 150.00 .00 150.00 .00 150.00 .00 150.00 .00 150.00	6,914.10 6,915.85 6,917.59 6,919.34 6,922.83 6,924.58 6,924.58 6,924.58 6,928.07 6,928.81 6,931.56 6,933.30 6,935.05	-7,652.66 -7,739.24 -7,825.83 -7,912.42 -7,999.01 -8,085.60 -8,172.19 -8,258.78 -8,345.37 -8,431.96 -8,518.55 -8,605.14	4,325.54 4,375.54 4,425.53 4,475.52 4,525.51 4,575.51 4,625.50 4,675.49 4,725.48 4,775.47 4,825.47 4,825.47 4,875.46	14,449,524.66 14,449,438.07 14,449,351.48 14,449,264.89 14,449,178.30 14,449,091.71 14,449,005.12 14,448,918.53 14,448,831.94 14,448,745.35 14,448,658.76	1,730,903.86 1,730,953.85 1,731,003.84 1,731,053.83 1,731,103.83 1,731,153.82 1,731,203.81 1,731,253.80 1,731,303.80 1,731,353.79 1,731,403.78	39.78751873 39.78728044 39.78704215 39.78680386 39.78656557 39.786582728 39.78608899 39.78585070 39.78561240 39.785513582	-80.67770988 -80.67753304 -80.67735620 -80.67717933 -80.6770025 -80.67682560 -80.67664882 -80.67664882 -80.67647190 -80.67629514
15,900.00 89 16,000.00 89 16,100.00 89 16,200.00 89 16,300.00 89 16,400.00 89 16,500.00 89 16,600.00 89 16,700.00 89 16,800.00 89 16,900.00 89 17,000.00 89 17,000.00 89 17,200.00 89 17,300.00 89 17,500.00 89 17,600.00 89 17,600.00 89 17,600.00 89 17,600.00 89 17,600.00 89 17,700.00 89 17,800.00 89 17,900.00 89	.00 150.00 .00 150.00 .00 150.00 .00 150.00 .00 150.00 .00 150.00 .00 150.00 .00 150.00 .00 150.00 .00 150.00 .00 150.00 .00 150.00 .00 150.00 .00 150.00 .00 150.00	6,915.85 6,917.59 6,919.34 6,921.08 6,922.83 6,924.58 6,926.32 6,928.07 6,929.81 6,929.81 6,931.56 6,933.30 6,935.05	-7,739.24 -7,825.83 -7,912.42 -7,999.01 -8,085.60 -8,172.19 -8,258.78 -8,345.37 -8,345.37 -8,431.96 -8,518.55 -8,605.14	4,375.54 4,425.53 4,475.52 4,525.51 4,575.51 4,625.50 4,675.49 4,725.48 4,775.47 4,825.47 4,825.47 4,875.46	14,449,438.07 14,449,351.48 14,449,264.89 14,449,178.30 14,449,091.71 14,449,005.12 14,448,918.53 14,448,831.94 14,448,745.35 14,448,658.76	1,730,953.85 1,731,003.84 1,731,053.83 1,731,103.83 1,731,153.82 1,731,203.81 1,731,253.80 1,731,303.80 1,731,353.79 1,731,403.78	39.78704215 39.78680386 39.78656557 39.78632728 39.78608899 39.78585070 39.78561240 39.78537411 39.78513582	-80.67753304 -80.67735620 -80.67717933 -80.6770025 -80.67682560 -80.67664882 -80.67664882 -80.67647190 -80.67629514
16,000.00 89 16,100.00 89 16,200.00 89 16,300.00 89 16,400.00 89 16,500.00 89 16,500.00 89 16,600.00 89 16,700.00 89 16,900.00 89 17,000.00 89 17,000.00 89 17,200.00 89 17,300.00 89 17,500.00 89 17,600.00 89 17,600.00 89 17,600.00 89 17,600.00 89 17,600.00 89 17,800.00 89 17,900.00 89 17,900.00 89	.00 150.00 .00 150.00 .00 150.00 .00 150.00 .00 150.00 .00 150.00 .00 150.00 .00 150.00 .00 150.00 .00 150.00 .00 150.00 .00 150.00 .00 150.00 .00 150.00 .00 150.00	6,917.59 6,919.34 6,921.08 6,922.83 6,924.58 6,926.32 6,928.07 6,929.81 6,931.56 6,933.30 6,935.05	-7,825.83 -7,912.42 -7,999.01 -8,085.60 -8,172.19 -8,258.78 -8,345.37 -8,345.37 -8,431.96 -8,518.55 -8,605.14	4,425.53 4,475.52 4,525.51 4,575.51 4,625.50 4,675.49 4,725.48 4,775.47 4,825.47 4,875.46	14,449,351.48 14,449,264.89 14,449,178.30 14,449,091.71 14,449,005.12 14,448,918.53 14,448,831.94 14,448,745.35 14,448,658.76	1,731,003.84 1,731,053.83 1,731,103.83 1,731,153.82 1,731,203.81 1,731,253.80 1,731,303.80 1,731,353.79 1,731,403.78	39.78704215 39.78680386 39.78656557 39.78632728 39.78608899 39.78585070 39.78561240 39.78537411 39.78513582	-80.67753304 -80.67735620 -80.67717933 -80.6770025 -80.67682560 -80.67664882 -80.67664882 -80.67647190 -80.67629514
16,100.00 89 16,200.00 89 16,300.00 89 16,400.00 89 16,500.00 89 16,600.00 89 16,600.00 89 16,700.00 89 16,900.00 89 17,000.00 89 17,100.00 89 17,200.00 89 17,300.00 89 17,600.00 89 17,600.00 89 17,600.00 89 17,600.00 89 17,600.00 89 17,600.00 89 17,700.00 89 17,800.00 89 17,900.00 89	.00 150.00 .00 150.00 .00 150.00 .00 150.00 .00 150.00 .00 150.00 .00 150.00 .00 150.00 .00 150.00 .00 150.00 .00 150.00 .00 150.00 .00 150.00	6,919.34 6,921.08 6,922.83 6,924.58 6,926.32 6,928.07 6,929.81 6,931.56 6,933.30 6,935.05	-7,912.42 -7,999.01 -8,085.60 -8,172.19 -8,258.78 -8,345.37 -8,431.96 -8,518.55 -8,605.14	4,475.52 4,525.51 4,575.51 4,625.50 4,675.49 4,725.48 4,775.47 4,825.47 4,825.47	14,449,264.89 14,449,178.30 14,449,091.71 14,449,005.12 14,448,918.53 14,448,831.94 14,448,745.35 14,448,658.76	1,731,053.83 1,731,103.83 1,731,153.82 1,731,203.81 1,731,253.80 1,731,303.80 1,731,353.79 1,731,403.78	39.78680386 39.78656557 39.78632728 39.78608899 39.78585070 39.78561240 39.78537411 39.78513582	-80.6773562(-80.6771793) -80.6770025 -80.6768256(-80.6766488) -80.67664882 -80.67647190
16,200.00 89 16,300.00 89 16,400.00 89 16,500.00 89 16,600.00 89 16,600.00 89 16,700.00 89 16,900.00 89 16,900.00 89 17,000.00 89 17,100.00 89 17,200.00 89 17,300.00 89 17,600.00 89 17,600.00 89 17,600.00 89 17,600.00 89 17,600.00 89 17,700.00 89 17,700.00 89 17,900.00 89	.00 150.00 .00 150.00 .00 150.00 .00 150.00 .00 150.00 .00 150.00 .00 150.00 .00 150.00 .00 150.00 .00 150.00 .00 150.00 .00 150.00	6,921.08 6,922.83 6,924.58 6,926.32 6,928.07 6,929.81 6,931.56 6,933.30 6,935.05	-7,999.01 -8,085.60 -8,172.19 -8,258.78 -8,345.37 -8,431.96 -8,518.55 -8,605.14	4,525.51 4,575.51 4,625.50 4,675.49 4,725.48 4,775.47 4,825.47 4,875.46	14,449,178.30 14,449,091.71 14,449,005.12 14,448,918.53 14,448,831.94 14,448,745.35 14,448,658.76	1,731,103.83 1,731,153.82 1,731,203.81 1,731,253.80 1,731,303.80 1,731,353.79 1,731,403.78	39.78656557 39.78632728 39.78608899 39.78585070 39.78561240 39.78537411 39.78513582	-80.67717933 -80.6770025 -80.67682566 -80.67664882 -80.67664882 -80.67647198
16,300.00 89 16,400.00 89 16,500.00 89 16,600.00 89 16,700.00 89 16,800.00 89 16,900.00 89 16,900.00 89 17,000.00 89 17,100.00 89 17,200.00 89 17,300.00 89 17,500.00 89 17,600.00 89 17,600.00 89 17,700.00 89 17,800.00 89 17,900.00 89 17,900.00 89	.00 150.00 .00 150.00 .00 150.00 .00 150.00 .00 150.00 .00 150.00 .00 150.00 .00 150.00 .00 150.00 .00 150.00 .00 150.00 .00 150.00	6,922.83 6,924.58 6,926.32 6,928.07 6,929.81 6,931.56 6,933.30 6,935.05	-8,085.60 -8,172.19 -8,258.78 -8,345.37 -8,431.96 -8,518.55 -8,605.14	4,575.51 4,625.50 4,675.49 4,725.48 4,775.47 4,825.47 4,875.46	14,449,091.71 14,449,005.12 14,448,918.53 14,448,831.94 14,448,745.35 14,448,658.76	1,731,153.82 1,731,203.81 1,731,253.80 1,731,303.80 1,731,353.79 1,731,403.78	39.78632728 39.78608899 39.78585070 39.78561240 39.78537411 39.78513582	-80.6770025 -80.6768256 -80.6766488 -80.6764719 -80.6762951
16,400.00 89 16,500.00 89 16,600.00 89 16,700.00 89 16,800.00 89 16,900.00 89 17,000.00 89 17,100.00 89 17,200.00 89 17,300.00 89 17,400.00 89 17,500.00 89 17,600.00 89 17,600.00 89 17,600.00 89 17,700.00 89 17,900.00 89 17,900.00 89	.00 150.00 .00 150.00 .00 150.00 .00 150.00 .00 150.00 .00 150.00 .00 150.00 .00 150.00 .00 150.00 .00 150.00	6,924.58 6,926.32 6,928.07 6,929.81 6,931.56 6,933.30 6,935.05	-8,172.19 -8,258.78 -8,345.37 -8,431.96 -8,518.55 -8,605.14	4,625.50 4,675.49 4,725.48 4,775.47 4,825.47 4,875.46	14,449,005.12 14,448,918.53 14,448,831.94 14,448,745.35 14,448,658.76	1,731,203.81 1,731,253.80 1,731,303.80 1,731,353.79 1,731,403.78	39.78608899 39.78585070 39.78561240 39.78537411 39.78513582	-80.67682566 -80.67664882 -80.67647199 -80.67629514
16,500,00 89 16,600,00 89 16,700,00 89 16,800,00 89 16,900,00 89 17,000,00 89 17,100,00 89 17,200,00 89 17,300,00 89 17,400,00 89 17,500,00 89 17,600,00 89 17,600,00 89 17,600,00 89 17,700,00 89 17,800,00 89 17,900,00 89	.00 150.00 .00 150.00 .00 150.00 .00 150.00 .00 150.00 .00 150.00 .00 150.00 .00 150.00 .00 150.00	6,926.32 6,928.07 6,929.81 6,931.56 6,933.30 6,935.05	-8,258.78 -8,345.37 -8,431.96 -8,518.55 -8,605.14	4,675.49 4,725.48 4,775.47 4,825.47 4,875.46	14,448,918.53 14,448,831.94 14,448,745.35 14,448,658.76	1,731,253.80 1,731,303.80 1,731,353.79 1,731,403.78	39.78585070 39.78561240 39.78537411 39.78513582	-80.67664882 -80.67647198 -80.67629514
16,600.00 89 16,700.00 89 16,800.00 89 16,900.00 89 17,000.00 89 17,100.00 89 17,200.00 89 17,300.00 89 17,300.00 89 17,400.00 89 17,500.00 89 17,600.00 89 17,600.00 89 17,700.00 89 17,800.00 89 17,900.00 89	.00 150.00 .00 150.00 .00 150.00 .00 150.00 .00 150.00 .00 150.00 .00 150.00	6,928.07 6,929.81 6,931.56 6,933.30 6,935.05	-8,345.37 -8,431.96 -8,518.55 -8,605.14	4,725.48 4,775.47 4,825.47 4,875.46	14,448,831.94 14,448,745.35 14,448,658.76	1,731,303.80 1,731,353.79 1,731,403.78	39.78561240 39.78537411 39.78513582	-80.67647198 -80.67629514
16,700.00 89 16,800.00 89 16,900.00 89 17,000.00 89 17,100.00 89 17,200.00 89 17,300.00 89 17,300.00 89 17,500.00 89 17,500.00 89 17,500.00 89 17,500.00 89 17,600.00 89 17,700.00 89 17,900.00 89	.00 150.00 .00 150.00 .00 150.00 .00 150.00	6,929.81 6,931.56 6,933.30 6,935.05	-8,431.96 -8,518.55 -8,605.14	4,775.47 4,825.47 4,875.46	14,448,745.35 14,448,658.76	1,731,353.79 1,731,403.78	39.78537411 39.78513582	-80.67629514
16,800.00 89 16,900.00 89 17,000.00 89 17,100.00 89 17,200.00 89 17,300.00 89 17,400.00 89 17,500.00 89 17,500.00 89 17,500.00 89 17,500.00 89 17,600.00 89 17,800.00 89 17,900.00 89	.00 150.00 .00 150.00 .00 150.00	6,931.56 6,933.30 6,935.05	-8,518.55 -8,605.14	4,825.47 4,875.46	14,448,658.76	1,731,403.78	39.78513582	
16,900.00 89 17,000.00 89 17,100.00 89 17,200.00 89 17,300.00 89 17,400.00 89 17,500.00 89 17,600.00 89 17,600.00 89 17,700.00 89 17,900.00 89	.00 150.00 .00 150.00	6,933.30 6,935.05	-8,605.14	4,875.46				
17,000.00 89 17,100.00 89 17,200.00 89 17,300.00 89 17,400.00 89 17,500.00 89 17,600.00 89 17,700.00 89 17,800.00 89 17,900.00 89	.00 150.00	6,935.05				1,731,453.77	39.78489753	-80.67594147
17,100.00 89 17,200.00 89 17,300.00 89 17,400.00 89 17,500.00 89 17,600.00 89 17,700.00 89 17,800.00 89 17,900.00 89			-0,001.70	4,925.45	14,448,485.59	1,731,503.76	39.78465923	-80.67576463
17,200.00 89 17,300.00 89 17,400.00 89 17,500.00 89 17,600.00 89 17,700.00 89 17,800.00 89 17,900.00 89	100.00		-8,778.32	4,975.44	14,448,399.00	1,731,553.76	39.78442094	-80.67558780
17,300.00 89 17,400.00 89 17,500.00 89 17,600.00 89 17,700.00 89 17,800.00 89 17,900.00 89	.00 150.00		-8,864.91	5,025.44	14,448,312.41	1,731,603.75	39.78418265	-80.67541097
17,400.00 89 17,500.00 89 17,600.00 89 17,700.00 89 17,800.00 89 17,900.00 89			-8,951.50	5,025.44	14,448,225.82	1,731,653.74	39.78394435	-80.67523413
17,500.00 89 17,600.00 89 17,700.00 89 17,800.00 89 17,900.00 89			-9,038.08	5,125.42	14,448,139.23	1,731,703.73	39.78370606	-80.67505730
17,600.00 89 17,700.00 89 17,800.00 89 17,900.00 89			-9,124.67	5,175.41	14,448,052.64	1,731,753.73	39.78346776	-80.67488047
17,700.00 89 17,800.00 89 17,900.00 89			-9,211.26	5,225.41	14,447,966.05	1,731,803.72	39.78322947	-80.67470364
17,800.00 89 17,900.00 89			-9,297.85	5,225.41	14,447,879.46	1,731,853.71	39.78299117	-80.67452682
17,900.00 89			-9,384.44	5,325.39	14,447,792.87	1,731,903.70	39.78275288	-80.6743499
			-9,384.44	5,325.39	14,447,706.28	1,731,953.70	39.78251458	-80.6741731
18,000.00 89			-9,471.03	5,425.38	14,447,619.69	1,732,003.69	39.78227629	-80.6739963
10 100 00 00				5,425.30	14,447,533.10	1,732,053.68	39.78203799	-80.6738195
	.00 150.00		-9,644.21					-80.6736427
	.00 150.00		-9,730.80	5,525.36	14,447,446.51	1,732,103.67	39.78179969	
	.00 150.00		-9,817.39	5,575.35	14,447,359.92	1,732,153.67	39.78156140	-80.6734658
a state of the second	.00 150.00		-9,903.98	5,625.35	14,447,273.33	1,732,203.66	39.78132310	-80.6732890
	.00 150.00		-9,990.57	5,675.34	14,447,186.75	1,732,253.65	39.78108480	-80.67311224
	.00 150.00		-10,077.16	5,725.33	14,447,100.16	1,732,303.64	39.78084650	-80.6729354
	.00 150.0		-10,163.75	5,775.32	14,447,013.57	1,732,353.64	39.78060821	-80.6727586
	.00 150.00		-10,250.34	5,825.32	14,446,926.98	1,732,403.63	39.78036991	-80.67258180
	.00 150.00	and the second se	-10,336.93	5,875.31	14,446,840.39	1,732,453.62	39.78013161	-80.67240499
	.00 150.00		-10,423.51	5,925.30	14,446,753.80	1,732,503.61	39.77989331	-80.6722281
	.00 150.00		-10,510.10	5,975.29	14,446,667.21	1,732,553.60	39.77965501	-80.6720513
	.00 150.00		-10,596.69	6,025.28	14,446,580.62	1,732,603.60	39.77941671	-80.6718745
	.00 150.00	Contraction of the second s	-10,683.28	6,075.28	14,446,494.03	1,732,653.59	39.77917841	-80.6716977
	.00 150.00		-10,769.87 -10,773.22	6,125.27 6,127.20	14,446,407.44 14,446,404.09	1,732,703.58 1,732,705.52	39.77894011 39.77893089	-80.6715209 -80.6715141
PBHL/TD		-,		-,			THE CONTRACT	



Planning Report - Geographic



Database:	DB_Jul2216dt_v14	Local Co-ordinate Reference:	Well Heaven Hill 3-4 HM
Company:	Tug Hill Operating LLC	TVD Reference:	RKB=1326 @ 1326.00usft
Project:	Marshall County, West Virginia	MD Reference:	RKB=1326 @ 1326.00usft
Site:	Heaven Hill 3	North Reference:	Grid
Well:	Heaven Hill 3-4 HM	Survey Calculation Method:	Minimum Curvature
Wellbore:	Original Hole		
Design:	rev2		

Design Targets									
Target Name - hit/miss target - Shape	Dip Angle (°)	Dip Dir. (°)	TVD (usft)	+N/-S (usft)	+E/-W (usft)	Northing (usft)	Easting (usft)	Latitude	Longitude
Heaven Hill 3-4 HM LP - plan misses target - Point	0.00 center by 257	0.00 .86usft at 66	6,752.00 81.77usft M	370.13 D (6585.12 TV	-306.87 /D, 204.16 N,	14,457,547.44 -201.54 E)	1,726,271.44	39.80959590	-80.69427928
Heaven Hill 3-4 HM BHL - plan hits target cen - Point	0.00 iter	0.01	6,977.00	-10,773.22	6,127.20	14,446,404.09	1,732,705.52	39.77893089	-80.67151410

Casing Points

Measured Depth (usft)	Vertical Depth (usft)	Name	Casing Diameter ('')	Hole Diameter (")
120.00	120.00	30" Csaing @ 120 TVD	30	36
1,090.00	1,090.00	13 3/8" Casing @ 1090 TVD	13-3/8	17
2,800.82	2,800,00	9 5/8" Casing @ 2800 TVD	9-5/8	12-1/4

lan Annotations					
Measured Depth (usft)	Vertical Depth (usft)	Local Coor +N/-S (usft)	dinates +E/-W (usft)	Comment	
1,200.00	1,200.00	0.00	0.00	KOP Begin 2°/100' build	
1,350.00	1,349.93	0.00	3.93	Begin 3.00° tangent	
1,850.00	1,849.25	0.00	30.09	Begin 2°/100' drop	
2,000.00	1,999.18	0.00	34.02	Begin vertical hold section	
4,000.82	4,000.00	0.00	34.02	Begin 2°/100' build	
4,737.55	4,728.63	72.06	-26.66	Begin 14.73° tangent	
6,101.05	6,047.29	337.33	-250.04	Begin 10°/100' build/turn	
7,136.07	6,762.90	-150.61	-5.76	Begin 89.00° lateral section	
19,403.87	6,977.00	-10,773.22	6,127.20	PBHL/TD	

WW-9
(4/16)

API Number 47 - 051

Operator's Well No. Heaven Hill 3-4HM

STATE OF WEST VIRGINIA DEPARTMENT OF ENVIRONMENTAL PROTECTION OFFICE OF OIL AND GAS

FLUIDS/ CUTTINGS DISPOSAL & RECLAMATION PLAN

Operator Name Tug Hill Operating, LLC	OP Code _494510851
Watershed (HUC 10) Fish Creek	Quadrangle Glen Easton 7.5'
Do you anticipate using more than 5,000 bbls of water Will a pit be used? Yes No	
If so, please describe anticipated pit waste: _	AST Tanks with proper containment will be used for staging fresh water for frac and flow back water
Will a synthetic liner be used in the pit? Yes	No 🖌 If so, what ml.? AST Tanks will be used with proper contained
Proposed Disposal Method For Treated Pit W	/astes:
Land Application Underground Injection (U Reuse (at API Number	IC Permit NumberUIC 2459, UIC 965, UIC 359, UIC 2D0732540, UIC 2D0732523)
Off Site Disposal (Supply	form WW-9 for disposal location)
Other (Explain	
Will closed loop system be used? If so, describe: <u>Yes</u>	s - For Vertical and Horizontal Drilling
will closed loop system be used? If so, describe:	

Drilling medium anticipated for this well (vertical and horizontal)? Air, freshwater, oil based, etc. Air for vertical / Oil for Horizontal

-If oil based, what type? Synthetic, petroleum, etc. Synthetic Oil Base

Additives to be used in drilling medium? Barite for weight

Drill cuttings disposal method? Leave in pit, landfill, removed offsite, etc. All drill cuttings to be disposed of in a Landfill

-If left in pit and plan to solidify what medium will be used? (cement, lime, sawdust) N/A

Permittee shall provide written notice to the Office of Oil and Gas of any load of drill cuttings or associated waste rejected at any West Virginia solid waste facility. The notice shall be provided within 24 hours of rejection and the permittee shall also disclose where it was properly disposed.

I certify that I understand and agree to the terms and conditions of the GENERAL WATER POLLUTION PERMIT issued on August 1, 2005, by the Office of Oil and Gas of the West Virginia Department of Environmental Protection. I understand that the provisions of the permit are enforceable by law. Violations of any term or condition of the general permit and/or other applicable law or regulation can lead to enforcement action.

I certify under penalty of law that I have personally examined and am familiar with the information submitted on this application form and all attachments thereto and that, based on my inquiry of those individuals immediately responsible for obtaining the information, I believe that the information is true, accurate, and complete. I am aware that there are significant penalties for submitting false information, including the possibility of fine or imprisonment.

Company Official Signature	
Company Official (Typed Name) Sean Gasser	
Company Official Title Engineer	
Subscribed and sworn before me this Sth day of fure	, 20 14
Unnifer lupit	Notary Publicommonwealth of PENNSYLVANI
My commission expires March 12,2018	NOTARIAL SEAL Jennifer Lupi, Notary Public Cecil Twp., Washington County
OFFICE OF OIL AND GAS JUL OF 2017	My Commission Express March 12, 2018 MEMBER, PENNSYLVANIA ASSOCIATION OF NOTARIE

Form WW-9

Operator's Well No. Heaven Hill 3-4HM

Tug Hill Operating, LLC	

Proposed Revegetation Treatmen	nt: Acres Disturbe	Prevegetation p	H <u>6.0</u>				
Lime 3	_ Tons/acre or to o						
Fertilizer type <u>10-20-</u> 2	20						
Fertilizer amount 500							
Mulch 2.5 Tons/acre							
		<u>Seed Mixtur</u>	<u>es</u>				
Temp	orary		Permanent				
Seed Type	lbs/acre		Seed Type	lbs/acre			
Annual Ryegrass	40	Or	chard Grass	12			
Spring Oats 96		La	dino	3			
		Wł	nite Clover	2			

Attach:

Maps(s) of road, location, pit and proposed area for land application (unless engineered plans including this info have been provided). If water from the pit will be land applied, include dimensions (L x W x D) of the pit, and dimensions (L x W), and area in acreage, of the land application area.

Photocopied section of involved 7.5' topographic sheet.

Plan Approved by: Jun Under
Comments:
Title: $Oil \neq Oas / uspector Date: 1/5/17 Field Reviewed? Yes)No $
Field Reviewed? Yes () No

OFFICE OF OIL AND GAS JUL OT 2017

<u>n47-051-01947</u> **WW-9** PROPOSED SUPPLEMENT PG. 1 HEAVEN HILL 3 - 4HM NOTES: 1. O – DENOTES INSTALL 18" PVC CULVERT AND APPLY APPROPRIATE SEDIMENT OUTLET CONTROL (RIP RAP SPLASH PAD) 2 DRAWING NOT TO SCALE TM 7 - PAR 30 1 3. REFERENCE IS HEREBY MADE TO THE REFERENCE IS HEREBY MADE TO THE WV D E P. OFFICE OF OIL & GAS, "EROSION AND SEDIMENT CONTROL FIELD MANUAL" FOR REQUIREMENTS AND BMP'S FOR AVERAGE FIELD CONDITIONS CONCERNING THE MAINTENANCE OF EXISTING ROADS AND THE CONSTRUCTION OF PROPOSED ROADS. FIELD CONDITIONS MAY REQUIRE VARIANCE FROM THESE GUIDELINES AND THE EARTH-WORK CONTRACTOR IS RESPONSIBLE FOR NOTIFICATION TO THE INSPECTOR AND THE OPERATOR SHOULD THESE CONDITIONS OCCUR. 4 55 AC PAR 1 4 INSTALL CULVERTS AS SHOWN ON RECLAMATION PLAN OR AS FIELD CONDITIONS REQUIRE 0 7-11% GRADE 5. ENTRANCES ONTO PUBLIC ROADS SHALL BE CONSTRUCTED OR 435 MAINTAINED IN ACCORDANCE WITH WV D.O.T. REGULATIONS ADDITIONAL PERMITS MAY BE REQUIRED. 6. TEMPORARILY SEED AND MULCH ALL SLOPS UPON CONSTRUCTION OF LOCATION. 7 ALL CUT AND FILL SLOPES ARE 2H 1V SLOPE. 8 ALL TREES 6-INCHES AND ABOVE ARE TO BE CUT AND STACKED BRUSH SLASHINGS ARE TO BE UTILIZED DOWN SLOPE OF SITE AND STRUCTURES TO ACT AS A CONTROL BARRIER IF AVAILABLE TM 7 - PAR. 15 CKY WHITLATCO 7.54 AC 9. SEE HEAVEN HILL 3 SITE PLAN PREPARED BY KELLEY SURVEYING, DATED 2/24/2017 FOR COMPLETE CONSTRUCTION & EROSION AND 390' O 0-3% GRADE SEDIMENT CONTROL DETAILS OCCUPIED TIMBER STOCKPUE 300' • 3-7% GRADE TOPSOIL 420' • 0-4% GRADE TM 7 - PAR 31 DKY WHITLATCH 16.53 AC 155' • 8% GRADE IJ TM 7 - FAR 30 RICKY WHITLATO 72 82 AC TM 7 - PAR. 21 ICKY WHITLATO *** OFFICE OF OIL IN ON SUL OF 2017 SILT FENCE AND/OR SEDIMENT AND EROSION CONTROL MEASURE TOPO SECTION: **OPERATOR:** PREPARED FOR: GLEN EASTON 7.5' TUG HILL TUG HILL OPERATING, LLC 380 SOUTHPOINTE BLVD COUNTY DISTRICT SUITE 200 OPERATING MARSHALL MEADE CANONSBURG, PA 15317 Land & Energy Development DRAWN BY JOB NO. DATE SCALE

Solutions from the ground up. P.O. Box 150 •12 Vanhorn Drive •Glenville, WV 26351 •(304) 462-5634 www.sissurveys.com

K.G.M.

8654

06/29/2017

NONE



Well Site Safety Plan

Tug Hill Operating, LLC

X 1/5/17

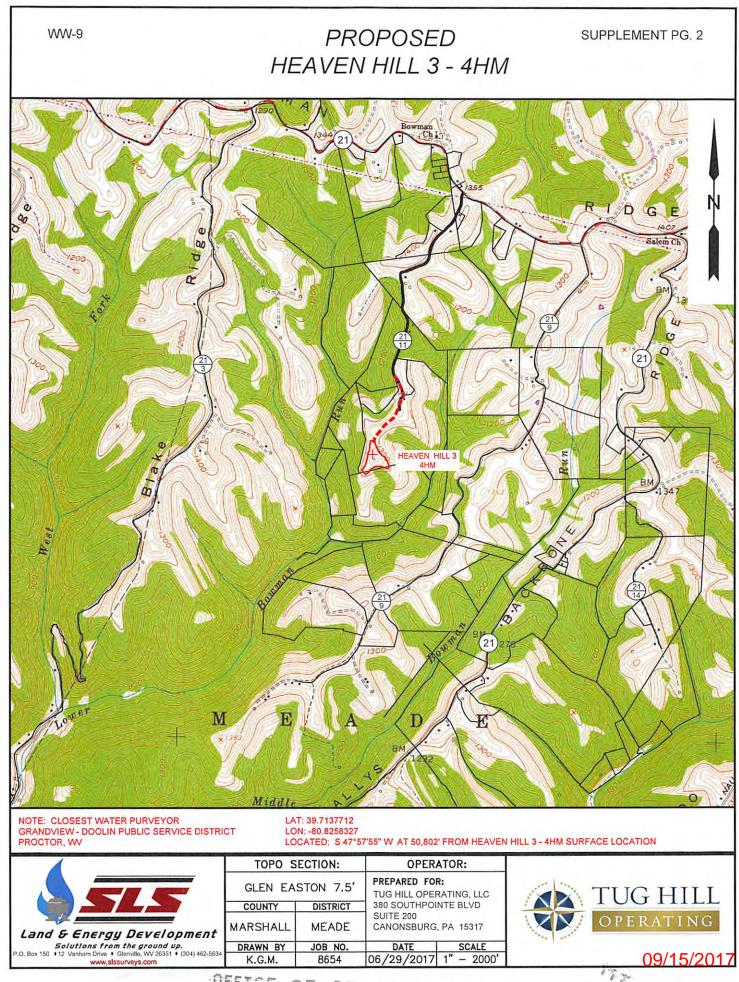
Well Name: Heaven Hill 3-4HM

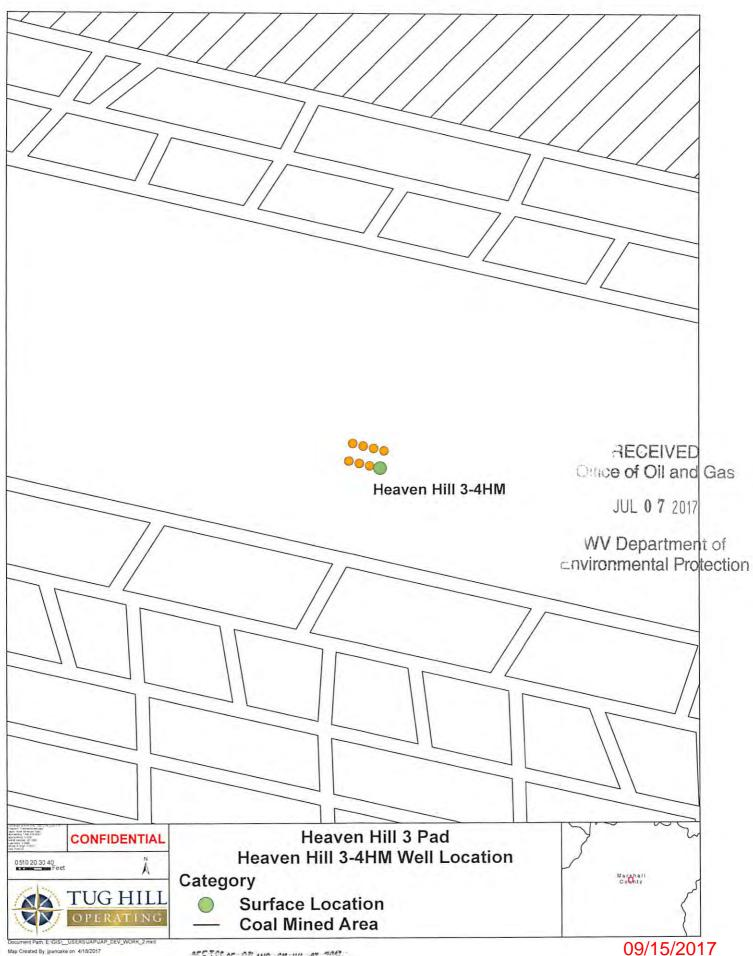
Pad Location: Heaven Hill 3

Marshall County, West Virginia

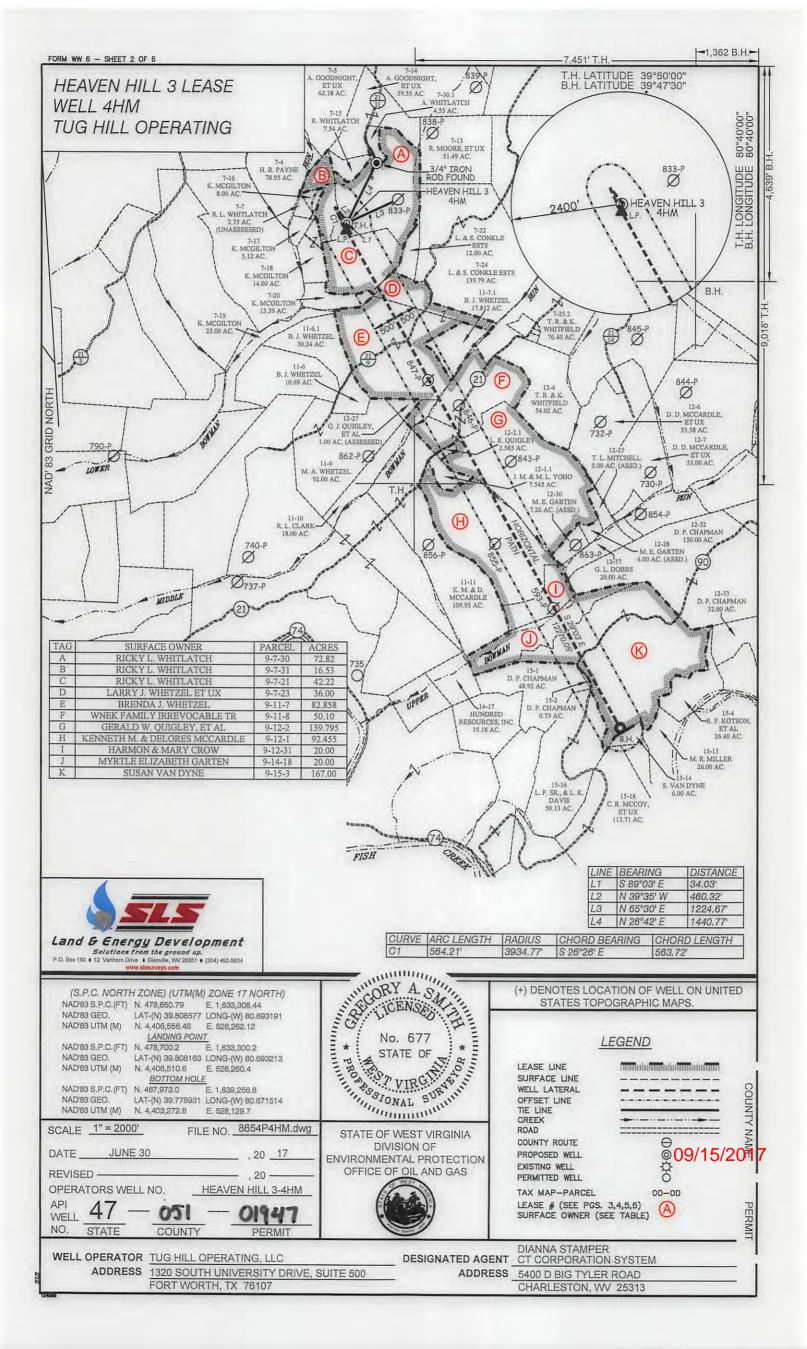
UTM (meters), NAD83, Zone 17: Nort hing-4,406,556.46 Easting -526,262.12

July 2017





OFFICE OF OL MO OF JUL OF 2017



the second second of the second se	7,451' T.H
EAVEN HILL 3 LEASE	T.H. LATITUDE 39°50'00" B.H. LATITUDE 39°47'30"
VELL 4HM TUG HILL OPERATING	00
OG HILL OPERATING	80°40'00"
	ORTH) 4 393191
(S.P.C. NORTH ZONE) (UTM(M) ZONE 17 NO	
NAD'83 S.P.C.(FT) N. 478,850.79 E. 1,633,308.44 NAD'83 GEO. LAT-(N) 39,808577 LONG-(W) 80.6	
NAD'83 UTM (M) N. 4,406,556.46 E. 526,262.12	
LANDING POINT NAD'83 S.P.C.(FT) N. 478,700.2 E. 1,633,300.2 NAD'83 C.F.C. (FT) N. 478,700.2 E. 1,633,300.2	
NAD'83 GEO. LAT-(N) 39.808163 LONG-(W) 80.6 NAD'83 UTM (M) N. 4,406,510.6 E. 526,260.4	393213 B.H.
BOTTOM HOLE NAD'83 S.P.C.(FT) N. 467,973.0 E. 1,639,256.8	
NAD'83 GEO. LAT-(N) 39.778931 LONG-(W) 80.6 NAD'83 UTM (M) N. 4,403,272.8 E. 528,129.7	371514
	2 C
	т.н. 1
	DEEEDENOED
	REFERENCES
	I = 400'
	HEAVEN HILL 3
	TM 7-31 4HM
	1 10 10 A
	1 5 70
	1 192
	LOCUST AT 3-WAYY 5 8
N	TOTES ON SURVEY
PROPOSED G	R WELLS WERE FOUND WITHIN 250' OF
≥ 2500 SQ. 1 625' OF TH	FI. OR DWELLINGS WERE FOUND WITHIN
2. WELL SF	POT CIRCLE & TOPO MARK SCALE IS
Solutions from the ground up.	HE CENTER OF PROPOSED WELL PAD. POT CIRCLE & TOPO MARK SCALE IS 1"=2000'
Solutions from the ground up.	1"=2000"
Box 150 + 12 Vanham Drive + Glenville, WV 28351 + (304) 462-8534 www.sleauveys.com	1"=2000"
Box 150 + 12 Vanham Drive • Glenville, WV 25551 • (304) 462-5634 www.steurveys.com	(+) DENOTES LOCATION OF WELL ON UNITED STATES TOPOGRAPHIC MAPS. DATE JUNE 30 20 17
Box 150 + 12 Vanham Drive • Glenville, WV 25551 • (304) 462-5634 www.steurveys.com	(+) DENOTES LOCATION OF WELL ON UNITED STATES TOPOGRAPHIC MAPS. DATE JUNE 30 20 17
Box 150 + 12 Vanham Drive • Glenville, WV 25551 • (304) 462-5634 www.steurveys.com	(+) DENOTES LOCATION OF WELL ON UNITED STATES TOPOGRAPHIC MAPS. DATE JUNE 30 20 17
Box 150 + 12 Vanharn Difve + Glenville, WV 25351 + (304) 462-8034 www.diseurveys.com	(+) DENOTES LOCATION OF WELL ON UNITED STATES TOPOGRAPHIC MAPS. DATE JUNE 30 20 17
Box 150 + 12 Vanham Drive • Glenville, WV 25551 • (304) 462-5634 www.steurveys.com	(+) DENOTES LOCATION OF WELL ON UNITED STATES TOPOGRAPHIC MAPS. DATE JUNE 30 20 17
Box 150 + 12 Vanbar Drive + Glandla, WV 26351 + (304) 462-5634 WW 26404/92 com HE UNDERSIGNED, HEREBY CERTIFY THAT IS PLAT IS CORRECT TO THE BEST OF MY OWLEDGE AND BELIEF AND SHOWS ALL E INFORMATION REQUIRED BY LAW AND E REGULATIONS ISSUED AND PRESCRIBED THE DIVISION OF ENVIRONMENTAL PROTECTION.	1"=2000" Image: Construction of the state s
Box 150 + 12 Vanham Drive + Genville, WV 25351 + (304) 462-5934 WW 250 + 12 Vanham Drive + Genville, WV 25351 + (304) 462-5934 WW 250 + 12 Vanham Drive + Genville, WV 25351 + (304) 462-5934 WW 250 + 12 Vanham Drive + Genville, WV 25351 + (304) 462-5934 WW 250 + 12 Vanham Drive + Genville, WV 25351 + (304) 462-5934 WW 250 + 12 Vanham Drive + Genville, WV 25351 + (304) 462-5934 WW 250 + 12 Vanham Drive + Genville, WV 25351 + (304) 462-5934 WW 250 + 12 Vanham Drive + Genville, WV 25351 + (304) 462-5934 WV 250 + 12 Vanham Drive + Genville, WV 25351 + (304) 462-5934 WV 250 + 12 Vanham Drive + Genville, WV 25351 + (304) 462-5934 WV 250 + 12 Vanham Drive + Genville, WV 25351 + (304) 462-5934 WV 250 + 12 Vanham Drive + Genville, WV 25351 + (304) 462-5934 WV 250 + 12 Vanham Drive + Genville, WV 250 + (304) 462-5934 WV 250 + 10 Vanham Drive + Genville, WV 250 + 10 Vanham Drive + Genville, WV 250 WV 250 + 10 Vanham Drive + Genville, WV 250 + 10 Vanham Drive + Genville, WV 250 + 10 Vanham Drive + 10 Van	1"=2000' 1 Image: Construction of the state st
Solutions from the ground up. Box 150 + 12 Vanham Drive • Glanville, WV 25351 • (304) 462-5934 WWW.slourwys.com HE UNDERSIGNED, HEREBY CERTIFY THAT S PLAT IS CORRECT TO THE BEST OF MY OWLEDGE AND BELIEF AND SHOWS ALL E INFORMATION REQUIRED BY LAW AND E REGULATIONS ISSUED AND PRESCRIBED THE DIVISION OF ENVIRONMENTAL PROTECTION.	1"=2000' I definition of the second state s
Box 150 + 12 Vanham Drive + Glerville, WV 26351 + (204) 462-5634 WW 26404/92 com HE UNDERSIGNED, HEREBY CERTIFY THAT S PLAT IS CORRECT TO THE BEST OF MY DWLEDGE AND BELIEF AND SHOWS ALL E INFORMATION REQUIRED BY LAW AND E REGULATIONS ISSUED AND PRESCRIBED THE DIVISION OF ENVIRONMENTAL PROTECTION. 	1"=2000' Image: Construction of the second seco
Box 150 + 12 Varham Drive + Glaville, WV 25351 + (204) 462-6934 WW 250 + 12 Varham Drive + Glaville, WV 25351 + (204) 462-6934 WW 250 + 12 Varham Drive + Glaville, WV 25351 + (204) 462-6934 WW 250 + 12 Varham Drive + Glaville, WV 25351 + (204) 462-6934 HE UNDERSIGNED, HEREBY CERTIFY THAT S PLAT IS CORRECT TO THE BEST OF MY DWLEDGE AND BELIEF AND SHOWS ALL E INFORMATION REQUIRED BY LAW AND E REGULATIONS ISSUED AND PRESCRIBED THE DIVISION OF ENVIRONMENTAL PROTECTION.	1"=2000" (+) DENOTES LOCATION OF WELL ON UNITED STATES TOPOGRAPHIC MAPS. STATE STOPOGRAPHIC MAPS. DATE JUNE 30 , 20 17 No. 677 REVISED , 20 17 STATE OF , 20 17 REVISED , 20 17 REVISED , 20 17 NO. 677 STATE OF , 20 0 OPERATORS WELL NO. HEAVEN HILL 3-4HM API WELL 47 OS1 OIG447 NO. 651 OIG447 NO. 651 OIG447 NO. 651 OIG447 IF AL "GAS" PRODUCTION X STORAGE
Solutions from the ground up. Box 150 + 12 Vanham Drive + Glanville, WV 20351 + (304) 492-5934 WWW.statureys.com HE UNDERSIGNED, HEREBY CERTIFY THAT S PLAT IS CORRECT TO THE BEST OF MY DWLEDGE AND BELIEF AND SHOWS ALL EINFORMATION REQUIRED BY LAW AND E REGULATIONS ISSUED AND PRESCRIBED THE DIVISION OF ENVIRONMENTAL PROTECTION. JAPAGAGY 1/2500 FILE NO JAPAGAGY 1/2500 FILE NO JIMUM DEGREE ACCURACY 1/2500 ACCURACY 1/2500 FILE NO SCALE	1"=2000" (+) DENOTES LOCATION OF WELL ON UNITED STATES TOPOGRAPHIC MAPS. DATE JUNE 30 , 20 17 REVISED
Solutions from the ground up. Box 150 + 12 Vanham Drive + Glaville, WV 26351 + (204) 462-6934 WW 200 ELE NO. FILE NO. F	1"=2000" (+) DENOTES LOCATION OF WELL ON UNITED STATES TOPOGRAPHIC MAPS. DATE JUNE 30 , 20 17 REVISED
Solutions from the ground up. Box 150 + 12 Vanhom Drive • Glanville, WV 26351 + (304) 462-6334 WW 26351 + (204) 462-6334 WW 2630	1"=2000" (+) DENOTES LOCATION OF WELL ON UNITED STATES TOPOGRAPHIC MAPS. DATE JUNE 30 , 20 17 No. 677 REVISED , 20 17 STATE OF OPERATORS WELL NO. HEAVEN HILL 3-4HM API WELL 47 OS1 OPERATORS WELL NO. No. 677 STATE OF NO. API WELL 47 No. 677 STATE OS1 OPERATORS WELL NO. HEAVEN HILL 3-4HM API WELL 47 OS1 OPERATORS WELL NO. 8654P4HM.dwg STATE OF WEST VIRGINIA DIVISION OF ENVIRONMENTAL PROTECTION PERMIT 8654P4HM.dwg STATE OF WEST VIRGINIA DIVISION OF ENVIRONMENTAL PROTECTION OFFICE OF OIL AND GAS TO CORS NETWORK) IF STORAGE DEEP SHALLOW_X RSHED LOWER BOWMAN RUN OF FISH CREEK (HUC 10) VINTY MARSHALL QUADRANGLE GLEN EASTON 7.5' ACREAGE 72.82± ACREAGE 72.82±
Solutions from the ground up. Box 150 + 12 Vanham Drive • Glanville, WV 26351 + (304) 462-5634 WWY Albumy Preserve on the sets of MY OWLEDGE AND BELIEF AND SHOWS ALL EINFORMATION REQUIRED BY LAW AND E REGULATIONS ISSUED AND PRESCRIBED THE DIVISION OF ENVIRONMENTAL PROTECTION. S. Margary Mark VIMUM DEGREE ACCURACY 1 / 2500 FILE NO	1"=2000' (+) DENOTES LOCATION OF WELL ON UNITED STATES TOPOGRAPHIC MAPS. DATE JUNE 30 , 20 17 No. 677 STATE OF STATE OF WEST VIRGINIA MULL 47 OPERATORS WELL NO. HEAVEN HILL 3-4HM API WELL 47 OST 0 OPERATORS WELL NO. HEAVEN HILL 3-4HM API WELL 47 ODITY MARCE DOTO IF STATE OF WEST VIRGINIA IF AL IF AL IF AL OVER BOWMAN RU
Solutions from the ground up. Box 150 + 12 Vanham Drive + Olenville, WV 28351 + (304) 462-5634 WWX.Basine, WV 28351 + (304) 462-5634 WVX.Basine, WV 28351 + (304) 462-5634 WVX.Basine, WV 28351 + (304) 462-5634 IS PLAT IS CORRECT TO THE BEST OF MY OWLEDGE AND BELIEF AND SHOWS ALL EINFORMATION REQUIRED BY LAW AND E REGULATION REQUIRED BY LAW AND E REGULATION OF ENVIRONMENTAL PROTECTION. Scale and any of ENVIRONMENTAL PROTECTION. Scale Life NO. Scale Life NO. Scale Life NO. Scale Life NO.	1"=2000' (+) DENOTES LOCATION OF WELL ON UNITED STATES TOPOGRAPHIC MAPS. DATE JUNE 30 , 20 17 No. 677 STATE OF , 20 0 STATE OF , 20 .0 17 REVISED , 20 .0 .0 .0 No. 677 STATE OF .20 .0 .0 STATE OF .20 .20 .0 .20 .0 OPERATORS WELL NO. HEAVEN HILL 3-4HM .4PI .0 .1 .20 .0 No. .20 .0 .20 .0 .0 .0 .20 .0 .0000 .0001 .0 .47 .0 .0 .0 .20 .0 .0001 .0001 .0
Solutions from the ground up. Box 150 + 12 Vanham Drive • Glanville, WV 26351 + (204) 462-6534 WW 268251 + (204) 462-6534 Source of the ground up.	1"=2000' (+) DENOTES LOCATION OF WELL ON UNITED STATES TOPOGRAPHIC MAPS. DATE JUNE 30 , 20 17 No. 677 REVISED , 20 , 20 . STATE OF VIRCUMENT REVISED , 20 . . No. 677 STATE OF QUREATORS WELL NO. HEAVEN HILL 3-4HM API WELL 47 OS1 OPERATORS WELL NO. HEAVEN HILL 3-4HM No. 677 STATE OF WEST VIRGINIA WELL 47 OS1 PERMIT 8654P4HM.dwg STATE OF WEST VIRGINIA DIVISION OF ENVIRONMENTAL PROTECTION PERMIT 8654P4HM.dwg STATE OF WEST VIRGINIA DIVISION OF ENVIRONMENTAL PROTECTION OFFICE OF OIL AND GAS 1" = 2000' IF GAS" PRODUCTION X STORAGE DEEP SHALLOW X RSHED LOWER BOWMAN RUN OF FISH CREEK (HUC 10) X X DUNTY MARSHALL QUADRANGLE GLEN EASTON 7.5' ACREAGE 72.82± LEASE NO. SEE PGS. 3.09/4 5/20 UNTY MARSHALL QUADRANGLE Y PLUG OFF OLD DUNTY MARSHALL GUADRANGLE Y
Solutions from the ground up. Box 150 + 12 Vanham Drive • Glandle, WV 25351 • (304) 462-5534 WWV.Strauvey.com HE UNDERSIGNED, HEREBY CERTIFY THAT IS PLAT IS CORRECT TO THE BEST OF MY OWLEDGE AND BELIEF AND SHOWS ALL E INFORMATION REQUIRED BY LAW AND E REGULATIONS ISSUED AND PRESCRIBED THE DIVISION OF ENVIRONMENTAL PROTECTION. Margany Market VIMUM DEGREE ACCURACY 1/2500 Accuracy 1/2500 FILE NO	I*=2000' I (+) DENOTES LOCATION OF WELL ON UNITED STATES TOPOGRAPHIC MAPS. 20 DATE JUNE 30 , 20 17 No. 677 REVISED , 20 , 20 STATE OF , 20 , 20 , 20 OPERATORS WELL NO. HEAVEN HILL 34HM API WELL 47
Solutions from the ground up. Bor 150 + 12 Vanham Drive • Glanville, WV 25831 • (304) 462-5534 WWY 25831 • (304) 462-5534 IS PLAT IS CORRECT TO THE BEST OF MY OWLEDGE AND BELIEF AND SHOWS ALL EINFORMATION REQUIRED BY LAW AND EREGULATIONS ISSUED AND PRESCRIBED THE DIVISION OF ENVIRONMENTAL PROTECTION. Support of ENVIRONMENTAL PROTECTION. IL Magany Market Advagany Market MIMUM DEGREE ACCURACY ALL DEGRES (SURVEY GRADE TIE ACCURACY IL IQUID WASTE GROUND = 1,344.50' PROPOSED = 1,326.35' WATEL DISTRICT MEADE DISTRICT MEADE OPO	I*=2000' I (+) DENOTES LOCATION OF WELL ON UNITED STATES TOPOGRAPHIC MAPS. DATE JUNE 30 , 20 17 No. 677 STATE OF , 20 0 STATE OF , 20 , 20 17 REVISED , 20 , 20 . OPERATORS WELL NO. HEAVEN HILL 3-4HM API WELL 47 OS11 OPERATORS NO. STATE OF STATE OO9447 NO. STATE OO17 PERMIT 8654P4HIM.dwg STATE OF WEST VIRGINIA DIVISION OF ENVIRONMENTAL PROTECTION PERMIT 8654P4HIM.dwg STATE OF OF OIL AND GAS DIVISION OF ENVIRONMENTAL PROTECTION DIVISION OF ENVIRONMENTAL PROTECTION PERMIT 8654P4HIM.dwg STATE OF WEST VIRGINIA DIVISION OF ENVIRONMENTAL PROTECTION DIVISION OF ENVIRONMENTAL PROTECTION PERMIT 8654P4HIM.dwg STATE OF WEST VIRGINIA DIVISION OF ENVIRONMENTAL PROTECTION X RSHED LOWER BOWMAN RUN OF FISH CREEK (HUC 10) DIVINTY
Solutions from the ground up. Box 150 + 12 Vanham Drive + Olenville, WV 28351 + (304) 462-5634 WWX.Basine, WV 28351 + (304) 462-5634 WVX.Basine, WV 28351 + (304) 462-5634 WVX.Basine, WV 28351 + (304) 462-5634 IS PLAT IS CORRECT TO THE BEST OF MY OWLEDGE AND BELIEF AND SHOWS ALL EINFORMATION REQUIRED BY LAW AND E REGULATION REQUIRED BY LAW AND E REGULATION OF ENVIRONMENTAL PROTECTION. Scale and any of ENVIRONMENTAL PROTECTION. Scale Life NO. Scale Life NO. Scale Life NO. Scale Life NO.	I*=2000' I (+) DENOTES LOCATION OF WELL ON UNITED STATES TOPOGRAPHIC MAPS. .20 DATE JUNE 30 .20 No. 677 REVISED .20 STATE OF OPERATORS WELL NO. HEAVEN HILL 3-4HM API WELL 47 OS11 OIGNN1 8654P4HM.dwg STATE OF WEST VIRGINIA DIVISION OF ENVIRONMENTAL PROTECTION PERMIT 8654P4HM.dwg STATE OF OF OF OIL AND GAS OIGNN1 PERMIT 8654P4HM.dwg STATE OF WEST VIRGINIA DIVISION OF ENVIRONMENTAL PROTECTION OFFICE OF OIL AND GAS I* = 2000' DOFFICE OF OIL AND GAS OFFICE OF OIL AND GAS OINTY AL "GAS" PRODUCTION X STORAGE DEEP_ SHALLOW X RSHED LOWER BOWMAN RUN OF FISH CREEK (HUC 10) X DUNTY MARSHALL QUADRANGLE GLEN EASTON 7.5' ACREAGE 72.82± LEASE NO. SEE PGS. 3.09/4 5/20 MARSHALL QUADRANGLE X PLUG OFF OLD PLUG AND ABANDON CLEAN OUT AND REPLUG_ OTHER TARGET FORMATION MARCELLUS ESTIMATED DEPTH TVD: 6,876' / TMD: 19,414' ESTIMATED DEPTH T

HEAVEN HILL 3 LEASE
WELL 4HM
TUG HILL OPERATING



	No	Lease Name or No.	Tar	Parcel	Granter Lasson ate	Deed Book/Pare
	1	10*15557	A	9-7-30	Grantor, Lessor, etc. RICKY L WHITLATCH ET AL	Deed Book/Page 780 226
	2	10*15557 10*15557	BC		RICKY L WHITLATCH ET AL RICKY L WHITLATCH ET AL	780 225 780 225
	4	10*47051.256.22 10*47051.256.1	D	9-7-23 9-7-23	BEVERLY J HOPSON BRENDA J WHETZEL	913 581 881 145
	6 7	10*15746 10*15247	D	9-7-23	BRUCE D SCHURR CAROL RIGGLE PARSLEY AND JAMES DENNIS PARSLEY	921 478 925 327
	8	10*47051.256.24	D	9-7-23	CATHERINE BONAR PETTIT BILLIE	904 628
	10	10*47051.256.16 10*47051.256.15	D	9-7-23 9-7-23	CHARLOTTE B HUMMELL CHARLOTTE J BONAR YOHO	905 45 904 455
	11 12	10*17506 10*17507	D	9-7-23 9-7-23	CHASKIA F HARRIS AND JAMES M HARRIS DEZRAY METCALF	919 239 919 235
	13 14	10*17415 10*16115	D	9-7-23 9-7-23	DILLON PITSENBARGER EARL W HARRIS	919 241 925 329
	15	10*47051.256.10	D	9-7-23	GRACE LAURA BONAR	905 35
	16 17	10*47051.256.14 10*47051.256.21	D	9-7-23 9-7-23	HUGH R BUZZARD JACK L MASON AND JEAN M MASON	905 43 904 625
	18 19	10*47051.256.20 10*47051.256.11	D	9-7-23 9-7-23	JEFFREY THOMAS PYLES AND TERESA A PYLES JOHN L MASON	907 209 905 37
	20 21	10*47051.256.18 10*47051.256.7	D	9-7-23 9-7-23	JOHN WILLIAM BONAR AND SHIRLEY BONAR MARILYN SUE BUMER	913 522 905 29
	22	10*47051.256.17	D	9-7-23	MAXINE G JOHNSON	904 457
	23 24	10*47051.256.19 10*47051.256.8	D	9-7-23 9-7-23	MICHAEL DAVID PYLES AND CYNTHIA A PYLES PAMELA ANN MASON	907 207 905 31
	25 26	10*47051.256.23 10*47051.256.12	D	9-7-23 9-7-23	ROBERT L BONAR STEVEN A BOHRER	913 556
	27	10*16021	D	9-7-23	TOMMY BONAR AND TANYA S BONAR	925 325
	28	10*47051.256.9 10*47051.256.13	D	9-7-23 9-7-23	WANDA MASON SUNSHINE WILLIAM W CRAIG AND GLENDA L CRAIG	905 33 905 41
	30 31	10*47051.256.22 10*47051.256.1	E	9-11-7	BEVERLY J HOPSON BRENDA J WHETZEL	913 581 881 145
	32	10*15746	E	9-11-7	BRUCE D SCHURR	921 478
	33 34	10*16247 10*47051.256.24	E	9-11-7 9-11-7	CAROL RIGGLE PARSLEY AND JAMES DENNIS PARSLEY CATHERINE BONAR PETTIT BILLIE	925 327 904 628
	35 36	10*47051.256.16 10*47051.256.15	E	9-11-7 9-11-7	CHARLOTTE B HUMMELL CHARLOTTE J BONAR YOHO	905 45
	37	10*17506	E	9-11-7	CHASKIA F HARRIS AND JAMES M HARRIS	919 239
	38 39	10*17507 10*17415	E	9-11-7 9-11-7	DEZRAY METCALF DILLON PITSENBARGER	919 235 919 241
	40 41	10*16115 10*47051.256.10	E	9-11-7 9-11-7	EARL W HARRIS	925 329
	42	10*47051.256.14	E	9-11-7	GRACE LAURA BONAR HUGH R BUZZARD	905 35 905 43
	43 44	10*47051.256.21 10*47051.256.20	E	9-11-7 9-11-7	JACK L MASON AND JEAN M MASON JEFFREY THOMAS PYLES AND TERESA A PYLES	904 626 907 209
	45	10*47051.256.11	E	9-11-7	JOHN L MASON	905 37
	46 47	10*47051.256.18 10*47051.256.7	E	9-11-7 9-11-7	JOHN WILLIAM BONAR AND SHIRLEY BONAR MARILYN SUE BUMER	913 522 905 29
	48 49	10*47051.256.17 10*47051.256.19	E	9-11-7 9-11-7	MAXINE G JOHNSON MICHAEL DAVID PYLES AND CYNTHIA A PYLES	904 457 907 207
	50	10*47051.256.8	E	9-11-7	PAMELA ANN MASON	905 31
	51 52	10*47051.256.23 10*47051.256.12	E		ROBERT L BONAR STEVEN A BOHRER	913 556 905 39
	53 54	10*16021 10*47051.256.9	E	9-11-7 9-11-7	TOMMY BONAR AND TANYA S BONAR WANDA MASON SUNSHINE	925 325 905 33
	55	10*47051.256.13	E	9-11-7	WILLIAM W CRAIG AND GLENDA L CRAIG ALEX RUSSELL AND JOYCE A CAMPBELL	905 41
	56 57	10*16514 10*47051.223.12	F	9-11-8 9-11-8	ALICE GORBY MARTIN	908 243 908 52
	58 59	10*17416 10*16515	F		ANDREW M. ORTIZ ANNA MARIE JACKSON	921 345 908 251
	60	10*47051.223.20	F	9-11-8	BARBARA A BUZZARD	908 24
	61 62	10*17276 10*47051.223.16	F	9-11-8	BERTHA EZELL WYATT BETTY LOU STERN AND WILLIAM KEITH STERN	921 526 908 64
	63 64	10*16880 10*16989	F		BEVERLY ANN STORTS BRITTANY RICHARDSON	921 498 921 376
	65 66	10*47051.223.18	F	9-11-8	BRITTNEY MENEAR	908 57
	67	10*15463 10*16667	F	9-11-8 9-11-8	CHARLES A RINE CHARLES F AND GAIL ANN PYLE	908 274 908 266
	68 69	10*15685 10*15802	F		CHERYLE M TRACEY CHRISTOPHER AND TAMMY RICHARDSON	927 475 921 495
	70 71	10*17130 10*15416	F		CINDY L BARGER	921 137
	72	10*17274	F	9-11-8	CYNTHIA HUDSON DAVID H WILSON	908 219 921 474
	73 74	10*47051.223.8 10*16807	F	9-11-8 9-11-8	DAVID M WILSON DAVID TULLER AND SUSAN STORTS TULLER	907 649 921 513
	75 76	10*15481 10*47051.223.35	F	9-11-8	DEAN P RIGBY AND SUSAN RIGBY	908 197
	77	10*17438	F	9-11-8	DEBRA L CIAFFAGLIONE DENNIS M WILSON	908 190 921 476
	78 79	10*16962 10*16720	F	9-11-8 9-11-8	DENNIS P AND BARBARA EZELL FLORY DONNA ELAINE BRASKETT	921 70 921 152
	80	10*47051.223.11	F	9-11-8	ELIZABETHESTEP	908 37
	81 82	10*47051.223.21 10*16298	F		GARY T WARD AND SHARON D WARD GEOFFREY A SHIEFER AND STEPHANIE L SCHIEFER	908 19 908 238
	83 84	10*17677 10*47051.223.5	F	9-11-8 9-11-8	GEORGE M GONTA JR HAROLD S BROWN II AND MARIA A BROWN	921 89 907 641
	85	10*16815	F	9-11-8	HAROLD W PYLE	921 357
	86	10*17156 10*16668	F		HENRI NELL JACKSON KENT BARNES JACK I AND MERRILEE PYLE	921 139 908 257
	88 89	10*47051.223.7 10*47051.223.13	F	9-11-8	JACK R WILSON JR AND JANE A WILSON JAMES A GORBY	908 4 908 42
	90	10*16839	F	9-11-8	JAMES B FOUNDS AND LYNN M MOWERY	921 73
	91 92	10*16800 10*17588	F		JAMES KENNETH JACKSON AND JULIE JACKSON JAMES M JACKSON	921 93 921 325
	93 94	10*17527 10*17157	F	9-11-8 9-11-8	JAMES MICHAEL EZELL AND LUCILLE D EZELL JAMES N REEVES JR AND RITA M REEVES	921 111 921 367
	95	10*17564	F	9-11-8	JAMES R & TRACEY E NICKOLSON	921 340
	96 97	10*47051.223.31 10*47051.223.19	F	9-11-8 9-11-8	JANICE M GONTA GAVALIK JASON RINE AND HEATHER RINE	908 180 907 629
	98 99	10*47051.223.1 10*17526	F	9-11-8 9-11-8	JEAN ANNE GORBY STORCH JEFFREY L REEVES AND JODY L REEVES	877 216 921 370
	100	10*16977	F	9-11-8	JEREMY COCHENOUR	921 102
					DV A MAL	
	FILE	NO. 8654P4	HM.	dwg	STORI A SAM	
JUNE 30			1-		E AS I TOWNSED TAIL	
EJUNE 30		, 20	17		EQ.	
SED		,20			No. 677	STATE OF WEST VIRGINIA
I STATE OF THE OWNER	10				STATE OF	DIVISION OF ENVIRONMENTAL PROTECTION
	HE	EAVEN HILL	L 3-4	HM_	EQ. A. O.	OFFICE OF OIL AND GAS
RATORS WELL NO.						-
RATORS WELL NO.				2	VIRGAN	
RATORS WELL NO.	1 -	- 019	RMI	1	No. 677 STATE OF WIRCH SUB- NO. 677 STATE OF WIRCH SUB- NO. 677 STATE OF WIRCH SUB- NO. 677 STATE OF WIRCH SUB- NO. 677 STONAL SUB- NO. 677 STONAL SUB- NO. 677 STONAL SUB- NO. 677 STONAL SUB- NO. 677	

WELL OPERATOR TUG HILL OPERATING, LLC DESIGNATED AGENT CT CORPORATION SYSTEM ADDRESS 1320 SOUTH UNIVERSITY DRIVE, SUITE 500 FORT WORTH, TX 76107 ADDRESS 5400 D BIG TYLER ROAD CHARLESTON, WV 25313

HEAVEN HILL 3 LEASE WELL 4HM TUG HILL OPERATING

SLS

Land & Energy Development Solutions from the ground up. P.O. Box 150 + 12 Vanhom Drive + Glenville, WY 20351 + (304) 452-5034 Www.dispuryek.com

				www.sissurveys.com	
Net 10 10 10 10 10 10 10 10 10 10	1 10*17565 2 10*17155 3 10*47051.223.24 4 10*47051.223.25 5 10*17552 6 10*16689	F 9-11-8	Oli & Gas Royalty Owner - Continue JESSE ALLEN JACKSON AND EUZABETH DJACKSON JESSE LEON JR AND TERESA GAIL EZELLE JO DEE K DAVIS JOANNE WELCH JOHN BEVACQUA AND PATRICIA A BEVACQUA JOHN C FOUNDS	921 327 921 118 908 136 906 141 921 144 927 490	
10 10 10 11 11 11 11 11 11	7 10*47051.223.34 8 10*15686 9 10*17275 0 10*16669 1 10*47051.223.32 2 10*17339	F 9-11-8	JOHN CIAFFAGLIONE JOHN OMER BOLTZ JOHN R REVYES AND MONA G REEVES JOHN S AND PATRICIA S DADO JOSEPH GORBY DAKAN JOSEPH W FOUNDS JOSEPH W FOUNDS JOSHUA RINE AND REBECCA RINE	906 170 908 160 921 373 906 269 906 175 921 75 921 75	
13 13 13 13 13 13 13 13	4 10*47051.223.14 5 10*47051.223.28 6 10*17561 7 10*17561 8 10*17444 8 10*17440 9 10*47051.223.15	F 9-11-8	JUSTIN RINE AND BECKY RINE KAREN S GAST KATREN LÆ ROGER L TYRELL KELLY FOUNDS CAMPBELL KENDRA WAUSA LARRY D TAUNT AND NANCY LTAUNT	907 639 908 150 921 559 921 99 921 99 927 484 908 14	
	1 10*16987 2 10*16976 3 10*47051.223.9 4 10*17485 5 10*16478	F 9-11-8 F 9-11-8	LAURE DRIGGERS MANDERSON LAURE EZEL PERRY LESTER GAND CONSTANCE B NICKOLSON UNDA DELBERT MARGIE ANN JACKSON ROBBINS GRAHAM MARION LAND EMILY CAMPBELL MARK E AND LESLEY A STORTS	908 165 921 355 921 343 908 32 921 91 908 245 921 501	
12 12 12 12 12 12 12 12	8 10*17589 9 10*16414 10 10*16991 11 10*16058 12 10*17278	F 9-11-8 F 9-11-8 F 9-11-8 F 9-11-8	MARY BARCAW DUKE MARY CHRISTINE MICKENNA MARY EUZABETH DRIGGERS MARYELEN FOUNDS AND LAUREN FOUNDS MATTIE RUTH JACKSON PRESCOTT MICHAEL LEZEILE MICHAEL LEZEILE	921 105 921 332 908 208 921 79 908 231 921 121	
12 13 12 13 13 13 12 12 12 12 12	44 10*16666 55 10*17554 66 10*16868 77 10*17443 18 10*17377 19 10*47051.223.33	F 9-11-8 F 9-11-8 F 9-11-8 F 9-11-8 F 9-11-8 F 9-11-8	MICHAEL LORTIZ MICHAEL P PYLE MICHAEL TAANKIN MICHAEL W STORTS AND JESSICA M STORTS MICHAEL WORROW-BACK MICTON HOWARD ZELLE JR AND ELIZABETH A EZELLE NANCY CLAFFAGLIONE HOUSLEY	921 349 908 255 921 361 921 504 921 337 921 123 906 185	
14 14 14 14 14 14 14 14 14 14 14 14	10*17484 2 10*16798 3 10*17208 4 10*47051.223.29 5 10*16742	F 9-11-8 F 9-11-8	NATHAN P & BARBARA T ERDOSSY NELDA S JACKSON PATRICK A RANKIN AND ROBIN A RANKIN PATRICK S GALLAGHER AND JOYCE ANN FOUNDS PATSY JO RAJU PAUL C WILSON PHYLLIS J BLAKE	921 108 921 330 921 364 921 86 908 155 927 490 921 150	
14 14 14 15 15 15 15 15	7 10*47051.223.17 8 10*17441 9 10*16448 0 10*16690 1 10*17483 2 10*16662	F 9-11-8	RALPH E HUNTER JR AND CHARLOTTE HUNTER RALPH J WILSON RICAPH L AND JUANITA L CRIM RICARDO ORTIZ RICHARD I PYLE RICHARD I PYLE RICHARD THOMAS AND VICKI J MIMS	908 9 921 522 908 584 921 352 921 359 921 359 926 863	
15 15 15 15 15 15 15	4 10*16297 5 10*47051.223.10 6 10*16545 7 10*16838 8 10*16424 9 10*16383	F 9-11-8	RICK A AND LENORE A STORTS ROBERT A LEADBETTER AND M REBECCA LEADBETTER ROBERT E GORY ROBERT GENARI ROBERT JRIGEN ROBERT JRIGEY ROBERT STEPHEN DRIGGERS	921 507 908 235 908 47 908 260 908 260 921 82 908 241 908 241	
116 116 116 116 116 116 116 116	1 10*16118 2 10*47051.223.22 3 10*17744 4 10*17205 5 10*15750 6 10*17442	F 9-11-8	RONALD S CRIM RUBY RIDDLE JACKSON SALLY COLE SAM PRESLEY EZELL SANDRA JEAN WILSON SANDRA K TRULL SHANE ALLEH AND MENDY JEAN ALLEN	908 79 508 233 908 74 921 116 921 524 908 921 921 524 908 921	
16 16 16 17 17 17 17 17 17	7 10*16821 8 10*16688 9 10*15482 0 10*16415 1 10*17482 2 10*16819	F 9-11-8 F 9-11-8	SHELLA BRASKETT WEICHEY SHERRYL PYLE BAIR SUSAN NELSON TERENCE JA NANCY J ANDERSON TERESA ZELLE RALYA AND DAVID L RALYA TERESA ORTIZ BIGGS TERESA CATIZ BIGGS	921 516 927 481 908 203 908 203 908 231 907 487 921 147	
17 17 17 17 17 17 17 17	4 10*17198 5 10*16996 6 10*47051.223.27 7 10*16863 8 10*16806 9 10*47051.223.26	F 9-11-8	THOMAS GAND DIANE W BAYLESS THOMAS RANKIN TIMI HOBSS TINA MOORE VIRGINIA I WHITMAN WENDY L SMARKEL	927 472 921 141 917 75 908 277 921 334 921 528 908 69	
18 18 18 18 18 18 18 18	1 10*16804 2 10*16516 3 10*15606 4 10*47051.309.3 5 10*16932 6 10*47051.309.1	F 9-11-8 F 9-11-8 G 9-12-2 G 9-12-2 G 9-12-2 G 9-12-2	WILLIAM DALE BRASKETT WILLIAMN AND SHERRY D TAYLOR WILSON ANDREW JACKSON CHK-MAC LLC GERALD W QUIGLEY AND VICKI L QUIGLEY HAYMAKER PROPERTIES LP LESUEE QUIGLEY	921 96 921 510 908 253 798 150 905 12 902 447 905 8	
18 18 18 19 19 19 19 19	8 10*16238 9 10*16244 0 10*16149 1 10*47051.333.1 2 10*47051.333.2	6 9-12-2 Н 9-12-1 Н 9-12-1 Н 9-12-1 Н 9-12-1 Н 9-12-1	LEWIS M QUIGLEY AND MAXINE V QUIGLEY SUSAN MARE JOHNSON AKA SUSAN MARIE HUBER EMILY ANN NICIFOROS THOMAS MICHAEL WALLACE THOMAS SINGGS III WILLIAM MARTIN RIGGS ANGELA RAE MOORE EMILY ANN NICIFOROS	907 217 924 614 924 617 924 617 924 610 904 555 907 220	
13 19 19 19 19 19 19 19 20	4 10*15603 5 10*16149 6 10*47051.333.1 7 10*47051.333.2 8 10*17555 9 10*17452	1 9-12-31 1 9-12-31 1 9-12-31 1 9-12-31 1 9-12-31 J 9-14-18 J 9-14-18	EMILT ANN NICHOROS HAYNURST COMPANY A FLORIDA PARTNERSHIP THOMAS MICHAEL WALLACE THOMAS S RIGGS III WILLIAM MARTIN RIGGS ANGELA RAE MOORE AARON AND JANA K PARRY ALAN H& MARY K DEGARMO ALICE G WIENER AND GERALD S WEINER	924 617 727 253 924 610 904 556 907 220 924 113 924 164 924 174	
	E NO. <u>8654P</u> 4	4HM.dwg	UNITED BY A. SAL	915 131	/20
TEJUNE 30 VISED ERATORS WELL NO FIL 47 051	, 20 , 20 , 20 HEAVEN HILI	<u>17</u> <u>3-4HM</u>	No. 677 STATE OF R NO. 677 STATE OF R NO. 677 STATE OF R DESIGNATED AG	STATE OF WEST VIRGINIA DIVISION OF ENVIRONMENTAL PROTECTION OFFICE OF OIL AND GAS	20
NO. STATE COUNTY WELL OPERATOR TUG HILL C ADDRESS 1320 SOUT	PERATING, I		DESIGNATED AG	DIANNA STAMPER CT CORPORATION SYSTEM ESS 5400 D BIG TYLER ROAD	


HEAVEN HILL 3 LEASE WELL 4HM TUG HILL OPERATING



201 202	10*16183 10*17436	1 1		OI & Gas Royalty Owner - Continued ALLEN R L DAVIS AND DIANA LEE PATTERSON ANDREW M HOOVER AND DINAH R HOOVER	906 924	285 156	
203 204	10*16239 10*17880	1 1	9-14-18	ANGELA LOLDFIELD AND KENNETH WOLDFIELD	924 906 924	287	
205	10*16443 10*16018	1 9	9-14-18	BARBARA BROWN CHAMBERS BARBARA MCFADDEN ALBRIGHT	924 924 906	621 262	
207 208	10*17708 10*17612	1 3	9-14-18	BETTY LOU NOBLE BEVERLY A LEDBETTER	906 923 923	127 480	
209 210	10*16240 10*17830	1	9-14-18	BONNIE SUE PATTERSON SWISHER	906	289	
211	10*16031	1 1	9-14-18	BRIAN AND MELINDA MASTERS CARLI CHMIELEWSKI CARLI CHMIELEWSKI CARLI ODBE US AND KATHLEEN A CHMIELEWSKI CARLINDE US ANTHAL BROXODENKO	925	319 266	
212 213	10*17613 10*16444	1 1	9-14-18	CARLTON DOBBS JR AND MIKHAIL PROKOPENKO CATHERINE ELLEN CHAMBERS	924 924	120 623	
214 215	10*15083 10*17771	1 1		CECIL HARRY ULLY, III AND PAMELA KAY KNIGHT ULLY CHARLES AND USA WARRICK	912 923	47 477	
216 217	10*16535 10*17396		9-14-18	CHARLES E CARSON AND MARY KAY CARSON CHRISTINE L KIDD	906 924	420 158	
218 219	10*16486 10*17614	1 9	9-14-18	DAVID ALAN WILKINSON AND PATRICIA LYNN WILKINSON DAVID DOBBS	924	180 489	
220	10*17528	1 1	9-14-18	DEAN E GARRISON	923	535	
221 222	10*17487 10*17711	1	9-14-18	DEBORAH R MOKOSH DEBRA A WENNEMAN AND KURT J WENNEMAN	924 923	166 520	
223 224	10*16995 10*17579			DIANE ELSIE RAMSEY DON COFFIELD & GLENDA DOBBS	924 923	146 525	
225	10*17563 10*16953			DONALD L WOOD DONALD T AND JEAN K HOGAN	923 924	523 140	
227 228	10*16582 10*16445			DORA BROCK BRAMMER DOUGLAS C AND GWENDLYN D LEWTON	907 925	429 123	
229	10*16511 10*17766	1 1	9-14-18	DOUGLAS R BOWEN EDWARD S & NANCY A ROSENTHAL	906	475	
231	10*16131	1 1	9-14-18	ERIC S DOBBS	923 902	495 68	
232	10*16835 10*16182		9-14-18 9-14-18	ERNEST CARL AUGUSTINE JR FIRST CHRISTIAN CHURCH OF MOUNDSVILLE BY ROGER FRANCIS AND ROBERT ALBERT	924 906	188 283	
234	10*16017			TRUSTEES FLOYD A MCFADDEN	906	260	
235 236	10*15730 10*16442	1 9	9-14-18	FRANCES V CARPENTER FRED T AND JERRY L CHAMBERS	906 924	256 174	
237 238	10*17448 10*16948	1 9		FREDERICK L HERVEY AND CATHY J HERVEY FREDERICK M LEWTON	924	1/4 162 136	
239	10*17209	1 9	9-14-18	GAYLE 5 SHANNON	924 924	168	
240 241	10*16441 10*17515	1 3	9-14-18	GEORGE FRANKLIN AND NANCY ANN REED GLADYS E DOBBS	924 923	619 541	
242 243	10*17769 10*17504	1 4	9-14-18	GLADYS FRAZIER KING GREGG ALAN MILLER AND BETH ANN MILLER	923 924	492 118	
244 245	10*17675 10*16580		9-14-18	GREGORY D & CAROLYN J WIBLE HAROLD C MCFADDEN	923 907	507 480	
246 247	10*17289 10*17879	1 5	9-14-18	HAROLD R HUNTJR AND ELIZABETH A HUNT HARRY R WRIGHT JR	924 924	170 588	
247 248 249	10*16581	1 9	9-14-18	HELEN L SCHILLING	907	489	
250	10*17674 10*16540	1 3	9-14-18	HOWARD L& BETH E WOOD JAMES A WINTER AND CONNIE G WINTER	923 924	505	
251 252	10*17676 10*47051.325.4	1 3	9-14-18	JAMES C.& DEIDRE G DORIA JAMES H WHITE AND RITA FRANKS WHITE	923 906	513 230	
253 254	10*17731 10*17671	1 9	9-14-18	JAMES J MCGHEE AND JEANNINE CHAMBERS MCGHEE JAMES L STOUT	914 923	519 484	
255 256	10*16882 10*16569	1 1	9-14-18	JAMES LEROY AND DARLENE DOBBS OWENS JANICE C BALE	924	190	
257	10*17503	1 9	9-14-18	JANICE L KUHN	907 924	425	
258 259	10*16950 10*16532	1 1	9-14-18	JAY E AND CECILIA E LEWTON JEAN ANN MCFADDEN	924 906	134 459	
260 261	10*16285 10*16483	1 9	9-14-18	JOHN A SHUTZ AND CYNTHIA J SHUTZ JOHN C AND BARBARA H WINTER	906 924	291 178	
262 263	10*16966 10*17885		9-14-18 9-14-18	JOHN GILLETTE AND BARBARA GILLETTE JOHN RUSSELL BECKER	913 924	377 540	
264 265	10*17582 10*16030	1 3	9-14-18	JOHN THOMAS ERAZMUS AND JEAN R ERAZMUS JOSEPH F CHMIELEWSKI AND SANDRA CHMIELEWSKI	924 905	124 264	
266 267	10*47051.325.1 10*16993	1 1	9-14-18	JUDITH A LEWANDOSKY AND ALAN E LEWANDOSKY JULIA HOOVER	906	225	
268 269	10*17517 10*16085	1 1	9-14-18	JULIO ENRIULE & DEBRA K TORRES KATHARYN ANNETTE LILLY LAING AND FREDDIE JOE LAING	923	537	
270	10*16086	1 9	9-14-18	KATHARYN DAY ULLY	912 906	43 272	
271 272	10*16531 10*17668	1 9	9-14-18	KATHY DOBBS WELLS KENNETH R DOBBS	906 923	472 503	
273 274	10*16537 10*15752		9-14-18	KIM D BOWEN AND MADONNA M BOWEN KIM O CHAMBERS AND DEBRA CHAMBERS	907 906	415 258	
275 276	10*16180 10*17131		9-14-18 9-14-18	LARRY L CHAMBERS LAURA E TOTTEN AND LONNIE R TOTTEN	906 924	280 154	
277 278	10*16726 10*16576	1 3	9-14-18	LESLY K WHITE UNDA A MINER AND MICHAEL W MINER	924 927	182 484	
279	10*16992	1 3	9-14-18	LINDA CABRAHAM	924	148	
280 281	10*17520 10*17559	1 1	9-14-18	LUCY P SULLIVAN MARVIN JERRY BLAKE AND LINDA D BLAKE	923 923	533 528	
282 283	10*16087 10*17516	3 1		MARY PENELOPE LILLY MURPHY MARY V DOBBS	912 923	41 539	
284 285	10*17505 10*47051.325.3	1 1	9-14-18	MICHAEL R & LEANNE DOBBS NICHOLAS D PAVLIK AND GLORIA K PAVLIK	924 906	116 228	
286 287	10*16181 10*15144	1 9	9-14-18	NORMA CHRISTINE WHIPP AND GERALD WAYNE BLACK PATTIE S MADRID	906 906	281	
288	10*17580	1 3	9-14-18	PAUL CRAIG CUNNINGHAM	923	278	
289 290	10*17615 10*17581	1 1	9-14-18	PAULA JO WRIGHT PAULA WEIRES	923 923	482 486	
291 292	10*47051.325.8 10*16570			RICK PAVLIK ROBERT D BOWEN AND MARCIA M R BOWEN	906 907	239 420	
293 294	10*17878 10*17413	1 3	9-14-18	ROBERT E & SARAH M ROUSH ROBERT M CHAMBERS AND CHARLOTTE A CHAMBERS	924 924	590 160	
295 295	10*17129 10*17700	1 4		ROBERTA JANE PARKINSON	924	142	
297	10*17616	1 1	9-14-18	ROGER L& MARILYN L GARRISON RONALD & ELZABETH DOBBS	923 924	472	
298 299	10*15477 10*16680	1 1	9-14-18 9-14-18	RONALD A WYCINSKI RONALD J AND JENNIFER CHAMBERS FICCA	906 924	241 186	
300	10*16990			ROSEMARY H BEAVERS	924	152	
			-	No. 677 STATE OF STATE OF STATE OF STATE OF STATE OF STONAL SUBJECT OF STONAL SUBJEC		_	
	NO. 8654P	4HM.dw	vg	CENSED TAT			
JNE 30	, 20		-	EQ. IL THE	05.00	EOT MOOININ	AF WE
	, 20			STATE OF * STATE		EST VIRGINIA ON OF	(09/
ELL NO. HI	EAVEN HIL	1.3-44	M	ENVIRONM	AENT.	AL PROTECTIO	IN N
		- 0-411		OFFICI	EOF	OIL AND GAS	And And
- 051 -	- 019	47		SIONAL SUR IN			
COUNTY	PE	RMIT		THILITING THE STREET			
COUNTY							
COUNTY						AMPER	

HEAVEN HILL 3 LEASE
WELL 4HM
TUG HILL OPERATING

Land & Energy Development Solutions from the ground up. Solutions P.O. Box 150 • 12 Vanhorn Dr ground up. le, WV 26351 + (304) 462-5634 ... Lesse Name or No. Tag. Parcel Oll & Gas Royalty Owner - Continued 10*17564 J 9-14-18 RUDOLPH H PARSONS I 2 10*16572 J 9-14-18 RUSELD HERVEY I 3 10*47051.325.5 J 9-14-18 SAMUE ALAN MCCORD AND WINIFRED A MCKEE I 4 10*16733 J 9-14-18 SHERON JONES I 6 10*16533 J 9-14-18 SHERON JONES I 7 10*17703 J 9-14-18 SHERV NO DOBS I 7 10*17701 J 9-14-18 TRAN WORD I 0 10*17702 J 9-14-18 TARA JEANN WORD I 0 10*17702 J 9-14-18 TRAV LE LASAVAGE I 10*16567 J 9-14-18 TRAVE LASAVAGE I I 10*17500 J 9-14-18 TRAVE LASAVAGE I I 10*17501 J 9-14-18 TRAVE LASAVAGE I Deed Book/Page 923 511 924 132 906 232 924 172 906 237 906 237 906 237 924 172 906 237 906 469 923 498 924 138 923 498 924 138 925 500 914 612 906 443 923 509 906 235 906 222 924 110 924 129 924 525 924 525 924 525 924 176 924 176 923 474 914 524 924 164 924 156 906 287 924 621 906 262 924 623 906 420 924 158 140 429 123 475 188 TRUSTEES K 9-15-3 FLOYD A MCFADDEN K 9-15-3 FREDTAND JERRY LCHAMBERS K 9-15-3 FREDERICK L HERVEY AND CATHY J HERVEY K 9-15-3 FREDERICK MLEWTON K 9-15-3 GATES SHANNON K 9-15-3 GATES TO TA SCARDYN J WINE K 9-15-3 GATES TO TA SCARDYN J WINE 10*16017 10*16442 10*17448 10*16948 10*17209 10*16441 10*17675 174 924 924 924 10117209 K 9-15-3 GAYLE S SHANNON 10116441 K 9-15-3 GEORGE FRANKUN AND NANCY ANN REED 10117705 K 9-15-3 GEORGY DE CANDYN J WIBLE 10117706 K 9-15-3 HAROLD C MCFADDEN 10117269 K 9-15-3 HAROLD C MCFADDEN 10117269 K 9-15-3 HAROLD C MCFADDEN 10117269 K 9-15-3 HAROLD A MUNTER AND CONNIE G WINTER 1011650 K 9-15-3 JAMES H WINTER AND CONNIE G WINTER 1011650 K 9-15-3 JAMES H WINTER AND RCICIUA E LEWTON 1011650 K 9-15-3 JAMES H WINTER AND CICIUA E LEWTON 10116520 K 9-15-3 JANE AND CICIUA E LEWTON 10116521 K 9-15-3 JANE AND CAND DANNI A SHUTZ AND CANNE AND ALAN E LEWANDOSKY 10116522 K 9-15-3 JUDITH A LEWANDOSKY AND ALAN E LEWANDOSKY 10116523 K 9-15-3 JUDITH A LEWANDOSKY AND ALAN E LEWANDOSKY 10116565 K 9-15-3 JUDITH A LEWANDOSKY AND ALAN E LEWANDOSKY 924 170 923 505 924 184 906 230 914 519 907 425 924 134 459 291 178 906 924 924 178 906 225 924 150 907 415 906 258 906 280 924 154 924 154 924 182 907 448 924 148 924 148 906 228 906 281 906 278 906 239 906 239 907 420 924 160 924 142 924 186 924 186 924 152 924 132 906 232 924 172 906 237 906 443 906 235 906 235 924 144 924 129 924 176



WW-6A1 (5/13) Operator's Well No. Heaven Hill 3-4HM

INFORMATION SUPPLIED UNDER WEST VIRGINIA CODE Chapter 22, Article 6A, Section 5(a)(5) IN LIEU OF FILING LEASE(S) AND OTHER CONTINUING CONTRACT(S)

Under the oath required to make the verification on page 1 of this Notice and Application, I depose and say that I am the person who signed the Notice and Application for the Applicant, and that –

- (1) the tract of land is the same tract described in this Application, partly or wholly depicted in the accompanying plat, and described in the Construction and Reclamation Plan;
- (2) the parties and recordation data (if recorded) for lease(s) or other continuing contract(s) by which the Applicant claims the right to extract, produce or market the oil or gas are as follows:

Number	Granter Lasson ata	Grantas Lassas ata	Douglas	Dool:/Dog
INUMBEL	Grantor, Lessor, etc.	Grantee, Lessee, etc.	Royalty	Book/Page

*See attached sheets

Acknowledgement of Possible Permitting/Approval In Addition to the Office of Oil and Gas

The permit applicant for the proposed well work addressed in this application hereby acknowledges the possibility of the need for permits and/or approvals from local, state, or federal entities in addition to the DEP, Office of Oil and Gas, including but not limited to the following:

- · WV Division of Water and Waste Management
- WV Division of Natural Resources WV Division of Highways
- U.S. Army Corps of Engineers
- U.S. Fish and Wildlife Service
- County Floodplain Coordinator

The applicant further acknowledges that any Office of Oil and Gas permit in no way overrides, replaces, or nullifies the need for other permits/approvals that may be necessary and further affirms that all needed permits/approvals should be acquired from the appropriate authority before the affected activity is initiated.

	Well Operator:	Tug Hill Operating, LLC			
析在近時一般,補助就可可能	By:	Amy L. Miller any Stuller			
as of OIL AND W	Its:	Permit Specialist - Appalachia Region			
OFF LUC					

Page 1 of 9_ OFFICE OF OIL AND GA09/15/2047

Lease Name or No. 10°15557	Tag A	Parcel 9-7-30	Grantor, Lessor, etc. RICKY L WHITLATCH ET AL	Grantee, Lessee, etc. CHEVRON USA INC	Royalty 1/8+	Deed Book/Page 780 226	Assignment N/A	Assignment N/A	Assignment Chevron to Tug Hill: 36/148
10*15557	В	9-7-31	RICKY L WHITLATCH ET AL	CHEVRON USA INC	1/8+	780 226	N/A	N/A	Chevron to Tug Hill: 36/148
10*15557	č	9-7-21	RICKY L WHITLATCH ET AL	CHEVRON USA INC	1/8+	780 226	N/A	N/A	Chevron to Tug Hill: 36/148
10*47051.256.22	D	9-7-23	BEVERLY J HOPSON	TH EXPLORATION LLC	1/8+	913 581	N/A	N/A	N/A
10*47051.256.1	D	9-7-23	BRENDA J WHETZEL	TH EXPLORATION LLC	1/8+	881 145	N/A	N/A	N/A N/A
10*15746	D	9-7-23	BRUCE D SCHURR	TH EXPLORATION LLC	1/8+	921 478	N/A	N/A	
10*16247	D	9-7-23	CAROL RIGGLE PARSLEY AND JAMES DENNIS PARSLEY	TH EXPLORATION LLC	1/8+	925 327	N/A	N/A	N/A N/A
10*47051.256.24	D	9-7-23	CATHERINE BONAR PETTIT BILLIE	TH EXPLORATION LLC	1/8+	904 628	N/A	N/A	•
	D	9-7-23	CHARLOTTE B HUMMELL	TH EXPLORATION LLC	1/8+	905 45	N/A		N/A
10*47051.256.16	D			TH EXPLORATION LLC	1/8+	904 455	N/A N/A	N/A	N/A L
10*47051.256.15	-	9-7-23	CHARLOTTE J BONAR YOHO		1/8+		-	N/A	N/A N/A
10*17506	D	9-7-23	CHASKIA F HARRIS AND JAMES M HARRIS		1/8+		N/A	N/A	
10*17507	D	9-7-23	DEZRAY METCALF		•	919 235	N/A	N/A	N/A 🗘
10*17415	D	9-7-23	DILLON PITSENBARGER	TH EXPLORATION LLC	1/8+	919 241	N/A	N/A	N/A Ti
10*16115	D	9-7-23	EARL W HARRIS	TH EXPLORATION LLC	1/8+	925 329	N/A	N/A	N/A
10*47051.256.10	D	9-7-23	GRACE LAURA BONAR	TH EXPLORATION LLC	1/8+	905 35	N/A	N/A	
10*47051.256.14	D	9-7-23	HUGH R BUZZARD	TH EXPLORATION LLC	1/8+	905 43	N/A	N/A	
10*47051.256.21	D	9-7-23	JACK L MASON AND JEAN M MASON	TH EXPLORATION LLC	1/8+	904 626	N/A	N/A	N/A 🗘
10*47051.256.20	D	9-7-23	JEFFREY THOMAS PYLES AND TERESA A PYLES	TH EXPLORATION LLC	1/8+	907 209	N/A	N/A	N/A
10°47051.256.11	D	9-7-23	JOHN L MASON	TH EXPLORATION LLC	1/8+	905 37	N/A	N/A	N/A
10*47051.256.18	D	9-7-23	JOHN WILLIAM BONAR AND SHIRLEY BONAR	TH EXPLORATION LLC	1/8+	913 522	N/A	N/A	N/A
10*47051.256.7	D	9-7-23	MARILYN SUE BUMER	TH EXPLORATION LLC	1/8+	905 29	N/A	N/A	N/A 1
10*47051.256.17	D	9-7-23	MAXINE G JOHNSON	TH EXPLORATION LLC	1/8+	904 457	N/A	N/A	N/A 30
10*47051.256.19	D	9-7-23	MICHAEL DAVID PYLES AND CYNTHIA A PYLES	TH EXPLORATION LLC	1/8+	907 207	N/A	N/A	N/A T
10*47051.256.8	D	9-7-23	PAMELA ANN MASON	TH EXPLORATION LLC	1/8+	905 31	N/A	N/A	N/A
10*47051.256.23	D	9-7-23	ROBERT L BONAR	TH EXPLORATION LLC	1/8+	913 556	N/A	N/A	N/A ()
10*47051.256.12	D	9-7-23	STEVEN A BOHRER	TH EXPLORATION LLC	1/8+	905 39	N/A	N/A	N/A 🕂
10*16021	D	9-7-23	TOMMY BONAR AND TANYA S BONAR	TH EXPLORATION LLC	1/8+	925 325	N/A	N/A	
10*47051.256.9	D	9-7-23	WANDA MASON SUNSHINE	TH EXPLORATION LLC	1/8+	905 33	N/A	N/A	N/A (D
10*47051.256.13	D	9-7-23	WILLIAM W CRAIG AND GLENDA L CRAIG	TH EXPLORATION LLC	1/8+	905 41	N/A	N/A	N/A
10*47051.256.22	E	9-11-7	BEVERLY J HOPSON	TH EXPLORATION LLC	1/8+	913 581	N/A	N/A	N/A ZZ N/A ZZ
10*47051.256.1	E	9-11-7	BRENDA J WHETZEL	TH EXPLORATION LLC	1/8+	881 145	N/A	N/A	N/A ZZ
10°15746	E	9-11-7	BRUCE D SCHURR	TH EXPLORATION LLC	1/8+	921 478	N/A	N/A	N/A 40
10*16247	E	9-11-7	CAROL RIGGLE PARSLEY AND JAMES DENNIS PARSLEY	TH EXPLORATION LLC	1/8+	925 327	N/A	N/A	N/A
10*47051.256.24	E	9-11-7	CATHERINE BONAR PETTIT BILLIE	TH EXPLORATION LLC	1/8+	904 628	N/A	N/A	NI/A
10*47051.256.16	E	9-11-7	CHARLOTTE B HUMMELL	TH EXPLORATION LLC	1/8+	905 45	N/A	N/A	
10*47051.256.15	E	9-11-7	CHARLOTTE J BONAR YOHO	TH EXPLORATION LLC	1/8+	904 455	N/A	N/A	N/A
10°17506	E	9-11-7	CHASKIA F HARRIS AND JAMES M HARRIS	TH EXPLORATION LLC	1/8+	919 239	N/A	N/A	N/A CD
10°17507	E	9-11-7	DEZRAY METCALF	TH EXPLORATION LLC	1/8+	919 235	N/A	N/A	N/A
10*17415	Ē	9-11-7	DILLON PITSENBARGER	TH EXPLORATION LLC	1/8+	919 241	N/A	N/A	
10*16115	Ē	9-11-7	EARL W HARRIS	TH EXPLORATION LLC	1/8+	925 329	N/A	N/A	
10*47051.256.10	Ē	9-11-7	GRACE LAURA BONAR	TH EXPLORATION LLC	1/8+	905 35	N/A	N/A	N/A
10*47051.256.14	Ē	9-11-7	HUGH R BUZZARD	TH EXPLORATION LLC	1/8+	905 43	N/A	N/A	N/A LL
10*47051.256.21	Ε	9-11-7	JACK L MASON AND JEAN M MASON	TH EXPLORATION LLC	1/8+	904 626	N/A	N/A	N/A (S
10*47051.256.20	Ē	9-11-7	JEFFREY THOMAS PYLES AND TERESA A PYLES	TH EXPLORATION LLC	1/8+	907 209	N/A	N/A	N/A 1-1
10*47051.256.11	E	9-11-7	JOHN L MASON	TH EXPLORATION LLC	1/8+	905 37	N/A	N/A	
10*47051.256.18	Ē	9-11-7	JOHN WILLIAM BONAR AND SHIRLEY BONAR	TH EXPLORATION LLC	1/8+	913 522	N/A	N/A	
10*47051.256.7	E	9-11-7	MARILYN SUE BUMER	TH EXPLORATION LLC	1/8+	905 29	N/A	N/A	N/A CD
10*47051.256.17	E	9-11-7	MAXINE G JOHNSON	TH EXPLORATION LLC	1/8+	904 457	N/A	N/A	N/A 14
	E	9-11-7	MICHAEL DAVID PYLES AND CYNTHIA A PYLES	TH EXPLORATION LLC	1/8+	907 207	N/A	N/A	
10*47051.256.19 10*47051.256.8	E	9-11-7	PAMELA ANN MASON	TH EXPLORATION LLC	1/8+	905 31	N/A	N/A	N/A N/A
10*47051.256.23	E		ROBERT L BONAR	TH EXPLORATION LLC	1/8+	913 556	N/A	N/A	
		9-11-7		TH EXPLORATION LLC	1/8+	905 39	N/A		N/A
10*47051.256.12	E	9-11-7	STEVEN A BOHRER	TH EXPLORATION LLC	1/8+	925 325	•	N/A	N/A
10*16021	E	9-11-7	TOMMY BONAR AND TANYA S BONAR	TH EXPLORATION LLC	1/8+	925 325	N/A N/A	N/A	N/A
10*47051.256.9	E	9-11-7	WANDA MASON SUNSHINE	TH EXPLORATION LLC	-		•	N/A	
10*47051.256.13	E	9-11-7	WILLIAM W CRAIG AND GLENDA L CRAIG		1/8+		N/A	N/A	
10*16514	F -		ALEX RUSSELL AND JOYCE A CAMPBELL		1/8+	908 248	N/A	N/A	N/A
10*47051.223.12	F		ALICE GORBY MARTIN		1/8+	908 52	N/A	N/A	N/A 051
10*17416	F		ANDREW M. ORTIZ	TH EXPLORATION, LLC	1/8+	921 346	N/A	N/A	N/A S
10*16515	F	9-11-8		TH EXPLORATION LLC	1/8+	908 251	N/A	N/A	N/A L
10*47051.223.20	F	9-11-8	BARBARA A BUZZARD	TH EXPLORATION LLC	1/8+	908 24	N/A	N/A	N/A O
10°17276	F	9-11-8	BERTHA EZELL WYATT	TH EXPLORATION LLC	1/8+	921 526	N/A	N/A	N/A
									-01947
									~

WW-6A1 Supplement

Lease Name or No.	Tag	Parcel	Grantor, Lessor, etc.	Grantee, Lessee, etc.	Royalty	Deed Book/Page	-	Assignment	Assignment	
10*47051.223.16	F	9-11-8	BETTY LOU STERN AND WILLIAM KEITH STERN	TH EXPLORATION LLC	1/8+	908 64	N/A	N/A	N/A	
10°16880	F	9-11-8	BEVERLY ANN STORTS	TH EXPLORATION LLC	1/8+	921 498	N/A	N/A	N/A	
10°16989	F	9-11-8	BRITTANY RICHARDSON	TH EXPLORATION LLC	1/8+	921 376	N/A	N/A	N/A	
10*47051.223.18	F	9-11-8	BRITTNEY MENEAR	TH EXPLORATION LLC TH EXPLORATION LLC	1/8+	908 57 908 274	N/A	N/A	N/A	
10*15463	F	9-11-8	CHARLES A RINE	TH EXPLORATION LLC	1/8+ 1/8+	908 274 908 266	N/A N/A	N/A N/A	N/A	
10°16667	F	9-11-8	CHARLES F AND GAIL ANN PYLE	TH EXPLORATION LLC	•		•		N/A	
10*16686	F	9-11-8	CHERYLE M TRACEY	TH EXPLORATION LLC	1/8+ 1/8+	927 475 921 495	N/A N/A	N/A N/A	N/A	
10*16802	F	9-11-8	CHRISTOPHER AND TAMMY RICHARDSON	TH EXPLORATION LLC	1/8+	921 137	N/A	N/A N/A	N/A	
10*17130	F	9-11-8 9-11-8	CINDY L BARGER CYNTHIA HUDSON	TH EXPLORATION, LCC	1/8+	908 219	N/A	N/A N/A	N/A	
10*16416	F	9-11-8	DAVID H WILSON	TH EXPLORATION LLC	1/8+	921 474	N/A	N/A	N/A N/A	
10*17274 10*47051.223.8	F	9-11-8	DAVID N WILSON	TH EXPLORATION LLC	1/8+	907 649	N/A	N/A	N/A	
10*16807	F	9-11-8	DAVID IN WILSON DAVID TULLER AND SUSAN STORTS TULLER	TH EXPLORATION LLC	1/8+	921 513	N/A	N/A	N/A	
10*15481	F	9-11-8	DEAN P RIGBY AND SUSAN RIGBY	TH EXPLORATION LLC	1/8+	908 197	N/A	N/A	N/A	
10*47051.223.35	F	9-11-8	DEBRA L CIAFFAGLIONE	TH EXPLORATION LLC	1/8+	908 190	N/A	N/A	NA	
10*17438	F	9-11-8	DENNIS M WILSON	TH EXPLORATION LLC	1/8+	921 476	N/A	N/A	N/A	
10*16962	Ē	9-11-8	DENNIS P AND BARBARA EZELL FLORY	TH EXPLORATION LLC	1/8+	921 70	N/A	N/A	N/A	
10*16720	F	9-11-8	DONNA ELAINE BRASKETT	TH EXPLORATION LLC	1/8+	921 152	N/A	N/A	N/A	
10*47051.223.11	F	9-11-8	ELIZABETH ESTEP	TH EXPLORATION LLC	1/8+	908 37	N/A	N/A	N/A	
10*47051.223.21	F	9-11-8	GARY T WARD AND SHARON D WARD	TH EXPLORATION LLC	1/8+	908 19	N/A	N/A	N/A	
10*16298	F	9-11-8	GEOFFREY A SHIEFER AND STEPHANIE L SCHIEFER	TH EXPLORATION LLC	1/8+	908 238	N/A	N/A	N/A	
10*17677	F	9-11-8	GEORGE M GONTA JR	TH EXPLORATION, LLC	1/8+	921 89	N/A	N/A	N/A	
10*47051.223.5	F	9-11-8	HAROLD S BROWN II AND MARIA A BROWN	TH EXPLORATION LLC	1/8+	907 641	N/A	N/A	N/A	
10*16815	F	9-11-8	HAROLD W PYLE	TH EXPLORATION LLC	1/8+	921 357	N/A	N/A	N/A	
10*17156	F	9-11-8	HENRI NELL JACKSON KENT BARNES	TH EXPLORATION LLC	1/8+	921 139	N/A	N/A	N/A	
10°16668	F	9-11-8	JACK I AND MERRILEE PYLE	TH EXPLORATION LLC	1/8+	908 257	N/A	N/A	N/A	
10*47051.223.7	F	9-11-8	JACK R WILSON JR AND JANE A WILSON	TH EXPLORATION LLC	1/8+	908 4	N/A	N/A	N/A	
10*47051.223.13	F	9-11-8	JAMES A GORBY	TH EXPLORATION LLC	1/8+	908 42	N/A	N/A	N/A	
10°16839	F	9-11-8	JAMES B FOUNDS AND LYNN M MOWERY	TH EXPLORATION LLC	1/8+	921 73	N/A	N/A	N/A	
10°16800	F	9-11-8	JAMES KENNETH JACKSON AND JULIE JACKSON	TH EXPLORATION LLC	1/8+	921 93	N/A	N/A	N/A	
10°17588	F	9-11-8	JAMES M JACKSON	TH EXPLORATION LLC	1/8+	921 325	N/A	N/A	N/A	
10*17527	F	9-11-8	JAMES MICHAEL EZELL AND LUCILLE D EZELL	TH EXPLORATION LLC	1/8+	921 111	N/A	N/A	N/A	
10*17157	F	9-11-8	JAMES N REEVES JR AND RITA M REEVES	TH EXPLORATION LLC	1/8+	921 367	N/A	N/A	N/A	
10°17564	F	9-11-8	JAMES R & TRACEY E NICKOLSON	TH EXPLORATION, LLC	1/8+	921 340	N/A	N/A	N/A	
10*47051.223.31	F	9-11-8	JANICE M GONTA GAVALIK	TH EXPLORATION LLC	1/8+	908 180	N/A	N/A	N/A	
10°47051.223.19	F	9-11-8	JASON RINE AND HEATHER RINE	TH EXPLORATION LLC	1/8+	907 629	N/A	N/A	N/A	
10*47051.223.1	F	9-11-8	JEAN ANNE GORBY STORCH	TH EXPLORATION LLC	1/8+	877 216	N/A	N/A	N/A	
10*17526	F	9-11-8	JEFFREY L REEVES AND JODY L REEVES	TH EXPLORATION LLC	1/8+	921 370	N/A	N/A	N/A	
10*16977	F	9-11-8	JEREMY COCHENOUR	TH EXPLORATION LLC	1/8+	921 102	N/A	N/A	N/A	
10°17565	F	9-11-8	JESSE ALLEN JACKSON AND ELIZABETH D JACKSON	TH EXPLORATION LLC	1/8+	921 327	N/A	N/A	N/A	
10*17155	F	9-11-8	JESSE LEON JR AND TERESA GAIL EZELLE	TH EXPLORATION LLC	1/8+	921 118	N/A	N/A	N/A t	
10°47051.223.24	F	9-11-8	JO DEE K DAVIS	TH EXPLORATION LLC	1/8+	908 136	N/A	N/A		
10*47051.223.25	F	9-11-8	JOANNE WELCH	TH EXPLORATION LLC	1/8+	908 141	N/A	N/A		
10*17552	F	9-11-8	JOHN BEVACQUA AND PATRICIA A BEVACQUA	TH EXPLORATION LLC	1/8+	921 144	N/A	N/A	N/A F-	
10°16689	F	9-11-8	JOHN C FOUNDS		1/8+	927 490	N/A	N/A	N/A CO	
10°47051.223.34	F	9-11-8	JOHN CIAFFAGLIONE	TH EXPLORATION LLC TH EXPLORATION LLC	1/8+ 1/8+	908 170 908 160	N/A N/A	N/A	N/A	
10*15685	F	9-11-8	JOHN OMER BOLTZ	TH EXPLORATION LLC	1/8+	921 373	N/A N/A	N/A N/A	N/A K	
10*17275	•	9-11-8	JOHN R REEVES AND MONA G REEVES	TH EXPLORATION LLC	1/8+	908 269	N/A N/A	N/A N/A	N/A 45 0	
10*16669	F	9-11-8		TH EXPLORATION LLC	1/8+	908 175	N/A	N/A N/A		
10*47051.223.32	F	9-11-8 9-11-8	JOSEPH GORBY DAKAN JOSEPH W FOUNDS	TH EXPLORATION LLC	1/8+	921 75	N/A	N/A		
10*17339	F		JOSEPH W POUNDS	TH EXPLORATION LLC	1/8+	907 634	N/A	N/A		
10*47051.223.6	F	9-11-8	JUSTIN RINE AND REDECCA RINE	TH EXPLORATION LLC	1/8+	907 639	N/A	N/A		
10*47051.223.14	F	9-11-8 9-11-8	KAREN S GAST	TH EXPLORATION LLC	1/8+	908 150	N/A	N/A	N/A L	
10*47051.223.28 10*17561	F	9-11-8	KAREN SGAST KATHRYN L & ROGER L TYRELL	TH EXPLORATION, LLC	1/8+	921 519	N/A	N/A	N/A 101947	
10*17561	F	9-11-8	KELLY FOUNDS CAMPBELL	TH EXPLORATION LLC	1/8+	921 99	N/A	N/A		
10*17444 10*17440	F	9-11-8	KENDRA WALISA	TH EXPLORATION LLC	1/8+	927 484	N/A	N/A	N/A 5	
10*47051.223.15	F	9-11-8	LARRY D TAUNT AND NANCY L TAUNT	TH EXPLORATION LLC	1/8+	908 14	N/A	N/A		
10*47051.223.30	F	9-11-8	LAURIE DRIGGERS MANDERSON	TH EXPLORATION LLC	1/8+	908 165	N/A	N/A	N/A N/A N/A	
10*16987	F	9-11-8	LAURIE EZELL PERRY	TH EXPLORATION LLC	1/8+	921 355	N/A	N/A	N/A ES	
10*16976	F	9-11-8	LESTER G AND CONSTANCE B NICKOLSON	TH EXPLORATION LLC	1/8+	921 343	N/A	N/A	N/A	
	•	•			-		•	•	•	

Lease Name or No.	Tag	Parcel	Grantor, Lessor, etc.	Grantee, Lessee, etc.	Royalty			Assignmen	•	Assignment	:
10*47051.223.9	F	9-11-8	LINDA DELBERT	TH EXPLORATION LLC	1/8+	908	32	N/A	N/A	N/A	
10*17485	F	9-11-8	MARGIE ANN JACKSON ROBBINS GRAHAM	TH EXPLORATION LLC	1/8+	921	91	•	N/A	N/A	
10*16478	F	9-11-8	MARION L AND EMILY CAMPBELL	TH EXPLORATION LLC	1/8+	908	245	•	N/A	N/A	
10*16879	F	9-11-8	MARK E AND LESLEY A STORTS	TH EXPLORATION LLC	1/8+	921	501	•	N/A	N/A	
10*16902	F	9-11-8	MARY BARCAW DUKE	TH EXPLORATION LLC	1/8+	921	105		N/A	N/A	
10*17589	F	9-11-8	MARY CHRISTINE MCKENNA	TH EXPLORATION, LLC	1/8+	921	332	•	N/A	N/A	
10*16414	F	9-11-8	MARY ELIZABETH DRIGGERS	TH EXPLORATION, LCC	1/8+	908	208	•	N/A	N/A	
10*16991	F	9-11-8	MARYELLEN FOUNDS AND LAUREN FOUNDS	TH EXPLORATION LLC	1/8+	921	79		N/A	N/A	
10*16058	F	9-11-8	MATTIE RUTH JACKSON PRESCOTT	TH EXPLORATION LLC	1/8+	908	231	•	N/A	N/A	
10*17278	F	9-11-8	MICHAEL L EZELLE	TH EXPLORATION LLC	1/8+	921	121 349	N/A	N/A	N/A	
10*16808	F	9-11-8	MICHAEL L ORTIZ	TH EXPLORATION LLC TH EXPLORATION LLC	1/8+ 1/8+	921 908	255		N/A	N/A	
10*16666	F	9-11-8		TH EXPLORATION LLC	1/8+	908	361		N/A N/A	N/A	
10*17554	F	9-11-8 9-11-8	MICHAEL T RANKIN	TH EXPLORATION LLC	1/8+	921	501	N/A		N/A	
10*16868	F	9-11-8	MICHAEL W STORTS AND JESSICA M STORTS MICHELLE MORROW-BACK	TH EXPLORATION LLC	1/8+	921	337	N/A	N/A N/A	N/A N/A	1. ma
10*17443	F	9-11-8	MICHELLE MORROW-BACK	TH EXPLORATION LLC	1/8+	921	123		N/A	N/A N/A	0
10*17377 10*47051.223.33	r c	9-11-8	NANCY CLAFFAGLIONE HOUSLEY	TH EXPLORATION LLC	1/8+	908	185	•	N/A	N/A N/A	
10*17566	F	9-11-8 9-11-8	NATHAN P & BARBARA T ERDOSSY	TH EXPLORATION, LLC	1/8+	921	108	•	N/A	N/A	Ŋ
10*17484	F	9-11-8	NELDA S JACKSON	TH EXPLORATION LLC	1/8+	921	330	•	N/A	N/A N/A	
10*16798	F	9-11-8 9-11-8	PATRICK A RANKIN AND ROBIN A RANKIN	TH EXPLORATION LLC	1/8+	921	364	N/A	N/A	N/A	
10*17208	- F	9-11-8	PATRICK & RAININ AND ROBIN & RAININ PATRICK S GALLAGHER AND JOYCE ANN FOUNDS	TH EXPLORATION LLC	1/8+	921	86	•	N/A	N/A	
10*47051.223.29	F	9-11-8 9-11-8	PATRICK'S GALLAGIER AND JOICE ANN FOUNDS	TH EXPLORATION LLC	1/8+	908	155		N/A	N/A	0
10*16742	Ē	9-11-8	PAUL C WILSON	TH EXPLORATION LLC	1/8+	927	490		N/A	N/A	
10*17449	Ē	9-11-8	PHYLLIS J BLAKE	TH EXPLORATION LLC	1/8+	921	150		N/A	N/A	-
10*47051.223.17	F	9-11-8	RALPH E HUNTER JR AND CHARLOTTE HUNTER	TH EXPLORATION LLC	1/8+	908	9	N/A	N/A	N/A	
10*17441	5	9-11-8	RALPH J WILSON	TH EXPLORATION LLC	1/8+	921	522	•	N/A	N/A	105
10*16448	F	9-11-8	RALPH L AND JUANITA L CRIM	TH EXPLORATION LLC	1/8+	908	584	N/A	N/A	N/A	2
10*16690	Ē	9-11-8	RICARDO ORTIZ	TH EXPLORATION LLC	1/8+	921	352	N/A	N/A	N/A	
10*17483	Ē	9-11-8	RICHARD I PYLE	TH EXPLORATION LLC	1/8+	921	359	•	N/A	N/A	10
10*16662	F	9-11-8	RICHARD THOMAS AND VICKI J MIMS	TH EXPLORATION LLC	1/8+	908	863	•	N/A	N/A	T.
10*16836	F	9-11-8	RICK A AND LENORE A STORTS	TH EXPLORATION LLC	1/8+	921	507	N/A	N/A	N/A	65
10*16297	F	9-11-8	ROBERT A LEADBETTER AND M REBECCA LEADBETTER	TH EXPLORATION LLC	1/8+	908	235	N/A	N/A	N/A	
10*47051.223.10	F	9-11-8	ROBERT E GORBY	TH EXPLORATION LLC	1/8+	908	47	•	N/A	N/A	3
10*16545	F	9-11-8	ROBERT G & ELLEN FOUNDS	TH EXPLORATION LLC	1/8+	908	260		N/A	N/A	NO.
10*16838	F	9-11-8	ROBERT G FUNARI	TH EXPLORATION LLC	1/8+	921	82	N/A	N/A	N/A	• X
10*16424	F	9-11-8	ROBERT J RIGBY	TH EXPLORATION, LLC	1/8+	908	241	N/A	N/A	N/A	
10*16383	F	9-11-8	ROBERT STEPHEN DRIGGERS	TH EXPLORATION LLC	1/8+	908	224	N/A	N/A	N/A	-4
10*47051.223.23	F	9-11-8	RONALD S CRIM	TH EXPLORATION LLC	1/8+	908	79	N/A	N/A	N/A	1-1
10*16118	F	9-11-8	RUBY RIDDLE JACKSON	TH EXPLORATION LLC	1/8+	908	233	N/A	N/A	N/A	ŝ
10*47051.223.22	F	9-11-8	SALLY COLE	TH EXPLORATION LLC	1/8+	908	74	N/A	N/A	N/A	
10*17744	F	9-11-8	SAM PRESLEY EZELL	TH EXPLORATION LLC	1/8+	921	116	N/A	N/A	N/A	jr
10*17205	F	9-11-8	SANDRA JEAN WILSON	TH EXPLORATION LLC	1/8+	921	524	N/A	N/A	N/A	()
10*15750	F	9-11-8	SANDRA K TRULL	TH EXPLORATION LLC	1/8+	908	229	N/A	N/A	N/A	
10*17442	F	9-11-8	SHANE ALLEN AND MENDY JEAN ALLEN	TH EXPLORATION LLC	1/8+	921	134	N/A	N/A	N/A	Ļц
10*16821	F	9-11-8	SHEILA BRASKETT WEICHEY	TH EXPLORATION LLC	1/8+	921	516	•	N/A	N/A	5
10*16688	F	9-11-8	SHERRYL PYLE BAIR	TH EXPLORATION LLC	1/8+	927	481	N/A	N/A	N/A	14
10*15482	F	9 -11-8	SUSAN NELSON	TH EXPLORATION LLC	1/8+	908	203	N/A	N/A	N/A	li. Li
10*16415	F	9-11-8	TERENCE J & NANCY J ANDERSON	TH EXPLORATION, LCC	1/8+	908	231	N/A	N/A	N/A	
10*17482	F	9-11-8	TERESA EZELLE RALYA AND DAVID L RALYA	TH EXPLORATION LLC	1/8+	927	487	N/A	N/A	N/A	20
10*16819	F	9-11-8	TERESA ORTIZ BIGGS	TH EXPLORATION LLC	1/8+	921	147	N/A	N/A	N/A	~
10*16837	F	9-11-8	TERRY L AND THELMA A POFF	TH EXPLORATION LLC	1/8+	927	472		N/A	N/A	1
10*17198	F	9-11-8	THOMAS G AND DIANE W BAYLESS	TH EXPLORATION LLC	1/8+	921	141		N/A	N/A	-051
10*16996	F	9-11-8	THOMAS RANKIN	TH EXPLORATION LLC	1/8+	917	75	•	N/A	N/A	خت
10*47051.223.27	F	9-11-8	TIMI J HOBBS	TH EXPLORATION LLC	1/8+	908	277	N/A	N/A	N/A	i -01947
10*16863	F	9-11-8	TINA MOORE	TH EXPLORATION LLC	1/8+	921	334	N/A	N/A	N/A	Ľ,
10*16806	F	9-11-8	VIRGINIA I WHITMAN	TH EXPLORATION LLC	1/8+	921	528	•	N/A	N/A	29
10*47051.223.26	F	9-11-8	WENDY L SMARKEL	TH EXPLORATION LLC	1/8+	908	69	N/A	N/A	N/A	
10*16747	F	9-11-8	WILLIAM DALE BRASKETT	TH EXPLORATION LLC	1/8+	921	96		N/A	N/A	
10*16804	F	9-11-8	WILLIAM N AND SHERRY D TAYLOR	TH EXPLORATION LLC	1/8+	921	510		N/A	N/A	
10*16516	F	9-11-8	WILSON ANDREW JACKSON	TH EXPLORATION LLC	1/8+	908	253	N/A	N/A	N/A	
10*15606	G	9-12-2	CHK-MAC LLC	CHESAPEAKE APPALACHIA LLC	1/8+	798	150	N/A	Chesapeake to Chevron: 30/461	Chevron to Tug Hill: 36	6/148

International 0 0.1 <th< th=""><th>Lease Name or No.</th><th>Tag</th><th>Parcel</th><th>Grantor, Lessor, etc.</th><th>Grantee, Lessee, etc. TH EXPLORATION LLC</th><th>Royaity 1/8+</th><th>Deed Book/Pag 905 1</th><th>-</th><th>Assignment N/A</th><th>Assignment</th></th<>	Lease Name or No.	Tag	Parcel	Grantor, Lessor, etc.	Grantee, Lessee, etc. TH EXPLORATION LLC	Royaity 1/8+	Deed Book/Pag 905 1	-	Assignment N/A	Assignment
Diversion Diversion Part of the set of the						-		•		-
Difference Difference <thdifference< th=""> Difference Differen</thdifference<>										
Direction c 522 Direction Direction <td></td> <td></td> <td></td> <td></td> <td>-</td> <td>-</td> <td></td> <td></td> <td>•</td> <td>-</td>					-	-			•	-
brisda is bits bits <th< td=""><td></td><td></td><td></td><td></td><td></td><td></td><td></td><td></td><td></td><td></td></th<>										
processor Processor <t< td=""><td></td><td>н</td><td></td><td></td><td>TH EXPLORATION LLC</td><td>1/8+</td><td>924 61</td><td>7 N/A</td><td>N/A</td><td></td></t<>		н			TH EXPLORATION LLC	1/8+	924 61	7 N/A	N/A	
Dipological State International Activity of the state of		н	9-12-1	THOMAS MICHAEL WALLACE	TH EXPLORATION LLC	1/8+	924 61	0 N/A	N/A	N/A
Distance Distance Display	10*47051.333.1	н	9-12-1	THOMAS S RIGGS III	TH EXPLORATION LLC	1/8+	904 55	6 N/A	N/A	N/A
IP 1280 IP 1281 MAXIMUM COMPAR ALCREM PARTINERSP DESEMPSION ALCREMULE UP 72 25 MA Changesite Desempsion ALCREM Chandesempsion ALCREM Changesite Desemps	10*47051.333.2	н	9-12-1	WILLIAM MARTIN RIGGS ANGELA RAE MOORE	TH EXPLORATION LLC	1/8+	907 22	0 N/A	N/A	N/A
Difference 1 121-21 TOMANA MORES MULLICE THE PROFEMENTILICE 1/2	10°16244	I I	9-12-31	EMILY ANN NICIFOROS	TH EXPLORATION LLC	1/8+	924 61	7 N/A	N/A	N/A
Displand I Displand Theory Additional Control Lice UN NA NA </td <td>10°15603</td> <td>I.</td> <td>9-12-31</td> <td>HAYHURST COMPANY A FLORIDA PARTNERSHIP</td> <td></td> <td></td> <td></td> <td></td> <td>•</td> <td>Chevron to Tug Hill: 36/148</td>	10°15603	I.	9-12-31	HAYHURST COMPANY A FLORIDA PARTNERSHIP					•	Chevron to Tug Hill: 36/148
Display I Display Nickey Andre Mark Market Nickey Andre Market		1								-
10 10 <th< td=""><td></td><td>I</td><td></td><td></td><td></td><td>-</td><td></td><td></td><td>•</td><td></td></th<>		I				-			•	
1 3 3 3 3 3 3 4		1							•	
1001129 1 9 - 9 - 44 Allice wrent avo default swent The processing of the set of the		1				•		•		
1 9-8-8 ALLEN FL DOWS AND OWNAN LEE PATTERSON THE PEROAMONUL CL 1/4 906 285 N/A N/A N/A N/A N/A 10*17456 1 9-8-14 MAREAN ALDERS AND OWNAN LEE PATTERSON THE PEROAMONUL CL 1/4 962 285 N/A					•	-			•	-
1 9 9 9 8 MADE W. MOREY M. DOVER AND DIANA R MODYRA THE PROBATION.LLC 1/4 90 90 NA NA<						-			-	
1 3-14-13 AMERIA LOBBER AND REMERT WOLDFELD THE SPECIATION LIC 1/4 56 27 N/A						-				
1017100 14-13 AMALA WINGET THE PRODUCTION, LLC 1/2 224 554 N/A		,							•	
1 5 5-5-55 MARAMA RECOVANCIAMERES THE SPECIANTONILLC 1/4 52 51 N/A N/A N/A 10*15038 1 5-5-55 BARSAM ACRODANE ALBRIGHT THE SPECIANTONILLC 1/4 52 1/4 N/A N/A </td <td></td> <td>-</td> <td></td> <td></td> <td></td> <td>•</td> <td></td> <td>•</td> <td></td> <td></td>		-				•		•		
1000000000000000000000000000000000000		•			-				-	
10 9		-				-4 -				
1077520 1 9.4-3 EVENT & EVENT ALGOSTTER N/A N/A N/A N/A N/A N/A 1071526 1 9.4-4 EVENT & EVENT ALGOSTTER THEPROBATION LLC 1/8 923 460 N/A N/A N/A 1071526 1 9.4-4 EVENT SUBJECT ALGOSTTER THEPROBATION LLC 1/8 923 450 N/A N/A N/A 1071526 1 9.4-4 EVENT SUBJECT ALGOSTTER THEPROBATION LLC 1/8 923 400 N/A N/A N/A 1071526 1 9.4-4 EVENT SUBJECT ALGOSTER THEPROBATION LLC 1/8 923 400 N/A N/A N/A N/A 1071717 1 9.4-43 CARLTONOBES RADUELX ADVERTING THEPROBATION LLC 1/8 923 470 N/A N/A N/A N/A 1071726 1 9.4-43 CARLTONOMENT ALLEC 1/8 923 458 N/A N/A N/A N/A 1071726 1 9.4-44 BORNE UNE ADVERTINE ADVERTINE ADVERTINE ADVERTINE ADVERTINE ADVERTINE ADVERTINE ADVERTINE ADVERTINE ADV		-				-		•		
1 9-14-3 0-14-3		-				-			-	
10 ¹ 17393 9 9-14-18 BRANA MO MELINOA MASTESS TH SERIOATMONLIC 1/4 95 319 N/A N/A N/A 10 ¹ 17503 1 9-14-18 CALL CONSEGURATION ELECTRON TH SERIOATMONLIC 1/4 50 2.6 N/A	-					1/8+				~~
1011031 9 </td <td></td> <td>-</td> <td></td> <td></td> <td>TH EXPLORATION LLC</td> <td>1/8+</td> <td>925 31</td> <td>9 N/A</td> <td>N/A</td> <td></td>		-			TH EXPLORATION LLC	1/8+	925 31	9 N/A	N/A	
10 ¹ 71213 1 9-1-12 CARLTON DOBSS IR AND MIXHAUL PRODENDO THE PRICHAMPICULC 1/4 924 1/2 N/A N/A N/A 10 ¹ 1644 1 9-1-12 CATHELENE LEUR CHAMBERS THE PRICHAMPICULC 1/4 923 4/2 N/A N/A N/A N/A 10 ¹ 1665 1 9-1-12 CATLESE CASCON AND MARY KAY CASSON THE PRICHAMPICULC 1/4 924 4/7 N/A N/A N/A N/A 10 ¹ 1665 1 9-1-12 CARLESE CASCON AND MARY KAY CASSON THE PRICHAMPICULC 1/4 924 1/8 N/A N/A N/A N/A 10 ¹ 1666 1 9-1-12 CARLESE CASCON AND MARY KAY CASSON THE PRICHAMPICULC 1/4 924 1/8 N/A N/A N/A 10 ¹ 17266 1 9-1-14 DAVID CARN MULLINN WILLINSON THE PRICHAMPICUL 1/4 924 1/8 N/A N/A N/A 10 ¹ 17266 1 9-1-14 DAVID CARN MULLINN WILLINSON THE PRICHAMPICUL 1/4 923 1/6 N/A N/A N/A 10 ¹ 17266		Ĵ			TH EXPLORATION LLC	1/8+	906 26	6 N/A		N/A
101-1044 1 9-1-10 CTHERRINE ELLEN CHAMBERS THE PRODATION LLC 1/4 924 623 N/A N/A N/A N/A 100-1005 1 9-1-10 CELL HART WIGHT LLY THE PRODATION, LLC 1/4 923 477 N/A N/A <td< td=""><td></td><td>j</td><td></td><td></td><td>TH EXPLORATION LLC</td><td>1/8+</td><td>924 12</td><td>0 N/A</td><td>N/A</td><td>N/A C</td></td<>		j			TH EXPLORATION LLC	1/8+	924 12	0 N/A	N/A	N/A C
10 9.4.4.8 CCU HABAY ULLY, ILLAY DANGEL ALY NUMERIAL CUT NUMERIAL ALY AND PANELA CUT NUMERIAL CUT NU		L			TH EXPLORATION LLC	1/8+	924 62	3 N/A	N/A	N/A ")
1 54-16 CHARLES CLASSON AND MARK KAY CARSON THE DECLORATION LLC 1/8 90 420 N/A N/A N/A N/A 10171396 1 9-14-18 CHARLES CLASSON AND PARK KAY CARSON THE EXPLORATION LLC 1/8 924 180 N/A	10°16083	J	9-14-18	CECIL HARRY LILLY, III AND PAMELA KAY KNIGHT LILLY	TH EXPLORATION LLC	1/8+	912 4	7 N/A	N/A	N/A
1 54.48 PHSTNEL KDD THE BELOARTON LLC 1/8 924 158 N/A N/A N/A N/A 10*1566 1 54.48 DWSTNEL KDD THE BELOARTON LLC 1/8 924 160 N/A	10°17771	J	9-14-18	CHARLES AND LISA WARRICK	TH EXPLORATION, LLC	1/8+	923 47	7 N/A	N/A	N/A SO
101335 131355 <	10*16535	J	9-14-18	CHARLES E CARSON AND MARY KAY CARSON	TH EXPLORATION LLC	1/8+	906 42	0 N/A	N/A	
1 9-14-18 DAVID DOBS THE DP/LORATION, LLC 1/9+ 923 439 N/A N/A N/A 10*17528 J 9-14-18 DEAN E GARISON THE EXPLORATION LLC 1/9+ 923 535 N/A N/A N/A N/A 10*1747 J 9-14-18 DEBNA A WENNEMAAN AND KURT J WENNEMAAN THE EXPLORATION LLC 1/9+ 924 166 N/A N/A N/A N/A 10*17751 J 9-14-18 DEBNA A WENNEMAAN AND KURT J WENNEMAAN THE EXPLORATION LLC 1/9+ 923 166 N/A N/A N/A 10*17579 J 9-14-18 DON COFFIELD & GLENAN DOBS TH EXPLORATION LLC 1/9+ 923 523 N/A N/A N/A 10*15653 J 9-14-18 DON COFFIELD & GLENAN DOBS TH EXPLORATION LLC 1/9+ 923 523 N/A N/A N/A 10*15653 J 9-14-18 DON BOOK BRAMMER TH EXPLORATION LLC 1/9+ 924 140 N/A N/A N/A 10*16454 J 9-14-18 DON GOK BRAMMER <t< td=""><td>10°17396</td><td>J</td><td>9-14-18</td><td>CHRISTINE L KIDD</td><td></td><td>•</td><td></td><td>•</td><td>-</td><td>N/A 3.9</td></t<>	10°17396	J	9-14-18	CHRISTINE L KIDD		•		•	-	N/A 3.9
1017467 J 9-14-10 DEBDA R MCKOSH THE EXPLORATION LLC 1/8+ 924 166 N/A N/A </td <td>10*16486</td> <td>J</td> <td>9-14-18</td> <td>DAVID ALAN WILKINSON AND PATRICIA LYNN WILKINSON</td> <td></td> <td></td> <td></td> <td></td> <td></td> <td>N/A</td>	10*16486	J	9-14-18	DAVID ALAN WILKINSON AND PATRICIA LYNN WILKINSON						N/A
1017467 J 9-14-10 DEBDA R MCKOSH THE EXPLORATION LLC 1/8+ 924 166 N/A N/A </td <td>10*17614</td> <td>J</td> <td></td> <td></td> <td></td> <td></td> <td></td> <td></td> <td></td> <td>N/A</td>	10*17614	J								N/A
1011747 1 9-14-18 DEBUGRAR MONOSH 110 101 10	10*17528	J				•		•	•	
101:0935 J 9:14-18 DIANE ELSIE RAMSEY TH EXPLORATION LLC 1/8+ 924 146 N/A N/A N/A 101:15757 J 9:14-18 DONCOFRID & GLENDA DOBBS TH EXPLORATION LLC 1/8+ 923 525 N/A N/A N/A N/A 101:1565 J 9:14-18 DONALD LWOOD TH EXPLORATION LLC 1/8+ 923 523 N/A N/A N/A 101:1565 J 9:14-18 DONALD TAND JEAN K HOGAN TH EXPLORATION LLC 1/8+ 924 140 N/A N/A N/A 101:16553 J 9:14-18 DOGAB BROCK BRANMER TH EXPLORATION LLC 1/8+ 925 123 N/A N/A N/A 101:16511 J 9:14-18 DOUGLAS C AND GWENDLYN D LEWTON TH EXPLORATION LLC 1/8+ 925 123 N/A N/A N/A 101:16511 J 9:14-18 ERCS DOBS TH EXPLORATION LLC 1/8+ 926 68 N/A N/A <td></td> <td>-</td> <td></td> <td></td> <td></td> <td></td> <td></td> <td></td> <td></td> <td>N/A</td>		-								N/A
1011579 J 9:14:18 DON COFFIELD & GLENDA DOBBS TH EXPLORATION. LLC 1/8+ 923 525 N/A N/A N/A N/A 10115796 J 9:14:18 DONALD T AND LEAN K HOGAN TH EXPLORATION LLC 1/8+ 923 523 N/A DO DO <td></td> <td>-</td> <td></td> <td></td> <td></td> <td>•</td> <td></td> <td>•</td> <td>-</td> <td></td>		-				•		•	-	
10*17563 J 9-14-18 DONAD L WOOD TH EXPLORATION ILC 1/8+ 923 523 N/A N/A <td></td> <td></td> <td></td> <td></td> <td></td> <td>•</td> <td></td> <td>•</td> <td>•</td> <td>• •</td>						•		•	•	• •
10*1693 J 9:14:18 DONALD T AND EAN K HOGAN TH EXPLORATION LLC 1/8+ 924 140 N/A N/A N/A 10*16582 J 9:14:18 DORALD T AND EAN K HOGAN TH EXPLORATION LLC 1/8+ 924 140 N/A N/A N/A N/A 10*16582 J 9:14:18 DOUGLAS C AND GWENDLYN D LEWTON TH EXPLORATION LLC 1/8+ 926 1/8+ N/A		•			•			•		
10*1652 J 9-14-18 DORA BROCK BRAMMER TH EXPLORATION LLC 1/8+ 907 429 N/A N/A N/A 10*1652 J 9-14-18 DOUGLAS C AND GWENDLYN D LEWTON TH EXPLORATION LLC 1/8+ 925 1/23 N/A N/A N/A N/A 10*16511 J 9-14-18 DOUGLAS C AND GWENDLYN D LEWTON TH EXPLORATION LLC 1/8+ 926 475 N/A N/A N/A N/A 10*1676 J 9-14-18 EDWARD S & NANCY A ROSENTHAL TH EXPLORATION LLC 1/8+ 923 495 N/A N/A </td <td></td> <td>-</td> <td></td> <td></td> <td></td> <td></td> <td></td> <td></td> <td></td> <td>•</td>		-								•
10°16445 J 9:14-18 DOUGLAS C AND GWENDLYN D LEWTON TH EXPLORATION LLC 1/8+ 925 123 N/A N/A N/A N/A I'I 10°16511 J 9:14-18 DOUGLAS R BOWEN TH EXPLORATION LLC 1/8+ 905 475 N/A N/A N/A N/A I'I 10°16511 J 9:14-18 EDWARD S ANARCY A ROSENTHAL TH EXPLORATION, LLC 1/8+ 902 68 N/A N/A N/A Y/A 4'I 10°16313 J 9:14-18 ENICS TORL AUGUSTINE JR TH EXPLORATION LLC 1/8+ 902 68 N/A N/A N/A Y/A 4'I 10°16835 J 9:14-18 ENICS TORL AUGUSTINE JR TH EXPLORATION LLC 1/8+ 902 68 N/A N/A N/A Y/A 4'I 1'I 10°16017 J 9:14-18 FRANCES VCARPENTER TH EXPLORATION LLC 1/8+ 906 260 N/A N/A N/A 1'I									•	
10°16511 J 9-14-18 DOUGLAS R BOWEN TH EXPLORATION LLC 1/8+ 906 475 N/A N/A N/A 10°17766 J 9-14-18 EDWARD S & NANCY A ROSENTHAL TH EXPLORATION, LLC 1/8+ 923 495 N/A N/A N/A N/A 10°16131 J 9-14-18 ERNCS DOBBS TH EXPLORATION LLC 1/8+ 902 68 N/A N/A N/A N/A 1/4 10°16131 J 9-14-18 ERNCST CARL AUGUSTINE JR TH EXPLORATION LLC 1/8+ 906 283 N/A N/A N/A N/A 1/4 1/4 1/4 1/4 905 283 N/A N/A N/A N/A 1/4		•							•	
10°16017J9-14-18FLOYD A MCFADDENTH EXPLORATION LLC1/8+906260N/AN/AN/AN/AN/A10°15730J9-14-18FRANCES V CARPENTERTH EXPLORATION LLC1/8+906256N/AN/AN/AN/AN/A10°1642J9-14-18FRED T AND JERRY L CHAMBERSTH EXPLORATION LLC1/8+924174N/AN/AN/AN/A10°16442J9-14-18FRED ERICK L HERVEY AND CATHY J HERVEYTH EXPLORATION LLC1/8+924162N/AN/AN/A10°17448J9-14-18FREDERICK L HERVEY AND CATHY J HERVEYTH EXPLORATION LLC1/8+924162N/AN/AN/A10°17209J9-14-18GORGE FRANKLIN AND NANCY ANN REEDTH EXPLORATION LLC1/8+924168N/AN/AN/A10°16441J9-14-18GORGE FRANKLIN AND NANCY ANN REEDTH EXPLORATION LLC1/8+924169N/AN/AN/A10°17509J9-14-18GLADYS ED COBBSTH EXPLORATION LLC1/8+924169N/AN/AN/A10°17509J9-14-18GLADYS FRAZER KINGTH EXPLORATION LLC1/8+923541N/AN/AN/A10°17504J9-14-18GLADYS FRAZER KINGTH EXPLORATION LLC1/8+923492N/AN/AN/A10°17504J9-14-18GRAGE ALAN MILLER AND BETH ANN MILLERTH EXPLORATION LLC		•				•				N/A
10°16017J9-14-18FLOYD A MCFADDENTH EXPLORATION LLC1/8+906260N/AN/AN/AN/AN/A10°15730J9-14-18FRANCES V CARPENTERTH EXPLORATION LLC1/8+906256N/AN/AN/AN/AN/A10°1642J9-14-18FRED T AND JERRY L CHAMBERSTH EXPLORATION LLC1/8+924174N/AN/AN/AN/A10°16442J9-14-18FRED ERICK L HERVEY AND CATHY J HERVEYTH EXPLORATION LLC1/8+924162N/AN/AN/A10°17448J9-14-18FREDERICK L HERVEY AND CATHY J HERVEYTH EXPLORATION LLC1/8+924162N/AN/AN/A10°17209J9-14-18GORGE FRANKLIN AND NANCY ANN REEDTH EXPLORATION LLC1/8+924168N/AN/AN/A10°16441J9-14-18GORGE FRANKLIN AND NANCY ANN REEDTH EXPLORATION LLC1/8+924169N/AN/AN/A10°17509J9-14-18GLADYS ED COBBSTH EXPLORATION LLC1/8+924169N/AN/AN/A10°17509J9-14-18GLADYS FRAZER KINGTH EXPLORATION LLC1/8+923541N/AN/AN/A10°17504J9-14-18GLADYS FRAZER KINGTH EXPLORATION LLC1/8+923492N/AN/AN/A10°17504J9-14-18GRAGE ALAN MILLER AND BETH ANN MILLERTH EXPLORATION LLC		•				1/8+	923 49	5 N/A		N/A L
10°16017J9-14-18FLOYD A MCFADDENTH EXPLORATION LLC1/8+906260N/AN/AN/AN/AN/A10°15730J9-14-18FRANCES V CARPENTERTH EXPLORATION LLC1/8+906256N/AN/AN/AN/AN/A10°1642J9-14-18FRED T AND JERRY L CHAMBERSTH EXPLORATION LLC1/8+924174N/AN/AN/AN/A10°16442J9-14-18FRED ERICK L HERVEY AND CATHY J HERVEYTH EXPLORATION LLC1/8+924162N/AN/AN/A10°17448J9-14-18FREDERICK L HERVEY AND CATHY J HERVEYTH EXPLORATION LLC1/8+924162N/AN/AN/A10°17209J9-14-18GORGE FRANKLIN AND NANCY ANN REEDTH EXPLORATION LLC1/8+924168N/AN/AN/A10°16441J9-14-18GORGE FRANKLIN AND NANCY ANN REEDTH EXPLORATION LLC1/8+924169N/AN/AN/A10°17509J9-14-18GLADYS ED COBBSTH EXPLORATION LLC1/8+924169N/AN/AN/A10°17509J9-14-18GLADYS FRAZER KINGTH EXPLORATION LLC1/8+923541N/AN/AN/A10°17504J9-14-18GLADYS FRAZER KINGTH EXPLORATION LLC1/8+923492N/AN/AN/A10°17504J9-14-18GRAGE ALAN MILLER AND BETH ANN MILLERTH EXPLORATION LLC		•			TH EXPLORATION LLC	1/8+	902 6	8 N/A	N/A	N/A St ()
10°16017J9-14-18FLOYD A MCFADDENTH EXPLORATION LLC1/8+906260N/AN/AN/AN/AN/A10°15730J9-14-18FRANCES V CARPENTERTH EXPLORATION LLC1/8+906256N/AN/AN/AN/AN/A10°1642J9-14-18FRED T AND JERRY L CHAMBERSTH EXPLORATION LLC1/8+924174N/AN/AN/AN/A10°16442J9-14-18FRED ERICK L HERVEY AND CATHY J HERVEYTH EXPLORATION LLC1/8+924162N/AN/AN/A10°17448J9-14-18FREDERICK L HERVEY AND CATHY J HERVEYTH EXPLORATION LLC1/8+924162N/AN/AN/A10°17209J9-14-18GORGE FRANKLIN AND NANCY ANN REEDTH EXPLORATION LLC1/8+924168N/AN/AN/A10°16441J9-14-18GORGE FRANKLIN AND NANCY ANN REEDTH EXPLORATION LLC1/8+924169N/AN/AN/A10°17509J9-14-18GLADYS ED COBBSTH EXPLORATION LLC1/8+924169N/AN/AN/A10°17509J9-14-18GLADYS FRAZER KINGTH EXPLORATION LLC1/8+923541N/AN/AN/A10°17504J9-14-18GLADYS FRAZER KINGTH EXPLORATION LLC1/8+923492N/AN/AN/A10°17504J9-14-18GRAGE ALAN MILLER AND BETH ANN MILLERTH EXPLORATION LLC		Ĵ			TH EXPLORATION LLC	1/8+	924 18	8 N/A		N/A III
10°16017J9-14-18FLOYD A MCFADDENTH EXPLORATION LLC1/8+906260N/AN/AN/AN/AN/A10°15730J9-14-18FRANCES V CARPENTERTH EXPLORATION LLC1/8+906256N/AN/AN/AN/AN/A10°1642J9-14-18FRED T AND JERRY L CHAMBERSTH EXPLORATION LLC1/8+924174N/AN/AN/AN/A10°16442J9-14-18FRED ERICK L HERVEY AND CATHY J HERVEYTH EXPLORATION LLC1/8+924162N/AN/AN/A10°17448J9-14-18FREDERICK L HERVEY AND CATHY J HERVEYTH EXPLORATION LLC1/8+924162N/AN/AN/A10°17209J9-14-18GORGE FRANKLIN AND NANCY ANN REEDTH EXPLORATION LLC1/8+924168N/AN/AN/A10°16441J9-14-18GORGE FRANKLIN AND NANCY ANN REEDTH EXPLORATION LLC1/8+924169N/AN/AN/A10°17509J9-14-18GLADYS ED COBBSTH EXPLORATION LLC1/8+924169N/AN/AN/A10°17509J9-14-18GLADYS FRAZER KINGTH EXPLORATION LLC1/8+923541N/AN/AN/A10°17504J9-14-18GLADYS FRAZER KINGTH EXPLORATION LLC1/8+923492N/AN/AN/A10°17504J9-14-18GRAGE ALAN MILLER AND BETH ANN MILLERTH EXPLORATION LLC		Ĵ	9-14-18	FIRST CHRISTIAN CHURCH OF MOUNDSVILLE BY ROGER FRANCIS AND ROBERT ALBERT TRUSTEES	TH EXPLORATION LLC	1/8+	906 28	3 N/A	N/A	N/A SIL
10*15/30 J 9-14-18 FRADE S VGARPENER N/A N/A N/A N/A N/A 10*1642 J 9-14-18 FREDE T AND JERRY L CHAMBERS TH EXPLORATION LLC 1/8+ 924 174 N/A N/A N/A N/A 10*16442 J 9-14-18 FREDERICK L HERVEY AND CATHY J HERVEY TH EXPLORATION LLC 1/8+ 924 162 N/A N/A N/A N/A 10*1648 J 9-14-18 FREDERICK L HERVEY AND CATHY J HERVEY TH EXPLORATION LLC 1/8+ 924 162 N/A N/A N/A 10*17209 J 9-14-18 GAVE ES SHANNON TH EXPLORATION LLC 1/8+ 924 168 N/A N/A N/A 10*17209 J 9-14-18 GEORGE FRANKLIN AND NANCY ANN REED TH EXPLORATION LLC 1/8+ 924 168 N/A N/A N/A 10*17505 J 9-14-18 GLADYS E DOBBS TH EXPLORATION LLC 1/8+ 923 541 N/A N/A N/A 10*17509 J 9-14-18 GLADYS FRAZIER KING TH EXPLORATION L		J			TH EXPLORATION LLC	1/8+	906 26	0 N/A	N/A	N/A 2 1
10*1642 J 9-14*18 FRED ENCK L LENAMDERS INA N/A N/A 10*17448 J 9-14*18 FREDERICK L LEWYON TH EXPLORATION LLC 1/8* 924 162 N/A N/A N/A 10*17448 J 9-14*18 FREDERICK L LEWYON TH EXPLORATION LLC 1/8* 924 162 N/A N/A N/A 10*1709 J 9-14*18 GOORGE FRANKLIN AND NANCY ANN REED TH EXPLORATION LLC 1/8* 924 168 N/A N/A N/A 10*1641 J 9-14*18 GEORGE FRANKLIN AND NANCY ANN REED TH EXPLORATION LLC 1/8* 924 168 N/A N/A N/A 10*17509 J 9-14*18 GLADYS E DOBBS TH EXPLORATION LLC 1/8* 924 159 N/A N/A N/A 10*17509 J 9-14*18 GLADYS FRAZIER KING TH EXPLORATION LLC 1/8* 923 541 N/A N/A N/A 10*17504 J 9-14*18 GLADYS FRAZIER KING TH EXPLORATION LLC 1/8* 924 118 N/A N/A <td></td> <td>J</td> <td>9-14-18</td> <td>3 FRANCES V CARPENTER</td> <td>TH EXPLORATION LLC</td> <td>1/8+</td> <td>906 25</td> <td>6 N/A</td> <td>N/A</td> <td></td>		J	9-14-18	3 FRANCES V CARPENTER	TH EXPLORATION LLC	1/8+	906 25	6 N/A	N/A	
10°16948 J 9-14-18 FREDERICK M LEWTON TH EXPLORATION LLC 1/8+ 924 136 N/A N/A 10°16948 J 9-14-18 GAYLE S SHANNON TH EXPLORATION LLC 1/8+ 924 168 N/A N/A N/A 10°16948 J 9-14-18 GAYLE S SHANNON TH EXPLORATION LLC 1/8+ 924 168 N/A N/A N/A 10°1641 J 9-14-18 GEORGE FRANKLIN AND NANCY ANN REED TH EXPLORATION LLC 1/8+ 924 619 N/A N/A N/A 10°17505 J 9-14-18 GLADYS FRAZIER KING TH EXPLORATION LLC 1/8+ 923 541 N/A N/A N/A 10°17504 J 9-14-18 GREGG ALAN MILLER AND BETH ANN MILLER TH EXPLORATION LLC 1/8+ 924 118 N/A N/A 10°17504 J 9-14-18 GREGG ALAN MILLER TH EXPLORATION LLC 1/8+ 924 118 N/A N/A	10*16442	J	9-14-18	3 FRED T AND JERRY L CHAMBERS		•			•	N/A 1-
10*17209 J 9-14-18 GAYLE 5 SHANNON TH EXPLORATION LLC 1/8+ 924 168 N/A N/A 10*17209 J 9-14-18 GEORGE FRANKLIN AND NANCY ANN REED TH EXPLORATION LLC 1/8+ 924 619 N/A N/A N/A 10*17505 J 9-14-18 GLADYS E DOBBS TH EXPLORATION LLC 1/8+ 923 541 N/A N/A N/A 10*17509 J 9-14-18 GLADYS FRAZIER KING TH EXPLORATION LLC 1/8+ 923 492 N/A N/A N/A 10*17504 J 9-14-18 GREGG ALAN MILLER AND BETH ANN MILLER TH EXPLORATION LLC 1/8+ 924 118 N/A N/A N/A	10*17448	J	9-14-18	5 FREDERICK L HERVEY AND CATHY J HERVEY	TH EXPLORATION LLC	•		•		N/A
10*1641 J 9-14-18 GEORGE FRANKLIN AND NANCY ANN REED TH EXPLORATION LLC 1/8+ 924 619 N/A N/A 10*17515 J 9-14-18 GLADYS E DOBBS TH EXPLORATION LLC 1/8+ 923 541 N/A N/A N/A 10*17569 J 9-14-18 GLADYS FRAZIER KING TH EXPLORATION, LLC 1/8+ 923 492 N/A N/A N/A 10*17504 J 9-14-18 GREGG ALAN MILLER AND BETH ANN MILLER TH EXPLORATION LLC 1/8+ 924 118 N/A N/A N/A	10*16948	J	9-14-18	3 FREDERICK M LEWTON						•
10*17515 J 9-14-18 GLADY'S E DOBBS TH EXPLORATION LLC 1/8+ 923 541 N/A N/A 10*17769 J 9-14-18 GLADY'S FRAZIER KING TH EXPLORATION, LLC 1/8+ 923 492 N/A N/A N/A 10*17769 J 9-14-18 GLADY'S FRAZIER KING TH EXPLORATION, LLC 1/8+ 923 492 N/A N/A N/A 10*17504 J 9-14-18 GREGG ALAN MILLER AND BETH ANN MILLER TH EXPLORATION LLC 1/8+ 924 118 N/A N/A	10*17209	J	9-14-18	3 GAYLE S SHANNON		•				-
10*17769 J 9-14-18 GLADYS FRAZIER KING TH EXPLORATION, LLC 1/8+ 923 492 N/A N/A N/A 10*17504 J 9-14-18 GREGG ALAN MILLER AND BETH ANN MILLER TH EXPLORATION LLC 1/8+ 924 118 N/A N/A N/A	10*16441	I	9-14-14	3 GEORGE FRANKLIN AND NANCY ANN REED						-
10° 17504 J 9-14-18 GREGG ALAN MILLER AND BETH ANN MILLER MILLER TH EXPLORATION LLC 1/8+ 924 118 N/A N/A N/A		•						•	-	
		-								-
10*17675 J 9-14-18 GREGORY D & CAROLYN J WIBLE IM EXPLORATION, LLC 1/8+ 923 SU/ N/A N/A N/A N/A		-							•	
	10*17675	1	9-14-1	S GREGURT D & CARULYN J WIBLE	TH EXPLORATION, LLC	1/8+	923 50	7 IN/A	N/A	N/A

Operator's Well No. <u>Heaven Hill 3 - 4HM</u>

VV VV-OAL SU	phiei	nent					operator o ri	
								11 m
Lease Name or No.	Tag	Parcel	Grantor, Lessor, etc.	Grantee, Lessee, etc.	Royalty	Deed Book/Page Assig	nment Assignme	,
10*16580			HAROLD C MCFADDEN	TH EXPLORATION LLC	1/8+		/A N/A	N/A
10*17289	j		HAROLD R HUNT JR AND ELIZABETH A HUNT	TH EXPLORATION LLC	1/8+	924 170 N	/A N/A	N/A
10*17879	Ĵ		HARRY R WRIGHT JR	TH EXPLORATION, LLC	1/8+	924 588 N	/A N/A	
10*16581	Ĵ		HELEN L SCHILLING	TH EXPLORATION LLC	1/8+	907 489 N	/A N/A	N/A N/A N/A
10*17674	J	9-14-18	HOWARD L & BETH E WOOD	TH EXPLORATION, LLC	1/8+	923 505 N	/A N/A	N/A
10*16540	J	9-14-18	JAMES A WINTER AND CONNIE G WINTER	TH EXPLORATION LLC	1/8+	924 184 N	/A N/A	N/A
10°17676	J	9-14-18	JAMES C & DEIDRE G DORIA	TH EXPLORATION, LLC	1/8+	923 513 N	/A N/A	N/A
10*47051.325.4	J	9-14-18	JAMES H WHITE AND RITA FRANKS WHITE	TH EXPLORATION LLC	1/8+	906 230 N	/A N/A	N/A
10°17731	J	9-14-18	JAMES J MCGHEE AND JEANNINE CHAMBERS MCGHEE	TH EXPLORATION LLC	1/8+	914 519 N	/A N/A	N/A
10°17671	J	9-14-18	JAMES L STOUT	TH EXPLORATION LLC	1/8+	923 484 N	/A N/A	N/A
10°16882	J	9-14-18	JAMES LEROY AND DARLENE DOBBS OWENS	TH EXPLORATION LLC	1/8+	924 190 N	/A N/A	N/A N/A N/A
10*16569	J	9-14-18	JANICE C BALE	TH EXPLORATION LLC	1/8+	907 425 N	/A N/A	N/A
10°17503	J	9-14-18	JANICE L KUHN	TH EXPLORATION LLC	1/8+		/A N/A	N/A
10*16950	J	9-14-18	JAY E AND CECILIA E LEWTON	TH EXPLORATION LLC	1/8+	924 134 N	/A N/A	N/A
10*16532	J	9-14-18	JEAN ANN MCFADDEN	TH EXPLORATION LLC	1/8+		/A N/A	N/A
10*16285	J	9-14-18	JOHN A SHUTZ AND CYNTHIA J SHUTZ	TH EXPLORATION LLC	1/8+		/A N/A	N/A
10°16483	J	9-14-18	JOHN C AND BARBARA H WINTER	TH EXPLORATION LLC	1/8+		/A N/A	N/A
10°16966	J	9-14-18	JOHN GILLETTE AND BARBARA GILLETTE	TH EXPLORATION LLC	1/8+		/A N/A	N/A *==
10°17885	J	9-14-18	JOHN RUSSELL BECKER	TH EXPLORATION, LLC	1/8+		/A N/A	N/A
10°17582	J	9-14-18	JOHN THOMAS ERAZMUS AND JEAN R ERAZMUS	TH EXPLORATION LLC	1/8+		/A N/A	11/25
10*16030	J		JOSEPH F CHMIELEWSKI AND SANDRA CHMIELEWSKI	TH EXPLORATION LLC	1/8+		/A N/A	N/A s
10*47051.325.1	J	9-14-18	JUDITH A LEWANDOSKY AND ALAN E LEWANDOSKY	TH EXPLORATION LLC	1/8+		/A N/A	N/A
10*16993	J	9-14-18	JULIA HOOVER	TH EXPLORATION LLC	1/8+		/A N/A	N/A
10°17517	J	9-14-18	JULIO ENRIQUE & DEBRA K TORRES	TH EXPLORATION, LLC	1/8+		/A N/A	N/A []]
10*16085	J	9-14-18	KATHARYN ANNETTE LILLY LAING AND FREDDIE JOE LAING	TH EXPLORATION LLC	1/8+		/A N/A	N/A
10*16086	J	9-14-18	KATHARYN DAY LILLY	TH EXPLORATION LLC	1/8+		/A N/A	N/A
10*16531	1	9-14-18	KATHY DOBBS WELLS	TH EXPLORATION LLC	1/8+		/A N/A	
10*17668	J	9-14-18	KENNETH R DOBBS	TH EXPLORATION, LLC	1/8+		/A N/A	144
10*16537	J		KIM D BOWEN AND MADONNA M BOWEN	TH EXPLORATION LLC	1/8+		/A N/A	N/A
10*15752	J		KIM O CHAMBERS AND DEBRA CHAMBERS	TH EXPLORATION LLC	1/8+		/A N/A	
10*16180	J		LARRY L CHAMBERS	TH EXPLORATION LLC	1/8+		/A N/A	N/A
10*17131	J		LAURA E TOTTEN AND LONNIE R TOTTEN	TH EXPLORATION LLC	1/8+		/A N/A	
10*16726	J		LESLY K WHITE	TH EXPLORATION LLC	1/8+		/A N/A	N/A sta
10*16576	J		LINDA A MINER AND MICHAEL W MINER	TH EXPLORATION LLC	1/8+		/A N/A	
10°16992	J		LINDA C ABRAHAM	TH EXPLORATION LLC	1/8+		/A N/A	N/A
10°17520	1		LUCY P SULLIVAN	TH EXPLORATION LLC	1/8+		/A N/A	N/A
10*17559	1		MARVIN JERRY BLAKE AND LINDA D BLAKE	TH EXPLORATION LLC	1/8+		/A N/A	N/A sist
10*16087	1		MARY PENELOPE LILLY MURPHY		1/8+		/A N/A	N/A N/A
10*17516	1		MARY V DOBBS	TH EXPLORATION LLC	1/8+		/A N/A	
10°17505	J		MICHAEL R & LEANNE DOBBS	TH EXPLORATION, LLC	1/8+		/A N/A	
10*47051.325.3	J		NICHOLAS D PAVLIK AND GLORIA K PAVLIK	TH EXPLORATION LLC TH EXPLORATION LLC	1/8+ 1/8+		/A N/A /A N/A	N/A
10*16181	L L		NORMA CHRISTINE WHIPP AND GERALD WAYNE BLACK	TH EXPLORATION LLC	1/8+		/A N/A	N/A N/A L L
10*16144	,		PATTIE S MADRID	TH EXPLORATION LLC	1/8+		/A N/A	
10*17580				TH EXPLORATION, LLC	1/8+		/A N/A	
10*17615	,		PAULA JO WRIGHT	TH EXPLORATION, LLC	1/8+		/A N/A	N1/A
10*17581	,		B PAULA WEIRES B RICK PAVLIK	TH EXPLORATION LLC	1/8+		/A N/A	N/A 3.6 5
10*47051.325.8	r r		B ROBERT D BOWEN AND MARCIA M R BOWEN	TH EXPLORATION LLC	1/8+		/A N/A	N/A
10*16570	-		ROBERT E & SARAH M ROUSH	TH EXPLORATION, LLC	1/8+		/A N/A	
10*17878	1		ROBERT & CHAMBERS AND CHARLOTTE A CHAMBERS	TH EXPLORATION LLC	1/8+		/A N/A	
10*17413	, ,		ROBERTA JANE PARKINSON	TH EXPLORATION LLC	1/8+		/A N/A	
10*17129			ROBERTA JAVE FARMINGON B ROGER L & MARILYN L GARRISON	TH EXPLORATION, LLC	1/8+		/A N/A	
10*17700	,		ROMALD & ELIZABETH DOBBS	TH EXPLORATION, LLC	1/8+		/A N/A	
10°17616 10°15477	L L		RONALD & ELIZABETH DOBBS	TH EXPLORATION LLC	1/8+		/A N/A	N/A
	,		3 RONALD A WICHNER	TH EXPLORATION LLC	1/8+		/A N/A	N/A
10*16680 10*16990	,		ROSEMARY H BEAVERS	TH EXPLORATION LLC	1/8+		/A N/A	N/A
10*17664	,		RUDOLPH H PARSONS	TH EXPLORATION, LLC	1/8+		/A N/A	N/A
10*16952	,		RUSSELL D HERVEY	TH EXPLORATION LLC	1/8+		/A N/A	N/A
10*47051.325.5	,		SAMUEL ALAN MCCORD AND WINIFRED A MCKEE	TH EXPLORATION LLC	1/8+		/A N/A	N/A
10*16733	r r		SAMOLE ALAN MICLORD AND WINIPRED A MICKLE	TH EXPLORATION LLC	1/8+		/A N/A	N/A
10*47051.325.7	,		SHERON JONES	TH EXPLORATION LLC	1/8+		/A N/A	N/A
10 4/031.323./	,	2-14-14						170

Lease Name or No. 10*16533	Tag J		Grantor, Lessor, etc. SHIRLEY ANN DOBBS	Grantee, Lessee, etc. TH EXPLORATION LLC	Royalty 1/8+	Deed Book/Page 906 469	-	Assignment N/A	Assignment N/A
10*17703	í		SHIRLEY N COX	TH EXPLORATION, LLC	1/8+	923 498		N/A	N/A
10*16949	j		STEVEN R AND BRIANNE L UTT	TH EXPLORATION LLC	1/8+	924 138		N/A	N/A
10*17701	j		SUE ANN WORD	TH EXPLORATION, LLC	1/8+	923 470		N/A	N/A
10*17702	j		TAMMY BETH RAMSEY	TH EXPLORATION, LLC	1/8+	925 500		N/A	N/A
10*16967	j		TARA JEANNE MINOR AND JENNIFER A KNAPP	TH EXPLORATION LLC	1/8+	914 612	N/A	N/A	N/A
10*16534	j		TERRY LEE LASAVAGE	TH EXPLORATION LLC	1/8+	906 443		N/A	N/A
10*17667			THOMAS BRIAN WARRICK	TH EXPLORATION, LLC	1/8+	923 509	•	N/A	N/A
10*47051.325.6	i		THOMAS O MCCORD	TH EXPLORATION LLC	1/8+	906 235		N/A	N/A
10*47051.325.2	i		TIMMY LEE STOUT AND DOROTHY MARIE STOUT	TH EXPLORATION LLC	1/8+	906 222	•	N/A	N/A
10*17560	j		TREVOR HOOKS	TH EXPLORATION LLC	1/8+	924 110		N/A	N/A
10*17134	j		UNITED CHRISTIAN MISSIONARY SOCIETY	TH EXPLORATION LLC	1/8+	924 144	•	N/A	N/A
10*17617	j		UNITED DISCIPLES OF CHRIST CHURCH	TH EXPLORATION LLC	1/8+	924 129		N/A	N/A
10*17881	j		WAYLON L & ANGELA J MURPHEE	TH EXPLORATION, LLC	1/8+	924 555	•	N/A	N/A
10*16490	j		WILLIAM H AND MERRY C COTTON	TH EXPLORATION LLC	1/8+	924 176	• • • •	N/A	N/A
10*17767	í		WILLIAM K & LINDA J MERRITT	TH EXPLORATION, LLC	1/8+	923 474	-	N/A	N/A
10*16965	í		WILLIAM & WRIGHT AND CAROLINA WRIGHT	TH EXPLORATION LLC	1/8+	914 524	•	N/A	N/A
10*17452	ĸ	9-14-10	ALAN H & MARY K DEGARMO	TH EXPLORATION, LLC	1/8+	924 164	•	N/A	N/A
10*17432	ĸ	9-15-3	ANDREW M HOOVER AND DINAH R HOOVER	TH EXPLORATION LLC	1/8+	924 156		N/A	N/A
10*16239	ĸ	9-15-3	ANGELA L OLDFIELD AND KENNETH W OLDFIELD	TH EXPLORATION LLC	1/8+	906 287	•	N/A	N/A
	ĸ	9-15-3	BARBARA BROWN CHAMBERS	TH EXPLORATION LLC	1/8+	924 621		N/A	N/A N/A
10*16443	ĸ	9-15-3	BARBARA MCFADDEN ALBRIGHT	TH EXPLORATION LLC	1/8+	906 262	•	N/A	N/A N/A
10*16018	ĸ	9-15-3	CATHERINE ELLEN CHAMBERS	TH EXPLORATION LLC	1/8+	924 623		N/A	
10*16444	ĸ	9-15-3	CHARLES E CARSON AND MARY KAY CARSON	TH EXPLORATION LLC	1/8+	906 420		N/A	N/A
10*16535	, N			TH EXPLORATION LLC		906 420	-	N/A N/A	N/A
10*17396	ĸ	9-15-3		TH EXPLORATION LLC	1/8+ 1/8+	924 158			N/A
10*16486	ĸ	9-15-3	DAVID ALAN WILKINSON AND PATRICIA LYNN WILKINSON		•		•	N/A	N/A
10*17487	ĸ	9-15-3	DEBORAH R MOKOSH	TH EXPLORATION LLC	1/8+	924 166	•	N/A	N/A
10*16995	ĸ	9-15-3	DIANE ELSIE RAMSEY	TH EXPLORATION LLC	1/8+	924 146 923 523		N/A	N/A
10*17563	к	9-15-3	DONALD L WOOD	TH EXPLORATION LLC	1/8+		• • •	N/A	N/A
10*16953	ĸ	9-15-3	DONALD T AND JEAN K HOGAN	TH EXPLORATION LLC	1/8+	924 140		N/A	N/A
10°16582	ĸ	9-15-3	DORA BROCK BRAMMER	TH EXPLORATION LLC	1/8+	907 429		N/A	N/A N/A
10°16445	ĸ	9-15-3	DOUGLAS C AND GWENDLYN D LEWTON	TH EXPLORATION LLC	1/8+	925 123	•	N/A	
10*16511	к	9-15-3	DOUGLAS R BOWEN	TH EXPLORATION LLC	1/8+	906 475	•	N/A	N/A S
10°16835	к	9-15-3	ERNEST CARL AUGUSTINE JR	TH EXPLORATION LLC	1/8+	924 188		N/A	
10*16182	ĸ	9-15-3	FIRST CHRISTIAN CHURCH OF MOUNDSVILLE BY ROGER FRANCIS AND ROBERT ALBERT TRUSTEES	TH EXPLORATION LLC	1/8+	906 283	-	N/A	N/A 15
10*16017	к	9-15-3	FLOYD A MCFADDEN	TH EXPLORATION LLC	1/8+	906 260		N/A	
10*16442	к	9-15-3	FRED T AND JERRY L CHAMBERS	TH EXPLORATION LLC	1/8+	924 174		N/A	N/A CHA
10*17448	ĸ	9-15-3	FREDERICK L HERVEY AND CATHY J HERVEY	TH EXPLORATION LLC	1/8+	924 162		N/A	
10°16948	к	9-15-3	FREDERICK M LEWTON	TH EXPLORATION LLC	1/8+	924 136		N/A	
10°17209	ĸ	9-15-3	GAYLE 5 SHANNON	TH EXPLORATION LLC	1/8+	924 168	•	N/A	N/A TE
10°16441	к	9-15-3	GEORGE FRANKLIN AND NANCY ANN REED	TH EXPLORATION LLC	1/8+	924 619		N/A	N/A
10°17675	к	9-15-3	GREGORY D & CAROLYN J WIBLE	TH EXPLORATION, LLC	1/8+	923 507		N/A	
10*16580	к	9-15-3	HAROLD C MCFADDEN	TH EXPLORATION LLC	1/8+	907 480		N/A	
10°17289	к	9-15-3	HAROLD R HUNT JR AND ELIZABETH A HUNT	TH EXPLORATION LLC	1/8+	924 170	•	N/A	N/A LL
10°16581	к	9-15-3	HELEN L SCHILLING	TH EXPLORATION LLC	1/8+	907 489	-	N/A	
10*17674	к	9-15-3	HOWARD L & BETH E WOOD	TH EXPLORATION, LLC	1/8+	923 505		N/A	N/A Liu
10*16540	к	9-15-3	JAMES A WINTER AND CONNIE G WINTER	TH EXPLORATION LLC	1/8+	924 184	•	N/A	دنې ۸/۸
10*47051.325.4	к	9-15-3	JAMES H WHITE AND RITA FRANKS WHITE	TH EXPLORATION LLC	1/8+	906 230		N/A	N/A 14-14 N/A 14-14
10°17731	к	9-15-3	JAMES J MCGHEE AND JEANNINE CHAMBERS MCGHEE	TH EXPLORATION LLC	1/8+	914 519	•	N/A	N/A
10°16569	к	9-15-3	JANICE C BALE	TH EXPLORATION LLC	1/8+	907 425	-	N/A	N/A LL
10*16950	к	9-15-3	JAY E AND CECILIA E LEWTON	TH EXPLORATION LLC	1/8+	924 134	•	N/A	N/A
10*16532	к	9-15-3	JEAN ANN MCFADDEN	TH EXPLORATION LLC	1/8+	906 459		N/A	N/A
10*16285	к	9-15-3	JOHN A SHUTZ AND CYNTHIA J SHUTZ	TH EXPLORATION LLC	1/8+	906 291		N/A	N/A
10*16483	к	9-15-3	JOHN C AND BARBARA H WINTER	TH EXPLORATION LLC	1/8+	924 178		N/A	N/A
10*47051.325.1	к	9-15-3	JUDITH A LEWANDOSKY AND ALAN E LEWANDOSKY	TH EXPLORATION LLC	1/8+	906 225	•	N/A	N/A
10*16993	к	9-15-3	JULIA HOOVER	TH EXPLORATION LLC	1/8+	924 150	•	N/A	N/A
10*16537	к	9-15-3	KIM D BOWEN AND MADONNA M BOWEN	TH EXPLORATION LLC	1/8+	907 415		N/A	N/A
10°15752	к	9-15-3	KIM O CHAMBERS AND DEBRA CHAMBERS	TH EXPLORATION LLC	1/8+	906 258		N/A	N/A
10°16180	к	9-15-3	LARRY L CHAMBERS	TH EXPLORATION LLC	1/8+	906 280	•	N/A	N/A
10*17131	к	9-15-3	LAURA E TOTTEN AND LONNIE R TOTTEN	TH EXPLORATION LLC	1/8+	924 154	•	N/A	N/A
10*16726	к	9-15-3	LESLY K WHITE	TH EXPLORATION LLC	1/8+	924 182	N/A	N/A	N/A

047-051-01947

Lease Name or No.	Tag	Parcel	Grantor, Lessor, etc.	Grantee, Lessee, etc.	Royalty	Deed Book/Page	Assignment	Assignment	Assignment
10*16576	ĸ	9-15-3	LINDA A MINER AND MICHAEL W MINER	TH EXPLORATION LLC	1/8+	907 484	N/A	N/A	N/A
10*16992	к	9-15-3	LINDA C ABRAHAM	TH EXPLORATION LLC	1/8+	924 148	N/A	N/A	N/A
10*47051.325.3	к	9-15-3	NICHOLAS D PAVLIK AND GLORIA K PAVLIK	TH EXPLORATION LLC	1/8+	906 228	N/A	N/A	N/A
10°16181	к	9-15-3	NORMA CHRISTINE WHIPP AND GERALD WAYNE BLACK	TH EXPLORATION LLC	1/8+	906 281	N/A	N/A	N/A
10*16144	к	9-15-3	PATTIE S MADRID	TH EXPLORATION LLC	1/8+	906 278	N/A	N/A	N/A
10*47051.325.8	к	9-15-3	RICK PAVLIX	TH EXPLORATION LLC	1/8+	906 239	N/A	N/A	N/A
10*16570	к	9-15-3	ROBERT D BOWEN AND MARCIA M R BOWEN	TH EXPLORATION LLC	1/8+	907 420	N/A	N/A	N/A
10°17413	к	9-15-3	ROBERT M CHAMBERS AND CHARLOTTE A CHAMBERS	TH EXPLORATION LLC	1/8+	924 160	N/A	N/A	N/A
10*17129	ĸ	9-15-3	ROBERTA JANE PARKINSON	TH EXPLORATION LLC	1/8+	924 142	N/A	N/A	N/A
10°16680	к	9-15-3	RONALD J AND JENNIFER CHAMBERS FICCA	TH EXPLORATION LLC	1/8+	924 186	N/A	N/A	N/A
10*16990	к	9-15-3	ROSEMARY H BEAVERS	TH EXPLORATION LLC	1/8+	924 152	N/A	N/A	N/A
10°16952	к	9-15-3	RUSSELL D HERVEY	TH EXPLORATION LLC	1/8+	924 132	N/A	N/A	N/A
10*47051.325.5	к	9-15-3	SAMUEL ALAN MCCORD AND WINIFRED A MCKEE	TH EXPLORATION LLC	1/8+	906 232	N/A	N/A	N/A
10*16733	к	9-15-3	SARAH L BISHOP	TH EXPLORATION LLC	1/8+	924 172	N/A	N/A	N/A
10*47051.325.7	ĸ	9-15-3	SHERON JONES	TH EXPLORATION LLC	1/8+	906 237	N/A	N/A	N/A
10*16949	к	9-15-3	STEVEN R AND BRIANNE L UTT	TH EXPLORATION LLC	1/8+	924 138	N/A	N/A	N/A
10*17701	к	9-15-3	SUE ANN WORD	TH EXPLORATION, LLC	1/8+	923 470	N/A	N/A	N/A
10°17702	к	9-15-3	TAMMY BETH RAMSEY	TH EXPLORATION, LLC	1/8+	925 500	N/A	N/A	N/A
10*16534	к	9-15-3	TERRY LEE LASAVAGE	TH EXPLORATION LLC	1/8+	906 443	N/A	N/A	N/A
10*47051.325.6	к	9-15-3	THOMAS O MCCORD	TH EXPLORATION LLC	1/8+	906 235	N/A	N/A	N/A
10*17134	к	9-15-3	UNITED CHRISTIAN MISSIONARY SOCIETY	TH EXPLORATION LLC	1/8+	924 144	N/A	N/A	N/A
10*17617	к	9-15-3	UNITED DISCIPLES OF CHRIST CHURCH	TH EXPLORATION LLC	1/8+	924 129	N/A	N/A	N/A
10°16490	к	9-15-3	WILLIAM H AND MERRY C COTTON	TH EXPLORATION LLC	1/8+	924 176	N/A	N/A	N/A

AFFIDAVIT

COPIce of Oil and Gas

JUL 07 2017

WV Department of Environmental Protection

STATE OF TEXAS § § SS COUNTY OF TARRANT §

On this <u>184</u> day of <u>0 eto ber</u>, 2016, before me, the undersigned authority, personally appeared David D. Kalish ("Affiant") who being first duly sworn under oath, deposes and saith:

- TH Exploration, LLC, TH Exploration II, LLC and TH Exploration III, LLC are wholly owned subsidiaries of THQ Appalachia I, LLC.
- Tug Hill Operating, LLC provides oil and gas operations services to THQ Appalachia I, LLC under an Operating Services Agreement dated July 23, 2014.
- David D. Kalish, the Affiant, is the Vice President of Tug Hill Operating, LLC, THQ Appalachia I, LLC, TH Exploration, LLC, TH Exploration II, LLC and TH Exploration III, LLC, and;
- 3. Tug Hill Operating, LLC is authorized to operate and maintain the assets owned by THQ Appalachia I, LLC, including, as referenced above, TH Exploration, LLC, TH Exploration II, LLC, and TH Exploration III, LLC, including oil and gas leases, wells, pipelines, surface facilities, and other all other assets that support the business of THQ Appalachia I, LLC, and;
- 4. Specifically, Tug Hill Operating, LLC is authorized to submit and obtain well work permits and carry out all activities pursuant to such work permits for assets owned by TH Exploration, LLC, TH Exploration II, LLC, TH Exploration III, LLC.

FURTHER, AFFIANT SAITH NOT.

IN WITNESS WHEREOF, we have hereunto set our hands and seals this 18th day of October, 2016.

Affiant: David D. Kalish

JURAT

STATE OF TEXAS COUNTY OF TARRANT Jan Pest MARSHALL County 03:44:28 PM Instrument No 1416299 Date Recorded 10/19/2016 Document Type NIS Pages Recorded 1 Bock-Page 28-62 Recording Fee \$5.00 Additional \$5.00

Sworn and subscribed to (or affirmed) before me on this, the 18th day of October, 2016, by David D. Kalisk

IN WITNESS WHEREOF, I hereunto set my hand and official seal.

§ SS



My Commission Expires: 10 - 05 - 2020 Signature/Notary Public: Name/Notary Public (Print): Kobin





June 28, 2017

WV Department of Environmental Protection Office of Oil & Gas 601 57th Street, SE Charleston, WV 25304 Attention: Laura Adkins

RE: Heaven Hill 3-4HM

Subject: Marshall County Route 21/9 and 21 Road Crossing Letter

i- -----

Dear Laura:

Tug Hill Operating, LLC (THO) hereby submits this letter as confirmation that THO has obtained the right to drill, extract and produce the minerals under Marshall County Route 21/9 and 21 in the area reflected on the Heaven Hill 3-4HM well plat. THO has conducted a full title search in the relevant Court House to confirm its ownership under said County Routes and is not currently aware of any recorded document that would suggest an ownership other than THO.

If your office has any questions or concerns regarding the contents of this letter, please do not hesitate to contact me directly at 304-376-0111, or by email at amiller@tug-hillop.com.

Sincerely,

anytheler

Amy Miller Permit Specialist – Appalachia Region Cell 304-376-0111 Email: amiller@tug-hillop.com

> REGEIVED Office of Oil and Gas

> > JUL 0 7 2017

WV Department of Environmental Protection

380 SOUTHPOINTE BLVD · SUITE 200 · CANONSBURG, PA 15317 · T 724.485-2000 · F 70935263017

STATE OF WEST VIRGINIA DEPARTMENT OF ENVIRONMENTAL PROTECTION, OFFICE OF OIL AND GAS **NOTICE CERTIFICATION**

Date of Notice Certification: 07/06/2017

API No. 47- 051	
Operator's Well N	O. Heaven Hill 3-4HM
Well Pad Name:	Heaven Hill 3

Notice has been given:

Pursuant to the provisions in West Virginia Code § 22-6A, the Operator has provided the required parties with the Notice Forms listed below for the tract of land as follows:

State:	West Virginia	UTM NAD 83	Easting:	526,262.12	
County:	Marshall	North	Northing:	4,406,556.46	
District:	Meade	Public Road Access:		Yeater Lane (Co. Rt. 21/11)	
Quadrangle:	Glen Easton 7.5'	Generally used fa	arm name:	Ricky L. Whitlatch	
Watershed:	(HUC 10) Fish Creek				

Pursuant to West Virginia Code § 22-6A-7(b), every permit application filed under this section shall be on a form as may be prescribed by the secretary, shall be verified and shall contain the following information: (14) A certification from the operator that (i) it has provided the owners of the surface described in subdivisions (1), (2) and (4), subsection (b), section ten of this article, the information required by subsections (b) and (c), section sixteen of this article; (ii) that the requirement was deemed satisfied as a result of giving the surface owner notice of entry to survey pursuant to subsection (a), section ten of this article six-a; or (iii) the notice requirements of subsection (b), section sixteen of this article were waived in writing by the surface owner; and Pursuant to West Virginia Code § 22-6A-11(b), the applicant shall tender proof of and certify to the secretary that the notice requirements of section ten of this article have been completed by the applicant.

Pursuant to West Virginia Code § 22-6A, the Operator has attached proof to this Notice Certification that the Operator has properly served the required parties with the following:	
*PLEASE CHECK ALL THAT APPLY	OOG OFFICE USE ONLY
□ 1. NOTICE OF SEISMIC ACTIVITY or ■ NOTICE NOT REQUIRED BECAUSE NO SEISMIC ACTIVITY WAS CONDUCTED	RECEIVED/ NOT REQUIRED
■ 2. NOTICE OF ENTRY FOR PLAT SURVEY or □ NO PLAT SURVEY WAS CONDUCTED	RECEIVED
□ 3. NOTICE OF INTENT TO DRILL or ■ NOTICE NOT REQUIRED BECAUSE NOTICE OF ENTRY FOR PLAT SURVEY WAS CONDUCTED or	RECEIVED/ NOT REQUIRED
U WRITTEN WAIVER BY SURFACE OWNER (PLEASE ATTACH)	Rit
4. NOTICE OF PLANNED OPERATION	RECEIVED
5. PUBLIC NOTICE	RECEIVED
6. NOTICE OF APPLICATION	RECEIVED

Required Attachments:

The Operator shall attach to this Notice Certification Form all Notice Forms and Certifications of Notice that have been provided to the required parties and/or any associated written waivers. For the Public Notice, the operator shall attach a copy of the Class II Legal Advertisement with publication date verification or the associated Affidavit of Publication. The attached Notice Forms and Certifications of Notice shall serve as proof that the required parties have been noticed as required under West Virginia Code § 22-6A. Pursuant to West Virginia Code § 22-6A-11(b), the Certification of Notice to the person may be made by affidavit of personal service, the return receipt card or other postal receipt for certified mailing.

OT 2017

09/15/2017

OFFICE OF OIL AND GAS JUL

Certification of Notice is hereby given:

THEREFORE, I <u>Amy L. Miller Willy Kuller</u>, have read and understand the notice requirements within West Virginia Code § 22-6A. I certify that as required under West Virginia Code § 22-6A, I have served the attached copies of the Notice Forms, identified above, to the required parties through personal service, by registered mail or by any method of delivery that requires a receipt or signature confirmation. I certify under penalty of law that I have personally examined and am familiar with the information submitted in this Notice Certification and all attachments, and that based on my inquiry of those individuals immediately responsible for obtaining the information, I believe that the information is true, accurate and complete. I am aware that there are significant penalties for submitting false information, including the possibility of fine and imprisonment.

Well Operator:	Tug Hill Operating, LLC	Address:	380 Southpointe Blvd, Southepointe Plaza II, Suite 200
By:	Amy L. Miller		Canonsburg, PA 15317
Its:	Permit Specialist - Appalachia	Facsimile:	724-338-2030
Telephone:	724-749-8388	Email:	amiller@tug-hillop.com
COMMON	WEALTH OF BEMINSYLVANIA	Subscribed and swo	orn before me this 6th day of July, 2017

COMMONWEANTH OR BEMNSYLVANIA	Subscribed and sworn before me this <u>bth</u> da	ay of July, 2017 .
NOTARIAL SEAL Jennifer Lupi, Notary Public Cecil Twp., Washington County	Jennifer Jupi	Notary Public
My Commission Expires March 12, 2018 MEMBER, PENNSYLVANIA ASSOCIATION OF NOTARIES	My Commission Expires Marc	h 12, 2018

Oil and Gas Privacy Notice:

The Office of Oil and Gas processes your personal information, such as name, address and telephone number, as part of our regulatory duties. Your personal information may be disclosed to other State agencies or third parties in the normal course of business or as needed to comply with statutory or regulatory requirements, including Freedom of Information Act requests. Our office will appropriately secure your personal information. If you have any questions about our use or your personal information, please contact DEP's Chief Privacy Officer at <u>depprivacyofficer@wv.gov</u>.

OFFICE OF OIL AND GAS JUL OF 2017

WW-6A (9-13)

STATE OF WEST VIRGINIA DEPARTMENT OF ENVIRONMENTAL PROTECTION, OFFICE OF OIL AND GAS NOTICE OF APPLICATION

Notice Time Requirement: notice shall be provided no later than the filing date of permit application.

	e of Notice: <u>6/6/2017</u> ice of:	Date Permit Applica	ion Filed: 6/7/2017	
7	PERMIT FOR ANY WELL WORK		CATE OF APPROVAL FOR THE UCTION OF AN IMPOUNDMENT OR PIT	
Del	ivery method pursua	nt to West Virginia C	de § 22-6A-10(b)	
	PERSONAL SERVICE	REGISTERED MAIL	METHOD OF DELIVERY THAT REQUIR RECEIPT OR SIGNATURE CONFIRMAT	
			n the filing date of the application, the applicant for a p	

well work or for a certificate of approval for the construction of an impoundment or pit as required by this article shall deliver, by personal service or by registered mail or by any method of delivery that requires a receipt or signature confirmation, copies of the application, the erosion and sediment control plan required by section seven of this article, and the well plat to each of the following persons: (1) The owners of record of the surface of the tract on which the well is or is proposed to be located; (2) The owners of record of the surface tract or tracts overlying the oil and gas leasehold being developed by the proposed well work, if the surface tract is to be used for roads or other land disturbance as described in the erosion and sediment control plan submitted pursuant to subsection (c), section seven of this article; (3) The coal owner, operator or lessee, in the event the tract of land on which the well proposed to be drilled is located [sic] is known to be underlain by one or more coal seams; (4) The owners of record of the surface tract or tracts overlying the oil and gas leasehold being developed by the proposed well work, if the surface tract is to be used for the placement, construction, enlargement, alteration, repair, removal or abandonment of any impoundment or pit as described in section nine of this article; (5) Any surface owner or water purveyor who is known to the applicant to have a water well, spring or water supply source located within one thousand five hundred feet of the center of the well pad which is used to provide water for consumption by humans or domestic animals; and (6) The operator of any natural gas storage field within which the proposed well work activity is to take place. (c)(1) If more than three tenants in common or other co-owners of interests described in subsection (b) of this section hold interests in the lands, the applicant may serve the documents required upon the person described in the records of the sheriff required to be maintained pursuant to section eight, article one, chapter eleven-a of this code. (2) Notwithstanding any provision of this article to the contrary, notice to a lien holder is not notice to a landowner, unless the lien holder is the landowner. W. Va. Code R. § 35-8-5.7.a requires, in part, that the operator shall also provide the Well Site Safety Plan ("WSSP") to the surface owner and any water purveyor or surface owner subject to notice and water testing as provided in section 15 of this rule.

Application Notice WSSP Notice E&S Plan Notice Well Plat Notice is hereby provided to:

SURF A	ACE OWNER(s)	⊡ CC	
Name:	Ricky L. Whitlatch	Name	e:
Address:	1044 Yeater Lane	Addr	es
1.111	Glen Easton, WV 26039		
Name:	None	☑ CC	A
Address:		Name	e:
		Addr	es
SURF/	ACE OWNER(s) (Road and/or Other Dist	urbance)	
Name:	Andrew Whitlatch	☑ SU	R
Address:	942 Yeater Lane	AND	/C
	Glen Easton, WV 26039	Name	e:
Name:	Arnie Goodnight, et ux	Addr	es
Address:	102 Goodnight Lane		
	Moundsville, WV 26041	DOP	E
D SURFA	ACE OWNER(s) (Impoundments or Pits)	Name	e:
Name: N	lone	Addr	es
Address:			
		*Plea	ise

7 COAL	OWNER OR LESSEE 🖌
Name:	Murray Energy Corporation
Address:	46226 National Road
	St. Clairsville, OH 43950
COAL	OPERATOR
Name: s	ame as above coal owner
Address:	
SURF/	CE OWNER OF WATER WELL
AND/OR	WATER PURVEYOR(s)
Name: *	See supplement page 1A attached
Address:	
OPER/	ATOR OF ANY NATURAL GAS STORAGE FIELD
Name: N	one
Addrose	

*Please attach additional forms if necessary

API NO. 47-051 -OPERATOR WELL NO. Heaven Hill 3-4HM Well Pad Name: Heaven Hill 3

Notice is hereby given:

Pursuant to West Virginia Code § 22-6A-10(b), notice is hereby given that the undersigned well operator has applied for a permit for well work or for a certificate of approval for the construction of an impoundment or pit.

This Notice Shall Include:

Pursuant to W. Va. Code § 22-6A-10(b), this notice shall include: (1) copies of the application; (2) the erosion and sediment control plan required by section seven of this article; and (3) the well plat.

Pursuant to W. Va. Code § 22-6A-10(f), this notice shall include: (1) a statement of the time limits for filing written comments; (2) who may file written comments; (3) the name and address of the secretary for the purpose of filing the comments and obtaining additional information; and (4) a statement that the persons may request, at the time of submitting written comments, notice of the permit decision and a list of persons qualified to test water.

Pursuant to W. Va. Code R. § 35-8-5.7.a, the operator shall provide the Well Site Safety Plan to the surface owner and any water purveyor or surface owner subject to notice and water testing as provided in section 15 of this rule.

Pursuant to W. Va. Code R. § 35-8-15.2.c, this notice shall: (1) contain a statement of the surface owner's and water purveyor's right to request sampling and analysis; (2) advise the surface owner and water purveyor of the rebuttable presumption for contamination or deprivation of a fresh water source or supply; advise the surface owner and water purveyor that refusal to allow the operator to conduct a pre-drilling water well test constitutes a method to rebut the presumption of liability; (3) advise the surface owner and water purveyor of his or her independent right to sample and analyze any water supply at his or her own expense; advise the surface owner and water purveyor whether or not the operator will utilize an independent laboratory to analyze any sample; and (4) advise the surface owner and or water purveyor that he or she can obtain from the Chief a list of water testing laboratories in the subject area capable of and qualified to test water supplies in accordance with standard acceptable methods.

Additional information related to horizontal drilling may be obtained from the Secretary, at the WV Department of Environmental Protection headquarters, located at 601 57th Street, SE, Charleston, WV 25304 (304-926-0450) or by visiting <u>www.dep.wv.gov/oil-and-gas/pages/default.aspx</u>.

Well Location Restrictions

Pursuant to W. Va. Code § 22-6A-12, Wells may not be drilled within two hundred fifty feet measured horizontally from any existing water well or developed spring used for human or domestic animal consumption. The center of well pads may not be located within six hundred twenty-five feet of an occupied dwelling structure, or a building two thousand five hundred square feet or larger used to house or shelter dairy cattle or poultry husbandry. This limitation is applicable to those wells, developed springs, dwellings or agricultural buildings that existed on the date a notice to the surface owner of planned entry for surveying or staking as provided in section ten of this article or a notice of intent to drill a horizontal well as provided in subsection (b), section sixteen of this article was provided, whichever occurs first, and to any dwelling under construction prior to that date. This limitation may be waived by written consent of the surface owner transmitted to the department and recorded in the real property records maintained by the clerk of the county commission for the county in which such property is located. Furthermore, the well operator may be granted a variance by the secretary from these distance restrictions upon submission of a plan which identifies the sufficient measures, facilities or practices to be employed during well site construction, drilling and operations. The variance, if granted, shall include terms and conditions the department requires to ensure the safety and protection of affected persons and property. The terms and conditions may include insurance, bonding and indemnification, as well as technical requirements. (b) No well pad may be prepared or well drilled within one hundred feet measured horizontally from any perennial stream, natural or artificial lake, pond or reservoir, or a wetland, or within three hundred feet of a naturally reproducing trout stream. No well pad may be located within one thousand feet of a surface or ground water intake of a public water supply. The distance from the public water supply as identified by the department shall be measured as follows: (1) For a surface water intake on a lake or reservoir, the distance shall be measured from the boundary of the lake or reservoir. (2) For a surface water intake on a flowing stream, the distance shall be measured from a semicircular radius extending upstream of the surface water intake. (3) For a groundwater source, the distance shall be measured from the wellhead or spring. The department may, in its discretion, waive these distance restrictions upon submission of a plan identifying sufficient measures, facilities or practices to be employed during well site construction, drilling and operations to protect the waters of the state. A waiver, if granted, shall impose any permit conditions as the secretary considers necessary. (c) Notwithstanding the foregoing provisions of this section, nothing contained in this section prevents an operator from conducting the activities permitted or authorized by a Clean Water Act Section 404 permit or other approval from the United States Army Corps of Engineers within any waters of the state or within the restricted areas referenced in this section. (d) The well location restrictions set forth in this section shall not apply to any well on a multiple well pad if at least one of the wells was permitted prior to the effective date of this article. (e) The secretary shall, by December 31, 2012, report to the Legislature on the noise, light, dust and volatile organic compounds generated by the drilling of horizontal wells as they relate to the well location restrictions regarding occupied dwelling structures pursuant to this section. Upon a finding, if any, by the secretary that the well location restrictions regarding occupied dwelling structures are inadequate or otherwise require alteration to address the items



WW-6A (8-13)

API NO. 47-051 OPERATOR WELL NO. Heaven Hill 3-4HM Well Pad Name: Heaven Hill 3

examined in the study required by this subsection, the secretary shall have the authority to propose for promulgation legislative rules establishing guidelines and procedures regarding reasonable levels of noise, light, dust and volatile organic compounds relating to drilling horizontal wells, including reasonable means of mitigating such factors, if necessary.

Water Well Testing:

Pursuant to West Virginia Code § 22-6A-10(d), notification shall be made, with respect to surface landowners identified in subsection (b) or water purveyors identified in subdivision (5), subsection (b) of this section, of the opportunity for testing their water well. The operator shall provide an analysis to such surface landowner or water purveyor at their request.

Water Testing Laboratories:

Pursuant to West Virginia Code § 22-6A-10(i), persons entitled to notice pursuant to subsection (b) of this section may contact the department to ascertain the names and locations of water testing laboratories in the subject area capable and qualified to test water supplies in accordance with standard accepted methods. In compiling that list of names the department shall consult with the state Bureau for Public Health and local health departments. A surface owner and water purveyor has an independent right to sample and analyze any water supply at his or her own expense. The laboratory utilized by the operator shall be approved by the agency as being certified and capable of performing sample analyses in accordance with this section.

Rebuttable Presumption for Contamination or Deprivation of a Fresh Water Source or Supply:

W. Va. Code § 22-6A-18 requires that (b) unless rebutted by one of the defenses established in subsection (c) of this section, in any action for contamination or deprivation of a fresh water source or supply within one thousand five hundred feet of the center of the well pad for horizontal well, there is a rebuttable presumption that the drilling and the oil or gas well or either was the proximate cause of the contamination or deprivation of the fresh water source or supply. (c) In order to rebut the presumption of liability established in subsection (b) of this section, the operator must prove by a preponderance of the evidence one of the following defenses: (1) The pollution existed prior to the drilling or alteration activity as determined by a predrilling or prealteration water well test. (2) The landowner or water purveyor refused to allow the operator access to the property to conduct a predrilling or prealteration water well test. (3) The water supply is not within one thousand five hundred feet of the well. (4) The pollution occurred more than six months after completion of drilling or alteration activities. (5) The pollution occurred as the result of some cause other than the drilling or alteration activity. (d) Any operator electing to preserve its defenses under subdivision (1), subsection (c) of this section shall retain the services of an independent certified laboratory to conduct the predrilling or prealteration water well test. A copy of the results of the test shall be submitted to the department and the surface owner or water purveyor in a manner prescribed by the secretary. (e) Any operator shall replace the water supply of an owner of interest in real property who obtains all or part of that owner's supply of water for domestic, agricultural, industrial or other legitimate use from an underground or surface source with a comparable water supply where the secretary determines that the water supply has been affected by contamination, diminution or interruption proximately caused by the oil or gas operation, unless waived in writing by that owner. (f) The secretary may order the operator conducting the oil or gas operation to: (1) Provide an emergency drinking water supply within twenty-four hours; (2) Provide temporary water supply within seventy-two hours; (3) Within thirty days begin activities to establish a permanent water supply or submit a proposal to the secretary outlining the measures and timetables to be used in establishing a permanent supply. The total time in providing a permanent water supply may not exceed two years. If the operator demonstrates that providing a permanent replacement water supply cannot be completed within two years, the secretary may extend the time frame on case-by-case basis; and (4) Pay all reasonable costs incurred by the real property owner in securing a water supply. (g) A person as described in subsection (b) of this section aggrieved under the provisions of subsections (b), (e) or (f) of this section may seek relief in court... (i) Notwithstanding the denial of the operator of responsibility for the damage to the real property owner's water supply or the status of any appeal on determination of liability for the damage to the real property owner's water supply, the operator may not discontinue providing the required water service until authorized to do so by the secretary or a court of competent jurisdiction.

Written Comment:

Pursuant to West Virginia Code § 22-6A-11(a), all persons described in subsection (b), section ten of this article may file written comments with the secretary as to the location or construction of the applicant's proposed well work within thirty days after the application is filed with the secretary. All persons described in West Virginia Code § 22-6A-10(b) may file written comments as to the location or construction of the applicant's proposed well work to the Secretary at:

Chief, Office of Oil and Gas Department of Environmental Protection 601 57th St. SE Charleston, WV 25304 (304) 926-0450

OFFICE OF OIL AND US JUL OF 2017

Such persons may request, at the time of submitting written comments, notice of the permit decision and a list of persons qualified to test water. NOTE: YOU ARE NOT REQUIRED TO FILE ANY COMMENT.

API NO. 47- 051 OPERATOR WELL NO. Heaven Hill 3-4HM Well Pad Name: Heaven Hill 3

Time Limits and Methods for Filing Comments.

The law requires these materials to be served on or before the date the operator files its Application. You have **THIRTY (30) DAYS** after the filing date to file your comments. Comments must be filed in person or received in the mail by the Chief's office by the time stated above. You may call the Chief's office to be sure of the date. Check with your postmaster to ensure adequate delivery time or to arrange special expedited handling. If you have been contacted by the well operator and you have signed a "voluntary statement of no objection" to the planned work described in these materials, then the permit may be issued at any time.

Pursuant to West Virginia Code § 22-6A-11(c)(2), Any objections of the affected coal operators and coal seam owners and lessees shall be addressed through the processes and procedures that exist under sections fifteen, seventeen and forty, article six of this chapter, as applicable and as incorporated into this article by section five of this article. The written comments filed by the parties entitled to notice under subdivisions (1), (2), (4), (5) and (6), subsection (b), section ten of this article shall be considered by the secretary in the permit issuance process, but the parties are not entitled to participate in the processes and proceedings that exist under sections fifteen, seventeen or forty, article six of this chapter, as applicable and as incorporated into this article by section five of this article.

Comment Requirements

Your comments must be in writing and include your name, address and telephone number, the well operator's name and well number and the approximate location of the proposed well site including district and county from the application. You may add other documents, such as sketches, maps or photographs to support your comments.

Disclaimer: All comments received will be placed on our web site http://www.dep.wv.gov/oil-and-gas/Horizontal-

<u>Permits/Pages/default.aspx</u> and the applicant will automatically be forwarded an email notice that such comments have been submitted. The applicant will be expected to provide a response to comments submitted by any surface owner, water purveyor or natural gas storage operator noticed within the application.

Permit Denial or Condition

The Chief has the power to deny or condition a well work permit. Pursuant to West Virginia Code § 22-6A-8(d), the permit may not be issued or be conditioned, including conditions with respect to the location of the well and access roads prior to issuance if the director determines that:

- (1) The proposed well work will constitute a hazard to the safety of persons;
- (2) The plan for soil erosion and sediment control is not adequate or effective;
- (3) Damage would occur to publicly owned lands or resources; or
- (4) The proposed well work fails to protect fresh water sources or supplies.

A permit may also be denied under West Virginia Code § 22-6A-7(k), the secretary shall deny the issuance of a permit if the secretary determines that the applicant has committed a substantial violation of a previously issued permit for a horizontal well, including the applicable erosion and sediment control plan associated with the previously issued permit, or a substantial violation of one or more of the rules promulgated under this article, and in each instance has failed to abate or seek review of the violation within the time prescribed by the secretary pursuant to the provisions of subdivisions (1) and (2), subsection (a), section five of this article and the rules promulgated hereunder, which time may not be unreasonable.

Pursuant to West Virginia Code § 22-6A-10(g), any person entitled to submit written comments to the secretary pursuant to subsection (a), section eleven of this article, shall also be entitled to receive from the secretary a copy of the permit as issued or a copy of the order modifying or denying the permit if the person requests receipt of them as a part of the written comments submitted concerning the permit application. Such persons may request, at the time of submitting written comments, notice of the permit decision and a list of persons qualified to test water.

OFFICE OF OIL AND GAS JUL OF 2017

WW-6A (8-13)

OPERATOR WELL NO. Heaven Hill 3-4HM Well Pad Name: Heaven Hill 3

Notice is hereby given by: Well Operator: Tug Hill Operating, LLC		anystuller	
Telephone: 724-74			
Email: amiller@tug-l			

Address: 3	380 Southepointe Blvd, Southpointe Plaza II, Suite 200		
C	anonsburg, PA 15317		
Facsimile	724-338-2030		

API NO. 47-051

Oil and Gas Privacy Notice:

The Office of Oil and Gas processes your personal information, such as name, address and telephone number, as part of our regulatory duties. Your personal information may be disclosed to other State agencies or third parties in the normal course of business or as needed to comply with statutory or regulatory requirements, including Freedom of Information Act requests. Our office will appropriately secure your personal information. If you have any questions about our use or your personal information, please contact DEP's Chief Privacy Officer at <u>depprivacyofficer@wv.gov</u>.

	. pilc
	Jounty
My Con	rch 12, 2018

Subscribed and sworn before r	me this 6th day of Ju	ly ,2017 .
Jenniber 7	hupi	Notary Public
My Commission Expires	March 12	2,2018

COMMONWEALTH OF PENNSYLVANIA NOTARIAL SEAL Jennifer Lupi, Notary Public Cecil Twp., Washington County My Commission Expires March 12, 2018 MEMBER, PENNSYLVANIA ASSOCIATION OF NOTARIES

Exhibit WW-6A

Supplement Pg. 1A

Tug Hill Operating, LLC 380 Southpointe Blvd, Suite 200 Cannonsburg, PA 15137

Residences within Two-Thousand Feet (2,000')

Well:	Heaven Hill 3 - 4HM
District:	Meade (House #'s 1 & 2)
State:	WV

There are two (2) residences, no businesses, no churches, no schools or no emergency facilities within two-thousand feet (2,000') of the above referenced well location.

House 1	House 2
TM 7 Pcl. 30	TM 7 Pcl. 30.1
Ricky L. Whitlatch	Andrew Corey Whitlatch
Phone: 304-843-1168	Phone: 304-845-9605
Physical Address:	Physical Address:
1044 Yeater Ln.	942 Yeater Ln.
Glen Easton, WV 26039	Glen Easton, WV 26039
Tax Address:	Tax Address:
Same	Same

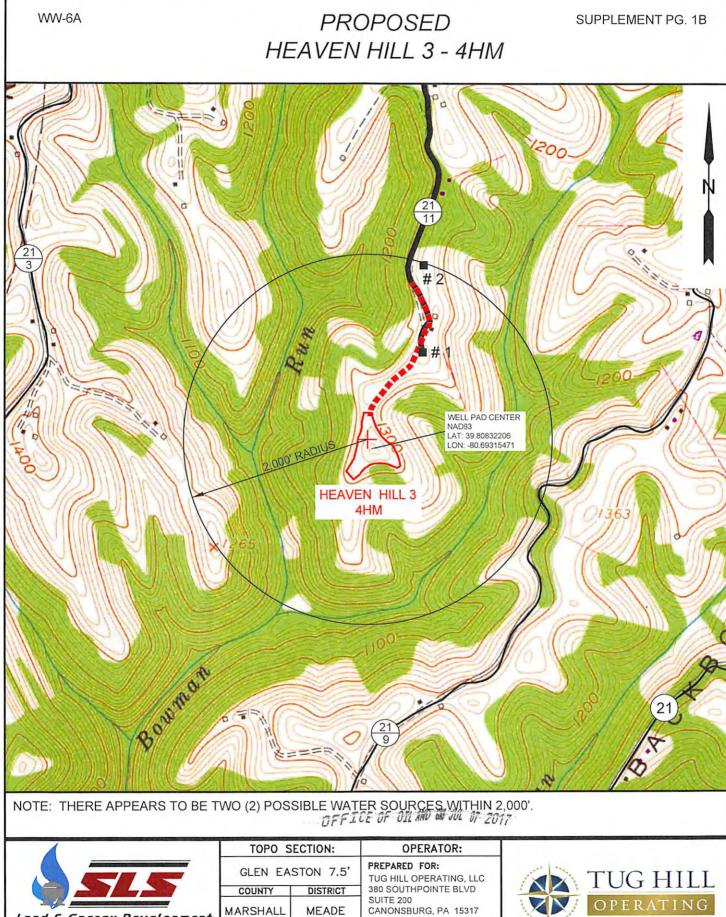
RECEIVED Office of Oil and Gas

JUL 0 7 2017

WV Department of Environmental Protection

09/15/2017

n47-051-01947



Land & Energy Development Solutions from the ground up. P.O. Box 150 •12 Vanhorn Drive • Gienville, WV 26351 • (304) 462-5634 www.sissurveys.com DRAWN BY K.G.M.

MEADE CANONSBURG, PA 15317

SCALE

- 1000

DATE

06/29/2017 1"

JOB NO.

8654

09/15/2017

047-051-01947

STATE OF WEST VIRGINIA DEPARTMENT OF ENVIRONMENTAL PROTECTION, OFFICE OF OIL AND GAS <u>NOTICE OF ENTRY FOR PLAT SURVEY</u>

Notice Time Requirement: Notice shall be provided at least SEVEN (7) days but no more than FORTY-FIVE (45) days prior to entry Date of Notice: December 5, 2016 Date of Planned Entry: December 16, 2016

Delivery method pursuant to West Virginia Code § 22-6A-10a

PERSONAL	□ REGISTERED	METHOD OF DELIVERY THAT REQUIRES A
SERVICE	MAIL	RECEIPT OR SIGNATURE CONFIRMATION

Pursuant to West Virginia Code § 22-6A-10(a), Prior to filing a permit application, the operator shall provide notice of planned entry on to the surface tract to conduct any plat surveys required pursuant to this article. Such notice shall be provided at least seven days but no more than forty-five days prior to such entry to: (1) The surface owner of such tract; (2) to any owner or lessee of coal seams beneath such tract that has filed a declaration pursuant to section thirty-six, article six, chapter twenty-two of this code; and (3) any owner of minerals underlying such tract in the county tax records. The notice shall include a statement that copies of the state Erosion and Sediment Control Manual and the statutes and rules related to oil and gas exploration and production may be obtained from the Secretary, which statement shall include contact information, including the address for a web page on the Secretary's web site, to enable the surface owner to obtain copies from the secretary.

Notice is hereby provided to:

SURFACE OWNER(s) /	COAL OWNER OR LESSEE
Name: Ricky L. Whitlatch	Name: Murray Energy Corp.
Address: 1044 Yeater Lane	Address: 46226 National Road
Glen Easton, WV 26039	St. Clairsville, OH 43950
Name: Andrew Whitlatch	
Address: 942 Yeater Lane	MINERAL OWNER(s)
Glen Easton, WV 26039	Name: Ricky L. Whitlatch
Name: Arnie Goodnight ET UX	Address: 1044 Yeater Lane
Address: 102 Goodnight Lane	Glen Easton, WV 26039 **SEE SUPPLEMENT PAGE**
Moundsville, WV 26041	*please attach additional forms if necessary

Notice is hereby given:

Pursuant to West Virginia Code § 22-6A-10(a), notice is hereby given that the undersigned well operator is planning entry to conduct a plat survey on the tract of land as follows:

West Virginia	Approx. Latitude & Longitude:	Lat: 39.8083194, Long: -80.6931660	
Marshall	Public Road Access:	Yeater Lane (CO. Rt. 21/11)	
Meade	Watershed:	HUC-10 Fish Creek	-
Glen Easton 7.5 ^t	Generally used farm name:	Ricky L. Whitlatch	
	Marshall Meade	Marshall Public Road Access: Meade Watershed:	Marshall Public Road Access: Yeater Lane (CO. Rt. 21/11) Meade Watershed: HUC-10 Fish Creek

Copies of the state Erosion and Sediment Control Manual and the statutes and rules related to oil and gas exploration and production may be obtained from the Secretary, at the WV Department of Environmental Protection headquarters, located at 601 57th Street, SE, Charleston, WV 25304 (304-926-0450). Copies of such documents or additional information related to horizontal drilling may be obtained from the Secretary by visiting <u>www.dep.wv.gov/oil-and-gas/pages/default.aspx</u>.

Notice is hereby given by:

Well Operator:	Tug Hill Operating, LLC	Address:	380 Southpointe Blvd., Soutpointe Plaza II, Suite 200	
Telephone:	724-0749-8388		Canonsburg, PA 15317	
Email:	jwhite@tug-hillop.com	Facsimile:	724-338-2030	

Oil and Gas Privacy Notice:

The Office of Oil and Gas processes your personal information, such as name, address and telephone number, as part of our regulatory duties. Your personal information may be disclosed to other State agencies or third parties in the normal course of business or as needed to comply with statutory or regulatory requirements, including Freedom of Information Act requests. Our office will appropriately secure your personal information. If you have any questions about our use or your personal information, please contact DEP's Chief Privacy Officer at <u>deprivacyofficer@wv.gov</u>.

Operator Well No. Heaven Hill Unit 3-4HM

WW-6A3 Notice of Entry for Plat Survey Attachment 1 of 1

Mineral Owner(s):

Name: Address: Arnie Goodnight ET UX 102 Goodnight Lane Moundsville, WV 26041

Bounty Minerals III Acquisitions, LLC 777 Main Street – Suite 850 Ft. Worth, TX 76102

Andrew Whitlatch 942 Yeater Lane Glen Easton, WV 26039

OFFICE OF OIL AND GAS JUL OF 2017

WW-6A5 (1/12)

047-051-01947

STATE OF WEST VIRGINIA DEPARTMENT OF ENVIRONMENTAL PROTECTION, OFFICE OF OIL AND GAS <u>NOTICE OF PLANNED OPERATION</u>

Notice Time Requirement: notice shall be provided no later than the filing date of permit application. Date of Notice: 06/29/2017 Date Permit Application Filed: 07/07/2017

Delivery method pursuant to West Virginia Code § 22-6A-16(c)

CERTIFIED MAIL	
DETUDN DECEIDT DECUERTED	

RETURN RECEIPT REQUESTED

HAND DELIVERY

Pursuant to W. Va. Code § 22-6A-16(c), no later than the date for filing the permit application, an operator shall, by certified mail return receipt requested or hand delivery, give the surface owner whose land will be used for the drilling of a horizontal well notice of the planned operation. The notice required by this subsection shall include: (1) A copy of this code section; (2) The information required to be provided by subsection (b), section ten of this article to a surface owner whose land will be used in conjunction with the drilling of a horizontal well; and (3) A proposed surface use and compensation agreement containing an offer of compensation for damages to the surface affected by oil and gas operations to the extent the damages are compensable under article six-b of this chapter. (d) The notices required by this section shall be given to the surface owner at the address listed in the records of the sheriff at the time of notice.

Notice is hereby provided to the SURFACE OWNER(s)

(at the ad	dress listed in the records of the	sheriff at the time of not	tice):		1
Name:	Ricky L. Whitlatch	/	Name:	Andrew Whitlatch	
Address:	1044 Yeater Lane	/	Address:	942 Yeater Lane	
	Glen Easton, WV 26039			Glen Easton, WV 26039	See Attached**

Notice is hereby given:

Pursuant to West Virginia Code § 22-6A-16(c), notice is hereby given that the undersigned well operator has developed a planned operation on the surface owner's land for the purpose of drilling a horizontal well on the tract of land as follows:

State:	West Virginia	UTM NAD 83	Easting:	526,262.12	
County:	Marshall	UTM NAD 83	Northing:	4,406,556.46	
District:	Meade	Public Road Acce	ess:	Yeater Lane (Co. Rt. 21/11)	
Quadrangle:	Glen Easton 7.5'	Generally used fa	irm name:	Ricky L. Whitlatch	
Watershed:	(HUC 10) Fish Creek				

This Notice Shall Include:

Pursuant to West Virginia Code § 22-6A-16(c), this notice shall include: (1)A copy of this code section; (2) The information required to be provided by **W. Va. Code § 22-6A-10(b)** to a surface owner whose land will be used in conjunction with the drilling of a horizontal well; and (3) A proposed surface use and compensation agreement containing an offer of compensation for damages to the surface affected by oil and gas operations to the extent the damages are compensable under article six-b of this chapter. Additional information related to horizontal drilling may be obtained from the Secretary, at the WV Department of Environmental Protection headquarters, located at 601 57th Street, SE, Charleston, WV 25304 (304-926-0450) or by visiting <u>www.dep.wv.gov/oil-and-gas/pages/default.aspx</u>.

Well Operator:	Tug Hill Operating, LLC	Address: 380 Southpointe Blvd, Southepointe Plaza II, Suite 200			
Telephone:	724-749-8388		Canonsburg, PA 15317		
Email:	amiller@tug-hillop.com	Facsimile:	724-338-2030		

Oil and Gas Privacy Notice:

The Office of Oil and Gas processes your personal information, such as name, address and telephone number, as part of our regulatory duties. Your personal information may be disclosed to other State agencies or third parties in the normal course of business or as needed to comply with statutory or regulatory requirements, including Freedom of Information Act requests. Our office will appropriately secure your personal information. If you have any questions about our use or your personal information, please contact DEP's Chief Privacy Officer at <u>depprivacyofficer@wv.gov</u>.

OFFICE OF OIL AND GAS JUL OT 2017 09/15/2017

047-051-01947

Operator Well No. Heaven Hill Unit 3-4HM

WW-6A5 Notice of Entry for Planned Operation Attachment 1 of 1

Notice is hereby provided to the SURFACE OWNER(s):

Name:Arnie Goodnight, et uxAddress:102 Goodnight LaneMoundsville, WV 26041



047-051-01947

WEST VIRGINIA DEPARTMENT OF TRANSPORTATION

Division of Highways

1900 Kanawha Boulevard East • Building Five • Room 110 Charleston, West Virginia 25305-0430 • (304) 558-3505

Jim Justice Governor

Thomas J. Smith, P. E. Secretary of Transportation/ Commissioner of Highways

May 16, 2017

James A. Martin, Chief Office of Oil and Gas Department of Environmental Protection 601 57th Street, SE Charleston, WV 25304

Subject: DOH Permit for the Heaven Hills Unit 3 Pad, Marshall County Heaven Hills Unit 3-4HM Well site

47-051-01947

Dear Mr. Martin,

This well site will be accessed from a DOH permits #06-2016-0284 & 0287 which have been issued to Tug Hill Operating, LLC for access to the State Road for a well site located off of Marshall County Route 21/3 SLS.

The operator has signed a STATEWIDE OIL AND GAS ROAD MAINTENANCE BONDING AGREEMENT and provided the required Bond. This operator is currently in compliance with the DOH OIL AND GAS POLICY dated January 3, 2012.

Very Truly Yours,

Day K. Clayton

Gary K. Clayton, P.E. Regional Maintenance Engineer Central Office O&G Coordinator

Cc: Jonathan White Tug Hill Operating, LLC CH, OM, D-6 File

OFFICE OF OIL ANDRECENED

OFFICE OF OIL AND GAS JUL 07 2017

JUL 0 7 2017

Office of Oil and Gas

WV Depa09/45/2017 Environmental Protection

E.E.O./AFFIRMATIVE ACTION EMPLOYER



PLANNED ADDITIVES TO BE USED IN FRACTURING OR STIMULATION

Well No. Heaven Hill 3	-4HM		
PRODUCT NAME:	CHEMICAL DESCRIPTION:	PRODUCT USE:	HAZARDOUS COMPONENT:
GBW-20C	Hemicellulase Breaker	Breaker - Water	None
ALPHA 1427		Biocide	Glutaraldehyde – CAS#000111-30-8 Quatemary ammonium chloride CAS# 007173-51-5 Alky dimethyl benzyl ammonium Chloride (C12-16) – CAS#068424-85-1 Ethanol – CAS# 000064-17-5 Water – CAS# 007732-18-5
FRAC SAND	Silica Sand (various Mesh sizes)	Proppant	Crystalline silica (quartz) CAS# 14808-60-7
S-8C, Sand	Silica Sand (100 mesh)	Sand	Silica – CAS# 14808-60-7
GW-3LDF		Gellant - Water	Petroleum Distillate Blend – Proprietary, (Not Associated with Diesel Fuel) Guar gum – CAS# 009000-30-0
FRW-18		Friction Reducer	Hydrotreated light distillate CAS# 064742-47-8
Scaletrol		Scale Inhibitor	Ethylene glycol – CAS# 000107-21-1 Diethylene glycol – CAS# 000111-46-6

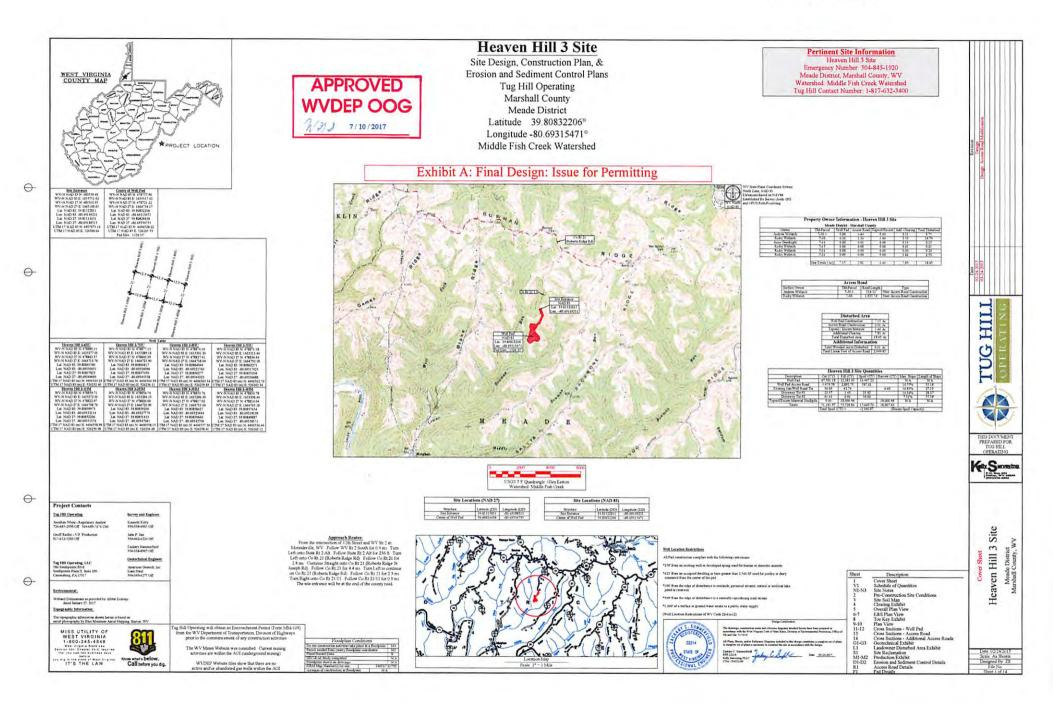
RECEIVED Office of Oil and Gas

JUL 0 7 2017

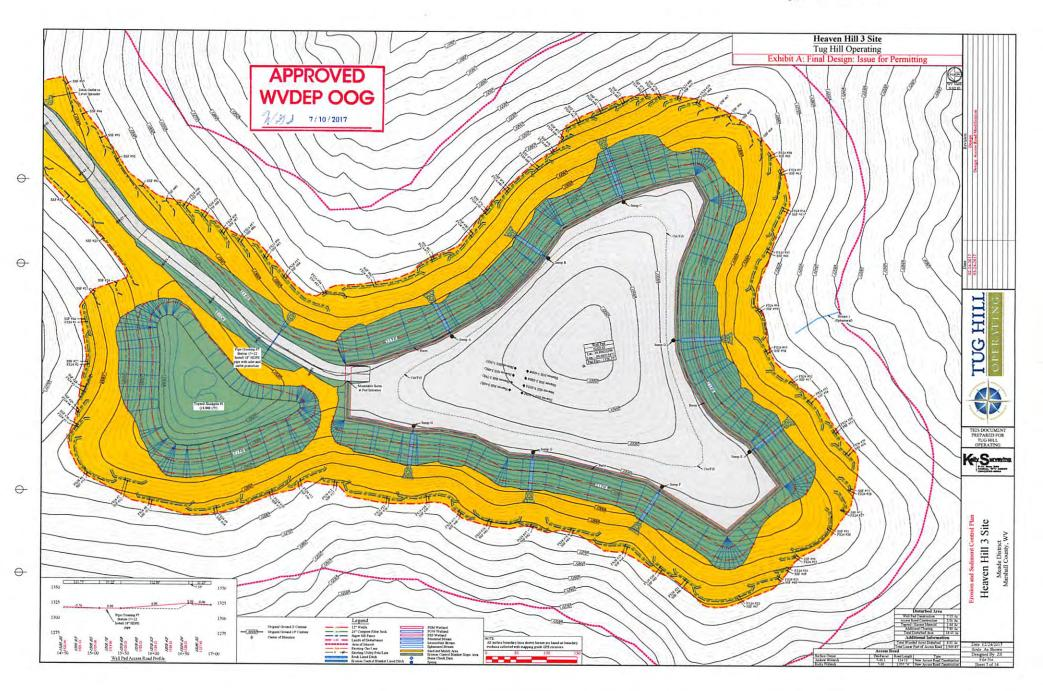
WV Department of Environmental Protection

OFFICE OF DIL AND ME JUL OF 2017

047-051-01947



047-051-01947



Hill 3 Site

onstruction Plan, & liment Control Plans Il Operating hall County de District 39.80832206° -80.69315471° Creek Watershed

uadrangle: Glen Easton I: Middle Fish Creek

Center of Well Pad

Site Locations (NAD 83)

Latitude (DD) Longitude (DD) 39.81322811 -80.69169231 39.80832206 -80.69315471

Well Location Restrictions

STATE O

SSIONAL

All Pad construction complies with the following restrictions.

•250 from an existing well or developed spring used for human or demestic animals.
 *625 from an occupied divelling or burn greater than 2,500 SF used for poultry or dairy
 measured from the enter of the pad
 *100 from the edge of disturbance to wetlands, perennial streams, natural or artificial lake
 pend or reserver.
 *300 from the edge of disturbance to a naturally reproducing trout stream.
 *1,000 of a surface or ground water intake to a public water supply.
 (Well Location Restrictions of WV Code 22-6A-12)
 (Well Location Restrictions of WV Code 22-6A-12)
 (Design Centifie)
 The dawnay, construction sets and reference diagnases
 supplies with the We Vignia Code of State Rider, Di
 Vid all Owners, and the Hermen Diagnase sub-did at
 According or of blane Reference Diagnases sub-did at
 According or of blane Reference Magnases

Zichary C. Summerfield - Jockey C. S. M. RPE 12214 Kelly Surveying PLIC - Jockey C. S. M. (VAL CASE22-00

Pertinent Site Information Heaven Hill 3 Site Emergency Number: 304-845-1920 Meade District, Marshall County, WV Watershed: Middle Fish Creek Watershed Tug Hill Contact Number: 1-817-632-3400

047-051-01947

VV State Plane Coordinate System North Zone, NAD 83 Octations Based on NAV88 Stablished By Survey Grade GPS nd OPUS Post-Processing

ign: Issue for Permitting



	Property Owner Mend		ation - Hea Marshall Cor		e	
Owner	TM-Parcel	Well Pad	Access Road	Topsoil/Excess	Add. Clearing	Total Disturbed
Andrew Witlatch	7-30.1	0.00	0.44	0.00	0.31	0.75
Ricky Witlatch	7-30	6.26	1.56	1.44	5.53	14.79
Amie Goodnight	7-14	0.00	0.01	0.00	0.14	0.15
Ricky Witlatch	7-15	0.00	0.00	0.00	0.01	0.01
Ricky Witlatch	7-31	0.00	0.00	0.00	0.20	0.20
Ricky Witlatch	7-21	0.89	0.00	0.00	1.64	2.53
	Site Totals (Ac)	7.15	2.01	144	7.83	18.43

	Access F	Road	
Surface Owner	TM-Parcel	Road Length	
Andrew Witlatch	7-30.1	11411	New Access Road Construction
Ricky Witlatch	7-30	1.935.74	New Access Road Construction

Disturbed Area	
Well Pad Construction	7.15 Ac
Access Road Construction	2.01 Ac
Topsoil / Excess Material	1.44 Ac
Additional Clearing	7.83 Ac
Total Disturbed Area	18.43 Ac
Additional Informat	ion
Total Wooded Acres Disturbed	6.01 Ac
Total Linear Feet of Access Road	2.049.85

	Heav	en Hill 3 S	ite Quanti	tics		
Description	Cut(CY)	Fill (CY)	Spoil (CY)	Borrow (CY)	Max Slope	Length of Slope
Well Pad	47.581.18	32,583.95	14,997.23		N/A	NA
Well Pad Access Road	3,479.76	2,892.75	587.01		10.75%	55.14'
Existing Gas Well Road Tie	36.05	42.74		6.69	10.834	27.13
Driveway Tie #1	23.57	1.65	21.92		10.36%	28.37
Driveway Tic #2	61.41	6.81	54.60		7.31%	55.38'
Topsoil/Excess Material Stockpile	0.00	18,000.94		18,000.94	NA	NA
Totals	51,181.97	53,528.84	15,660.76	18,007.63		-
	Total Spoil (CY) -	-2.346.87	(Exc	ess Spoil Cap	acity)

04/21/17

Date 03.24-3

RECEIVED Office of Oil and Gas Ζ

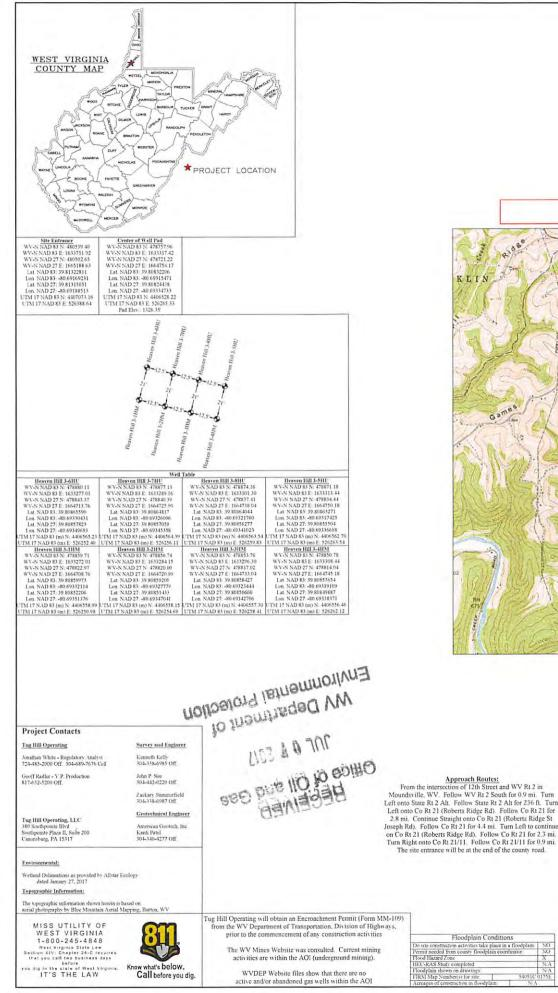
THIS DOCUMENT PREPARED FOR TUG HILL

OPERATING

Kelly Surveying

JUL 3 7 2017

		WV Department of ironmental Protectio	Cover Sheet	Heaven Hill 3 Site	Meade District Marshall County, WV	
	Sheet	Description	10	E	all	
red an tron. Office of te set of plans	1 V1 N1-N3 2 3 4 5 6-7 8 9-10 11-12 13 14 G1-G3	Cover Sheet Schedule of Quantities Site Notes Pre-Construction Site Conditions Site Soil Map Clearing Exhibit Overall Plan View E&S Plan View Tee Key Exhibit Plan View Cross Sections - Access Road Cross Sections - Access Road Geotechnical Exhibit	0	Heave	Me Marsh	
	LI	Landowner Disturbed Area Exhibit	Da	te: 02/24	/2017	•
-2017	S1 M1-M2 D1-D2	Site Reclamation Production Exhibit Erosion and Sediment Control Details		ale: As S signed E		
	R1 P1	Access Road Details	9/1	5/12	2017	i



0-

0

 Θ

0-

Heaver

Site Design, (Erosion and Se Tug H Mars Mea Latitude Longitud Middle Fish

Exhibit A: Final De



Turn



C	Site Loca	ations (NAD 27)	
	Structure	Latitude (DD)	Longitude (E
-	Site Entrance	39.81315051	-80.691885
-	Center of Well Pad	39.80824438	-80.693347.

