

west virginia department of environmental protection

Office of Oil and Gas 601 57th Street, S.E. Charleston, WV 25304 (304) 926-0450 fax: (304) 926-0452

Jim Justice , Governor Austin Caperton , Cabinet Secretary www.dep.wv.gov

Wednesday, September 13, 2017 WELL WORK PERMIT Horizontal 6A / New Drill

TUG HILL OPERATING, LLC 550 BAILEY AVENUE, SUITE 510

FORT WORTH, TX 76107

Re: Permit approval for HEAVEN HILL 3-5HM 47-051-01948-00-00

This well work permit is evidence of permission granted to perform the specified well work at the location described on the attached pages and located on the attached plat, subject to the provisions of Chapter 22 of the West Virginia Code of 1931, as amended, and all rules and regulations promulgated thereunder, and to any additional specific conditions and provisions outlined in the pages attached hereto. Notification shall be given by the operator to the Oil and Gas Inspector at least 24 hours prior to the construction of roads, locations, and/or pits for any permitted work. In addition, the well operator shall notify the same inspector 24 hours before any actual well work is commenced and prior to running and cementing casing. Spills or emergency discharges must be promptly reported by the operator to 1-800-642-3074 and to the Oil and Gas Inspector.

Please be advised that form WR-35, Well Operators Report of Well Work is to be submitted to this office within 90 days of completion of permitted well work, as should form WR-34 Discharge Monitoring Report within 30 days of discharge of pits, if applicable. Failure to abide by all statutory and regulatory provisions governing all duties and operations hereunder may result in suspension or revocation of this permit and, in addition, may result in civil and/or criminal penalties being imposed upon the operators.

Per 35 CSR 4-5.2.g this permit will expire in two (2) years from the issue date unless permitted well work is commenced. If there are any questions, please feel free to contact me at (304) 926-0450.

James A. Martin Chief

Operator's Well Number: HEAVEN HILL 3-5HM Farm Name: RICKY L. WHITLATCH U.S. WELL NUMBER: 47-051-01948-00-00 Horizontal 6A / New Drill Date Issued: 9/13/2017

Promoting a healthy environment.

PERMIT CONDITIONS

047-051-01948

West Virginia Code § 22-6A-8(d) allows the Office of Oil and Gas to place specific conditions upon this permit. Permit conditions have the same effect as law. Failure to adhere to the specified permit conditions may result in enforcement action.

CONDITIONS

- This proposed activity may require permit coverage from the United States Army Corps of Engineers (USACE). Through this permit, you are hereby being advised to consult with USACE regarding this proposed activity.
- 2. If the operator encounters an unanticipated void, or an anticipated void at an unanticipated depth, the operator shall notify the inspector within 24 hours. Modifications to the casing program may be necessary to comply with W. Va. Code § 22-6A-5a (12), which requires drilling to a minimum depth of thirty feet below the bottom of the void, and installing a minimum of twenty (20) feet of casing. Under no circumstance should the operator drill more than one hundred (100) feet below the bottom of the void or install less than twenty (20) feet of casing below the bottom of the void.
- 3. When compacting fills, each lift before compaction shall not be more than 12 inches in height, and the moisture content of the fill material shall be within limits as determined by the Standard Proctor Density test of the actual soils used in specific engineered fill, ASTM D698, Standard Test Method for Laboratory Compaction Characteristics of Soil Using Standard Effort, to achieve 95 % compaction of the optimum density. Each lift shall be tested for compaction, with a minimum of two tests per lift per acre of fill. All test results shall be maintained on site and available for review.
- 4. Operator shall install signage per § 22-6A-8g (6) (B) at all source water locations included in their approved water management plan within 24 hours of water management plan activation.
- 5. Oil and gas water supply wells will be registered with the Office of Oil and Gas and all such wells will be constructed and plugged in accordance with the standards of the Bureau for Public Health set forth in its Legislative rule entitled *Water Well Regulations*, 64 C.S.R. 19. Operator is to contact the Bureau of Public Health regarding permit requirements. In lieu of plugging, the operator may transfer the well to the surface owner upon agreement of the parties. All drinking water wells within fifteen hundred feet of the water supply well shall be flow tested by the operator upon request of the drinking well owner prior to operating the water supply well.
- 6. Pursuant to the requirements pertaining to the sampling of domestic water supply wells/springs the operator shall, no later than thirty (30) days after receipt of analytical data provide a written copy to the Chief and any of the users who may have requested such analyses.
- 7. 24 hours prior to the initiation of the completion process the operator shall notify the Chief or his designee.
- 8. During the completion process the operator shall monitor annular pressures and report any anomaly noticed to the chief or his designee immediately.
- 9. If any explosion or other accident causing loss of life or serious personal injury occurs in or about a well or well work on a well, the well operator or its contractor shall give notice, stating the particulars of the explosion or accident, to the oil and gas inspector and the Chief, within 24 hours of said accident.
- 10. During the casing and cementing process, in the event cement does not return to the surface, the oil and gas inspector shall be notified within 24 hours.

API Number:

PERMIT CONDITIONS

•

047-051-01948

11. The operator shall provide to the Office of Oil and Gas the dates of each of the following within 30 days of their occurrence: completion of construction of the well pad, commencement of drilling, cessation of drilling, completion of any other permitted well work, and completion of the well. Such notice shall be provided by sending an email to DEPOOGNotify@wv.gov.

4705101948

WW-6B (04/15)

.

API NO. 47-051 -____

OPERATOR WELL NO. Heaven Hill 3-5HM Well Pad Name: Heaven Hill 3

STATE OF WEST VIRGINIA DEPARTMENT OF ENVIRONMENTAL PROTECTION, OFFICE OF OIL AND GAS WELL WORK PERMIT APPLICATION

1) Well Operato	_{r:} Tug Hi	II Operating	J, LLC	494510851	Marshall	Meade	Glen Easton 7.5'				
· •				Operator ID	County	District	Quadrangle				
2) Operator's W	ell Numbe	r: <u>Heaven H</u>	Hill 3-5HM	Well Pad	Name: Heave	en Hill 3					
3) Farm Name/S	urface Ow	ner: Ricky	L. Whitlato	h Public Road	d Access: Yea	ter Land C	R 21/11				
4) Elevation, cu	rent groun	d: <u>1342'</u>	Ele	evation, proposed p	oost-constructio	on: <u>1326'</u>					
5) Well Type	(a) Gas	X	Oil	Unde	rground Storag	e					
	Other										
	(b)If Gas	Shallow	x	Deep							
		Horizontal	X			×115/1	1				
6) Existing Pad:	Yes or No	No				71-1					
· ·		· · · ·		pated Thickness an	•	.,	5 0000 v st				
Marcellus is the	e target form	nation at a de	pth of 6724	- 6776' thickness of 5	52' and anticipate	a pressure a	of approx. 3800 psi				
8) Proposed Tota	al Vertical	Depth: 6,8	76'								
9) Formation at	Total Verti	cal Depth:	Onondaga	a							
10) Proposed To	tal Measur	ed Depth:	19,512'								
11) Proposed Ho	orizontal Le	eg Length:	12,317'	<u> </u>							
12) Approximate	e Fresh Wa	iter Strata D	epths:	70', 1038'							
13) Method to D	etermine F	resh Water	Depths: C	offset well reports or not	ticeable flow at the	flowline or wh	nen need to start soaping				
14) Approximate	e Saltwater	Depths: 2	,167'								
15) Approximate	e Coal Sea	m Depths:	Sewickly C	coal - 946' and Pit	tsburgh Coal	- 1031'					
16) Approximate	e Depth to	Possible Vo	id (coal mi	ne, karst, other): <u>1</u>	None anticipat	ed					
17) Does Propos directly overlyin				ns Yes X	No	<u></u>					
(a) If Yes, prov	vide Mine 1	Info: Name	e: Marsl	hall County Coal	Co. / Marshall	County Mi	ne				
		Dept	4004	TVD and 311' su	ibsea level						
		Seam	Dittel	ourgh #8							
		Owne	er: Murra	ay Energy / Conso	olidated Coal (Co.					

OFFICE OF OIL AND GAS JUL 07 201

Page 09/15/2017

API NO. 47-051 -

OPERATOR WELL NO. Heaven Hill 3-5HM Well Pad Name: Heaven Hill 3

WW-6B (04/15)

18)

CASING AND TUBING PROGRAM

TYPE	<u>Size</u> (in)	<u>New</u> <u>or</u> <u>Used</u>	<u>Grade</u>	<u>Weight per ft.</u> (lb/ft)	<u>FOOTAGE: For</u> <u>Drilling (ft)</u>	INTERVALS: Left in Well (ft)	<u>CEMENT:</u> <u>Fill-up</u> <u>(Cu. Ft.)/CTS</u>
Conductor	30"	NEW	BW	BW	125'	120'	259FT^3(CTS)
Fresh Water	13 3/8"	NEW	H40	48#	1,130'	1,120'	1128ft^3(CTS)
Coal	13 3/8"	NEW	H40	48#	1,130'	1,120'	1128ft^3(CTS)
Intermediate	9 5/8"	NEW	J55	36#	2,812'	2,802'	918ft^3(CTS)
Production	5 1/2"	NEW	P110	20#	19,512'	19,502'	4968ft^3(CTS)
Tubing	2 3/8"	NEW	N80	4.7#		6,300'	
Liners							

Ju 1/5/12

ТҮРЕ	Size (in)	<u>Wellbore</u> <u>Diameter (in)</u>	<u>Wall</u> <u>Thickness</u> <u>(in)</u>	<u>Burst Pressure</u> (psi)	Anticipated Max. Internal Pressure (psi)	<u>Cement</u> <u>Type</u>	<u>Cement</u> <u>Yield</u> (cu. ft./k)
Conductor	30"	36"	1.0	2,333	1,866	CLASS A	1.2
Fresh Water	13 3/8"	17 1/2"	.33	1,730	1,384	SEE #24	1.2
Coal	13 3/8"	17 1/2"	.33	1,730	1,384	SEE#24	1.2
Intermediate	9 5/8"	12 1/4"	.352	3,520	2,816	SEE#24	1.19
Production	5 1/2"	8 7/8_8 3/4	.361	12,640	10,112	SEE#24	1.17/1.19
Tubing	2 3/8"		.19	11,200	8,960		
Liners							

PACKERS

Kind:	N/A		
Sizes:	N/A		
Depths Set:	N/A		

OFFICE OF OIL AND GAS JUL OF 2017

Page 29/15/2017

WW-6B (10/14) API NO. 47-051

OPERATOR WELL NO. Heaven Hill 3-5HM Well Pad Name: Heaven Hill 3

7/5/17

19) Describe proposed well work, including the drilling and plugging back of any pilot hole:

Drill through the Marcellus and TD Pilot Hole 100' into the Onondaga. Log vertical section and run a solid cement plug back to proposed KOP. Drill curve and lateral per proposed well plan, run and cement production casing. Perform CBL from 60 deg to surface, make cleanout run, and stimulate.

20) Describe fracturing/stimulating methods in detail, including anticipated max pressure and max rate:

Well to be completed with approximately 30,792,500 lb prop and approximately 476,075 bbl of water. Max rate = 80 bpm; max psi = 9,000#.

21) Total Area to be disturbed, including roads, stockpile area, pits, etc., (acres): 18.43

22) Area to be disturbed for well pad only, less access road (acres): 7.15

23) Describe centralizer placement for each casing string:

Will run 3 centralizers on surface casing at equal distance. Intermediate will have 1 centralizer every other joint. Production casing will have one centralizer every other joint in lateral, one centralizer every joint through curve, one centralizer every other joint to surface.

24) Describe all cement additives associated with each cement type:

*See Attachment

25) Proposed borehole conditioning procedures:

Will circulate a minimum of 3 hours at TD, short trip to curve, circulate bottoms up, check for flow, POOH

OFFICE OF OIL AND GAS JUL OF 2017

*Note: Attach additional sheets as needed.

WW-6B Attachment to #24

Conductor, Coal and Fresh Water Casing Cement:

Premium NE-1 + 2% CaCl

-Premium NE-1 – Class A Portland API Spec -CaCl – Calcium Chloride

Intermediate Casing:

Premium NE-1 + 2% bwoc CaC1₂ + 46.5% Fresh Water -Premium NE-1 – Class A Portland API spec -CaCl₂ – Calcium Chloride -Cello Flake – Fluid Loss Preventer

Kick Off Plug:

Class H Cement + 1% CD-32 + .7% Sodium Metasilicate + .1% R-3 + .75 gal/100sk FP-13L + 38% Fresh Water -Class H – Increased Compressive Strength Cement -Sodium Metasilicate – Free Water Control; Early Strength Additive -R-3 – Cement Retarder -FP-13L – Anti-Foaming Agent -CaCl₂ – Calcium Chloride -Cello Flake – Fluid Loss Preventer

Production Casing Cement:

<u>Lead</u>: 50:50 (Poz:Premium NE-1) + .2% R-3 + .2% MPA-170 + .75 gal/100sk FP-13L <u>Tail</u>: Premium NE-1 + .1% bwoc ASA-301 + 60lb/sk ASCA-1 + .35% bwoc BA-10A + .25% bwoc MPA-170, 44 lb sack + .5% bwoc R-3 + .75 gals/100sk FP-13L

-Poz – Fly Ash -Premium NE-1 – Class A Portland API spec -R-3 – Cement Retarder -MPA-170 – Gelling Agent -FP-13L – Anti-Foaming Agent -ASA-301 – Free Water Control Agent -BA-10A – Bonding Agent -ASCA-1 – Solubility Additive

4705101948

Operator's Well No. Heaven Hill 3-5HM

Area of Review

Sources of information to Support 35CSR8 - 5.11: 9.3 et seq.

Description of process to identify potential pathways for well communication during hydraulic fracturing activities.

Data Sources Reviewed:

1. IHS Well Data service: Public nationwide data service that pulls directly from State agency Oil and Gas databases

2. Farm Maps

3. Topo Maps: Recent and older (contact WVGES)

4. Check with DPS

Contacted Devin Ducoeur 724-705-0444, <u>dducoeur@dpslandservices.com</u> DPS GIS (12/19/2016) to have him make maps of the wellbores with his information. DPS utilizes WVGES maps for their mapping seems it as the best publicly available. See attached map he provided.

Request maps for:

1. Wellbore with IHS All Wells Layer

2. Map with Farm lines overlain and any well spots identified on Farm Maps

3. More recent (1970s vintage) topos and older topos

Discussion with Phil Dinterman WVGES GIS Department (7/15/2016)

- WVGES has plotted every well spot they have access to and are aware of with that contains a coordinate. 30000, 70000, and 90000 series wells are available via the WVGES online map. Some locations aren't great due to vintage and manipulation of maps through time
- 30000 series any well drilled prior to 1929 APIs were not assigned to original wells
- 70000 series Well spots pulled from old Farm line maps that the WVGES has access to
- 90000 series Any sources that the WVGES has access that shows a well spot but has no additional supporting information. DEP does not have 90000 series on their maps.
- There can be duplication between wells in the 3 series
- Phil indicated that other Operators are providing a screenshot of the WVGES map with their planned well and using that for permits

OFFICE OF OIL AND GAS JUL OF ZOIT

Page 1 of 5

09/15/2017

Permit well - Heaven Hill 3-5HM

Wells within 500' Buffer

Note: Well spots depicted on Area of Review map (page 3) are derived from State held coordinates. The spots may differ from those depicted on the Well Plat because the Plat locations represent actual field surveyed locations. Please refer to the Plat for surveyed well spots

d D' D n Comments
Well records are incomplete
Old well originally drilled in 1939 to of Gordon, Plugged and recompleted on in unknown horizon in 1998. Plug date 7/22/1998
e Well records are incomplete, plug
date 12/12/1999
e Well records are incomplete, plug date 9/16/1999
Well records are incomplete, plug date 3/6/2002
e o atic

 WU declegest & Econant's Survey
 Well: Country = 51 Permit = 40024

 Location Information: <u>View Man</u>
 AP

 AP
 COUNTY PERMIT TAX_DISTRICT GUAD_75
 GUAD_15 LAT_DD
 UTME
 UTME

 AP
 COUNTY PERMIT TAX_DISTRICT GUAD_75
 GUAD_15 LAT_DD
 UTME
 UTME
 UTMN

 4705140224
 Mease
 Gen Easton Camaron 30.810938 -80.050728 \$28472.1 4408819
 Image: Country PERMIT FAX_DISTRICT GUAD_75
 GUAD_75
 GUAD_75
 EVEN

 There is no Bottom Hole Location data for this well
 There is no Owner/Completion data for this well
 Image: Country PERMIT FAX_DISTRICT GUAD_76
 GUAD_75
 EVEN
 EVEN</td

OFFICE OF OIL AND GAS JUL 07 2017

5.11. Area of Review-- The permittee shall review the area surrounding the proposed well pad so as to identify and evaluate potential conduits for unintended fracture propagation, a report of which the permittee shall provide to the Office with the application for well work. All existing active, plugged, abandoned, and undocumented wells within a five hundred feet (500°) radius of the surface location of the well that is the subject of the new application and within a five hundred feet (500°) radius of the lateral section of the wellbore shall be considered for the potential of unintended fracture propagation. The report shall detail those wells that are known or reasonably expected to penetrate a depth that could be within the range of the fracture propagation. The detail shall include at a minimum the API number, operator name, total depth, perferted formation(s) and producing zones not perforated.

Page 2 of 5



Page 3 of 5

OFFICE OF OIL AND GAS JUL OF 2017

"Pipeline"	Select County: (051) Marshall V Ener Permit # 00595 Get Data Reset	Select datatypes: [Check A8) Disation Production Plugging OverenCompletion Statgraphy Santple Pay/SnowWeier Disgs Bitm Hole Loo	Table Descriptions Courts Code Trans atoms Parameterandersona Janese Unseen Notice Catchane Catchane VXXXEEI Main Transmission
4705100595 Marshall 595	View Map	Well: County = 51 Permit = 0059	5 Report Time: Thursday, June 08, 2017 5-1
API CMP_DT SPI 4705100595 414 Unix Completion Information: API CMP_DT SPI 4705100595 4151905 42	pinal Los Completed Riley Minor Inden unknown Nors M Alley et al UD DT ELEV DATUM FIELD DEE	1 1228 601228	OPERATOR_AT_COMPLETION PROP_VD PROP_TROT_F Manufecturar Light & Heat Co. Countre dist Transmission Carp. 1 TYPE RIG CMP_MTHO TVO TMD NEW_FTO Om without Nationar H 2545 2545
There is no Pay data for		Y Select datatypes: CiCheck All)	Table Destinations
"Pipeline"	Enter Permit #, 00863 Get Data Reset	Select datatypes: (Check AR) Closation Production Pluggin Owner/Completion Stratigraphy Sampla Pay/Show/Water Logs Ben Ho	g Demit-Numbering Series Usage Notes Contact Information Disclement
WV Geological & Econor Well Reassignment I	nie Survey: nformation: Reassigned From	Well: County = 51 Permit =	00863 Report Time. Thursday, June 0

 Vivel Reassignment Information: Headssgned From

 CL0_county Fexer: Rev_County Rev_County Rev_Fexer:

 1014

 County Fexer: Rev_County Fexer: Rev_County Rev_Fexer:

 1015

 County Fexer: Rev_County Fexer: Rev_County Fexer: Rev_County Rev_Fexer:

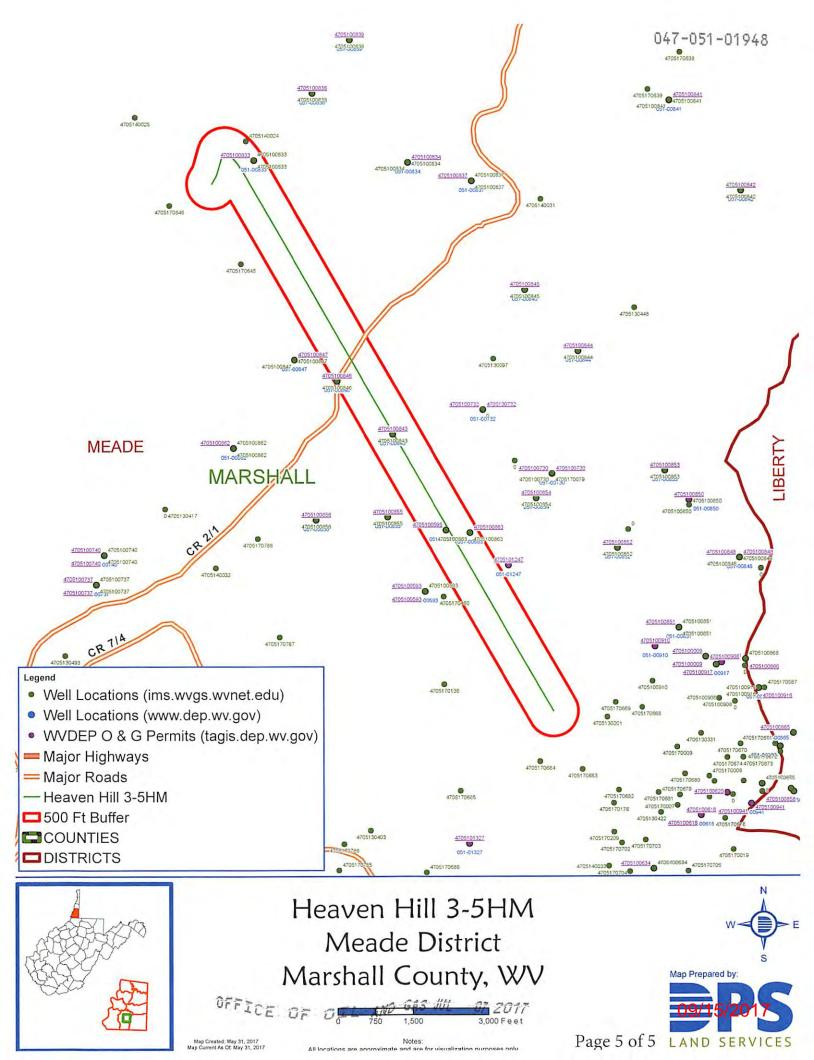
 1016

 County Fexer: Rev_County Fexer: Rev_County Rev_Fexer: Rev_County Rev_Fexer: Rev_County Fexer: Rev_County Fexer: Rev_County Rev_Fexer: Rev_Fe


Page 4 of 5


OFFICE OF OIL AND GAS JUL O

WILL OF WIL AND GAS WE OF ZOTT



WE A THE STO ONE TIO STO STOLEN





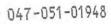


Planning Report - Geographic

Database: Company: Project: Site: Well: Wellbore: Design:	Tug H Marsh Heave Heave	ul2216dt_v14 lill Operating L nall County, We en Hill 3 en Hill 3-5 HM nal Hole			Local Co-ordinate Reference:Well Heaven Hill 3-5 HMTVD Reference:GL=1326 @ 1326.00usftMD Reference:GL=1326 @ 1326.00usftNorth Reference:GridSurvey Calculation Method:Minimum Curvature					
Project	Marsha	all County, We	st Virginia					San Anna an		
Map System: Geo Datum: Map Zone:	NAD83	al Transverse M West Virginia - N (84 W to 78		Survey Feet)	System Dat	tum:	Me	an Sea Level		
Site	Heaver	n Hill 3								
Site Position: From: Position Uncerta		Northing: Lat/Long Easting: y: 0.00 usft Slot Radius:				,178.77 usft ,571.98 usft 13-3/16 "	Latitude: Longitude: Grid Converg	ence:		39.80858060 -80.69321360 0.20 °
Well	Heaven	Hill 3-5 HM								
Well Position Position Uncerta	+N/-S +E/-W inty	0	.00 usft E	orthing: asting: /ellhead Elevat		14,457,197.78 1,726,582.97 0.00	7 usft Lon	tude: gitude: und Level:		39.80863272 -80.69317425 1,326.00 usft
Wellbore	Origina	al Hole								
Magnetics	Mo	odel Name	Samp	le Date	Declina (°)	ition	Dip A (°	Contract States of Contract Stat		Strength 1T)
		IGRF2015		2/3/2017		-8.69		67.00	52,2	25.08590161
Design Audit Notes: Version: Vertical Section:	rev2		Phas Depth From (T (usft) 0.00		PLAN +N/-S (usft) 0.00	+E (u	e On Depth: E/-W Isft) .00	Dire	0.00 ection (°) 6.98	
Plan Survey Too Depth Fron (usft) 1 0	n Depti (us		(Wellbore)		Tool Name MWD MWD - Stand	ard	Remarks			
Plan Sections										
Measured Depth I (usft)	nclination (°)	Azimuth (°)	Vertical Depth (usft)	+N/-S (usft)	+E/-W (usft)	Dogleg Rate (°/100usft)	Build Rate (°/100usft)	Turn Rate (°/100usft)	TFO (°)	Target
0.00 1,200.00 1,350.00 4,504.39 5,406.60 6,149.65	0.00 0.00 3.00 3.00 20.93 20.93	0.00 0.00 30.00 30.00 15.51 15.51	0.00 1,200.00 1,349.93 4,500.00 5,379.09 6,073.10	0.00 0.00 3.40 146.37 323.59 579.41	0.00 0.00 1.96 84.51 139.87 210.85	0.00 0.00 2.00 0.00 2.00 0.00	0.00 0.00 2.00 0.00 1.99 0.00	0.00 0.00 0.00 -1.61 0.00	0.00 0.00 30.00 -16.78 0.00	
7,185.00	89.00 89.00	150.00 150.00	6,765.04 6,980.00	200.06	643.90 6,801.37	10.00 0.00	6.57 0.00	12.99 0.00	132.81	Heaven Hill 3-5 HM B

5/17/2017 10:48:39PM







Planning Report - Geographic

Database: Company:	DB_Jul2216dt_v14 Tug Hill Operating LLC	Local Co-ordinate Reference:	Well Heaven Hill 3-5 HM
Project:	Marshall County, West Virginia	TVD Reference:	GL=1326 @ 1326.00usft
Site:	Heaven Hill 3	MD Reference:	GL=1326 @ 1326.00usft
		North Reference:	Grid
Well:	Heaven Hill 3-5 HM	Survey Calculation Method:	Minimum Curvature
Wellbore:	Original Hole		
Design:	rev2		

Planned Survey

Measured Depth (usft)	Inclination (°)	Azimuth (°)	Vertical Depth (usft)	+N/-S (usft)	+E/-W (usft)	Map Northing (usft)	Map Easting (usft)	Latitude	Longitude
					0.00			39.80863272	-80.69317
0.00	0.00	0.00	0.00	0.00		14,457,197.78	1,726,582.97	39.80863272	-80.6931
100.00	0.00	0.00	100.00	0.00	0.00	14,457,197.78	1,726,582.97 1,726,582.97	39.80863272	-80.6931
200.00	0.00	0.00	200.00	0.00	0.00	14,457,197.78	and the second sec		
300.00	0.00	0.00	300.00	0.00	0.00	14,457,197.78	1,726,582.97	39.80863272	-80.6931
400.00	0.00	0.00	400.00	0.00	0.00	14,457,197.78	1,726,582.97	39.80863272	-80.6931
500.00	0.00	0.00	500.00	0.00	0.00	14,457,197.78	1,726,582.97	39.80863272	-80.6931
600.00	0.00	0.00	600.00	0.00	0.00	14,457,197.78	1,726,582.97	39.80863272	-80.6931
700.00	0.00	0.00	700.00	0.00	0.00	14,457,197.78	1,726,582.97	39.80863272	-80.6931
800.00	0.00	0.00	800.00	0.00	0.00	14,457,197.78	1,726,582.97	39.80863272	-80.6931
900.00	0.00	0.00	900.00	0.00	0.00	14,457,197.78	1,726,582.97	39.80863272	-80.6931
1,000.00	0.00	0.00	1,000.00	0.00	0.00	14,457,197.78	1,726,582.97	39.80863272	-80.6931
1,100.00	0.00	0.00	1,100.00	0.00	0.00	14,457,197.78	1,726,582.97	39.80863272	-80.6931
1,200.00	0.00	0.00	1,200.00	0.00	0.00	14,457,197.78	1,726,582.97	39.80863272	-80.6931
and the second sec	gin 2°/100' bui								
1,300.00	2.00	30.00	1,299.98	1.51	0.87	14,457,199.29	1,726,583.84	39.80863686	-80.6931
1,350.00	3.00	30.00	1,349.93	3.40	1.96	14,457,201.18	1,726,584.93	39.80864204	-80.6931
Begin 3.	00° tangent								
1,400.00	3.00	30.00	1,399.86	5.67	3.27	14,457,203.45	1,726,586.24	39.80864825	-80.6931
1,500.00	3.00	30.00	1,499.73	10.20	5.89	14,457,207.98	1,726,588.86	39.80866067	-80.6931
1,600.00	3.00	30.00	1,599.59	14.73	8.51	14,457,212.51	1,726,591.47	39.80867310	-80.6931
1,700.00	3.00	30.00	1,699.45	19.26	11.12	14,457,217.05	1,726,594.09	39.80868552	-80.6931
1,800.00	3.00	30.00	1,799.31	23.80	13.74	14,457,221.58	1,726,596.71	39.80869794	-80.6931
1,900.00	3.00	30.00	1,899.18	28.33	16.36	14,457,226.11	1,726,599.32	39.80871036	-80.6931
2,000.00	3.00	30.00	1,999.04	32.86	18.97	14,457,230.64	1,726,601.94	39.80872279	-80.6931
2,100.00	3.00	30.00	2,098.90	37.39	21.59	14,457,235.18	1,726,604.56	39.80873521	-80.6930
2,200.00	3.00	30.00	2,198.77	41.93	24.21	14,457,239.71	1,726,607.17	39.80874763	-80.6930
2,300.00	3.00	30.00	2,298.63	46.46	26,82	14,457,244.24	1,726,609.79	39.80876005	-80.6930
2,400.00	3.00	30.00	2,398.49	50.99	29.44	14,457,248.77	1,726,612.41	39.80877248	-80.6930
2,500.00	3.00	30.00	2,498.36	55.52	32.06	14,457,253.31	1,726,615.03	39.80878490	-80.6930
2,600.00	3.00	30.00	2,598.22	60.06	34.67	14,457,257.84	1,726,617.64	39.80879732	-80.6930
2,700.00	3.00	30.00	2,698.08	64.59	37.29	14,457,262.37	1,726,620.26	39.80880974	-80.6930
2,800.00	3.00	30.00	2,797.94	69.12	39.91	14,457,266.90	1,726,622.88	39.80882217	-80.6930
2,900.00	3.00	30.00	2,897.81	73.65	42.52	14,457,271.44	1,726,625.49	39.80883459	-80.6930
3,000.00	3.00	30.00	2,997.67	78.19	45.14	14,457,275.97	1,726,628.11	39.80884701	-80.6930
3,100.00	3.00	30.00	3,097.53	82.72	47.76	14,457,280.50	1,726,630.73	39.80885943	-80.6930
3,200.00	3.00	30.00	3,197.40	87.25	50.37	14,457,285.03	1,726,633.34	39.80887186	-80.6929
3,300.00	3.00	30.00	3,297.26	91.78	52.99	14,457,289.56	1,726,635.96	39.80888428	-80.6929
3,400.00	3.00	30.00	3,397.12	96.31	55.61	14,457,294.10	1,726,638.58	39.80889670	-80.6929
3,500.00	3.00	30.00	3,496.99	100.85	58.22	14,457,298.63	1,726,641.19	39.80890912	-80.6929
3,600.00	3.00	30.00	3,596.85	105.38	60.84	14,457,303.16	1,726,643.81	39.80892155	-80.6929
3,700.00	3.00	30.00	3,696.71	109.91	63.46	14,457,307.69	1,726,646.43	39.80893397	-80.6929
3,800.00	3.00	30.00	3,796.57	114.44	66.07	14,457,312.23	1,726,649.04	39.80894639	-80.6929
3,900.00	3.00	30.00	3,896.44	118.98	68.69	14,457,316.76	1,726,651.66	39.80895881	-80.6929
4,000.00		30.00	3,996.30	123.51	71.31	14,457,321.29	1,726,654.28	39.80897124	-80.6929
4,100.00		30.00	4,096.16	128.04	73.92	14,457,325.82	1,726,656.89	39.80898366	-80.6929
4,200.00		30.00	4,196.03	132.57	76.54	14,457,330.36	1,726,659.51	39.80899608	-80.6929
4,300.00		30.00	4,295.89	137.11	79.16	14,457,334.89	1,726,662.13	39.80900850	-80.6928
4,400.00		30.00	4,395.75	141.64	81.78	14,457,339.42	1,726,664.74	39.80902093	-80.6928
4,500.00		30.00	4,495.61	146.17	84.39	14,457,343.95	1,726,667.36	39.80903335	-80.6928
4,504.39		30.00	4,500.00	146.37	84.51	14,457,344.15	1,726,667.48	39.80903390	-80.6928
1.	/100' build/tur		.,		21101			10000 1000 100 100	
4,600.00		23.48	4,595.38	152.25	87.37	14,457,350.04	1,726,670.34	39.80905003	-80.6928
4,800.00		20.48	4,694.85	161.72	91.14	14,457,359.50	1,726,674.11	39.80907599	-80.6928
4,700.00		18.83	4,094.05	174.56	95.70	14,457,372.34	1,726,678.67	39.80911121	-80.6928

5/17/2017 10:48:39PM

Page 2

COMPASS 5000.14 Build 85 09/15/2017



Planning Report - Geographic

Database:	DB_Jul2216dt_v14	Local Co-ordinate Reference:	Well Heaven Hill 3-5 HM
Company:	Tug Hill Operating LLC	TVD Reference:	GL=1326 @ 1326.00usft
Project:	Marshall County, West Virginia	MD Reference:	GL=1326 @ 1326.00usft
Site:	Heaven Hill 3	North Reference:	Grid
Well:	Heaven Hill 3-5 HM	Survey Calculation Method:	Minimum Curvature
Wellbore:	Original Hole		
Design:	rev2		

Planned Survey

Measured Depth (usft)	Inclination (°)	Azimuth (°)	Vertical Depth (usft)	+N/-S (usft)	+E/-W (usft)	Map Northing (usft)	Map Easting (usft)	Latitude	Longitude
4,900.00	10.82	17.78	4,892.45	190.76	101.05	14,457,388.54	1,726,684.02	39.80915565	-80.69281211
5,000.00	12.81	17.05	4,990.32	210.30	107.17	14,457,408.09	1,726,690.13	39.80920925	-80.69279008
5,100.00	14.81	16.52	5,087.43	233.16	114.05	14,457,430.94	1,726,697.02	39.80927196	-80.69276528
5,200.00	16.81	16.11	5,183.64	259.30	121.70	14,457,457.09	1,726,704.67	39.80934369	-80.69273773
5,300.00	18.80	15.79	5,278.84	288.70	130.10	14,457,486.49	1,726,713.07	39.80942435	-80.69270746
5,400.00	20.80	15.52	5,372.93	321.32	139.24	14,457,519.11	1,726,722.21	39.80951385	-80.69267452
5,406.60	20.93	15.51	5,379.09	323.59	139.87	14,457,521.37	1,726,722.84	39.80952006	-80.69267226
	.93° tangent	10.01	0,010.00	020.00	100.07	11,107,021.07	1,720,722.01	00.00002000	00.00207220
5,500.00	20.93	15.51	5,466.33	355.75	148.79	14,457,553.53	1,726,731.76	39.80960828	-80.69264009
5,600.00	20.93	15.51	5,559.73	390.17	158.34	14,457,587.96	1,726,741.31	39.80970274	-80.69260565
5,700.00	20.93	15.51	5,653.13	424.60	167.90	14,457,622.38	1,726,750.87	39.80979720	-80.69257121
5,800.00	20.93	15.51	5,746.53	459.03	177.45	14,457,656.81	1,726,760.42	39.80989166	-80.69253677
5,900.00	20.93	15.51	5,839.93	493.46	187.00	14,457,691.24	1,726,769.97	39.80998611	-80.69250233
6,000.00	20.93	15.51	5,933.32	527.88	196.56	14,457,725.67	1,726,779.53	39.81008057	-80.69246789
6,100.00	20.93	15.51	6,026.72	562.31	206.11	14,457,760.10	1,726,789.08	39.81017503	-80.69243345
6,149.65	20.93	15.51	6,073.10	579.41	210.85	14,457,777.19	1,726,793.82	39.81022192	-80.69241635
and the second state of the second	°/100' build/tu		0,070.10	070.41	210.00	14,407,777.10	1,720,700.02	OU. OTOLETOL	00.00211000
6,200.00	17.88	27.61	6,120.60	594.93	216.85	14,457,792.71	1,726,799.81	39.81026451	-80.69239483
6,300.00	15.20	62.04	6,216.68	614.73	235.59	14,457,812.52	1,726,818.56	39.81031871	-80.69232784
6,400.00	18.38	95.44	6,312.62	619.40	262.93	14,457,817.18	1,726,845.90	39.81033126	-80.69223041
6,500.00	25.29	115.19	6,405.51	608.79	298.05	14,457,806.57	1,726,881.02	39.81030179	-80.69210550
6,600.00	33.71	126.25	6,492.53	583.22	339.87	14,457,781.00	1,726,922.84	39.81023118	-80.69195690
6,700.00	42.76	133.19	6,571.03	543.47	387.12	14,457,741.26	1,726,970.09	39.81012158	-80.69178914
6,800.00	52.10	138.06	6,638.63	490.76	438.36	14,457,688.54	1,727,021.33	39.80997633	-80.69160730
6,900.00	61.59	141.82	6,693.27	426.67	492.05	14,457,624.46	1,727,075.02	39.80979983	-80.69141692
7,000.00	71.17	144.96	6,733.30	353.17	546.54	14,457,550.95	1,727,129.51	39.80959745	-80.69122378
7,100.00	80.80	147.75	6,757.49	272.48	600.19	14,457,470.26	1,727,183.16	39.80937534	-80.69103374
7,185.00	89.00	150.00	6,765.04	200.06	643.90	14,457,397.84	1,727,226.87	39.80917605	-80.69087898
	.00° lateral se		0,100.01	200.00	010.00	11,101,001.01	1,121,220.01		
7,200.00	89.00	150.00	6,765.30	187.07	651.40	14,457,384.86	1,727,234.37	39.80914031	-80.69085243
7,300.00	89.00	150.00	6,767.05	100.48	701.39	14,457,298.27	1,727,284.36	39.80890204	-80.69067549
7,400.00	89.00	150.00	6,768.79	13.89	751.39	14,457,211.68	1,727,334.36	39.80866377	-80.69049854
7,500.00	89.00	150.00	6,770.54	-72.70	801.38	14,457,125.09	1,727,384.35	39.80842550	-80.69032159
7,600.00	89.00	150.00	6,772.28	-159.28	851.37	14,457,038.50	1,727,434.34	39.80818723	-80.69014465
7,700.00	89.00	150.00	6,774.03	-245.87	901.36	14,456,951.91	1,727,484.33	39.80794896	-80.68996770
7,800.00	89.00	150.00	6,775.78	-332.46	951.36	14,456,865.32	1,727,534.32	39.80771069	-80.68979076
7,900.00	89.00	150.00	6,777.52	-419.05	1,001.35	14,456,778.73	1,727,584.32	39.80747242	-80.68961382
8,000.00	89.00	150.00	6,779.27	-505.64	1,051.34	14,456,692.14	1,727,634.31	39.80723415	-80.68943688
8,100.00	89.00	150.00	6,781.01	-592.23	1,101.33	14,456,605.55	1,727,684.30	39.80699587	-80.68925994
8,200.00	89.00	150.00	6,782.76	-678.82	1,151.33	14,456,518.96	1,727,734.29	39.80675760	-80.68908300
8,300.00	89.00	150.00	6,784.50	-765.41	1,201.32	14,456,432.37	1,727,784.29	39.80651933	-80.68890606
8,400.00	89.00	150.00	6,786.25	-852.00	1,251.31	14,456,345.78	1,727,834.28	39.80628106	-80.68872913
8,500.00	89.00	150.00	6,787.99	-938.59	1,301.30	14,456,259.19	1,727,884.27	39.80604278	-80.68855220
8,600.00	89.00	150.00	6,789.74	-1,025.18	1,351.29	14,456,172.60	1,727,934.26	39.80580451	-80.68837526
8,700.00	89.00	150.00	6,791.48	-1,111.77	1,401.29	14,456,086.01	1,727,984.26	39.80556624	-80.68819833
8,800.00	89.00	150.00	6,793.23	-1,198.36	1,451.28	14,455,999.43	1,728,034.25	39.80532796	-80.68802140
8,900.00	89.00	150.00	6,794.97	-1,284.95	1,501.27	14,455,912.84	1,728,084.24	39.80508969	-80.68784447
9,000.00	89.00	150.00	6,796.72	-1,371.54	1,551.26	14,455,826.25	1,728,134.23	39.80485141	-80.68766754
9,100.00	89.00	150.00	6,798.46	-1,458.12	1,601.26	14,455,739.66	1,728,184.23	39.80461314	-80.68749062
9,200.00	89.00	150.00	6,800.21	-1,544.71	1,651.25	14,455,653.07	1,728,234.22	39.80437486	-80.68731369
9,300.00	89.00	150.00	6,801.95	-1,631.30	1,701.24	14,455,566.48	1,728,284.21	39.80413659	-80.68713677
9,400.00	89.00	150.00	6,803.70	-1,717.89	1,751.23	14,455,479.89	1,728,334.20	39.80389831	-80.68695984
9,500.00	89.00	150.00	6,805.44	-1,804.48	1,801.23	14,455,393.30	1,728,384.20	39.80366004	-80.68678292
9,600.00	89.00	150.00	6,807.19	-1,891.07	1,851.22	14,455,306.71	1,728,434.19	39.80342176	-80.68660600

5/17/2017 10:48:39PM



Database: DB_Jul2216dt_v14 Local Co-ordinate Reference: Well Heaven Hill 3-5 HM Tug Hill Operating LLC Company: **TVD Reference:** GL=1326 @ 1326.00usft Project: Marshall County, West Virginia GL=1326 @ 1326.00usft **MD Reference:** Heaven Hill 3 Site: North Reference: Grid Heaven Hill 3-5 HM Well: Survey Calculation Method: Minimum Curvature Wellbore: Original Hole Design: rev2

Planned Survey

Measured Depth (usft)	Inclination (°)	Azimuth (°)	Vertical Depth (usft)	+N/-S (usft)	+E/-W (usft)	Map Northing (usft)	Map Easting (usft)	Latitude	Longitude
9,700.00	89.00	150.00	6,808.93	-1,977.66	1,901.21	14,455,220.12	1,728,484.18	39.80318348	-80.6864290
9,800.00	89.00	150.00	6,810.68	-2,064.25	1,951.20	14,455,133.53	1,728,534.17	39.80294521	-80.6862521
9,900.00	89.00	150.00	6,812.43	-2,150.84	2,001.20	14,455,046.94	1,728,584.16	39.80270693	-80.6860752
10,000.00	89.00	150.00	6,814.17	-2,237.43	2,051.19	14,454,960.35	1,728,634.16	39.80246865	-80.6858983
10,100.00	89.00	150,00	6,815.92	-2,324.02	2,101.18	14,454,873.76	1,728,684.15	39.80223037	-80.6857214
10,200.00	89.00	150.00	6,817.66	-2,410.61	2,151.17	14,454,787.17	1,728,734.14	39.80199210	-80.6855445
10,300.00		150.00	6,819,41	-2,497.20	2,201.17	14,454,700.59	1,728,784.13	39.80175382	-80.6853675
10,400.00	89.00	150.00	6,821.15	-2,583.79	2,251.16	14,454,614.00	1,728,834.13	39.80151554	-80.6851906
10,500.00	89.00	150.00	6,822.90	-2,670.38	2,301.15	14,454,527.41	1,728,884.12	39.80127726	-80.685013
10,600.00	89.00	150.00	6,824.64	-2,756.97	2,351.14	14,454,440.82	1,728,934.11	39.80103898	-80.684836
10,700.00	89.00	150.00	6,826.39	-2,843.55	2,401.14	14,454,354.23	1,728,984.10	39.80080070	-80.684659
10,800.00	89.00	150.00	6,828.13	-2,930.14	2,451.13	14,454,267.64	1,729,034.10	39.80056242	-80.684483
10,900.00	89.00	150.00	6,829.88	-3,016.73	2,501.12	14,454,181.05	1,729,084.09	39.80032414	-80.684306
11,000.00	89.00	150.00	6,831.62	-3,103.32	2,551.11	14,454,094.46	1,729,134.08	39.80008586	-80.684129
11,100.00	89.00	150.00	6,833.37	-3,189.91	2,601.10	14,454,007.87	1,729,184.07	39.79984758	-80.683952
11,200.00	89.00	150.00	6,835.11	-3,276.50	2,651.10	14,453,921.28	1,729,234.07	39.79960930	-80.683775
11,300.00	89.00	150.00	6,836.86	-3,363.09	2,701.09	14,453,834.69	1,729,284.06	39.79937102	-80.683598
11,400.00	89.00	150.00	6,838.60	-3,449.68	2,751.08	14,453,748.10	1,729,334.05	39.79913274	-80,683421
11,500.00	89.00	150.00	6,840.35	-3,536.27	2,801.07	14,453,661.51	1,729,384.04	39.79889446	-80.683244
11,600.00	89.00	150.00	6,842.09	-3,622.86	2,851.07	14,453,574.92	1,729,434.04	39.79865618	-80.683067
11,700.00	89.00	150.00	6,843.84	-3,709.45	2,901.06	14,453,488.33	1,729,484.03	39.79841790	-80.682890
11,800.00	89.00	150.00	6,845.58	-3,796.04	2,951.05	14,453,401.74	1,729,534.02	39.79817961	-80.682714
11,900.00	89.00	150.00	6,847.33	-3,882.63	3,001.04	14,453,315.16	1,729,584.01	39.79794133	-80.682537
12,000.00	89.00	150.00	6,849.08	-3,969.22	3,051.04	14,453,228.57	1,729,634.01	39.79770305	-80.682360
12,000.00			1. 1. 1. 1. 1. 1. 1. 1. 1. 1. 1. 1. 1. 1	-4,055.81	3,101.03		1,729,684.00	39.79746476	-80.682183
	89.00	150.00	6,850.82			14,453,141.98		39.79722648	-80.682006
12,200.00	89.00	150.00	6,852.57	-4,142.39	3,151.02	14,453,055.39	1,729,733.99	39.79698820	-80.681829
12,300.00	89.00	150.00	6,854.31	-4,228.98	3,201.01	14,452,968.80	1,729,783.98	39.79674991	-80.681652
12,400.00		150.00	6,856.06	-4,315.57	3,251.01	14,452,882.21	1,729,833.97	39.79651163	-80.681475
12,500.00	89.00	150.00	6,857.80	-4,402.16	3,301.00	14,452,795.62	1,729,883.97	39.79627335	-80.681298
12,600.00	89.00	150.00	6,859.55	-4,488.75	3,350.99	14,452,709.03	1,729,933.96		-80.681122
12,700.00	89.00	150.00	6,861.29	-4,575.34	3,400.98	14,452,622.44	1,729,983.95	39.79603506	
12,800.00	89.00	150.00	6,863.04	-4,661.93	3,450.98	14,452,535.85	1,730,033.94	39.79579678	-80.680945
12,900.00	89.00	150.00	6,864.78	-4,748.52	3,500.97	14,452,449.26	1,730,083.94	39.79555849	-80.680768
13,000.00	89.00	150.00	6,866.53	-4,835.11	3,550.96	14,452,362.67	1,730,133.93	39.79532020	-80.680591
13,100.00		150.00	6,868.27	-4,921.70	3,600.95	14,452,276.08	1,730,183.92	39.79508192	-80.680414
13,200.00	89.00	150.00	6,870.02	-5,008.29	3,650.94	14,452,189.49	1,730,233.91	39.79484363	-80.680237
13,300.00	89.00	150.00	6,871.76	-5,094.88	3,700.94	14,452,102.90	1,730,283.91	39.79460535	-80.680060
13,400.00	89.00	150.00	6,873.51	-5,181.47	3,750.93	14,452,016.32	1,730,333.90	39.79436706	-80.679883
13,500.00	89.00	150.00	6,875.25	-5,268.06	3,800.92	14,451,929.73	1,730,383.89	39.79412877	-80.679707
13,600.00	89.00	150.00	6,877.00	-5,354.65	3,850.91	14,451,843.14	1,730,433.88	39.79389049	-80.679530
13,700.00	89.00	150.00	6,878.74	-5,441.24	3,900.91	14,451,756.55	1,730,483.88	39.79365220	-80.679353
13,800.00		150.00	6,880.49	-5,527.82	3,950.90	14,451,669.96	1,730,533.87	39.79341391	-80.679176
13,900.00	89.00	150.00	6,882.24	-5,614.41	4,000.89	14,451,583.37	1,730,583.86	39.79317562	-80.678999
14,000.00	89,00	150.00	6,883.98	-5,701.00	4,050.88	14,451,496.78	1,730,633.85	39.79293733	-80.678822
14,100.00		150.00	6,885.73	-5,787.59	4,100.88	14,451,410.19	1,730,683.85	39.79269905	-80.678645
14,200.00		150.00	6,887.47	-5,874.18	4,150.87	14,451,323.60	1,730,733.84	39.79246076	-80.678468
14,300.00	89.00	150.00	6,889.22	-5,960.77	4,200.86	14,451,237.01	1,730,783.83	39.79222247	-80.678292
14,400.00		150.00	6,890.96	-6,047.36	4,250.85	14,451,150.42	1,730,833.82	39.79198418	-80.678115
14,500.00		150.00	6,892.71	-6,133.95	4,300.85	14,451,063.83	1,730,883.81	39.79174589	-80.677938
14,600.00		150.00	6,894.45	-6,220.54	4,350.84	14,450,977.24	1,730,933.81	39.79150760	-80.677761
14,700.00		150.00	6,896.20	-6,307.13	4,400.83	14,450,890.65	1,730,983.80	39.79126931	-80.677584
14,800.00	89.00	150.00	6,897.94	-6,393.72	4,450.82	14,450,804.06	1,731,033.79	39.79103102	-80.677407
14,900.00		150.00	6,899.69	-6,480.31	4,500.82	14,450,717.48	1,731,083.78	39.79079273	-80.677230
15,000.00		150.00	6,901.43	-6,566.90	4,550.81	14,450,630.89	1,731,133.78	39.79055444	-80.677054
15,100.00	89.00	150.00	6,903.18	-6,653.49	4,600.80	14,450,544.30	1,731,183.77	39.79031614	-80.676877

5/17/2017 10:48:39PM





Database:	DB_Jul2216dt_v14	Local Co-ordinate Reference:	Well Heaven Hill 3-5 HM	
Company:	Tug Hill Operating LLC	TVD Reference:	GL=1326 @ 1326.00usft	
Project:	Marshall County, West Virginia	MD Reference:	GL=1326 @ 1326.00usft	
Site:	Heaven Hill 3	North Reference:	Grid	
Well:	Heaven Hill 3-5 HM	Survey Calculation Method:	Minimum Curvature	
Wellbore:	Original Hole	and an an an an an an an		
Design:	rev2			

Planned Survey

Measured Depth (usft)	Inclination (°)	Azimuth (°)	Vertical Depth (usft)	+N/-S (usft)	+E/-W (usft)	Map Northing (usft)	Map Easting (usft)	Latitude	Longitude
15,200.00	89.00	150.00	6,904.92	-6,740.08	4,650.79	14,450,457.71	1,731,233.76	39.79007785	-80.6767003
15,300.00	89.00	150.00	6,906.67	-6,826.66	4,700.78	14,450,371.12	1,731,283.75	39,78983956	-80.6765235
15,400.00	89.00	150.00	6,908.41	-6,913.25	4,750.78	14,450,284.53	1,731,333.75	39.78960127	-80.6763466
15,500.00	89.00	150.00	6,910.16	-6,999.84	4,800.77	14,450,197.94	1,731,383.74	39.78936298	-80.6761698
15,600.00	89.00	150.00	6,911.90	-7,086.43	4,850.76	14,450,111.35	1,731,433.73	39.78912468	-80.6759929
15,700.00	89.00	150.00	6,913.65	-7,173.02	4,900.75	14,450,024.76	1,731,483.72	39.78888639	-80.6758161
15,800.00	89.00	150.00	6,915.39	-7,259.61	4,950.75	14,449,938.17	1,731,533.72	39.78864810	-80.6756393
15,900.00	89.00	150.00	6,917.14	-7,346.20	5,000.74	14,449,851.58	1,731,583.71	39.78840980	-80.675462
16,000.00	89.00	150.00	6,918.89	-7,432.79	5,050.73	14,449,764.99	1,731,633.70	39.78817151	-80.675285
16,100.00	89.00	150.00	6,920.63	-7,519.38	5,100.72	14,449,678.40	1,731,683.69	39.78793322	-80.675108
16,200.00	89.00	150.00	6,922.38	-7,605.97	5,150.72	14,449,591.81	1,731,733.69	39.78769492	-80.674931
16,300.00	89.00	150.00	6,924.12	-7,692.56	5,200.71	14,449,505.22	1,731,783.68	39.78745663	-80.674755
16,400.00	89.00	150.00	6,925.87	-7,779.15	5,250.70	14,449,418.63	1,731,833.67	39.78721833	-80.674578
16,500.00	89.00	150.00	6,927.61	-7,865.74	5,300.69	14,449,332.05	1,731,883.66	39.78698004	-80.674401
16,600.00	89.00	150.00	6,929.36	-7,952.33	5,350.69	14,449,245.46	1,731,933.65	39.78674174	-80.674224
16,700.00	89.00	150.00	6,931.10	-8,038.92	5,400.68	14,449,158.87	1,731,983.65	39.78650345	-80.674047
16,800.00	89.00	150.00	6,932.85	-8,125.51	5,450.67	14,449,072.28	1,732,033.64	39.78626515	-80.673870
16,900.00	89.00	150.00	6,934.59	-8,212.09	5,500.66	14,448,985.69	1,732,083.63	39.78602685	-80.673694
17,000.00	89.00	150.00	6,936.34	-8,298.68	5,550.66	14,448,899.10	1,732,133.62	39.78578856	-80.673517
17,100.00	89.00	150.00	6,938.08	-8,385.27	5,600.65	14,448,812.51	1,732,183.62	39.78555026	-80.673340
17,200.00	89.00	150.00	6,939.83	-8,471.86	5,650.64	14,448,725.92	1,732,233.61	39,78531196	-80.673163
17,300.00	89.00	150.00	6,941.57	-8,558.45	5,700.63	14,448,639.33	1,732,283.60	39.78507367	-80.672986
17,400.00	89.00	150.00	6,943.32	-8,645.04	5,750.62	14,448,552.74	1,732,333.59	39.78483537	-80.672809
17,500.00	89.00	150.00	6,945.06	-8,731.63	5,800.62	14,448,466.15	1,732,383.59	39.78459707	-80.672633
17,600.00	89.00	150.00	6,946.81	-8,818.22	5,850.61	14,448,379.56	1,732,433.58	39.78435877	-80.672456
17,700.00	89.00	150.00	6,948.55	-8,904.81	5,900.60	14,448,292.97	1,732,483.57	39.78412047	-80.672279
17,800.00	89.00	150.00	6,950.30	-8,991.40	5,950.59	14,448,206.38	1,732,533.56	39.78388218	-80.672102
17,900.00	89.00	150.00	6,952.04	-9,077.99	6,000.59	14,448,119.79	1,732,583.56	39.78364388	-80.671925
18,000.00	89.00	150.00	6,953.79	-9,164.58	6,050.58	14,448,033.21	1,732,633.55	39.78340558	-80.671749
18,100.00	89.00	150.00	6,955.54	-9,251.17	6,100.57	14,447,946.62	1,732,683.54	39.78316728	-80.671572
18,200.00	89.00	150.00	6,957.28	-9,337.76	6,150.56	14,447,860.03	1,732,733.53	39.78292898	-80.671395
18,300.00	89.00	150.00	6,959.03	-9,424.35	6,200.56	14,447,773.44	1,732,783.53	39.78269068	-80.671218
18,400.00	89.00	150.00	6,960.77	-9,510.93	6,250.55	14,447,686.85	1,732,833.52	39.78245238	-80.671041
18,500.00	89.00	150.00	6,962.52	-9,597.52	6,300.54	14,447,600.26	1,732,883.51	39.78221408	-80.670864
18,600.00	89.00	150.00	6,964.26	-9,684.11	6,350.53	14,447,513.67	1,732,933.50	39.78197578	-80.670688
18,700.00	89.00	150.00	6,966.01	-9,770.70	6,400.53	14,447,427.08	1,732,983.49	39.78173747	-80.670511
18,800.00	89.00	150.00	6,967.75	-9,857.29	6,450.52	14,447,340.49	1,733,033.49	39.78149917	-80.670334
18,900.00	89.00	150.00	6,969.50	-9,943.88	6,500.51	14,447,253.90	1,733,083.48	39.78126087	-80.670157
19,000.00	89.00	150.00	6,971.24	-10,030.47	6,550.50	14,447,167.31	1,733,133.47	39.78102257	-80.669980
19,100.00	89.00	150.00	6,972.99	-10,117.06	6,600.50	14,447,080.72	1,733,183.46	39.78078427	-80.669804
19,200.00	89.00	150.00	6,974.73	-10,203.65	6,650.49	14,446,994.13	1,733,233.46	39.78054596	-80.669627
19,300.00	89.00	150.00	6,976.48	-10,290.24	6,700.48	14,446,907.54	1,733,283.45	39.78030766	-80.669450
19,400.00	89.00	150.00	6,978.22	-10,376.83	6,750.47	14,446,820.95	1,733,333.44	39.78006936	-80.669273
19,500.00	89.00	150.00	6,979.97	-10,463.42	6,800.46	14,446,734.36	1,733,383.43	39.77983105	-80.669096
19,501.81	89.00	150.00	6,980.00	-10,464.98	6,801.37	14,446,732.80	1,733,384.34	39.77982674	-80.669093
PBHL/TE				- (a de la de la deserva			

thing Hand

1



Planning Report - Geographic

Database:	DB_Jul2216dt_v14	Local Co-ordinate Reference:	Well Heaven Hill 3-5 HM
Company:	Tug Hill Operating LLC	TVD Reference:	GL=1326 @ 1326.00usft
Project:	Marshall County, West Virginia	MD Reference:	GL=1326 @ 1326.00usft
Site:	Heaven Hill 3	North Reference:	Grid
Well:	Heaven Hill 3-5 HM	Survey Calculation Method:	Minimum Curvature
Wellbore:	Original Hole		
Design:	rev2		

Design Targets									
Target Name - hit/miss target - Shape	Dip Angle (°)	Dip Dir. (°)	TVD (usft)	+N/-S (usft)	+E/-W (usft)	Northing (usft)	Easting (usft)	Latitude	Longitude
Heaven Hill 3-5 HM LP - plan misses target - Point	0.00 center by 261.	0.00 .87usft at 67	6,754.00 03.00usft M	724.66 D (6573.23 TV	337.99 ⁄D, 542.07 N,	14,457,922.44 388.60 E)	1,726,920.96	39.81061963	-80.69196184
Heaven Hill 3-5 HM BHL - plan hits target cen - Point	0.00 ter	0.00	6,980.00	-10,464.99	6,801.37	14,446,732.79	1,733,384.34	39.77982673	-80.66909366

Casino	Points	
Casing	Foints	

Measured Depth (usft)	Vertical Depth (usft)	Name	Casing Diameter ('')	Hole Diameter (")
120.00	120.00	30" Casing @ 120 TVD	30	36
1,090.00	1,090.00	13 3/8" Casing @ 1090 TVD	13-3/8	17
2,802.06	2,800.00	9 5/8" Casing @ 2800 TVD	9-5/8	12-1/4

Measured	Vertical	Local Coor	dinates		
Depth (usft)	Depth (usft)	+N/-S (usft)	+E/-W (usft)	Comment	
1,200,00	1,200.00	0.00	0.00	KOP Begin 2°/100' build	
1,350.00	1,349.93	3.40	1.96	Begin 3.00° tangent	
4,504.39	4,500.00	146.37	84.51	Begin 2°/100' build/turn	
5,406.60	5,379.09	323.59	139.87	Begin 20.93° tangent	
6,149.65	6,073.10	579.41	210.85	Begin 10°/100' build/turn	
7,185.00	6,765.04	200.06	643.90	Begin 89.00° lateral section	
19,501.81	6,980.00	-10,464.98	6,801.37	PBHL/TD	

WW-9	
(4/16)	

(4/16)	API Number 47 - 051 -
	Operator's Well No. Heaven Hill 3-5HM
	E OF WEST VIRGINIA
	FENVIRONMENTAL PROTECTION ICE OF OIL AND GAS
UII	ICE OF OIL AND GAS
FLUIDS/ CUTTINGS	S DISPOSAL & RECLAMATION PLAN
Operator Name Tug Hill Operating, LLC	OP Code 494510851
Watershed (HUC 10) Fish Creek	Quadrangle Glen Easton 7.5'
Do you anticipate using more than 5,000 bbls of water to	complete the proposed well work? Yes 🔽 No 🗌
Will a pit be used? Yes No 🗸	
If so, please describe anticipated pit waste:AS	T Tanks with proper containment will be used for staging fresh water for frac and flow back water
Will a synthetic liner be used in the pit? Yes _	No If so, what ml.? AST Tanka will be used with proper container
Proposed Disposal Method For Treated Pit Was	tes:
Land Application	
	Permit Number_UIC 2459, UIC 965, UIC 359, UIC 2D0732540, UIC 2D0732523)
Reuse (at API Number)
Off Site Disposal (Supply for Other (Explain	m WW-9 for disposal location)
Other (Explain	
Will closed loop system be used? If so, describe: Yes -	For Vertical and Horizontal Drilling
	orizontal)? Air, freshwater, oil based, etc. Air for vertical / Oil for Horizontal
-If oil based, what type? Synthetic, petroleum, e	etc. Synthetic Oil Base
Additives to be used in drilling medium? Barite for weigh	t
Drill cuttings disposal method? Leave in pit, landfill, rer	noved offsite, etc. All drill cuttings to be disposed of in a Landfill
-If left in pit and plan to solidify what medium v	vill be used? (cement, lime, sawdust) N/A
-Landfill or offsite name/permit number?	county Sanitary Landfil (SWF-1021 / WV0109185) and Westmoreland Sanitary Landfill, LLC (SAN1405 / PA DEP EC#1386426)
Permittee shall provide written notice to the Office of Oi	I and Gas of any load of drill cuttings or associated waste rejected at an

Perm y West Virginia solid waste facility. The notice shall be provided within 24 hours of rejection and the permittee shall also disclose where it was properly disposed.

I certify that I understand and agree to the terms and conditions of the GENERAL WATER POLLUTION PERMIT issued on August 1, 2005, by the Office of Oil and Gas of the West Virginia Department of Environmental Protection. I understand that the provisions of the permit are enforceable by law. Violations of any term or condition of the general permit and/or other applicable law or regulation can lead to enforcement action.

I certify under penalty of law that I have personally examined and am familiar with the information submitted on this application form and all attachments thereto and that, based on my inquiry of those individuals immediately responsible for obtaining the information, I believe that the information is true, accurate, and complete. I am aware that there are significant penalties for submitting false information, including the possibility of fine or imprisonment.

Company Official Signature	
Company Official (Typed Name) Sean Gasser	
Company Official Title Engineer	
Subscribed and sworn before me this J4h day of June	, 20 14
Jennifer Jupi	Notary PublionMONWEALTH OF PENNSYLVANI
My commission expires March 12, 2018 OFFICE OF OIL AND GAS JUL OT 2017	Jennifer Lupi, Notary Public Cecil Twp., Wrstington County 7 My Commission Expires March 12, 2018
	NEWBER PENNSYLVANIA ASSOCIATION OF NOTARIE

Form WW-9

Operator's Well No. Heaven Hill 3-5HM

Proposed Revegetation Treatme	nt: Acres Disturbed 1	8.43 Prevegetation pH	6.0
Lime 3	ct to pH 6.5		
Fertilizer type <u>10-20-</u>	20		
Fertilizer amount 500		lbs/acre	
Mulch 2.5		_Tons/acre	
		<u>Seed Mixtures</u> Permai	nent
Temp	огагу		
Temp Seed Type	lbs/acre	Seed Type	lbs/acre
-	-		lbs/acre 12
Seed Type	lbs/acre	Seed Type	

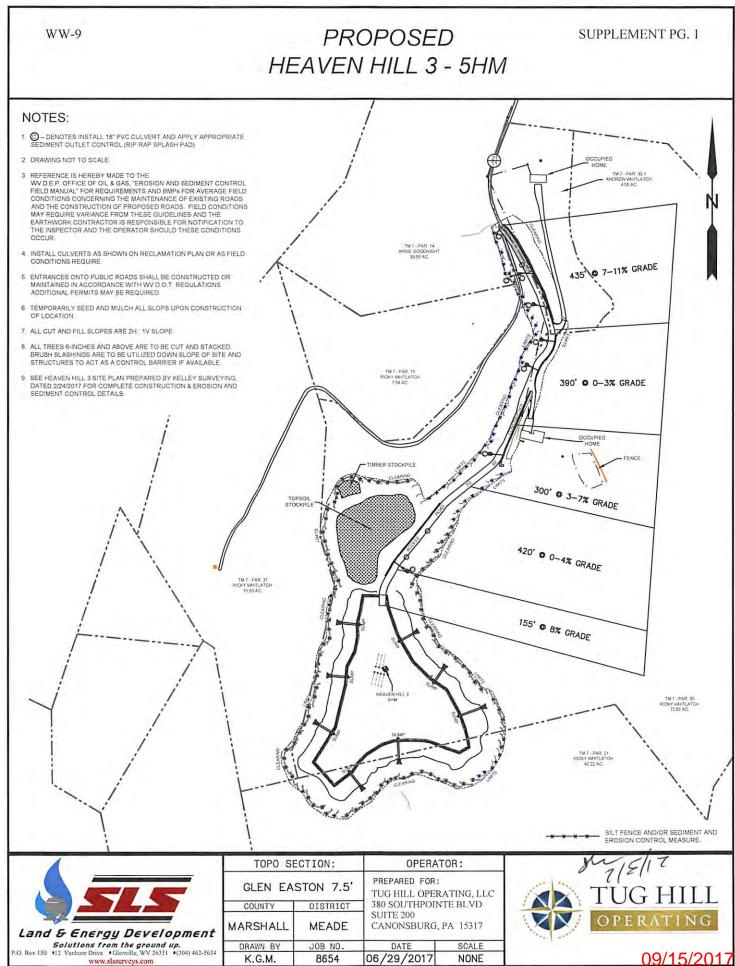
Attach:

Maps(s) of road, location, pit and proposed area for land application (unless engineered plans including this info have been provided). If water from the pit will be land applied, include dimensions ($L \times W \times D$) of the pit, and dimensions ($L \times W$), and area in acreage, of the land application area.

Photocopied section of involved 7.5' topographic sheet.

an Approved by: fine therefore
omments:
tle: 0:/ 4 6cs (uspecter Date: 7/5/17
eld Reviewed? () Yes () No

OFFICE OF OIL AND GAS JUL 07 2017 09/15/2017



OFFICE OF OIL AND GAS JUL 07-2017



Well Site Safety Plan Tug Hill Operating, LLC

Well Name: Heaven Hill 3-5HM

Pad Location: Heaven Hill 3

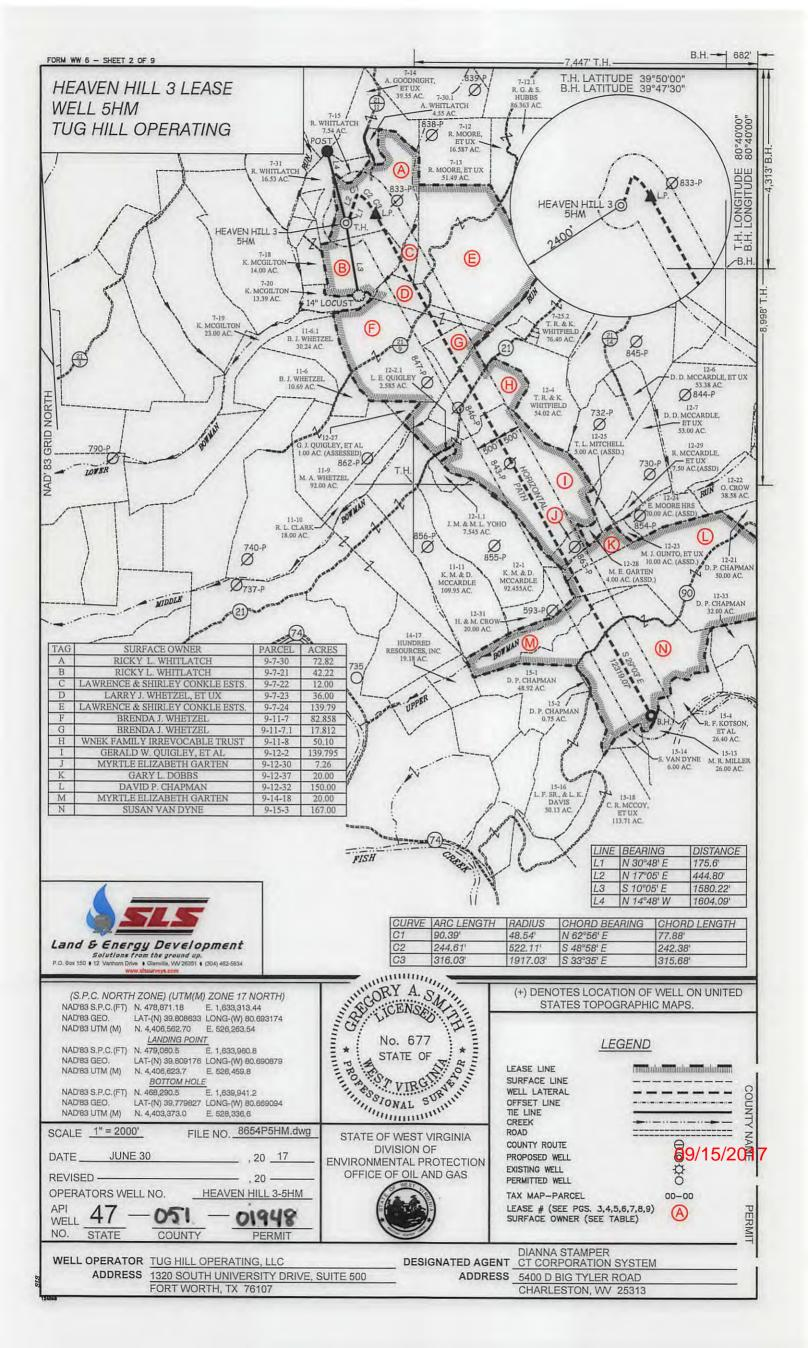
Marshall County, West Virginia

UTM (meters), NAD83, Zone 17: Nort hing-4,406,562.70 Easting -526,263.54

July 2017

OFFICE OF OIL AND GAS JUL 07 2017

M WW 6 - SHEET 1 OF 9	7,447' T.H. B.H. 682' T.H. LATITUDE 39°50'00"
HEAVEN HILL 3 LEASE	B.H. LATITUDE 39°47'30"
UG HILL OPERATING	
	80°40'00" "
	RTH)
(S.P.C. NORTH ZONE) (UTM(M) ZONE 17 NOF	(TH)
NAD'83 S.P.C.(FT) N. 478,871.18 E. 1,633,313.44 NAD'83 GEO. LAT-(N) 39,808633 LONG-(W) 80,692	
NAD'83 UTM (M) N. 4,406,562.70 E. 526,263.54 <u>LANDING POINT</u> NAD'83 S.P.C.(FT) N. 479,060.5 E. 1,633,960.8	/B.F
NAD'83 GEO. LAT-(N) 39.809176 LONG-(W) 80.690 NAD'83 UTM (M) N. 4,406,623.7 E, 526,459.8	879
BOTTOM HOLE NAD'83 S.P.C. (FT) N. 468,290.5 E. 1,639,941.2	
NAD'83 GEO. LAT-(N) 39.779827 LONG-(W) 80.666 NAD'83 UTM (M) N. 4,403,373.0 E. 528,336,6	1094
	1
	т.ң.
	REFERENCES
	1'' = 400'
	TM 7-31 HEAVEN HILL 3
	A A A A A A A A A A A A A A A A A A A
	2/1 /32 ju
	LOCUST
NO	TES ON SURVEY
1. NO WATER 1 PROPOSED GAT	WELLS WERE FOUND WITHIN 250' OF WELL. NO AGRICULTURAL BUILDINGS OR DWELLINGS WERE FOUND WITHIN
and & Energy Development	CENTER OF PROPOSED WELL PAD. T CIRCLE & TOPO MARK SCALE IS 1 th =2000 th
Solutions from the ground up. Box 150 + 12 Vanhorn Drive + Glernillo, WV 26351 + (304) 462-5634 www.sourveys.com	
	(+) DENOTES LOCATION OF WELL ON UNITED
HE UNDERSIGNED, HEREBY CERTIFY THAT IS PLAT IS CORRECT TO THE BEST OF MY OWLEDGE AND BELIEF AND SHOWS ALL	STATES TOPOGRAPHIC MAPS. DATEJUNE 30, 20_17
E INFORMATION REQUIRED BY LAW AND E REGULATIONS ISSUED AND PRESCRIBED	No. 677 STATE OF REVISED, 20
THE DIVISION OF ENVIRONMENTAL PROTECTION.	STATE OF OPERATORS WELL NO. HEAVEN HILL 3-5HM
Granny & Smith	WELL 47 - 051 - 01948
	STATE COUNTY PERMIT
ACCURACY 1 / 2500 FILE NO	
RIZONTAL & VERTICAL SCALE ITROL DETERMINED BYDGPS (SURVEY GRADE TIE T	1" = 2000' DIVISION OF ENVIRONMENTAL PROTECTION O CORS NETWORK) OFFICE OF OIL AND GAS
LL LIQUID WASTE	
PE: OIL GAS_X_ INJECTION DISPOSA	GAS" PRODUCTION X STORAGE DEEP SHALLOW X
ELEVATIONPROPOSED = 1,326.35' WATER	SHED LOWER BOWMAN RUN OF FISH CREEK (HUC 10)
	UNTY MARSHALL QUADRANGLE GLEN EASTON 7.5'
RFACE OWNER <u>RICKY L. WHITLATCH</u> YALTY OWNER <u>RICKY L. WHITLATCH, ET AL - SEE F</u>	
OPOSED WORK :	ACREAGE 72.82± LEASE NO. SEE PGS. 3,4,5,6,7,8 & 9 LEASE NO. SEE PGS. 3,4,5,6,7,0,7,4 5,72
	REDRILL FRACTURE OR STIMULATE PLUG OFF OLD
RMATION PERFORATE NEW FORMATION	PLUG AND ABANDON CLEAN OUT AND REPLUG OTHER
YSICAL CHANGE IN WELL (SPECIFY)	TARGET FORMATION MARCELLUS T ESTIMATED DEPTH TVD: 6,876' / TMD: 19,512' 7
	ESTIMATED DEPTH_TVD. 0,070 / TMD: 19,512
	DIANKA OTAKDED
ELL OPERATOR TUG HILL OPERATING, LLC ADDRESS 1320 SOUTH UNIVERSITY DRIVE, SUIT	DESIGNATED AGENT DIANNA STAMPER CT CORPORATION SYSTEM E 500 ADDRESS 5400 D BIG TYLER ROAD



HEAVEN HILL 3 LEASE
WELL 5HM
TUG HILL OPERATING



	1 1	0*15557	Tag Parcel A 9-7-30 B 9-7-21	Grantor, Lessor, etc. RICKY L WHITLATCH ET AL RICKY L WHITLATCH ET AL	Deed 780 780	Book/Page 226 226		
	3 1	10*15655 10*15666	C 9-7-22 C 9-7-22	ANNA EMERSON A/K/A ANNIE ASTON BRENDA J WHETZEL	864 863	603 635		
	5 1	10*15679 10*15748	C 9-7-22 C 9-7-22	CARA BONAR FREESE AND GEORGE H FREESE CAROLYN LEE FUREY AND MARTIN J FUREY	905	481 495		
	7 1	10*15618 10*16389	C 9.7-22 C 9.7-22	CHARLES A RINE CHARLES BERRY	835	22 508		
	9 1		C 9-7-22 C 9-7-22 C 9-7-22	CHARLIS BERRY CHARLINE M ENGLE AND KEVIN E ENGLE DALE BRIAN GOODMAN	905	534		
	11 10%		C 9.7-22 C 9.7-22 C 9.7-22	DALE BRIAN GOODMAN DALE R MOORE DANA BERRY COPELAND	909	506 635		
	13 1	0*15629	C 9-7-22 C 9-7-22 C 9-7-22	DANIELLRINE	905	532 86		
	15 1	10*16384	C 9-7-22	DANIEL W HEINZEROTH AND KATHLEEN E HEINZEROTH DANIELLE BONAR OSTER AND LOUIS MICHAEL OSTER	914 905	528 501		
	17 1	10*16049 10*15614	C 9-7-22 C 9-7-22	DANNY SHAWN KERNS AND AMY LYNN KERNS DAVID F RINE	905 837	518 130		
		10*15631 17051.295.10	C 9-7-22 C 9-7-22	DAVID HEINZEROTH DEENA J PALOMO	836	219 470		
		10*15639 10*15749	C 9-7-22 C 9-7-22	DELLA M BURKEY A/K/A MAXINE ASTON DIANA SMITH KNIGHT	848 905	435 497		
	22 1	10*15673 10*15637	C 9-7-22 C 9-7-22	DIANE B ASTON DONALD ASTON	864 848	595		
	24 1	10*16295	C 9-7-22	DONALD H SNYDER JR AND KAREN S SNYDER	903	183		
	26 1	10*15489 10*15729	C 9-7-22 C 9-7-22	DONALD T SNODGRASS AND LILA F SNODGRASS DONNA KAY ALLEN AND ROGER ALLEN	915 905	189 493		
	28 1	0*16423 0*15660	C 9-7-22 C 9-7-22	GAILL VAUGHN & LARRY L. VAUGHN DOUGLAS PAUL HENCEROTH BY HIS AIF	905 871	536 193		
		7051.295.12	C 9-7-22	EARL D WELLMAN EDWIN M KNABENSHUE ADMINISTRATOR OF THE ESTATE OF SA	905 RAH J KNABENSHUE,	432		
		10*16588 10*15635	C 9-7-22 C 9-7-22	DECEASED ELLEN L BETTINAZZI	907	408		
	32 1	0*15653 0*15640	C 9-7-22 C 9-7-22	EMILY M HENCEROTH	862	574		
	34 1	0*15654	C 9-7-22	EMMA JANE DAVIS A/K/A EMA ASTON GEORGE E HENNIGER	848 863	271 612		
	36 1	10*15617 10*15620	C 9-7-22 C 9-7-22	GLADYS M RINE GLADYS RUCKMAN	836 840	329 319		
		10*15658 10*16571	C 9-7-22 C 9-7-22	GLEN MATTHEW LAUGHTON GRACE LAURA BONAR	873 907	324 411		
	39 10*4		C 9-7-22 C 9-7-22	HAZEL ARIZONA MOORE REYNOLDS HEATHER WHORTON STILLION AND CHRISTOPHER STILLION	904 905	632 473		
	41 1	10*15641	C 9-7-22	HENRY W ASTON	847	138		
	43 1	0*16844	C 9-7-22 C 9-7-22	HOLLY A LONGFELLOW HOWARD T CONNER AND NANETTE CONNER	927 912	454 37		
	45 10*	10*15652 47051.295.9	C 9-7-22 C 9-7-22	ISAAC R ASTON A/K/A IKE ASTON JAMES E HIMELRICK JR AND KAREN HIMELRICK	886 904	136 465		
	47 1		C 9-7-22 C 9-7-22	JAMES W DAYTON JANE L HELFER	847 836	567 342		
	48 1	0*15622	C 9-7-22 C 9-7-22	JAY LEROY RINE JEANNE V MELCHIORI	840 904	351 462		
	50 1	0*15628	C 9-7-22 C 9-7-22	JENNIFER SEAVER JOHN LEROY BAKER AND CYNTHIA A BAKER	853	272		
	52 1	0*15636	C 9-7-22	JOSEPH ASTON JR BY HIS ATTORNEY-IN-FACT MELVIN J. ASTON		491 280		
	54 1	0*16177	C 9-7-22 C 9-7-22	JOSEPHINE BROWN JOSH GARY AND CHRISTINA M GARY	905	530 487		
	56 1	0*15646	C 9-7-22 C 9-7-22	JUDITH A CIRONE KAREN K OLDFIELD	848 854	428 111		
	57 1		C 9-7-22 C 9-7-22	KATHERINE A STALNAKER KELLY JUNE GOODMAN	840 927	325 470		
	59 1		C 9-7-22 C 9-7-22	KENNETH L DAYTON	852	365		
	61 1	0*15662	C 9-7-22	KENNETH WENDELLOLDFIELD	861 863	589 354		
	63 10*	47051.295.4	C 9-7-22 C 9-7-22	LAWRENCE W STIRLING LLOYD D MOORE	852 904	384 459		
		0*16501	C 9-7-22 C 9-7-22	LLOYD DOYLE MOORE AND GWENDOLYN K MOORE LOWELL D AND JANICE L KNIGHT	907 927	392 458		
	66 1	0*15632 0*16553	C 9-7-22 C 9-7-22	MARIAN D JONES MARK EDWARD AND KARRIE A GOODMAN	835	38 81		
	68 1	0*16029	C 9-7-22 C 9-7-22	MARTHA ASHWORTH KNIGHT MARTHA CRAWFORD	905	505 542		
	70 1	0*16896	C 9-7-22	MARTHA J BLACK	927	450		
	72 10*4	47051.295.6	C 9-7-22 C 9-7-22	MARY GLADYS KUHN BY ATTORNEY IN FACT CONNIE LYONS MARY I BURKHART	860 904	89 638		
	74 1	0*15649 0*16589	C 9-7-22 C 9-7-22	MARY JANE DANIEL MARY L WHITTINGTON	858 907	28 400		
		0*15728	C 9-7-22 C 9-7-22	MARY LOU KITTELBERGER AND FREDERICK W KITTELBERGER MARY MARGARETASTON	905 858	483 283		
	77 1	0*16440	C 9-7-22 C 9-7-22	MELANIE C WILKINS AND ROBERT WILKINS MICHELLE R WILHELM	927	462		
	79 1	0*17365	C 9-7-22	MYSTI JOANNE GOODMAN	834 927	456 468		
	81 1	0*15643	C 9-7-22 C 9-7-22	NORMAN G JOHNSON PATTY L MYERS	848 857	363		
	83 1	0*16558	C 9-7-22 C 9-7-22	PAUL BONAR KNIGHT AND SUZANNE L HOPKINS-KNIGHT PAUL J ASTON A/K/A JACK ASTON	927 848	460 277		
	85 1	0*15615	C 9-7-22 C 9-7-22	PAUL WAYNE RINE PAULA R SEAVER	837 853	133 483		
	86 1		C 9-7-22 C 9-7-22	PHILLIP CRINE PHYLLIS R GATTO	836	332		
	88 10*4		C 9-7-22 C 9-7-22	REGINA D FIGUEROA AND DAVID FIGUEROA RENE J RUTAN	905	435		
	90 1	0*15486	C 9-7-22	RICHARD NEAL NORRIS AND CAROL NORRIS	905 905	538 430		
	92 1	0*15626 0*15611	C 9-7-22 C 9-7-22	ROBERT J SEAVER ROBERT S ZEHNDER	854 834	77 437		
	94 1	0*16114 0*15690	C 9-7-22 C 9-7-22	ROBERT SANDFORD BLACK AND JOAN BLACK ROBERT WHORTON AND LINDSAY WHORTON	905 905	510 489		
	95 1		C 9-7-22 C 9-7-22	ROBERTA JANE CLAYTON ROGER E GALLAGHER AND CONIE M GALLAGHER	905	485		
	97 1	0*15633	C 9-7-22	ROGER W GATTS	835	503 35		
	99 1	0*15644	C 9-7-22	RONALD A ZEHNDER RONALD BEN LAUGHTON	847 852	213 360		
	100 1	0*15663	C 9-7-22	ROY A CONKLESR	863	311		
				No. 677 STATE OF *				-
	FILE NO.	8654P5H	M.dwg	E CENSS				
TEJUNE 30		, 20	17	E. C. M. CO. F.				-
VISED				No. 677	STATE OF W	EST VIRG	SINIA OOT	16/
VISED		_ ,20 _		STATE OF	DIVIS	ION OF		
ERATORS WELL NO.	HEAV	EN HILL	3-5HM	TRO RO	ENVIRONMENT OFFICE OF			2)
47 - 05		-	10	No. 677 STATE OF A	OF THE OF	SIE MAD	the sound	-
ELL 4/ 03	ITY	0144	18	"IN SIONAL SUNIT				
D. STATE COUL	NTY.	PER	IVIT I	annum.				
					DIANNA ST	AMPER		
			~	A seal of the second	is in the tot.			
ADDRESS 1320 S				DESIGNATED AG	ENT CT CORPO	RATION S		




		Lease Name or No.		Parcel	Oil & Gas Royalty Owner - Continued		Book/Page		
	101 102	10*15610 10*15619	C C	9-7-22 9-7-22	SARAH STEVENS SHARON M REYNOLDS	834 840	432 322		
	103 104	10*15623 10*17497	C C	9-7-22 9-7-22	SUSAN JANE WHEELER SUZANNA DOOLING AND MICHAEL DOOLING	847 927	473 464		
	105 106	10*47051.295.13 10*15664	C C	9-7-22 9-7-22	THE DOLLYE F WOOD REVOCABLE TRUST BY NICHOLAS CHARLES WOOD AS TRUSTEE THERESA ANNE HUGHES	904 863	641 343		
	107	10*15651 10*15613	C	9-7-22	THOMAS G ASTON	860	83		
	109	10*16845	C	9-7-22	THOMAS L STEVENS TRACY L AND KEITH W BARNBY	836 927	290 452		
	110 111	10*15612 10*16546	C C	9-7-22 9-7-22	VERA SHIRLENE & ARTHUR WORKMAN WALTER C AND CHERYL A RINE	837 927	361 455		
	112 113	10*15487 10*15659	C C	9-7-22 9-7-22	WILLIAM C RUTAN WILLIAM E DAYTON BY HIS AIF	905 871	475		
	114 115	10*15747 10*16050	C C	9-7-22 9-7-22	WILLIAM H BAKER WILLIAM L GALLAGHER	905 905	499 512		
	116	10*17584	С	9-7-22	WILLIAM THOMAS BONAR AND MONICA BONAR	927	466		
	117 118	10*47051.256.22 10*47051.256.1	D	9-7-23 9-7-23	BEVERLY J HOPSON BRENDA J WHETZEL	913 881	581 145		
	119 120	10*15746 10*16247	D	9-7-23 9-7-23	BRUCE D SCHURR CAROL RIGGLE PARSLEY AND JAMES DENNIS PARSLEY	921 925	478 327		
	121 122	10*47051.256.24 10*47051.256.16	D	9-7-23 9-7-23	CATHERINE BONAR PETTIT BILLIE CHARLOTTE B HUMMELL	904 905	628 45		
	123	10*47051.256.15	D	9-7-23	CHARLOTTE J BONAR YOHO	904	455		
	124 125	10*17506 10*17507	D	9-7-23 9-7-23	CHASKIA F HARRIS AND JAMES M HARRIS DEZRAY METCALF	919 919	239 235		
	126 127	10*17508 10*17415	D	9-7-23 9-7-23	DILLION PITSENBARGER DILLON PITSENBARGER	919 919	241 241		
	128 129	10*16115 10*47051.256.10	DD	9-7-23 9-7-23	EARL W HARRIS GRACE LAURA BONAR	925 905	329 35		
	130	10*47051.256.14	D	9-7-23	HUGH R BUZZARD	905	43		
	131 132	10*47051.256.21 10*47051.256.20	D	9-7-23 9-7-23	JACK L MASON AND JEAN M MASON JEFFREY THOMAS PYLES AND TERESA A PYLES	904 907	625 209		
	133 134	10*47051.256.11 10*47051.256.18	D	9-7-23 9-7-23	JOHN L MASON JOHN WILLIAM BONAR AND SHIRLEY BONAR	905 913	37 522		
	135 136	10*47051.256.7 10*47051.256.17	D	9-7-23 9-7-23	MARILYN SUE BUMER MAXINE G JOHNSON	905 904	29 457		
	137	10*47051.256.19	D	9-7-23	MICHAEL DAVID PYLES AND CYNTHIA A PYLES	907	207		
	138 139	10*47051.256.8 10*47051.256.23	D	9-7-23 9-7-23	PAMELA ANN MASON ROBERT L BONAR	905 913	31 556		
	140 141	10*47051.256.12 10*16021	DD	9-7-23 9-7-23	STEVEN A BOHRER TOMMY BONAR AND TANYA S BONAR	905 925	39 325		
	142 143	10*47051.256.9 10*47051.256.13	D	9-7-23 9-7-23	WANDA MASON SUNSHINE WILLIAM W CRAIG AND GLENDA L CRAIG	905 905	33 41		
	144	10*15662 10*15663	E	9-7-24	LARRY LEE CONKLE	863	354		
	146	10*15664	E	9-7-24	ROY A CONKLESR THERESA ANNE HUGHES	863 863	311 343		
	147 148	10*15666 10*16049	E	9-7-24 9-7-24	BRENDA J WHETZEL DANNY SHAWN KERNS AND AMY LYNN KERNS	863 905	635 518		
	149 150	10*16501 10*16553	E	9-7-24 9-7-24	LLOYD DOYLE MOORE AND GWENDOLYN K MOORE MARK EDWARD AND KARRIE A GOODMAN	907 909	392 81		
	151 152	10*16585	E	9-7-24	DALE BRIAN GOODMAN	909	506		
	153	10*17365 10*17370	E	9-7-24 9-7-24	MYSTI JOANNE GOODMAN KELLY JUNE GOODMAN	927 927	468 470		
	154 155	10*47051.295.10 10*47051.295.11	E	9-7-24 9-7-24	DEENA J PALOMO REGINA D FIGUEROA AND DAVID FIGUEROA	905 905	470		
	156 157	10*47051.295.12 10*47051.295.13	E	9-7-24 9-7-24	EARL D WELLMAN THE DOLLYE F WOOD REVOCABLE TRUST BY NICHOLAS CHARLES WOOD AS TRUSTEE	905 904	432 641		
	158 159	10*47051.295.3 10*47051.295.4	E	9-7-24 9-7-24	HAZEL ARIZONA MOORE REYNOLDS	904	632		
	160	10*47051.295.5	E	9-7-24	DALE R MOORE	904 904	459 635		
	161 162	10*47051.295.6 10*47051.295.7	E	9-7-24 9-7-24	MARY I BURKHART JEANNE V MELCHIORI	904 904	638 462		
	163 164	10*47051.295.9 10*47051.256.22	E	9-7-24 9-11-7	JAMES E HIMELRICK JR AND KAREN HIMELRICK BEVERLY J HOPSON	904 913	465 581		
	165 166	10*47051.256.1 10*15746	F	9-11-7	BRENDA J WHETZEL	881	145		
	167	10*16247	F	9-11-7 9-11-7	BRUCE D SCHURR CAROL RIGGLE PARSLEY AND JAMES DENNIS PARSLEY	921 925	478 327		
	168 169	10*47051.256.24 10*47051.256.16	F	9-11-7 9-11-7	CATHERINE BONAR PETTIT BILLIE CHARLOTTE B HUMMELL	904 905	628 45		
	170 171	10*47051.256.15 10*17506	F	9-11-7 9-11-7	CHARLOTTE J BONAR YOHO CHASKIA F HARRIS AND JAMES M HARRIS	904 919	455 239		
	172 173	10*17507 10*17415	F	9-11-7	DEZRAY METCALF DILLON PITSENBARGER	919	235		
	174	10*16115	F	9-11-7	EARL W HARRIS	919 925	241 329		
	175 176	10*47051.256.10 10*47051.256.14	F	9-11-7 9-11-7	GRACE LAURA BONAR HUGH R BUZZARD	905 905	35 43		
	177 178	10*47051.256.21 10*47051.256.20	F	9-11-7 9-11-7	JACK L MASON AND JEAN M MASON JEFFREY THOMAS PYLES AND TERESA A PYLES	904 907	626 209		
	179 180	10*47051.256.11 10*47051.256.18	F	9-11-7 9-11-7	JOHN L MASON JOHN WILLIAM BONAR AND SHIRLEY BONAR	905	37		
	181	10*47051.256.7	F	9-11-7	MARILYN SUE BUMER	913 905	522 29		
	182 183	10*47051.256.17 10*47051.256.19	F	9-11-7 9-11-7	MAXINE G JOHNSON MICHAEL DAVID PYLES AND CYNTHIA A PYLES	904 907	457 207		
	184 185	10*47051.256.8 10*47051.256.23	F	9-11-7 9-11-7	PAMELA ANN MASON ROBERT L BONAR	905 913	31 556		
	186	10*47051.256.12 10*16021	F	9-11-7	STEVEN A BOHRER TOMMY BONAR AND TANYA S BONAR	905	39		
	188	10*47051.256.9	F	9-11-7	WANDA MASON SUNSHINE	925 905	325 33		
	189 190	10*47051.256.13 10*47051.256.22	FG		BEVERLY J HOPSON	905 913	41 581		
1	191 192	10*47051.256.1 10*15746	G		BRENDA J WHETZEL BRUCE D SCHURR	881 921	145 478		
	193 194	10*16247 10*47051.256.24	G		CAROL RIGGLE PARSLEY AND JAMES DENNIS PARSLEY CATHERINE BONAR PETTIT BILLIE	925 904	327 628		
	195 196	10*47051.256.16 10*47051.256.15	G	9-11-7.1	CHARLOTTE B HUMMELL CHARLOTTE J BONAR YOHO	905	45		
	197	10*17506	G	9-11-7.1	CHASKIA F HARRIS AND JAMES M HARRIS	904 919	455 239		
	198 199	10*17507 10*17415	G	9-11-7.1	DEZRAY METCALF DILLON PITSENBARGER	919 919	235 241		
	200	10*16115	G		EARL W HARRIS	925	329		
	_								-
				-	WINDRY A STU				COUNTY NAME
1	FILE	NO. 8654P5	HM.	dwg	SAC ENGLACIN				TNL
DATEJUNE 30		, 20	17		E.S. Mandol 21				YZ
	-		-		No. 677 STATE	OF W	EST VIE	IGINIA OCTA	5/202
REVISED		, 20			E* STATE OF *E	DIVISI	ON OF	(Post	NZ CFI
OPERATORS WELL NO.	H	EAVEN HILI	_ 3-E	HM	ENVIRONI	MENT	AL PRO		4
API 17 -					TVTRG OFFIC	EOF	OIL AND	GAS	/
WELL 47 - 051	-	- 019	41		No. 677 STATE STATE OF STATE ENVIRONM OFFICE				PE
NO. STATE COUNT	TY	PE	RMI	Г	"Innininini				PERMIT
					No. 677 STATE No. 677 STATE STATE OF STATE ENVIRON OFFIC				
WELL OPERATOR TUG HIL	LOP	ERATING I	LC		DESIGNATED AGENT CT CC	A STA	AMPER	SYSTEM	
ADDRESS 1320 SO				RIVE. S	SUITE 500 ADDRESS 5400 D				
		H, TX 7610					ON, WV		




	201 202	Lease Name or 10*47051.256 10*47051.256	,10 G	9-11-7.1 9-11-7.1	OII & Gas Royalty Owner - Continu GRACE LAURA BONAR HUGH R BUZZARD		905 905	Book/Page 35 43		
	203 204 205	10*47051.256 10*47051.256 10*47051.256	i.20 G	9-11-7.1	JACK I. MASON AND JEAN M MASON JEFFREY THOMAS PYLES AND TERESA A PYLES JOHN I. MASON		904 907 905	626 209		
	205 206 207	10*47051.256 10*47051.256 10*47051.256	.18 G	9-11-7.1	JOHN L MASON JOHN WILLIAM BONAR AND SHIRLEY BONAR MARILYN SUE BUMER		905 913 905	37 522 29		
	208 209	10*47051.256 10*47051.256	.17 G	9-11-7.1 9-11-7.1	MAXINE G JOHNSON MICHAEL DAVID PYLES AND CYNTHIA A PYLES		904 907	457 207		
	210 211	10*47051.256 10*47051.256	.23 G	9-11-7.1	PAMELA ANN MASON ROBERT L BONAR		905 913	31 556		
	212 213 214	10*47051.256 10*16021 10*47051.256	G	9-11-7.1	STEVEN A BOHRER TOMMY BONAR AND TANYA S BONAR WANDA MASON SUNSHINE		905 925	39 325		
	214 215 216	10*47051.256 10*47051.256 10*16514	i.13 G	9-11-7.1	WANDA MASON SUNSHINE WILLIAM W CRAIG AND GLENDA L CRAIG ALEX RUSSELL AND JOYCE A CAMPBELL		905 905 908	33 41 248		
	217 218	10*47051.223 10*17416	.12 H		ALCE GORBY MARTIN ANDREW M. ORTIZ		908 908 921	52 346		
	219 220	10*16515 10*47051.223	н	9-11-8	ANNA MARIE JACKSON BARBARA A BUZZARD		908 908	251 24		
	221 222	10*17276 10*47051.223	н 16 Н	9-11-8 9-11-8	BERTHA EZELL WYATT BETTY LOU STERN AND WILLIAM KEITH STERN		921 908	526 64		
	223	10*16880	н	9-11-8 9-11-8	BEVERLY ANN STORTS BRITTANY RICHARDSON		921 921	498 376		
	225 226 227	10*47051.223 10*15463 10*16667	118 H H H		CHARLES A RINE		908 908	57 274		
	228	10*16686 10*16686	H	9-11-8	CHARLES F AND GAIL ANN PYLE CHERYLE M TRACEY CHRISTOPHER AND TAMMY RICHARDSON		908 927 921	265 475 495		
	230 231	10*17130 10*16416		9-11-8	CINDY L BARGER CYNTHIA HUDSON		921 921 908	137		
	232 233	10*17274 10*47051.223	H 3.8 H	9-11-8 9-11-8	DAVID H WILSON DAVID M WILSON		921 907	474 649		
	234 235	10*16807 10*15481	H	9-11-8 9-11-8	DAVID TULLER AND SUSAN STORTS TULLER DEAN P RIGBY AND SUSAN RIGBY		921 908	513 197	(-	
	236	10*47051.223 10*17438	Н	9-11-8	DEBRA L CIAFFAGLIONE DENNIS M WILSON		908 921	190 476		
	238 239 240	10*16962 10*16720	H H	9-11-8 9-11-8	DENNIS P AND BARBARA EZELL FLORY DONNA ELAINE BRASKETT		921 921	70		
	240 241 242	10*47051.223 10*47051.223 10*16298		9-11-8 9-11-8 9-11-8	ELIZABETH ESTEP GARY T WARD AND SHARON D WARD GEOFFREY A SHIEFER AND STEPHANIE L SCHIEFER		908 908	37		
	243 244	10*17677	н	9-11-8	GEOFFREY A SHIEFER AND STEPHANIE LISCHIEFER GEORGE M GONTA JR HAROLD S BROWN II AND MARIA A BROWN		908 921 907	238 89 641		
	245 246	10*16815 10*17156	H	9-11-8 9-11-8	HAROLD W PYLE HENRI NELL JACKSON KENT BARNES		921 921	357		
	247 248	10*16668 10*47051.223		9-11-8 9-11-8	JACK I AND MERRILEE PYLE JACK R WILSON JR AND JANE A WILSON		908 908	257		
	249	10*47051.223 10*16839	н		JAMES B FOUNDS AND LYNN M MOWERY		908 921	42 73		
	251 252 253	10*16800 10*17588 10*17527	H H H	9-11-8	JAMES KENNETH JACKSON AND JULIE JACKSON JAMES MJACKSON		921 921	93 325		
	253	10*17527 10*17157 10*17564	H	9-11-8 9-11-8 9-11-8			921 921	111 367		
	256	10*47051.223 10*47051.223	.31 H	9-11-8 9-11-8 9-11-8	JAMES R & TRACET E NICKOLSON JANICE M GONTA GAVALIK JASON RINE AND HEATHER RINE		921 908 907	340 180 629		
	258 259	10*47051.223 10*17526	1,1 H Н	9-11-8 9-11-8	JEAN ANNE GORBY STORCH JEFFREY L REEVES AND JODY L REEVES		877 921	216 370		
	260	10*16977 10*17565	H	9-11-8 9-11-8	JEREMY COCHENOUR JESSE ALLEN JACKSON AND ELIZABETH D JACKSON		921 921	102 327		
	262 263 264	10*17155 10*47051.223 10*47051.223		9-11-8 9-11-8	JESSE LEON JR AND TERESA GAIL EZELLE JO DEE K DAVIS		921 908	118 136		
	264 265 266	10*47051.223. 10*17552 10*16689	25 H H H	9-11-8 9-11-8 9-11-8	JOANNE WELCH JOHN BEVACQUA AND PATRICIA A BEVACQUA JOHN C FOUNDS		908 921	141		
	267	10*10089 10*47051.223. 10*15686		9-11-8 9-11-8 9-11-8	JOHN CLOUNDS JOHN CIAFFAGLIONE JOHN OMER BOLTZ		927 908 908	490 170 160		
	269 270	10*17275 10*16669	H	9-11-8 9-11-8	JOHN R REEVES AND MONA G REEVES JOHN S AND PATRICIA S DADO		908 921 908	160 373 269		
	271 272	10*47051.223. 10*17339	.32 H H	9-11-8 9-11-8	JOSEPH GORBY DAKAN JOSEPH W FOUNDS		908 921	175 76		
	273 274	10*47051.223 10*47051.223	.14 H	9-11-8 9-11-8	JOSHUA RINE AND REBECCA RINE JUSTIN RINE AND BECKY RINE		907 907	634 639		
	275 276 277	10*47051.223.	H	9-11-8 9-11-8	KAREN S GAST KATHRYN L & ROGER L TYRELL		908 921	150 519		
	277 278 279	10*17444 10*17440 10*47051.223.	H H 15 H	9-11-8 9-11-8 9-11-8	KELLY FOUNDS CAMPBELL KENDRA WAUSA		921 927	99 484		
	280 281	10*47051.223. 10*15987		9-11-8 9-11-8 9-11-8	LARRY D TAUNT AND NANCY L TAUNT LAURIE DRIGGERS MANDERSON LAURIE EZELL PERRY		908 908	14 165		
	282 283	10*16976 10*47051.223	н	9-11-8 9-11-8	LESTER G AND CONSTANCE B NICKOLSON UNDA DELBERT		921 921 908	355 343 32		
	284 285	10*17485 10*15478	H H	9-11-8 9-11-8	MARGIE ANN JACKSON ROBBINS GRAHAM MARION L'AND EMILY CAMPBELL		908 921 908	91 245		
	286	10*15879 10*16902	H	9-11-8 9-11-8	MARK E AND LESLEY A STORTS MARY BARCAW DUKE		921 921	501 105		
	288 289 290	10*17589 10*16414 10*16991	H	9-11-8 9-11-8	MARY CHRISTINE MCKENNA MARY EUZABETH DRIGGERS		921 908	332 208		
	290 291 292	10*16991 10*16058 10*17278	H	9-11-8 9-11-8 9-11-8	MARYELLEN FOUNDS AND LAUREN FOUNDS MATTIE RUTH JACKSON PRESCOTT MICHAEL LEZELLE		921 908	79 231		
	293 294	10*16808 10*16666	H	9-11-8 9-11-8 9-11-8	MICHAEL LORTIZ MICHAEL P PYLE		921 921 908	121 349 255		
	295 296	10*17554 10*16868	H H	9-11-8 9-11-8	MICHAEL T RANKIN MICHAEL W STORTS AND JESSICA M STORTS		908 921 921	255 361 504		
	297 298	10*17443 10*17377	H H	9-11-8 9-11-8	MICHELLE MORROW-BACK MILTON HOWARD EZELLE JR AND EUZABETH A EZELLE		921 921 921	337 123		
	299 300	10*47051.223. 10*17566	33 H H	9-11-8 9-11-8	NANCY CIAFFAGLIONE HOUSLEY NATHAN P & BARBARA T ERDOSSY		908 921	185		
	_									
	FILE	NO 8654	P5HM.	dwa	UNICORY A. STU				-	
JUNE 30	TILE		0 1-	7	ICENSED 1					
			20 _17		No. 677	STATE OF		EST	GINIA	MOHAS.
SED		,2	20		* STATE OF *	DI	VISI	ON OF		(SI NO
ATORS WELL NO.	H	EAVEN H	ILL 3-	5HM	ROAD	ENVIRONME OFFICE				1
47 -05	-	- 01	941	6	VIRGINA				0.10	an mana
STATE COUN			ERMI	T	NAL SUNNI					
OPERATOR THE	1.00				No. 677 STATE OF STATE AGE	DIANNA	STA	MPER		
ADDRESS 1320 SC	UTH	UNIVERS	SITY D	RIVE	DESIGNATED AG	ENT CT COR	POF	RATION	SYSTEM	
1020 80		H, TX 76		NIVE, S	ADDR	CHARLE				



	Н	Parcel 9-11-8	NELDA S JACKSON	921	Book/Page 330
10*17208	н	9-11-8	PATRICK S GALLAGHER AND JOYCE ANN FOUNDS	921 921	364 86
10*16742	н	9-11-8	PAULCWILSON	927	155 490 150
10*47051.223.17		9-11-8	RALPH E HUNTER JR AND CHARLOTTE HUNTER RALPH J WILSON	908	9 522
10*16448 10*16690	H	9-11-8 9-11-8	RALPH L AND JUANITA L CRIM RICARDO ORTIZ	908	584 352
	H	9-11-8 9-11-8	RICHARD I PYLE RICHARD THOMAS AND VICKI J MIMS	921 908	359 863
10*16297	н	9-11-8 9-11-8	ROBERT A LEADBETTER AND M REBECCA LEADBETTER	921 908	235
10*16545	н	9-11-8	ROBERT G & ELLEN FOUNDS	908 908	47 260
10*15424	н	9-11-8	ROBERT J RIGBY	908	82 241
10*47051.223.23	Н	9-11-8	RONALD S CRIM	908	224 79
10*47051.223.22	н	9-11-8	SALLYCOLE	908	233 74
10*17205	н	9-11-8	SANDRA JEAN WILSON	921	116 524
10*17442	Н	9-11-8	SHANE ALLEN AND MENDY JEAN ALLEN	921	229 134 516
10*16688	H	9-11-8 9-11-8	SHERRYL PYLE BAIR	927	481 203
	H	9-11-8 9-11-8	TERENCE J & NANCY J ANDERSON TERESA EZELLE RALYA AND DAVID L RALYA	306	213 487
the second of the second s	H	9-11-8 9-11-8	TERESA ORTIZ BIGGS TERRY LAND THELMA A POFF	921	147 472
	H	9-11-8 9-11-8	THOMAS G AND DIANE W BAYLESS THOMAS RANKIN	921 917	141 75
10*16863	H	9-11-8 9-11-8	TIMI J HOBBS TINA MOORE	908 921	277 334
10*47051.223.26		9-11-8 9-11-8	VIRGINIA I WHITMAN WENDY L SMARKEL	921 908	52B 69
10*16804	H	9-11-8 9-11-8	WILLIAM DALE BRASKETT WILLIAM N AND SHERRY D TAYLOR	921 921	96 510
10*15606	H 1	9-11-8 9-12-2	WILSON ANDREW JACKSON CHK-MAC LLC	908 798	253 150
10*16932	1	9-12-2	HAYMAKER PROPERTIES LP	905 902	12 447
10*47051.309.2	1	9-12-2	LEWIS M QUIGLEY AND MAXINE V QUIGLEY	905	8 217
10*17665	1	9-12-30	ANN M& CURTIS STEVENS	927	614 215
10*16672	1	9-12-30	ANNE RAND JOSEPH & MURPHY	910	573 215 399
		9-12-30	BARBARA J BEVERIDGE	904	389 606 625
10*16491 10*17619	1	9-12-30	BELA N WELLENREITER	921	467
	I I	9-12-30 9-12-30	BRENDA GIGERN BRENDA REED BULA FYOST	927	<u>30</u> 614
10*17726 10*47051.318.24	1	9-12-30 9-12-30	C FREEMAN MCCALL AND SUSAN M MCCALL CARLA MAE ALLEY	915	480
10*47051.318.46 10*16243		9-12-30 9-12-30	CAROL L BOBBY AND DONALD J BOBBY CATHERINE I AND ERNEST MSILVERIO	905 906	603 47
10*47051.318.43 10*16769	1	9-12-30 9-12-30	CHAD ERIC BENNETT AND MARY A BENNETT CHARLES C SEAMON	905 910	588 219
	1			904 906	500 7
10*17476	1	9-12-30	CHRISTINA NESTELL AND CHARLES E NESTELL III	904 927	531 207
10*16035	J	9-12-30	CLARISSA MALONE	905 906	612 23
10*47051.318.30	J	9-12-30	CYNTHIA TEACHNOR GRAHAM	904 905	618 553
10*17620	J.	9-12-30	DANIELE WILLIAMSON AND HEATHER R WILLIAMSON	927	19 204
		9-12-30	DANNY CARMICHAEL III	905	53 576 644
10*47051.318.48	1	9-12-30	DEBORAH SUE KYLE 231 EAST 24TH AVENUE	905	644 600 647
10*16435 10*16418	1	9-12-30	DENISE WILLIAMSON	926	647 622 641
10*16381 10*47051.318.15	J	9-12-30	DONNA BURNS	906	20 610
10*47051.318.10 10*47051.318.39	1	9-12-30 9-12-30	DONNA JUNE STRAIT DONNA K DUNN AND JAMES DUNN	904 905	600 444
10*47051.318.34 10*47051.318.21	J	9-12-30 9-12-30	DONNA SMITH WEEKLEY DORETTA RUSH	905 904	442 504
10*17705 10*47051.318.22	1	9-12-30	ELIZABETH STARC	927 904	200
10*47051.318.23 10*17893	1	9-12-30	ERIC D & AMANDA N PETRUCCI	904 924	512 545
10*47051.318.47	1	9-12-30	FRIEDA A REINBEAU AND RONALD REINBEAU	906 905	1 598
10*16375	J	9-12-30	GEORGE E HOLMES AND SUSAN HOLMES	905 905	580 635
10*47051.318.33	1	9-12-30	J RONALD FOX	927 905	36 565
10*47051.318.9	1	9-12-30	JANICE M MEDER	905	608 545
				306	59
			unin and a second		
NO. 8654P	5HM.c	dwg	STACONT A. SA		
20	17		St. Tromodo the		
			No. 677		EST VIRGINIA
			STATE OF		ION OF
EAVEN HILI	L 3-5	HM	E P To To To To To		OIL AND GAS
- 019	49		THE SSICK SURVIN		- And
PE	RMIT	-	WAL STUNIS		
				DIAMPIA OT	
and the second s			and a second	DIANNA STA	AMPER
PERATING, I			DESIGNATED AG		
UNIVERSIT H, TX 7610	TY DF	RIVE, S		ESS 5400 D BIG	
	10*17484 10*16798 10*16798 10*17208 10*17208 10*17208 10*17208 10*17208 10*17208 10*17208 10*1741 10*1744 10*17441 10*16448 10*16630 10*16630 10*16632 10*16633 10*16247 10*16243 10*16243 10*16243 10*16243 10*16243 10*16243 10*16138 10*16138 10*16138 10*16138 10*16688 10*1684 10*1684	10*1784 10*1778 H 10*1778 H 10*1778 H 10*1778 H 10*1672 H 10*1668 H 10*1668 H 10*1663 H 10*1653 H	10112484 H 9:11-8 10415788 H 9:11-8 1047051223.29 H 9:11-8 1047051223.29 H 9:11-8 1047051223.27 H 9:11-8 1047051223.17 H 9:11-8 1047051223.10 H 9:11-8 1047051223.10 H 9:11-8 1047051223.10 H 9:11-8 1047051223.21 H 9:11-8 1047051223.22 H 9:11-8	1991/2004 H 9:15-16 RELOAS JACKSON 1991/2005 H 9:15-16 RELOAS JACKSON 1991/2005 H 9:15-16 RATICICS ARKAND AND RUBBINA RAMID DIVICE ANN FOUNDIS 1991/2005 H 9:15-16 RATICICS ARKAND RUDBINA RAMID DIVICE ANN FOUNDIS 1991/2005 H 9:15-16 RADIE VANDER DIVICE ANN FOUNDIS 1991/2005 H 9:15-16 RADIE VANDER DIVICE ANN FOLD ANN FOR COMMENT 1991/2005 H 9:15-16 ROCK AND LIDERE AND COMMENT AND FOUNDIS 1991/2005 H 9:15-16 ROCK AND LIDERE AND RUBBING AND VICED IN MAS 1991/2005 H 9:15-16 ROCK AND LIDERE AND RUBBING AND VICED IN MAS 1991/2007 H 9:15-16 ROCK AND LIDERE AND RUBBING AND VICED IN MAS 1991/2007 H 9:15-16 ROCK AND LIDERE AND RUBBING RUBBING RUBBING AND RUBBING AND RUBBING RUBBING AND RUBBING RU	1979 19 1915 No. 1915 No. 1915 1975 19 1915 No. 1915 No. 1915 1975 19 1915 No. 1915 No. 1915 1975 19 1916 1916 No. 1915 1975 1915 1915 No. 1915 1915 1975 1915 1915 No. 1915 1915 1975 1915 No. 1915 No. 1915 1915 1975 1915 No.110 1916







								www.slssurveys.com
	No.	Lease Name or No.		Parcel	Oll & Gas Royalty Owner - Continued	Deed	Book/Page	
	501 502	10*17614 10*17528	M	9-14-18	DAVID DOBBS DEAN E GARRISON	923 923	489 535	
	503 504	10*17487 10*17711	M		DEBORAH R MOKOSH DEBRA A WENNEMAN AND KURT J WENNEMAN	924	166	
	505	10*16995	M	9-14-18	DIANE ELSIE RAMSEY	923 924	520	
	506 507	10*17579 10*17563	M	9-14-18 9-14-18	DON COFFIELD & GLENDA DOBBS DONALD L WOOD	923 923	525 523	
	508 509	10*16953 10*16582	M	9-14-18 9-14-18	DONALD T AND JEAN K HOGAN DORA BROCK BRAMMER	924 907	140 429	
	510	10*16445	M	9-14-18	DOUGLAS CAND GWENDLYN D LEWTON	925	123	
	511 512	10*16511 10*17766	M	9-14-18 9-14-18	DOUGLAS R BOWEN EDWARD S & NANCY A ROSENTHAL	906 923	475 495	
	513 514	10*16131 10*16835	M	9-14-18 9-14-18	ERICS DOBBS ERNEST CARL AUGUSTINE JR	902 924	68 188	
	515	10*16182	м	9-14-18	FIRST CHRISTIAN CHURCH OF MOUNDSVILLE BY ROGER FRANCIS AND ROBERT ALBER TRUSTEES	906	283	
	516	10*16017	M	9-14-18	FLOYD A MCFADDEN	906	260	
	517 518	10*15730 10*16442	M		FRANCES V CARPENTER FRED T AND JERRY L CHAMBERS	906 924	255 174	
	519 520	10*17448 10*16948	M	9-14-18 9-14-18	FREDERICK L HERVEY AND CATHY J HERVEY FREDERICK M LEWTON	924 924	162 136	
	521 522	10*17209 10*16441	M	9-14-18	GAYLE S SHANNON GEORGE FRANKUN AND NANCY ANN REED	924	168	
	523	10*17515	M	9-14-18	GLADYS E DOBBS	924 923	619 541	
	524 525	10*17769 10*17504	M	9-14-18 9-14-18	GLADYS FRAZIER KING GREGG ALAN MILLER AND BETH ANN MILLER	923 924	492	
	526 527	10*17675 10*16580	M	9-14-18 9-14-18	GREGORY D & CAROLYN J WIBLE HAROLD C MCFADDEN	923 907	507 480	
	528 529	10*17289 10*17879	M	9-14-18	HAROLD R HUNT JR AND ELIZABETH A HUNT HARRY R WRIGHT JR	924	170	
	530	10*16581	M	9-14-18 9-14-18	HELEN L SCHILUNG	924 907	588 489	
	531 532	10*17674 10*16540	M	9-14-18 9-14-18	HOWARD L & BETH E WOOD JAMES A WINTER AND CONNIE G WINTER	923 924	505 184	
	533 534	10*17676 10*47051.325.4	M	9-14-18	JAMES C & DEIDRE G DORIA JAMES H WHITE AND RITA FRANKS WHITE	923 906	513 230	
	535 536	10*17731 10*17671	M	9-14-18	JAMES J MCGHEE AND JEANNINE CHAMBERS MCGHEE	914	519	
	537	10*16882	M	9-14-18	JAMES L STOUT JAMES LEROY AND DARLENE DOBBS OWENS	923 924	484	
	538 539	10*16569 10*17503	M	9-14-18 9-14-18	JANICE C BALE JANICE L KUHN	907 924	425	
	540 541	10*16950 10*16532	M	9-14-18 9-14-18	JAY E AND CECILIA E LEWTON JEAN ANN MCFADDEN	924 906	134 459	
	542	10*16285	м	9-14-18	JOHN A SHUTZ AND CYNTHIA J SHUTZ	906	291	
	543 544	10*16483 10*16966	M	9-14-18 9-14-18	JOHN CAND BARBARA H WINTER JOHN GILLETTE AND BARBARA GILLETTE	924 913	178 377	
	545 546	10*17885 10*17582	M	9-14-18 9-14-18	JOHN RUSSELL BECKER JOHN THOMAS ERAZMUS AND JEAN R ERAZMUS	924 924	540 124	
	547 548	10*16030 10*47051.325.1	M	9-14-18	JOSEPH F CHMIELEWSKI AND SANDRA CHMIELEWSKI JUDITH A LEWANDOSKY AND ALAN E LEWANDOSKY	906	264 225	
	549	10*16993	M	9-14-18	JULIA HODVER	924	150	
	550 551	10*17517 10*16085	M	9-14-18 9-14-18	JULIO ENRIQUE & DEBRA K TORRES KATHARYN ANNETTE LILLY LAING AND FREDDIE JOE LAING	923 912	537 43	
	552 553	10*16086 10*16531	M		KATHARYN DAY ULLY KATHY DOBBS WELLS	906 906	272 472	
	554 555	10*17668 10*16537	M		KENNETH R DOBBS KIM D BOWEN AND MADONNA M BOWEN	923	503	
	556	10*15752	M	9-14-18	KIM O CHAMBERS AND DEBRA CHAMBERS	907 906	415 258	
	557 558	10*16180 10*17131	M		LARRY L CHAMBERS LAURA E TOTTEN AND LONNIE R TOTTEN	906 924	280 154	
	559 560	10*16726 10*16576	M		LESLY K WHITE UNDA A MINER AND MICHAEL W MINER	924 907	182 484	
	561	10*16992	M	9-14-18	LINDA CABRAHAM	924	148	
	562	10*17520 10*17559	M	9-14-18	LUCY P SULLIVAN MARVIN JERRY BLAKE AND LINDA D BLAKE	923 923	533 528	
	564	10*16087 10*17516	M	9-14-18 9-14-18	MARY PENELOPE ULLY MURPHY MARY V DOBBS	912 923	41 539	
	566 567	10*17505 10*47051.325.3	M	9-14-18	MICHAEL R & LEANNE DOBBS NICHOLAS D PAVLIK AND GLORIA K PAVLIK	924	116	
	568	10*16181	м	9-14-18	NORMA CHRISTINE WHIPP AND GERALD WAYNE BLACK	906 906	228 281	
	569 570	10*16144 10*17580	M		PATTIE 5 MADRID PAUL CRAIG CUNNINGHAM	906 923	278	
	571 572	10*17615 10*17581	M		PAULA JO WRIGHT PAULA WEIRES	923 923	482	
	573	10*47051.325.8	M	9-14-18	RICK PAVLIK	906	239	
	574 575	10*16570 10*17878	M	9-14-18	ROBERT D BOWEN AND MARCIA M R BOWEN ROBERT E & SARAH M ROUSH	907 924	420 590	
	576 577	10*17413 10*17129	M	9-14-18 9-14-18	ROBERT M CHAMBERS AND CHARLOTTE A CHAMBERS ROBERTA JANE PARKINSON	924 924	160	
	578 579	10*17700 10*17616	M	9-14-18 9-14-18	ROGER L& MARILYN L GARRISON RONALD & EUZABETH DOBBS	923	472	
	580	10*15477	M	9-14-18	RONALD A WYCINSKI	924 906	107 241	
	581	10*16680 10*16990	M	9-14-18	RONALD I AND JENNIFER CHAMBERS FICCA ROSEMARY H BEAVERS	924 924	186 152	
	583 584	10*17664 10*16952	M	9-14-18 9-14-18	RUDOLPH H PARSONS RUSSELL D HERVEY	923 924	511 132	
	585 586	10*47051.325.5 10*16733	M	9-14-18	SAMUELALAN MCCORD AND WINIFRED A MCKEE SARAH LBISHOP	906 924	232	
	587	10*47051.325.7	M	9-14-18	SHERON JONES	906	237	
	589	10*16533 10*17703	M	9-14-18 9-14-18	SHIRLEY ANN DOBBS SHIRLEY N COX	906 923	469 498	
	590 591	10*16949 10*17701	M		STEVEN R AND BRIANNE L UTT SUE ANN WORD	924 923	138 470	
	592 593	10*17702 10*16967	M	9-14-18	TAMMY BETH RAMSEY TARA JEANNE MINOR AND JENNIFER A KNAPP	925 914	500 612	
	594	10*16534	M	9-14-18	TERRY LEE LASAVAGE	906	443	
	595 596	10*17667 10*47051.325.6	M	9-14-18	THOMAS BRIAN WARRICK THOMAS O MCCORD	923 906	509 235	
	597 598	10*47051.325.2 10*17560	M	9-14-18 9-14-18	TIMMY LEE STOUT AND DOROTHY MARIE STOUT TREVOR HOOKS	906 924	222	
	599 600	10*17134 10*17617	M	9-14-18	UNITED CHRISTIAN MISSIONARY SOCIETY	924 924	144	
						324	1.10	
					UNITED DISCIPLES OF CHRIST CHURCH	-		
	FILE	NO. 8654P	5HM.	dwg	NG CONTRACTOR			CN N
DATE JUNE 30			17		E RY I WOMODO TAIL			1
DATEJUNE 30		, 20			No 677	OFIN	ESTA	CINIA NEST
REVISED		, 20	_		* No. 677 * STATE		ON OF	(GINIA 09/10/20
OPERATORS WELL NO.	ы	EAVEN HILI	3.6	HM	STATE OF SE ENVIRONI			TECTION
			- 0-0		I OFFIC		DIL AND	
WELL 47 - OS	- 1-	- 019	41	2	SSI OF OF			7
NO. STATE COUN	-	-	RMI	Г	MAL SHINK			
		1.4	son		- annum.			
WELL OPERATOR THOUS		EDATING	10		DIANN	A STA	AMPER	1
WELL OPERATOR TUG HI ADDRESS 1320 SC			VD		DESIGNATED AGENT CT CC			
		H, TX 7610		NIVE, S				ROAD
Lisso		1 11 1010	-		CHAR	2001	514, 000	20010



	602 603 604	10*17881 10*16490 10*17767 10*16965	M M M M M	9-14-18 9-14-18	OII & Gas Royalty Owner - Continued WAYLON L & ANGELA J MURPHEE WILLIAM H AND MERRY C COTTON WILLIAM & UNDA J MERRITT WILLIAM & WRIGHT AND CAROLINA WRIGHT	Deed 924 924 923 914	800k/Page 555 176 474 524
	605 606	10*17452 10*17436	N N	9-15-3 9-15-3	ALAN H & MARY K DEGARMO ANDREW M HOOVER AND DINAH R HOOVER	924 924	164 156
	607 608 609	10*16239 10*16443 10*16018	N N N	9-15-3 9-15-3 9-15-3	ANGELA L OLDFIELD AND KENNETH W OLDFIELD BARBARA BROWN CHAMBERS BARBARA MCFADDEN ALBRIGHT	906 924 906	287 621 262
	610 611	10*16018 10*16444 10*16535	NN	9-15-3 9-15-3	CATHERINE ELLEN CHAMBERS CHARLES E CARSON AND MARY KAY CARSON	906 924 906	262 623 420
	612 613	10*17396 10*16485	N N	9-15-3 9-15-3	CHRISTINE L KIDD DAVID ALAN WILKINSON AND PATRICIA LYNN WILKINSON	924 924	158 180
	614 615	10*17487 10*16995	NN	9-15-3 9-15-3	DEBORAH R MOKOSH DIANE ELSIE RAMSEY	924 924	166 146
	616 617 618	10*17563 10*16953 10*16582	N N N	9-15-3 9-15-3 9-15-3	DONALD L WOOD DONALD T AND JEAN K HOGAN	923 924	523 140
	618 619 620	10*16582 10*16511	NN	9-15-3 9-15-3 9-15-3	DORA BROCK BRAMMER DOUGLAS C AND GWENDLYN D LEWTON DOUGLAS R BOWEN	907 925 906	429 123
	621	10*16835	N	9-15-3	ERNEST CARL AUGUSTINE JR FIRST CHRISTIAN CHURCH OF MOUNDSVILLE BY ROGER FRANCIS AND	924 DROBERT ALBERT	475
	622 623	10*16182 10*16017	N N	9-15-3 9-15-3	TRUSTEES FLOYD A MCFADDEN	906	283 260
	624 625	10*16442 10*17448	NN	9-15-3 9-15-3	FRED T AND JERRY L CHAMBERS FREDERICK L HERVEY AND CATHY J HERVEY	924 924	174 162
	626 627 628	10*16948 10*17209 10*16441	N N N	9-15-3 9-15-3 9-15-3	FREDERICK M LEWTON GAYLE S SHANNON GEORGE FRANKLIN AND NANCY ANN REED	924 924 924	136 168 619
	629 630	10*17675 10*16580	N	9-15-3	GREGORY D & CAROLYN J WIBLE HAROLD C MCFADDEN	923 907	507 480
	631 632	10*17289 10*16581	N N	9-15-3 9-15-3	HAROLD R HUNT JR AND EUZABETH A HUNT HELEN L SCHILLING	924 907	170 489
	633 634	10*17674 10*16540	N N	9-15-3 9-15-3	HOWARD L & BETH E WOOD JAMES A WINTER AND CONNIE G WINTER	923 924	505 184
	636	10*47051.325.4 10*17731	N	9-15-3 9-15-3	JAMES H WHITE AND RITA FRANKS WHITE JAMES J MCGHEE AND JEANNINE CHAMBERS MCGHEE	906 914	230 519
	637 638	10*16569 10*16950	N	9-15-3 9-15-3	JANICE C BALE JAYE AND CECILIA E LEWTON	907 924	425
	639 640 641	10*16532 10*16285 10*16483	N N N	9-15-3 9-15-3 9-15-3	JEAN ANN MCFADDEN JOHN A SHUTZ AND CYNTHIA J SHUTZ JOHN C AND BARBARA H WINTER	906 906 924	459 291 178
	642 643	10*47051.325.1 10*16993	N	9-15-3 9-15-3	JUDITH A LEWANDOSKY AND ALAN E LEWANDOSKY JULIA HOOVER	924 906 924	178 225 150
	644 645	10*16537 10*15752	N N	9-15-3 9-15-3	KIM D BOWEN AND MADONNA M BOWEN KIM O CHAMBERS AND DEBRA CHAMBERS	907 906	415 258
	646 647	10*16180 10*17131	N N	9-15-3 9-15-3	LARRY L CHAMBERS LAURA E TOTTEN AND LONNIE R TOTTEN	906 924	280 154
	648 649	10*16726 10*16576	NN	9-15-3 9-15-3	LESLY K WHITE LINDA A MINER AND MICHAEL W MINER	924 907	182 484
	650 651 652	10*16992 10*47051.325.3 10*16181	N N N	9-15-3 9-15-3 9-15-3	UNDA CABRAHAM NICHOLAS D PAVLIK AND GLORIA K PAVLIK NORMA CHRISTINE WHIPP AND GERALD WAYNE BLACK	924 906	148 228 281
	653	10*16181 10*16144 10*47051.325.8	N N	9-15-3 9-15-3 9-15-3	PATTIE 5 MADRID RICK PAVLIK	906 906 906	281 278 239
	655 656	10*16570 10*17413	N N	9-15-3 9-15-3	ROBERT D BOWEN AND MARCIA M R BOWEN ROBERT M CHAMBERS AND CHARLOTTE A CHAMBERS	907	420
	657 658	10*17129 10*16680	N N	9-15-3 9-15-3	ROBERTA JANE PARKINSON RONALD J AND JENNIFER CHAMBERS FICCA	924 924	142 186
	659 660	10*16990 10*16952	N	9-15-3 9-15-3	ROSEMARY H BEAVERS RUSSELL D HERVEY	924 924	152 132
	662	10*47051.325.5 10*16733 10*47051.325.7	N N N	9-15-3 9-15-3 9-15-3	SAMUEL ALAN MCCORD AND WINIFRED A MCKEE SARAH L BISHOP SHERON JONES	906 924	232 172
	664	10*15949 10*17701	N	9-15-3	STEVEN R AND BRIANNE L UTT SUE ANN WORD	906 924 923	237 138 470
	666 667	10*17702 10*16534	N N	9-15-3 9-15-3	TAMMY BETH RAMSEY TERRY LEE LASAVAGE	925	500 443
	669	10*47051.325.6 10*17134	N N	9-15-3 9-15-3	THOMAS O MCCORD UNITED CHRISTIAN MISSIONARY SOCIETY	906 924	235 144
	570 571	10*17617 10*16490	N	9-15-3 9-15-3	UNITED DISCIPLES OF CHRIST CHURCH WILLIAM H AND MERRY C COTTON	924 924	129 176
JUNE 30	FILE N	, 20	5HM.d	wg	CARCORY A. SAL	STATE OF W	EST VIRGINIA
tors well NO.	HE.	, 20 , 20 AVEN HILI PE	5HM.d 	wg	No. 677 STATE OF STATE OF STONAL SUB-	STATE OF W DIVIS INVIRONMENT OFFICE OF DIANNA ST, T CT CORPOI	ION OF AL PROTECTION OIL AND GAS

WW-6A1 (5/13)

INFORMATION SUPPLIED UNDER WEST VIRGINIA CODE Chapter 22, Article 6A, Section 5(a)(5) IN LIEU OF FILING LEASE(S) AND OTHER CONTINUING CONTRACT(S)

Operator's Well No. Heaven Hill 3-5HM

Under the oath required to make the verification on page 1 of this Notice and Application, I depose and say that I am the person who signed the Notice and Application for the Applicant, and that –

- (1) the tract of land is the same tract described in this Application, partly or wholly depicted in the accompanying plat, and described in the Construction and Reclamation Plan;
- (2) the parties and recordation data (if recorded) for lease(s) or other continuing contract(s) by which the Applicant claims the right to extract, produce or market the oil or gas are as follows:

Number	Grantor, Lessor, etc.	Grantee, Lessee, etc.	Royalty	Book/Page
--------	-----------------------	-----------------------	---------	-----------

*See attached sheets

Acknowledgement of Possible Permitting/Approval In Addition to the Office of Oil and Gas

The permit applicant for the proposed well work addressed in this application hereby acknowledges the possibility of the need for permits and/or approvals from local, state, or federal entities in addition to the DEP, Office of Oil and Gas, including but not limited to the following:

- WV Division of Water and Waste Management
- WV Division of Natural Resources WV Division of Highways
- U.S. Army Corps of Engineers
- U.S. Fish and Wildlife Service
- County Floodplain Coordinator

The applicant further acknowledges that any Office of Oil and Gas permit in no way overrides, replaces, or nullifies the need for other permits/approvals that may be necessary and further affirms that all needed permits/approvals should be acquired from the appropriate authority before the affected activity is initiated.

Well Operator:	Tug Hill Operating, LLC
By:	Amy L. Miller
its:	Permit Specialist - Appalachia Region

OFFICE OF OIL AND GAS JUL 07 2017

Page 1 of <u>13</u>

09/15/2017

Lease Name or No	Tag	Parcel	Grantor, Lessor, etc.	Grantee, Lessee, etc.	Royalty	Deed Book/Page	Assignment	Assignment	Assignment
10*15557	A	9-7-30	RICKY L WHITLATCH ET AL	CHEVRON USA INC	1/8+	780 226	N/A	N/A	Chevron to Tug Hill: 36/148
10*15557	в	9-7-21	RICKY L WHITLATCH ET AL	CHEVRON USA INC	1/8+	780 226	N/A	N/A	Chevron to Tug Hill: 36/148
10*15655	с	9-7-22	ANNA EMERSON A/K/A ANNIE ASTON	CHEVRON U.S.A. INC.	1/8+	864 603	N/A	N/A	Chevron to Tug Hill: 36/148
10°15666	с	9-7-22	BRENDA J WHETZEL	CHEVRON USA INC	1/8+	863 635	N/A	N/A	Chevron to Tug Hill: 36/148
10*15679	с	9-7-22	CARA BONAR FREESE AND GEORGE H FREESE	TH EXPLORATION LLC	1/8+	905 481	N/A	N/A	N/A
10°15748	с	9-7-22	CAROLYN LEE FUREY AND MARTIN J FUREY	TH EXPLORATION LLC	1/8+	905 495	N/A	N/A	N/A
10*15618	с	9-7-22	CHARLES A RINE	CHEVRON U.S.A. INC.	1/8+	835 22	N/A	N/A	Chevron to Tug Hill: 36/148
10*16389	с	9-7-22	CHARLES BERRY	TH EXPLORATION LLC	1/8+	905 508	N/A	N/A	N/A
10*16287	с	9 -7-22	CHARLINE M ENGLE AND KEVIN E ENGLE	TH EXPLORATION LLC	1/8+	905 534	N/A		N/A
10*16585	с	9-7-22	DALE BRIAN GOODMAN	TH EXPLORATION LLC	1/8+	909 506	N/A	N/A \$5	N/A
10*47051.295.5	с	9-7-22	DALE R MOORE	TH EXPLORATION LLC	1/8+	904 635	N/A	N/A	N/A
10*16179	с	9-7-22	DANA BERRY COPELAND	TH EXPLORATION LLC	1/8+	905 532	N/A		N/A
10*15629	с	9-7-22	DANIEL L RINE	CHEVRON U.S.A. INC.	1/8+	860 86	N/A		Chevron to Tug Hill: 36/148
10°17296	с	9-7-22	DANIEL W HEINZEROTH AND KATHLEEN E HEINZEROTH	TH EXPLORATION LLC	1/8+	914 528	N/A		N/A
10*16384	с	9-7-22	DANIELLE BONAR OSTER AND LOUIS MICHAEL OSTER	TH EXPLORATION LLC	1/8+	905 501	N/A	N/A	N/A
10°16049	с	9-7-22	DANNY SHAWN KERNS AND AMY LYNN KERNS	TH EXPLORATION LLC	1/8+	905 518	N/A	N/A (O	N/A
10*15614	с	9-7-22	DAVID F RINE	CHEVRON U.S.A. INC.	1/8+	837 130	N/A	N/A 😋	Chevron to Tug Hill: 36/148
10*15631	с	9-7-22	DAVID HEINZEROTH	CHEVRON U.S.A. INC.	1/8+	836 219	N/A	N/A (J	Chevron to Tug Hill: 36/148
10°47051.295.10	с	9-7-22	DEENA J PALOMO	TH EXPLORATION LLC	1/8+	905 470	N/A	N/A	N/A
10°15639	с	9-7-22	DELLA M BURKEY A/K/A MAXINE ASTON	CHEVRON U.S.A. INC.	1/8+	848 435	N/A		Chevron to Tug Hill: 36/148
10*15749	с	9-7-22	DIANA SMITH KNIGHT	TH EXPLORATION LLC	1/8+	905 497	N/A		N/A
10°15673	с	9-7-22	DIANE B ASTON	CHEVRON U.S.A. INC.	1/8+	864 595	N/A		Chevron to Tug Hill: 36/148
10*15637	с	9-7-22	DONALD ASTON	CHEVRON U.S.A. INC.	1/8+	848 274	N/A	N/A ₫	Chevron to Tug Hill: 36/148
10*16295	с	9-7-22	DONALD H SNYDER JR AND KAREN S SNYDER	TH EXPLORATION LLC	1/8+	903 183	N/A	N/A	N/A
10*15489	с	9-7-22	DONALD T SNODGRASS AND LILA F SNODGRASS	TH EXPLORATION LLC	1/8+	915 189	N/A	N/A	N/A
10°15729	с	9-7-22	DONNA KAY ALLEN AND ROGER ALLEN	TH EXPLORATION LLC	1/8+	905 493	N/A	N/A H-1	N/A
10°16423	с	9-7-22	GAIL L. VAUGHN & LARRY L. VAUGHN	TH EXPLORATION LLC	1/8+	905 536	N/A	N/A C)	N/A
10°15660	с	9 -7-22	DOUGLAS PAUL HENCEROTH BY HIS AIF	CHEVRON U.S.A. INC.	1/8+	871 193	N/A	N/A	Chevron to Tug Hill: 36/148
10*47051.295.12	с	9-7-22	EARL D WELLMAN	TH EXPLORATION LLC	1/8+	905 432	N/A		N/A
10*16588	С	9-7-22	EDWIN M KNABENSHUE ADMINISTRATOR OF THE ESTATE OF SARAH J KNABENSHUE, DECEASED	TH EXPLORATION LLC	1/8+	907 408	N/A	N/A CO	N/A
10*15635	с	9-7-22	ELLEN L BETTINAZZI	CHEVRON U.S.A. INC.	1/8+	847 496	N/A	N/A -	Chevron to Tug Hill: 36/148
10*15653	с	9-7-22	EMILY M HENCEROTH	CHEVRON U.S.A. INC.	1/8+	862 574	N/A		Chevron to Tug Hill: 36/148
10*15640	с	9 -7-22	EMMA JANE DAVIS A/K/A EMA ASTON	CHEVRON U.S.A. INC.	1/8+	848 271	N/A	N/A ()	Chevron to Tug Hill: 36/148
10°15654	с	9-7-22	GEORGE E HENNIGER	CHEVRON U.S.A. INC.	1/8+	863 612	N/A	N/A F-I	Chevron to Tug Hill: 36/148
10*15617	с	9 -7-22	GLADYS M RINE	CHEVRON U.S.A. INC.	1/8+	836 329	N/A	N/A Le	Chevron to Tug Hill: 36/148
10*15620	С	9-7-22	GLADYS RUCKMAN	CHEVRON U.S.A. INC.	1/8+	840 319	N/A		Chevron to Tug Hill: 36/148
10*15658	C	9-7-22	GLEN MATTHEW LAUGHTON	CHEVRON USA INC	1/8+	873 324	N/A	10/A	Chevron to Tug Hill: 36/148
10*16571	c	9-7-22	GRACE LAURA BONAR	TH EXPLORATION LLC	1/8+	907 411	N/A	N/A	N/A
10*47051.295.3	с	9-7-22	HAZEL ARIZONA MOORE REYNOLDS	TH EXPLORATION LLC	1/8+	904 632	N/A	N/A	N/A
10*15492	c	9-7-22	HEATHER WHORTON STILLION AND CHRISTOPHER STILLION	TH EXPLORATION LLC	1/8+	905 473 847 138	N/A	N/A	N/A Chause to Tue USP 25/149
10*15641	c	9-7-22	HENRY W ASTON	CHEVRON U.S.A. INC. TH EXPLORATION LLC	1/8+ 1/8+	847 138 927 454	N/A N/A	N/A N/A	Chevron to Tug Hill: 36/148 N/A
10*16844	c	9-7-22	HOLLY A LONGFELLOW	TH EXPLORATION LLC	1/8+	927 454 912 37	N/A N/A	N/A N/A	N/A N/A
10*16719	c	9-7-22	HOWARD T CONNER AND NANETTE CONNER	CHEVRON U.S.A. INC.	1/8+	886 136	N/A	N/A	Chevron to Tug Hill: 36/148
10*15652	c	9-7-22	ISAAC R ASTON A/K/A IKE ASTON	TH EXPLORATION LLC	1/8+	904 465	N/A	N/A	N/A
10*47051.295.9	c	9-7-22	JAMES E HIMELRICK JR AND KAREN HIMELRICK	CHEVRON U.S.A. INC.	1/8+	847 567	N/A	N/A	Chevron to Tug Hill: 36/148
10*15634	c c	9-7-22 9-7-22	JAMES W DAYTON JANE L HELFER	CHEVRON U.S.A. INC.	1/8+	836 342	N/A	N/A	Chevron to Tug Hill: 36/148
10*15630	c	9-7-22	JANE L'HELFER	CHEVRON U.S.A. INC.	1/8+	840 351	N/A	N/A	Chevron to Tug Hill: 36/148
10*15622 10*47051.295.7	c	9-7-22 9-7-22	JEANNE V MELCHIORI	TH EXPLORATION LLC	1/8+	904 462	N/A	N/A	N/A
10*47031.295.7 10*15628	c	9-7-22	JENNIFER SEAVER	CHEVRON U.S.A. INC.	1/8+	853 272	N/A	N/A	Chevron to Tug Hill: 36/148
10*15689	c	9-7-22	JOHN LEROY BAKER AND CYNTHIA A BAKER	TH EXPLORATION LLC	1/8+	905 491	N/A	N/A	N/A
10*15636	c	9-7-22	JOSEPH ASTON JR BY HIS ATTORNEY-IN-FACT MELVIN J. ASTON	CHEVRON U.S.A. INC.	1/8+	848 280	N/A	N/A	Chevron to Tug Hill: 36/148
10*16177	c	9-7-22 9-7-22	JOSEPHINE BROWN	TH EXPLORATION LLC	1/8+	905 530	N/A	N/A	N/A
10*15688	c	9-7-22 9-7-22	JOSEF TINE BROWN	TH EXPLORATION LLC	1/8+	905 487	N/A	N/A	N/A
10*15646	c	9-7-22	JUDITH A CIRONE	CHEVRON USA INC	1/8+	848 428	N/A	N/A	Chevron to Tug Hill: 36/148
10*15645	c	9-7-22	KAREN K OLDFIELD	CHEVRON U.S.A. INC.	1/8+	854 111	N/A	N/A	Chevron to Tug Hill: 36/148
10*15621	c	9-7-22	KATHERINE A STALNAKER	CHEVRON U.S.A. INC.	1/8+	840 325	N/A	N/A	Chevron to Tug Hill: 36/148
10*17370	c	9-7-22	KELLY JUNE GOODMAN	TH EXPLORATION LLC	1/8+	927 470	N/A	N/A	N/A
10*15642	c	9-7-22 9-7-22	KENNETH L DAYTON	CHEVRON U.S.A. INC.	1/8+	852 366	N/A	N/A	Chevron to Tug Hill: 36/148
10*15647	c	9-7-22	KENNETH WENDELL OLDFIELD	CHEVRON U.S.A. INC.	1/8+	861 589	N/A	N/A	Chevron to Tug Hill: 36/148
10*15662	č	9-7-22	LARRY LEE CONKLE	CHEVRON U.S.A. INC.	1/8+	863 354	N/A	N/A	Chevron to Tug Hill: 36/148
	-								• • • • • • • •

WW-6A1 Supplement

Operator's Well No. <u>Heaven Hill 3 - 5HM</u>

WW-6A1 Supplement

047-051-01948

Operator's Well No. <u>Heaven Hill 3 - 5HM</u>

Lease Name or No 10*15625	Tag C	Parcel 9-7-22	Grantor, Lessor, etc. LAWRENCE W STIRLING	Grantee, Lessee, etc. CHEVRON U.S.A. INC.	Royalty 1/8+	Deed Book/Page 852 384	Assignment N/A	Assignment N/A	Assignment Chevron to Tug Hili: 36/148
10° 13025 10° 47051.295.4	c	9-7-22	LLOYD D MOORE	TH EXPLORATION LLC	1/8+	904 459	N/A	N/A	N/A
10*16501	č	9-7-22	LLOYD DOYLE MOORE AND GWENDOLYN K MOORE	TH EXPLORATION LLC	1/8+	907 392	N/A	N/A	N/A
10*16513	č	9-7-22	LOWELL D AND JANICE L KNIGHT	TH EXPLORATION LLC	1/8+	927 458	N/A	N/A	N/A
10*15632	č	9-7-22	MARIAN D JONES	CHEVRON U.S.A. INC.	1/8+	835 38	N/A	N/A	Chevron to Tug Hill: 36/148
10*16553	с	9-7-22	MARK EDWARD AND KARRIE A GOODMAN	TH EXPLORATION LLC	1/8+	909 81	N/A	N/A	N/A
10*16029	с	9-7-22	MARTHA ASHWORTH KNIGHT	TH EXPLORATION LLC	1/8+	905 505	N/A	N/A	N/A
10*15648	с	9-7-22	MARTHA CRAWFORD	CHEVRON U.S.A. INC.	1/8+	863 542	N/A	N/A	Chevron to Tug Hill: 36/148
10*16896	с	9-7-22	MARTHA J BLACK	TH EXPLORATION LLC	1/8+	927 450	N/A	N/A	N/A
10°15650	с	9-7-22	MARY GLADYS KUHN BY ATTORNEY IN FACT CONNIE LYONS	CHEVRON USA INC	1/8+	860 89	N/A	N/A	Chevron to Tug Hill: 36/148
10*47051.295.6	с	9-7-22	MARY I BURKHART	TH EXPLORATION LLC	1/8+	904 638	N/A	N/A	N/A
10*15649	с	9-7-22	MARY JANE DANIEL	CHEVRON U.S.A. INC.	1/8+	858 28	N/A	N/A	Chevron to Tug Hill: 36/148
10°16589	с	9-7-22	MARY L WHITTINGTON	TH EXPLORATION LLC	1/8+	907 400	N/A	N/A	N/A
10°15728	с	9-7-22	MARY LOU KITTELBERGER AND FREDERICK W KITTELBERGER	TH EXPLORATION LLC	1/8+	905 483	N/A	N/A r	N/A
10°15657	c	9-7-22	MARY MARGARET ASTON	CHEVRON U.S.A. INC.	1/8+ 1/8+	868 283 927 462	N/A N/A		Chevron to Tug Hill: 36/148
10*16440	c	9-7-22	MELANIE C WILKINS AND ROBERT WILKINS	TH EXPLORATION LLC CHEVRON USA INC	1/8+	927 462 834 456	•		N/A
10*15609	c	9-7-22	MICHELLE R WILHELM	TH EXPLORATION LLC	1/8+	927 468	N/A N/A	176	Chevron to Tug Hill: 36/148
10*17365	c	9-7-22	MYSTI JOANNE GOODMAN	CHEVRON U.S.A. INC.	1/8+	927 468 848 363	N/A N/A	N/A F	N/A Chausan to Tue UIII, 20/440
10*15643	c	9-7-22	NORMAN G JOHNSON	CHEVRON U.S.A. INC.	1/8+	867 100	N/A	N/A V	Chevron to Tug Hill: 36/148 Chevron to Tug Hill: 36/148
10*15656	с с	9-7-22 9-7-22	PATTY L MYERS PAUL BONAR KNIGHT AND SUZANNE L HOPKINS-KNIGHT	TH EXPLORATION LLC	1/8+	927 460	N/A		N/A
10*16558	c	9-7-22	PAUL J ASTON A/K/A JACK ASTON	CHEVRON U.S.A. INC.	1/8+	848 277	N/A		Chevron to Tug Hill: 36/148
10*15638 10*15615	c	9-7-22	PAUL MAYNE RINE	CHEVRON USA INC	1/8+	837 133	N/A		Chevron to Tug Hill: 36/148
10°15615 10°15627	c	9-7-22	PAULA R SEAVER	CHEVRON U.S.A. INC.	1/8+	853 483	N/A		Chevron to Tug Hill: 36/148
10*15616	c	9-7-22	PHILLIP C RINE	CHEVRON U.S.A. INC.	1/8+	836 332	N/A		Chevron to Tug Hill: 36/148
10*16123	c	9-7-22	PHYLUS R GATTO	TH EXPLORATION LLC	1/8+	905 520	N/A	N/A 400 N/A 400	N/A
10*47051.295.11	c	9-7-22	REGINA D FIGUEROA AND DAVID FIGUEROA	TH EXPLORATION LLC	1/8+	905 435	N/A		N/A
10*16426	c	9-7-22	RENE J RUTAN	TH EXPLORATION, LLC	1/8+	905 538	N/A		N/A
10*15486	č	9-7-22	RICHARD NEAL NORRIS AND CAROL NORRIS	TH EXPLORATION LLC	1/8+	905 430	N/A	N/A ◄≍	N/A
10*15626	č	9-7-22	ROBERT J SEAVER	CHEVRON U.S.A. INC.	1/8+	854 77	N/A		Chevron to Tug Hill: 36/148
10*15611	c	9-7-22	ROBERT S ZEHNDER	CHEVRON U.S.A. INC.	1/8+	834 437	N/A		Chevron to Tug Hill: 36/148
10*16114	č	9-7-22	ROBERT SANDFORD BLACK AND JOAN BLACK	TH EXPLORATION LLC	1/8+	905 510	N/A		N/A
10*15690	č	9-7-22	ROBERT WHORTON AND LINDSAY WHORTON	TH EXPLORATION LLC	1/8+	905 489	N/A		N/A
10*15680	c	9-7-22	ROBERTA JANE CLAYTON	TH EXPLORATION LLC	1/8+	905 485	N/A	N/A	N/A
10°16019	с	9 -7-22	ROGER E GALLAGHER AND CONIE M GALLAGHER	TH EXPLORATION LLC	1/8+	905 503	N/A	N/A VII N/A VII N/A VII	N/A
10*15633	с	9-7-22	ROGER W GATTS	CHEVRON U.S.A. INC.	1/8+	835 35	N/A	N/A	Chevron to Tug Hill: 36/148
10*15624	с	9-7-22	RONALD A ZEHNDER	CHEVRON U.S.A. INC.	1/8+	847 213	N/A	N/A 45	Chevron to Tug Hill: 36/148
10°15644	с	9-7-22	RONALD BEN LAUGHTON	CHEVRON U.S.A. INC.	1/8+	852 360	N/A	N/A	Chevron to Tug Hill: 36/148
10*15663	с	9-7-22	ROY A CONKLE SR	CHEVRON USA INC	1/8+	863 311	N/A	N/A	Chevron to Tug Hill: 36/148
10*15610	с	9-7-22	SARAH STEVENS	CHEVRON U.S.A. INC.	1/8+	834 432	N/A	N/A	Chevron to Tug Hill: 36/148
10*15619	с	9-7-22	SHARON M REYNOLDS	CHEVRON U.S.A. INC.	1/8+	840 322	N/A	N/A	Chevron to Tug Hill: 36/148
10*15623	с	9-7-22	SUSAN JANE WHEELER	CHEVRON U.S.A. INC.	1/8+	847 473	N/A	N/A	Chevron to Tug Hill: 36/148
10*17497	с	9-7-22	SUZANNA DOOLING AND MICHAEL DOOLING	TH EXPLORATION LLC	1/8+	927 464	N/A	N/A	N/A
10°47051.295.13	с	9-7-22	THE DOLLYE F WOOD REVOCABLE TRUST BY NICHOLAS CHARLES WOOD AS TRUSTEE	TH EXPLORATION LLC	1/8+	904 641	N/A	N/A	N/A
10°15664	с	9-7-22	THERESA ANNE HUGHES	CHEVRON USA INC	1/8+	863 343	N/A	N/A	Chevron to Tug Hill: 36/148
10°15651	с	9-7-22	THOMAS G ASTON	CHEVRON U.S.A. INC.	1/8+	860 83 836 290	N/A	N/A	Chevron to Tug Hill: 36/148
10*15613	с	9-7-22	THOMAS L STEVENS	CHEVRON U.S.A. INC.	1/8+		N/A	N/A	Chevron to Tug Hill: 36/148
10*16845	c	9-7-22	TRACY LAND KEITH W BARNBY	TH EXPLORATION LLC CHEVRON U.S.A. INC.	1/8+ 1/8+	927 452 837 361	N/A	N/A	N/A
10*15612	c	9-7-22	VERA SHIRLENE & ARTHUR WORKMAN		1/8+	927 456	N/A N/A	N/A	Chevron to Tug Hill: 36/148
10*16546	c	9-7-22	WALTER C AND CHERYL A RINE	TH EXPLORATION LLC TH EXPLORATION LLC	1/8+	905 475	N/A	N/A N/A	N/A
10*15487	c	9-7-22		CHEVRON U.S.A. INC.	1/8+	871 190	N/A	N/A N/A	N/A Chausan ta Tua Hilli 26/148
10*15659	c	9-7-22	WILLIAM E DAYTON BY HIS AIF	TH EXPLORATION LLC	1/8+	905 499	N/A	N/A	Chevron to Tug Hill: 36/148 N/A
10*15747	c c	9-7-22 9-7-22	WILLIAM H BAKER WILLIAM L GALLAGHER	TH EXPLORATION LLC	1/8+	905 512	N/A	N/A	N/A N/A
10*16050	c	9-7-22	WILLIAM L GALLAGHER	TH EXPLORATION LLC	1/8+	927 466	N/A	N/A	N/A N/A
10*17584	D	9-7-22	BEVERLY J HOPSON	TH EXPLORATION LLC	1/8+	913 581	N/A	N/A	N/A N/A
10*47051.256.22 10*47051.256.1	D	9-7-23	BRENDA J WHETZEL	TH EXPLORATION LLC	1/8+	881 145	N/A	N/A	N/A N/A
10°47051.256.1 10°15746	D	9-7-23	BRUCE D SCHURR	TH EXPLORATION LLC	1/8+	921 478	N/A	N/A	N/A N/A
10*16247	D	9-7-23	CAROL RIGGLE PARSLEY AND JAMES DENNIS PARSLEY	TH EXPLORATION LLC	1/8+	925 327	N/A	N/A	N/A
10*47051.256.24	D	9-7-23	CATHERINE BONAR PETTIT BILLIE	TH EXPLORATION LLC	1/8+	904 628	N/A	N/A	N/A
10*47051.256.16	D	9-7-23	CHARLOTTE B HUMMELL	TH EXPLORATION LLC	1/8+	905 45	N/A	N/A	N/A
10 47 00 1120 0.10	-	10				-		·	

Lease Hume of Ho		10.00			noyany	Deeu Dook/Fage	Assentent	reagnment	Assignment
10*47051.256.15	D	9-7-23	CHARLOTTE J BONAR YOHO	TH EXPLORATION LLC	1/8+	904 455	N/A	N/A	N/A
10*17506	D	9-7-23	CHASKIA F HARRIS AND JAMES M HARRIS	TH EXPLORATION LLC	1/8+	919 239	N/A	N/A	N/A
10*17507	D	9 -7-23	DEZRAY METCALF	TH EXPLORATION LLC	1/8+	919 235	N/A	N/A	N/A
10*17508	D	9-7-23	DILLION PITSENBARGER	TH EXPLORATION, LLC	1/8+	919 241	N/A	N/A	N/A
10°17415	D	9-7-23	DILLON PITSENBARGER	TH EXPLORATION LLC	1/8+	919 241	N/A	N/A 5	N/A
10*16115	D	9-7-23	EARL W HARRIS	TH EXPLORATION LLC	1/8+	925 329	N/A	N/A N/A	N/A
10*47051.256.10	D	9-7-23	GRACE LAURA BONAR	TH EXPLORATION LLC	1/8+	905 35	N/A	N/A P	N/A
10*47051.256.14	D	9-7-23	HUGH R BUZZARD	TH EXPLORATION LLC	1/8+	905 43	N/A	N/A CO	N/A
10*47051.256.21	D	9-7-23	JACK L MASON AND JEAN M MASON	TH EXPLORATION LLC	1/8+	904 626	N/A	N/A	N/A
10°47051.256.20	D	9-7-23	JEFFREY THOMAS PYLES AND TERESA A PYLES	TH EXPLORATION LLC	1/8+	907 209	N/A	N/A	N/A
10°47051.256.11	D	9-7-23	JOHN L MASON	TH EXPLORATION LLC	1/8+	905 37	N/A	N/A	N/A
10*47051.256.18	D	9-7-23	JOHN WILLIAM BONAR AND SHIRLEY BONAR	TH EXPLORATION LLC	1/8+	913 522	N/A	N/A 4	N/A
10*47051.256.7	D	9-7-23	MARILYN SUE BUMER	TH EXPLORATION LLC	1/8+	905 29	N/A		N/A
10*47051.256.17	D	9-7-23	MAXINE G JOHNSON	TH EXPLORATION LLC	1/8+	904 457	N/A	N/A N/A	N/A
10*47051.256.19	D	9-7-23	MICHAEL DAVID PYLES AND CYNTHIA A PYLES	TH EXPLORATION LLC	1/8+	907 207	N/A	N/A	N/A
10*47051.256.8	D	9-7-23	PAMELA ANN MASON	TH EXPLORATION LLC	1/8+	905 31	N/A	N/A U	N/A
10*47051.256.23	D	9-7-23	ROBERT L BONAR	TH EXPLORATION LLC	1/8+	913 556	N/A	N/A AA	N/A
10*47051.256.12		9-7-23					•	171	
	D		STEVEN A BOHRER	TH EXPLORATION LLC	1/8+	905 39	N/A		N/A
10*16021		9-7-23	TOMMY BONAR AND TANYA S BONAR	TH EXPLORATION LLC	1/8+	925 325	N/A	-	N/A
10*47051.256.9	D	9-7-23	WANDA MASON SUNSHINE	TH EXPLORATION LLC	1/8+	905 33	N/A	N/A (5	N/A
10*47051.256.13	D	9-7-23	WILLIAM W CRAIG AND GLENDA L CRAIG	TH EXPLORATION LLC	1/8+	905 41	N/A	N/A	N/A
10*15662	E	9 -7-24	LARRY LEE CONKLE	CHEVRON U.S.A. INC.	1/8+	863 354	N/A	N/A	Chevron to Tug Hill: 36/148
10°15663	E	9-7-24	ROY A CONKLE SR	CHEVRON USA INC	1/8+	863 311	N/A		Chevron to Tug Hill: 36/148
10°15664	E	9-7-24	THERESA ANNE HUGHES	CHEVRON USA INC	1/8+	863 343	N/A		Chevron to Tug Hill: 36/148
10°15666	E	9-7-24	BRENDA J WHETZEL	CHEVRON USA INC	1/8+	863 635	N/A	N/A ⊄⊄	Chevron to Tug Hill: 36/148
10*16049	E	9-7-24	DANNY SHAWN KERNS AND AMY LYNN KERNS	TH EXPLORATION LLC	1/8+	905 518	N/A	N/A	N/A
10*16501	E	9-7-24	LLOYD DOYLE MOORE AND GWENDOLYN K MOORE	TH EXPLORATION LLC	1/8+	907 392	N/A	N/A	N/A
10*16553	E	9-7-24	MARK EDWARD AND KARRIE A GOODMAN	TH EXPLORATION LLC	1/8+	909 81	N/A	N/A H-H	N/A
10°16585	Е	9-7-24	DALE BRIAN GOODMAN	TH EXPLORATION LLC	1/8+	909 506	N/A	N/A CD	N/A
10°17365	Е	9-7-24	MYSTI JOANNE GOODMAN	TH EXPLORATION LLC	1/8+	927 468	N/A	N/A	N/A
10°17370	E	9-7-24	KELLY JUNE GOODMAN	TH EXPLORATION LLC	1/8+	927 470	N/A		N/A
10*47051.295.10	E	9-7-24	DEENA J PALOMO	TH EXPLORATION LLC	1/8+	905 470	N/A		N/A
10*47051.295.11	E	9-7-24	REGINA D FIGUEROA AND DAVID FIGUEROA	TH EXPLORATION LLC	1/8+	905 435	N/A		N/A
10*47051.295.12	Ē	9-7-24	EARL D WELLMAN	TH EXPLORATION LLC	1/8+	905 432	N/A	N/A しば N/A くつ	N/A
10*47051.295.13	E	9-7-24	THE DOLLYE F WOOD REVOCABLE TRUST BY NICHOLAS CHARLES WOOD AS TRUSTEE	TH EXPLORATION LLC	1/8+	904 641	N/A	N/A #H	N/A
10*47051.295.3	E	9-7-24	HAZEL ARIZONA MOORE REYNOLDS	TH EXPLORATION LLC	1/8+	904 632	N/A	i iii	N/A
10*47051.295.4	E	9-7-24	LLOYD D MOORE	TH EXPLORATION LLC	1/8+	904 459	N/A		N/A N/A
		9-7-24	DALE R MOORE	TH EXPLORATION LLC					
10*47051.295.5	E				1/8+	904 635 904 638	N/A	N/A	N/A
10°47051.295.6	E	9-7-24	MARY I BURKHART	TH EXPLORATION LLC	1/8+		N/A	N/A	N/A
10*47051.295.7	E	9-7-24		TH EXPLORATION LLC	1/8+	904 462	N/A	N/A	N/A
10*47051.295.9	E	9-7-24	JAMES E HIMELRICK JR AND KAREN HIMELRICK	TH EXPLORATION LLC	1/8+	904 465	N/A	N/A	N/A
10*47051.256.22	F	9-11-7	BEVERLY J HOPSON	TH EXPLORATION LLC	1/8+	913 581	N/A	N/A	N/A
10*47051.256.1	F	9-11-7	BRENDA J WHETZEL	TH EXPLORATION LLC	1/8+	881 145	N/A	N/A	N/A
10*15746	F	9-11-7	BRUCE D SCHURR	TH EXPLORATION LLC	1/8+	921 478	N/A	N/A	N/A
10*16247	F	9-11-7	CAROL RIGGLE PARSLEY AND JAMES DENNIS PARSLEY	TH EXPLORATION LLC	1/8+	925 327	N/A	N/A	N/A
10*47051.256.24	F	9-11-7	CATHERINE BONAR PETTIT BILLIE	TH EXPLORATION LLC	1/8+	904 628	N/A	N/A	N/A
10*47051.256.16	F	9-11-7	CHARLOTTE B HUMMELL	TH EXPLORATION LLC	1/8+	905 45	N/A	N/A	N/A
10*47051.256.15	F	9-11-7	CHARLOTTE J BONAR YOHO	TH EXPLORATION LLC	1/8+	904 455	N/A	N/A	N/A
10*1750 6	F	9-11-7	CHASKIA F HARRIS AND JAMES M HARRIS	TH EXPLORATION LLC	1/8+	919 239	N/A	N/A	N/A
10°17507	F	9-11-7	DEZRAY METCALF	TH EXPLORATION LLC	1/8+	919 235	N/A	N/A	N/A
10*17415	F	9-11-7	DILLON PITSENBARGER	TH EXPLORATION LLC	1/8+	919 241	N/A	N/A	N/A
10°16115	F	9-11-7	EARL W HARRIS	TH EXPLORATION LLC	1/8+	925 329	N/A	N/A	N/A
10*47051.256.10	F	9-11-7	GRACE LAURA BONAR	TH EXPLORATION LLC	1/8+	905 35	N/A	N/A	N/A
10*47051.256.14	F	9-11-7	HUGH R BUZZARD	TH EXPLORATION LLC	1/8+	905 43	N/A	N/A	N/A
10°47051.256.21	F	9-11-7	JACK L MASON AND JEAN M MASON	TH EXPLORATION LLC	1/8+	904 626	N/A	N/A	N/A
10°47051.256.20	F	9-11-7	JEFFREY THOMAS PYLES AND TERESA A PYLES	TH EXPLORATION LLC	1/8+	907 209	N/A	N/A	N/A
10*47051.256.11	Ē	9-11-7	JOHN L MASON	TH EXPLORATION LLC	1/8+	905 37	N/A	N/A	N/A
10*47051.256.18	F	9-11-7	JOHN WILLIAM BONAR AND SHIRLEY BONAR	TH EXPLORATION LLC	1/8+	913 522	N/A	N/A	N/A
10*47051.256.7	Ē	9-11-7	MARILYN SUE BUMER	TH EXPLORATION LLC	1/8+	905 29	N/A	N/A	N/A
10 47051.256.17	Ē	9-11-7		TH EXPLORATION LLC	1/8+	904 457	N/A	N/A	N/A

TH EXPLORATION LLC

TH EXPLORATION LLC

1/8+

1/8+

904

907

457

207

N/A

N/A

N/A

N/A

N/A

N/A

WW-6A1 Supplement

10*47051.256.17

10*47051.256.19

F 9-11-7 MAXINE G JOHNSON

F 9-11-7 MICHAEL DAVID PYLES AND CYNTHIA A PYLES

Lease Name or No. Tag Parcel Grantor, Lessor, etc.

047-051-01948

Grantee, Lessee, etc.

Royalty Deed Book/Page

Assignment

Operator's Well No. Heaven Hill 3 - 5HM

Assignment

Assignment

Lease Name or No	Tag	Parcel	Grantor, Lessor, etc.	Grantee, Lessee, etc.	Royalty	Deed Book/	Page	Assignment	Assignment		Assignment
10*47051.256.8	F	9-11-7	PAMELA ANN MASON	TH EXPLORATION LLC	1/8+	905	31	N/A	N/A		N/A
10°47051.256.23	F	9-11-7	ROBERT L BONAR	TH EXPLORATION LLC	1/8+	913	556	N/A	N/A		N/A
10*47051.256.12	F	9-11-7	STEVEN A BOHRER	TH EXPLORATION LLC	1/8+	905	39	N/A	N/A		N/A
10°16021	F	9-11-7	TOMMY BONAR AND TANYA S BONAR	TH EXPLORATION LLC	1/8+	925	325	N/A	N/A		N/A
10*47051.256.9	F	9-11-7	WANDA MASON SUNSHINE	TH EXPLORATION LLC	1/8+	905	33	N/A	N/A		N/A
10*47051.256.13	F	9-11-7	WILLIAM W CRAIG AND GLENDA L CRAIG	TH EXPLORATION LLC	1/8+	905	41	N/A	N/A		N/A
10*47051.256.22	G	9-11-7.1		TH EXPLORATION LLC	1/8+	913	581	N/A	N/A		N/A
10°47051.256.1	G	9-11-7.1		TH EXPLORATION LLC	1/8+	881	145	N/A	N/A		N/A
10°15746	G		BRUCE D SCHURR	TH EXPLORATION LLC	1/8+	921	478	N/A	N/A	3-4	N/A
10*16247	G		CAROL RIGGLE PARSLEY AND JAMES DENNIS PARSLEY	TH EXPLORATION LLC	1/8+	925	327	N/A	N/A	JUL	N/A
10*47051.256.24	G		CATHERINE BONAR PETTIT BILLIE	TH EXPLORATION LLC	1/8+	904	628	N/A	N/A		N/A
10°47051.256.16	G		CHARLOTTE B HUMMELL	TH EXPLORATION LLC	1/8+	905	45	N/A	N/A	ŝ	N/A
10*47051.256.15	G		CHARLOTTE J BONAR YOHO	TH EXPLORATION LLC	1/8+	904	455	N/A	N/A	41	N/A
10*17506	G	9-11-7.1		TH EXPLORATION LLC	1/8+	919	239	N/A	N/A	Ģ	N/A
10°17507	G		DEZRAY METCALF	TH EXPLORATION LLC	1/8+	919	235	N/A	N/A		N/A
10*17415	G		DILLON PITSENBARGER	TH EXPLORATION LLC TH EXPLORATION LLC	1/8+ 1/8+	919 925	241 329	N/A N/A	N/A	és.	N/A
10*16115	G		EARL W HARRIS	TH EXPLORATION LLC	1/8+	925	35	•	N/A	ND	N/A
10°47051.256.10	G		GRACE LAURA BONAR	TH EXPLORATION LLC	1/8+	905	43	N/A	N/A	~	N/A
10*47051.256.14	G		HUGH R BUZZARD	TH EXPLORATION LLC	1/8+	905	45 626	N/A N/A	N/A N/A	41	N/A
10°47051.256.21	G		JACK L MASON AND JEAN M MASON	TH EXPLORATION LLC	1/8+	904	209	N/A N/A	N/A N/A		N/A
10*47051.256.20	G		JEFFREY THOMAS PYLES AND TERESA A PYLES JOHN L MASON	TH EXPLORATION LLC	1/8+	905	37	N/A	N/A N/A	-,-1	N/A
10*47051.256.11	G		JOHN LIMASON JOHN WILLIAM BONAR AND SHIRLEY BONAR	TH EXPLORATION LLC	1/8+	913	522	N/A	N/A	i.i	N/A N/A
10*47051.256.18	G G		MARILYN SUE BUMER	TH EXPLORATION LLC	1/8+	905	29	N/A	N/A		N/A
10*47051.256.7 10*47051.256.17	G		MARILIN SOE BOMER MAXINE G JOHNSON	TH EXPLORATION LLC	1/8+	904	457	N/A	N/A	Q	N/A
10°47051.256.19	G		MICHAEL DAVID PYLES AND CYNTHIA A PYLES	TH EXPLORATION LLC	1/8+	907	207	N/A	N/A		N/A
10*47051.256.8	G		PAMELA ANN MASON	TH EXPLORATION LLC	1/8+	905	31	N/A	N/A	Li_	N/A
10*47051.256.23	G		ROBERT L BONAR	TH EXPLORATION LLC	1/8+	913	556	N/A	N/A		N/A
10*47051.256.12	G		STEVEN A BOHRER	TH EXPLORATION LLC	1/8+	905	39	N/A	N/A	¢	N/A
10*16021	G		TOMMY BONAR AND TANYA S BONAR	TH EXPLORATION LLC	1/8+	925	325	N/A	N/A		N/A
10*47051.256.9	Ğ		WANDA MASON SUNSHINE	TH EXPLORATION LLC	1/8+	905	33	N/A	N/A	1.1	N/A
10*47051.256.13	G		WILLIAM W CRAIG AND GLENDA L CRAIG	TH EXPLORATION LLC	1/8+	905	41	N/A	N/A	ЦЦ	N/A
10*16514	Ĥ	9-11-8	ALEX RUSSELL AND JOYCE A CAMPBELL	TH EXPLORATION LLC	1/8+	908	248	N/A	N/A	(\mathcal{G})	N/A
10*47051.223.12	н	9-11-8	ALICE GORBY MARTIN	TH EXPLORATION LLC	1/8+	908	52	N/A	N/A	1-1	N/A
10*17416	н	9-11-8	ANDREW M. ORTIZ	TH EXPLORATION, LLC	1/8+	921	346	N/A	N/A		N/A
10*16515	н	9-11-8	ANNA MARIE JACKSON	TH EXPLORATION LLC	1/8+	908	251	N/A	N/A		N/A
10*47051.223.20	н	9-11-8	BARBARA A BUZZARD	TH EXPLORATION LLC	1/8+	908	24	N/A	N/A	L	N/A
10*17276	н	9-11-8	BERTHA EZELL WYATT	TH EXPLORATION LLC	1/8+	921	526	N/A	N/A	:	N/A
10*47051.223.16	н	9-11-8	BETTY LOU STERN AND WILLIAM KEITH STERN	TH EXPLORATION LLC	1/8+	908	64	N/A	N/A	Ó	N/A
10*16880	н	9-11-8	BEVERLY ANN STORTS	TH EXPLORATION LLC	1/8+	921	498	N/A	N/A	19	N/A
10*16989	н	9-11-8	BRITTANY RICHARDSON	TH EXPLORATION LLC	1/8+	921	376	N/A	N/A		N/A
10*47051.223.18	н	9-11-8	BRITTNEY MENEAR	TH EXPLORATION LLC	1/8+	908	57	N/A	N/A		N/A
10°15463	н	9-11-8	CHARLES A RINE	TH EXPLORATION LLC	1/8+	908	274	N/A	N/A		N/A
10*16667	н	9-11-8	CHARLES F AND GAIL ANN PYLE	TH EXPLORATION LLC	1/8+	908	266	N/A	N/A		N/A
10°16686	н	9-11-8	CHERYLE M TRACEY	TH EXPLORATION LLC	1/8+	927	475	N/A	N/A		N/A
10°16802	н	9-11-8	CHRISTOPHER AND TAMMY RICHARDSON	TH EXPLORATION LLC	1/8+	921	495	N/A	N/A		N/A
10°17130	н	9-11-8	CINDY L BARGER	TH EXPLORATION LLC	1/8+	921	137	N/A	N/A		N/A
10*16416	н	9-11-8	CYNTHIA HUDSON	TH EXPLORATION, LCC	1/8+	908	219	N/A	N/A		N/A
10*17274	н	9-11-8	DAVID H WILSON	TH EXPLORATION LLC	1/8+	921	474	N/A	N/A		N/A
10*47051.223.8	н	9-11-8	DAVID M WILSON	TH EXPLORATION LLC	1/8+	907	649	N/A	N/A		N/A
10*16807	н	9-11-8	DAVID TULLER AND SUSAN STORTS TULLER	TH EXPLORATION LLC	1/8+	921	513	N/A	N/A		N/A
10*15481	н	9-11-8	DEAN P RIGBY AND SUSAN RIGBY	TH EXPLORATION LLC	1/8+	908	197	N/A	N/A		N/A
10*47051.223.35	н	9-11-8	DEBRA L CIAFFAGLIONE	TH EXPLORATION LLC	1/8+	908	190	N/A	N/A		N/A
10*17438	н	9-11-8	DENNIS M WILSON	TH EXPLORATION LLC	1/8+	921	476	N/A	N/A		N/A
10°16962	н	9-11-8	DENNIS P AND BARBARA EZELL FLORY	TH EXPLORATION LLC	1/8+	921	70	N/A	N/A		N/A
10*16720	н	9-11-8	DONNA ELAINE BRASKETT	TH EXPLORATION LLC	1/8+	921 908	152	N/A	N/A		N/A
10*47051.223.11	н	9-11-8	ELIZABETH ESTEP	TH EXPLORATION LLC	1/8+		37 19	N/A	N/A		N/A
10*47051.223.21	н	9-11-8	GARY T WARD AND SHARON D WARD	TH EXPLORATION LLC TH EXPLORATION LLC	1/8+ 1/8+	908 908	238	N/A N/A	N/A		N/A
10*16298	н	9-11-8	GEOFFREY A SHIEFER AND STEPHANIE L SCHIEFER	TH EXPLORATION, LLC	1/8+	908	238	N/A N/A	N/A N/A		N/A
10*17677 10*47051.223.5	H H	9-11-8 9-11-8	GEORGE M GONTA JR HAROLD S BROWN II AND MARIA A BROWN	TH EXPLORATION LLC	1/8+	907	641	N/A	N/A		N/A N/A
10-4/051.225.5	п	3-11-9	MANULU J UNUTIN II ANU MIKAMA KUNUTIN	the second second second	2,0.		•	190	170		ny A

Operator's Well No. <u>Heaven Hill 3 - 5HM</u>

Lease Name or No 10*16815	Tag H	Parcel 9-11-8	Grantor, Lessor, etc. HAROLD W PYLE	Grantee, Lessee, etc. TH EXPLORATION LLC	Royalty 1/8+	Deed Book/Pa 921	age A 357	ssignment N/A	Assignment N/A		nment V/A
10*17156	н	9-11-8	HENRI NELL JACKSON KENT BARNES	TH EXPLORATION LLC	1/8+		139	N/A	N/A		v/A v/A
10*16668	н	9-11-8	JACK I AND MERRILEE PYLE	TH EXPLORATION LLC	1/8+		257	N/A	N/A		•/A
10*47051.223.7	н	9-11-8	JACK R WILSON JR AND JANE A WILSON	TH EXPLORATION LLC	1/8+	908	4	N/A	N/A		√A
10*47051.223.13	н	9-11-8	JAMES A GORBY	TH EXPLORATION LLC	1/8+	908	42	N/A	N/A		•/A
10*16839	н	9-11-8	JAMES B FOUNDS AND LYNN M MOWERY	TH EXPLORATION LLC	1/8+	921	73	N/A	N/A		•/A
10*16800	H	9-11-8	JAMES KENNETH JACKSON AND JULIE JACKSON	TH EXPLORATION LLC	1/8+	921	93	N/A	N/A		N/A
10*17588	н	9-11-8	JAMES M JACKSON	TH EXPLORATION LLC	1/8+	921	325	N/A	N/A		N/A
10*17527	н	9-11-8	JAMES MICHAEL EZELL AND LUCILLE D EZELL	TH EXPLORATION LLC	1/8+	921	111	N/A	N/A		N/A
10*17157	н	9-11-8	JAMES N REEVES JR AND RITA M REEVES	TH EXPLORATION LLC	1/8+	921	367	N/A	N/A		N/A
10*17564	н	9-11-8	JAMES R & TRACEY E NICKOLSON	TH EXPLORATION, LLC	1/8+	921	340	N/A	N/A		N/A
10*47051.223.31	н	9-11-8	JANICE M GONTA GAVALIK	TH EXPLORATION LLC	1/8+	908	180	N/A	N/A		N/A
10*47051.223.19	н	9-11-8	JASON RINE AND HEATHER RINE	TH EXPLORATION LLC	1/8+	907	629	N/A	N/A		N/A
10*47051.223.1	н	9-11-8	JEAN ANNE GORBY STORCH	TH EXPLORATION LLC	1/8+	877	216	N/A	N/A	N N	N/A
10°17526	н	9-11-8	JEFFREY L REEVES AND JODY L REEVES	TH EXPLORATION LLC	1/8+	921	370	N/A	N/A	N	A/A
10*16977	н	9-11-8	JEREMY COCHENOUR	TH EXPLORATION LLC	1/8+	921	102	N/A	N/A	<i>й</i> N,	N/A
10*17565	н	9-11-8	JESSE ALLEN JACKSON AND ELIZABETH D JACKSON	TH EXPLORATION LLC	1/8+	921	327	N/A	N/A	(С) м	N/A
10°17155	н	9-11-8	JESSE LEON JR AND TERESA GAIL EZELLE	TH EXPLORATION LLC	1/8+	921	118	N/A	N/A	. N	N/A
10*47051.223.24	н	9-11-8	JO DEE K DAVIS	TH EXPLORATION LLC	1/8+	908	136	N/A	N/A	N	N/A
10*47051.223.25	н	9-11-8	JOANNE WELCH	TH EXPLORATION LLC	1/8+		141	N/A	N/A	N N	N/A
10°17552	н	9-11-8	JOHN BEVACQUA AND PATRICIA A BEVACQUA	TH EXPLORATION LLC	1/8+		144	N/A	N/A		N/A
10°16689	н	9-11-8	JOHN C FOUNDS	TH EXPLORATION LLC	1/8+	927	490	N/A	N/A	א כי	N/A
10*47051.223.34	н	9-11-8	JOHN CIAFFAGLIONE	TH EXPLORATION LLC	1/8+		170	N/A	N/A		N/A
10*15686	н	9-11-8	JOHN OMER BOLTZ	TH EXPLORATION LLC	1/8+		160	N/A	•	1 T	N/A
10*17275	н	9-11-8	JOHN R REEVES AND MONA G REEVES	TH EXPLORATION LLC	1/8+		373	N/A			N/A
10*16669	н	9-11-8	JOHN S AND PATRICIA S DADO	TH EXPLORATION LLC	1/8+		269	N/A			N/A
10*47051.223.32	н	9-11-8	JOSEPH GORBY DAKAN	TH EXPLORATION LLC	1/8+		175	N/A	N/A		N/A
10*17339	н	9-11-8	JOSEPH W FOUNDS	TH EXPLORATION LLC	1/8+	921	76	N/A	N/A		N/A
10*47051.223.6	н	9-11-8	JOSHUA RINE AND REBECCA RINE	TH EXPLORATION LLC	1/8+		634	N/A	N/A	N 5	N/A
10*47051.223.14	н	9-11-8	JUSTIN RINE AND BECKY RINE	TH EXPLORATION LLC	1/8+		639	N/A	N/A	ear N,	N/A
10*47051.223.28	н	9-11-8	KAREN S GAST	TH EXPLORATION LLC	1/8+		150	N/A	N/A	- N	N/A
10*17561	н	9-11-8	KATHRYN L & ROGER L TYRELL	TH EXPLORATION, LLC	1/8+		519	N/A	N/A		N/A
10*17444	н	9-11-8	KELLY FOUNDS CAMPBELL	TH EXPLORATION LLC	1/8+	921	99	N/A			N/A
10*17440	н	9-11-8	KENDRA WALISA	TH EXPLORATION LLC TH EXPLORATION LLC	1/8+	927 908	484 14	N/A			N/A
10*47051.223.15	н	9-11-8	LARRY D TAUNT AND NANCY L TAUNT	TH EXPLORATION LLC	1/8+ 1/8+		14	N/A	N/A (N/A
10*47051.223.30	H H	9-11-8 9-11-8	LAURIE DRIGGERS MANDERSON LAURIE EZELL PERRY	TH EXPLORATION LLC	1/8+		355	N/A	•		N/A
10*16987	н	9-11-8 9-11-8	LESTER G AND CONSTANCE B NICKOLSON	TH EXPLORATION LLC	1/8+		335 343	N/A N/A	N/A N/A		¶∕A
10*16976 10*47051.223.9	н	9-11-8	LINDA DELBERT	TH EXPLORATION LLC	1/8+	908	32	N/A N/A	N/A N/A	655 ·	¶∕A
10*17485	н	9-11-8 9-11-8	MARGIE ANN JACKSON ROBBINS GRAHAM	TH EXPLORATION LLC	1/8+	921	91	N/A	N/A		¶/A ¶/A
10*16478	н	9-11-8 9-11-8	MARGIE ANN ACRISIN ROBBINS GRANN	TH EXPLORATION LLC	1/8+		245	N/A	N/A		•/A •/A
10*16879	н	9-11-8	MARK E AND LESLEY A STORTS	TH EXPLORATION LLC	1/8+		501	N/A	N/A		•/A
10*16902	н	9-11-8	MARY BARCAW DUKE	TH EXPLORATION LLC	1/8+		105	N/A	N/A	1.1	•/^ •/A
10*17589	н	9-11-8	MARY CHRISTINE MCKENNA	TH EXPLORATION, LLC	1/8+		332	N/A			•/A
10*16414	н	9-11-8	MARY ELIZABETH DRIGGERS	TH EXPLORATION, LCC	1/8+		208	N/A	N/A	\	¶∕A
10*16991	н	9-11-8	MARYELLEN FOUNDS AND LAUREN FOUNDS	TH EXPLORATION LLC	1/8+	921	79	N/A	N/A	1	¶/A
10*16058	Ĥ	9-11-8	MATTIE RUTH JACKSON PRESCOTT	TH EXPLORATION LLC	1/8+		231	N/A	N/A		¶∕A
10*17278	н	9-11-8	MICHAEL L EZELLE	TH EXPLORATION LLC	1/8+		121	N/A	N/A		N/A
10*16808	н	9-11-8	MICHAEL L ORTIZ	TH EXPLORATION LLC	1/8+	921	349	N/A	N/A	1	N/A
10°16665	н	9-11-8	MICHAEL P PYLE	TH EXPLORATION LLC	1/8+	908	255	N/A	N/A	·	N/A
10*17554	н	9-11-8	MICHAEL T RANXIN	TH EXPLORATION LLC	1/8+	921	361	N/A	N/A	- F 1	N/A
10*16868	н	9-11-8	MICHAEL W STORTS AND JESSICA M STORTS	TH EXPLORATION LLC	1/8+	921	504	N/A	N/A		N/A
10*17443	н	9-11-8	MICHELLE MORROW-BACK	TH EXPLORATION LLC	1/8+	921	337	N/A	N/A	N	¶∕A
10°17377	н	9-11-8	MILTON HOWARD EZELLE JR AND ELIZABETH A EZELLE	TH EXPLORATION LLC	1/8+	921	123	N/A	N/A	N	N/A
10*47051.223.33	н	9-11-8	NANCY CIAFFAGLIONE HOUSLEY	TH EXPLORATION LLC	1/8+		185	N/A	N/A	N	N/A
10*17566	н	9-11-8	NATHAN P & BARBARA T ERDOSSY	TH EXPLORATION, LLC	1/8+		108	N/A	N/A	N	¶∕A
10°17484	н	9-11-8	NELDA S JACKSON	TH EXPLORATION LLC	1/8+		330	N/A	N/A	N	¶∕A
10°16798	н	9-11-8	PATRICK A RANKIN AND ROBIN A RANKIN	TH EXPLORATION LLC	1/8+		364	N/A	N/A	N	¶∕A
10°17208	н	9 -11-8	PATRICK S GALLAGHER AND JOYCE ANN FOUNDS	TH EXPLORATION LLC	1/8+	921	86	N/A	N/A		N/A
10*47051.223.29	н	9-11-8	PATSY JO RAJU	TH EXPLORATION LLC	1/8+		155	N/A	N/A		¶∕A
10*16742	н	9-11-8	PAUL C WILSON	TH EXPLORATION LLC	1/8+	927	490	N/A	N/A	N	N/A

WW-6A1 Supplement

Lease Name or No.	Tag	Parcel	Grantor, Lessor, etc.	Grantee, Lessee, etc.	Royalty	Deed Book/Pag	e Assignment	Assignment	Assignment
10*17449	н	9-11-8	PHYLLIS J BLAKE	TH EXPLORATION LLC	1/8+	921 1	50 N/A	N/A	N/A
10°47051.223.17	н	9-11-8	RALPH E HUNTER JR AND CHARLOTTE HUNTER	TH EXPLORATION LLC	1/8+	908	9 N/A	N/A	N/A
10*17441	н	9-11-8	RALPH J WILSON	TH EXPLORATION LLC	1/8+	921 53	22 N/A	N/A	N/A
10*16448	н	9-11-8	RALPH L AND JUANITA L CRIM	TH EXPLORATION LLC	1/8+	908 51	34 N/A	N/A	N/A
10°16690	н	9 -11-8	RICARDO ORTIZ	TH EXPLORATION LLC	1/8+	921 3	52 N/A	N/A	N/A
10*17483	н	9-11-8	RICHARD I PYLE	TH EXPLORATION LLC	1/8+	921 3!	59 N/A	N/A	N/A
10*16662	н	9-11-8	RICHARD THOMAS AND VICKI J MIMS	TH EXPLORATION LLC	1/8+	908 80	53 N/A	N/A	N/A
10*16835	н	9-11-8	RICK A AND LENORE A STORTS	TH EXPLORATION LLC	1/8+	921 50	07 N/A	N/A	N/A
10*16297	н	9-11-8	ROBERT A LEADBETTER AND M REBECCA LEADBETTER	TH EXPLORATION LLC	1/8+	908 23	85 N/A	N/A	N/A
10*47051.223.10	н	9-11-8	ROBERT E GORBY	TH EXPLORATION LLC	1/8+	908 4	17 N/A	N/A	N/A
10*16545	н	9-11-8	ROBERT G & ELLEN FOUNDS	TH EXPLORATION LLC	1/8+	908 20	50 N/A	N/A	N/A
10*16838	н	9-11-8	ROBERT G FUNARI	TH EXPLORATION LLC	1/8+	921 8	32 N/A	N/A	N/A
10°16424	н	9-11-8	ROBERT J RIGBY	TH EXPLORATION, LLC	1/8+	908 24	1 N/A	N/A	N/A
10*16383	н	9-11-8	ROBERT STEPHEN DRIGGERS	TH EXPLORATION LLC	1/8+	908 23	24 N/A	N/A	N/A
10*47051.223.23	н	9-11-8	RONALD S CRIM	TH EXPLORATION LLC	1/8+	908 7	9 N/A	N/A	N/A
10*16118	н	9-11-8	RUBY RIDDLE JACKSON	TH EXPLORATION LLC	1/8+	908 23	33 N/A	N/A	N/A
10*47051.223.22	н	9-11-8	SALLY COLE	TH EXPLORATION LLC	1/8+	908 7	4 N/A	N/A	t N/A
10°17744	н	9-11-8	SAM PRESLEY EZELL	TH EXPLORATION LLC	1/8+	921 1:	.6 N/A	N/A	
10*17205	н	9-11-8	SANDRA JEAN WILSON	TH EXPLORATION LLC	1/8+	921 52		N/A	
10*15750	н	9-11-8	SANDRA K TRULL	TH EXPLORATION LLC	1/8+		29 N/A	N/A	N/A
10*17442	н	9-11-8	SHANE ALLEN AND MENDY JEAN ALLEN	TH EXPLORATION LLC	1/8+	921 13		N/A	N/A
10°16821	н	9-11-8	SHEILA BRASKETT WEICHEY	TH EXPLORATION LLC	1/8+	921 5		N/A	CO N/A
10*16688	н	9-11-8	SHERRYL PYLE BAIR	TH EXPLORATION LLC	1/8+	927 48		N/A	N/A
10*15482	н	9-11-8	SUSAN NELSON	TH EXPLORATION LLC	1/8+	908 20			
10*16415	н	9-11-8	TERENCE J & NANCY J ANDERSON	TH EXPLORATION, LCC	1/8+	908 21		N/A	
10*17482	н	9-11-8	TERESA EZELLE RALYA AND DAVID L RALYA	TH EXPLORATION LLC	1/8+	927 48		N/A	
10*16819	н	9-11-8	TERESA ORTIZ BIGGS	TH EXPLORATION LLC	1/8+	921 14		N/A	N/A
10*16837	н	9-11-8	TERRY L AND THELMA A POFF	TH EXPLORATION LLC	1/8+	927 47		N/A .	
10*17198	н	9-11-8	THOMAS G AND DIANE W BAYLESS	TH EXPLORATION LLC	1/8+	921 14		N/A	S N/A
10*16996	н	9-11-8	THOMAS RANKIN	TH EXPLORATION LLC	1/8+		75 N/A	N/A t	J N/A
10*47051.223.27	н	9-11-8	TIMI J HOBBS	TH EXPLORATION LLC	1/8+	908 27			
10*16863	H	9-11-8	TINA MOORE	TH EXPLORATION LLC	1/8+	921 33	•	N/A	N/A N/A N/A
10*16806	н	9-11-8	VIRGINIA I WHITMAN	TH EXPLORATION LLC	1/8+	921 52		N/A s	
10*47051.223.26	H	9-11-8	WENDY L SMARKEL	TH EXPLORATION LLC	1/8+		69 N/A	N/A	N/A
10*16747	H	9-11-8	WILLIAM DALE BRASKETT	TH EXPLORATION LLC	1/8+		96 N/A	N/A	N/A
10*16804	н	9-11-8	WILLIAM N AND SHERRY D TAYLOR	TH EXPLORATION LLC	1/8+	921 51			
10*16516	н	9-11-8	WILSON ANDREW JACKSON	TH EXPLORATION LLC	1/8+	908 25	•		
10*15606		9-12-2	CHK-MAC LLC	CHESAPEAKE APPALACHIA LLC	1/8+	798 15		Chesapeake to Chevron: 30/461,	Chevron to Tug Hill: 36/148
10*47051.309.3	i	9-12-2	GERALD W QUIGLEY AND VICKI L QUIGLEY	TH EXPLORATION LLC	1/8+		2 N/A		
10*16932	1	9-12-2	HAYMAKER PROPERTIES LP	CHEVRON U.S.A. INC.	1/8+	902 44			Chevron to Tug Hill: 37/437
10*47051.309.1	i	9-12-2	LESLIE E QUIGLEY	TH EXPLORATION LLC	1/8+		8 N/A	N/A	N/A
10*47051.309.2	i	9-12-2	LEWIS M QUIGLEY AND MAXINE V QUIGLEY	TH EXPLORATION LLC	1/8+	907 21			
10*16238	i	9-12-2	SUSAN MARIE JOHNSON AKA SUSAN MARIE HUBER	TH EXPLORATION LLC	1/8+	924 61		N/A	
10*17665	j	9-12-30	ANN M & CURTIS STEVENS	TH EXPLORATION, LLC	1/8+	927 21		N/A	.(_) N/A ⊮−t N/A
10*47051.318.35	j	9-12-30	ANNA MAE PATTERSON	TH EXPLORATION LLC	1/8+	905 57		N/A	
10*16672	i	9-12-30	ANNE R AND JOSEPH A MURPHY	TH EXPLORATION LLC	1/8+	910 21			
10*16737	ī	9-12-30	ARIC A HOLMES AND CARI M HOLMES	TH EXPLORATION LLC	1/8+	913 38		N/A	
10*47051.318.12	j	9-12-30	BARBARA J BEVERIDGE	TH EXPLORATION LLC	1/8+	904 60		N/A	
10*16437	j	9-12-30	BECKY LANDRIS	TH EXPLORATION LLC	1/8+	926 62	•	N/A	N/A
10*16491	Ĵ.	9-12-30	BELA N WELLENREITER	TH EXPLORATION LLC	1/8+	921 46	•	N/A	N/A
10*17619	j	9-12-30	BRENDA GILBERT	TH EXPLORATION LLC	1/8+	927 21		N/A	N/A
10*16818	í	9-12-30	BRENDA REED	TH EXPLORATION LLC	1/8+		10 N/A	N/A	N/A
10*47051.318.16	í	9-12-30	BULA F YOST	TH EXPLORATION LLC	1/8+	904 61		N/A	N/A
10*17726	j	9-12-30	C FREEMAN MCCALL AND SUSAN M MCCALL	TH EXPLORATION LLC	1/8+	915 48		N/A	N/A
10*47051.318.24	, I	9-12-30	CARLA MAE ALLEY	TH EXPLORATION LLC	1/8+	904 51		N/A N/A	N/A
10*47051.318.24	, L	9-12-30	CARCLA IMAE ALLET	TH EXPLORATION LLC	1/8+	904 51	•	N/A N/A	N/A N/A
10*16243	j	9-12-30	CATHERINE I AND ERNEST M SILVERIO	TH EXPLORATION LLC	1/8+		7 N/A	N/A N/A	N/A
10°16243 10°47051.318.43	, L	9-12-30	CHAD ERIC BENNETT AND MARY A BENNETT	TH EXPLORATION LLC	1/8+	905 58		N/A N/A	N/A N/A
10*47051.318.43 10*16769	, L	9-12-30	CHARLES C SEAMON	TH EXPLORATION LLC	1/8+	910 21		N/A N/A	•
10*16769 10*47051.318.20	L L	9-12-30		TH EXPLORATION LLC	1/8+	904 50		N/A N/A	N/A N/A
10*47051.318.20 10*15684	, L	9-12-30		TH EXPLORATION LLC	1/8+		7 N/A	N/A N/A	•
10-12004	,	3-11-20			1/07	900	/ 19/4	N/A	N/A

WW-6A1 Supplement

047-051-01948

WW-6A1 Supplement

047-051-01948

Lease Name or No	Tag	Parcel	Grantor, Lessor, etc.	Grantee, Lessee, etc.	Royalty	Deed Book	/Page	Assignment	Assignment		Assignment
10*47051.318.2	,	9-12-30	CHRISTAL L SCHAFER	TH EXPLORATION LLC	1/8+	904	531	N/A	N/A		N/A
10*17476	j	9-12-30	CHRISTINA NESTELL AND CHARLES E NESTELL III	TH EXPLORATION LLC	1/8+	927	207	N/A	N/A		N/A
10*16280	J	9-12-30	CHRISTOPHER SAUDERS	TH EXPLORATION LLC	1/8+	905	612	N/A	N/A		N/A
10°16035	J	9-12-30	CLARISSA MALONE	TH EXPLORATION LLC	1/8+	906	23	N/A	N/A		N/A
10*47051.318.17	J	9-12-30	CORA ALICE DAUBE	TH EXPLORATION LLC	1/8+	904	618	N/A	N/A		N/A
10*47051.318.30	J	9 -12-30	CYNTHIA TEACHNOR GRAHAM	TH EXPLORATION LLC	1/8+	905	553	N/A	N/A		N/A
10°16886	J	9-12-30	DALE R ALLEY	TH EXPLORATION LLC	1/8+	927	19	N/A	N/A		N/A
10*17620	1	9-12-30	DANIEL E WILLIAMSON AND HEATHER R WILLIAMSON	TH EXPLORATION LLC	1/8+	927	204	N/A	N/A		N/A
10*16232	1	9-12-30	DANIEL LALLEY AND TERESA ALLEY	TH EXPLORATION LLC	1/8+	906	53	N/A	N/A		N/A
10*47051.318.36	1	9-12-30	DANNY CARMICHAEL III	TH EXPLORATION LLC TH EXPLORATION LLC	1/8+ 1/8+	905 926	576 644	N/A	N/A		N/A
10*16541	1	9-12-30		TH EXPLORATION LLC	1/8+	926	600	N/A N/A	N/A N/A		N/A
10*47051.318.48	r r	9-12-30 9-12-30	DEBORAH SUE KYLE 231 EAST 24TH AVENUE DELBERT D RUSH AND BETTY RUTH RUSH	TH EXPLORATION LLC	1/8+	905	647	N/A	N/A N/A		N/A N/A
10*15498 10*16435	j	9-12-30	DENISE WILLIAMSON	TH EXPLORATION LLC	1/8+	926	622	N/A	N/A		N/A
10*16418	j	9-12-30	DENSE WILLIAMSON	TH EXPLORATION, LLC	1/8+	905	641	N/A	N/A		N/A
10*16381	j	9-12-30	DONNA BURNS	TH EXPLORATION LLC	1/8+	906	20	N/A	N/A		N/A
10*47051.318.15	i	9-12-30	DONNA CHMELYNSKI	TH EXPLORATION LLC	1/8+	904	610	N/A	N/A		N/A
10*47051.318.10	Ĵ	9-12-30	DONNA JUNE STRAIT	TH EXPLORATION LLC	1/8+	904	600	N/A	N/A		N/A
10*47051.318.39	j	9-12-30	DONNA K DUNN AND JAMES DUNN	TH EXPLORATION LLC	1/8+	905	444	N/A	N/A		N/A
10*47051.318.34	Ĵ	9-12-30	DONNA SMITH WEEKLEY	TH EXPLORATION LLC	1/8+	905	442	N/A	N/A	t	N/A
10*47051.318.21	J	9-12-30	DORETTA RUSH	TH EXPLORATION LLC	1/8+	904	504	N/A	N/A		N/A
10°17705	1	9-12-30	EARL & LYDIA ARMENTA FRAZIER	TH EXPLORATION, LLC	1/8+	927	200	N/A	N/A	(C)	N/A
10*47051.318.22	J	9-12-30	ELIZABETH STARC	TH EXPLORATION LLC	1/8+	904	508	N/A	N/A	EN.	N/A
10*47051.318.23	J	9-12-30	EMMA CRISWELL	TH EXPLORATION LLC	1/8+	904	512	N/A	N/A		N/A
10°17893	J	9-12-30	ERIC D & AMANDA N PETRUCCI	TH EXPLORATION, LLC	1/8+	924	545	N/A	N/A	1-	N/A
10°15496	J	9-12-30	FRANK A STORCH JR AND SUSAN STORCH	TH EXPLORATION LLC	1/8+	906	1	N/A	N/A		N/A
10*47051.318.47	J	9-12-30	FRIEDA A REINBEAU AND RONALD REINBEAU	TH EXPLORATION LLC	1/8+	905	598	N/A	N/A	()	N/A
10*47051.318.37	J	9-12-30	GENELDA MASON	TH EXPLORATION LLC TH EXPLORATION LLC	1/8+ 1/8+	905 905	580 635	N/A	N/A		N/A
10*16375	J	9-12-30	GEORGE E HOLMES AND SUSAN HOLMES GEORGE R CORNELIUS JR AND JANNA JANOUSEK CORNELIUS	TH EXPLORATION LLC	1/8+	905	36	N/A N/A	N/A N/A	· .	N/A
10*17375	1	9-12-30	J RONALD FOX	TH EXPLORATION LLC	1/8+	905	565	N/A	N/A	3	N/A N/A
10*47051.318.33 10*17177	L L	9-12-30 9-12-30	JAMES P MILLER	TH EXPLORATION LLC	1/8+	926	608	N/A	N/A N/A		N/A N/A
10*47051.318.9	, L	9-12-30		TH EXPLORATION LLC	1/8+	905	545	N/A	N/A		N/A
10*16290	j	9-12-30	JENNIFER ALLEY	TH EXPLORATION LLC	1/8+	906	59	N/A	N/A		N/A
10*16578	,	9-12-30	JESSE HOLMES	TH EXPLORATION LLC	1/8+	909	502	N/A	N/A	\$ 0	N/A
10*47051.318.8	j	9-12-30	JOHN M SHALLENBERGER AND JOANNE SHALLENBERGER	TH EXPLORATION LLC	1/8+	905	541	N/A	N/A	<u>وي</u>	N/A
10*17294	j	9-12-30	JOHN P HOLMES AND DEBRA A HOLMES	TH EXPLORATION LLC	1/8+	927	6	N/A	N/A	19	N/A
10*47051.318.41	J	9-12-30	JOHN T CRISWELL AND CATHERINE A CRISWELL	TH EXPLORATION LLC	1/8+	905	582	N/A	N/A	_	N/A
10*16487	J	9-12-30	JOHN WILLIAMSON JR	TH EXPLORATION LLC	1/8+	927	27	N/A	N/A	(C)	N/A
10°47051.318.6	J	9-12-30	JOSEPH F STARC JR AND DONNA STARC	TH EXPLORATION LLC	1/8+	904	596	N/A	N/A	N.	N/A
10*47051.318.1	J	9-12-30	JOSEPH PAUL FOX AND MARGARET H FOX	TH EXPLORATION LLC	1/8+	905	569	N/A	N/A	ST.	N/A
10°16785	J	9-12-30	JOSHUA W SEAMON	TH EXPLORATION LLC	1/8+	910	223	N/A	N/A		N/A
10*16508	J	9-12-30	JUDITH C LORADITCH	TH EXPLORATION LLC	1/8+	926	631	N/A	N/A		N/A
10*15462	J	9 -12-30		TH EXPLORATION LLC	1/8+	905	617	N/A	N/A	14	N/A
10*47051.318.19	J	9-12-30		TH EXPLORATION LLC	1/8+	904	496	N/A	N/A	Ú	N/A
10*47051.318.27	L	9-12-30		TH EXPLORATION LLC	1/8+	904	520	N/A	N/A	•	N/A
10*16374	1	9-12-30		TH EXPLORATION LLC TH EXPLORATION, LLC	1/8+ 1/8+	905 927	632 218	N/A N/A	N/A N/A	L	N/A
10*17678	1	9-12-30		TH EXPLORATION, LLC	1/8+	927	35	N/A	N/A N/A	- 65	N/A N/A
10*16110	,	9-12-30		TH EXPLORATION LLC	1/8+	917	128	N/A	N/A	-	N/A N/A
10°17818 10°16539		9-12-30 9-12-30		TH EXPLORATION LLC	1/8+	926	641	N/A	N/A	1.4	N/A
10*15468		9-12-30		TH EXPLORATION LLC	1/8+	905	624	N/A	N/A	(J	N/A
10*17475	j	9-12-30		TH EXPLORATION LLC	1/8+	927	13	N/A	N/A	1-1	N/A
10*15740	í	9-12-30		TH EXPLORATION LLC	1/8+	912	49	N/A	N/A	L.	N/A
10*17172	í	9-12-30		TH EXPLORATION LLC	1/8+	927	33	N/A	N/A	العير.	N/A
10*16382	j	9-12-30		TH EXPLORATION LLC	1/8+	906	17	N/A	N/A	ومنه	N/A
10*16330	Ĵ	9-12-30		TH EXPLORATION LLC	1/8+	905	626	N/A	N/A	į	N/A
10*16331	J	9-12-30		TH EXPLORATION LLC	1/8+	905	630	N/A	N/A	1	N/A
10*47051.318.28	J	9-12-30	LORAINE GAIL STARC HORNER AND CHARLES HORNER	TH EXPLORATION LLC	1/8+	904	524	N/A	N/A		N/A
10°17388	J	9-12-30	LORI A FARMER AND DANIEL K FARMER	TH EXPLORATION LLC	1/8+	927	9	N/A	N/A		N/A
10°16607	J	9-12-30	LOUISE M AND WILSON D MCELHINNY	TH EXPLORATION LLC	1/8+	909	72	N/A	N/A		N/A

Lease Name or No	Tag	Parcel	Grantor, Lessor, etc.	Grantee, Lessee, etc.	Royalty	Deed Book/Page	Assignment	Assignment		Assignment
10*17536	Ţ	9-12-30	MABEL MCCARTHY	TH EXPLORATION LLC	1/8+	909 512	N/A	N/A		N/A
10*47051.318.25	J	9-12-30	MARIANN T DARGUSCH AND JONATHON DARGUSCH	TH EXPLORATION LLC	1/8+	905 549	N/A	N/A		N/A
10*16189	1	9-12-30	MARLENE BAKER	TH EXPLORATION LLC	1/8+	906 50	N/A	N/A		N/A
10°17882	1	9-12-30	MARY E HAMM	TH EXPLORATION, LLC	1/8+	924 552	N/A	N/A		N/A
10*47051.318.4	J	9-12-30	MARY ELISE CAMP	TH EXPLORATION LLC	1/8+	905 557	N/A	N/A		N/A
10*17809	J	9-12-30	MARY M MORRIS	TH EXPLORATION LLC	1/8+	921 66	N/A	N/A		N/A
10*16054	1	9-12-30	MEGAN R AUSTIN AND ANTHONY B POWERS	TH EXPLORATION LLC	1/8+	906 29	N/A	N/A	-	N/A
10*16032	J	9-12-30	MELINDA M GREENOUGH AND DOUGLAS CORWIN GREENOUGH	TH EXPLORATION LLC	1/8+	906 26	N/A	N/A	<u>ا</u> ر	N/A
10*17477	J	9-12-30	MICHAEL SAUDERS AND AMI SAUDERS	TH EXPLORATION LLC	1/8+	927 39	N/A	N/A	8-	N/A
10*47051.318.18	J	9-12-30	MICHAEL WAYNE ALLEY AND LINDA ALLEY	TH EXPLORATION LLC	1/8+	904 622	N/A	N/A	Ś	N/A
10*47051.318.40	J	9-12-30	NANCY MARIE DUNN AND GEORGE L DUNN	TH EXPLORATION LLC	1/8+	905 590	N/A	N/A	ίų.	N/A
10*16241	J	9-12-30	NANNETTE BERLETCH AND MATTHEW S BERLETCH JR	TH EXPLORATION LLC	1/8+	906 56	N/A	N/A	1.1	N/A
10*16671	J	9-12-30	NATHAN AND KARI KOHRMANN	TH EXPLORATION LLC	1/8+	913 40	N/A	N/A		N/A
10*47051.318.45	J	9-12-30	PATRICIA KIRCHNER	TH EXPLORATION LLC	1/8+	905 592		N/A	<u>r</u>	N/A
10*16047	J	9-12-30	PEGGY KOHRMANN AND DAVID KOHRMANN	TH EXPLORATION LLC	1/8+	906 32	N/A	N/A	(C)	N/A
10*16823	J	9 -12-30	PEGGY N AND JAMES E GLASER	TH EXPLORATION LLC	1/8+	913 373	N/A	N/A		N/A
10°47051.318.52	J	9-12-30	PETER G STORCH AND LAURIE L STORCH	TH EXPLORATION LLC	1/8+	905 608	N/A	N/A		N/A
10*16488	J	9-12-30	RACHEL AND FRED THORNE JR	TH EXPLORATION LLC	1/8+	926 628	N/A	N/A		N/A
10*47051.318.3	J	9-12-30	RANDY W MORRIS AND CHERYL MORRIS	TH EXPLORATION LLC	1/8+	904 535	N/A	N/A		N/A
10*16184	J	9-12-30	RAYMOND P RIEK AND GARDALEE RIECK	TH EXPLORATION LLC	1/8+	906 44	N/A	N/A	15	N/A
10*47051.318.7	1	9-12-30	REED O MILLER AND EFFIE M MILLER	TH EXPLORATION LLC	1/8+	904 598	N/A	N/A		N/A
10*47051.318.57	J	9-12-30	RHONDA L PALASOTA AND SAM A PALASOTA	TH EXPLORATION LLC	1/8+	905 620	N/A	N/A	"7	N/A
10*47051.318.11	J	9 -12-30	RICHARD TAYLOR	TH EXPLORATION LLC	1/8+	904 604	N/A	N/A		N/A
10*16137	J	9-12-30	RODNEY K. BANE & CATHIE J. BANE	TH EXPLORATION LLC	1/8+	906 41	N/A	N/A		N/A
10*16528	J	9-12-30	ROSELLA M HORR AND WILLARD L HORR	TH EXPLORATION LLC	1/8+	927 1	N/A	N/A	ŝ	N/A
10*47051.318.53	J	9-12-30	ROSEMARIE BERISFORD	TH EXPLORATION LLC	1/8+	905 610	N/A	N/A		N/A
10*47051.318.56	J	9-12-30	SALLY MERRICK	TH EXPLORATION LLC	1/8+	905 614	N/A	N/A	4 <u>1</u>	N/A
10°15461	J	9-12-30	SANDRA SUE HALL AND DAVID HALL	TH EXPLORATION LLC	1/8+	905 622	N/A	N/A	()	N/A
10*47051.318.49	J	9-12-30	SHARLA ROLLINS AND GARY ROLLINS	TH EXPLORATION LLC	1/8+	905 594	N/A	N/A	1,5	N/A
10*47051.318.32	J	9-12-30	SHARON KELLER JOEY KELLER JR	TH EXPLORATION LLC	1/8+	904 539	N/A	N/A		N/A
10°47051.318.50	J	9-12-30	SHEILA SIMMONS	TH EXPLORATION LLC	1/8+	905 606	N/A	N/A	â	N/A
10*47051.318.38	J	9-12-30	SHERWOOD MASON NILA JUNE MASON	TH EXPLORATION LLC	1/8+	905 448	N/A	N/A		N/A
10°17496	J	9-12-30	STACY L BARNHART	TH EXPLORATION LLC	1/8+	927 16	N/A	N/A		N/A
10*47051.318.44	1	9-12-30	STACY R BENNETT	TH EXPLORATION LLC	1/8+	905 596	N/A	N/A		N/A
10*16366	J	9-12-30	STEVEN P ROBERTS	TH EXPLORATION LLC	1/8+	905 628		N/A		N/A
10°16410	J	9-12-30	SUSAN I BAKER	TH EXPLORATION LLC	1/8+	905 638	N/A	N/A		N/A
10*47051.318.42	J	9-12-30	TARA E CAUSEY	TH EXPLORATION LLC	1/8+	905 586	N/A	N/A		N/A
10°16744	J	9-12-30	THE JENNIFER TEACHNOR GAFFEY LIVING TRUST DATED OCTOBER 30TH 2013	TH EXPLORATION LLC	1/8+	926 634		N/A	أعبت	N/A
10*17815	j	9-12-30	THE TESTAMENTARY TRUST OF CAREY B PAUL III	TH EXPLORATION LLC	1/8+	919 252	N/A	N/A	1-1	N/A
10*15682	j	9-12-30	THELMA W BIRDWELL	TH EXPLORATION LLC	1/8+	906 9		N/A	, -	N/A
10°15727	Ĵ	9-12-30	TIMOTHY LEE COLLEY	TH EXPLORATION LLC	1/8+	906 12	N/A	N/A	()	N/A
10°15497	J	9-12-30	TOM ALLEY	TH EXPLORATION LLC	1/8+	905 644	N/A	N/A	•	N/A
10*15685	J	9-12-30	TRACY RAND	TH EXPLORATION LLC	1/8+	906 4	N/A	N/A	-	N/A
10*15898	L	9-12-30	VICTOR E ALLEY JR AND DEBRA A ALLEY	TH EXPLORATION LLC	1/8+	926 647	N/A	N/A	46	N/A
10°16071	J	9-12-30	VIRGINIA LESLIE BERTRAM	TH EXPLORATION LLC	1/8+	901 370	N/A	N/A	Ó	N/A
10*16616	J	9-12-30	WILLIAM BRYAN COLLEY	TH EXPLORATION LLC	1/8+	913 628	N/A	N/A		N/A
10°47051.318.5	J	9-12-30	WILLIAM F EWART JR AND JOAN REED EWART	TH EXPLORATION LLC	1/8+	905 438	N/A	N/A		N/A
10*47051.318.31	J	9-12-30	WILLIAM RICHARD FOX	TH EXPLORATION LLC	1/8+	905 561	N/A	N/A	Lu	N/A
10°16606	L	9-12-30	WILLIAM T AND BARBARA W PAUL	TH EXPLORATION LLC	1/8+	919 252	N/A	N/A	\circ	N/A
10*47051.312.0	к	9-12-37	JAN GRIMES SIMNACHER LEONARD A SIMNACHER	TH EXPLORATION LLC	1/8+	904 472	N/A	N/A	F-4	N/A
10*47051.140.1	L	9-12-32	DAVID P CHAPMAN & DEBORAH BORCK-CHAPMAN	TH EXPLORATION LLC	1/8+	866 318		N/A		N/A
10*47051.140.2	Ĺ	9-12-32	DOROTHY SULLIVAN POA JAMES REID SULLIVAN	TH EXPLORATION LLC	1/8+	873 501		N/A	LL.	N/A
10*17555	м	9-14-18	AARON AND JANA K PARRY	TH EXPLORATION LLC	1/8+	924 113	N/A	N/A	LĹ.	N/A
10*17452	м	9-14-18	ALAN H & MARY K DEGARMO	TH EXPLORATION, LLC	1/8+	924 164	N/A	N/A	Ö	N/A
10*17139	м	9-14-18	ALICE G WEINER AND GERALD S WEINER	TH EXPLORATION LLC	1/8+	915 131	N/A	N/A		N/A
10*16183	м	9-14-18	ALLEN R L DAVIS AND DIANA LEE PATTERSON	TH EXPLORATION LLC	1/8+	906 285	•	N/A		N/A
10*17436	M	9-14-18	ANDREW M HOOVER AND DINAH R HOOVER	TH EXPLORATION LLC	1/8+	924 156	•	N/A		N/A
10*16239	M	9-14-18	ANGELA L OLDFIELD AND KENNETH W OLDFIELD	TH EXPLORATION LLC	1/8+	906 287	N/A	N/A		N/A
10*17880	м	9-14-18	ANNA M WRIGHT	TH EXPLORATION, LLC	1/8+	924 586	•	N/A		N/A
10*16443	M	9-14-18	BARBARA BROWN CHAMBERS	TH EXPLORATION LLC	1/8+	924 621		N/A		N/A
10*16018	M	9-14-18	BARBARA MCFADDEN ALBRIGHT	TH EXPLORATION LLC	1/8+	906 262	N/A	N/A		N/A

Operator's Well No. <u>Heaven Hill 3 - 5HM</u>

Lease Name or No	Tag	Parcel	Grantor, Lessor, etc.	Grantee, Lessee, etc.	Royalty	Deed Book/F	-	Assignment	Assignment	-	Assignment
10*17708	M	9-14-18	BETTY LOU NOBLE	TH EXPLORATION LLC TH EXPLORATION, LLC	1/8+	923 923	127 480	N/A N/A	N/A	Ë	N/A
10*17612 10*16240	M	9-14-18 9-14-18	BEVERLY A LEDBETTER BONNIE SUE PATTERSON SWISHER	TH EXPLORATION, LLC	1/8+ 1/8+	925	480 289	N/A N/A	N/A N/A	Ď.	N/A N/A
10*17830	M M	9-14-18	BRIAN AND MELINDA MASTERS	TH EXPLORATION LLC	1/8+	925	319	N/A	N/A	S	N/A
10*16031	M	9-14-18	CARL J CHMIELEWSKI AND KATHLEEN A CHMIELEWSKI	TH EXPLORATION LLC	1/8+	906	266	N/A	N/A		N/A
10*17613	M	9-14-18	CARLTON DOBBS JR AND MIKHAIL PROKOPENKO	TH EXPLORATION LLC	1/8+	924	120	N/A	N/A		N/A
10*16444	м	9-14-18	CATHERINE ELLEN CHAMBERS	TH EXPLORATION LLC	1/8+	924	623	N/A	N/A	1	N/A
10*16083	м	9-14-18	CECIL HARRY LILLY, III AND PAMELA KAY KNIGHT LILLY	TH EXPLORATION LLC	1/8+	912	47	N/A	N/A	15	N/A
10*17771	м	9-14-18	CHARLES AND LISA WARRICK	TH EXPLORATION, LLC	1/8+	923	477	N/A	N/A		N/A
10°16535	м	9-14-18	CHARLES E CARSON AND MARY KAY CARSON	TH EXPLORATION LLC	1/8+	906	420	N/A	N/A	`	N/A
10°17396	м	9-14-18	CHRISTINE L KIDD	TH EXPLORATION LLC	1/8+	924	158	N/A	N/A		N/A
10°16486	м	9-14-18	DAVID ALAN WILKINSON AND PATRICIA LYNN WILKINSON	TH EXPLORATION LLC	1/8+	924	180	N/A	N/A	(A	N/A
10*17514	м	9-14-18	DAVID DOBBS	TH EXPLORATION, LLC	1/8+	923	489	N/A	N/A	(1)	N/A
10°17528	м	9-14-18	DEAN E GARRISON	TH EXPLORATION LLC	1/8+	923	535	N/A	N/A	\$ T	N/A
10°17487	м	9-14-18	DEBORAH R MOKOSH	TH EXPLORATION LLC	1/8+	924	166	N/A	N/A	(5	N/A
10*17711	M	9-14-18	DEBRA A WENNEMAN AND KURT J WENNEMAN	TH EXPLORATION LLC	1/8+	923	520	N/A	N/A	· · · ·	N/A
10*16995	M	9-14-18	DIANE ELSIE RAMSEY	TH EXPLORATION LLC	1/8+	924	146	N/A	N/A		N/A
10*17579	M	9-14-18	DON COFFIELD & GLENDA DOBBS	TH EXPLORATION, LLC	1/8+	923	525	N/A	N/A	Q	N/A
10*17563	M	9-14-18	DONALD L WOOD	TH EXPLORATION LLC	1/8+	923	523	N/A	N/A		N/A
10*16953	M	9-14-18	DONALD T AND JEAN K HOGAN	TH EXPLORATION LLC	1/8+	924 907	140 429	N/A	N/A		N/A
10*16582	M	9-14-18	DORA BROCK BRAMMER DOUGLAS C AND GWENDLYN D LEWTON	TH EXPLORATION LLC TH EXPLORATION LLC	1/8+ 1/8+	907	429	N/A N/A	N/A N/A	虹	N/A N/A
10*16445	M M	9-14-18 9-14-18		TH EXPLORATION LLC	1/8+	925	475	N/A N/A	N/A N/A		N/A N/A
10°16511 10°17766	M	9-14-18		TH EXPLORATION, LLC	1/8+	923	475	N/A	N/A N/A		N/A
10*17766	M	9-14-18	ERIC S DOBBS	TH EXPLORATION LLC	1/8+	902	68	N/A	N/A		N/A
10*16835	M	9-14-18		TH EXPLORATION LLC	1/8+	924	188	N/A	N/A	14	N/A
10*16182	M	9-14-18	FIRST CHRISTIAN CHURCH OF MOUNDSVILLE BY ROGER FRANCIS AND ROBERT ALBERT TRUSTEES	TH EXPLORATION LLC	1/8+	906	283	N/A	N/A		N/A
10*16017	M	9-14-18		TH EXPLORATION LLC	1/8+	906	260	N/A	N/A	Ć	N/A
10*15730	м	9-14-18		TH EXPLORATION LLC	1/8+	906	256	N/A	N/A		N/A
10*16442	M	9-14-18	FRED T AND JERRY L CHAMBERS	TH EXPLORATION LLC	1/8+	924	174	N/A	N/A		N/A
10*17448	M	9-14-18	FREDERICK L HERVEY AND CATHY J HERVEY	TH EXPLORATION LLC	1/8+	924	162	N/A	N/A		N/A
10*16948	м	9-14-18	FREDERICK M LEWTON	TH EXPLORATION LLC	1/8+	924	136	N/A	N/A	1. s.	N/A
10°17209	м	9-14-18	GAYLE S SHANNON	TH EXPLORATION LLC	1/8+	924	168	N/A	N/A	()	N/A
10*16441	м	9-14-18	GEORGE FRANKLIN AND NANCY ANN REED	TH EXPLORATION LLC	1/8+	924	619	N/A	N/A	:	N/A
10*17515	м	9-14-18	GLADYS E DOBBS	TH EXPLORATION LLC	1/8+	923	541	N/A	N/A	i. I	N/A
10*17769	м	9-14-18	GLADYS FRAZIER KING	TH EXPLORATION, LLC	1/8+	923	492	N/A	N/A	LЦ	N/A
10*17504	М	9-14-18	GREGG ALAN MILLER AND BETH ANN MILLER	TH EXPLORATION LLC	1/8+	924	118	N/A	N/A	(<u>)</u>	N/A
10°17675	м	9-14-18	GREGORY D & CAROLYN J WIBLE	TH EXPLORATION, LLC	1/8+	923	507	N/A	N/A	F -4	N/A
10*16580	м	9-14-18		TH EXPLORATION LLC	1/8+	907	480	N/A	N/A		N/A
10*17289	м	9-14-18		TH EXPLORATION LLC	1/8+	924	170	N/A	N/A	66	N/A
10°17879	м	9 -14-18		TH EXPLORATION, LLC	1/8+	924	588	N/A	N/A	1.	N/A
10*16581	м	9 -14-18		TH EXPLORATION LLC	1/8+	907	489	N/A	N/A		N/A
10°17674	M	9-14-18		TH EXPLORATION, LLC	1/8+	923	505	N/A	N/A	()	N/A
10*16540	M	9-14-18		TH EXPLORATION LLC	1/8+	924	184	N/A	N/A	2	N/A
10*17676	м	9-14-18		TH EXPLORATION, LLC TH EXPLORATION LLC	1/8+ 1/8+	923 906	513 230	N/A N/A	N/A		N/A
10*47051.325.4	M	9-14-18		TH EXPLORATION LLC	1/8+	914	230 519	N/A	N/A N/A		N/A N/A
10°17731 10°17671	M	9-14-18 9-14-18		TH EXPLORATION LLC	1/8+	923	484	N/A	N/A N/A		N/A N/A
10*16882	M	9-14-18		TH EXPLORATION LLC	1/8+	924	190	N/A	N/A		N/A
10*16569	M	9-14-18		TH EXPLORATION LLC	1/8+	907	425	N/A	N/A		N/A
10*17503	M	9-14-18		TH EXPLORATION LLC	1/8+	924	122	N/A	N/A		N/A
10*16950	M	9-14-18		TH EXPLORATION LLC	1/8+	924	134	N/A	N/A		N/A
10*16532	м	9-14-18		TH EXPLORATION LLC	1/8+	906	459	N/A	N/A		N/A
10*16285	M	9-14-18		TH EXPLORATION LLC	1/8+	906	291	N/A	N/A		N/A
10*16483	M	9-14-18		TH EXPLORATION LLC	1/8+	924	178	N/A	N/A		N/A
10*16966	м	9-14-18		TH EXPLORATION LLC	1/8+	913	377	N/A	N/A		N/A
10*17885	M	9-14-18		TH EXPLORATION, LLC	1/8+	924	540	N/A	N/A		N/A
10*17582	M	9-14-18		TH EXPLORATION LLC	1/8+	924	124	N/A	N/A		N/A
10°16030	м	9-14-18	JOSEPH F CHMIELEWSKI AND SANDRA CHMIELEWSKI	TH EXPLORATION LLC	1/8+	906	264	N/A	N/A		N/A
10*47051.325.1	м	9-14-18	JUDITH A LEWANDOSKY AND ALAN E LEWANDOSKY	TH EXPLORATION LLC	1/8+	906	225	N/A	N/A		N/A
10*16993	м	9-14-18	JULIA HOOVER	TH EXPLORATION LLC	1/8+	924	150	N/A	N/A		N/A

WW-6A1 Supplement

WW-6A1 Supplement

047-051-01948

Lease Name or No 10*17517	Tag M	Parcei 9-14-18	Grantor, Lessor, etc. JULIO ENRIQUE & DEBRA K TORRES	Grantee, Lessee, etc. TH EXPLORATION, LLC	Royalty 1/8+	Deed Book/Pa 923 5	ge Assignmer 37 N/A	nt Assignment N/A	Assignment N/A
10*16085	M			TH EXPLORATION LLC	1/8+		43 N/A	N/A	N/A
10*16086	M	9-14-18	KATHARYN DAY LILLY	TH EXPLORATION LLC	1/8+		72 N/A	N/A	N/A
10*16531	M		KATHY DOBBS WELLS	TH EXPLORATION LLC	1/8+	906 4	72 N/A	N/A	N/A
10*17658	M		KENNETH R DOBBS	TH EXPLORATION, LLC	1/8+		03 N/A	N/A	N/A
10*16537	M	9-14-18	KIM D BOWEN AND MADONNA M BOWEN	TH EXPLORATION LLC	1/8+		15 N/A	N/A	N/A
10*15752	M	9-14-18	KIM O CHAMBERS AND DEBRA CHAMBERS	TH EXPLORATION LLC	1/8+	906 2	58 N/A	N/A	N/A
10*16180	M	9-14-18	LARRY L CHAMBERS	TH EXPLORATION LLC	1/8+	906 2	80 N/A	N/A	N/A
10*17131	M	9-14-18		TH EXPLORATION LLC	1/8+	924 1	54 N/A	N/A	N/A
10*16726	M	9-14-18		TH EXPLORATION LLC	1/8+	924 1	82 N/A	N/A	N/A
10*16576	M		LINDA A MINER AND MICHAEL W MINER	TH EXPLORATION LLC	1/8+	907 4	84 N/A	N/A	N/A
10*16992	M	9-14-18	LINDA C ABRAHAM	TH EXPLORATION LLC	1/8+	924 1	48 N/A	N/A	N/A
10*17520	м	9-14-18	LUCY P SULLIVAN	TH EXPLORATION LLC	1/8+	923 5	33 N/A	N/A	N/A
10*17559	м	9-14-18	MARVIN JERRY BLAKE AND LINDA D BLAKE	TH EXPLORATION LLC	1/8+	923 5	28 N/A	N/A	N/A
10*16087	м	9-14-18	MARY PENELOPE LILLY MURPHY	TH EXPLORATION LLC	1/8+	912	41 N/A	N/A	' N/A
10*17516	м	9-14-18	MARY V DOBBS	TH EXPLORATION LLC	1/8+	923 5	39 N/A		N/A
10*17505	м	9-14-18	MICHAEL R & LEANNE DOBBS	TH EXPLORATION, LLC	1/8+	924 1	16 N/A	N/A 🕻) N/A
10*47051.325.3	м	9-14-18	NICHOLAS D PAVLIK AND GLORIA K PAVLIK	TH EXPLORATION LLC	1/8+	906 2	28 N/A	N/A 🕻	N/A
10*16181	м	9-14-18	NORMA CHRISTINE WHIPP AND GERALD WAYNE BLACK	TH EXPLORATION LLC	1/8+	906 2	81 N/A	N/A	N/A
10*16144	м	9-14-18		TH EXPLORATION LLC	1/8+	906 2	78 N/A	N/A ¥	N/A
10*17580	м	9-14-18	PAUL CRAIG CUNNINGHAM	TH EXPLORATION LLC	1/8+	923 5	30 N/A	N/A	NI/A
10*17615	м	9-14-18	PAULA JO WRIGHT	TH EXPLORATION, LLC	1/8+	923 4	82 N/A	N/A	
10*17581	м	9-14-18	PAULA WEIRES	TH EXPLORATION LLC	1/8+	923 4	86 N/A	N/A	N/A
10*47051.325.8	м	9-14-18	RICK PAVLIK	TH EXPLORATION LLC	1/8+	906 2	39 N/A	N/A ,	, N/A
10°16570	м	9-14-18	ROBERT D BOWEN AND MARCIA M R BOWEN	TH EXPLORATION LLC	1/8+	907 4	20 N/A		
10*17878	м	9-14-18	ROBERT E & SARAH M ROUSH	TH EXPLORATION, LLC	1/8+	924 5	90 N/A	N/A	
10*17413	м	9-14-18	ROBERT M CHAMBERS AND CHARLOTTE A CHAMBERS	TH EXPLORATION LLC	1/8+	924 1	60 N/A	N/A	N/A
10*17129	м	9-14-18	ROBERTA JANE PARKINSON	TH EXPLORATION LLC	1/8+	924 1	42 N/A	N/A	N/A
10*17700	м	9-14-18	ROGER L & MARILYN L GARRISON	TH EXPLORATION, LLC	1/8+	923 4	72 N/A	N/A	
10*17616	м	9-14-18	RONALD & ELIZABETH DOBBS	TH EXPLORATION, LLC	1/8+	924 1	07 N/A	N/A 43	
10°15477	м	9-14-18	RONALD A WYCINSKI	TH EXPLORATION LLC	1/8+	906 2	41 N/A	N/A C	N/A
10*16680	м	9-14-18	RONALD J AND JENNIFER CHAMBERS FICCA	TH EXPLORATION LLC	1/8+	924 1	86 N/A	N/A	N/A
10°16990	м	9-14-18	ROSEMARY H BEAVERS	TH EXPLORATION LLC	1/8+	924 1	52 N/A		N/A
10°17664	м	9-14-18	RUDOLPH H PARSONS	TH EXPLORATION, LLC	1/8+	923 5	11 N/A	N/A	N/A
10°16952	м	9-14-18	RUSSELL D HERVEY	TH EXPLORATION LLC	1/8+	924 1	32 N/A	N/A 44	N/A
10°47051.325.5	м	9-14-18	SAMUEL ALAN MCCORD AND WINIFRED A MCKEE	TH EXPLORATION LLC	1/8+	906 2	32 N/A	N/A	N/A
10°16733	м	9-14-18	SARAH L BISHOP	TH EXPLORATION LLC	1/8+	924 1	72 N/A	N/A	N/A
10*47051.325.7	м	9-14-18	SHERON JONES	TH EXPLORATION LLC	1/8+	906 2	37 N/A	N/A 🤤	N/A
10°16533	м	9-14-18	SHIRLEY ANN DOBBS	TH EXPLORATION LLC	1/8+	906 4	69 N/A	N/A (D	N/A
10°17703	м	9-14-18	SHIRLEY N COX	TH EXPLORATION, LLC	1/8+	923 4	98 N/A	N/A	N/A
10*16949	м	9-14-18	STEVEN R AND BRIANNE L UTT	TH EXPLORATION LLC	1/8+		38 N/A	N/A EL	N/A
10*17701	м	9-14-18	SUE ANN WORD	TH EXPLORATION, LLC	1/8+	923 4	70 N/A	N/A CO	N/A
10*17702	м	9-14-18	TAMMY BETH RAMSEY	TH EXPLORATION, LLC	1/8+	925 5	00 N/A	N/A 4	N/A
10*16967	м	9-14-18	TARA JEANNE MINOR AND JENNIFER A KNAPP	TH EXPLORATION LLC	1/8+		12 N/A		N/A
10°16534	м	9-14-18	TERRY LEE LASAVAGE	TH EXPLORATION LLC	1/8+		43 N/A	N/A	N/A
10*17667	м	9-14-18	THOMAS BRIAN WARRICK	TH EXPLORATION, LLC	1/8+		09 N/A	17/A L_1	N/A
10°47051.325.6	м	9-14-18	THOMAS O MCCORD	TH EXPLORATION LLC	1/8+		35 N/A	N/A	N/A
10°47051.325.2	м	9-14-18	TIMMY LEE STOUT AND DOROTHY MARIE STOUT	TH EXPLORATION LLC	1/8+		22 N/A	N/A LL	N/A
10*17560	м	9-14-18		TH EXPLORATION LLC	1/8+	924 1	10 N/A	N/A 65	N/A
10*17134	м	9-14-18	UNITED CHRISTIAN MISSIONARY SOCIETY	TH EXPLORATION LLC	1/8+		44 N/A	N/A	N/A
10°17617	м	9-14-18	UNITED DISCIPLES OF CHRIST CHURCH	TH EXPLORATION LLC	1/8+		29 N/A	N/A	N/A
10*17881	м	9-14-18	WAYLON L & ANGELA J MURPHEE	TH EXPLORATION, LLC	1/8+	924 5	55 N/A	N/A	N/A
10°16490	м	9-14-18	WILLIAM H AND MERRY C COTTON	TH EXPLORATION LLC	1/8+		76 N/A	N/A	N/A
10*17767	м	9-14-18		TH EXPLORATION, LLC	1/8+		74 N/A	N/A	N/A
10*16965	м	9-14-18	WILLIAM L WRIGHT AND CAROLINA WRIGHT	TH EXPLORATION LLC	1/8+		24 N/A	N/A	N/A
10°17452	N	9-15-3	ALAN H & MARY K DEGARMO	TH EXPLORATION, LLC	1/8+		.64 N/A	N/A	N/A
10°17436	Ν	9-15-3	ANDREW M HOOVER AND DINAH R HOOVER	TH EXPLORATION LLC	1/8+		56 N/A	N/A	N/A
10*16239	Ν	9-15-3	ANGELA L OLDFIELD AND KENNETH W OLDFIELD	TH EXPLORATION LLC	1/8+		87 N/A	N/A	N/A
10*16443	Ν	9-15-3	BARBARA BROWN CHAMBERS	TH EXPLORATION LLC	1/8+		21 N/A	N/A	N/A
10*16018	N	9-15-3	BARBARA MCFADDEN ALBRIGHT	TH EXPLORATION LLC	1/8+		62 N/A	N/A	N/A
10*16444	N	9-15-3	CATHERINE ELLEN CHAMBERS	TH EXPLORATION LLC	1/8+	924 6	23 N/A	N/A	N/A

10°16486 9-15-3 1/8+ 924 166 N/A N/A 10°17487 Ν 9-15-3 DEBORAH R MOXOSH TH EXPLORATION U.C. 5 N/A 1/8+ 924 146 N/A N/A 10*16995 N 9.15-3 DIANE FLSIE RAMSEY TH EXPLORATION LLC N/A 523 1/8+ 923 N/A N/A TH EXPLORATION LLC 10*17563 N 9-15-3 DONALD L WOOD N/A 140 N/A N/A 1/8+ 924 DONALD T AND JEAN K HOGAN TH EXPLORATION LLC N/A 10*16953 N 9-15-3 200 907 429 N/A N/A TH EXPLORATION LLC 1/8+10*16582 Ν 9-15-3 DORA BROCK BRAMMER N/A 1/8+ 925 123 N/A N/A 9-15-3 DOUGLAS C AND GWENDLYN D LEWTON TH EXPLORATION LLC N/A 10*16445 N TH EXPLORATION LLC 1/8+ 906 475 N/A N/A N/A 10*16511 9-15-3 DOUGLAS & BOWEN N In TH EXPLORATION LLC 1/8+ 924 188 N/A N/A N/A 10*16835 N 9-15-3 ERNEST CARL AUGUSTINE JR FIRST CHRISTIAN CHURCH OF MOUNDSVILLE BY ROGER FRANCIS AND ROBERT ALBERT TRUSTEES TH EXPLORATION LLC 1/8+ 906 283 N/A N/A 115 N/A 10*16182 Ν 9-15-3 TH EXPLORATION LLC 1/8+ 906 260 N/A N/A N/A 10*16017 Ν 9-15-3 FLOYD A MCFADDEN TH EXPLORATION LLC 1/8+ 924 174 N/A N/A N/A FRED T AND JERRY L CHAMBERS 10*16442 Ν 9-15-3 162 202 FREDERICK L HERVEY AND CATHY J HERVEY TH EXPLORATION LLC 1/8+ 924 N/A N/A N/A 10*17448 Ν 9-15-3 1/8+ 924 136 N/A FREDERICK M LEWTON TH EXPLORATION LLC N/A N/A 10*16948 Ν 9-15-3 TH EXPLORATION LLC 1/8+ 924 168 N/A N/A N/A GAVLES SHANNON 10*17209 Ν 9-15-3 ST. 1/8+ 924 619 N/A N/A GEORGE FRANKLIN AND NANCY ANN REED TH EXPLORATION LLC N/A 10*16441 Ν 9-15-3 1/8+ 923 507 N/A N/A GREGORY D & CAROLYN I WIBLE TH EXPLORATION, LLC N/A 10*17675 Ν 9-15-3 TH EXPLORATION LLC 1/8+ 907 480 N/A N/A N/A HAROLD C MCEADDEN 10*16580 Ν 9-15-3 HAROLD R HUNT JR AND ELIZABETH A HUNT TH EXPLORATION LLC 1/8+ 924 170 N/A N/A N/A 10*17289 Ν 9.15.3 14 TH EXPLORATION LLC 1/8+ 907 489 N/A N/A Ν 9-15-3 HELEN L SCHILLING N/A 10*16581 HOWARD L & BETH E WOOD TH EXPLORATION, LLC 1/8+ 923 505 N/A N/A N/A 10*17674 N 9-15-3 (\mathbf{b}) TH EXPLORATION LLC 1/8+ 924 184 N/A N/A N/A JAMES A WINTER AND CONNIE G WINTER 10*16540 Ν 9-15-3 TH EXPLORATION LLC 1/8+ 906 230 N/A N/A N/A Ν 9-15-3 JAMES H WHITE AND RITA FRANKS WHITE 10*47051 325 4 1/8+ 914 519 JAMES J MCGHEE AND JEANNINE CHAMBERS MCGHEE TH EXPLORATION LLC N/A N/A N/A 10*17731 Ν 9-15-3 L 1/8+ 907 425 JANICE C BALE TH EXPLORATION LLC N/A N/A N/A 10*16569 Ν 9-15-3 1/8+ 924 134 N/A 0 N/A 10*16950 N 9-15-3 JAY E AND CECILIA E LEWTON TH EXPLORATION LLC N/A 1/8+ 906 459 N/A N/A 10*16532 N 9-15-3 IFAN ANN MCFADDEN TH EXPLORATION LLC N/A 1/8+ 291 JOHN A SHUTZ AND CYNTHIA J SHUTZ TH EXPLORATION LLC 906 N/A N/A N/A 10*16285 N 9-15-3 TH EXPLORATION LLC 1/8+ 924 178 N/A N/A JOHN C AND BARBARA H WINTER N/A 10*16483 Ν 9-15-3 lυ 1/8+906 225 N/A N/A TH EXPLORATION LLC JUDITH A LEWANDOSKY AND ALAN E LEWANDOSKY N/A 10*47051.325.1 N 9-15-3 TH EXPLORATION LLC 1/8+ 924 150 N/A N/A ز) N/A 10*16993 N 9-15-3 JULIA HOOVER TH EXPLORATION LLC 1/8+ 907 415 N/A N/A NI/A 10*16537 N 9-15-3 KIM D BOWEN AND MADONNA M BOWEN 1 TH EXPLORATION LLC 1/8+ 906 258 N/A N/A N/A 10*15752 Ν 9-15-3 KIM O CHAMBERS AND DEBRA CHAMBERS TH EXPLORATION LLC 1/8+ 906 280 N/A N/A 9-15-3 LARRY L CHAMBERS N/A 10*16180 N in the second TH EXPLORATION LLC 1/8+ 924 154 N/A N/A N/A 9-15-3 LAURA E TOTTEN AND LONNIE R TOTTEN 10*17131 Ν TH EXPLORATION LLC 1/8+ 924 182 N/A N/A N/A 9-15-3 LESLY K WHITE 10*16726 Ν TH EXPLORATION LLC 1/8+ 907 484 N/A N/A N/A 9-15-3 LINDA A MINER AND MICHAEL W MINER 10*16576 N 1/8+ TH EXPLORATION LLC 924 148 N/A N/A N/A 1.1 10*16992 Ν 9-15-3 LINDA C ABRAHAM 1/8+ 228 NICHOLAS D PAVLIK AND GLORIA K PAVLIK TH EXPLORATION LLC 906 N/A N/A N/A 10*47051.325.3 Ν 9-15-3 TH EXPLORATION LLC 1/8+ 906 281 N/A N/A N/A NORMA CHRISTINE WHIPP AND GERALD WAYNE BLACK 10*16181 Ν 9-15-3 TH EXPLORATION LLC 1/8+ 906 278 N/A N/A N/A 10*16144 Ν 9-15-3 PATTIE S MADRID TH EXPLORATION LLC 1/8+ 906 239 N/A N/A N/A 10*47051.325.8 Ν 9-15-3 RICK PAVI IK 1/8+ 907 420 N/A TH EXPLORATION LLC N/A N/A ROBERT D BOWEN AND MARCIA M R BOWEN 10*16570 N 9-15-3 TH EXPLORATION LLC 1/8+ 924 160 N/A N/A N/A Ν ROBERT M CHAMBERS AND CHARLOTTE A CHAMBERS 10*17413 9-15-3 TH EXPLORATION LLC 1/8+ 924 142 N/A N/A ROBERTA JANE PARKINSON N/A 10*17129 Ν 9-15-3 TH EXPLORATION LLC 1/8+ 924 186 N/A N/A N 9-15-3 RONALD J AND JENNIFER CHAMBERS FICCA N/A 10*16680 N ROSEMARY H BEAVERS TH EXPLORATION LLC 1/8+ 924 152 N/A N/A N/A 9-15-3 10*16990 N TH EXPLORATION LLC 1/8+ 924 132 N/A N/A N/A RUSSELL D HERVEY 10*16952 9-15-3 SAMUEL ALAN MCCORD AND WINIFRED A MCKEE TH EXPLORATION LLC 1/8+ 906 232 N/A N/A N/A N 9-15-3 10*47051.325.5 TH EXPLORATION LLC 1/8+ 924 172 N/A N/A N/A Ν SARAH L BISHOP 9-15-3 10*16733 TH EXPLORATION LLC 1/84 906 237 N/A N/A N/A Ν SHERON JONES 10*47051.325.7 9-15-3 1/84 924 138 N/A TH EXPLORATION LLC N/A N/A 10*16949 N 9-15-3 STEVEN R AND BRIANNE L UTT TH EXPLORATION, LLC 1/84 923 470 N/A 10*17701 N 9-15-3 SUE ANN WORD N/A N/A 1/8+ 500 N 9-15-3 TAMMY BETH RAMSEY TH EXPLORATION, LLC 925 N/A N/A N/A 10*17702 TH EXPLORATION LLC 1/8+ 906 443 N/A Ν 9-15-3 TERRY LEE LASAVAGE N/A N/A 10°16534 1/8+ 906 235 N/A TH EXPLORATION LLC N/A N/A Ν 9-15-3 THOMAS O MCCORD 10*47051.325.6 TH EXPLORATION LLC 1/8+ 974 144 N/A UNITED CHRISTIAN MISSIONARY SOCIETY N/A N/A 10*17134 Ν 9-15-3 1/8+ 129 N/A TH EXPLORATION LLC 924 N/A UNITED DISCIPLES OF CHRIST CHURCH N/A 10*17617 Ν 9-15-3 1/8+ 924 176 N/A TH EXPLORATION LLC N/A N/A 10*16490 N 9-15-3 WILLIAM H AND MERRY C COTTON

WW-6A1 Supplement

Tag

Ν

N

Ν

Parcel

9-15-3

9-15-3

Grantor, Lessor, etc.

CHRISTINE L KIDD

CHARLES E CARSON AND MARY KAY CARSON

DAVID ALAN WILKINSON AND PATRICIA LYNN WILKINSON

Lease Name or No

10*16535

10*17396

047-051-01948

Royalty

1/8+

1/8+

1/8+

Deed Book/Page

420

158

180

906

924

924

Assignment

N/A

N/A

N/A

Grantee, Lessee, etc.

TH EXPLORATION LLC

TH EXPLORATION LLC

TH EXPLORATION U.C.

Operator's Well No. Heaven Hill 3 - 5HM

13

Assignment

N/A

N/A

N/A

Assignment

N/A

N/A

N/A

AFFIDAVIT



STATE OF TEXAS	ş
	§ SS
COUNTY OF TARRANT	ş

On this <u>184</u> day of <u>0 ctober</u>, 2016, before me, the undersigned authority, personally appeared David D. Kalish ("Affiant") who being first duly sworn under oath, deposes and saith:

- TH Exploration, LLC, TH Exploration II, LLC and TH Exploration III, LLC are wholly owned subsidiaries of THQ Appalachia I, LLC.
- Tug Hill Operating, LLC provides oil and gas operations services to THQ Appalachia I, LLC under an Operating Services Agreement dated July 23, 2014.
- David D. Kalish, the Affiant, is the Vice President of Tug Hill Operating, LLC, THQ Appalachia I, LLC, TH Exploration, LLC, TH Exploration II, LLC and TH Exploration III, LLC, and;
- 3. Tug Hill Operating, LLC is authorized to operate and maintain the assets owned by THQ Appalachia I, LLC, including, as referenced above, TH Exploration, LLC, TH Exploration II, LLC, and TH Exploration III, LLC, including oil and gas leases, wells, pipelines, surface facilities, and other all other assets that support the business of THQ Appalachia I, LLC, and;
- Specifically, Tug Hill Operating, LLC is authorized to submit and obtain well work permits and carry out all activities pursuant to such work permits for assets owned by TH Exploration, LLC, TH Exploration II, LLC, TH Exploration III, LLC.

FURTHER, AFFIANT SAITH NOT.

IN WITNESS WHEREOF, we have hereunto set our hands and seals this 18th day of October, 2016.

Affiant: David D. Kalish

JURAT

STATE OF TEXAS COUNTY OF TARRANT Jan Pest MARSHALL County 03:44:28 PM Instrument No 1416299 Date Recorded 10/19/2016 Document Type MIS Pages Recorded 1 Bock-Page 28-62 Recording Fee \$5.00 Additional \$6.00

Sworn and subscribed to (or affirmed) before me on this, the 18th day of Detaber, 2016, by David D. Kalish

IN WITNESS WHEREOF, I hereunto set my hand and official seal.

§ § SS



My Commission Expires: 10 - 05 - 2020 Signature/Notary Public: Name/Notary Public (Print): Kobin

OFFICE OF OIL AND GAS JUL 07 2017

09/15/2017



June 28, 2017

WV Department of Environmental Protection Office of Oil & Gas 601 57th Street, SE Charleston, WV 25304 Attention: Laura Adkins

RE: Heaven Hill 3-5HM

Subject: Marshall County Route 21/9 and 21 Road Crossing Letter

Dear Laura:

Tug Hill Operating, LLC (THO) hereby submits this letter as confirmation that THO has obtained the right to drill, extract and produce the minerals under Marshall County Route 21/9 and 21 in the area reflected on the Heaven Hill 3-5HM well plat. THO has conducted a full title search in the relevant Court House to confirm its ownership under said County Routes and is not currently aware of any recorded document that would suggest an ownership other than THO.

If your office has any questions or concerns regarding the contents of this letter, please do not hesitate to contact me directly at 304-376-0111, or by email at amiller@tug-hillop.com.

Sincerely,

any tille

Amy Miller Permit Specialist – Appalachia Region Cell 304-376-0111 Email: amiller@tug-hillop.com

的论论和重新

WITTLE OF WILL AND UNS JUL OF 2017

STATE OF WEST VIRGINIA DEPARTMENT OF ENVIRONMENTAL PROTECTION, OFFICE OF OIL AND GAS <u>NOTICE CERTIFICATION</u>

Date of Notice Certification: 07/06/2017

API No. 47- 051 -Operator's Well No. Heaven Hill 3-5HM Well Pad Name: Heaven Hill 3

Notice has been given:

Pursuant to the provisions in West Virginia Code § 22-6A, the Operator has provided the required parties with the Notice Forms listed below for the tract of land as follows:

State:	West Virginia	UTM NAD 83 Easting:	526,250.98
County:	Marshall	Northing:	4,406,558.99
District:	Meade	Public Road Access:	Yeater Lane (Co. Rt. 21/11)
Quadrangle:	Glen Easton 7.5'	Generally used farm name:	Ricky L. Whitlatch
Watershed:	(HUC 10) Fish Creek		

Pursuant to West Virginia Code § 22-6A-7(b), every permit application filed under this section shall be on a form as may be prescribed by the secretary, shall be verified and shall contain the following information: (14) A certification from the operator that (i) it has provided the owners of the surface described in subdivisions (1), (2) and (4), subsection (b), section ten of this article, the information required by subsections (b) and (c), section sixteen of this article; (ii) that the requirement was deemed satisfied as a result of giving the surface owner notice of entry to survey pursuant to subsection (a), section ten of this article six-a; or (iii) the notice requirements of subsection (b), section sixteen of this article were waived in writing by the surface owner; and Pursuant to West Virginia Code § 22-6A-11(b), the applicant shall tender proof of and certify to the secretary that the notice requirements of section ten of this article have been completed by the applicant.

Pursuant to West Virginia Code § 22-6A, the Operator has attached proof to this Notice Certification that the Operator has properly served the required parties with the following:	
*PLEASE CHECK ALL THAT APPLY	OOG OFFICE USE ONLY
□ 1. NOTICE OF SEISMIC ACTIVITY or ■ NOTICE NOT REQUIRED BECAUSE NO SEISMIC ACTIVITY WAS CONDUCTED	RECEIVED/
■ 2. NOTICE OF ENTRY FOR PLAT SURVEY or □ NO PLAT SURVEY WAS CONDUCTED	RECEIVED
□ 3. NOTICE OF INTENT TO DRILL or ■ NOTICE NOT REQUIRED BECAUSE NOTICE OF ENTRY FOR PLAT SURVEY WAS CONDUCTED or	RECEIVED/ NOT REQUIRED
U WRITTEN WAIVER BY SURFACE OWNER (PLEASE ATTACH)	
4. NOTICE OF PLANNED OPERATION	RECEIVED
5. PUBLIC NOTICE	RECEIVED
6. NOTICE OF APPLICATION	C RECEIVED

Required Attachments:

The Operator shall attach to this Notice Certification Form all Notice Forms and Certifications of Notice that have been provided to the required parties and/or any associated written waivers. For the Public Notice, the operator shall attach a copy of the Class II Legal Advertisement with publication date verification or the associated Affidavit of Publication. The attached Notice Forms and Certifications of Notice shall serve as proof that the required parties have been noticed as required under West Virginia Code § 22-6A. Pursuant to West Virginia Code § 22-6A-11(b), the Certification of Notice to the person may be made by affidavit of personal service, the return receipt card or other postal receipt for certified mailing.

DEFICE OF OIL AND GAS JUL OT 2017

Certification of Notice is hereby given:

THEREFORE, I Amy L. Miller QUY have read and understand the notice requirements within West Virginia Code § 22-6A. I certify that as required under West Virginia Code § 22-6A, I have served the attached copies of the Notice Forms, identified above, to the required parties through personal service, by registered mail or by any method of delivery that requires a receipt or signature confirmation. I certify under penalty of law that I have personally examined and am familiar with the information submitted in this Notice Certification and all attachments, and that based on my inquiry of those individuals immediately responsible for obtaining the information, I believe that the information is true, accurate and complete. I am aware that there are significant penalties for submitting false information, including the possibility of fine and imprisonment.

Well Operator:	Tug Hill Operating, LLC	Address:	380 Southpointe Blvd, Southepointe Plaza II, Suite 200
By:	Amy L. Miller		Canonsburg, PA 15317
Its:	Permit Specialist - Appalachia	Facsimile:	724-338-2030
Telephone:	724-749-8388	Email:	amiller@tug-hillop.com
			animo (etag milop:00m

COMMONWEALTOTORYPENNSYLVANIA	Subscribed and sworn before me this 6th day of July, 2017
NOTARIAL SEAL Jennifer Lupi, Notary Public Cecil Twp., Washington County My Commission Expires March 12, 2018	Jennifer Jupi Notary Public
MEMBER, PENNSYLVANIA ASSOCIATION OF NOTARIES	My Commission Expires MOVCA 161 COLX

Oil and Gas Privacy Notice:

The Office of Oil and Gas processes your personal information, such as name, address and telephone number, as part of our regulatory duties. Your personal information may be disclosed to other State agencies or third parties in the normal course of business or as needed to comply with statutory or regulatory requirements, including Freedom of Information Act requests. Our office will appropriately secure your personal information. If you have any questions about our use or your personal information, please contact DEP's Chief Privacy Officer at <u>depprivacyofficer@wv.gov</u>.

WFILL OF WE AND GAS WE OF 2017

WW-6A	
(9-13)	

API NO. 47-051 -OPERATOR WELL NO. Heaven Hill 3-5HM Well Pad Name: Heaven Hill 3

STATE OF WEST VIRGINIA DEPARTMENT OF ENVIRONMENTAL PROTECTION, OFFICE OF OIL AND GAS <u>NOTICE OF APPLICATION</u>

Notice Time Requirement: notice shall be provided no later than the filing date of permit application.

ice of:	Date Permit Applica	tion Filed: <u>6/7/2017</u>	
PERMIT FOR AN WELL WORK		CERTIFICATE OF APPROVAL FOR THE CONSTRUCTION OF AN IMPOUNDMENT OR PIT	
very method pursu:	ant to West Virginia Co	ode § 22-6A-10(b)	
PERSONAL SERVICE	REGISTERED MAIL	METHOD OF DELIVERY THAT REQUIRES A RECEIPT OR SIGNATURE CONFIRMATION	
	ice of: PERMIT FOR AN ^A WELL WORK very method pursu: PERSONAL	ice of: PERMIT FOR ANY CERTIFI WELL WORK CONSTR very method pursuant to West Virginia Co PERSONAL REGISTERED	

Pursuant to W. Va, Code § 22-6A-10(b) no later than the filing date of the application, the applicant for a permit for any well work or for a certificate of approval for the construction of an impoundment or pit as required by this article shall deliver, by personal service or by registered mail or by any method of delivery that requires a receipt or signature confirmation, copies of the application, the erosion and sediment control plan required by section seven of this article, and the well plat to each of the following persons: (1) The owners of record of the surface of the tract on which the well is or is proposed to be located; (2) The owners of record of the surface tract or tracts overlying the oil and gas leasehold being developed by the proposed well work, if the surface tract is to be used for roads or other land disturbance as described in the erosion and sediment control plan submitted pursuant to subsection (c), section seven of this article; (3) The coal owner, operator or lessee, in the event the tract of land on which the well proposed to be drilled is located [sic] is known to be underlain by one or more coal seams; (4) The owners of record of the surface tract or tracts overlying the oil and gas leasehold being developed by the proposed well work, if the surface tract is to be used for the placement, construction, enlargement, alteration, repair, removal or abandonment of any impoundment or pit as described in section nine of this article; (5) Any surface owner or water purveyor who is known to the applicant to have a water well, spring or water supply source located within one thousand five hundred feet of the center of the well pad which is used to provide water for consumption by humans or domestic animals; and (6) The operator of any natural gas storage field within which the proposed well work activity is to take place. (c)(1) If more than three tenants in common or other co-owners of interests described in subsection (b) of this section hold interests in the lands, the applicant may serve the documents required upon the person described in the records of the sheriff required to be maintained pursuant to section eight, article one, chapter eleven-a of this code. (2) Notwithstanding any provision of this article to the contrary, notice to a lien holder is not notice to a landowner, unless the lien holder is the landowner. W. Va. Code R. § 35-8-5.7.a requires, in part, that the operator shall also provide the Well Site Safety Plan ("WSSP") to the surface owner and any water purveyor or surface owner subject to notice and water testing as provided in section 15 of this rule.

Application Notice WSSP Notice E&S Plan Notice Well Plat Notice is hereby provided to:

SURFA	ACE OWNER(s)
Name:	Ricky L. Whitlatch
Address:	1044 Yeater Lane
	Glen Easton, WV 26039
Name:	None
Address:	
SURFA	ACE OWNER(s) (Road and/or Other Disturbance Andrew Whitlatch
Address:	942 Yeater Lane
	Glen Easton, WV 26039
Name:	Arnie Goodnight, et ux
Address:	102 Goodnight Lane
	Moundsville, WV 26041
T SURE	ACE OWNER(s) (Impoundments or Pits)
	tele Owneld(s) (impoundments of This)
Name: N	

I COAL	OWNER OR LESSEE
Name:	Murray Energy Corporation
Address:	46226 National Road
	St. Clairsville, OH 43950
COAL	OPERATOR
Name: S	ame as above coal owner
Address:	
SURFA	ACE OWNER OF WATER WELL
AND/OR	WATER PURVEYOR(s)
Name: *	See supplement page 1A attached
Address:	
OPER/	ATOR OF ANY NATURAL GAS STORAGE FIELD
Name: N	one
Address:	

*Please attach additional forms if necessary

API NO, 47-051 -OPERATOR WELL NO. Heaven Hill 3-5HM Well Pad Name: Heaven Hill 3

Notice is hereby given:

Pursuant to West Virginia Code § 22-6A-10(b), notice is hereby given that the undersigned well operator has applied for a permit for well work or for a certificate of approval for the construction of an impoundment or pit.

This Notice Shall Include:

Pursuant to W. Va. Code § 22-6A-10(b), this notice shall include: (1) copies of the application; (2) the erosion and sediment control plan required by section seven of this article; and (3) the well plat.

Pursuant to W. Va. Code § 22-6A-10(f), this notice shall include: (1) a statement of the time limits for filing written comments; (2) who may file written comments; (3) the name and address of the secretary for the purpose of filing the comments and obtaining additional information; and (4) a statement that the persons may request, at the time of submitting written comments, notice of the permit decision and a list of persons qualified to test water.

Pursuant to W. Va. Code R. § 35-8-5.7.a, the operator shall provide the Well Site Safety Plan to the surface owner and any water purveyor or surface owner subject to notice and water testing as provided in section 15 of this rule.

Pursuant to W. Va. Code R. § 35-8-15.2.c, this notice shall: (1) contain a statement of the surface owner's and water purveyor's right to request sampling and analysis; (2) advise the surface owner and water purveyor of the rebuttable presumption for contamination or deprivation of a fresh water source or supply; advise the surface owner and water purveyor that refusal to allow the operator to conduct a pre-drilling water well test constitutes a method to rebut the presumption of liability; (3) advise the surface owner and water purveyor of his or her independent right to sample and analyze any water supply at his or her own expense; advise the surface owner and water purveyor whether or not the operator will utilize an independent laboratory to analyze any sample; and (4) advise the surface owner and or water purveyor that he or she can obtain from the Chief a list of water testing laboratories in the subject area capable of and qualified to test water supplies in accordance with standard acceptable methods.

Additional information related to horizontal drilling may be obtained from the Secretary, at the WV Department of Environmental Protection headquarters, located at 601 57th Street, SE, Charleston, WV 25304 (304-926-0450) or by visiting <u>www.dep.wv.gov/oil-and-gas/pages/default.aspx</u>.

Well Location Restrictions

Pursuant to W. Va. Code § 22-6A-12, Wells may not be drilled within two hundred fifty feet measured horizontally from any existing water well or developed spring used for human or domestic animal consumption. The center of well pads may not be located within six hundred twenty-five feet of an occupied dwelling structure, or a building two thousand five hundred square feet or larger used to house or shelter dairy cattle or poultry husbandry. This limitation is applicable to those wells, developed springs, dwellings or agricultural buildings that existed on the date a notice to the surface owner of planned entry for surveying or staking as provided in section ten of this article or a notice of intent to drill a horizontal well as provided in subsection (b), section sixteen of this article was provided, whichever occurs first, and to any dwelling under construction prior to that date. This limitation may be waived by written consent of the surface owner transmitted to the department and recorded in the real property records maintained by the clerk of the county commission for the county in which such property is located. Furthermore, the well operator may be granted a variance by the secretary from these distance restrictions upon submission of a plan which identifies the sufficient measures, facilities or practices to be employed during well site construction, drilling and operations. The variance, if granted, shall include terms and conditions the department requires to ensure the safety and protection of affected persons and property. The terms and conditions may include insurance, bonding and indemnification, as well as technical requirements. (b) No well pad may be prepared or well drilled within one hundred feet measured horizontally from any perennial stream, natural or artificial lake, pond or reservoir, or a wetland, or within three hundred feet of a naturally reproducing trout stream. No well pad may be located within one thousand feet of a surface or ground water intake of a public water supply. The distance from the public water supply as identified by the department shall be measured as follows: (1) For a surface water intake on a lake or reservoir, the distance shall be measured from the boundary of the lake or reservoir. (2) For a surface water intake on a flowing stream, the distance shall be measured from a semicircular radius extending upstream of the surface water intake. (3) For a groundwater source, the distance shall be measured from the wellhead or spring. The department may, in its discretion, waive these distance restrictions upon submission of a plan identifying sufficient measures, facilities or practices to be employed during well site construction, drilling and operations to protect the waters of the state. A waiver, if granted, shall impose any permit conditions as the secretary considers necessary. (c) Notwithstanding the foregoing provisions of this section, nothing contained in this section prevents an operator from conducting the activities permitted or authorized by a Clean Water Act Section 404 permit or other approval from the United States Army Corps of Engineers within any waters of the state or within the restricted areas referenced in this section. (d) The well location restrictions set forth in this section shall not apply to any well on a multiple well pad if at least one of the wells was permitted prior to the effective date of this article. (e) The secretary shall, by December 31, 2012, report to the Legislature on the noise, light, dust and volatile organic compounds generated by the drilling of horizontal wells as they relate to the well location restrictions regarding occupied dwelling structures pursuant to this section. Upon a finding, if any, by the secretary that the well location restrictions regarding occupied dwelling structures are inadequate or otherwise require alteration to address the items

WILL FOR MIL ON MIL WITH

WW-6A (8-13)

API NO. 47-051 OPERATOR WELL NO. <u>Heaven Hill 3-5HM</u> Well Pad Name: Heaven Hill 3

examined in the study required by this subsection, the secretary shall have the authority to propose for promulgation legislative rules establishing guidelines and procedures regarding reasonable levels of noise, light, dust and volatile organic compounds relating to drilling horizontal wells, including reasonable means of mitigating such factors, if necessary.

Water Well Testing:

Pursuant to West Virginia Code § 22-6A-10(d), notification shall be made, with respect to surface landowners identified in subsection (b) or water purveyors identified in subdivision (5), subsection (b) of this section, of the opportunity for testing their water well. The operator shall provide an analysis to such surface landowner or water purveyor at their request.

Water Testing Laboratories:

Pursuant to West Virginia Code § 22-6A-10(i), persons entitled to notice pursuant to subsection (b) of this section may contact the department to ascertain the names and locations of water testing laboratories in the subject area capable and qualified to test water supplies in accordance with standard accepted methods. In compiling that list of names the department shall consult with the state Bureau for Public Health and local health departments. A surface owner and water purveyor has an independent right to sample and analyze any water supply at his or her own expense. The laboratory utilized by the operator shall be approved by the agency as being certified and capable of performing sample analyses in accordance with this section.

Rebuttable Presumption for Contamination or Deprivation of a Fresh Water Source or Supply:

W. Va. Code § 22-6A-18 requires that (b) unless rebutted by one of the defenses established in subsection (c) of this section, in any action for contamination or deprivation of a fresh water source or supply within one thousand five hundred feet of the center of the well pad for horizontal well, there is a rebuttable presumption that the drilling and the oil or gas well or either was the proximate cause of the contamination or deprivation of the fresh water source or supply. (c) In order to rebut the presumption of liability established in subsection (b) of this section, the operator must prove by a preponderance of the evidence one of the following defenses: (1) The pollution existed prior to the drilling or alteration activity as determined by a predrilling or prealteration water well test. (2) The landowner or water purveyor refused to allow the operator access to the property to conduct a predrilling or prealteration water well test. (3) The water supply is not within one thousand five hundred feet of the well. (4) The pollution occurred more than six months after completion of drilling or alteration activities. (5) The pollution occurred as the result of some cause other than the drilling or alteration activity. (d) Any operator electing to preserve its defenses under subdivision (1), subsection (c) of this section shall retain the services of an independent certified laboratory to conduct the predrilling or prealteration water well test. A copy of the results of the test shall be submitted to the department and the surface owner or water purveyor in a manner prescribed by the secretary. (e) Any operator shall replace the water supply of an owner of interest in real property who obtains all or part of that owner's supply of water for domestic, agricultural, industrial or other legitimate use from an underground or surface source with a comparable water supply where the secretary determines that the water supply has been affected by contamination, diminution or interruption proximately caused by the oil or gas operation, unless waived in writing by that owner. (f) The secretary may order the operator conducting the oil or gas operation to: (1) Provide an emergency drinking water supply within twenty-four hours; (2) Provide temporary water supply within seventy-two hours; (3) Within thirty days begin activities to establish a permanent water supply or submit a proposal to the secretary outlining the measures and timetables to be used in establishing a permanent supply. The total time in providing a permanent water supply may not exceed two years. If the operator demonstrates that providing a permanent replacement water supply cannot be completed within two years, the secretary may extend the time frame on case-by-case basis; and (4) Pay all reasonable costs incurred by the real property owner in securing a water supply. (g) A person as described in subsection (b) of this section aggrieved under the provisions of subsections (b), (e) or (f) of this section may seek relief in court... (i) Notwithstanding the denial of the operator of responsibility for the damage to the real property owner's water supply or the status of any appeal on determination of liability for the damage to the real property owner's water supply, the operator may not discontinue providing the required water service until authorized to do so by the secretary or a court of competent jurisdiction.

Written Comment:

Pursuant to West Virginia Code § 22-6A-11(a), all persons described in subsection (b), section ten of this article may file written comments with the secretary as to the location or construction of the applicant's proposed well work within thirty days after the application is filed with the secretary. All persons described in West Virginia Code § 22-6A-10(b) may file written comments as to the location or construction of the applicant's proposed well work to the Secretary at:

Chief, Office of Oil and Gas Department of Environmental Protection 601 57th St. SE Charleston, WV 25304 (304) 926-0450

Such persons may request, at the time of submitting written comments, notice of the permit decision and a list of persons qualified to test water. NOTE: YOU ARE NOT REQUIRED TO FILE ANY COMMENT.

API NO. 47- 051 -

OPERATOR WELL NO. Heaven Hill 3-5HM Well Pad Name: Heaven Hill 3

Time Limits and Methods for Filing Comments.

The law requires these materials to be served on or before the date the operator files its Application. You have **THIRTY (30) DAYS** after the filing date to file your comments. Comments must be filed in person or received in the mail by the Chief's office by the time stated above. You may call the Chief's office to be sure of the date. Check with your postmaster to ensure adequate delivery time or to arrange special expedited handling. If you have been contacted by the well operator and you have signed a "voluntary statement of no objection" to the planned work described in these materials, then the permit may be issued at any time.

Pursuant to West Virginia Code § 22-6A-11(c)(2), Any objections of the affected coal operators and coal seam owners and lessees shall be addressed through the processes and procedures that exist under sections fifteen, seventeen and forty, article six of this chapter, as applicable and as incorporated into this article by section five of this article. The written comments filed by the parties entitled to notice under subdivisions (1), (2), (4), (5) and (6), subsection (b), section ten of this article shall be considered by the secretary in the permit issuance process, but the parties are not entitled to participate in the processes and proceedings that exist under sections fifteen, seventeen or forty, article six of this chapter, as applicable and as incorporated into this article by section five of this article.

Comment Requirements

Your comments must be in writing and include your name, address and telephone number, the well operator's name and well number and the approximate location of the proposed well site including district and county from the application. You may add other documents, such as sketches, maps or photographs to support your comments.

Disclaimer: All comments received will be placed on our web site http://www.dep.wv.gov/oil-and-gas/Horizontal-

<u>Permits/Pages/default.aspx</u> and the applicant will automatically be forwarded an email notice that such comments have been submitted. The applicant will be expected to provide a response to comments submitted by any surface owner, water purveyor or natural gas storage operator noticed within the application.

Permit Denial or Condition

The Chief has the power to deny or condition a well work permit. Pursuant to West Virginia Code § 22-6A-8(d), the permit may not be issued or be conditioned, including conditions with respect to the location of the well and access roads prior to issuance if the director determines that:

- (1) The proposed well work will constitute a hazard to the safety of persons;
- (2) The plan for soil erosion and sediment control is not adequate or effective;
- (3) Damage would occur to publicly owned lands or resources; or
- (4) The proposed well work fails to protect fresh water sources or supplies.

A permit may also be denied under West Virginia Code § 22-6A-7(k), the secretary shall deny the issuance of a permit if the secretary determines that the applicant has committed a substantial violation of a previously issued permit for a horizontal well, including the applicable erosion and sediment control plan associated with the previously issued permit, or a substantial violation of one or more of the rules promulgated under this article, and in each instance has failed to abate or seek review of the violation within the time prescribed by the secretary pursuant to the provisions of subdivisions (1) and (2), subsection (a), section five of this article and the rules promulgated hereunder, which time may not be unreasonable.

Pursuant to West Virginia Code § 22-6A-10(g), any person entitled to submit written comments to the secretary pursuant to subsection (a), section eleven of this article, shall also be entitled to receive from the secretary a copy of the permit as issued or a copy of the order modifying or denying the permit if the person requests receipt of them as a part of the written comments submitted concerning the permit application. Such persons may request, at the time of submitting written comments, notice of the permit decision and a list of persons qualified to test water.

WW-6A	
(8-13)	

API NO. 47-051 -OPERATOR WELL NO. Heaven Hill 3-5HM Well Pad Name: Heaven Hill 3

Notice is h	ereby given by:	-	1 1 1 1 1 1 1 1 1 1 1 1 1 1 1 1 1 1 1
	tor: Tug Hill Operating, LLC	anu	Suller
Telephone: 724-749-8388		- ing	
Email: amille	r@tug-hillop.com		

Address: 380 Southepointe Blvd, Southpointe Plaza II, Suite 200 Canonsburg, PA 15317 Facsimile: 724-338-2030

Oil and Gas Privacy Notice:

The Office of Oil and Gas processes your personal information, such as name, address and telephone number, as part of our regulatory duties. Your personal information may be disclosed to other State agencies or third parties in the normal course of business or as needed to comply with statutory or regulatory requirements, including Freedom of Information Act requests. Our office will appropriately secure your personal information. If you have any questions about our use or your personal information, please contact DEP's Chief Privacy Officer at <u>depprivacyofficer@wv.gov</u>.

COMMONWEALTH OF PENNSYLVANIA NOTARIAL SEAL Jennifer Lupi, Notary Public Cecil Twp., Washington County My Commission Expires March 12, 2018 MEMBER, PENNSYLVANIA ASSOCIATION OF NOTARIES

Subscribed and sworn before me	this 6th day of	July	,2017
Jernifer J	upi		_ Notary Public
My Commission Expires	March	12.	2018

Exhibit WW-6A

Supplement Pg. 1A

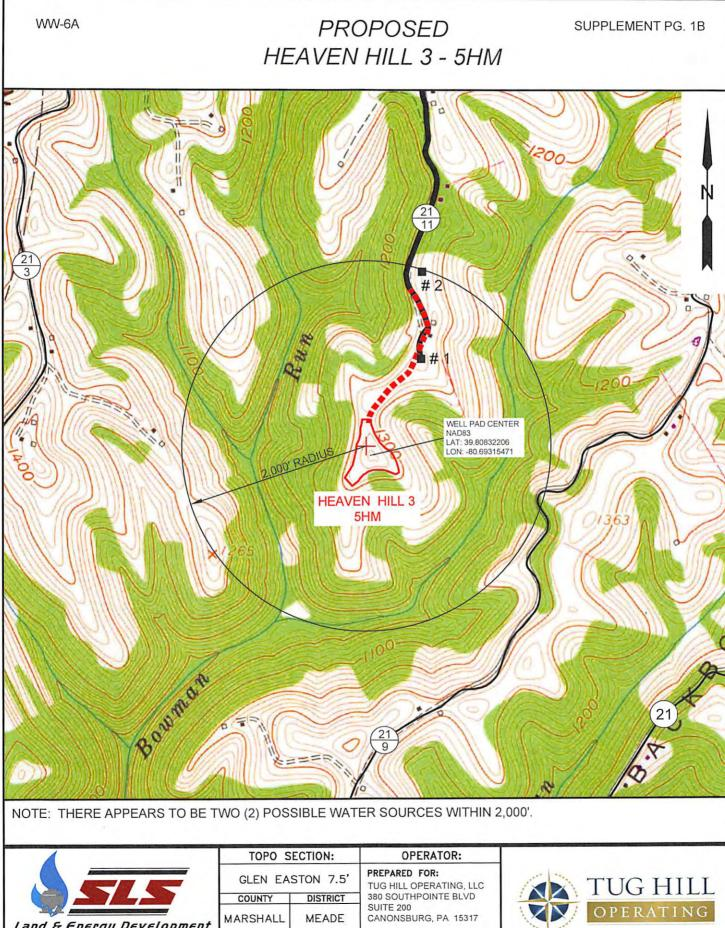
Tug Hill Operating, LLC 380 Southpointe Blvd, Suite 200 Cannonsburg, PA 15137

Residences within Two-Thousand Feet (2,000')

Well:	Heaven Hill 3 - 5HM	
District:	Meade (House #'s 1 & 2)	
State:	WV	

There are two (2) residences, no businesses, no churches, no schools or no emergency facilities within two-thousand feet (2,000') of the above referenced well location.

House 1	House 2
TM 7 Pcl. 30	/ TM 7 Pcl. 30.1
Ricky L. Whitlatch	Andrew Corey Whitlatch
Phone: 304-843-1168	Phone: 304-845-9605
Physical Address:	Physical Address:
1044 Yeater Ln.	942 Yeater Ln.
Glen Easton, WV 26039	Glen Easton, WV 26039
Tax Address:	Tax Address:
Same	Same



Land & Energy Development Solutions from the ground up. P.O. Box 150 •12 Vanhom Drive • Gienvile, WV 26351 • (304) 462-5634 www.sissurveys.com

DRAWN BY

K.G.M.

8654

JOB NO. SCALE DATE

06/29/2017 1" - 1000'

09/15/2017

STATE OF WEST VIRGINIA DEPARTMENT OF ENVIRONMENTAL PROTECTION, OFFICE OF OIL AND GAS <u>NOTICE OF ENTRY FOR PLAT SURVEY</u>

Notice Time Requirement: Notice shall be provided at least SEVEN (7) days but no more than FORTY-FIVE (45) days prior to entry Date of Notice: December 5, 2016 Date of Planned Entry: December 16, 2016

Delivery method pursuant to West Virginia Code § 22-6A-10a

PERSONAL	□ REGISTERED	METHOD OF DELIVERY THAT REQUIRES A
SERVICE	MAIL	RECEIPT OR SIGNATURE CONFIRMATION

Pursuant to West Virginia Code § 22-6A-10(a), Prior to filing a permit application, the operator shall provide notice of planned entry on to the surface tract to conduct any plat surveys required pursuant to this article. Such notice shall be provided at least seven days but no more than forty-five days prior to such entry to: (1) The surface owner of such tract; (2) to any owner or lessee of coal seams beneath such tract that has filed a declaration pursuant to section thirty-six, article six, chapter twenty-two of this code; and (3) any owner of minerals underlying such tract in the county tax records. The notice shall include a statement that copies of the state Erosion and Sediment Control Manual and the statutes and rules related to oil and gas exploration and production may be obtained from the Secretary, which statement shall include contact information, including the address for a web page on the Secretary's web site, to enable the surface owner to obtain copies from the secretary.

Notice is hereby provided to:

COAL OWNER OR LESSEE		
Name: Murray Energy Corp.		
Address: 46226 National Road		
St. Clairsville, OH 43950		
MINERAL OWNER(s)		
Name: Ricky L. Whitlatch		
Address: 1044 Yeater Lane		
Glen Easton, WV 26039 **SEE SUPPLEMENT PAGE**		
*please attach additional forms if necessary		

Notice is hereby given:

Pursuant to West Virginia Code § 22-6A-10(a), notice is hereby given that the undersigned well operator is planning entry to conduct a plat survey on the tract of land as follows:

State:	West Virginia	Approx. Latitude & Longitude:	Lat: 39.8083194, Long: -80.6931660	-
County:	Marshall	Public Road Access:	Yeater Lane (CO. Rt. 21/11)	
District:	Meade	Watershed:	HUC-10 Fish Creek	
Quadrangle:	Glen Easton 7.5	Generally used farm name:	Ricky L. Whitlatch	

Copies of the state Erosion and Sediment Control Manual and the statutes and rules related to oil and gas exploration and production may be obtained from the Secretary, at the WV Department of Environmental Protection headquarters, located at 601 57th Street, SE, Charleston, WV 25304 (304-926-0450). Copies of such documents or additional information related to horizontal drilling may be obtained from the Secretary by visiting <u>www.dep.wv.gov/oil-and-gas/pages/default.aspx</u>.

Notice is hereby given by:

Well Operator:	Tug Hill Operating, LLC	Address:	380 Southpointe Blvd., Soutpointe Plaza II, Suite 200	
Telephone:	724-0749-8388		Canonsburg, PA 15317	
Email:	jwhite@tug-hillop.com	Facsimile:	724-338-2030	

Oil and Gas Privacy Notice:

The Office of Oil and Gas processes your personal information, such as name, address and telephone number, as part of our regulatory duties. Your personal information may be disclosed to other State agencies or third parties in the normal course of business or as needed to comply with statutory or regulatory requirements, including Freedom of Information Act requests. Our office will appropriately secure your personal information. If you have any questions about our use or your personal information, please contact DEP's Chief Privacy Officer at deprivacyofficer@wy.gov.

Operator Well No. Heaven Hill Unit 3-5HM

WW-6A3 Notice of Entry for Plat Survey Attachment 1 of 1

Mineral Owner(s):

Name: Address:

Arnie Goodnight ET UX 102 Goodnight Lane Moundsville, WV 26041

Bounty Minerals III Acquisitions, LLC 777 Main Street – Suite 850 Ft. Worth, TX 76102

Andrew Whitlatch 942 Yeater Lane Glen Easton, WV 26039 WW-6A5 (1/12)

STATE OF WEST VIRGINIA DEPARTMENT OF ENVIRONMENTAL PROTECTION, OFFICE OF OIL AND GAS <u>NOTICE OF PLANNED OPERATION</u>

Notice Time Requirement: notice shall be provided no later than the filing date of permit application. Date of Notice: 06/29/2017 Date Permit Application Filed: 07/07/2017

Delivery method pursuant to West Virginia Code § 22-6A-16(c)

CERTIFIED MAIL	HAND	
RETURN RECEIPT REQUESTED	DELIVERY	

Pursuant to W. Va. Code § 22-6A-16(c), no later than the date for filing the permit application, an operator shall, by certified mail return receipt requested or hand delivery, give the surface owner whose land will be used for the drilling of a horizontal well notice of the planned operation. The notice required by this subsection shall include: (1) A copy of this code section; (2) The information required to be provided by subsection (b), section ten of this article to a surface owner whose land will be used in conjunction with the drilling of a horizontal well; and (3) A proposed surface use and compensation agreement containing an offer of compensation for damages to the surface affected by oil and gas operations to the extent the damages are compensable under article six-b of this chapter. (d) The notices required by this section shall be given to the surface owner at the address listed in the records of the sheriff at the time of notice.

Notice is hereby provided to the SURFACE OWNER(s)

t the time of notice):
Name: Andrew Whitlatch
Address: 942 Yeater Lane
Glen Easton, WV 26039 **See Attached**

Notice is hereby given:

Pursuant to West Virginia Code § 22-6A-16(c), notice is hereby given that the undersigned well operator has developed a planned operation on the surface owner's land for the purpose of drilling a horizontal well on the tract of land as follows:

State:	West Virginia	UTM NAD 83	Easting:	526,263.54	
County:	Marshall	UTM NAD 83	Northing:	4,406,562.70	
District:	Meade	Public Road Acc	ess:	Yeater Lane (Co. Rt. 21/11)	
Quadrangle:	Glen Easton 7.5'	Generally used f	Generally used farm name:		
Watershed:	(HUC 10) Fish Creek				

This Notice Shall Include:

Pursuant to West Virginia Code § 22-6A-16(c), this notice shall include: (1)A copy of this code section; (2) The information required to be provided by **W. Va. Code § 22-6A-10(b)** to a surface owner whose land will be used in conjunction with the drilling of a horizontal well; and (3) A proposed surface use and compensation agreement containing an offer of compensation for damages to the surface affected by oil and gas operations to the extent the damages are compensable under article six-b of this chapter. Additional information related to horizontal drilling may be obtained from the Secretary, at the WV Department of Environmental Protection headquarters, located at 601 57th Street, SE, Charleston, WV 25304 (304-926-0450) or by visiting <u>www.dep.wv.gov/oil-and-gas/pages/default.aspx</u>.

Well Operator:	Tug Hill Operating, LLC	Address:	380 Southpointe Blvd, Southepointe Plaza II, Suite 200	
Telephone:	724-749-8388		Canonsburg, PA 15317	
Email:	amiller@tug-hillop.com	Facsimile:	724-338-2030	

Oil and Gas Privacy Notice:

The Office of Oil and Gas processes your personal information, such as name, address and telephone number, as part of our regulatory duties. Your personal information may be disclosed to other State agencies or third parties in the normal course of business or as needed to comply with statutory or regulatory requirements, including Freedom of Information Act requests. Our office will appropriately secure your personal information. If you have any questions about our use or your personal information, please contact DEP's Chief Privacy Officer at <u>depprivacyofficer@wv.gov</u>.

Operator Well No. Heaven Hill Unit 3-5HM

WW-6A5 Notice of Entry for Plat Survey Attachment 1 of 1

Notice is hereby provided to the SURFACE OWNER(s):

Name:Arnie Goodnight, et uxAddress:102 Goodnight LaneMoundsville, WV 26041

OFFICE OF DIL AND GAS JUL OT ZO



WEST VIRGINIA DEPARTMENT OF TRANSPORTATION

Division of Highways

1900 Kanawha Boulevard East • Building Five • Room 110 Charleston, West Virginia 25305-0430 • (304) 558-3505

Jim Justice Governor

Thomas J. Smith, P. E. Secretary of Transportation/ Commissioner of Highways

May 16, 2017

James A. Martin, Chief Office of Oil and Gas Department of Environmental Protection 601 57th Street, SE Charleston, WV 25304

Subject: DOH Permit for the Heaven Hills Unit 3 Pad, Marshall County Heaven Hills Unit 3-5HM Well site

47-051-01948

Dear Mr. Martin,

This well site will be accessed from a DOH permits #06-2016-0284 & 0287 which have been issued to Tug Hill Operating, LLC for access to the State Road for a well site located off of Marshall County Route 21/3 SLS.

The operator has signed a STATEWIDE OIL AND GAS ROAD MAINTENANCE BONDING AGREEMENT and provided the required Bond. This operator is currently in compliance with the DOH OIL AND GAS POLICY dated January 3, 2012.

Very Truly Yours,

Day K. Clayton

Gary K. Clayton, P.E. Regional Maintenance Engineer Central Office O&G Coordinator

Cc: Jonathan White Tug Hill Operating, LLC CH, OM, D-6 File GAS JUL 07 2017

09/15/2017



PLANNED ADDITIVES TO BE USED IN FRACTURING OR STIMULATION

Well No. Heaven Hill 3	-5HM		
PRODUCT NAME:	CHEMICAL DESCRIPTION:	PRODUCT USE:	HAZARDOUS COMPONENT:
GBW-20C	Hemicellulase Breaker	Breaker - Water	None
ALPHA 1427		Biocide	Glutaraldehyde – CAS#000111-30-8 Quatemary ammonium chloride CAS# 007173-51-5 Alky dimethyl benzyl ammonium Chloride (C12-16) – CAS#068424-85-1 Ethanol – CAS# 000064-17-5 Water – CAS# 007732-18-5
FRAC SAND	Silica Sand (various Mesh sizes)	Proppant	Crystalline silica (quartz) CAS# 14808-60-7
S-8C, Sand	Silica Sand (100 mesh)	Sand	Silica – CAS# 14808-60-7
GW-3LDF		Gellant - Water	Petroleum Distillate Blend – Proprietary, (Not Associated with Diesel Fuel) Guar gum – CAS# 009000-30-0
FRW-18		Friction Reducer	Hydrotreated light distillate CAS# 064742-47-8
Scaletrol		Scale Inhibitor	Ethylene glycol – CAS# 000107-21-1 Diethylene glycol – CAS# 000111-46-6

