

west virginia department of environmental protection

Office of Oil and Gas 601 57<sup>th</sup> Street, S.E. Charleston, WV 25304 (304) 926-0450 fax: (304) 926-0452

Austin Caperton, Cabinet Secretary www.dep.wv.gov

Thursday, May 31, 2018 WELL WORK PERMIT Horizontal 6A / New Drill

#### CHEVRON APPALACHIA, LLC 700 CHERRINGTON PARKWAY

CORAOPOLIS, PA 15108

Re: Permit approval for HICKS U11H 47-051-02001-00-00

This well work permit is evidence of permission granted to perform the specified well work at the location described on the attached pages and located on the attached plat, subject to the provisions of Chapter 22 of the West Virginia Code of 1931, as amended, and all rules and regulations promulgated thereunder, and to any additional specific conditions and provisions outlined in the pages attached hereto. Notification shall be given by the operator to the Oil and Gas Inspector at least 24 hours prior to the construction of roads, locations, and/or pits for any permitted work. In addition, the well operator shall notify the same inspector 24 hours before any actual well work is commenced and prior to running and cementing casing. Spills or emergency discharges must be promptly reported by the operator to 1-800-642-3074 and to the Oil and Gas Inspector.

Please be advised that form WR-35, Well Operators Report of Well Work is to be submitted to this office within 90 days of completion of permitted well work, as should form WR-34 Discharge Monitoring Report within 30 days of discharge of pits, if applicable. Failure to abide by all statutory and regulatory provisions governing all duties and operations hereunder may result in suspension or revocation of this permit and, in addition, may result in civil and/or criminal penalties being imposed upon the operators.

Per 35 CSR 4-5.2.g this permit will expire in two (2) years from the issue date unless permitted well work is commenced. If there are any questions, please feel free to contact me at (304) 926-0450.

James A	. Martin
Chief	Gen fait

Operator's Well Number: Farm Name: U.S. WELL NUMBER: Horizontal 6A Date Issued: 5/31/2018

Promoting a healthy environment.

API Number: 51-02001

### **PERMIT CONDITIONS**

West Virginia Code § 22-6A-8(d) allows the Office of Oil and Gas to place specific conditions upon this permit. Permit conditions have the same effect as law. <u>Failure to adhere to the specified permit</u> conditions may result in enforcement action.

#### **CONDITIONS**

- 1. This proposed activity may require permit coverage from the United States Army Corps of Engineers (USACE). Through this permit, you are hereby being advised to consult with USACE regarding this proposed activity.
- 2. If the operator encounters an unanticipated void, or an anticipated void at an unanticipated depth, the operator shall notify the inspector within 24 hours. Modifications to the casing program may be necessary to comply with W. Va. Code § 22-6A-5a (12), which requires drilling to a minimum depth of thirty feet below the bottom of the void, and installing a minimum of twenty (20) feet of casing. Under no circumstance should the operator drill more than one hundred (100) feet below the bottom of the void or install less than twenty (20) feet of casing below the bottom of the void.
- 3. When compacting fills, each lift before compaction shall not be more than 12 inches in height, and the moisture content of the fill material shall be within limits as determined by the Standard Proctor Density test of the actual soils used in specific engineered fill, ASTM D698, Standard Test Method for Laboratory Compaction Characteristics of Soil Using Standard Effort, to achieve 95 % compaction of the optimum density. Each lift shall be tested for compaction, with a minimum of two tests per lift per acre of fill. All test results shall be maintained on site and available for review.
- 4. Operator shall install signage per § 22-6A-8g (6) (B) at all source water locations included in their approved water management plan within 24 hours of water management plan activation.
- 5. Oil and gas water supply wells will be registered with the Office of Oil and Gas and all such wells will be constructed and plugged in accordance with the standards of the Bureau for Public Health set forth in its Legislative rule entitled *Water Well Regulations*, 64 C.S.R. 19. Operator is to contact the Bureau of Public Health regarding permit requirements. In lieu of plugging, the operator may transfer the well to the surface owner upon agreement of the parties. All drinking water wells within fifteen hundred feet of the water supply well shall be flow tested by the operator upon request of the drinking well owner prior to operating the water supply well.
- 6. Pursuant to the requirements pertaining to the sampling of domestic water supply wells/springs the operator shall, no later than thirty (30) days after receipt of analytical data provide a written copy to the Chief and any of the users who may have requested such analyses.
- 7. 24 hours prior to the initiation of the completion process the operator shall notify the Chief or his designee.
- 8. During the completion process the operator shall monitor annular pressures and report any anomaly noticed to the chief or his designee immediately.
- 9. If any explosion or other accident causing loss of life or serious personal injury occurs in or about a well or well work on a well, the well operator or its contractor shall give notice, stating the particulars of the explosion or accident, to the oil and gas inspector and the Chief, within 24 hours of said accident.
- 10. During the casing and cementing process, in the event cement does not return to the surface, the oil and gas inspector shall be notified within 24 hours.

API Number: 51-02001

## **PERMIT CONDITIONS**

e

11. The operator shall provide to the Office of Oil and Gas the dates of each of the following within 30 days of their occurrence: completion of construction of the well pad, commencement of drilling, cessation of drilling, completion of any other permitted well work, and completion of the well. Such notice shall be provided by sending an email to DEPOOGNotify@wv.gov.



west virginia department of environmental protection

Oil and Gas Conservation Commission 601 57<sup>th</sup> Street SE, Charleston, WV 25304 304-926-0499 Ext 1274

Barry K. Lay, Chairman dep.wv.gov

May 1, 2018

Department of Environmental Protection Office of Oil and Gas Charleston, WV 25304

RE: Application for Deep Well Permit - API #47-051-02001

COMPANY: Chevron Appalachia, LLC

FARM: Chevron Appalachia, LLC Hicks U11H

COUNTY: <u>Marshall</u> DISTRICT: <u>Clay</u> QUAD: <u>Glen Easton</u>

The deep well review of the application for the above company is <u>Approved to drill to Point Pleasant</u> for completion.

The applicant has complied with the provision of Chapter 22C-9, of the Code of West Virginia, nineteen hundred and thirty-one (1931), as amended, Oil and Gas Conservation Commission as follows:

- 1. Comments to Notice of Deviation filed? No.
- 2. Provided a certified copy of duly acknowledged and recorded consent and easement form from all surface owners? Yes
- 3. Provided a tabulation of all deep wells within one mile of the proposed location, including the API number of all deep wells: CONNER 6H; 47-051-02001
- 4. Provided a plat showing that the proposed location is a distance of <u>400+</u> feet from the nearest lease line or unit boundary and showing the following wells drilled to or capable of producing from the objective formation within 3,000 feet of the proposed location.

Sincerely,

menRose

Administrator

Promoting a healthy environment.

			47 (	5102001
WW-6B (04/15)		0	O. 47- <u><sup>051</sup></u> PERATOR Wi Vell Pad Nam	ELL NO. UIIH
DEPARTMENT OF ENVIRONME	E OF WEST VIRGIN NTAL PROTECTIO RK PERMIT APPLIC	N, OFFICE OF	OIL AND	GAS
1) Well Operator: Chevron Appalachia, L	LC 49449935	Marshall	Clay	Glen Easton 7.5'
	Operator ID	County	District	Quadrangle
2) Operator's Well Number: U11H	Well	Pad Name: Hic	ks	
3) Farm Name/Surface Owner: Thomas E	Hicks Public F	Road Access: F	ork Ridge I	Rd/WV-17
4) Elevation, current ground: 4161.57	Elevation, propos	ed post-constru	ction: 1140	existing
5) Well Type (a) Gas X O				0
Other				
(b)If Gas Shallow	Deep	X		-
Horizontal <u>X</u>			(	12/6/17
<ul> <li>6) Existing Pad: Yes or No Yes</li> <li>7) Proposed Target Formation(s), Depth(s), point Pleasant, 11,300, 120' thick, 0.89 psi/</li> </ul>		ss and Expected		1
8) Proposed Total Vertical Depth: 11,300				
	nt Pleasant			
10) Proposed Total Measured Depth: 23,5	577			
11) Proposed Horizontal Leg Length: 11,1	197			
12) Approximate Fresh Water Strata Depths	1001			
13) Method to Determine Fresh Water Deptl		earch around		
14) Approximate Saltwater Depths: 1147',				
15) Approximate Coal Seam Depths: 398',	678'			
16) Approximate Depth to Possible Void (co				
17) Does Proposed well location contain coa directly overlying or adjacent to an active m	al seams		No X	RECEIVED Office of Oil and Gas
(a) If Yes, provide Mine Info: Name:				WV Department of Environmental Protection
Depth:				
Seam: Owner:				

Page 1 of 3

API NO. 47-<u>051</u>-OPERATOR WELL NO. <u>U11H</u> Well Pad Name: <u>Hicks</u>

WW-6B (04/15)

18)

### CASING AND TUBING PROGRAM

ТҮРЕ	<u>Size</u> (in)	<u>New</u> or Used	<u>Grade</u>	<u>Weight per ft.</u> <u>(lb/ft)</u>	<u>FOOTAGE: For</u> <u>Drilling (ft)</u>	INTERVALS: Left in Well (ft)	<u>CEMENT:</u> <u>Fill-up</u> (Cu. Ft.)/CTS
Conductor	30	New	X-42		60	60	CTS /
Fresh Water	20	New	J-55	94	500	500	CTS 🗸
&XXInterm. 1	13-3/8	New	N-80Q	68	2,010	2,010	CTS 🗸
Intermediate 2	9-5/8	New	P-110-ICY	40	8,570	8,570	CTS
Production	5-1/2	New	P110-EC	23	23,577	23,577	CTS
Tubing							
Liners							

Ju/10/17

ТҮРЕ	Size (in)	<u>Wellbore</u> <u>Diameter (in)</u>	<u>Wall</u> <u>Thickness</u> (in)	<u>Burst Pressure</u> (psi)	Anticipated Max. Internal Pressure (psi)	<u>Cement</u> <u>Type</u>	<u>Cement</u> <u>Yield</u> (cu. ft./k)
Conductor	30	36					
Fresh Water	20	26	.5	2,110	1911	Class A	1.2
依然刻 Interm.1	13-3/8	17-1/2	.480	5,020	2768	Class A	1.29
Intermediate 2	9-5/8	12-1/4 & 12-3/8	.395	8,980 /	2768	Class A G or H	1.27-1.45
Production	5-1/2	8-3/4 & 8-1/2	.415	16,510	9975 🗸	Class A,G or H	1.28-1.65
Tubing							
Liners							

### PACKERS NA

RECEIVED	Gas
JAN 52	-
	IN 0

WV Departm Environmental



WW-6B (10/14) API NO. 47-051 OPERATOR WELL NO. U11H Well Pad Name: Hicks

19) Describe proposed well work, including the drilling and plugging back of any pilot hole:

Drill vertical depth to the Point Pleasant at an estimated total vertical depth of approximately 11, 300 feet. Drill horizontal leg.

20) Describe fracturing/stimulating methods in detail, including anticipated max pressure and max rate:

Slickwater completion with 200' stage length, 500,000 lbs/ft proppant, 400,000 gal of fresh water, pumped at 100 bpm and 11,500 max pressure.

21) Total Area to be disturbed, including roads, stockpile area, pits, etc., (acres): 27.4

22) Area to be disturbed for well pad only, less access road (acres): 19.7

23) Describe centralizer placement for each casing string:

Surface: (1) on shoe track w/stop collar & collar & (1) per every 2 jt over coupling to surface; Intermediate #1 on shoe track w/stop collar & (1) per every 2 jts over coupling; Intermediate #2 (1) on shoe track w/stop collar & (1) per every 2 jts over coupling; Production String: (1) centralizer every jt in the lateral and curve & (1) every other joint from KOP to surface.

24) Describe all cement additives associated with each cement type:

For the Water String the blend will contain Class A cement, 3% CaC12, and flake. The Intermediate 1 will contain Class A cement, 3% CaC12, Salt, and flake. The Intermediate 2 will contain Class A, G or H cement, 3% CaC12, Salt and flake. The Production cement will have a lead and tail cement. The Lead will contain Class A, G or H cement, KCl dispersant, suspension agent, and retarder. The Tail will contain Class A, G or H cement, Calcium Carbonate, KCl, dispersant, de-foamer, suspension agent and friction reducer.

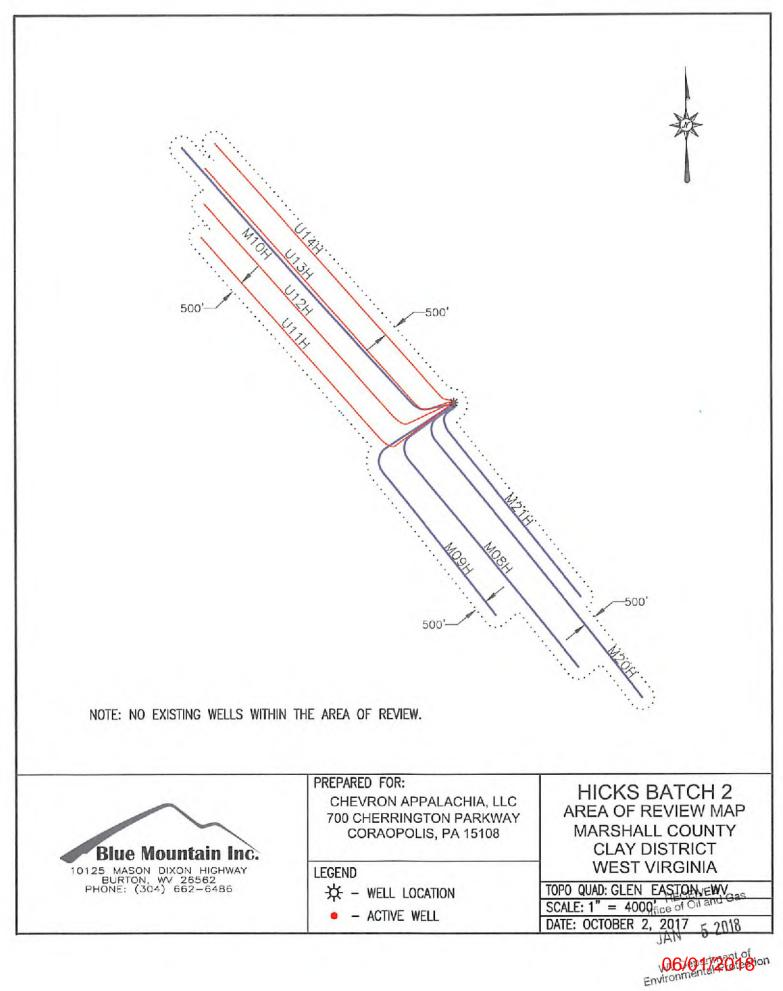
25) Proposed borehole conditioning procedures:

Air sections ensured to be clean via air circulation once TD is reached. Fluid sections will be circulated a minimum of 2 bottoms up once casing point has been reached and until uniform mud properties are achieved.

RECEIVED Office of Cill and Gas JAN 5 2018

\*Note: Attach additional sheets as needed.

W Department of W Departmental Protection ERaiser 3 of 3



Hicks Utica - Cement Additives

Attachment WW-6B

For the Water String the blend will contain Class A cement, 3% CaC12, and flake.

The intermediate 1 will contain Class A cement, 3% CaC12, salt and flake.

 $\checkmark$  The intermediate 2 will contain Class (A)G, or H cement, 3% CaC12, salt and flake.

The Production cement will have a lead and tail cement.

The lead will contain Class A, G, or H cement, KCl, dispersant, suspension agent, and retarder.

The tail will contain Class A, G, or H cement, Calcium Carbonate, KCI, dispersant, de-foamer, suspension agent, and friction reducer.

RECEIVED Office of Oil and Gas 5 2018 WV Department of Environmental Protect

Chevron					Hick	s U1	1H		EV 1F.	002001
Permit# Marshall County, WV									Ground Level Elev. (ft above SL): Depth Meas. f/ Air KB (ft above GL):	1138 17 Highlands 14 25 Precision 560
2/11/2017 6:30 DRILLING FLUID / BIT TYPE / TFA	CENTRALIZER PROGRAM	CASING SIZE /	DEPT MD	TVD	WELLHEA FMC UH-S 13 5/8	D DESIGN (One-Piece) 10		HOLE DEPTH	Depth Meas. If Fluid KB (ft above GL): CASING SPECS	CEMENT PROGRAM
Core Barrel / Auger		30" Conductor	(FT) -60	(FT)	INC	AZM	(IN)	(FT)	Conductor Minimum 40 ft from GL or at least	Grout to Surface 10 ft into bedrock
	Bow Spring: (1) on shoe it w lock ring & (1) on every 2 its								Surface Chaing           20" 94# J-55 BTC           0.5" Wall           Coupling OD (in)         21.000           ID (in)         19.124           Drift ID (in)         18.937           Burst (psi)         2110           Collapse (psi)         520           Yield (K Strength 1,000 lbs)         1402           Capacity (bbl/tt)         0.3553	Comont to Surface
		20" Casing	~500				26			
	Bow Spring: (1) on shoe it wi lock ring & (1) on every 2 its								Intermediate #1 String           13-3/8" Set N-800 BTC           0.480" Wall           Coupling OD (in)         14.375           ID (in)         12.415           Drift ID (in)         12.259           Durst (ps)         5020           Collapse (psi)         2260           Yield (Jt Strength 1,000 lbs)         1556           Capacity (bb/tt)         0.1497           OH Annulus (bb/tt)         0.1237	<u>Comont to Surface</u>
		13-3/8" Casing	-2,010				17.50			
	Bow Spring: [1] on shoe jt w/ lock ring & (1) on every 2 jts								Intermediate #2 Casing 9-5/8" 40# P110-ICY BTC 0.395" Wall Coupling 0D (in) 10 625 ID (in) 8 835 Drift ID (in) 8 679	Cement to Surface
									Burst (psi) 8980 Collapse (psi) 4050 Yield (Jt Strength 1,000 lbs) 1432 Capacity (bb/tt) 0,0759 OH Annulus (bb/tt) 0,0558	
	1	9-5/8" Casing	~8,570		4		12.25	to 12.375	Set 100' into Rocheste	
	Bow Spring: (1) on every other it from KOP to surface Solid Body : I per it of cash from TD to KOP	Marker Joint above KOP Estimated KOP	~11400						Production Casing           5-1/2" 23# P-110EC, VAM 21 HT           0.415" Wall           Coupling OD (in)         6 195           ID (in)         4 670           Drift ID (in)         4.545           Burst (psi)         16510           Collapse (psi)         16220           Yield (Jt Strength 1.000 lbs)         829           Capacity (bb/ft)         0.0212           OH Annulus (bb/ft)         0.0408	Cement to Surface
									nu i	RECEIVED Office of Oil and Gas JAN 5 2018 WV Department of Environmental Protect
	Latch Collar	Landing Point	-12400 -	-11300						W N
	Latch Collar 2 Jts of Dog Float Equip.	5-1/2" Casing	-23490	-11300			8.500	to 8.75		06/01/2018

WW-9 (4/16)

API Number 47 - 51 0 200

Operator's Well No. Hicks U11H

#### STATE OF WEST VIRGINIA DEPARTMENT OF ENVIRONMENTAL PROTECTION OFFICE OF OIL AND GAS

#### FLUIDS/ CUTTINGS DISPOSAL & RECLAMATION PLAN

Operator Name Chevron Appalachia, LLC	OP Code	49449935	_
Watershed (HUC 10) Middle Grave Creek-Grave Creek Quadrangle	Glen Easton,	WV 7.5'	2
Do you anticipate using more than 5,000 bbls of water to complete the proposed w Will a pit be used? Yes No	well work?	Yes No No	
If so, please describe anticipated pit waste:			
Will a synthetic liner be used in the pit? Yes No If	so, what ml.	7	
Proposed Disposal Method For Treated Pit Wastes:			
Land Application Underground Injection (UIC Permit Number Reuse (at API Number at next anticipated well			2
Off Site Disposal (Supply form WW-9 for disposal log Other (Explain	cation)		_

Will closed loop system be used? If so, describe: Yes, we will be utilizing multiple open/closed top tanks.

Drilling medium anticipated for this well (vertical and horizontal)? Air, freshwater, oil based, etc. Air to KOP. SBM from KOP to TMD

-If oil based, what type? Synthetic, petroleum, etc. Synthetic

Additives to be used in drilling medium? Barite, fluid loss, emulsifiers, rheological control

Drill cuttings disposal method? Leave in pit, landfill, removed offsite, etc. Removed offsite

-If left in pit and plan to solidify what medium will be used? (cement, lime, sawdust)

-Landfill or offsite name/permit number? Arden Landfill #100172; South Hills Landfill #100592; Short Creek Landfill #WW0109517

Permittee shall provide written notice to the Office of Oil and Gas of any load of drill cuttings or associated waste rejected at any West Virginia solid waste facility. The notice shall be provided within 24 hours of rejection and the permittee shall also disclose where it was properly disposed.

I certify that I understand and agree to the terms and conditions of the GENERAL WATER POLLUTION PERMIT issued on August 1, 2005, by the Office of Oil and Gas of the West Virginia Department of Environmental Protection. I understand that the provisions of the permit are enforceable by law. Violations of any term or condition of the general permit and/or other applicable law or regulation can lead to enforcement action.

I certify under penalty of law that I have personally examined and am familiar with the information submitted on this application form and all attachments thereto and that, based on my inquiry of those individuals immediately responsible for obtaining the information, I believe that the information is true, accurate, and complete. I am aware that there are significant penalties for submitting false information, including the possibility of fine or imprisonment.

Company Official Signature	yes
Company Official Title Permitting Team Lead	
Subscribed and sworn before me this 21st day of	May . 2018 COMMONWEALTH OF PENNSYLVANCA May . 2018 COUNTY OF FATEFFE ALLEGHENY
June Savarge	Notary Public Commonwealth of Pennsylvania - Notary Seal
My commission expires September 17	2018 Laura Savage, Notary Public Alleghany County My commission expires September 17, 2018 Commission pore/01/25/701 8

Member, Pennsylvania Association of Notaries

Operator's Well No. Hicks U11H

Form WW-9

#### Chevron Appalachia, LLC

Proposed Revegetation Treatme	nt: Acres Disturbed +/-4 act	Prevegetation ph	Per soils testing report
Lime 3	_ Tons/acre or to correct to pF	unless otherwise noted in soils report	
Fertilizer type 10-20-	20		
Fertilizer amount 300		os/acre	
Mulch 3	Tons/	acre	
	See	d Mixtures	
Temp	orary	Perma	inent
Seed Type	lbs/acre	Seed Type	lbs/acre
Annual Ryegrass	50	Non Aricultural Upland and Hayfiel	ld, Pastureland and Cropland
Winter Wheat	75	Tall Fescue 100, Orchard Grass	80, Perennial Ryegrass 33,
		Timothy 80, Ladino Clover	18, Birdsfoot-Trefoil 20,
		Birdsfoot-Trefoil 18, Ladino	Clover 20, Red Top 6

#### Attach:

Maps(s) of road, location, pit and proposed area for land application (unless engineered plans including this info have been provided). If water from the pit will be land applied, include dimensions ( $L \times W \times D$ ) of the pit, and dimensions ( $L \times W$ ), and area in acreage, of the land application area.

Photocopied section of involved 7.5' topographic sheet.

Plan Approved by: Jun Unboken	$\checkmark$	
Comments:		
		RECEIVED Office of Oil and Gas
		JAN 5 2018
		JAN Streetment of
		WV Department of Environmental Protect

Date: 12/6/17 V Gas luspectos Title: ) No Field Reviewed? ) Yes



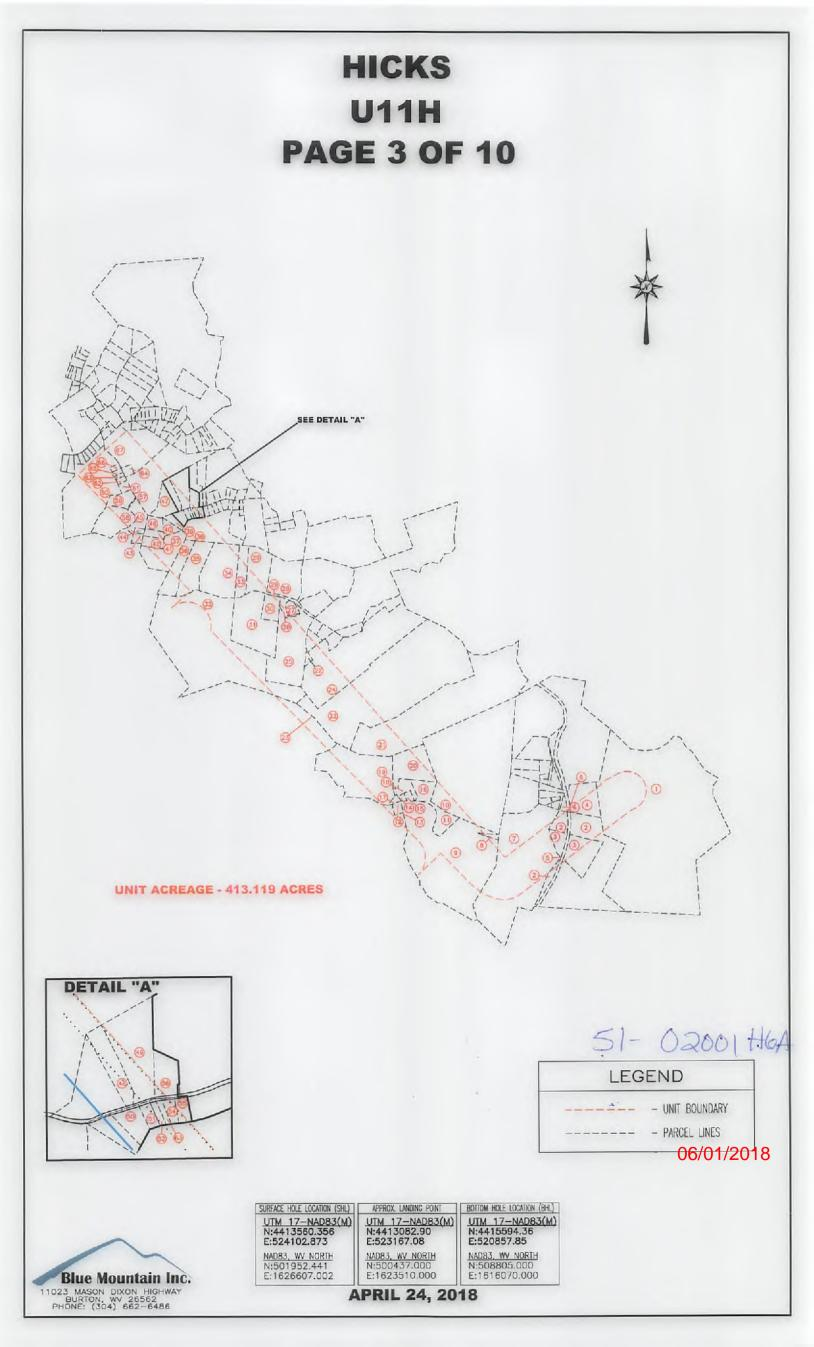
.

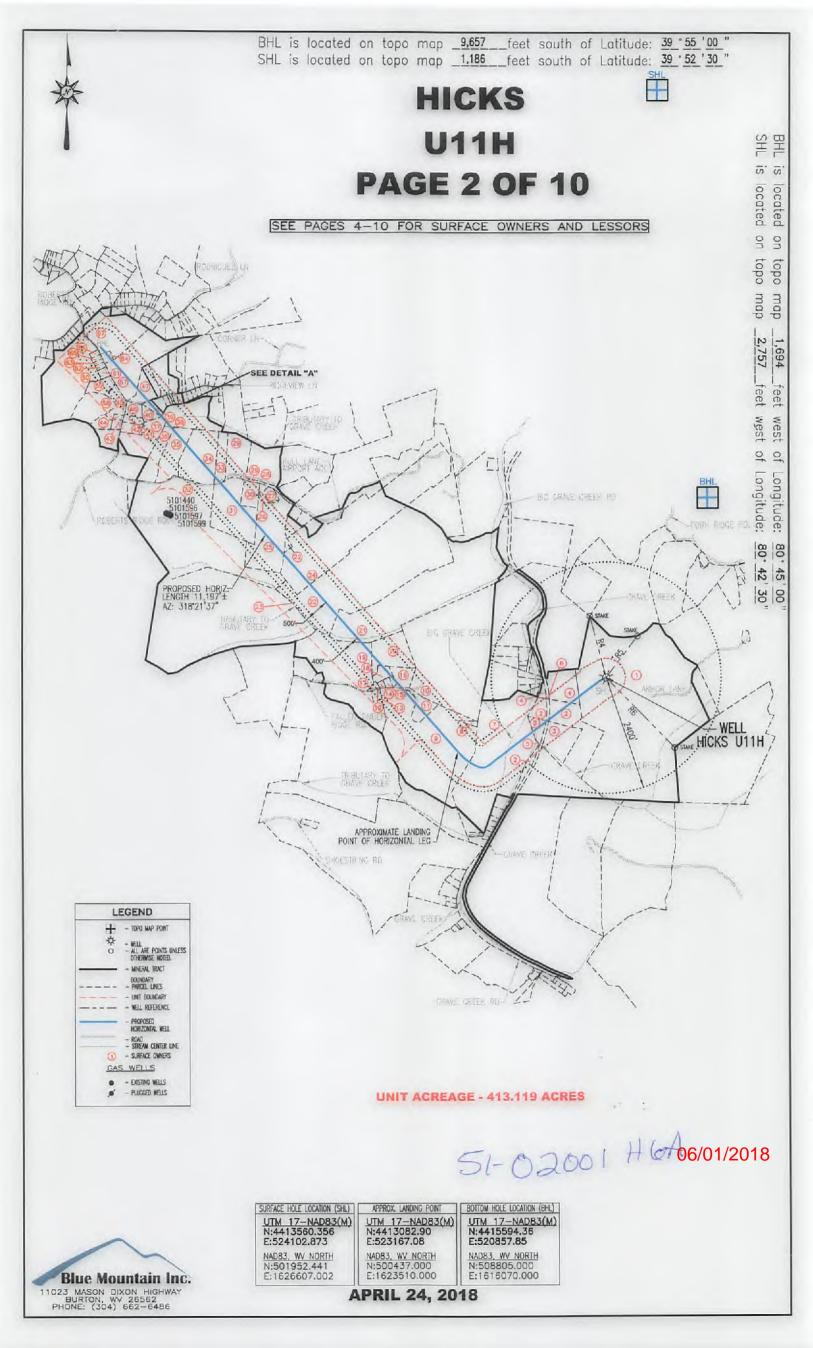
## Chevron

# Appalachian LLC WV Well Site Safety Plan Pad: Hicks Pad A Well # U11H

12/12/17

271 Arbor Lane Moundsville, WV 26041 Clay District Marshall County, WV Access Point – [39.872100°N, 80.711825°W] Well Site – [39.871558°N, 80.717794°W] Marshall County, West Virginia





SHL	is located on topo m is located on topo m PAGES 4—10 FOR	nap _1,186feet	south of Latitu south of Latitu RS AND LESSOR	ide: 39 * 52 ' 30 '	1
SEE PAGE 2 FOR	PLAT DUE TO	LENGTH (	OF LATERAL		BHL is SHL is
2 propos pond, 3 There 4 Propos indive 5 It is not locatio locatio descrip othew 6 There	are no water wells or developed springs within 25 act well. and well is greater than 100° from perannial stream eservoir or lake. are no native tout streams within 300° of propose sed well is greater than 1000° from surface ground or public water supply. It he purpose or intention of this plat to represent is no of the surface or mineral parcels depicted here n of the boundary lines, as shown, are based on r stons, field evidence found and/or tax map positic ise noted. are no existing buildings within 625° of proposed v	n, wetland, d well. twater surveyed son. The record deed or, unless	<ul> <li>มอรีษ บรีลา มรีลา</li> <li>มอรีษ บรีลา</li> </ul>	4 0214 3324 4 334 3344 4 334 3344	located on topo map <u>1,694</u> feet located on topo map <u>2,757</u> feet
Blue Mountain Inc. 11023 MASON DIXON HIGHWAY BURTON, WY 26562 PHONE (2001) 267562 R4 R5	M)         UNIT ACI           BEARING         DISTANCE           N 43'25'07" E         160.50'           N 15'37'16" E         120.01'           N 22'55'23" W         135.26'           N 14'50'32" W         132.06'           N 37'01'14" E         1078.79'	REAGE - 413.119	ACRES	WELL HICKS U11H QUAPLE ONCO REFERENCE DETAIL	west of Longitude: <u>80° 45' 00</u> " west of Longitude: <u>80° 42' 30</u> " 30
FILE #:     HICKS U11H       DRAWING #:     HICKS U11H       SCALE:     1" = 2000'       MINIMUM DEGREE     OF ACCURACY:       OF ACCURACY:     1/2500       PROVEN SOURCE     U.S.G.S. MONUMENT       OF ELEVATION:     THOMAS 1498.81'	IS 44'29'15" E 2040.19' I, THE UNDER PLAT IS CORRECT TO BELIEF AND SHOWS AI LAW AND THE REGULA THE DEPARTMENT OF Signed: R.P.E.:	LL THE INFORMATIC TIONS ISSUED AND ENVIRONMENTAL	NOWLEDGE AND N REQUIRED BY PRESCRIBED BY	No. 200 STATE O PROFESSIONAL PLACE SEA	
(+) DENOTES LOCATION OF WELL ON UNITED STATES TOPOGRAPHIC MAPS WVDEP OFFICE OF OIL & GAS 601 57TH STREET CHARLESTON, WV 25304				2018 HICKS U11H	Rev XX 1 H&A
Well Type: Oil Waste Disposal			Liquid Injection		Shallow
WATERSHED: MIDDLE GRAVE CREEK-GRAVE C			EVATION:		
COUNTY/DISTRICT: MARSHALL / CLAY			CLEN EAST		
SURFACE OWNER:	R 🗌 REDRILL 🗌 FR	ACTURE OR STIM	ACREAGE:	G OFF OLD FORM	1/2018 MATION []
TARGET FORMATION: POINT PLEASANT		ESTIMATED DEP	TH: TVD: 11,	300'± TMD:23,57	6.75 '±
WELL OPERATOR CHEVRON APPALACHIA,	LLC	DESIGNATED AC		E. TAWNEY	
Address 700 CHERRINGTON PARKWAY City CORAOPOLIS State PA Zi			STREET, EAST SUITE		01-3202

# HICKS U11H PAGE 4 OF 10

	SURFACE OWNER	OIL & GAS OWNER	DIST-TM/PAR
	THOMAS E. HICKS	CHRISTA DAWN HICKS ET AL	4-8/37
	LILLIE LAVERN GAREY	LILUE LAVERN GAREY	4-8/36
	SIDNEY P. POND ET UX	SIDNEY P. POND ET UX	4-8/36.2
	VICKIE L. & SIDNEY P. POND	SIDNEY P. POND ET UX	4-8/36.1
	CONSOLIDATION COAL COMPANY/MURRAY ENERGY C/O LAND DEPT.	CNX GAS COMPANY LLC	4-12/25
	CONSOLIDATION COAL COMPANY/MURRAY ENERGY C/O LAND DEPT.		4-8/39
	MABEL JUANITA WILLIAMS	MABEL J. WILLIAMS	4-8/23
	HENRY W. & LINDA M. ASTON	HENRY ASTON ET UX	4-8/19
	BONAR FAMILY IRREVOCABLE TR	BONAR FAMILY IREV TRST DTD 2/12/2009	4-8/18
0	HENRY W. & LINDA M. ASTON-LIFE	HENRY ASTON ET UX	4-8/17
	Contraction of the contraction o	LEO GAMBLE	
		BILLIE D. BRENNAN	
		BARBARA RIGGLE	
		NOREEN G. MILLER ET VIR	
		ANNE LONG HAND ET VIR	
		JOHN M. GAMBLE	
		MARGARET M. VERRALL	
		LARRY MCCULLOUGH	
		MARK CARTER GAMBLE	
		CHARLES PAUL GAMBLE ET UX	
		CLARICE BURT	
		DONALD CARMICHAEL	1
		JANE ANN DAY	1
		PEGGY FILLMORE	
		BILLIE JO GARNER	
		ARDITH HOLMES	
		ELEANOR HOLMES	-
		GENE LAWSON HOLMES	-
		MARY HOLMES	-
		MART HOLMES MITCHELL R. HOLMES	
		RONALD LEMOYNE HOLMES	-
			-
		TIM HOLMES	-
		VIRGINIA HOLMES	-
		MYRNA LOUANN HOLSTINE	-
		LYLA LORRAINE HUBBS	-
		BONNIE LIBRIZZI	-
	0	MARY LOUISE LIPSKY	-
		KAREN V. MAAS	-
		VERA MARIE MIDCAP	-
		MAVARENE L. REDD	-
		EULA RICHARDS BY AIF CAROYLN THOMPSON	-
		HELEN M. RINE	
		MARILYN LAVONDA RULONG	
		VIOLET P. STANDIFORD	
		CHRISTINE A. CIOCCIA	
		SHIRLEY DULANEY	
		WILLIAM EARNEST	
		JANE ANN GAMBLE	
		JULIA GAMBLE BY AIF MARY JO DOMBROWSKI	
		HOWARD MCCARDLE	
		JOAN MILLIKEN	
		SHERWIN LEE RUCKMAN	
		BOBBI JO STARK	
		BELINDA S. WEST	
		MARY ELLEN WHIPKEY	
		ROBIN WILLIAMS	
		LLOYD ELWOOD HOLMES	
	HENRY W. & LINDA M. ASTON-LIFE	HENRY ASTON ET UX	4-8/18.1
2	JEANIE M. & DEAN HOYT	DEAN HOYT ET UX	4-8/14
5	NANCY L. BONAR KOONTZ	BONAR FAMILY IREV TRST DTD 2/12/2009	4-8/11
	RALPH D. HOYT ET UX	LEO GAMBLE	4-8/17.1
		BILLIE D. BRENNAN	
		BARBARA RIGGLE	
		NOREEN G. MILLER ET VIR	
		ANNE LONG HAND ET VIR	
		JOHN M. GAMBLE	
		MARGARET M. VERRALL	1
		LARRY MCCULLOUGH	1
		MARK CARTER GAMBLE	1
		CHARLES PAUL GAMBLE ET UX	1
		CLARICE BURT	
		DONALD CARMICHAEL	
		JANE ANN DAY	-
		PEGGY FILLMORE	-
			-
		BILLIE JO GARNER	
		ADDITU HOLMER	1
		ARDITH HOLMES	
		ELEANOR HOLMES	
		and the second	



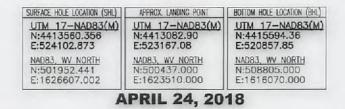
SURFACE HOLE LOCATION (SHL)	APPROX. LANDING POINT	BOITOM HOLE LOCATION (BHL)
UTM 17-NAD83(M)	UTM 17-NAD83(M)	UTM 17-NAD83(M)
N:4413560.356	N:4413082.90	N:4415594.36
E:524102.873	E:523167.08	E:520857.85
NAD83, WV NORTH	NAD83, WV NORTH	NAD83, WV NORTH
N:501952.441	N:500437.000	N:508805.000
E:1626607.002	E:1623510.000	E:1616070.000

51-02001 HGA

# HICKS U11H PAGE 5 OF 10

	SURFACE OWNER	OIL & GAS OWNER	DIST-TM/PAR
4	CONTINUED	JANICE A. HOLMES	
		MARY HOLMES	-
		MITCHELL R. HOLMES	-
		RONALD LEMOYNE HOLMES TIM HOLMES	-
		VIRGINIA HOLMES	-
			-
		MYRNA LOUANN HOLSTINE	
		LYLA LORRAINE HUBBS	-
		BONNIE LIBRIZZI	
		MARY LOUISE LIPSKY	-
		KAREN V. MAAS	
		VERA MARIE MIDCAP	
		MAVARENE L. REDD	
		EULA RICHARDS BY AIF CAROLYN THOMPSON	-
		HELEN M. RINE	-
		MARILYN LAVONDA RULONG	-
		VIOLET P. STANDIFORD	-
		CHRISTINE A. CIOCCIA	-
		SHIRLEY DULANEY	-
		WILLIAM EARNEST	-
		JANE ANN GAMBLE	-
		JULIA GAMBLE BY AIF MARY JO DOMBROWSKI	-
		HOWARD MCCARDLE	-
		JOAN MILLIKEN	-
		SHERWIN LEE RUCKMAN	-
		BOBBIE JO STARK	-
		BELINDA S. WEST	
		MARY ELLEN WHIPKEY	-
		ROBIN WILLIAMS	-
		LLOYD ELWOOD HOLMES	
_		RALPH HOYT ET UX	
5	AMBER R. CLARK	LEO GAMBLE	4-8/17.2
		BILLIE D. BRENNAN	-
		BARBARA RIGGLE	
		NOREEN G. MILLER ET VIR	
		ANNE LONG HAND ET VIR	-
		JOHN M. GAMBLE	
		MARGARET M. VERRALL	
		LARRY MCCULLOUGH	
		MARK CARTER GAMBLE	
		CHARLES PAUL GAMBLE ET UX	
		CLARICE BURT	_
		DONALD CARMICHAEL	_
		JANE ANN DAY	
		PEGGY FILLMORE	
		BILLIE JO GARNER	
		ARDITH HOLMES	
		ELEANOR HOLMES	
		GENE LAWSON HOLMES	
		JANICE A. HOLMES	-
		MARY HOLMES	_
		MITCHELL R. HOLMES	
		RONALD LEMOYNE HOLMES	-
		TIM HOLMES	_
		VIRGINIA HOLMES	-
		MYRNA LOUANN HOLSTINE	_
		LYLA LORRAINE HUBBS	
		BONNIE LIBRIZZI	
		MARY LOUISE LIPSKY	
		KAREN V. MAAS	
		VERA MARIE MIDCAP	-
		MAVARENE L. REDD	
		EULA RICHARDS BY AIF CAROLYN THOMPSON	
		HELEN M. RINE	-
		MARILYN LAVONDA RULONG	
		VIOLET P. STANDIFORD	
		CHRISTINE A. CIOCCIA	
		SHIRLEY DULANEY	-
		WILLIAM EARNEST	
		JANE ANN GAMBLE	
		JULIA GAMBLE BY AIF MARY JO DOMBROWSK	
		HOWARD MCCARDLE	
		JOAN MILLIKEN	
		SHERWIN LEE RUCKMAN	
		BOBBI JO STARK	

51-02001 06/01/2018



Blue Mountain Inc. 11023 MASON DIXON HIGHWAY BURTON, WY 26552 PHONE: (304) 662-6486

# HICKS U11H PAGE 6 OF 10

15	SURFACE OWNER		DIST-TM/PAP
0	CONTINUED	MARY ELLEN WHIPKEY ROBIN WILLIAMS	
		LLOYD ELWOOD HOLMES	
		AMBER R. CLARK	
6	RONALD P. & EILEEN C. STROPE		4-8/17.4
•	How the treat of short	BILLIE D. BRENNAN	+ 0/1/.4
		BARBARA RIGGLE	
		NOREEN G. MILLER ET VIR	
		ANNE LONG HAND ET VIR	
		JOHN M. GAMBLE	
		MARGARET M. VERRALL	
		LARRY MCCULLOUGH	
		MARK CARTER GAMBLE	
		CHARLES PAUL GAMBLE ET UX	
		CLARICE BURT	
		DONALD CARMICHAEL	
		JANE ANN DAY	
		PEGGY FILLMORE	
		BILLIE JO GARNER	
		ARDITH HOLMES	
		ELEANOR HOLMES	
		GENE LAWSON HOLMES	
		JANICE A. HOLMES	
		MARY HOLMES	
		MITCHELL R. HOLMES	
		RONALD LEMOYNE HOLMES	
		TIM HOLMES	
		VIRGINIA HOLMES	
		MYRNA LOUANN HOLSTINE	
		LYLA LORRAINE HUBBS	
		BONNIE LIBRIZZI	
		MARY LOUISE LIPSKY	
		KAREN V. MAAS	
		VERA MARIE MIDCAP	
		MAVARENE L. REDD EULA RICHARDS BY AIF CAROLYN THOMPSON	
		HELEN M. RINE	
		MARILYN LAVONDA RULONG	
		VIOLET P. STANDIFORD	
		CHRISTINE A. CIOCCIA	
		SHIRLEY DULANEY	
		WILLIAM EARNEST	
		JANE ANN GAMBLE	
		JULIA GAMBLE BY AIF MARY JO DOMBROWSKI	
		HOWARD MCCARDLE	
		JOAN MILLIKEN	
		SHERWIN LEE RUCKMAN	
		BOBBI JO STARK	
	0.	BELINDA S. WEST	
		MARY ELLEN WHIPKEY	
		ROBIN WILLIAMS	
		LLOYD ELWOOD HOLMES	
		RONALD STROPE ET UX	
17	JEANIE M. & DEAN HOYT	LEO GAMBLE	4-8/13
		BILLIE D. BRENNAN	
		BARBARA RIGGLE	
		NOREEN G. MILLER ET VIR	
		ANNE LONG HAND ET VIR	
		JOHN M. GAMBLE	
		MARGARET M. VERRALL	
		LARRY MCCULLOUGH	
		MARK CARTER GAMBLE	
		CHARLES PAUL GAMBLE ET UX	
		CLARICE BURT	
		DONALD CARMICHAEL	
		JANE ANN DAY	
		PEGGY FILLMORE BILLIE JO GARNER	
		ARDITH HOLMES	
		GENE LAWSON HOLMES	
		JANICE A. HOLMES MARY HOLMES	
		MARY HOLMES MITCHELL R. HOLMES	
		MITCHELL N. HULMES	100
		RONALD LEMOYNE HOLMES	

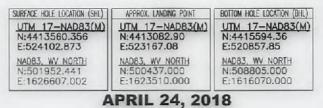
### 51-0 2004 106/01/2018



Blue Mountain Inc. 11023 MASON DIXON HIGHWAY BURTON, WY 26562 PHONE: (304) 662-6486

# HICKS U11H PAGE 7 OF 10

	SURFACE OWNER	OIL & GAS OWNER	DIST-TM/PAR
1	CONTINUED	VIRGINIA HOLMES MYRNA LOUANN HOLSTINE	-
		LYLA LORRAINE HUBBS	
		BONNIE LIBRIZZI	1
		MARY LOUISE LIPSKY	]
		KAREN V. MAAS	
		VERA MARIE MIDCAP	
		MAVARENE L. REDD EULA RICHARDS BY AIF CAROLYN THOMPSON	-
		HELEN M. RINE	
		MARILYN LAVONDA RULONG	1
		VIOLET P. STANDIFORD	]
		CHRISTINE A. CIOCCIA	
		SHIRLEY DULANEY	
		WILLIAM EARNEST	-
		JANE ANN GAMBLE JULIA GAMBLE BY AIF MARY JO DOMBROWSKI	-
		HOWARD MCCARDLE	
		JOAN MILLIKEN	
		SHERWIN LEE RUCKMAN	1
		BOBBIE JO STARK	
		BELINDA S. WEST	
		MARY ELLEN WHIPKEY	-
		ROBIN WILLIAMS	1
		LLOYD ELWOOD HOLMES MICHAEL MULDREW JR.	
1	JEANIE M. & DEAN A. HOYT	LEO GAMBLE	4-8/17.3
		BILLIE D. BRENNAN	
		BARBARA RIGGLE	
		NOREEN G. MILLER ET VIR	
		ANNE LONG HAND ET VIR	-
		JOHN M. GAMBLE MARGARET M. VERRALL	
		LARRY MCCULLOUGH	
		MARK CARTER GAMBLE	
		CHARLES PAUL GAMBLE ET UX	
		CLARICE BURT	
		DONALD CARMICHAEL	-
		JANE ANN DAY PEGGY FILLMORE	
		BILLIE JO GARNER	-
		ARDITH HOLMES	-
		ELEANOR HOLMES	
		GENE LAWSON HOLMES	
		JANICE A. HOLMES	
		MARY HOLMES	-
		MITCHELL R. HOLMES	-
		RONALD LEMOYNE HOLMES TIM HOLMES	-
		VIRGINIA HOLMES	
		MYRNA LOUANN HOLSTINE	
		LYLA LORRAINE HUBBS	
		BONNIE LIBRIZZI	
		MARY LOUISE LIPSKY	-
		KAREN V. MAAS	-
		VERA MARIE MIDCAP	-
		MAVARENE L. REDD EULA RICHARDS BY AIF CAROLYN THOMPSON	-
		HELEN M. RINE	
		MARILYN LAVONDA RULONG	1
		VIOLET P. STANDIFORD	
		CHRISTINE A. CIOCCIA	
		SHIRLEY DULANEY	
		WILLIAM EARNEST	-
		JANE ANN GAMBLE JULIA GAMBLE BY AIF MARY JO DOMBROWSKI	-
		HOWARD MCCARDLE	1
		JOAN MILLIKEN	1
		SHERWIN LEE RUCKMAN	
		BOBBI JO STARK	-
		BELINDA S. WEST	-
		MARY ELLEN WHIPKEY	-
		ROBIN WILLIAMS	-
		DEAN HOYT ET UX	1
	ALT N. A. DEDIGEARD TAD	MYRON BERISFORD ET UX	4-8/12
3	CATHY R. BERISFORD-TOD		



Blue Mountain Inc. 11023 MASON DIXON HIGHWAY BURTON, WV 26562 PHONE: (304) 662-6486

# HICKS U11H PAGE 8 OF 10

	SURFACE OWNER	OIL & GAS OWNER	DIST-TM/PAR
21	CHARLES W. JR. & JUDY MERCER	SANDRA KAY WARNER	4-8/16
		PATSY SUE BAYHA	
		HALLIE LU PETERSON	
		LUCRETIA LEE	
		DELLA K. BOONE	
		DENNIS PARSONS	
		DR. CASPER E. CLINE	
		CHARLOTTE L. STROMSLAND	
22	MARY E. PERSINGER & JANET C. HUNNELL ET AL	JOHN L. FOX	4-5/54.1
		KAREN M. FOX	
		CHRISTI F. PRESTON	
		JOHN L. FOX II	
		CYNTHIA S. HAMILTON	
		DOROTHY A. ARGENTA	
		PAUL T. ARGENTA	
		MARY E. PERSINGER	
		JANET C. HUNNELL	
		MICHAEL PERSINGER	
		BETH BLAKE	
		KAREN FOX EVANS	
		WILLIAM B. FOX	
		LINDA SMITH	
		ANN MILLER	
23	CINDI L. KALE	STANLEY PATTERSON ET UX	4-8/1
24	MARSHALL CO AIRPORT AUTHORITY	JOHN LEONARD FOX	4-5/54.3
- 7	In the of the out for out of the	KAREN M. FOX	
		CHRISTI F. PRESTON	
		JOHN L. FOX II	
		CYNTHIA S. HAMILTON	
		DOROTHY A. ARGENTA	
		JOAN E. KRESS	
		WILLIAM P. ARGENTA	-
		PAUL T. ARGENTA	
		MARY E. PERSINGER	-
		JANET C. HUNNELL	
		MICHAEL PERSINGER	-
		BETH BLAKE	
		KAREN FOX EVANS	
		BRAD FOX	
		LINDA SMITH	
		ANN MILLER	
	and the second sec	WILLIAM B. FOX	
25	BRADLEY C. RINE	LINDSEY E. RACKLEY	4-5/52
		ERIC HATHAWAY ET UX	
		ERINE HATHAWAY	
		NANCY D. RACKLEY ET VIR	
		KIMBERLY HATHAWAY GOBLE ET VIR	
		GARY LEE HATHAWAY ET UX	
		JUDITH KULL TRST DTD 7/31/1985	
		EUZABETH G. KULL REV TRST DTD 10/21/1997	
		DOROTHY SEDOSKY	
		GENE DAKAN ET UX	
	and the second sec	DOLLYE GUZEK ET VIR	
26	BRENDA FAYE RINE	LINDSEY E. RACKLEY	4-5/52.2
		ERIC HATHAWAY ET UX	
		ERINE HATHAWAY	
		NANCY D. RACKLEY ET VIR	
		KIMBERLY HATHAWAY GOBLE ET VIR	
		GARY LEE HATHAWAY ET UX	
		JUDITH KULL TRST DTD 7/31/1985	
		ELIZABETH G. KULL REV TRST DTD 10/21/1997	
		DOROTHY SEDOSKY	
		GENE DAKAN ET UX	
		DOLLYE GUZEK ET VIR	
27	BRENDA FAYE RINE	LINDSEY E. RACKLEY	4-5/52.1
		ERIC HATHAWAY ET UX	
		ERINE HATHAWAY	
		NANCY D. RACKLEY ET VIR	1
		KIMBERLY HATHAWAY GOBLE ET VIR	1
		GARY LEE HATHAWAY ET UX	
		JUDITH KULL TRST DTD 7/31/1985	-
		ELIZABETH G. KULL REV TRST DTD 10/21/1997	-
		DOROTHY SEDOSKY	
		GENE DAKAN ET UX DOLLYE GUZEK ET VIR	

06/01/2018 51-02004HGA



SURFACE HOLE LOCATION (SHL)	APPROX. LANDING POINT	BOITOM HOLE LOCATION (BHL)
UTM 17-NAD83(M)	<u>UTM 17-NADB3(M)</u>	UTM 17-NAD83(M)
N:4413560.356	N:4413082.90	N:4415594.36
E:524102.873	E:523167.08	E:520857.85
NADB3, WV NORTH	NAD83, WV NORTH	NAD83, WV NORTH
N:501952.441	N:500437.000	N:508805.000
E:1626607.002	E:1623510.000	E:1616070.000

# HICKS U11H PAGE 9 OF 10

28	SURFACE OWNER	OIL & GAS OWNER	DIST-TM/PA
	TRACIE L. NELSON	LINDSEY E. RACKLEY	4-5/50.6
		ERIC HATHAWAY ET UX	-
		ERINE HATHAWAY	-
		NANCY D. RACKLEY ET VIR	-
		KIMBERLY HATHAWAY GOBLE ET VIR	-
		GARY LEE HATHAWAY ET UX	-
		JUDITH KULL TRST DTD 7/31/1985	-
		ELIZABETH G. KULL REV TRST DTD 10/21/1997	-
		DOROTHY SEDOSKY	-
		GENE DAKAN ET UX	-
29	GEOFFREY ERIC HOWE	DOLLYE GUZEK ET VIR	4 5/50
29	GEOFFRET ERIC HOWE	LINDSEY E. RACKLEY	4-5/50
		ERIC HATHAWAY ET UX ERINE HATHAWAY	-
		NANCY D. RACKLEY ET VIR KIMBERLY HATHAWAY GOBLE ET VIR	-
		GARY LEE HATHAWAY ET UX	-
		JUDITH KULL TRST DTD 7/31/1985	-
		ELIZABETH G. KULL REV TRST DTD 10/21/1997	+
			-
		DOROTHY SEDOSKY	-
		GENE DAKAN ET UX	-
30	GREGORY E. AND SUELYNN E. HOWE	DOLLYE GUZEK ET VIR	4-5/51 1
00	SALOURT E. AND SULLINN E. HOWE	LINDSEY E. RACKLEY	4-5/51.1
		ERIC HATHAWAY ET UX	-
		ERINE HATHAWAY	-
		NANCY D. RACKLEY ET VIR KIMBERLY HATHAWAY GOBLE ET VIR	-
		GARY LEE HATHAWAY GUBLE ET VIR	-
		JUDITH KULL TRST DTD 7/31/1985	-
		ELIZABETH G. KULL REV TRST DTD 10/21/1997	-
		DOROTHY SEDOSKY	1
		GENE DAKAN ET UX	-
		DOLLYE GUZEK ET VIR	-
31	ETHEL FAYE HOWE	LINDSEY E. RACKEY	4-5/51
	LINE TALL NORE	EIRC HATHAWAY ET UX	+ 5/51
		ERINIE HATHAWAY	
		NANCY D. RACKLEY ET VIR	-
		KIMBERLY HATHAWAY GOBLE ET VIR	-
		GARY LEE HATHAWAY ET UX	1
		JUDITH KULL TRST DTD 7/31/985	
		ELIZABETH G. KULL REV TRS DTD 10/21/1997	-
		DOROTHY SEDOSKY	-
		GENE DAKAN ET UX	-
		DOLLY GUZEK ET VIR	-
		DOLLI GOZEK LI VIK	
30	SARAH J KNABENSHUE ET AL	HOWARD BONAR CONNER ET AL	4-5/55
	SARAH J. KNABENSHUE ET AL	HOWARD BONAR CONNER ET AL	4-5/55
	SARAH J. KNABENSHUE ET AL ROBERT P. CARNAHAN ET UX	LINDSEY E. RACKLEY	4-5/55 4-5/50.4
32 53		LINDSEY E. RACKLEY ERIC HATHAWAY ET UX	
		LINDSEY E. RACKLEY ERIC HATHAWAY ET UX ERINE HATHAWAY	
		LINDSEY E. RACKLEY ERIC HATHAWAY ET UX ERINE HATHAWAY NANCY D. RACKLEY ET VIR	
		LINDSEY E. RACKLEY ERIC HATHAWAY ET UX ERINE HATHAWAY NANCY D. RACKLEY ET VIR KIMBERLY HATHAWAY GOBLE ET VIR	
		LINDSEY E. RACKLEY ERIC HATHAWAY ET UX ERINE HATHAWAY NANCY D. RACKLEY ET VIR KIMBERLY HATHAWAY GOBLE ET VIR GARY LEE HATHAWAY ET UX	
		LINDSEY E. RACKLEY ERIC HATHAWAY ET UX ERINE HATHAWAY NANCY D. RACKLEY ET VIR KIMBERLY HATHAWAY GOBLE ET VIR GARY LEE HATHAWAY ET UX JUDITH KULL TRST DTD 7/31/1985	4-5/50.4
		LINDSEY E. RACKLEY ERIC HATHAWAY ET UX ERINE HATHAWAY NANCY D. RACKLEY ET VIR KIMBERLY HATHAWAY GOBLE ET VIR GARY LEE HATHAWAY ET UX JUDITH KULL TRST DTD 7/31/1985 ELIZABETH G. KULL REV TRST DTD 10/21/1997	4-5/50.4
		LINDSEY E. RACKLEY ERIC HATHAWAY ET UX ERINE HATHAWAY NANCY D. RACKLEY ET VIR KIMBERLY HATHAWAY GOBLE ET VIR GARY LEE HATHAWAY ET UX JUDITH KULL TRST DTD 7/31/1985 ELIZABETH G. KULL REV TRST DTD 10/21/1997 DOROTHY SEDOSKY	4-5/50.4
		LINDSEY E. RACKLEY ERIC HATHAWAY ET UX ERINE HATHAWAY NANCY D. RACKLEY ET VIR KIMBERLY HATHAWAY GOBLE ET VIR GARY LEE HATHAWAY ET UX JUDITH KULL TRST DTD 7/31/1985 ELIZABETH G. KULL REV TRST DTD 10/21/1997 DOROTHY SEDOSKY GENE DAKAN ET UX	4-5/50.4
3	ROBERT P. CARNAHAN ET UX	LINDSEY E. RACKLEY ERIC HATHAWAY ET UX ERINE HATHAWAY ET UX NANCY D. RACKLEY ET VIR KIMBERLY HATHAWAY GOBLE ET VIR GARY LEE HATHAWAY ET UX JUDITH KULL TRST DTD 7/31/1985 ELIZABETH G. KULL REV TRST DTD 10/21/1997 DOROTHY SEDOSKY GENE DAKAN ET UX DOLLYE GUZEK ET VIR	4-5/50.4
33	ROBERT P. CARNAHAN ET UX SARAH J. KNABENSHUE ET AL	LINDSEY E. RACKLEY ERIC HATHAWAY ET UX ERINE HATHAWAY ET UX KIMBERLY HATHAWAY GOBLE ET VIR GARY LEE HATHAWAY GOBLE ET VIR JUDITH KULL TRST DTD 7/31/1985 ELIZABETH G. KULL REV TRST DTD 10/21/1997 DOROTHY SEDOSKY GENE DAKAN ET UX DOLLYE GUZEK ET VIR HOWARD E. CONNER ET AL	4-5/50.4
3 3 4 35	ROBERT P. CARNAHAN ET UX SARAH J. KNABENSHUE ET AL CLEMENT R. & NANCY L. SHUTLER	LINDSEY E. RACKLEY ERIC HATHAWAY ET UX ERINE HATHAWAY ET UX KIMBERLY HATHAWAY GOBLE ET VIR KIMBERLY HATHAWAY GOBLE ET VIR GARY LEE HATHAWAY ET UX JUDITH KULL TRST DTD 7/31/1985 ELIZABETH G. KULL REV TRST DTD 10/21/1997 DOROTHY SEDOSKY GENE DAKAN ET UX DOLLYE GUZEK ET VIR HOWARD E. CONNER ET AL CLEMENT R. SHUTLER ET UX	4-5/50.4 4-5/56 4-5/56.3
34 35 36	ROBERT P. CARNAHAN ET UX SARAH J. KNABENSHUE ET AL CLEMENT R. & NANCY L. SHUTLER CLEMENT R. SHUTLER ET UX	LINDSEY E. RACKLEY ERIC HATHAWAY ET UX ERINE HATHAWAY ET UX KIMBERLY HATHAWAY GOBLE ET VIR GARY LEE HATHAWAY GOBLE ET VIR GARY LEE HATHAWAY ET UX JUDITH KULL TRST DTD 7/31/1985 ELIZABETH G. KULL REV TRST DTD 10/21/1997 DOROTHY SEDOSKY GENE DAKAN ET UX DOLLYE GUZEK ET VIR HOWARD E. CONNER ET AL CLEMENT R. SHUTLER ET UX	4-5/50.4 4-5/56 4-5/56.3 4-5/56.2
33 34 35 36 37	ROBERT P. CARNAHAN ET UX SARAH J. KNABENSHUE ET AL CLEMENT R. & NANCY L. SHUTLER CLEMENT R. SHUTLER ET UX SIDNEY L. RAPER ET UX	LINDSEY E. RACKLEY ERIC HATHAWAY ET UX ERINE HATHAWAY ET UX KIMBERLY HATHAWAY GOBLE ET VIR GARY LEE HATHAWAY GOBLE ET VIR GARY LEE HATHAWAY GOBLE ET VIR JUDITH KULL TRST DTD 7/31/1985 ELIZABETH G. KULL REV TRST DTD 10/21/1997 DOROTHY SEDOSKY GENE DAKAN ET UX DOLLYE GUZEK ET VIR HOWARD E. CONNER ET AL CLEMENT R. SHUTLER ET UX CLEMENT R. SHUTLER ET UX SIDNEY L. RAPER	4-5/50.4 4-5/56 4-5/56.3 4-5/56.2 4-5/60
33 34 35 36 37 38	ROBERT P. CARNAHAN ET UX SARAH J. KNABENSHUE ET AL CLEMENT R. & NANCY L. SHUTLER CLEMENT R. SHUTLER ET UX SIDNEY L. RAPER ET UX SETH C. WEEKLY	LINDSEY E. RACKLEY ERIC HATHAWAY ET UX ERINE HATHAWAY ET UX KIMBERLY HATHAWAY GOBLE ET VIR GARY LEE HATHAWAY GOBLE ET VIR GARY LEE HATHAWAY ET UX JUDITH KULL TRST DTD 7/31/1985 ELIZABETH G. KULL REV TRST DTD 10/21/1997 DOROTHY SEDOSKY GENE DAKAN ET UX DOLLYE GUZEK ET VIR HOWARD E. CONNER ET AL CLEMENT R. SHUTLER ET UX CLEMENT R. SHUTLER ET UX SIDNEY L. RAPER SETH C. WEEKLY ET UX	4-5/50.4 4-5/56 4-5/56.3 4-5/56.2
33 34 35 36 37 38 39	ROBERT P. CARNAHAN ET UX SARAH J. KNABENSHUE ET AL CLEMENT R. & NANCY L. SHUTLER CLEMENT R. SHUTLER ET UX SIDNEY L. RAPER ET UX SETH C. WEEKLY RONALD D. AND BARBARA A. MASON	LINDSEY E. RACKLEY ERIC HATHAWAY ET UX ERINE HATHAWAY ET UX ERINE HATHAWAY NANCY D. RACKLEY ET VIR KIMBERLY HATHAWAY GOBLE ET VIR GARY LEE HATHAWAY ET UX JUDITH KULL TRST DTD 7/31/1985 ELIZABETH G. KULL REV TRST DTD 10/21/1997 DOROTHY SEDOSKY GENE DAKAN ET UX DOLLYE GUZEK ET VIR HOWARD E. CONNER ET AL CLEMENT R. SHUTLER ET UX CLEMENT R. SHUTLER ET UX SIDNEY L. RAPER SETH C. WEEKLY ET UX HILDA M. BLAKE BY AIF	4-5/50.4 4-5/56 4-5/56.3 4-5/56.2 4-5/60 4-5/57.1
3 3 3 3 3 3 3 3 3 3 3 9 40	ROBERT P. CARNAHAN ET UX SARAH J. KNABENSHUE ET AL CLEMENT R. & NANCY L. SHUTLER CLEMENT R. SHUTLER ET UX SIDNEY L. RAPER ET UX SETH C. WEEKLY RONALD D. AND BARBARA A. MASON JILL L. KULAVIK	LINDSEY E. RACKLEY ERIC HATHAWAY ET UX ERINE HATHAWAY ET UX KIMBERLY HATHAWAY GOBLE ET VIR GARY LEE HATHAWAY GOBLE ET VIR GARY LEE HATHAWAY ET UX JUDITH KULL TRST DTD 7/31/1985 ELIZABETH G. KULL REV TRST DTD 10/21/1997 DOROTHY SEDOSKY GENE DAKAN ET UX DOLLYE GUZEK ET VIR HOWARD E. CONNER ET AL CLEMENT R. SHUTLER ET UX CLEMENT R. SHUTLER ET UX SIDNEY L. RAPER SETH C. WEEKLY ET UX HILDA M. BLAKE BY AIF THOMAS KULAVIK	4-5/50.4 4-5/56 4-5/56.3 4-5/56.2 4-5/60 4-5/57.1 4-5/58
3 3 3 3 3 3 3 3 3 3 3 3 3 3 3 9 40 4 1	ROBERT P. CARNAHAN ET UX SARAH J. KNABENSHUE ET AL CLEMENT R. & NANCY L. SHUTLER CLEMENT R. SHUTLER ET UX SIDNEY L. RAPER ET UX SETH C. WEEKLY RONALD D. AND BARBARA A. MASON JILL L. KULAVIK DANIEL E. HOLMES	LINDSEY E. RACKLEY ERIC HATHAWAY ET UX ERINE HATHAWAY ET UX KIMBERLY HATHAWAY GOBLE ET VIR GARY LEE HATHAWAY GOBLE ET VIR GARY LEE HATHAWAY ET UX JUDITH KULL TRST DTD 7/31/1985 ELIZABETH G. KULL REV TRST DTD 10/21/1997 DOROTHY SEDOSKY GENE DAKAN ET UX DOLLYE GUZEK ET VIR HOWARD E. CONNER ET AL CLEMENT R. SHUTLER ET UX CLEMENT R. SHUTLER ET UX CLEMENT R. SHUTLER ET UX SIDNEY L. RAPER SETH C. WEEKLY ET UX HILDA M. BLAKE BY AIF THOMAS KULAVIK DANIEL E. HOLMES	4-5/50.4 4-5/56 4-5/56.3 4-5/56.2 4-5/56.2 4-5/57.1 4-5/58 4-5/58 4-5/59
33 34 35 36 37 38 39 40 41 42	ROBERT P. CARNAHAN ET UX SARAH J. KNABENSHUE ET AL CLEMENT R. & NANCY L. SHUTLER CLEMENT R. SHUTLER ET UX SIDNEY L. RAPER ET UX SETH C. WEEKLY RONALD D. AND BARBARA A. MASON JILL L. KULAVIK DANIEL E. HOLMES ROCKY LEE DOBBS	LINDSEY E. RACKLEY ERIC HATHAWAY ET UX ERINE HATHAWAY ET UX ERINE HATHAWAY NANCY D. RACKLEY ET VIR KIMBERLY HATHAWAY GOBLE ET VIR GARY LEE HATHAWAY ET UX JUDITH KULL TRST DTD 7/31/1985 ELIZABETH G. KULL REV TRST DTD 10/21/1997 DOROTHY SEDOSKY GENE DAKAN ET UX DOLLYE GUZEK ET VIR HOWARD E. CONNER ET AL CLEMENT R. SHUTLER ET UX CLEMENT R. SHUTLER ET UX SIDNEY L. RAPER SETH C. WEEKLY ET UX HILDA M. BLAKE BY AIF THOMAS KULAVIK DANIEL E. HOLMES RUSSELL A. MCCLURE ET UX	4-5/50.4 4-5/56 4-5/56.3 4-5/56.2 4-5/57.1 4-5/58 4-5/59 4-5/59 4-5/60.3 4-5/60.2
34 35 36 37 38 39 40 41 42 43	ROBERT P. CARNAHAN ET UX SARAH J. KNABENSHUE ET AL CLEMENT R. & NANCY L. SHUTLER CLEMENT R. SHUTLER ET UX SIDNEY L. RAPER ET UX SETH C. WEEKLY RONALD D. AND BARBARA A. MASON JILL L. KULAVIK DANIEL E. HOLMES ROCKY LEE DOBBS FREDERIC S. & DIANA M. MAKARA	LINDSEY E. RACKLEY ERIC HATHAWAY ET UX ERINE HATHAWAY ET UX ERINE HATHAWAY ET UX NANCY D. RACKLEY ET VIR KIMBERLY HATHAWAY GOBLE ET VIR GARY LEE HATHAWAY GOBLE ET VIR GARY LEE HATHAWAY ET UX JUDITH KULL TRST DTD 7/31/1985 ELIZABETH G. KULL REV TRST DTD 10/21/1997 DOROTHY SEDOSKY GENE DAKAN ET UX DOLLYE GUZEK ET VIR HOWARD E. CONNER ET AL CLEMENT R. SHUTLER ET UX CLEMENT R. SHUTLER ET UX SIDNEY L. RAPER SETH C. WEEKLY ET UX HILDA M. BLAKE BY AIF THOMAS KULAVIK DANIEL E. HOLMES RUSSELL A. MCCLURE ET UX THOMAS BERISFORD ET UX	4-5/50.4 4-5/56 4-5/56.3 4-5/56.2 4-5/56.2 4-5/57.1 4-5/58 4-5/59 4-5/59 4-5/60.3
34 35 36 37 38 39 40 41 42 43 44	ROBERT P. CARNAHAN ET UX SARAH J. KNABENSHUE ET AL CLEMENT R. & NANCY L. SHUTLER CLEMENT R. SHUTLER ET UX SIDNEY L. RAPER ET UX SETH C. WEEKLY RONALD D. AND BARBARA A. MASON JILL L. KULAVIK DANIEL E. HOLMES ROCKY LEE DOBBS FREDERIC S. & DIANA M. MAKARA JEREMY S. HILL	LINDSEY E. RACKLEY ERIC HATHAWAY ET UX ERINE HATHAWAY ET UX ERINE HATHAWAY NANCY D. RACKLEY ET VIR KIMBERLY HATHAWAY GOBLE ET VIR GARY LEE HATHAWAY ET UX JUDITH KULL TRST DTD 7/31/1985 ELIZABETH G. KULL REV TRST DTD 10/21/1997 DOROTHY SEDOSKY GENE DAKAN ET UX DOLLYE GUZEK ET VIR HOWARD E. CONNER ET AL CLEMENT R. SHUTLER ET UX CLEMENT R. SHUTLER ET UX SIDNEY L. RAPER SETH C. WEEKLY ET UX HILDA M. BLAKE BY AIF THOMAS KULAVIK DANIEL E. HOLMES RUSSELL A. MCCLURE ET UX	4-5/50.4 4-5/56 4-5/56.3 4-5/56.2 4-5/60.2 4-5/60.3 4-5/60.2 4-5/60.2 4-5/61
34 35 36 37 38 39 40 41 42 43 44	ROBERT P. CARNAHAN ET UX SARAH J. KNABENSHUE ET AL CLEMENT R. & NANCY L. SHUTLER CLEMENT R. & NANCY L. SHUTLER CLEMENT R. SHUTLER ET UX SIDNEY L. RAPER ET UX SETH C. WEEKLY RONALD D. AND BARBARA A. MASON JILL L. KULAVIK DANIEL E. HOLMES ROCKY LEE DOBBS FREDERIC S. & DIANA M. MAKARA JEREMY S. HILL WOOD FAMILY TRUST	LINDSEY E. RACKLEY ERIC HATHAWAY ET UX ERINE HATHAWAY ET UX ERINE HATHAWAY NANCY D. RACKLEY ET VIR KIMBERLY HATHAWAY GOBLE ET VIR GARY LEE HATHAWAY GOBLE ET VIR GARY LEE HATHAWAY GOBLE ET VIR JUDITH KULL TRST DTD 7/31/1985 ELIZABETH G. KULL REV TRST DTD 10/21/1997 DOROTHY SEDOSKY GENE DAKAN ET UX DOLLYE GUZEK ET VIR HOWARD E. CONNER ET AL CLEMENT R. SHUTLER ET UX CLEMENT R. SHUTLER ET UX SIDNEY L. RAPER SETH C. WEEKLY ET UX HILDA M. BLAKE BY AIF THOMAS KULAVIK DANIEL E. HOLMES RUSSELL A. MCCLURE ET UX THOMAS BERISFORD ET UX JEREMY S. HILL ET UX	4-5/50.4 4-5/56 4-5/56.3 4-5/56.2 4-5/50.2 4-5/50.1 4-5/58 4-5/59 4-5/60.3 4-5/60.2 4-5/61 4-5/19.6
34 35 36 37 38 39 40 41 42 43 44 45 46	ROBERT P. CARNAHAN ET UX SARAH J. KNABENSHUE ET AL CLEMENT R. & NANCY L. SHUTLER CLEMENT R. & NANCY L. SHUTLER CLEMENT R. SHUTLER ET UX SIDNEY L. RAPER ET UX SETH C. WEEKLY RONALD D. AND BARBARA A. MASON JILL L. KULAVIK DANIEL E. HOLMES ROCKY LEE DOBBS FREDERIC S. & DIANA M. MAKARA JEREMY S. HILL WOOD FAMILY TRUST JAMES COFER ET UX	LINDSEY E. RACKLEY ERIC HATHAWAY ET UX ERINE HATHAWAY ET UX ERINE HATHAWAY NANCY D. RACKLEY ET VIR KIMBERLY HATHAWAY GOBLE ET VIR GARY LEE HATHAWAY GOBLE ET VIR JUDITH KULL TRST DTD 7/31/1985 ELIZABETH G. KULL REV TRST DTD 10/21/1997 DOROTHY SEDOSKY GENE DAKAN ET UX DOLLYE GUZEK ET VIR HOWARD E. CONNER ET AL CLEMENT R. SHUTLER ET UX CLEMENT R. SHUTLER ET UX CLEMENT R. SHUTLER ET UX SIDNEY L. RAPER SETH C. WEEKLY ET UX HILDA M. BLAKE BY AIF THOMAS KULAVIK DANIEL E. HOLMES RUSSELL A. MCCLURE ET UX THOMAS BERISFORD ET UX JEREMY S. HILL ET UX	4-5/50.4 4-5/56.4 4-5/56.3 4-5/56.2 4-5/57.1 4-5/58 4-5/59 4-5/60.3 4-5/60.3 4-5/60.2 4-5/61 4-5/19.6 4-5/19
33 34 35 36 37 38 39 40 41 42 43 44 45 46 47	ROBERT P. CARNAHAN ET UX SARAH J. KNABENSHUE ET AL CLEMENT R. & NANCY L. SHUTLER CLEMENT R. SHUTLER ET UX SIDNEY L. RAPER ET UX SETH C. WEEKLY RONALD D. AND BARBARA A. MASON JILL L. KULAVIK DANIEL E. HOLMES ROCKY LEE DOBBS FREDERIC S. & DIANA M. MAKARA JEREMY S. HILL WOOD FAMILY TRUST JAMES COFER ET UX JAMES COFER ET UX	LINDSEY E. RACKLEY ERIC HATHAWAY ET UX ERINE HATHAWAY ET UX ERINE HATHAWAY NANCY D. RACKLEY ET VIR KIMBERLY HATHAWAY GOBLE ET VIR GARY LEE HATHAWAY GOBLE ET VIR JUDITH KULL TRST DTD 7/31/1985 ELIZABETH G. KULL REV TRST DTD 10/21/1997 DOROTHY SEDOSKY GENE DAKAN ET UX DOLLYE GUZEK ET VIR HOWARD E. CONNER ET AL CLEMENT R. SHUTLER ET UX CLEMENT R. SHUTLER ET UX SIDNEY L. RAPER SETH C. WEEKLY ET UX HILDA M. BLAKE BY AIF THOMAS KULAVIK DANIEL E. HOLMES RUSSELL A. MCCLURE ET UX THOMAS BERISFORD ET UX JEREMY S. HILL ET UX SAMUEL J. WOOD ET UX	4-5/50.4 4-5/56.4 4-5/56.3 4-5/56.2 4-5/56.2 4-5/60.4 4-5/57.1 4-5/58 4-5/60.3 4-5/60.3 4-5/61.4 4-5/19.6 4-5/19.6 4-5/19.6
34 35 36 37 38 39 40 41 42 43 44 45 46 47 48	ROBERT P. CARNAHAN ET UX SARAH J. KNABENSHUE ET AL CLEMENT R. & NANCY L. SHUTLER CLEMENT R. SHUTLER ET UX SIDNEY L. RAPER ET UX SETH C. WEEKLY RONALD D. AND BARBARA A. MASON JILL L. KULAVIK DANIEL E. HOLMES ROCKY LEE DOBBS FREDERIC S. & DIANA M. MAKARA JEREMY S. HILL WOOD FAMILY TRUST JAMES COFER ET UX CURTIS W. ALLEN ET UX	LINDSEY E. RACKLEY ERIC HATHAWAY ET UX ERINE HATHAWAY ET UX ERINE HATHAWAY ET UX INANCY D. RACKLEY ET VIR GARY LEE HATHAWAY GOBLE ET VIR GARY LEE HATHAWAY GOBLE ET VIR GARY LEE HATHAWAY ET UX JUDITH KULL TRST DTD 7/31/1985 ELIZABETH G. KULL REV TRST DTD 10/21/1997 DOROTHY SEDOSKY GENE DAKAN ET UX DOLLYE GUZEK ET VIR HOWARD E. CONNER ET AL CLEMENT R. SHUTLER ET UX CLEMENT R. SHUTLER ET UX SIDNEY L. RAPER SETH C. WEEKLY ET UX HILDA M. BLAKE BY AIF THOMAS KULAVIK DANIEL E. HOLMES RUSSELL A. MCCLURE ET UX THOMAS BERISFORD ET UX JEREMY S. HILL ET UX SAMUEL J. WOOD ET UX DANIEL E. HOLMES JAMES COFER ET UX	4-5/50.4 4-5/56.4 4-5/56.3 4-5/56.2 4-5/60.4 4-5/57.1 4-5/60.3 4-5/60.3 4-5/60.3 4-5/60.1 4-5/19.6 4-5/19.6 4-5/19.6 4-5/60.1 4-5/25
33 34 35 36 37 38 39 40 41 42 43 44 45 46 47 48 49	ROBERT P. CARNAHAN ET UX SARAH J. KNABENSHUE ET AL CLEMENT R. & NANCY L. SHUTLER CLEMENT R. SHUTLER ET UX SIDNEY L. RAPER ET UX SETH C. WEEKLY RONALD D. AND BARBARA A. MASON JILL L. KULAVIK DANIEL E. HOLMES ROCKY LEE DOBBS FREDERIC S. & DIANA M. MAKARA JEREMY S. HILL WOOD FAMILY TRUST JAMES COFER ET UX JAMES COFER ET UX	LINDSEY E. RACKLEY ERIC HATHAWAY ET UX ERINE HATHAWAY ET UX ERINE HATHAWAY NANCY D. RACKLEY ET VIR KIMBERLY HATHAWAY GOBLE ET VIR GARY LEE HATHAWAY GOBLE ET VIR JUDITH KULL TRST DTD 7/31/1985 ELIZABETH G. KULL REV TRST DTD 10/21/1997 DOROTHY SEDOSKY GENE DAKAN ET UX DOLLYE GUZEK ET VIR HOWARD E. CONNER ET AL CLEMENT R. SHUTLER ET UX CLEMENT R. SHUTLER ET UX SIDNEY L. RAPER SETH C. WEEKLY ET UX HILDA M. BLAKE BY AIF THOMAS KULAVIK DANIEL E. HOLMES RUSSELL A. MCCLURE ET UX THOMAS BERISFORD ET UX JEREMY S. HILL ET UX SAMUEL J. WOOD ET UX DANIEL E. HOLMES JAMES COFER ET UX	4-5/50.4 4-5/56 4-5/56.3 4-5/56.2 4-5/56.2 4-5/57.1 4-5/58 4-5/59 4-5/60.3 4-5/60.2 4-5/60.2 4-5/19.6 4-5/19.6 4-5/19.6 4-5/25 4-5/25.1
33           34           35           36           37           38           39           40           41           42           43           44           45           46           47           48           49           50	ROBERT P. CARNAHAN ET UX SARAH J. KNABENSHUE ET AL CLEMENT R. & NANCY L. SHUTLER CLEMENT R. SHUTLER ET UX SIDNEY L. RAPER ET UX SIDNEY L. RAPER ET UX SETH C. WEEKLY RONALD D. AND BARBARA A. MASON JILL L. KULAVIK DANIEL E. HOLMES ROCKY LEE DOBBS FREDERIC S. & DIANA M. MAKARA JEREMY S. HILL WOOD FAMILY TRUST JAMES COFER ET UX JAMES COFER ET UX CURTIS W. ALLEN ET UX JAMES H. ALLEN – LIFE HALI R. & JASON R. PORTER	LINDSEY E. RACKLEY ERIC HATHAWAY ET UX ERINE HATHAWAY ET UX ERINE HATHAWAY ET UX NANCY D. RACKLEY ET VIR GARY LEE HATHAWAY GOBLE ET VIR GARY LEE HATHAWAY GOBLE ET VIR GARY LEE HATHAWAY ET UX JUDITH KULL TRST DTD 7/31/1985 ELIZABETH G. KULL REV TRST DTD 10/21/1997 DOROTHY SEDOSKY GENE DAKAN ET UX DOLLYE GUZEK ET VIR HOWARD E. CONNER ET AL CLEMENT R. SHUTLER ET UX CLEMENT R. SHUTLER ET UX SIDNEY L. RAPER SETH C. WEEKLY ET UX HILDA M. BLAKE BY AIF THOMAS KULAVIK DANIEL E. HOLMES RUSSELL A. MCCLURE ET UX THOMAS BERISFORD ET UX JEREMY S. HILL ET UX SAMUEL J. WOOD ET UX DANIEL E. HOLMES JAMES COFER ET UX CURTIS ALLEN ET UX	4-5/50.4 4-5/56 4-5/56.3 4-5/56.2 4-5/56.2 4-5/60.2 4-5/59 4-5/60.3 4-5/60.3 4-5/60.2 4-5/60.1 4-5/19 4-5/25 4-5/26.1 4-5/26.1
34           35           36           37           38           39           40           41           42           44           45           46           47           48           49           50           51	ROBERT P. CARNAHAN ET UX SARAH J. KNABENSHUE ET AL CLEMENT R. & NANCY L. SHUTLER CLEMENT R. & NANCY L. SHUTLER CLEMENT R. SHUTLER ET UX SIDNEY L. RAPER ET UX SETH C. WEEKLY RONALD D. AND BARBARA A. MASON JILL L. KULAVIK DANIEL E. HOLMES ROCKY LEE DOBBS FREDERIC S. & DIANA M. MAKARA JEREMY S. HILL WOOD FAMILY TRUST JAMES COFER ET UX JAMES COFER ET UX CURTIS W. ALLEN ET UX JAMES H. ALLEN ET UX JAMES H. ALLEN ET UX JAMES H. ALLEN ET UX	LINDSEY E. RACKLEY ERIC HATHAWAY ET UX ERINE HATHAWAY ET UX ERINE HATHAWAY ET UX KIMBERLY HATHAWAY GOBLE ET VIR GARY LEE HATHAWAY GOBLE ET VIR GARY LEE HATHAWAY GOBLE ET VIR GARY LEE HATHAWAY ET UX JUDITH KULL TRST DTD 7/31/1985 ELIZABETH G. KULL REV TRST DTD 10/21/1997 DOROTHY SEDOSKY GENE DAKAN ET UX DOLLYE GUZEK ET VIR HOWARD E. CONNER ET AL CLEMENT R. SHUTLER ET UX CLEMENT R. SHUTLER ET UX CLEMENT R. SHUTLER ET UX SIDNEY L. RAPER SETH C. WEEKLY ET UX HILDA M. BLAKE BY AIF THOMAS KULAVIK DANIEL E. HOLMES RUSSELL A. MCCLURE ET UX THOMAS BERISFORD ET UX JEREMY S. HILL ET UX SAMUEL J. WOOD ET UX DANIEL E. HOLMES JAMES COFER ET UX CURTIS ALLEN ET UX ANDREW A. BARTOLOVICH, ET UX	4-5/50.4 4-5/56 4-5/56.3 4-5/56.2 4-5/56.2 4-5/60.2 4-5/60.3 4-5/60.2 4-5/60.2 4-5/60.2 4-5/60.1 4-5/19.6 4-5/19.6 4-5/25 4-5/26.1
33 34 35 36 37 38 39 40 41 42 43 44 45 46 47 44 50 51 52	ROBERT P. CARNAHAN ET UX SARAH J. KNABENSHUE ET AL CLEMENT R. & NANCY L. SHUTLER CLEMENT R. & NANCY L. SHUTLER CLEMENT R. SHUTLER ET UX SIDNEY L. RAPER ET UX SETH C. WEEKLY RONALD D. AND BARBARA A. MASON JILL L. KULAVIK DANIEL E. HOLMES ROCKY LEE DOBBS FREDERIC S. & DIANA M. MAKARA JEREMY S. HILL WOOD FAMILY TRUST JAMES COFER ET UX JAMES COFER ET UX CUTIS W. ALLEN ET UX JAMES H. ALLEN-LIFE HALI R. & JASON R. PORTER WANDA BLAKE - LIFE	LINDSEY E. RACKLEY ERIC HATHAWAY ET UX ERINE HATHAWAY ET UX ERINE HATHAWAY NANCY D. RACKLEY ET VIR KIMBERLY HATHAWAY GOBLE ET VIR GARY LEE HATHAWAY GOBLE ET VIR GARY LEE HATHAWAY ET UX JUDITH KULL TRST DTD 7/31/1985 ELIZABETH G. KULL REV TRST DTD 10/21/1997 DOROTHY SEDOSKY GENE DAKAN ET UX DOLLYE GUZEK ET VIR HOWARD E. CONNER ET AL CLEMENT R. SHUTLER ET UX CLEMENT R. SHUTLER ET UX CLEMENT R. SHUTLER ET UX CLEMENT R. SHUTLER ET UX SIDNEY L. RAPER SETH C. WEEKLY ET UX HILDA M. BLAKE BY AIF THOMAS KULAVIK DANIEL E. HOLMES RUSSELL A. MCCLURE ET UX THOMAS BERISFORD ET UX JEREMY S. HILL ET UX SAMUEL J. WOOD ET UX DANIEL E. HOLMES JAMES COFER ET UX CURTIS ALLEN ET UX ANDREW A. BARTOLOVICH, ET UX GAREN BLAKE ET UX	4-5/50.4 4-5/56 4-5/56.3 4-5/56.2 4-5/56.2 4-5/60.2 4-5/60.2 4-5/60.2 4-5/60.2 4-5/60.2 4-5/60.1 4-5/19.6 4-5/19.6 4-5/26.1 4-5/26
	ROBERT P. CARNAHAN ET UX SARAH J. KNABENSHUE ET AL CLEMENT R. & NANCY L. SHUTLER CLEMENT R. & NANCY L. SHUTLER CLEMENT R. SHUTLER ET UX SIDNEY L. RAPER ET UX SETH C. WEEKLY RONALD D. AND BARBARA A. MASON JILL L. KULAVIK DANIEL E. HOLMES ROCKY LEE DOBBS FREDERIC S. & DIANA M. MAKARA JEREMY S. HILL WOOD FAMILY TRUST JAMES COFER ET UX JAMES COFER ET UX JAMES COFER ET UX CUTIS W. ALLEN ET UX JAMES H. ALLEN-LIFE HALI R. & JASON R. PORTER WANDA BLAKE – LIFE WANDA BLAKE – LIFE	LINDSEY E. RACKLEY ERIC HATHAWAY ET UX ERINE HATHAWAY ET UX ERINE HATHAWAY ET UX KIMBERLY HATHAWAY GOBLE ET VIR GARY LEE HATHAWAY GOBLE ET VIR GARY LEE HATHAWAY GOBLE ET VIR GARY LEE HATHAWAY ET UX JUDITH KULL TRST DTD 7/31/1985 ELIZABETH G. KULL REV TRST DTD 10/21/1997 DOROTHY SEDOSKY GENE DAKAN ET UX DOLLYE GUZEK ET VIR HOWARD E. CONNER ET AL CLEMENT R. SHUTLER ET UX CLEMENT R. SHUTLER ET UX CLEMENT R. SHUTLER ET UX SIDNEY L. RAPER SETH C. WEEKLY ET UX HILDA M. BLAKE BY AIF THOMAS KULAVIK DANIEL E. HOLMES RUSSELL A. MCCLURE ET UX THOMAS BERISFORD ET UX JEREMY S. HILL ET UX SAMUEL J. WOOD ET UX DANIEL E. HOLMES JAMES COFER ET UX CURTIS ALLEN ET UX ANDREW A. BARTOLOVICH, ET UX	4-5/50.4 4-5/56.4 4-5/56.3 4-5/56.2 4-5/56.2 4-5/60.4 4-5/57.1 4-5/60.3 4-5/60.3 4-5/60.2 4-5/60.2 4-5/60.1 4-5/19.6 4-5/19.6 4-5/25 4-5/26.1 4-5/27.1 4-5/27
33 34 35 36 37 38 39 40 41 42 43 44 45 44 45 50 51 52 53	ROBERT P. CARNAHAN ET UX SARAH J. KNABENSHUE ET AL CLEMENT R. & NANCY L. SHUTLER CLEMENT R. & NANCY L. SHUTLER CLEMENT R. SHUTLER ET UX SIDNEY L. RAPER ET UX SETH C. WEEKLY RONALD D. AND BARBARA A. MASON JILL L. KULAVIK DANIEL E. HOLMES ROCKY LEE DOBBS FREDERIC S. & DIANA M. MAKARA JEREMY S. HILL WOOD FAMILY TRUST JAMES COFER ET UX JAMES COFER ET UX CUTIS W. ALLEN ET UX JAMES H. ALLEN-LIFE HALI R. & JASON R. PORTER WANDA BLAKE - LIFE	LINDSEY E. RACKLEY ERIC HATHAWAY ET UX ERINE HATHAWAY ET UX ERINE HATHAWAY NANCY D. RACKLEY ET VIR KIMBERLY HATHAWAY GOBLE ET VIR GARY LEE HATHAWAY GOBLE ET VIR JUDITH KULL TRST DTD 7/31/1985 ELIZABETH G. KULL REV TRST DTD 10/21/1997 DOROTHY SEDOSKY GENE DAKAN ET UX DOLLYE GUZEK ET VIR HOWARD E. CONNER ET AL CLEMENT R. SHUTLER ET UX CLEMENT R. SHUTLER ET UX CLEMENT R. SHUTLER ET UX SIDNEY L. RAPER SETH C. WEEKLY ET UX HILDA M. BLAKE BY AIF THOMAS KULAVIK DANIEL E. HOLMES RUSSELL A. MCCLURE ET UX JEREMY S. HILL ET UX SAMUEL J. WOOD ET UX JAMES ALLEN ET UX CURTIS ALLEN ET UX GAREN BLAKE ET UX GAREN BLAKE ET UX GAREN BLAKE ET UX	4-5/50.4 4-5/56.4 4-5/56.3 4-5/56.2 4-5/56.2 4-5/57.1 4-5/58 4-5/60.3 4-5/60.2 4-5/60.3 4-5/60.2 4-5/60.1 4-5/19.6 4-5/19.6 4-5/19.6 4-5/25 4-5/26.1 4-5/26.1 4-5/25 4-5/26.1 4-5/26.1 4-5/25 4-5/26.1 4-5/26.1 4-5/25.1 4-5/26.1 4-5/25.1 4-5/26.1

51-02004 HGA



UTM <u>17-NAD83(M)</u> N:4413560.356 E:524102.873	APPROX. LANDING POINT UTM 17-NAD83(M) N:4413082.90 E:523167.08	BOITOM HOLE LOCATION (BHL) <u>UTM 17-NAD83(M)</u> N:4415594.36 E:520857.85
NAD83. WV NORTH	NAD83. WV NORTH	NAD83, WV NORTH
N:501952.441	N:500437.000	N:508805.000
E:1626607.002	E:1623510.000	E:1616070.000

# HICKS U11H PAGE 10 OF 10

	SURFACE OWNER	OIL & GAS OWNER	DIST-TM/PAR
57	LOREN F. CECIL ET UX - LIFE	LOREN CECIL ET AL	4-5/24
58	JOHN A. & TIFFANY ROBBINS	MELISA ANN FECAT/DANIEL J. FECAT	4-5/19.7
59	JOHN A. & TIFFANY A. ROBBINS	MELISA ANN FECAT	4-5/19.9
50	CURTIS G. & SHERRI A. MASON	CURTIS G. MASON ET UX	4-5/19.8
51	KIMS KOUNTRY STORE LLC.	CHARLES H. HALL	4-5/19.3
52	ANTHONY F. & DIANA D. NOVEL	ANTHONY NOVEL ET UX	4-5/19.1
63	ANTHONY F. & DIANA D. NOVEL	ANTHONY NOVEL ET UX	4-5/19.2
54	LOREN F. CECIL ET UX-LIFE	LOREN CECIL, ET AL	4-5/21.2
55 6	JEREMY S. HILL	JEREMY S. HILL ET UX	4-5/19.4
66	JEREMY S. HILL	JEREMY S. HILL ET UX	4-5/19.5
57	LOREN F. CECIL ET UX-LIFE	LOREN CECIL ET AL	4-5/21

## 51-020041

06/01/2018

SURFACE HOLE LOCATION (SHL)	APPROX. LANDING FOINT	BOTTON HOLE LOCATION (BHL)
<u>UTM 17-NAD83(M)</u>	<u>UTM 17-NAD83(M)</u>	<u>UTM 17-NAD83(M)</u>
N:4413560.356	N:4413082.90	N:4415594.36
E:524102.873	E:523167.08	E:520857.85
NAD83. WV NORTH	NAD83, WV NORTH	NAD83, WV NORTH
N:501952.441	N:500437.000	N:508805.000
E:1626607.002	E:1623510.000	E:1616070.000

Blue Mountain Inc. 11023 MASON DIXON HIGHWAY BURTON, WY 26562 PHONE: (304) 662-6486 WW-6A1 (5/13)

#### Operator's Well No. Hicks U11H

#### INFORMATION SUPPLIED UNDER WEST VIRGINIA CODE Chapter 22, Article 6A, Section 5(a)(5) IN LIEU OF FILING LEASE(S) AND OTHER CONTINUING CONTRACT(S)

Under the oath required to make the verification on page 1 of this Notice and Application, I depose and say that I am the person who signed the Notice and Application for the Applicant, and that –

- (1) the tract of land is the same tract described in this Application, partly or wholly depicted in the accompanying plat, and described in the Construction and Reclamation Plan;
- (2) the parties and recordation data (if recorded) for lease(s) or other continuing contract(s) by which the Applicant claims the right to extract, produce or market the oil or gas are as follows:

Number	Grantor, Lessor, etc.	Grantee, Lessee, etc.	Royalty	Book/Pag
--------	-----------------------	-----------------------	---------	----------

See Attached

#### Acknowledgement of Possible Permitting/Approval In Addition to the Office of Oil and Gas

The permit applicant for the proposed well work addressed in this application hereby acknowledges the possibility of the need for permits and/or approvals from local, state, or federal entities in addition to the DEP, Office of Oil and Gas, including but not limited to the following:

- WV Division of Water and Waste Management
- WV Division of Natural Resources WV Division of Highways
- U.S. Army Corps of Engineers
- U.S. Fish and Wildlife Service
- County Floodplain Coordinator

The applicant further acknowledges that any Office of Oil and Gas permit in no way overrides, replaces, or nullifies the need for other permits/approvals that may be necessary and further affirms that all needed permits/approvals should be acquired from the appropriate authority before the affected activity is initiated.

Well Operator:	Chevron Appalachia, LLC	Office of Oil and Gas
By:	Genny Hayes	JAN 5 2018
Its:	Permitting Team Lead	
		WV Department of Environmental Protection
		Page 1 of 1

			s Unit #11H - UTICA - FIN		Book/Page	Assignmen	Assignmen	Assignme
Plat Ref #	Plat ID	Lessor	Lessee	Royalty	BOOK/Page	t #1	t #2	nt #3
1	4-8-37	Hicks, Christa Dawn et al	Chevron U.S.A. Inc.	0.18	841/246	n/a	n/a	n/a
2	4-8-36	Garey, Lillie Lavern	TriEnergy Holdings, LLC	0.16	707/9	24/180 TriEnergy Holdings, LLC to NPAR, LLC	756/332 NPAR, LLC to Chevron U.S.A. Inc.	n/a
3	4-8-36.2	Pond, Sidney P. et ux	Chevron U.S.A. Inc.	0.18	876/295	n/a	n/a	n/a
4	4-8-36.1	Pond, Sidney P. et ux	Chevron U.S.A. Inc.	0.18	876/295	n/a	n/a	n/a
5	4-12-25	CNX Gas Company LLC	Chevron U.S.A. Inc.	0.2	818/549	n/a	n/a	n/a
7	4-8-23	Williams, Mabel J.	Chevron U.S.A. Inc.	0.18	837/386	n/a	n/a	n/a
9	4-8-18	Bonar Family Irev Trst DTD 2/12/2009	Chevron U.S.A. Inc.	0.14	787/485	n/a	n/a	n/a
11	4-8-18.1	Aston, Henry et ux	TriEnergy, Inc.	0.125	664/592	BK20/PG25 2 TriEnergy Holdings LLC to AB Resources LLC	BK756/PG3 97AB Resources LLC to Chevron U.S.A. Inc.	n/a
		Strope, Ronald et ux	TriEnergy Holdings, LLC	0.16	711/260	24/430 TriEnergy Holdings, LLC to NPAR, LLC	756/332 NPAR, LLC to Chevron U.S.A. Inc.	n/a
		Gamble, Leo	TriEnergy Holdings, LLC	0.14	740/354	28/348 TriEnergy Holdings, LLC to Chevron U.S.A. Inc. 28/348	n/a	n/a
		Brennan, Billie D.	TriEnergy Holdings, LLC	0.16	740/351	28/348 TriEnergy Holdings, LLC to Chevron U.S.A. Inc.	n/a	n/a
		Riggle, Barbara	Chevron U.S.A. Inc.	0.14	763/509	n/a	n/a	n/a
		Miller, Noreen G. et vir	Chevron U.S.A. Inc.	0.16	772/218	n/a	n/a	n/a

Hand, Anne Long et vir	Chevron U.S.A. Inc.	0.14	774/302	n/a	n/a	n/a
Gamble, John M.	Chevron U.S.A. Inc.	0.14	774/310	n/a	n/a	n/a
Verrall, Margaret M.	Chevron U.S.A. Inc.	0.16	774/275	n/a	n/a	n/a
McCullough, Larry	Chevron U.S.A. Inc.	0.14	772/31	n/a	n/a	n/a
Gamble, Mark Carter	Chevron U.S.A. Inc.	0.14	772/43	n/a	n/a	n/a
Gamble, Charles Paul et ux	Chevron U.S.A. Inc.	0.14	780/132	n/a	n/a	n/a
Burt, Clarice	TriEnergy Holdings, LLC	0.16	753/608	28/348 TriEnergy Holdings, LLC to Chevron U.S.A. Inc.	n/a	n/a
Carmichael, Donald	TriEnergy Holdings, LLC	0.14	743/411	28/348 TriEnergy Holdings, LLC to Chevron U.S.A. Inc.	n/a	n/a
Day, Jane Ann	TriEnergy Holdings, LLC	0.14	751/237	28/348 TriEnergy Holdings, LLC to Chevron U.S.A. Inc.	n/a	n/a
Fillmore, Peggy	TriEnergy Holdings, LLC	0.14	743/414	28/348 TriEnergy Holdings, LLC to Chevron U.S.A. Inc.	n/a	n/a
Garner, Billie Jo	TriEnergy Holdings, LLC	0.14	743/426	28/348 TriEnergy Holdings, LLC to Chevron U.S.A. Inc.	n/a	n/a
Holmes, Ardith	Chevron U.S.A. Inc.	0.16	753/602	n/a	n/a	n/a

Holmes, Eleanor	TriEnergy Holdings, LLC	0.16	751/240	28/348 TriEnergy Holdings, LLC to Chevron U.S.A. Inc.	n/a	n/a
Holmes, Gene Lawson	TriEnergy Holdings, LLC	0.16	743/522	28/348 TriEnergy Holdings, LLC to Chevron	n/a	n/a
Holmes, Janice A.	TriEnergy Holdings, LLC	0.16	753/614	U.S.A. Inc. 28/348 TriEnergy Holdings, LLC to Chevron U.S.A. Inc.	n/a	n/a
Holmes, Mary	TriEnergy Holdings, LLC	0.16	743/426	U.S.A. Inc. 28/348 TriEnergy Holdings, LLC to Chevron U.S.A. Inc. 28/348	n/a	n/a
Holmes, Mitchell R.	TriEnergy Holdings, LLC	0.16	748/141	28/348 TriEnergy Holdings, LLC to Chevron U.S.A. Inc. 28/348	n/a	n/a
Holmes, Ronald Lemoyne	TriEnergy Holdings, LLC	0.16	743/466	28/348 TriEnergy Holdings, LLC to Chevron U.S.A. Inc. 28/348	n/a	n/a
Holmes, Tim	TriEnergy Holdings, LLC	0.16	751/234	28/348 TriEnergy Holdings, LLC to Chevron U.S.A. Inc.	n/a	n/a

		Holmes, Virginia	TriEnergy Holdings, LLC	0.16	753/605	28/348 TriEnergy Holdings, LLC to Chevron U.S.A. Inc. 28/348	n/a	n/a
		Holstine, Myrna Louann	TriEnergy Holdings, LLC	0.16	753/589	28/348 TriEnergy Holdings, LLC to Chevron U.S.A. Inc. 28/348	n/a	n/a
		Hubbs, Lyla Lorraine	TriEnergy Holdings, LLC	0.16	753/617	28/348 TriEnergy Holdings, LLC to Chevron U.S.A. Inc. 28/348	n/a	n/a
16	4-8-17.4	Librizzi, Bonnie	TriEnergy Holdings, LLC	0.16	748/137	28/348 TriEnergy Holdings, LLC to Chevron U.S.A. Inc. 28/348	n/a	n/a
		Lipsky, Mary Louise	TriEnergy Holdings, LLC	0.16	753/620	28/348 TriEnergy Holdings, LLC to Chevron U.S.A. Inc. 28/348	n/a	n/a
		Maas, Karen V.	TriEnergy Holdings, LLC	0.16	753/641	28/348 TriEnergy Holdings, LLC to Chevron U.S.A. Inc. 28/348	n/a	n/a
		Midcap, Vera Marie	TriEnergy Holdings, LLC	0.16	753/592	28/348 TriEnergy Holdings, LLC to Chevron U.S.A. Inc.	n/a	n/a

,

.

Redd, Mavarene L.	TriEnergy Holdings, LLC	0.16	753/263	28/348 TriEnergy Holdings, LLC to Chevron U.S.A. Inc.	n/a	n/a
Richards, Eula by AIF Thompson, Carolyn	TriEnergy Holdings, LLC	0.14	748/152	U.S.A. Inc. 28/348 TriEnergy Holdings, LLC to Chevron U.S.A. Inc.	n/a	n/a
Rine, Helen M.	TriEnergy Holdings, LLC	0.18	748/120	28/348 TriEnergy Holdings, LLC to Chevron U.S.A. Inc. 28/348	n/a	n/a
Rulong, Marilyn Lavonda	TriEnergy Holdings, LLC	0.16	753/626	28/348 TriEnergy Holdings, LLC to Chevron U.S.A. Inc. 28/348	n/a	n/a
Standiford, Violet P.	TriEnergy Holdings, LLC	0.18	749/261	28/348 TriEnergy Holdings, LLC to Chevron U.S.A. Inc.	n/a	n/a
Cioccia, Christine A.	Chevron U.S.A. Inc.	0.18	765/235	n/a	n/a	n/a
Dulaney, Shirley	TriEnergy Holdings, LLC	0.18	749/236	28/348 TriEnergy Holdings, LLC to Chevron U.S.A. Inc.	n/a	n/a

				70/2/0		····
Earnest, William	TriEnergy Holdings, LLC	0.18	749/242	28/348 TriEnergy Holdings, LLC to	n/a	n/a
				Chevron U.S.A. Inc. 28/348		· 
Gamble, Jane Ann	TriEnergy Holdings, LLC	0.18	743/440	TriEnergy Holdings, LLC to Chevron	n/a	n/a
Gamble, Julia by AIF Dombrowski, Mary Jo	TriEnergy Holdings, LLC	0.18	745/436	U.S.A. Inc. 28/348 TriEnergy Holdings, LLC to Chevron U.S.A. Inc.	n/a	n/a
McCardle, Howard	TriEnergy Holdings, LLC	0.14	749/283	28/348 TriEnergy Holdings, LLC to Chevron U.S.A. Inc.	n/a	n/a
Milliken, Joan	TriEnergy Holdings, LLC	0.18	749/258	28/348 TriEnergy Holdings, LLC to Chevron U.S.A. Inc. 28/348	n/a	n/a
Ruckman, Sherwin Lee	TriEnergy Holdings, LLC	0.18	749/276	28/348 TriEnergy Holdings, LLC to Chevron U.S.A. Inc. 28/348	n/a	n/a
Stark, Bobbi Jo	TriEnergy Holdings, LLC	0.18	743/429	28/348 TriEnergy Holdings, LLC to Chevron U.S.A. Inc.	n/a	n/a

West, Belinda S.	TriEnergy Holdings, LLC	0.18	749/270	28/348 TriEnergy Holdings, LLC to Chevron U.S.A. Inc.	n/a	n/a
Whipkey, Mary Ellen	TriEnergy Holdings, LLC	0.18	749/273	28/348 TriEnergy Holdings, LLC to Chevron	n/a	n/a
Williams, Robin	TriEnergy Holdings, LLC	0.18	749/267	U.S.A. Inc. 28/348 TriEnergy Holdings, LLC to Chevron U.S.A. Inc.	n/a	n/a
Holmes, Lloyd Elwood	Chevron U.S.A. Inc.	0.15	790/62	n/a	n/a	n/a
Hoyt, Dean et ux	TriEnergy Holdings, LLC	0.16	711/274	25/449 TriEnergy Holdings, LLC to NPAR, LLC 28/348	756/332 NPAR, LLC to Chevron U.S.A. Inc.	n/a
Gamble, Leo	TriEnergy Holdings, LLC	0.14	740/354	TriEnergy Holdings, LLC to Chevron U.S.A. Inc.	n/a	n/a
Brennan, Billie D.	TriEnergy Holdings, LLC	0.16	740/351	28/348 TriEnergy Holdings, LLC to Chevron U.S.A. Inc.	n/a	n/a
Riggle, Barbara	Chevron U.S.A. Inc.	0.14	763/509	n/a	n/a	n/a
Miller, Noreen G. et vir	Chevron U.S.A. Inc.	0.16	772/218	n/a	n/a	n/a
Hand, Anne Long et vir	Chevron U.S.A. Inc.	0.14	774/302	n/a	n/a	n/a
Gamble, John M.	Chevron U.S.A. Inc.	0.14	774/310	n/a	n/a	n/a
Verrall, Margaret M.	Chevron U.S.A. Inc.	0.16	774/275	n/a	n/a	n/a
McCullough, Larry	Chevron U.S.A. Inc.	0.14	772/31	n/a	n/a	n/a

Gamble, Mark Carter	Chevron U.S.A. Inc.	0.14	772/43	n/a	n/a	n/a
Gamble, Charles Paul et ux	Chevron U.S.A. Inc.	0.14	780/132	n/a	n/a	n/a
Burt, Clarice	TriEnergy Holdings, LLC	0.16	753/608	28/348 TriEnergy Holdings, LLC to Chevron U.S.A. Inc. 28/348	n/a	n/a
Carmichael, Donald	TriEnergy Holdings, LLC	0.14	743/411	TriEnergy Holdings, LLC to Chevron	n/a	n/a
Day, Jane Ann	TriEnergy Holdings, LLC	0.14	751/237	U.S.A. Inc. 28/348 TriEnergy Holdings, LLC to Chevron	n/a	n/a
Fillmore, Peggy	TriEnergy Holdings, LLC	0.14	743/414	U.S.A. Inc. 28/348 TriEnergy Holdings, LLC to Chevron U.S.A. Inc.	n/a	n/a
Garner, Billie Jo	TriEnergy Holdings, LLC	0.14	743/426	U.S.A. Inc. 28/348 TriEnergy Holdings, LLC to Chevron U.S.A. Inc.	n/a	n/a
Holmes, Ardith	Chevron U.S.A. Inc.	0.16	753/602	n/a	n/a	n/a
Holmes, Eleanor	TriEnergy Holdings, LLC	0.16	751/240	28/348 TriEnergy Holdings, LLC to Chevron U.S.A. Inc.	n/a	n/a

				20/240		
Holmes, Gene Lawson	TriEnergy Holdings, LLC	0.16	743/522	28/348 TriEnergy Holdings, LLC to Chevron U.S.A. Inc. 28/348	n/a	n/a
Holmes, Janice A.	TriEnergy Holdings, LLC	0.16	753/614	28/348 TriEnergy Holdings, LLC to Chevron U.S.A. Inc. 28/348	n/a	n/a
Holmes, Mary	TriEnergy Holdings, LLC	0.16	743/426	TriEnergy Holdings, LLC to Chevron	n/a	n/a
Holmes, Mitchell R.	TriEnergy Holdings, LLC	0.16	748/141	U.S.A. Inc. 28/348 TriEnergy Holdings, LLC to Chevron U.S.A. Inc.	n/a	n/a
Holmes, Ronald Lemoyne	TriEnergy Holdings, LLC	0.16	743/466	U.S.A. Inc. 28/348 TriEnergy Holdings, LLC to Chevron U.S.A. Inc.	n/a	n/a
Holmes, Tim	TriEnergy Holdings, LLC	0.16	751/234	28/348 TriEnergy Holdings, LLC to Chevron U.S.A. Inc. 28/348	n/a	n/a
Holmes, Virginia	TriEnergy Holdings, LLC	0.16	753/605	28/348 TriEnergy Holdings, LLC to Chevron U.S.A. Inc.	n/a	n/a

		Holstine, Myrna Louann	TriEnergy Holdings, LLC	0.16	753/589	28/348 TriEnergy Holdings, LLC to Chevron U.S.A. Inc.	n/a	n/a
		Hubbs, Lyla Lorraine	TriEnergy Holdings, LLC	0.16	753/617	U.S.A. Inc. 28/348 TriEnergy Holdings, LLC to Chevron U.S.A. Inc. 28/348	n/a	n/a
18	4-8-17.3	Librizzi, Bonnie	TriEnergy Holdings, LLC	0.16	748/137	28/348 TriEnergy Holdings, LLC to Chevron U.S.A. Inc. 28/348	n/a	n/a
		Lipsky, Mary Louise	TriEnergy Holdings, LLC	0.16	753/620	28/348 TriEnergy Holdings, LLC to Chevron U.S.A. Inc. 28/348	n/a	n/a
		Maas, Karen V.	TriEnergy Holdings, LLC	0.16	753/641	28/348 TriEnergy Holdings, LLC to Chevron U.S.A. Inc. 28/348	n/a	n/a
		Midcap, Vera Marie	TriEnergy Holdings, LLC	0.16	753/592	28/348 TriEnergy Holdings, LLC to Chevron U.S.A. Inc. 28/348	n/a	n/a
		Redd, Mavarene L.	TriEnergy Holdings, LLC	0.16	753/263	28/348 TriEnergy Holdings, LLC to Chevron U.S.A. Inc.	n/a	n/a

.

Richards, Eula by AIF Thompson, Carolyn	TriEnergy Holdings, LLC	0.14	748/152	28/348 TriEnergy Holdings, LLC to Chevron U.S.A. Inc.	n/a	n/a
Rine, Helen M.	TriEnergy Holdings, LLC	0.18	748/120	28/348 TriEnergy Holdings, LLC to Chevron U.S.A. Inc. 28/348	n/a	n/a
Rulong, Marilyn Lavonda	TriEnergy Holdings, LLC	0.16	753/626	TriEnergy Holdings, LLC to Chevron	n/a	n/a
Standiford, Violet P.	TriEnergy Holdings, LLC	0.18	749/261	U.S.A. Inc. 28/348 TriEnergy Holdings, LLC to Chevron U.S.A. Inc.	n/a	n/a
Cioccia, Christine A.	Chevron U.S.A. Inc.	0.18	765/235	n/a	n/a	n/a
Dulaney, Shirley	TriEnergy Holdings, LLC	0.18	749/236	28/348 TriEnergy Holdings, LLC to Chevron U.S.A. Inc.	n/a	n/a
Earnest, William	TriEnergy Holdings, LLC	0.18	749/242	U.S.A. Inc. 28/348 TriEnergy Holdings, LLC to Chevron U.S.A. Inc.	n/a	n/a

·····			r	28/348		
Gamble, Jane Ann	TriEnergy Holdings, LLC	0.18	743/440	28/348 TriEnergy Holdings, LLC to Chevron U.S.A. Inc. 28/348	n/a	n/a
Gamble, Julia by AIF Dombrowski, Mary Jo	TriEnergy Holdings, LLC	0.18	745/436	28/348 TriEnergy Holdings, LLC to Chevron U.S.A. Inc. 28/348	n/a	n/a
McCardle, Howard	TriEnergy Holdings, LLC	0.14	749/283	28/348 TriEnergy Holdings, LLC to Chevron U.S.A. Inc. 28/348	n/a	n/a
Milliken, Joan	TriEnergy Holdings, LLC	0.18	749/258	28/348 TriEnergy Holdings, LLC to Chevron U.S.A. Inc. 28/348	n/a	n/a
Ruckman, Sherwin Lee	TriEnergy Holdings, LLC	0.18	749/276	TriEnergy Holdings, LLC to Chevron U.S.A. Inc.	n/a	n/a
Stark, Bobbi Jo	TriEnergy Holdings, LLC	0.18	743/429	28/348 TriEnergy Holdings, LLC to Chevron U.S.A. Inc. 28/348	n/a	n/a
West, Belinda S.	TriEnergy Holdings, LLC	0.18	749/270	28/348 TriEnergy Holdings, LLC to Chevron U.S.A. Inc.	n/a	n/a

•

		Whipkey, Mary Ellen	TriEnergy Holdings, LLC	0.18	749/273	28/348 TriEnergy Holdings, LLC to Chevron U.S.A. Inc. 28/348	n/a	n/a
		Williams, Robin	TriEnergy Holdings, LLC	0.18	749/267	TriEnergy Holdings, LLC to Chevron U.S.A. Inc.	n/a	n/a
		Holmes, Lloyd Elwood	Chevron U.S.A. Inc.	0.15	790/62	n/a	n/a	n/a
20	4-8-15	Jordan, Carol	TriEnergy Holdings, LLC	0.125	686/400	23/74 TriEnergy Holdings, LLC to NPAR, LLC BK20/PG25	756/332 NPAR, LLC to Chevron U.S.A. Inc.	n/a
19	4-8-12	Berisford, Myron et ux	TriEnergy, Inc.	0.125	687/295	BK20/PG25 2 TriEnergy Holdings LLC to AB Resources LLC 25/449	BK756/PG3 97AB Resources LLC to Chevron U.S.A. Inc.	n/a
		Warner, Sandra Kay	TriEnergy Holdings, LLC	0.16	736/318	TriEnergy Holdings, LLC to NPAR, LLC	756/332 NPAR, LLC to Chevron U.S.A. Inc.	n/a
		Bayha, Patsy Sue	TriEnergy Holdings, LLC	0.16	736/301	25/449 TriEnergy Holdings, LLC to NPAR, LLC	756/332 NPAR, LLC to Chevron U.S.A. Inc.	n/a
		Peterson, Hallie Lu	TriEnergy Holdings, LLC	0.16	738/541	28/348 TriEnergy Holdings, LLC to Chevron U.S.A. Inc.	n/a	n/a

		Whipkey, Mary Ellen	TriEnergy Holdings, LLC	0.18	749/273	28/348 TriEnergy Holdings, LLC to Chevron U.S.A. Inc. 28/348	n/a	n/a
		Williams, Robin	TriEnergy Holdings, LLC	0.18	749/267	TriEnergy Holdings, LLC to Chevron U.S.A. Inc.	n/a	n/a
		Holmes, Lloyd Elwood	Chevron U.S.A. Inc.	0.15	790/62	n/a	n/a	n/a
20	4-8-15	Jordan, Carol	TriEnergy Holdings, LLC	0.125	686/400	23/74 TriEnergy Holdings, LLC to NPAR, LLC BK20/PG25	756/332 NPAR, LLC to Chevron U.S.A. Inc.	n/a
19	4-8-12	Berisford, Myron et ux	TriEnergy, Inc.	0.125	687/295	BK20/PG25 2 TriEnergy Holdings LLC to AB Resources LLC 25/449	BK756/PG3 97AB Resources LLC to Chevron U.S.A. Inc.	n/a
		Warner, Sandra Kay	TriEnergy Holdings, LLC	0.16	736/318	TriEnergy Holdings, LLC to NPAR, LLC	756/332 NPAR, LLC to Chevron U.S.A. Inc.	n/a
		Bayha, Patsy Sue	TriEnergy Holdings, LLC	0.16	736/301	25/449 TriEnergy Holdings, LLC to NPAR, LLC	756/332 NPAR, LLC to Chevron U.S.A. Inc.	n/a
		Peterson, Hallie Lu	TriEnergy Holdings, LLC	0.16	738/541	28/348 TriEnergy Holdings, LLC to Chevron U.S.A. Inc.	n/a	n/a

		Lee, Lucretia	TriEnergy Holdings, LLC	0.16	742/29	26/123 TriEnergy Holdings, LLC to NPAR, LLC	26/201 NPAR, LLC to Chevron U.S.A. Inc.	n/a
21	4-8-16	Boone, Della K.	TriEnergy Holdings, LLC	0.16	738/544	28/348 TriEnergy Holdings, LLC to Chevron U.S.A. Inc.	n/a	n/a
		Parsons, Dennis	TriEnergy Holdings, LLC	0.16	767/613	28/348 TriEnergy Holdings, LLC to Chevron	n/a	n/a
		Cline, Casper E. Dr.	TriEnergy Holdings, LLC	0.16	743/477	U.S.A. Inc. 28/348 TriEnergy Holdings, LLC to Chevron U.S.A. Inc.	n/a	n/a
		Stromsland, Charlotte L.	TriEnergy Holdings, LLC	0.16	753/598	U.S.A. Inc. 28/348 TriEnergy Holdings, LLC to Chevron U.S.A. Inc. 25/449	n/a	n/a
		Warner, Sandra Kay	TriEnergy Holdings, LLC	0.16	736/318	TriEnergy Holdings, LLC to NPAR. LLC	756/332 NPAR, LLC to Chevron U.S.A. Inc.	n/a
		Bayha, Patsy Sue	TriEnergy Holdings, LLC	0.16	736/301	25/449 TriEnergy Holdings, LLC to NPAR, LLC	756/332 NPAR, LLC to Chevron U.S.A. Inc.	n/a

		Peterson, Hallie Lu	TriEnergy Holdings, LLC	0.16	738/541	28/348 TriEnergy Holdings, LLC to Chevron U.S.A. Inc.	n/a	n/a
		Lee, Lucretia	TriEnergy Holdings, LLC	0.16	742/29	U.S.A. Inc. 26/123 TriEnergy Holdings, LLC to NPAR, LLC	26/201 NPAR, LLC to Chevron U.S.A. Inc.	n/a
22	4-5-54.1	Boone, Della K.	TriEnergy Holdings, LLC	0.16	738/544	28/348 TriEnergy Holdings, LLC to Chevron U.S.A. Inc. 28/348	n/a	n/a
		Parsons, Dennis	TriEnergy Holdings, LLC	0.16	767/613	28/348 TriEnergy Holdings, LLC to Chevron U.S.A. Inc. 28/348	n/a	n/a
		Cline, Casper E. Dr.	TriEnergy Holdings, LLC	0.16	743/477	28/348 TriEnergy Holdings, LLC to Chevron U.S.A. Inc. 28/348	n/a	n/a
		Stromsland, Charlotte L.	TriEnergy Holdings, LLC	0.16	753/598	28/348 TriEnergy Holdings, LLC to Chevron U.S.A. Inc. 25/449	n/a	n/a
		Warner, Sandra Kay	TriEnergy Holdings, LLC	0.16	736/318	25/449 TriEnergy Holdings, LLC to NPAR, LLC	756/332 NPAR, LLC to Chevron U.S.A. Inc.	n/a

		Bayha, Patsy Sue	TriEnergy Holdings, LLC	0.16	736/301	25/449 TriEnergy Holdings, LLC to NPAR, LLC 28/348	756/332 NPAR, LLC to Chevron U.S.A. Inc.	n/a
		Peterson, Hallie Lu	TriEnergy Holdings, LLC	0.16	738/541	TriEnergy Holdings, LLC to Chevron	n/a	n/a
		Lee, Lucretia	TriEnergy Holdings, LLC	0.16	742/29	U.S.A. Inc. 26/123 TriEnergy Holdings, LLC to NPAR, LLC 28/348	26/201 NPAR, LLC to Chevron U.S.A. Inc.	n/a
24	4-5-54.3	Boone, Della K.	TriEnergy Holdings, LLC	0.16	738/544	28/348 TriEnergy Holdings, LLC to Chevron U.S.A. Inc. 28/348	n/a	n/a
		Parsons, Dennis	TriEnergy Holdings, LLC	0.16	767/613	TriEnergy Holdings, LLC to Chevron	n/a	n/a
		Cline, Casper E. Dr.	TriEnergy Holdings, LLC	0.16	743/477	U.S.A. Inc. 28/348 TriEnergy Holdings, LLC to Chevron U.S.A. Inc. 28/348	n/a	n/a
		Stromsland, Charlotte L.	TriEnergy Holdings, LLC	0.16	753/598	TriEnergy Holdings, LLC to Chevron U.S.A. Inc.	n/a	n/a
		Rackley, Lindsey E.	Chevron U.S.A. Inc.	0.14	784/435	n/a	n/a	n/a
		Hathaway, Eric et ux	Chevron U.S.A. Inc.	0.14	784/314	n/a	n/a	n/a

		Hathaway, Erine	Chevron U.S.A. Inc.	0.14	784/304	n/a	n/a	n/a
		Rackley, Nancy D. et vir	Chevron U.S.A. Inc.	0.14	785/339	n/a	n/a	n/a
		Goble, Kimberly Hathaway et vir	Chevron U.S.A. Inc.	0.14	785/376	n/a	n/a	n/a
		Hathaway, Gary Lee et ux	Chevron U.S.A. Inc.	0.14	786/175	n/a	n/a	n/a
		Judith Kull TRST DTD 7/31/1985	Chevron U.S.A. Inc.	0.14	795/78	n/a	n/a	n/a
		Elizabeth G. Kull Rev TRST DTD 10/21/1997	Chevron U.S.A. Inc.	0.14	791/76	n/a	n/a	n/a
						30/392 Chesapeak e		
25	4-5-52	Sedosky, Dorothy	Chesapeake Appalachia L.L.C.	0.17	705/93	Appalachia, L.L.C. to Chevron U.S.A. Inc. 30/392	n/a	n/a
		Dakan, Gene et ux	Chesapeake Appalachia L.L.C.	0.17	705/425	30/392 Chesapeak e Appalachia, L.L.C. to Chevron U.S.A. Inc. 30/392	n/a	n/a
		Guzek, Dollye et vir	Chesapeake Appalachia L.L.C.	0.17	705/223	30/392 Chesapeak e Appalachia, L.L.C. to Chevron U.S.A. Inc.	n/a	n/a
		Rackley, Lindsey E.	Chevron U.S.A. Inc.	0.14	784/435	n/a	n/a	n/a
		Hathaway, Eric et ux	Chevron U.S.A. Inc.	0.14	784/314	n/a	n/a	n/a
		Hathaway, Erine	Chevron U.S.A. Inc.	0.14	784/304	n/a	n/a	n/a
		Rackley, Nancy D. et vir	Chevron U.S.A. Inc.	0.14	785/339	n/a	n/a	n/a
		Goble, Kimberly Hathaway et vir	Chevron U.S.A. Inc.	0.14	785/376	n/a	n/a	n/a
		Hathaway, Gary Lee et ux	Chevron U.S.A. Inc.	0.14	786/175	n/a	n/a	n/a
		Judith Kull TRST DTD 7/31/1985	Chevron U.S.A. Inc.	0.14	795/78	n/a	n/a	n/a
	<b>_</b>							

	•					30/392		
						Chesapeak		
						e		
		Sedosky, Dorothy	Chesapeake Appalachia L.L.C.	0.17	705/93	Appalachia,	n/a	n/a
						L.L.C. to		
31	4-5-51					Chevron		
						U.S.A. Inc. 30/392		
						Chesapeak		
						e		
		Dakan, Gene et ux	Chesapeake Appalachia L.L.C.	0.17	705/425	Appalachia,	n/a	n/a
						L.L.C. to		
						Chevron		
					<b> </b>	U.S.A. Inc. 30/392	<u></u> ,	
						Chesapeak		
						e		
				0.47	705 (222		- 1-	
		Guzek, Dollye et vir	Chesapeake Appalachia L.L.C.	0.17	705/223	Appalachia,	n/a	n/a
						L.L.C. to		
		- 				Chevron		
				0.14	704/425	U.S.A. Inc.		n/a
		Rackley, Lindsey E.	Chevron U.S.A. Inc.	0.14	784/435	n/a	<u>n/a</u> n/a	n/a n/a
		Hathaway, Eric et ux	Chevron U.S.A. Inc.	0.14	784/314	n/a	n/a n/a	n/a n/a
6 - -		Hathaway, Erine	Chevron U.S.A. Inc.	0.14	784/304	n/a	n/a n/a	n/a n/a
		Rackley, Nancy D. et vir	Chevron U.S.A. Inc.	0.14	785/339	n/a	n/a	n/a n/a
		Goble, Kimberly Hathaway et vir	Chevron U.S.A. Inc.	0.14	785/376	n/a n/a	n/a n/a	n/a n/a
		Hathaway, Gary Lee et ux	Chevron U.S.A. Inc.	0.14	786/175	n/a n/a	n/a	n/a
		Judith Kull TRST DTD 7/31/1985	Chevron U.S.A. Inc.	0.14	795/78 791/76	n/a	n/a	n/a
		Elizabeth G. Kull Rev TRST DTD 10/21/1997	Chevron U.S.A. Inc.	0.14	/91/10	30/392	11/d	11/4
						Chesapeak		
						е		
		Codesta Devetter	Charanaetta Anneleshis (   C	0.17	705/93	e Appalachia,	n/a	n/a
		Sedosky, Dorothy	Chesapeake Appalachia L.L.C.	0.17	105/95		i y a	11/0
						L.L.C. to		
20						Chevron		
30	4-5-51.1				I	U.S.A. Inc.		L

-								
						30/392		
						Chesapeak		
						e		
		Dakan, Gene et ux	Chesapeake Appalachia L.L.C.	0.17	705/425	Appalachia,	n/a	n/a
Į						L.L.C. to		
1						Chevron		
						U.S.A. Inc.		
						30/392		
						Chesapeak		
						e		
		Guzek, Dollye et vir	Chesapeake Appalachia L.L.C.	0.17	705/223	Appalachia,	n/a	n/a
					-	L.L.C. to		
						Chevron		
					1	U.S.A. Inc.		
		Rackley, Lindsey E.	Chevron U.S.A. Inc.	0.14	784/435	n/a	n/a	n/a
		Hathaway, Eric et ux	Chevron U.S.A. Inc.	0.14	784/314	n/a	n/a	n/a
		Hathaway, Erine	Chevron U.S.A. Inc.	0.14	784/304	n/a	n/a	n/a
		Rackley, Nancy D. et vir	Chevron U.S.A. Inc.	0.14	785/339	n/a	n/a	n/a
		Goble, Kimberly Hathaway et vir	Chevron U.S.A. Inc.	0.14	785/376	n/a	n/a	n/a
		Hathaway, Gary Lee et ux	Chevron U.S.A. Inc.	0.14	786/175	n/a	n/a	n/a
		Judith Kull TRST DTD 7/31/1985	Chevron U.S.A. Inc.	0.14	795/78	n/a	n/a	n/a
		Elizabeth G. Kull Rev TRST DTD 10/21/1997	Chevron U.S.A. Inc.	0.14	791/76	n/a	n/a	n/a
						30/392		
						Chesapeak		
						e		
		Sedosky, Dorothy	Chesapeake Appalachia L.L.C.	0.17	705/93	Appalachia,	n/a	n/a
						L.L.C. to		1
						Chevron		
33	4-5-50.4					U.S.A. Inc.		
						U.S.A. Inc. 30/392		
						Chesapeak		
						e		
		Dakan, Gene et ux	Chesapeake Appalachia L.L.C.	0.17	705/425	Appalachia,	n/a	n/a
						L.L.C. to	•	
						Chevron		
						U.S.A. Inc.		
	I I					<u> </u>		ليستعم المستعم المستعم

١.

÷

I	1		1			30/392		
		Guzek, Dollye et vir	Chesapeake Appalachia L.L.C.	0.17	705/223	Chesapeak e Appalachia, L.L.C. to Chevron U.S.A. Inc.	n/a	n/a
34	4-5-56	Conner, Howard E. et al	NPAR, LLC	0.18	700/155	756/332 NPAR, LLC to Chevron U.S.A. Inc.	n/a	n/a
35	4-5-56.3	Shutler, Clement R. et ux	Chevron U.S.A. Inc.	0.18	837/395	n/a	n/a	n/a
36	4-5-56.2	Shutler, Clement R. et ux	Chevron U.S.A. Inc.	0.18	837/395	n/a	n/a	n/a
38	4-5-57.1	Weekly, Seth C. et ux	Chevron U.S.A. Inc.	0.18	863/640	n/a	n/a	n/a
37	4-5-60	Raper, Sidney L.	TH Exploration, LLC	0.18	876/70	36/168 TH Exploration , LLC to Chevron U.S.A. Inc.	n/a	n/a
40	4-5-59	Kulavik, Thomas et ux	TriEnergy Holdings, LLC	0.18	728/410	25/463 TriEnergy Holdings, LLC to NPAR, LLC	756/307 NPAR, LLC to Chevron, U.S.A. Inc.	n/a
39	4-5-58	Blake, Hilda M. by AIF	Chevron U.S.A. Inc.	0.16	772/494	n/a	n/a	n/a
47	4-5-25	Cofer, James et ux	Chevron U.S.A. Inc.	0.18	836/323	n/a	n/a	n/a
57	4-5-24	Cecil, Loren et al	NPAR, LLC	0.16	698/350	756/332 NPAR, LLC to Chevron U.S.A. Inc.	n/a	n/a
64	4-5-21.2	Cecil, Loren et al	NPAR, LLC	0.16	698/350	756/332 NPAR, LLC to Chevron U.S.A. Inc.	n/a	n/a

I	1		1			30/392		
		Guzek, Dollye et vir	Chesapeake Appalachia L.L.C.	0.17	705/223	Chesapeak e Appalachia, L.L.C. to Chevron U.S.A. Inc.	n/a	n/a
34	4-5-56	Conner, Howard E. et al	NPAR, LLC	0.18	700/155	756/332 NPAR, LLC to Chevron U.S.A. Inc.	n/a	n/a
35	4-5-56.3	Shutler, Clement R. et ux	Chevron U.S.A. Inc.	0.18	837/395	n/a	n/a	n/a
36	4-5-56.2	Shutler, Clement R. et ux	Chevron U.S.A. Inc.	0.18	837/395	n/a	n/a	n/a
38	4-5-57.1	Weekly, Seth C. et ux	Chevron U.S.A. Inc.	0.18	863/640	n/a	n/a	n/a
37	4-5-60	Raper, Sidney L.	TH Exploration, LLC	0.18	876/70	36/168 TH Exploration , LLC to Chevron U.S.A. Inc.	n/a	n/a
40	4-5-59	Kulavik, Thomas et ux	TriEnergy Holdings, LLC	0.18	728/410	25/463 TriEnergy Holdings, LLC to NPAR, LLC	756/307 NPAR, LLC to Chevron, U.S.A. Inc.	n/a
39	4-5-58	Blake, Hilda M. by AIF	Chevron U.S.A. Inc.	0.16	772/494	n/a	n/a	n/a
47	4-5-25	Cofer, James et ux	Chevron U.S.A. Inc.	0.18	836/323	n/a	n/a	n/a
57	4-5-24	Cecil, Loren et al	NPAR, LLC	0.16	698/350	756/332 NPAR, LLC to Chevron U.S.A. Inc.	n/a	n/a
64	4-5-21.2	Cecil, Loren et al	NPAR, LLC	0.16	698/350	756/332 NPAR, LLC to Chevron U.S.A. Inc.	n/a	n/a

67	4-5-21	Cecil, Loren et al	NPAR, LLC	0.16	698/350	756/332 NPAR, LLC to Chevron U.S.A. Inc.	n/a	n/a

# 4705102001



Madeline Fitzgerald Land Representative

November 20, 2017

West Virginia D.E.P. Office of Oil & Gas 601 57<sup>th</sup> Street SE Charleston, WV 25304-2345

RE: Hicks 11H, 12H, 13H, 14H

To whom it may concern:

This letter is to confirm that Chevron U.S.A. Inc. has the rights to access minerals under any road along the above referenced laterals. If you should have any further questions or need additional documentation, please feel free to contact me.

Sincerely,

Madelie Fotzel

Madeline Fitzgerald Land Representative


Appalachian Mountain Business Unit Chevron North America Exploration and Production Company A Division of Chevron U.S.A. Inc. 700 Cherrington Parkway, Coraopolis, PA 15108 Tel 412 865 1584 Mobile 719 859 0110 MadelineFitzgerald@chevron.com RECEIVED Office of Oil and Gas

JAN 5 2018









Surveyor: SERVICES, INC.

Address: 301 COMMERCE PARK DR

CRANBERRY TOWNSHIP, PA 16066

Phone: 800-267-2549

Well Operator: CHEVRON APPALACHIA, LLC

Phone: 724-564-3700

Address: 700 CHERRINGTON PARKWAY

CORAOPOLIS, PA 15108

## STATE OF WEST VIRGINIA DEPARTMENT OF ENVIRONMENTAL PROTECTION, OFFICE OF OIL AND GAS <u>NOTICE CERTIFICATION</u>

Date of Notice Certification: 11/28/17

API No. 47-	
<b>Operator's Well N</b>	No. U11H
Well Pad Name:	Hicks

### Notice has been given:

Pursuant to the provisions in West Virginia Code § 22-6A, the Operator has provided the required parties with the Notice Forms listed below for the tract of land as follows:

State:	West Virginia	UTM NAD 83 Easting:	524102.873	-
County:	Marshall	Northing	: 4413560.356	
District:	Clay	Public Road Access:	Fork Ridge Road/WV-17	
Quadrangle:	Glen Easton, WV 7.5'	Generally used farm name	Hicks	
Watershed:	Middle Grave Creek-Grave Creek			

Pursuant to West Virginia Code § 22-6A-7(b), every permit application filed under this section shall be on a form as may be prescribed by the secretary, shall be verified and shall contain the following information: (14) A certification from the operator that (i) it has provided the owners of the surface described in subdivisions (1), (2) and (4), subsection (b), section ten of this article, the information required by subsections (b) and (c), section sixteen of this article; (ii) that the requirement was deemed satisfied as a result of giving the surface owner notice of entry to survey pursuant to subsection (a), section ten of this article six-a; or (iii) the notice requirements of subsection (b), section sixteen of this article were waived in writing by the surface owner; and Pursuant to West Virginia Code § 22-6A-11(b), the applicant shall tender proof of and certify to the secretary that the notice requirements of section ten of this article have been completed by the applicant.

Pursuant to West Virginia Code § 22-6A, the Op that the Operator has properly served the require *PLEASE CHECK ALL THAT APPLY	erator has attached proof to this Notice Certification d parties with the following:	OOG OFFICE USE ONLY
□ 1. NOTICE OF SEISMIC ACTIVITY or	NOTICE NOT REQUIRED BECAUSE NO SEISMIC ACTIVITY WAS CONDUCTED	RECEIVED/ NOT REQUIRED
□ 2. NOTICE OF ENTRY FOR PLAT SURV	YEY or 🔲 NO PLAT SURVEY WAS CONDUCTED	RECEIVED
3. NOTICE OF INTENT TO DRILL or	☐ NOTICE NOT REQUIRED BECAUSE NOTICE OF ENTRY FOR PLAT SURVEY WAS CONDUCTED or	RECEIVED/ NOT REQUIRED RECEIVED RECEIVED Office of Oil and Gas
	WRITTEN WAIVER BY SURFACE OWNER (PLEASE ATTACH)	JAN 5 2018
4. NOTICE OF PLANNED OPERATION		WV Department of RECEEXWatenmental Protection
■ 5. PUBLIC NOTICE		RECEIVED
■ 6. NOTICE OF APPLICATION		□ RECEIVED

#### **Required Attachments:**

The Operator shall attach to this Notice Certification Form all Notice Forms and Certifications of Notice that have been provided to the required parties and/or any associated written waivers. For the Public Notice, the operator shall attach a copy of the Class II Legal Advertisement with publication date verification or the associated Affidavit of Publication. The attached Notice Forms and Certifications of Notice shall serve as proof that the required parties have been noticed as required under West Virginia Code § 22-6A. Pursuant to West Virginia Code § 22-6A-11(b), the Certification of Notice to the person may be made by affidavit of personal service, the return receipt card or other postal receipt for certified mailing.

# 4705102001

#### Certification of Notice is hereby given:

#### THEREFORE, I Jenny Hayes

, have read and understand the notice requirements within West Virginia Code § 22-6A. I certify that as required under West Virginia Code § 22-6A, I have served the attached copies of the Notice Forms, identified above, to the required parties through personal service, by registered mail or by any method of delivery that requires a receipt or signature confirmation. I certify under penalty of law that I have personally examined and am familiar with the information submitted in this Notice Certification and all attachments, and that based on my inquiry of those individuals immediately responsible for obtaining the information, I believe that the information is true, accurate and complete. I am aware that there are significant penalties for submitting false information, including the possibility of fine and imprisonment.

Well Operator:	Chevron Appalachia, LLC	Address:	700 Cherrington Parkway
By:	Jenny Hurso		Coraopolis, PA 15108
Its:	Permitting Team Lead	Facsimile:	412-865-2403
Telephone:	412-965-1533	Email:	jzyk@chevron.com
My	ONWEWETH OF AENNSYLVANIA NOTARIAL SEAL Laura Savage, Notary Public Georges Twp., Fayette County Commission Expires Sept. 17. 2018 PENNSYLVANIA ASSOCIATION OF NOTARIES	D.	orn before me this 3 <sup>rd</sup> day of <u>January</u> , 2018. a Savage Notary Public spires <u>September</u> 17, 2018

## **Oil and Gas Privacy Notice:**

The Office of Oil and Gas processes your personal information, such as name, address and telephone number, as part of our regulatory duties. Your personal information may be disclosed to other State agencies or third parties in the normal course of business or as needed to comply with statutory or regulatory requirements, including Freedom of Information Act requests. Our office will appropriately secure your personal information. If you have any questions about our use or your personal information, please contact DEP's Chief Privacy Officer at depprivacyofficer@wv.gov.

RECEIVED Office of Oil and Gas

JAN 5 2018

WV Department of Environmental Protection

06/01/2018

WW-6A	API NO. 47- 47-05 10200
(9-13)	OPERATOR WELL NO. UI1H Well Pad Name: Hicks
	STATE OF WEST VIRGINIA
DEPARTMENT OF ENVIR	RONMENTAL PROTECTION, OFFICE OF OIL AND GAS <u>NOTICE OF APPLICATION</u>
Notice Time Requirement: notice shall be provi	ided no later than the filing date of permit application.
Date of Notice: 11/28/2017 Date Permit Applica	ution Filed: <u>1/4/18</u>
Notice of:	
	ICATE OF APPROVAL FOR THE RUCTION OF AN IMPOUNDMENT OR PIT
Delivery method pursuant to West Virginia Co	ode § 22-6A-10(b)
PERSONAL     REGISTERED	METHOD OF DELIVERY THAT REQUIRES A
SERVICE MAIL	RECEIPT OR SIGNATURE CONFIRMATION
certificate of approval for the construction of an im registered mail or by any method of delivery that re-	an the filing date of the application, the applicant for a permit for any well work or for a poundment or pit as required by this article shall deliver, by personal service or by quires a receipt or signature confirmation, copies of the application, the erosion and this article, and the well plat to each of the following persons: (1) The owners of record of

impoundment or pit as described in section nine of this article; (5) Any surface owner or water purveyor who is known to the applicant to have a water well, spring or water supply source located within one thousand five hundred feet of the center of the well pad which is used to provide water for consumption by humans or domestic animals; and (6) The operator of any natural gas storage field within which the proposed well work activity is to take place. (c)(1) If more than three tenants in common or other co-owners of interests described in subsection (b) of this section hold interests in the lands, the applicant may serve the documents required upon the person described in the records of the sheriff required to be maintained pursuant to section eight, article one, chapter eleven-a of this code. (2) Notwithstanding any provision of this article to the contrary, notice to a lien holder is not notice to a landowner, unless the lien holder is the landowner. W. Va. Code R. § 35-8-5.7.a requires, in part, that the operator shall also provide the Well Site Safety Plan ("WSSP") to the surface owner and any water purveyor or surface owner subject to notice and water testing as provided in section 15 of this rule.

the surface of the tract on which the well is or is proposed to be located; (2) The owners of record of the surface tract or tracts overlying the oil and gas leasehold being developed by the proposed well work, if the surface tract is to be used for roads or other land disturbance as described in the erosion and sediment control plan submitted pursuant to subsection (c), section seven of this article; (3) The coal owner, operator or lessee, in the event the tract of land on which the well proposed to be drilled is located [sic] is known to be underlain by one or more coal seams; (4) The owners of record of the surface tract or tracts overlying the oil and gas leasehold being developed by the proposed well work, if the surface tract is to be used for the placement, construction, enlargement, alteration, repair, removal or abandonment of any

□ Application Notice □ WSSP Notice □ E&S Plan Notice □ Well Plat Notice is hereby provided to:

SURFACE OWNER(s) Name: Thomas E. Hicks	COAL OWNER OR LESSEE	
Address: 353 Arbor Lane	Address: 1000 Consol Energy Drive	
Moundsville, WV 26041	Canonsburg, PA 15317 /	
Name:	COAL OPERATOR	
Address:	Name: Murray Energy	
	Address: 46226 National Road	
SURFACE OWNER(s) (Road and/or Other Disturbance)	St. Clairsville, OH 43950	
Name: Jeffrey Ryan	SURFACE OWNER OF WATER WELL	
Address: 141 Clover Lane	AND/OR WATER PURVEYOR(s)	
Moundsville, WV 26041	Name: see attached	
Name:	Address:	
Address:		RECEIVED
	□ OPERATOR OF ANY NATURAL GAS STOR	AGE FIELD and Gas
□ SURFACE OWNER(s) (Impoundments or Pits)	Name:	
Name:	Address:	JAN 5 2018
Address:		W/ Department of
	*Please attach additional forms if necessary	WV Department of Environmental Protection

## API NO. 4747059020 OPERATOR WELL NO. U11H Well Pad Name: Hicks

## Notice is hereby given:

Pursuant to West Virginia Code § 22-6A-10(b), notice is hereby given that the undersigned well operator has applied for a permit for well work or for a certificate of approval for the construction of an impoundment or pit. JAN

## This Notice Shall Include:

5 2018

RECEIVED

Pursuant to W. Va. Code § 22-6A-10(b), this notice shall include: (1) copies of the application; (2) the erosion and set in Protection plan required by section seven of this article; and (3) the well plat.

Pursuant to W. Va. Code § 22-6A-10(f), this notice shall include: (1) a statement of the time limits for filing written comments; (2) who may file written comments; (3) the name and address of the secretary for the purpose of filing the comments and obtaining additional information; and (4) a statement that the persons may request, at the time of submitting written comments, notice of the permit decision and a list of persons gualified to test water.

Pursuant to W. Va. Code R. § 35-8-5.7.a, the operator shall provide the Well Site Safety Plan to the surface owner and any water purveyor or surface owner subject to notice and water testing as provided in section 15 of this rule.

Pursuant to W. Va. Code R. § 35-8-15.2.c, this notice shall: (1) contain a statement of the surface owner's and water purveyor's right to request sampling and analysis; (2) advise the surface owner and water purveyor of the rebuttable presumption for contamination or deprivation of a fresh water source or supply; advise the surface owner and water purveyor that refusal to allow the operator to conduct a pre-drilling water well test constitutes a method to rebut the presumption of liability; (3) advise the surface owner and water purveyor of his or her independent right to sample and analyze any water supply at his or her own expense; advise the surface owner and water purveyor whether or not the operator will utilize an independent laboratory to analyze any sample; and (4) advise the surface owner and or water purveyor that he or she can obtain from the Chief a list of water testing laboratories in the subject area capable of and qualified to test water supplies in accordance with standard acceptable methods.

Additional information related to horizontal drilling may be obtained from the Secretary, at the WV Department of Environmental Protection headquarters, located at 601 57th Street, SE, Charleston, WV 25304 (304-926-0450) or by visiting www.dep.wv.gov/oiland-gas/pages/default.aspx.

## Well Location Restrictions

Pursuant to W. Va. Code § 22-6A-12, Wells may not be drilled within two hundred fifty feet measured horizontally from any existing water well or developed spring used for human or domestic animal consumption. The center of well pads may not be located within six hundred twenty-five feet of an occupied dwelling structure, or a building two thousand five hundred square feet or larger used to house or shelter dairy cattle or poultry husbandry. This limitation is applicable to those wells, developed springs, dwellings or agricultural buildings that existed on the date a notice to the surface owner of planned entry for surveying or staking as provided in section ten of this article or a notice of intent to drill a horizontal well as provided in subsection (b), section sixteen of this article was provided, whichever occurs first, and to any dwelling under construction prior to that date. This limitation may be waived by written consent of the surface owner transmitted to the department and recorded in the real property records maintained by the clerk of the county commission for the county in which such property is located. Furthermore, the well operator may be granted a variance by the secretary from these distance restrictions upon submission of a plan which identifies the sufficient measures, facilities or practices to be employed during well site construction, drilling and operations. The variance, if granted, shall include terms and conditions the department requires to ensure the safety and protection of affected persons and property. The terms and conditions may include insurance, bonding and indemnification, as well as technical requirements. (b) No well pad may be prepared or well drilled within one hundred feet measured horizontally from any perennial stream, natural or artificial lake, pond or reservoir, or a wetland, or within three hundred feet of a naturally reproducing trout stream. No well pad may be located within one thousand feet of a surface or ground water intake of a public water supply. The distance from the public water supply as identified by the department shall be measured as follows: (1) For a surface water intake on a lake or reservoir, the distance shall be measured from the boundary of the lake or reservoir. (2) For a surface water intake on a flowing stream, the distance shall be measured from a semicircular radius extending upstream of the surface water intake. (3) For a groundwater source, the distance shall be measured from the wellhead or spring. The department may, in its discretion, waive these distance restrictions upon submission of a plan identifying sufficient measures, facilities or practices to be employed during well site construction, drilling and operations to protect the waters of the state. A waiver, if granted, shall impose any permit conditions as the secretary considers necessary. (c) Notwithstanding the foregoing provisions of this section, nothing contained in this section prevents an operator from conducting the activities permitted or authorized by a Clean Water Act Section 404 permit or other approval from the United States Army Corps of Engineers within any waters of the state or within the restricted areas referenced in this section. (d) The well location restrictions set forth in this section shall not apply to any well on a multiple well pad if at least one of the wells was permitted prior to the effective date of this article. (e) The secretary shall, by December 31, 2012, report to the Legislature on the noise, light, dust and volatile organic compounds generated by the drilling of horizontal wells as they relate to the well location restrictions regarding occupied dwelling structures pursuant to this section. Upon a finding, if any, by the secretary that the well location restrictions regarding occupied dwelling structures are inadequate or otherwise require alteration to address the items

API NO. 4705102001 OPERATOR WELL NO. U11H Well Pad Name: Hicks

examined in the study required by this subsection, the secretary shall have the authority to propose for promulgation legislative rules establishing guidelines and procedures regarding reasonable levels of noise, light, dust and volatile organic compounds relating to drilling horizontal wells, including reasonable means of mitigating such factors, if necessary.

## Water Well Testing:

Pursuant to West Virginia Code § 22-6A-10(d), notification shall be made, with respect to surface landowners identified in subsection (b) or water purveyors identified in subdivision (5), subsection (b) of this section, of the opportunity for testing their water well. The operator shall provide an analysis to such surface landowner or water purveyor at their request.

#### Water Testing Laboratories:

Pursuant to West Virginia Code § 22-6A-10(i), persons entitled to notice pursuant to subsection (b) of this section may contact the department to ascertain the names and locations of water testing laboratories in the subject area capable and qualified to test water supplies in accordance with standard accepted methods. In compiling that list of names the department shall consult with the state Bureau for Public Health and local health departments. A surface owner and water purveyor has an independent right to sample and analyze any water supply at his or her own expense. The laboratory utilized by the operator shall be approved by the agency as being certified and capable of performing sample analyses in accordance with this section.

#### Rebuttable Presumption for Contamination or Deprivation of a Fresh Water Source or Supply:

W. Va. Code § 22-6A-18 requires that (b) unless rebutted by one of the defenses established in subsection (c) of this section, in any action for contamination or deprivation of a fresh water source or supply within one thousand five hundred feet of the center of the well pad for horizontal well, there is a rebuttable presumption that the drilling and the oil or gas well or either was the proximate cause of the contamination or deprivation of the fresh water source or supply. (c) In order to rebut the presumption of liability established in subsection (b) of this section, the operator must prove by a preponderance of the evidence one of the following defenses: (1) The pollution existed prior to the drilling or alteration activity as determined by a predrilling or prealteration water well test. (2) The landowner or water purveyor refused to allow the operator access to the property to conduct a predrilling or prealteration water well test. (3) The water supply is not within one thousand five hundred feet of the well. (4) The pollution occurred more than six months after completion of drilling or alteration activities. (5) The pollution occurred as the result of some cause other than the drilling or alteration activity. (d) Any operator electing to preserve its defenses under subdivision (1), subsection (c) of this section shall retain the services of an independent certified laboratory to conduct the predrilling or prealteration water well test. A copy of the results of the test shall be submitted to the department and the surface owner or water purveyor in a manner prescribed by the secretary. (e) Any operator shall replace the water supply of an owner of interest in real property who obtains all or part of that owner's supply of water for domestic, agricultural, industrial or other legitimate use from an underground or surface source with a comparable water supply where the secretary determines that the water supply has been affected by contamination, diminution or interruption proximately caused by the oil or gas operation, unless waived in writing by that owner. (f) The secretary may order the operator conducting the oil or gas operation to: (1) Provide an emergency drinking water supply within twenty-four hours; (2) Provide temporary water supply within seventy-two hours; (3) Within thirty days begin activities to establish a permanent water supply or submit a proposal to the secretary outlining the measures and timetables to be used in establishing a permanent supply. The total time in providing a permanent water supply may not exceed two years. If the operator demonstrates that providing a permanent replacement water supply cannot be completed within two years, the secretary may extend the time frame on case-by-case basis; and (4) Pay all reasonable costs incurred by the real property owner in securing a water supply. (g) A person as described in subsection (b) of this section aggrieved under the provisions of subsections (b), (e) or (f) of this section may seek relief in court... (i) Notwithstanding the denial of the operator of responsibility for the damage to the real property owner's water supply or the status of any appeal on determination of liability for the damage to the real property owner's water supply, the operator may not discontinue providing the required water service until authorized to do so by the secretary or a court of competent jurisdiction.

#### Written Comment:

Pursuant to West Virginia Code § 22-6A-11(a), all persons described in subsection (b), section ten of this article may file written comments with the secretary as to the location or construction of the applicant's proposed well work within thirty days after the application is filed with the secretary. All persons described in West Virginia Code § 22-6A-10(b) may file written comments as to the location or construction of the applicant's proposed well work to the Secretary at:

Chief, Office of Oil and Gas Department of Environmental Protection 601 57<sup>th</sup> St. SE Charleston, WV 25304 (304) 926-0450

RECEIVED Office of Oil and Gas JAN 5 2018 WV Department of

Environmental Protection

Such persons may request, at the time of submitting written comments, notice of the permit decision and a list of persons qualified to test water. NOTE: YOU ARE NOT REQUIRED TO FILE ANY COMMENT.

## API NO. 47705102001 OPERATOR WELL NO. U11H

Well Pad Name: Hicks

## Time Limits and Methods for Filing Comments.

The law requires these materials to be served on or before the date the operator files its Application. You have **THIRTY (30) DAYS** after the filing date to file your comments. Comments must be filed in person or received in the mail by the Chief's office by the time stated above. You may call the Chief's office to be sure of the date. Check with your postmaster to ensure adequate delivery time or to arrange special expedited handling. If you have been contacted by the well operator and you have signed a "voluntary statement of no objection" to the planned work described in these materials, then the permit may be issued at any time.

Pursuant to West Virginia Code § 22-6A-11(c)(2), Any objections of the affected coal operators and coal seam owners and lessees shall be addressed through the processes and procedures that exist under sections fifteen, seventeen and forty, article six of this chapter, as applicable and as incorporated into this article by section five of this article. The written comments filed by the parties entitled to notice under subdivisions (1), (2), (4), (5) and (6), subsection (b), section ten of this article shall be considered by the secretary in the permit issuance process, but the parties are not entitled to participate in the processes and proceedings that exist under sections fifteen, seventeen or forty, article six of this chapter, as applicable and as incorporated into this article by section five of this article.

## **Comment Requirements**

Your comments must be in writing and include your name, address and telephone number, the well operator's name and well number and the approximate location of the proposed well site including district and county from the application. You may add other documents, such as sketches, maps or photographs to support your comments.

Disclaimer: All comments received will be placed on our web site http://www.dep.wv.gov/oil-and-gas/Horizontal-

<u>Permits/Pages/default.aspx</u> and the applicant will automatically be forwarded an email notice that such comments have been submitted. The applicant will be expected to provide a response to comments submitted by any surface owner, water purveyor or natural gas storage operator noticed within the application.

## **Permit Denial or Condition**

The Chief has the power to deny or condition a well work permit. Pursuant to West Virginia Code § 22-6A-8(d), the permit may not be issued or be conditioned, including conditions with respect to the location of the well and access roads prior to issuance if the director determines that:

- (1) The proposed well work will constitute a hazard to the safety of persons;
- (2) The plan for soil erosion and sediment control is not adequate or effective;
- (3) Damage would occur to publicly owned lands or resources; or
- (4) The proposed well work fails to protect fresh water sources or supplies.

A permit may also be denied under West Virginia Code § 22-6A-7(k), the secretary shall deny the issuance of a permit if the secretary determines that the applicant has committed a substantial violation of a previously issued permit for a horizontal well, including the applicable erosion and sediment control plan associated with the previously issued permit, or a substantial violation of one or more of the rules promulgated under this article, and in each instance has failed to abate or seek review of the violation within the time prescribed by the secretary pursuant to the provisions of subdivisions (1) and (2), subsection (a), section five of this article and the rules promulgated hereunder, which time may not be unreasonable.

Pursuant to West Virginia Code § 22-6A-10(g), any person entitled to submit written comments to the secretary pursuant to subsection (a), section eleven of this article, shall also be entitled to receive from the secretary a copy of the permit as issued or a copy of the order modifying or denying the permit if the person requests receipt of them as a part of the written comments submitted concerning the permit application. Such persons may request, at the time of submitting written comments, notice of the permit decision and a list of persons qualified to test water.

RECEIVED Office of Oil and Gas JAN 5 2018 W Department of Environmental Protection

#### 05102001 API NO. OPERATOR WELL NO. U11H Well Pad Name: Hicks

Notice	is	hereb	y	given	by:
--------	----	-------	---	-------	-----

Well Operator: Chevron Appalachia, LLC	Address: 700 Cherrington Parkway
Telephone: 412-865-1533	Coraopolis, PA 15108
Email: jzyk@chevron.com	Facsimile: 412-865-2403
Oil and Cas Privacy Notice:	yo

## Oil and Gas Privacy Notice:

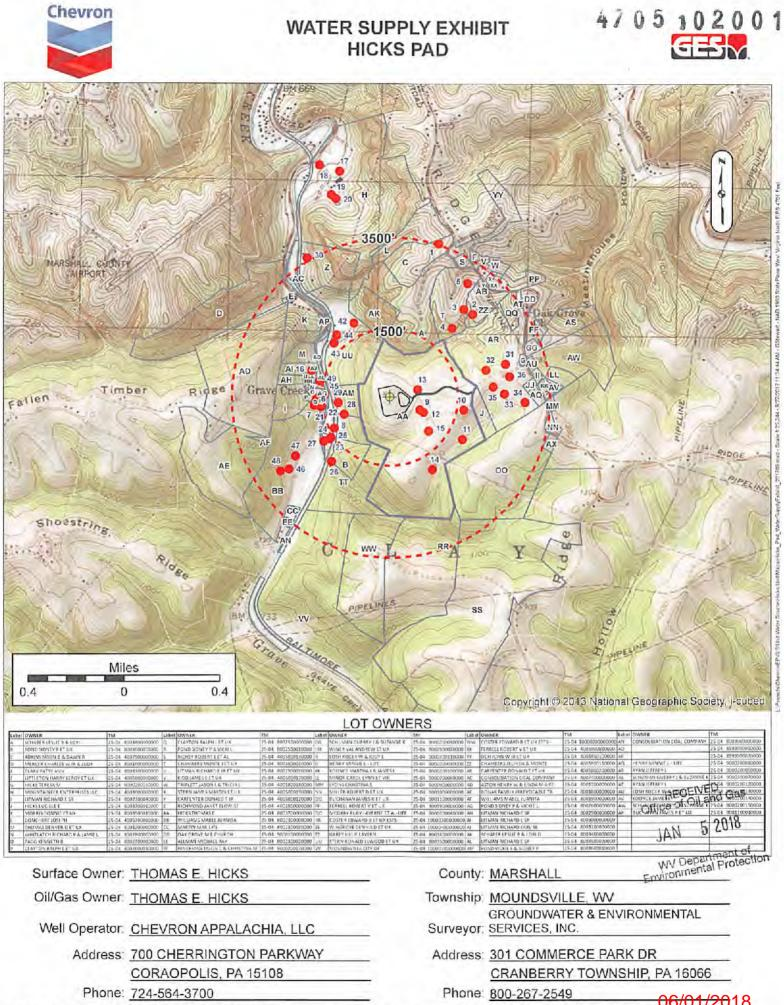
The Office of Oil and Gas processes your personal information, such as name, address and telephone number, as part of our regulatory duties. Your personal information may be disclosed to other State agencies or third parties in the normal course of business or as needed to comply with statutory or regulatory requirements, including Freedom of Information Act requests. Our office will appropriately secure your personal information. If you have any questions about our use or your personal information, please contact DEP's Chief Privacy Officer at depprivacyofficer@wv.gov.

COMMONWEALTH OF PENNSYLVANI NOTARIAL SEAL
Laura Savage, Notary Public
Georges Twp., Fayette County
My Commission Expires Sept. 17. 2018
MEMBER. PENNSYLVANIA ASSOCIATION OF NOTARIE

Subscribed and sworn before	me this 28 th day of Nove	Noer, 2017.
Lamasar	age	Notary Public
My Commission Expires	September 17,201	8

RECEIVED Office of Oli and Gas JAN 5 2018 WV Department of Environmental Protection

06/01/2018



NOTICE: THE INTENT OF THIS EXHIBIT IS TO IDENTIFY EXISTING WATER SUPPLIES IN THE VICINITY OF A PROPOSED GAS WELL, AND IS NOT A COMPLETE BOUNDARY SURVEY. PROPERTY LINES AND OWNER INFORMATION WERE OBTAINED FROM DEEDS. TAX RECORDS, AERIAL PHOTOGRAPHY, GIS, AND FIELD SURVEYED EVIDENCE.





No.	WATER PURVEYOR	SUPPLY	ELEV.	ADDRESS	PHONE #
1*	ADKINS JASON B & DAWN R	Spring	1,214	148 Nathan Lane	304-845-9456
2	CHAMBERS JELINDA & MONTE	Spring	1,123	3389 Fork Ridge Road	304-218-8647
3	CHAMBERS JELINDA & MONTE	Spring	1,108	3389 Fork Ridge Road	304-218-8647
4	CHAMBERS MONTE J ET UX	Spring	1,121	3389 Fork Ridge Road	304-218-8647
5	CHAMBERS MONTE J ET UX	Pond	1,176	3389 Fork Ridge Road	304-218-8647
6	CLAYTON RALPH L ET UX	Well	734	3307 Big Grave Creek Road	304-845-3507
7	CLAYTON RALPH L ET UX	Stream	736	3307 Big Grave Creek Road	304-845-3507
8	GAREY LILLIE LAVERN	Well	539	798 Big Grave Creek Road	304-843-1522
9	HICKS THOMAS E	Well	1,112	353 Arbor Lane	304-559-7031
10	HICKS THOMAS E	Well	1,156	353 Arbor Lane	304-559-7031
11	HICKS THOMAS E	Stream	1,116	353 Arbor Lane	304-559-7031
12	HICKS THOMAS E	Stream	1,111	353 Arbor Lane	304-559-7031
13	HICKS THOMAS E	Stream	1,117	353 Arbor Lane	304-559-7031
14	HICKS THOMAS E	Pond	1,112	353 Arbor Lane	304-559-7031
15	HICKS THOMAS E	Pond	1,111	353 Arbor Lane	304-559-7031

No.	SUPPLY COORDINATES	U11H	U12H	U13H	U14H	M08H	M09H	M10H	M20H	M21H
1	39°52'51.56400"N 80°42'52.07400"W	3,525	3,512	3,499	3,485	3,564	3,551	3,538	3,536	3,550
2	39°52'36.41880"N 80°42'42.33960"W	2,569	2,560	2,552	2,544	2,593	2,585	2,576	2,560	2,568
3	39°52'37.48800"N 80°42'44.78400"W	2,522	2,512	2,503	2,493	2,549	2,540	2,530	2,516	2,526
4	39°52'33.37320"N 80°42'48.02040"W	2,041	2,032	2,023	2,014	2,068	2,059	2,049	2,034	2,044
5	39°52'43.06080"N 80°42'43.80120"W	3,020	3,009	3,000	2,989	3,051	3,041	3.030	3,019	3,030
6	39°52'17.70240"N 80°43'26.01840"W	1,612	1,609	1,607	1,604	1,620	1,617	1,614	1,647	1,650
7	39°52'16.34520"N 80°43'26.69160"W	1,675	1,673	1,672	1,671	1,679	1,678	1,676	1,708	1,710
8	39°52'11.42040"N 80°43'20.97120"W	1,401	1,406	1,410	1,416	1,388	1.392	1,397	1,421	1,417
9	39°52'15.61800"N 80°42'56.81880"W	719	728	737	746	695	703	711	678	669
10	39°52'15.67920"N 80°42'44.41320"W	1,656	1,661	1,667	1,673	1,640	1.645	1,650	1,617	1,611
11	39°52'09.33240"N 80°42'44.70120"W	1,849	1,859	1,869	1,880	1,820	1,829	1,839	1,807	1,797
12	39°52'15.11040"N 80°42'55.73160"W	817	826	835	844	793	800	809	776	767
13	39°52'19.97760"N 80°42'57.50640"W	637	636	636	636	641	640	638	609	611
14	39°52'02.75520"N 80°42'53.05680"W	1,842	1,856	1,870	1,885	1,800	1,813	1,828	1,804	1,789
15	39°52'11.07840"N 80°42'54.26280"W	1,132	1,144	1,156	1,169	1,097	1,109	1,121	of OR an	1 G 10578

JAN 5 2018





No.	WATER PURVEYOR	SUPPLY	ELEV.	ADDRESS	PHONE #
16	LITMAN RICHARD EARL SR JR	Well	733	34 Litman Drive	304-810-2404
17	MOUNTAINEER ENTERPRISES LLC	Well	692	Big Grave Creek Road	304-845-7537
18	MOUNTAINEER ENTERPRISES LLC	Well	663	Big Grave Creek Road	304-845-7537
19	MOUNTAINEER ENTERPRISES LLC	Pond	697	Big Grave Creek Road	304-845-7537
20	MOUNTAINEER ENTERPRISES LLC	Pond	711	Big Grave Creek Road	304-845-7537
21	POND SIDNEY P & VICKI L	Well	729	119 Labrador Lane	304-845-6520
22	POND SIDNEY P & VICKI L	Stream	733	119 Labrador Lane	304-845-6520
23	POND SIDNEY P & VICKIE L	Well	733	3331 Big Grave Creek	304-845-6520
24	POND SIDNEY P ET UX	Well	733	3331 Big Grave Creek	304-845-6520
25	POND SIDNEY P ET UX	Stream	729	3331 Big Grave Creek	304-845-6520
26	POND SIDNEY P ET UX	Stream	734	3331 Big Grave Creek	304-845-6520
27	POND SIDNEY P ET UX	Stream	716	3331 Big Grave Creek	304-845-6520
28	POND VICKIE L & SIDNEY P	Spring	716	3331 Big Grave Creek	304-845-6520
29	POND VICKIE L & SIDNEY P	Spring	725	3331 Big Grave Creek	304-845-6520
30	RICHMOND, LESTER A.	Spring	713	350 Falls Creek Lane	304-231-7656

No.	SUPPLY COORDINATES	U11H	U12H	U13H	U14H	M08H	M09H	M10H	M20H	M21H
16	39°52'23.84760"N 80°43'27.50880"W	1,817	1,809	1,801	1,794	1,839	1,832	1,824	1,857	1,865
17	39°53'06.90360"N 80°43'20.49600"W	5,062	5.046	5,031	5,016	5,106	5,091	5,076	5,091	5,107
18	39°53'08.20680"N 80°43'26.22000"W	5,309	5,294	5,279	5,264	5,353	5,339	5,323	5,341	5,357
19	39°53'01.81320"N 80°43'22.71360"W	4,610	4,594	4,580	4,564	4,654	4,639	4,624	4,642	4,657
20	39°53'00.99240"N 80°43'21.41040"W	4,501	4,486	4,471	4,455	4,545	4,531	4,515	4,532	4,548
21	39°52'16.07880"N 80°43'24.79080"W	1,531	1,530	1,529	1,529	1,535	1,533	1,532	1,563	1,565
22	39°52'16.09680"N 80°43'24.59280"W	1,516	1,515	1,514	1,513	1,519	1,518	1,517	1,548	1,549
23	39°52'09.12000"N 80°43'22.12680"W	1,602	1,609	1,614	1,621	1,585	1,591	1,597	1,619	1,614
24	39°52'09.12000"N 80°43'22.12680"W	1,602	1,609	1,614	1,621	1,585	1,591	1,597	1,619	1,614
25	39°52'09.37560"N 80°43'21.80280"W	1,567	1,573	1,579	1,585	1,550	1,555	1,562	1,584	1,578
26	39°52'04.21680"N 80°43'21.55080"W	1,902	1,912	1,920	1,930	1,876	1,885	1,894	1,910	1,901
27	39°52'08.58720"N 80°43'23.84040"W	1,743	1,749	1,754	1,761	1,727	1,732	1,738	1,760	1,755
28	39°52'14.48400"N 80°43'18.15960"W	1,069	1,072	1,074	1,077	1,063	1,065	1,067	1,095	1,093
29	39°52'16.92840"N 80°43'19.92720"W	1,144	1,143	1,141	1,141	1,149	1,147	1,145	1,177	1,179
30	39°52'48.08280"N 80°43'29.22960"W	3,545	3,530	3,516	3,502	3,587	3,573	3.558e	of Onesho	G3597

JAN 5 2018

WV Department of Environme





No.	WATER PURVEYOR	SUPPLY	ELEV.	ADDRESS	PHONE #
31*	RYAN JEFFREY L	Spring	1,218	Arbor Lane	304-845-3267
32*	RYAN JEFFREY L	Spring	1,206	Arbor Lane	304-845-3267
33*	RYAN JEFFREY L	Spring	1,187	Arbor Lane	304-845-3267
34*	RYAN JEFFREY L	Spring	1,219	1,219 Arbor Lane	
35*	RYAN JEFFREY L	Pond	1,211	1,211 Arbor Lane	
36*	RYAN JEFFREY L	Well	1,251	Arbor Lane	304-845-3267
37	STERN RONALD ELWOOD ET UX	Stream	716	850 Falls Creek Lane	304-845-0925
38	STERN RONALD ELWOOD ET UX	Pond	717	850 Falls Creek Lane	304-845-0925
39	STERN RONALD ELWOOD ET UX	Pond	716	850 Falls Creek Lane	304-845-0925
40	TAGG KENNETH B	Well	575	3303 Big Grave Creek Road	304-845-0280
41	WILLIAMS MABEL JUANITA	Well	758	3649 Big Grave Creek Road	304-845-9499
42	WILLIAMS MABEL JUANITA	Spring	730	3649 Big Grave Creek Road	304-845-9499
43	WILLIAMS MABEL JUANITA	Spring	776	3649 Big Grave Creek Road	304-845-9499
44	WINER, VAL	Well	689	3209 Big Grave Creek Road	304-845-4573

No.	SUPPLY COORDINATES	U11H	U12H	U13H	U14H	MOBH	M09H	M10H	M20H	M21H
31	39°52'25.74120"N 80°42'32.81040"W	2,649	2,648	2,647	2,646	2,653	2,652	2,650	2,622	2,623
32	39°52'24.38040"N 80°42'38.32920"W	2,198	2,196	2,196	2,195	2,201	2,200	2,199	2,170	2,171
33	39°52'19.25400"N 80°42'32.95440"W	2,530	2,533	2,536	2,538	2,523	2,525	2,528	2,496	2,493
34	39°52'17.52240"N 80°42'27.14760"W	2,982	2,986	2,989	2,993	2,972	2,975	2,979	2,946	2,942
35	39°52'20.74440"N 80°42'36.21240"W	2,288	2,289	2,291	2,293	2,284	2,285	2,286	2,255	2,253
36	39°52'23.03040"N 80°42'31.56120"W	2,680	2,681	2,682	2,682	2,679	2,680	2,680	2,649	2,649
37	39°52'34.17960"N 80°43'15.74760"W	1,802	1,787	1,772	1,757	1,845	1,831	1,816	1,838	1,853
38	39°52'29.81640"N 80°43'21.30600"W	1,706	1,693	1,681	1,668	1,742	1,730	1,717	1,747	1,760
39	39°52'31.56960"N 80°43'20.56800"W	1,793	1,780	1,767	1,753	1,832	1,819	1,806	1,833	1,847
40	39°52'18.70320"N 80°43'23.80080"W	1,438	1,435	1,431	1,428	1,449	1,446	1,442	1,475	1,479
41	39°52'02.46720"N 80°43'33.52080"W	2,717	2,724	2,729	2,736	2,699	2,705	2,712	2,733	2,727
42	39°52'05.32560"N 80°43'31.72080"W	2,438	2,444	2,449	2,454	2,423	2,428	2,433	2,456	2,451
43	39°52'02.01720"N 80°43'35.95440"W	2,898	2,905	2,910	2,916	2,882	2,887	2,893	2,915	2,910
44	39°52'21.57240"N 80°43'25.11480"W	1,576	1,570	1,563	1,558	1,595	1,588	1,582	1,615	1,622

RECEIVED Office of Oil and Gas

JAN 5 2018

WV Department of Environmental Protection 06/01/2018

# 4705102001

Notice of Application -\_Attachment -- Hicks Utica

API No. 47- \_\_\_\_ - \_\_\_\_\_

OPERATOR WELL NO. <u>U11H</u>

Well Pad Name: Hicks

	COAL OWNER OR LESSEE					
	Name:	Christa Dawn Hicks				
	Address:	65 Clover Lane				
		Moundsville, WV 26041				

## COAL OWNER OR LESSEE

Name:	Leslie Mae Hicks
Address:	1611 Skye Drive
	Chapel Hill, NC 27516

# SURFACE OWNER OF WATER WELL AND/OR WATER PURVEYOR Name: Lillie Lavern Garey (deceased March 20, 2017)

Address: 798 Big Grave Creek Road Moundsville, WV 26041

## SURFACE OWNER OF WATER WELL AND/OR WATER PURVEYOR

Name: Vickie L. & Sidney P. Pond

Address: 3331 Big Grave Road Moundsville, WV 26041

## SURFACE OWNER OF WATER WELL AND/OR WATER PURVEYOR

Name: Kenneth B. Tagg Address: 3303 Big Grave Creek Road / Moundsville, WV 26041

> RECEIVED Office of Oil and Gas

> > JAN 5 2018

WV Department of Environmental Protection

06/01/2018

Operator Well No. U11H 4705 102001

## STATE OF WEST VIRGINIA DEPARTMENT OF ENVIRONMENTAL PROTECTION, OFFICE OF OIL AND GAS <u>NOTICE OF INTENT TO DRILL</u>

Pursuant to W. Va. Code § 22-6A-16(b), the Notice of Intent to Drill is only required if the notice requirements of W. Va. Code § 22-6A-10(a) have NOT been met or if the Notice of Intent to Drill requirement has NOT been waived in writing by the surface owner.

 Notice Time Requirement: Notice shall be provided at least TEN (10) days prior to filing a permit application.

 Date of Notice:
 11/28/2017

 Date Permit Application Filed:
 1/4/17

Delivery method pursuant to West Virginia Code § 22-6A-16(b)

HAND 🔳		CERTIFIED MAIL				
DELIVERY		RETURN RECEIPT REQUESTED				

Pursuant to W. Va. Code § 22-6A-16(b), at least ten days prior to filing a permit application, an operator shall, by certified mail return receipt requested or hand-delivery, give the surface owner notice of its intent to enter upon the surface owner's land for the purpose of drilling a horizontal well: *Provided*, That notice given pursuant to subsection (a), section ten of this article satisfies the requirements of this subsection as of the date the notice was provided to the surface owner: *Provided*, *however*, That the notice requirements of this subsection may be waived in writing by the surface owner. The notice, if required, shall include the name, address, telephone number, and if available, facsimile number and electronic mail address of the operator and the operator's authorized representative.

#### Notice is hereby provided to the SURFACE OWNER(s):

Name: Thomas E. Hicks		
Address: 363 Arbor Lane		
r.	Moundsville, WV 26041	
		Name: Jeffrey L. Ryan Address: 141 Clover Lane Moundsville, WV 26041

#### Notice is hereby given:

Pursuant to West Virginia Code § 22-6A-16(b), notice is hereby given that the undersigned well operator has an intent to enter upon the surface owner's land for the purpose of drilling a horizontal well on the tract of land as follows:

State:	West Virginia	UTM NAD 83	Easting:	524102.873	
County:	Marshall	UTMINAD 83	Northing:	4413560.356	
District:	Clay	Public Road Access:		Fork Ridge Road/WV-17	
Quadrangle:	Glen Easton, 7.5'	Generally used far	m name:	Hicks	
Watershed:	Middle Grave Creek - Grave Creek				

#### This Notice Shall Include:

Pursuant to West Virginia Code § 22-6A-16(b), this notice shall include the name, address, telephone number, and if available, facsimile number and electronic mail address of the operator and the operator's authorized representative. Additional information related to horizontal drilling may be obtained from the Secretary, at the WV Department of Environmental Protection headquarters, located at 601 57<sup>th</sup> Street, SE, Charleston, WV 25304 (304-926-0450) or by visiting <u>www.dep.wv.gov/oil-and-gas/pages/default.aspx</u>.

#### Notice is hereby given by:

Well Operator:         Chevron Appalachia, LLC           Address:         700 Cherrington Parkway		Authorized Representative:	
		Address:	OF CEWED
Coraopolis, PA 151	08		RECEIVED Office of Oil and Gas
Telephone:	412-865-1533	Telephone:	IAN 5 2018
Email:	jzyk@chevron.com	Email:	JAN 6 -
Facsimile:	412-865-2403	Facsimile:	int (inepartment of
			W/ Department of Environmental Protection

Oil and Gas Privacy Notice:

The Office of Oil and Gas processes your personal information, such as name, address and telephone number, as part of our regulatory duties. Your personal information may be disclosed to other State agencies or third parties in the normal course of business or as needed to comply with statutory or regulatory requirements, including Freedom of Information Act requests. Our office will appropriately secure your personal information. If you have any questions about our use or your personal information, please contact DEP's Chief Privacy Officer at <u>depprivacyofficer@wv.gov</u>.

WW-6A5 (1/12)

Operator Well No. U11H

51-02001

## STATE OF WEST VIRGINIA DEPARTMENT OF ENVIRONMENTAL PROTECTION, OFFICE OF OIL AND GAS NOTICE OF PLANNED OPERATION

Notice Time Requirement: notice shall be provided no later than the filing date of permit application. Date Permit Application Filed: 1/4/18 Date of Notice: 11/01/2017

### Delivery method pursuant to West Virginia Code § 22-6A-16(c)

<b>H</b>	CERTIFIED MAIL	HAND
	RETURN RECEIPT REQUESTED	DELIVERY

Pursuant to W. Va. Code § 22-6A-16(c), no later than the date for filing the permit application, an operator shall, by certified mail return receipt requested or hand delivery, give the surface owner whose land will be used for the drilling of a horizontal well notice of the planned operation. The notice required by this subsection shall include: (1) A copy of this code section; (2) The information required to be provided by subsection (b), section ten of this article to a surface owner whose land will be used in conjunction with the drilling of a horizontal well; and (3) A proposed surface use and compensation agreement containing an offer of compensation for damages to the surface affected by oil and gas operations to the extent the damages are compensable under article six-b of this chapter. (d) The notices required by this section shall be given to the surface owner at the address listed in the records of the sheriff at the time of notice.

#### Notice is hereby provided to the SURFACE OWNER(s)

(at the address listed in the records of the sheriff at the time of notice):

Name: Thomas E. Hicks	Name: Jeffrey L. Ryan
Address: 353 Arbor Lane	Address: 141 Clover Lane
Moundsville, WV 25041	Moundsville, WV 26041

#### Notice is hereby given:

Pursuant to West Virginia Code § 22-6A-16(c), notice is hereby given that the undersigned well operator has developed a planned operation on the surface owner's land for the purpose of drilling a horizontal well on the tract of land as follows:

State:	West Virginia	UTM NAD 83	Easting:	524102.873	
County:	Marshall	UTM NAD 83	Northing:	4413560.356	
District:	Clay	Public Road Acc	ess:	Fork Ridge Road/WV-17	
Quadrangle:	Glen Easton, 7.5	Generally used farm name:		Hicks	
Watershed:	Middle Grave Creek - Grave Creek				

#### This Notice Shall Include:

Pursuant to West Virginia Code § 22-6A-16(c), this notice shall include: (1)A copy of this code section; (2) The information required to be provided by W. Va. Code § 22-6A-10(b) to a surface owner whose land will be used in conjunction with the drilling of a horizontal well; and (3) A proposed surface use and compensation agreement containing an offer of compensation for damages to the surface affected by oil and gas operations to the extent the damages are compensable under article six-b of this chapter. Additional information related to horizontal drilling may be obtained from the Secretary, at the WV Department of Environmental Protection headquarters, located at 601 57th Street, SE. Charleston, WV 25304 (304-926-0450) or by visiting www.dep.wv.gov/oil-andgas/pages/default.aspx.

Well Operator:	Chevron Appalachia, LLC	Address:	700 Cherrington Parkway	
Telephone:	412-865-1533		Coraopolis, PA 15108	
Email:	jzyk@chevron.com	Facsimile:	412-865-2403	

## **Oil and Gas Privacy Notice:**

The Office of Oil and Gas processes your personal information, such as name, address and telephone number, as part of our regulatory duties. Your personal information may be disclosed to other State agencies or third parties in the normal course of business or as needed to comply with statutory or regulatory requirements, including Freedom of Information Act requests. Our office will appropriately secure your personal information. If you have any questions about our use or your personal information, please contact RECEIVED, Gas Office of Oil and Gas DEP's Chief Privacy Officer at depprivacyofficer@wv.gov.

JAN 5 2018 WV Department of Environmental Protection

06/01/2018

APINO. 47- <u>51</u> -09	00
OPERATOR WELL NO.	U11H
Well Pad Name: Hicks	

# STATE OF WEST VIRGINIA DEPARTMENT OF ENVIRONMENTAL PROTECTION, OFFICE OF OIL AND GAS VOLUNTARY STATEMENT OF NO OBJECTION

## Instructions to Persons Named on Page WW-6A

The well operator named on page WW-6A is applying for a permit from the State of West Virginia to conduct oil or gas well work. Well work permits are valid for twenty-four (24) months. Please contact the listed well operator and the Office of Oil and Gas if you do not own any interest in the listed surface tract.

## **Comment and Waiver Provisions**

Pursuant to West Virginia Code § 22-6A-11(a), all persons described in subsection (b), section ten of this article may file written comments with the secretary as to the location or construction of the applicant's proposed well work within thirty days after the application is filed with the secretary.

Pursuant to West Virginia Code § 22-6A-8(b) No permit may be issued less than thirty days after the filing date of the application for any well work except plugging or replugging; and no permit for plugging or replugging may be issued less than five days after the filing date of the application except a permit for plugging or replugging a dry hole: *Provided*, That if the applicant certifies that all persons entitled to notice of the application under the provisions of subsection (b), section ten of this article have been served in person or by certified mail, return receipt requested, with a copy of the well work application, including the erosion and sediment control plan, if required, and the well plat, and further files written statements of no objection by all such persons, the secretary may issue the well work permit at any time.

## **VOLUNTARY STATEMENT OF NO OBJECTION**

Ζ	I,	ons to Persons Named on Page WW-6A and the associated
	provisions listed above, and that I have received copies of a Notice of Ar	oplication, an Application for a Well Work Permit on Form
	WW-6A and attachments consisting of pages one (1) through	
	required, and the well plat, all for proposed well work on the tract of land a	

State:	West Virginia	UTM NAD 83	Easting:	524102.873	
County:	Marshall	UTWINAD 65	Northing:	4413560.356	
District:	Clay	Public Road Ac	cess:	Fork Ridge Road/WV-17	
Quadrangle:	Glen Easton, WV 7.5	Generally used f	farm name:	Hicks	
Watershed:	Middle Grave Creek-Grave Creek				

I further state that I have no objection to the planned work described in these materials, and I have no objection to a permit being issued on those materials.

*Please check the box that applies	FOR EXECUTION BY A NATURAL PERSON
□ SURFACE OWNER	Signature:
□ SURFACE OWNER (Road and/or Other Disturbance)	Print Name: $V/cR/c$ L Pond Date: $/2 - 2 - 17$
□ SURFACE OWNER (Impoundments/Pits)	FOR EXECUTION BY A CORPORATION, ETC.
COAL OWNER OR LESSEE	Company:
COAL OPERATOR	By:
WATER PURVEYOR	Signature: JAN 5 2018
OPERATOR OF ANY NATURAL GAS STORAGE FIELD	Date: JAN JAN
	WV Department of WV Department of Environmental Protection

## Oil and Gas Privacy Notice:

The Office of Oil and Gas processes your personal information, such as name, address and telephone number, as part of our regulatory duties. Your personal information may be disclosed to other State agencies or third parties in the normal course of business or as needed to comply with statutory or regulatory requirements, including Freedom of Information Act requests. Our office will appropriately secure your personal information. If you have any questions about our use or your personal information, please contact DEP's Chief Privacy Officer at <u>depprivacyofficer@wv.gov</u>.

API N <b>4</b> 77- <u>05-1</u>	0	2	0	0	1
OPERATOR WELL NO					
Well Pad Name: Hicks	_				

# STATE OF WEST VIRGINIA DEPARTMENT OF ENVIRONMENTAL PROTECTION, OFFICE OF OIL AND GAS VOLUNTARY STATEMENT OF NO OBJECTION

## Instructions to Persons Named on Page WW-6A

The well operator named on page WW-6A is applying for a permit from the State of West Virginia to conduct oil or gas well work. Well work permits are valid for twenty-four (24) months. Please contact the listed well operator and the Office of Oil and Gas if you do not own any interest in the listed surface tract.

### **Comment and Waiver Provisions**

Pursuant to West Virginia Code § 22-6A-11(a), all persons described in subsection (b), section ten of this article may file written comments with the secretary as to the location or construction of the applicant's proposed well work within thirty days after the application is filed with the secretary.

Pursuant to West Virginia Code § 22-6A-8(b) No permit may be issued less than thirty days after the filing date of the application for any well work except plugging or replugging; and no permit for plugging or replugging may be issued less than five days after the filing date of the application except a permit for plugging or replugging a dry hole: *Provided*, That if the applicant certifies that all persons entitled to notice of the application under the provisions of subsection (b), section ten of this article have been served in person or by certified mail, return receipt requested, with a copy of the well work application, including the erosion and sediment control plan, if required, and the well plat, and further files written statements of no objection by all such persons, the secretary may issue the well work permit at any time.

## **VOLUNTARY STATEMENT OF NO OBJECTION**

I, SI dNey P Con d hereby state that I have read the Instructions to Persons Named on Page WW-6A and the associate	ed
provisions listed above, and that I have received copies of a Notice of Application, an Application for a Well Work Permit on For	rm
WW-6A and attachments consisting of pages one (1) through, including the erosion and sediment control plan,	if
required, and the well plat, all for proposed well work on the tract of land as follows:	

State:	West Virginia	UTM NAD 83	Easting:	524102.873	
County:	Marshall	UTWINAD 65	Northing:	4413560.356	
District:	Clay	Public Road Acc	cess:	Fork Ridge Road/WV-17	
Quadrangle:	Glen Easton, WV 7.5'	Generally used f	farm name:	Hicks	
Watershed:	Middle Grave Creek-Grave Creek				

I further state that I have no objection to the planned work described in these materials, and I have no objection to a permit being issued on those materials.

*Please check the box that applies	FOR EXECUTION BY A NATURAL PERSON
□ SURFACE OWNER	Signature:
□ SURFACE OWNER (Road and/or Other Disturbance)	Print Name: Sidney Pond/Vickiel Fond Date: 12-2-17
□ SURFACE OWNER (Impoundments/Pits)	FOR EXECUTION BY A CORPORATION, ETC.
COAL OWNER OR LESSEE	Company:
COAL OPERATOR	By:RECEIVED Its:Office of Oil and Gas
WATER PURVEYOR	Signature: 5 2018
OPERATOR OF ANY NATURAL GAS STORAGE FIELD	Date:
	Environmentari

## **Oil and Gas Privacy Notice:**

The Office of Oil and Gas processes your personal information, such as name, address and telephone number, as part of our regulatory duties. Your personal information may be disclosed to other State agencies or third parties in the normal course of business or as needed to comply with statutory or regulatory requirements, including Freedom of Information Act requests. Our office will appropriately secure your personal information. If you have any questions about our use or your personal information, please contact DEP's Chief Privacy Officer at <u>depprivacyofficer@wv.gov</u>.

 $\overline{}$ 

API NO. 47 <b>4 7 0 5</b> OPERATOR WELL NO.	\$0200	1
OPERATOR WELL NO.	011H	I
Well Pad Name: Hicks		

# **STATE OF WEST VIRGINIA** DEPARTMENT OF ENVIRONMENTAL PROTECTION, OFFICE OF OIL AND GAS **VOLUNTARY STATEMENT OF NO OBJECTION**

## Instructions to Persons Named on Page WW-6A

The well operator named on page WW-6A is applying for a permit from the State of West Virginia to conduct oil or gas well work. Well work permits are valid for twenty-four (24) months. Please contact the listed well operator and the Office of Oil and Gas if you do not own any interest in the listed surface tract.

## **Comment and Waiver Provisions**

Pursuant to West Virginia Code § 22-6A-11(a), all persons described in subsection (b), section ten of this article may file written comments with the secretary as to the location or construction of the applicant's proposed well work within thirty days after the application is filed with the secretary.

Pursuant to West Virginia Code § 22-6A-8(b) No permit may be issued less than thirty days after the filing date of the application for any well work except plugging or replugging; and no permit for plugging or replugging may be issued less than five days after the filing date of the application except a permit for plugging or replugging a dry hole: Provided, That if the applicant certifies that all persons entitled to notice of the application under the provisions of subsection (b), section ten of this article have been served in person or by certified mail, return receipt requested, with a copy of the well work application, including the erosion and sediment control plan, if required, and the well plat, and further files written statements of no objection by all such persons, the secretary may issue the well work permit at any time.

## **VOLUNTARY STATEMENT OF NO OBJECTION**

I, Kenneth, B., Tagg, hereby state that I have read the Instructions to Persons Named on Page WW-6A and the associated
provisions listed above, and that I have received copies of a Notice of Application, an Application for a Well Work Permit on Form
WW-6A and attachments consisting of pages one (1) through, including the erosion and sediment control plan, if
required, and the well plat, all for proposed well work on the tract of land as follows:

State:	West Virginia	UTM NAD 83	Easting:	524102.873	
County:	Marshail	UTMINAD 85	Northing:	4413560.356	
District:	Clay	Public Road Ac	cess:	Fork Ridge Road/WV-17	
Quadrangle:	Glen Easton, WV 7.5	Generally used f	farm name:	Hicks	
Watershed:	Middle Grave Creek-Grave Creek				

I further state that I have no objection to the planned work described in these materials, and I have no objection to a permit being issued on those materials.

Oil and Gas Privacy Notice:	WV Department of Environmental Protection
OPERATOR OF ANY NATURAL GAS STORAGE FIELD	Signature:
WATER PURVEYOR	Signature: Coffice of Oil and Call
□ COAL OPERATOR	By:
COAL OWNER OR LESSEE	Company:
□ SURFACE OWNER (Impoundments/Pits)	FOR EXECUTION BY A CORPORATION, ETC.
□ SURFACE OWNER (Road and/or Other Disturbance)	Print Name: <u>KENNETH</u> B. TAGG Date: 12-4-17
□ SURFACE OWNER	Signature: Kenouth & Jogg
*Please check the box that applies	FOR EXECUTION BY A NATURAL PERSON

## **Oil and Gas Privacy Notice:**

The Office of Oil and Gas processes your personal information, such as name, address and telephone number, as part of our regulatory duties. Your personal information may be disclosed to other State agencies or third parties in the normal course of business or as needed to comply with statutory or regulatory requirements, including Freedom of Information Act requests. Our office will appropriately secure your personal information. If you have any questions about our use or your personal information, please contact DEP's Chief Privacy Officer at depprivacyofficer@wv.gov.



## WEST VIRGINIA DEPARTMENT OF TRANSPORTATION

Division of Highways 1900 Kanawha Boulevard East • Building Five • Room 110 Charleston, West Virginia 25305-0430 • (304) 558-3505

Jim Justice Governor Thomas J. Smith, P. E. Secretary of Transportation/ Commissioner of Highways

November 16, 2017

James A. Martin, Chief Office of Oil and Gas Department of Environmental Protection 601 57<sup>th</sup> Street, SE Charleston, WV 25304

Subject: DOH Permit for the Hicks Pad A Well Site, Marshall County Hicks A U11H

Dear Mr. Martin,

The West Virginia Division of Highways has issued Permit #06-2016-0504 for the subject site to Chevron Appalachia, LLC for access to the State Road for the well site located off of Marshall County Route 17 SLS.

The operator has signed a STATEWIDE OIL AND GAS ROAD MAINTENANCE BONDING AGREEMENT and provided the required Bond. This operator is currently in compliance with the DOH OIL AND GAS POLICY dated January 3, 2012.

Very Truly Yours,

Dany K. Clayton

Gary K. Clayton, P.E. Regional Maintenance Engineer Central Office Oil &Gas Coordinator

PECEIVED Cffice of Oil and Gas JAN **5 2018** WV Department of Environmental Protection

Cc: Mandy Fordyce Chevron Appalachia, LLC CH, OM, D-6 File

	Fracture Date:				
	State.	wv			
	County:	Marshall			
	API Number:	047-51-X000X			
	Operator Name:	Chevron			
	Well Pad Name.	Hicks			
	Longitude:	39 872100			
	Latitude	-80 711825			
	Long/Lat Projection:	NAD 83			
	Production Type:				
	True Vertical Depth (TVD).				
	Total Water Volume (gal) *:	115001,000			
Trade Name	Supplier	Purpose	ingredients	Service Number	Comment
				(CAS #)	
Corrosion inhibitor A264	Schilumberger	Corrosi on inhibit or	Methanol/Al phatic Acids/Prop-2 yri-1 ol/Ali phatic Alcohols, ethowylated #1	(CAS #) Mature	
Corrosion linkibitor A264		Corrosion inhibit or Used to open perfs	Methanol/Aliphatic Acids/Prop-2 yn-1		
	Schlumberger		Methanol/Al phatic Acids/Prop-2 yo-1 ol/Aliphatic Alcohols, ethoxylated #1	Mature	
8% HCIApd	Schlumberger Schlumberger	Used to open perfs	Methanol/Al phatic Acids/Prop-2 ye-1 ol/Aliphatic Alcohols, ethosylated #1 Hydrochloric Acid	Misture 7647-01-0	
18% HCI Acid Meaker J134	Schlumberger Schlumberger Schlumberger	Used to open perfs GetBraaker	Methanol/Al phatic Acids/Prop-2 yn-1 ol/Aliphatic Alcohols, ethowylated #1 Hy drochloric Acid Hemicelautise Enzyme	Mature 7647-01-0 9012-54-8	
18% HCIAcid Weaker J134 Nater Gelling Agent J580	Schlumberger Schlumberger Schlumberger Schlumberger	Used to open perfs Ge 18 roaker Water Viscosifier	Methanol/Al phatic Acids/Prop-2 yri-1 ol/Al phatic Alcohols, ethowylated #1 Hy drochloric Acid Hemic eluitase Enzyme Carbohydrate Polymer	Misture 7647-01-0 9012-54-8 Proprietary	
18% HCIAcid Meaker J134 Water Gelling Agent I580 Viction Reduc er 3609	Schlumberger Schlumberger Schlumberger Schlumberger Schlumberger	Used to open perfs GetBreaker Water Viscosifier Friction Reduicer	Methanol/Al phatic Acids/Prop-2-yri-1 ol/Aliphatic Alcohols, ethoxylated #1 Hydrochloric Acid Hemicelaitase Enzyme Carbohydrate Polymer Ammoniam Sulfate	Misture 7647-01-0 9012-54-8 Proprietary 7783-23-2	
18% HCIAcid Meaker J134 Water Gelling Agent ISBD Viction Reduc er 3609 Iron Stab Rae (LSB	Schlumberger Schlumberger Schlumberger Schlumberger Schlumberger Schlumberger	Used to open perfs GetBreaker Water Viscosifier Friction Reduicer Iron Stabilizer	Methanol/Al phatic Acids/Prop-2 yn-1 ol/Aliphatic Alcohols, ethowylated #1 Hydrochloric Acid Hemic elbitise Enzyme Carbohydrate Polymer Ammoniam Sulfate Sodium Erythorbate Dibromoacetonatrile/2.2-Dibromo-3-	Misture 7647-01-0 9012-54-8 Proprietary 7783-23-2 6381-77-7	
18% HCIAcid Meaker J134 Nater Gelling Agent J580 Iriction Reduc or J609 Iron Stab Rze (L58 IC6116A	Schlumberger Schlumberger Schlumberger Schlumberger Schlumberger Schlumberger Nalco	Used to open perfs GetBreaker Water Viscosifier Friction Reduiter Iron Stabilizer Drocide	Methanol/Al phatic Acids/Prop-2-yo-1 ol/Aliphatic Alcohols, ethowylated #1 Hydrochloric Acid Hemicelautase Enzyme Carbohydrate Polymer Ammoniam Sulfate Sodium Erythorbate Dibromoacetonatrile/2.2-Dibromo-3- netrilopropionam de/Polyethylene Glycol	Misture 7647-01-0 9012-54-8 Proprietary 7783-23-2 6381-77-7 Mixture	
18% HCIAcid Weaker J134 Water Gelling Agent J58D Inter Beduc or J609 Inter Stabilizer L58 IC6116A	Schlumberger Schlumberger Schlumberger Schlumberger Schlumberger Schlumberger Nalco Nalco	Used to open perfs GetBroaker Water Viscosifier Friction Reduicer Iron Stabilizer Brocide Scale Inhibitor	Methanol/Al phatic Acids/Prop-2-yn-1 ol/Aliphatic Alcohols, ethowylated #1 Hydrochloric Acid Hemic eluitase Enzyme Carbohydrate Polymer Ammon am Sulfate Sodium Erythorbate Dibromoacetonstrile/2.2-Dibromo-3- nitrilopi opionam de/Polyethylene Glycol Am in e Triphosphate/Ethylene Glycol	Misture 7647-01-0 9012-54-8 Proprietary 7783-23-2 6381-77-7 Mixture Mixture	
28% HCIAcid Weaker J134 Water Gelling Agent ISBD in Iston Reducer J609 inon Stabilize (158 C6116A C6486AScale Inhibitor IALCO E66573W	Schlumberger Schlumberger Schlumberger Schlumberger Schlumberger Schlumberger Nalco Nalco Nalco	Used to open perfs GetBroaker Water Viscosifier Friction Reducer Iron Stabilizer Broade Scale Inft bitor Iron Control	Methanol/Al phatic Acids/Prop-2-yn-1 ol/Aliphatic Alcohols, ethosylated #1 Hydrochloric Acid Hemiceluitase Enzyme Carbohydrate Polymer Ammonism Sulfate Sodium Erythorbate Dibromoacetonstrile/2.2-Dibromo-3- nitril opropioniam de/Polyethylene Glycol Amine Triphosphate/Ethylene Glycol Ethylene Glycol	Misture 7647-01-0 9012-54-8 Proprietary 7783-23-2 6381-77-7 Mixture Mixture Mixture 107-21-1	
RB% HCIAcid Meaker J134 Nater Gelling Agent ISBD riction Reduc or J609 rion Stabilize (LSB C6116A C6486AScale Inhibitor MALCO EC6673W 012-3050	Schlumberger Schlumberger Schlumberger Schlumberger Schlumberger Schlumberger Nalco Nalco Nalco Schlumberger	Used to open perfs GetBroaker Water Viscosifier Friction Reducer Iron Stabilizer biocide Scale Inhibitor Iron Control Proppart	Methanol/Al phatic Acids/Prop-2 yn-1 ol/Aliphatic Alcohols, ethoxylated #1 Hydrochloric Acid Hemicelaitase Erayme Carbohydrate Polymer Ammoniaim Sulfate Sodium Erythorbate Dibromoacetonstrile/2.2-Dibromo-3- nitriliopropionam de/Polyethylene Glycol Amine Triphosphate/Ethylene Glycol Ethylene Glycol Crystilline Silica	Misture 7647-01-0 9012-54-8 Proprietary 7783-23-2 6381-77-7 Mixture Mixture 107-21-1 14808-60-7	
RB% HCIAcid Meaker J134 Nater Gelling Agent ISBD riction Reduc or J609 rion Stabilize (LSB C6116A C6486AScale Inhibitor MALCO EC6673W 012-3050	Schlumberger Schlumberger Schlumberger Schlumberger Schlumberger Schlumberger Nalco Nalco Nalco Schlumberger	Used to open perfs GetBroaker Water Viscosifier Friction Reducer Iron Stabilizer biocide Scale Inhibitor Iron Control Proppart	Methanol/Al phatic Acids/Prop-2 yn-1 ol/Aliphatic Alcohols, ethoxylated #1 Hydrochloric Acid Hemicelaitase Erayme Carbohydrate Polymer Ammoniaim Sulfate Sodium Erythorbate Dibromoacetonstrile/2.2-Dibromo-3- nitriliopropionam de/Polyethylene Glycol Amine Triphosphate/Ethylene Glycol Ethylene Glycol Crystilline Silica	Misture 7647-01-0 9012-54-8 Proprietary 7783-23-2 6381-77-7 Mixture Mixture 107-21-1 14808-60-7	
RB% HCIAcid Meaker J134 Nater Gelling Agent ISBD riction Reduc or J609 rion Stabilize (LSB C6116A C6486AScale Inhibitor MALCO EC6673W 012-3050	Schlumberger Schlumberger Schlumberger Schlumberger Schlumberger Schlumberger Nalco Nalco Nalco Schlumberger	Used to open perfs GetBroaker Water Viscosifier Friction Reducer Iron Stabilizer biocide Scale Inhibitor Iron Control Proppart	Methanol/Al phatic Acids/Prop-2 yn-1 ol/Aliphatic Alcohols, ethoxylated #1 Hydrochloric Acid Hemicelaitase Erayme Carbohydrate Polymer Ammoniaim Sulfate Sodium Erythorbate Dibromoacetonstrile/2.2-Dibromo-3- nitriliopropionam de/Polyethylene Glycol Amine Triphosphate/Ethylene Glycol Ethylene Glycol Crystilline Silica	Misture 7647-01-0 9012-54-8 Proprietary 7783-23-2 6381-77-7 Mixture Mixture 107-21-1 14808-60-7	
RB% HCIAcid Meaker J134 Nater Gelling Agent ISBD riction Reduc or J609 rion Stabilize (LSB C6116A C6486AScale Inhibitor MALCO EC6673W 012-3050	Schlumberger Schlumberger Schlumberger Schlumberger Schlumberger Schlumberger Nalco Nalco Nalco Schlumberger	Used to open perfs GetBroaker Water Viscosifier Friction Reducer Iron Stabilizer biocide Scale Inhibitor Iron Control Proppart	Methanol/Al phatic Acids/Prop-2 yn-1 ol/Aliphatic Alcohols, ethoxylated #1 Hydrochloric Acid Hemicelaitase Erayme Carbohydrate Polymer Ammoniaim Sulfate Sodium Erythorbate Dibromoacetonstrile/2.2-Dibromo-3- nitriliopropionam de/Polyethylene Glycol Amine Triphosphate/Ethylene Glycol Ethylene Glycol Crystilline Silica	Misture 7647-01-0 9012-54-8 Proprietary 7783-23-2 6381-77-7 Mixture Mixture 107-21-1 14808-60-7	
RB% HCIAcid Meaker J134 Nater Gelling Agent ISBD riction Reduc or J609 rion Stabilize (LSB C6116A C6486AScale Inhibitor MALCO EC6673W 012-3050	Schlumberger Schlumberger Schlumberger Schlumberger Schlumberger Schlumberger Nalco Nalco Nalco Schlumberger	Used to open perfs GetBroaker Water Viscosifier Friction Reducer Iron Stabilizer biocide Scale Inhibitor Iron Control Proppart	Methanol/Al phatic Acids/Prop-2 yn-1 ol/Aliphatic Alcohols, ethoxylated #1 Hydrochloric Acid Hemicelaitase Erayme Carbohydrate Polymer Ammoniaim Sulfate Sodium Erythorbate Dibromoacetonstrile/2.2-Dibromo-3- nitriliopropionam de/Polyethylene Glycol Amine Triphosphate/Ethylene Glycol Ethylene Glycol Crystilline Silica	Misture 7647-01-0 9012-54-8 Proprietary 7783-23-2 6381-77-7 Mixture Mixture 107-21-1 14808-60-7	



All component information i sted was obtained from the supplier's Material Safety Data Sheets (MSDS). As such, the Operator is not responsible for inaccurate and/or incomplete information. Any questions regarding the content of the MSDS should be directed to the supplier who provided it. The Occupational Safety and Health Administration's (OSHA) regulations govern the criteria for the disclosure of this information. Please note that Federal Law protects "proprietary", "trade secret", and "confidential business information" and the criteria for how this information is reported on an MSDS on subject to 29 Ork 1910.1200(i) and Appendix D