

west virginia department of environmental protection

Office of Oil and Gas 601 57th Street, S.E. Charleston, WV 25304 (304) 926-0450 fax: (304) 926-0452

Austin Caperton, Cabinet Secretary www.dep.wv.gov

Thursday, July 19, 2018 WELL WORK PERMIT Horizontal 6A / New Drill

TUG HILL OPERATING, LLC 380 SOUTHPOINTE BOULEVARD, PLAZA II **SUITE 200** CANNONSBURG, PA 15317

Permit approval for TEN HIGH 1S-16HU Re: 47-051-02028-00-00

This well work permit is evidence of permission granted to perform the specified well work at the location described on the attached pages and located on the attached plat, subject to the provisions of Chapter 22 of the West Virginia Code of 1931, as amended, and all rules and regulations promulgated thereunder, and to any additional specific conditions and provisions outlined in the pages attached hereto. Notification shall be given by the operator to the Oil and Gas Inspector at least 24 hours prior to the construction of roads, locations, and/or pits for any permitted work. In addition, the well operator shall notify the same inspector 24 hours before any actual well work is commenced and prior to running and cementing casing. Spills or emergency discharges must be promptly reported by the operator to 1-800-642-3074 and to the Oil and Gas Inspector.

Please be advised that form WR-35, Well Operators Report of Well Work is to be submitted to this office within 90 days of completion of permitted well work, as should form WR-34 Discharge Monitoring Report within 30 days of discharge of pits, if applicable. Failure to abide by all statutory and regulatory provisions governing all duties and operations hereunder may result in suspension or revocation of this permit and, in addition, may result in civil and/or criminal penalties being imposed upon the operators.

Per 35 CSR 4-5.2.g this permit will expire in two (2) years from the issue date unless permitted well work is commenced. If there are any questions, please feel free to contact me at (304) 926-0450.

James A. Martin

Chief

Operator's Well Number:

TEN HIGH 1S-16HU

Farm Name: LAWRENCE & SHIRLEY CON

U.S. WELL NUMBER: 47-051-02028-00-00

Date Issued: 7/19/2018

Horizontal 6A New Drill

API Number: 51-02028

PERMIT CONDITIONS

West Virginia Code § 22-6A-8(d) allows the Office of Oil and Gas to place specific conditions upon this permit. Permit conditions have the same effect as law. Failure to adhere to the specified permit conditions may result in enforcement action.

CONDITIONS

- 1. This proposed activity may require permit coverage from the United States Army Corps of Engineers (USACE). Through this permit, you are hereby being advised to consult with USACE regarding this proposed activity.
- 2. If the operator encounters an unanticipated void, or an anticipated void at an unanticipated depth, the operator shall notify the inspector within 24 hours. Modifications to the casing program may be necessary to comply with W. Va. Code § 22-6A-5a (12), which requires drilling to a minimum depth of thirty feet below the bottom of the void, and installing a minimum of twenty (20) feet of casing. Under no circumstance should the operator drill more than one hundred (100) feet below the bottom of the void or install less than twenty (20) feet of casing below the bottom of the void.
- 3. When compacting fills, each lift before compaction shall not be more than 12 inches in height, and the moisture content of the fill material shall be within limits as determined by the Standard Proctor Density test of the actual soils used in specific engineered fill, ASTM D698, Standard Test Method for Laboratory Compaction Characteristics of Soil Using Standard Effort, to achieve 95 % compaction of the optimum density. Each lift shall be tested for compaction, with a minimum of two tests per lift per acre of fill. All test results shall be maintained on site and available for review.
- 4. Operator shall install signage per § 22-6A-8g (6) (B) at all source water locations included in their approved water management plan within 24 hours of water management plan activation.
- 5. Oil and gas water supply wells will be registered with the Office of Oil and Gas and all such wells will be constructed and plugged in accordance with the standards of the Bureau for Public Health set forth in its Legislative rule entitled Water Well Regulations, 64 C.S.R. 19. Operator is to contact the Bureau of Public Health regarding permit requirements. In lieu of plugging, the operator may transfer the well to the surface owner upon agreement of the parties. All drinking water wells within fifteen hundred feet of the water supply well shall be flow tested by the operator upon request of the drinking well owner prior to operating the water supply well.
- 6. Pursuant to the requirements pertaining to the sampling of domestic water supply wells/springs the operator shall, no later than thirty (30) days after receipt of analytical data provide a written copy to the Chief and any of the users who may have requested such analyses.
- 7. 24 hours prior to the initiation of the completion process the operator shall notify the Chief or his designee.
- 8. During the completion process the operator shall monitor annular pressures and report any anomaly noticed to the chief or his designee immediately.
- 9. If any explosion or other accident causing loss of life or serious personal injury occurs in or about a well or well work on a well, the well operator or its contractor shall give notice, stating the particulars of the explosion or accident, to the oil and gas inspector and the Chief, within 24 hours of said accident.
- 10. During the casing and cementing process, in the event cement does not return to the surface, the oil and gas inspector shall be notified within 24 hours.

API Number: 51-02628

PERMIT CONDITIONS

11. The operator shall provide to the Office of Oil and Gas the dates of each of the following within 30 days of their occurrence: completion of construction of the well pad, commencement of drilling, cessation of drilling, completion of any other permitted well work, and completion of the well. Such notice shall be provided by sending an email to DEPOOGNotify@wv.gov.



west virginia department of environmental protection

Oil and Gas Conservation Commission 601 57th Street SE, Charleston, WV 25304 304-926-0499 Ext 1274

Barry K. Lay, Chairman dep.wv.gov

June 21, 2018

Department of Environmental Protection Office of Oil and Gas Charleston, WV 25304

RE: Application for Deep Well Permit - API #47-051-02028

COMPANY: Tug Hill Operating, LLC

FARM: Tug Hill Operating, LLC Ten High 1S-16HU

COUNTY: Marshall DISTRICT: Meade QUAD: Glen Easton 7.5'

The deep well review of the application for the above company is **Approved to drill to Trenton for Point Pleasant completion.**

The applicant has complied with the provision of Chapter 22C-9, of the Code of West Virginia, nineteen hundred and thirty-one (1931), as amended, Oil and Gas Conservation Commission as follows:

- 1. Comments to Notice of Deviation filed? No
- Provided a certified copy of duly acknowledged and recorded consent and easement form from all surface owners? Yes
- Provided a tabulation of all deep wells within one mile of the proposed location, including the API number of all deep wells: Heaven Hill 3-8HU 47-051-01967; Ten High 1N-11HU 47-051-01960; Ten High 1N-12HU 47-051-01961; Ten High 1N-13HU 47-051-01965
- 4. Provided a plat showing that the proposed location is a distance of <u>400+</u> feet from the nearest lease line or unit boundary and showing the following wells drilled to or capable of producing from the objective formation within 3,000 feet of the proposed location.

Sincerely,

Susan Rose Administrator WW-6B (04/15)

API NO. 47- <u>051</u>		
OPERATOR WELL	NO.	Ten High 1S-16HU
Well Pad Name:	Ten Hi	gh

STATE OF WEST VIRGINIA DEPARTMENT OF ENVIRONMENTAL PROTECTION, OFFICE OF OIL AND GAS WELL WORK PERMIT APPLICATION

1) Well Operator:	Tug Hill Op	erating, LL	С	494510851	Marshall	Meade	Glen Easton 7.5'
				Operator ID	County	District	Quadrangle
2) Operator's Wel	l Number: Te	n High 1S-	16HU	Well Pad	Name: Ten H	igh	
3) Farm Name/Sui	face Owner:	Lawrence & Shir	ley Conk	le, ests Public Road	d Access: She	pherd Ridg	ge Lane CR 21/9
4) Elevation, curre	ent ground:	1310'	Ele	evation, proposed p	oost-construction	on: 1310'	
) Gas X	C	 Pil	Unde	rground Storag	e	
O ₁	ther						
(b)If Gas Sha	allow		Deep	<u>X</u>		/ 10
	Но	rizontal X				X	2/28/8
6) Existing Pad: Y	es or No Ye	s				O	20
				pated Thickness at 9' - 11,728' thickness			e of approx. 9500 psi
8) Proposed Total	Vertical Dept	th: 11,878'					
9) Formation at To		_	nton				
10) Proposed Tota	ıl Measured D	epth: 21,5	511'				
11) Proposed Hori	zontal Leg Le	ength: 9,32	25'				<u>,</u>
12) Approximate l	Fresh Water S	Strata Depths	s:	70', 1026'			
13) Method to Det	termine Fresh	Water Dept	hs: C	Offset well reports or no	ticeable flow at the	flowline or wh	hen need to start soaping
14) Approximate S	Saltwater Dep	oths: 2,167					
15) Approximate	Coal Seam De	epths: Sewi	ickly C	Coal - 935' and Pit	tsburgh Coal	- 1020'	
				ne, karst, other): _			
17) Does Proposed directly overlying				ns Yes X	No		
(a) If Yes, provide	de Mine Info:	Name:	Mars	hall County Coal	Co. / Marshall	County Mi	ine
		Depth:	1020	' TVD and 290' su	ıbsea level		
		Seam:	Pittsb	ourgh #8			
		Owner:	Murra	ay Energy / Cons	olidated Coal (Co.	

RECEIVED Office of Oil and Gas

APR 9 2018

WW-6B (04/15)

API NO. 47- <u>051</u>	
OPERATOR WELL NO.	Ten High 1S-16HU
Well Pad Name: Ten F	ligh

18)

CASING AND TUBING PROGRAM

TYPE	Size (in)	New or Used	<u>Grade</u>	Weight per ft. (lb/ft)	FOOTAGE: For Drilling (ft)	INTERVALS: Left in Well (ft)	CEMENT: Fill-up (Cu. Ft.)/CTS
Conductor	30"	NEW	BW	BW	120'	120'	259FT^3(CTS)
Fresh Water	20"	NEW	J55	106.5#	1,086'	1,086'	1,743ft^3(CTS)
Coal	13 3/8"	NEW	J55	54.5#	2,800'	2,800'	1,975ft^3(CTS)
Intermediate	9 5/8"	NEW	HPP110	47#	10,612'	10,612'	3,462ft^3(CTS)
Production	5 1/2"	NEW	HCP110	23#	21,511'	21,511'	5,108ft^3(CTS)
Tubing	2 7/8"	NEW	P110	6.5#		12,304'	
Liners							



TYPE	Size (in)	Wellbore Diameter (in)	<u>Wall</u> <u>Thickness</u> <u>(in)</u>	Burst Pressure (psi)	Anticipated Max. Internal Pressure (psi)	Cement Type	<u>Cement</u> <u>Yield</u> (cu. ft./k)
Conductor	30"	36"	1.0	2,333	1,866	CLASS A	1.2
Fresh Water	20"	26"	.5	2,410	1,928	SEE #24	1.2
Coal	13 3/8"	17 1/2"	.38	2,740	2,192	SEE#24	1.2
Intermediate	9 5/8"	12 1/4"	.472	10,730	6,968	SEE#24	1.99
Production	5 1/2"	8 1/2"	.415	13,580	10,864	SEE#24	1.18
Tubing	2 7/8"			11,385	11,624	-	
Liners							

PACKERS

Kind:	N/A		
Sizes:	N/A	 	
Depths Set:	N/A		

RECEIVED Office of Oil and Gas

(

APR 9 2018

WV Department of Environmental Protection Page 2 of 3 07/20/2018

WW-6B
(10/14)

		ı.
API NO. 47- <u>051</u>		·
OPERATOR WELL	NO.	Ten High 1S-16HU
Well Pad Name:	Ten Hi	gh

19) Describe proposed well work, including the drilling and plugging back

Drill through the Point Pleasant and TD Pilot Hole 150' into the Trenton. Log vertical section and run a solid cement plug back to proposed KOP. Drill curve and lateral per proposed well plan, run and cement production casing. Perform CBL from 60 deg to surface, make cleanout run, and stimulate.

20) Describe fracturing/stimulating methods in detail, including anticipated max pressure and max rate:

Well to be completed with approximately 23,312,500 lb proppant and 360,428 bbl of water. Max rate = 80 bpm; max psi = 10,000#.

- 21) Total Area to be disturbed, including roads, stockpile area, pits, etc., (acres): 16.2
- 22) Area to be disturbed for well pad only, less access road (acres): 5.92
- 23) Describe centralizer placement for each casing string:

Will run 3 centralizers on surface casing at equal distance. Intermediate will have 1 centralizer every third joint. Production casing will have one centralizer every third joint in lateral, one centralizer every joint through curve, one centralizer every third joint to surface.

24) Describe all cement additives associated with each cement type:

*See Attachment

25) Proposed borehole conditioning procedures:

Will circulate a minimum of 3 hours at TD, short trip to curve, circulate bottoms up, check for flow, POOH

RECEIVED
Office of Oil and Gas

APR 9 2018

*Note: Attach additional sheets as needed.

WV Department of Environmental Protection



30" Csg @ 120' TVD 120' MD /

20" Csg @

1,086' MD / 1,086' TVD

13 3/8" Csg @ 2,800' MD / 2,800' TVD

WELL NAME: STATE: Ten High 15-16HU West Virginia

Meade 1,310

COUNTY: GL Elev:

Marshall 1,310

TD: TH Latitude: 21,511 39.80678565 -80.68088006

TH Longitude: BH Latitude: BH Longitude: 39.785901

DISTRICT: DF Elev:

Formation	Depth IV
Deepest Fresh Water	1,026
Sewickley Coal	935'
Pittsburgh Coal	1,020
Big Lime	2,049
Berea	2,673'
Tully	5,606
Marcellus	5,713
Onondaga	6,765
Salina	7,497
Lockport	8,562
Utica	11,413'
Point Pleasant	11,589
Landing Depth	11,641
Trenton	11,728
Pilot Hole TD	11,878

			CASING SUM	MARY			
Type	Hole Size (in)	Csg Size (in)	Depth (MD)	Depth (TVD)	Weight (lb/ft)	Grade	Top of Cem
Conductor	36	30	120'	120'	BW	BW	Surface
Surface	25	20	1,086'	1,086'	106.5	J55	Surface
Intermediate 1	17 1/2	13 3/8	2,800'	2,800'	54.5	J55	Surface
Intermediate 2	12 1/4	95/8	10,612	10,450'	47	HPP110	Surface
Production	8 1/2	5 1/2	21,511'	11,804	23	HCP110	Surface

	CEMENT SUM	IMARY		DRILLING DETAILS		
	Sacks	Class	Density	Fluid Type	Centralizer Notes	
Conductor	338	A	15.6	Air	None	
Surface	1,880	A	15.6	Air	3 Centralizers at equal distance	
Intermediate 1	2,140	A	15	Air	1 Centralizer every other jt	
Intermediate 2	2,816	A	14.5	Air	1 Centralizer every other jt	
Production	4,401	А	15	Air / SOBM	1 every other joint in lateral; 1 per joint in curve; 1 every other it to sfc	

9 5/8" Csg @

10,612' MD / 10,450' TVD

KOP @ 11,254' ft MD

de 3/28/18

Pilot Hole PH TD@ 11,878

Landing Point @ 12,186' MD / 11,641' TVD

PH TVD = 150' below Trenton Top

RECEIVED Office of Oil and Gas

APR 9 2018

WV Department of Environmental Protection

00



Tug Hill Operating, LLC Casing and Cement Program

Ten High 1S-16HU

		C	asing		
	String	Grade	Bit Size	Depth (Measured)	Cement Fill Up
Conductor	30"	BW	36"	120'	CTS
Surface	20"	J55	26"	1,086	CTS
Intermediate 1	13 3/8"	J55	17 1/2"	2,300	CTS
Intermediate 2	9 5/8"	HPP110	12 1/4"	10,612"	CTS
Production	5 1/2"	HCP110	8 1/2"	21,511'	CTS

Cement

Surface: Premium NE-1 + 2% bwoc CaC12 + 46.5% Fresh Water - Surface Cement mixed at 15.6 ppg, Y=1.2

Intermediate 1: Premium NE-1 + 1% bwoc CaC12 + 46.5% Fresh Water – Intermediate Cement mixed at 15.6 ppg, Y=1.2

Intermediate 2: Premium NE-1 + 1% bwoc CaC12 + 46.5% Fresh Water – Intermediate Cement mixed at 15.6 ppg, Y=1.99

50:50 Poz: Premium NE-1 + .1% bwoc ASA-301 + 60lb/sk ASCA-1 + .35% bwoc BA-10A + .25% bwoc MPA-Production: 170, 44 lb sack + .5% bwoc R-3 + .75 gals/100sk FP-13L - Production Cement mixed at 15.2ppg, Y = 1.18

Office of Oil and Gas

APR 9 2018

WV Department of Environmental Protection

Operator's Well No. Ten High 1S-16HU

Area of Review

Sources of information to Support 35CSR8 - 5.11: 9.3 et seq.

Description of process to identify potential pathways for well communication during hydraulic fracturing activities.

Data Sources Reviewed:

- 1. IHS Well Data service: Public nationwide data service that pulls directly from State agency Oil and Gas databases
- 2. Farm Maps
- 3. Topo Maps: Recent and older (contact WVGES)
- 4. Check with DPS

Contacted Devin Ducoeur 724-705-0444, <u>dducoeur@dpslandservices.com</u> DPS GIS (12/19/2016) to have him make maps of the wellbores with his information. DPS utilizes WVGES maps for their mapping seems it as the best publicly available. See attached map he provided.

Request maps for:

1. Wellbore with IHS All Wells Layer

RECEIVED
Office of Oil and Gas

2. Map with Farm lines overlain and any well spots identified on Farm Maps

APR 9 2018

3. More recent (1970s vintage) topos and older topos

WV Department of Environmental Protection

Discussion with Phil Dinterman WVGES GIS Department (7/15/2016)

- WVGES has plotted every well spot they have access to and are aware of with that contains a
 coordinate. 30000, 70000, and 90000 series wells are available via the WVGES online map. Some
 locations aren't great due to vintage and manipulation of maps through time
- 30000 series any well drilled prior to 1929 APIs were not assigned to original wells
- 70000 series Well spots pulled from old Farm line maps that the WVGES has access to
- 90000 series Any sources that the WVGES has access that shows a well spot but has no additional supporting information. DEP does not have 90000 series on their maps.
- There can be duplication between wells in the 3 series
- Phil indicated that other Operators are providing a screenshot of the WVGES map with their planned well and using that for permits

Page 1 of 4

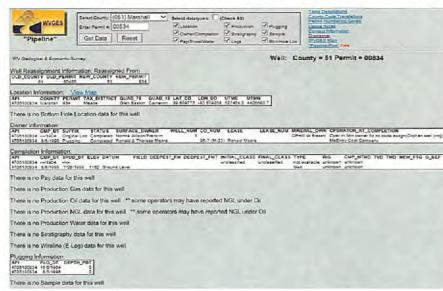
Permit well - Ten High 1S-16HU

Wells within 500' Buffer

Note: Well spots depicted on Area of Review map (page 3) are derived from State held coordinates. The spots may differ from those depicted on the Well Plat because the Plat locations represent actual field surveyed locations. Please refer to the Plat for surveyed well spots

Is this well "known or reasonably expected to

API Number	Operator Name	Total Depth	Perforated Fms	Producing zones not perforated	penetrate a depth that could be within the range of Fracture propagation"? 1000' is max limit I would assign to wells that might be within in range of fracture propagation	Comments
		6737' TVD				Permitted Marcellus well. Not yet
4705101934	Tug Hill Operating	planned	None	None	No, Permitted Marcellus well	drilled
		6737' TVD			No, Permit submitted	Permitted Marcellus well. Not yet
4705101944	Tug Hill Operating	planned	None	None	Marcellus well	drilled
		6737' TVD			No, Permit submitted	Permitted Marcellus well. Not yet
4705101945	Tug Hill Operating	planned	None	None	Marcellus well	drilled
					Unknown but unlikley, most likley an old shallow well. Well	
4705100834	McElroy Coal Co	Unknown	Unknown	Unknown	has been plugged.	Well was plugged 8/6/1998
					Unknown but unlikley, most	
CTO. LL. CO. J		Name			likley an old shallow well. Well	
4705100837	McElroy Coal Co	Unknown	Unknown	Unknown	has been plugged.	Well was plugged 9/16/1998
					Unknown but unlikley, most likley an old shallow well or	
4705100845	McElroy Coal Co	Unknown	Unknown	Unknown	Pittsburgh coal test bore	Well was plugged 9/27/1999

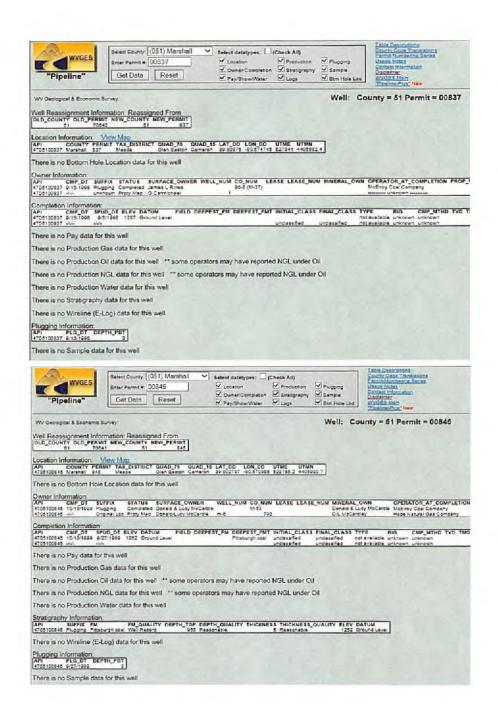


Page 2 of 4

RECEIVED Office of Oil and Gas

APR 9 2018

WV Department of Environmental Protection

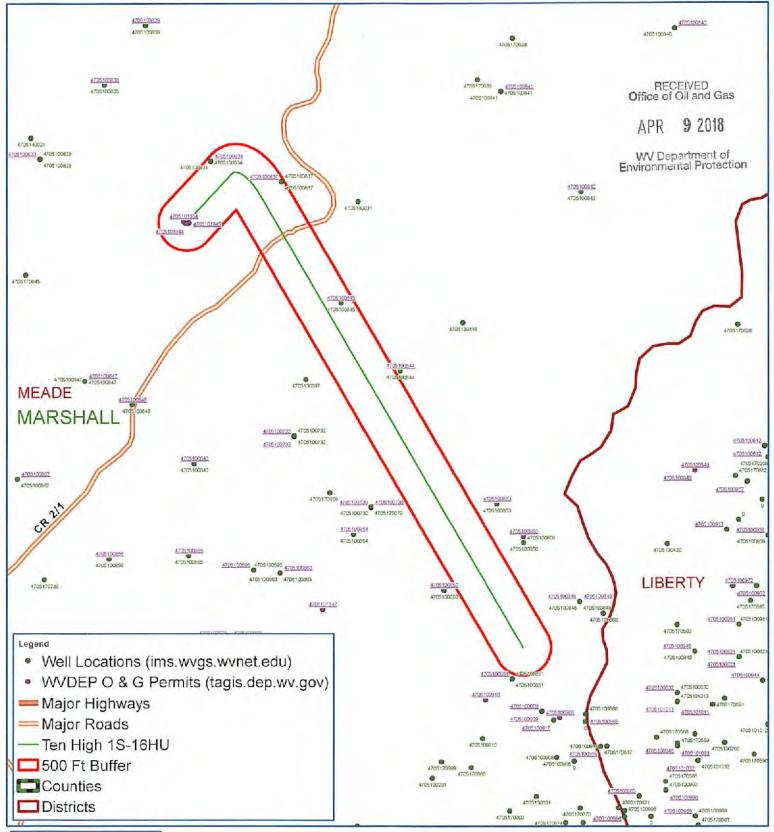


RECEIVED Office of Oil and Gas

APR 9 2018

Page 3 of 4

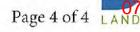
WV Department of Environmental Protection





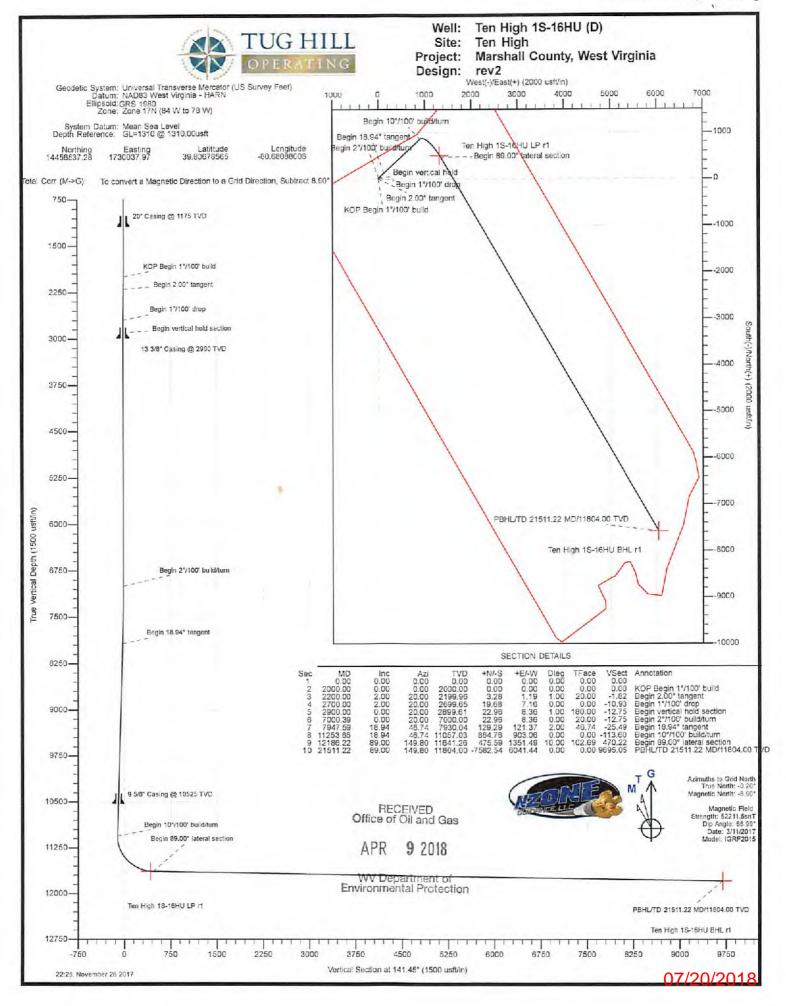
Map Created August 10, 2017 Map Current As Of, August 10, 2017 Ten High 1S-16HU Meade District Marshall County, WV













Planning Report - Geographic



Database: Company: Project:

DB_Jul2216dt_v14 Tug Hill Operating LLC Marshall County, West Virginia

Site:

Ten High Ten High 1S-16HU (D) Well: Original Hole Wellbore:

rev2 Design:

Local Co-ordinate Reference:

TVD Reference: MD Reference:

North Reference: Survey Calculation Method: Well Ten High 1S-16HU (D) GL=1310 @ 1310.00usft

GL=1310 @ 1310.00usft Grid

Minimum Curvature

Project

Marshall County, West Virginia

Map System: Geo Datum: Map Zone:

Universal Transverse Mercator (US Survey Feet)

NAD83 West Virginia - HARN

Zone 17N (84 W to 78 W)

System Datum:

Mean Sea Level

Ten High Site

Site Position: From:

Lat/Long

Northing: Easting:

14,456,545.60 usft 1,730,001.41 usft

Latitude: Longitude:

39.80680885 -80.68101011

Position Uncertainty:

0.00 usft

Slot Radius:

13-3/16 "

Grid Convergence:

0.20 °

Ten High 1S-16HU (D) Well

Well Position

+N/-S +E/-W 0.00 usft 0.00 usft

Northing: Easting:

14,456,537.28 usft 1,730,037.97 usft Latitude: Longitude:

39.80678565 -80.68088006

Position Uncertainty

0.00 usft

Wellhead Elevation:

0.00 usft

Ground Level:

1,310.00 usft

Wellbore

Original Hole

Magnetics Model Name IGRF2015

rev2

Sample Date 3/11/2017 Declination (°) -8.70 Dip Angle (°)

Field Strength (nT)

52,211.50847037

Design

Audit Notes:

Version:

Phase: Depth From (TVD)

PLAN

Tie On Depth: +E/-W

0.00

66.99

Vertical Section:

(usft) 0.00

+N/-S (usft) 0.00

(usft) 0.00

Direction (°) 141.45

Plan Survey Tool Program

Date 11/26/2017

Depth From Depth To (usft)

(usft)

Survey (Wellbore)

Tool Name

Remarks

0.00 21,511.22 rev2 (Original Hole)

MWD MWD - Standard

> RECEIVED Office of Oil and Gas

APR 9 2018

WV Department of Environmental Protection



Planning Report - Geographic



Database: Company: Project: DB_Jul2216dt_v14 Tug Hill Operating LLC Marshall County, West Virginia

Site: Ten High

Well: Wellbore: Ten High 1S-16HU (D) Original Hole

Design: rev2

Local Co-ordinate Reference:

TVD Reference: MD Reference:

North Reference: Survey Calculation Method: Well Ten High 1S-16HU (D) GL=1310 @ 1310.00usft GL=1310 @ 1310.00usft

Grid

Minimum Curvature

lan Sections			Vertical			Dogleg	Build	Turn		
Measured Depth (usft)	Inclination (°)	Azimuth (°)	Depth (usft)	+N/-S (usft)	+E/-W (usft)	Rate (°/100usft)	Rate (°/100usft)	Rate (°/100usft)	TFO (°)	Target
0.00	0.00	0.00	0.00	0.00	0.00	0.00	0.00	0.00	0.00	
2,000.00	0.00	0.00	2,000.00	0.00	0.00	0.00	0.00	0.00	0.00	
2,200.00	2.00	20.00	2,199.96	3.28	1.19	1.00	1.00	0.00	20.00	
2,700.00	2.00	20.00	2,699.65	19.68	7.16	0.00	0.00	0.00	0.00	
2,900.00	0.00	20.00	2,899.61	22.96	8.36	1.00	-1.00	0.00	180.00	
7,000.39	0.00	20.00	7,000.00	22.96	8.36	0.00	0.00	0.00	20.00	
7,947.59	18.94	46.74	7,930.04	129.29	121.37	2.00	2.00	2.82	46.74	
11,253.65	18.94	46.74	11,057.03	864.76	903.06	0.00	0.00	0.00	0.00	
12,186.22	89.00	149.80	11,641.26	475.59	1,351.49	10.00	7.51	11.05	102,69	
21,511.22	89.00	149.80	11,804.00	-7,582.54	6.041.44	0.00	0.00	0.00	0.00	Ten High 1S-16HU E

RECEIVED Office of Oil and Gas

APR 9 2018

WV Department of Environmental Protection

APR 9 2018





Planning Report - Geographic

WV Department of Environmental Protection



Database: Company: Project:

DB_Jul2216dt_v14 Tug Hill Operating LLC Marshall County, West Virginia

Ten High Site:

Ten High 1S-16HU (D) Well: Original Hole Wellbore:

Local Co-ordinate Reference:

TVD Reference: MD Reference: North Reference:

Survey Calculation Method:

Well Ten High 1S-16HU (D) GL=1310 @ 1310.00usft GL=1310 @ 1310.00usft

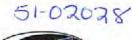
Grid Minimum Curvature

ign:	rev2	iai Fiole							
nned Survey	W 1								
Measured Depth (usft)	Inclination (°)	Azimuth	Vertical Depth (usft)	+N/-S (usft)	+E/-W (usft)	Map Northing (usft)	Map Easting (usft)	Latitude	Longitude
0.00	0.00	0.00	0.00	0.00	0.00	14,456,537.28	1,730,037.97	39,80678565	-80.6808800
100.00	0.00	0.00	100.00	0.00	0.00	14,456,537.28	1,730,037,97	39.80678565	-80,6808800
200.00	0.00	0.00	200.00	0.00	0.00	14,456,537.28	1,730,037,97	39.80678565	-80,680880
300.00	0.00	0.00	300.00	0.00	0.00	14,456,537.28	1,730,037.97	39.80678565	-80.680880
400.00	0.00	0,00	400.00	0.00	0.00	14,456,537.28	1,730,037.97	39,80678565	-80,680880
500.00	0.00	0.00	500.00	0.00	0.00	14,456,537.28	1,730,037.97	39,80678565	-80.680880
600.00	0.00	0.00	600.00	0.00	0.00	14,456,537.28	1,730,037.97	39.80678565	-80.680880
700.00	0.00	0.00	700.00	0.00	0.00	14,456,537.28	1,730,037.97	39.80678565	-80.680880
800.00	0.00	0.00	800.00	0.00	0.00	14,456,537.28	1,730,037.97	39.80678565	-80,680880
900.00	0.00	0.00	900.00	0.00	0.00	14,456,537.28	1,730,037,97	39.80678565	-80.680880
1,000.00	0.00	0.00	1,000.00	0.00	0.00	14,456,537.28	1,730,037.97	39.80678565	-80.680880
1,100.00	0.00	0.00	1,100.00	0.00	0.00	14,456,537.28	1,730,037.97	39.80678565	-80.680880
1,200.00	0.00	0.00	1,200.00	0.00	0.00	14,456,537.28	1,730,037.97	39.80678565	-80.680880
1,300.00	0.00	0.00	1,300.00	0.00	0.00	14,456,537,28	1,730,037.97	39.80678565	-80.680880
1,400.00	0.00	0.00	1,400.00	0.00	0.00	14,456,537,28	1,730,037.97	39.80678565	-80.680880
1,500.00	0.00	0.00	1,500.00	0.00	0.00	14,456,537.28	1,730,037.97	39.80678565	-80.680880
1,600.00	0.00	0.00	1,600,00	0.00	0.00	14,456,537,28	1,730,037.97	39.80678565	-80,680880
1,700.00	0.00	0.00	1,700,00	0.00	0.00	14,456,537.28	1,730,037.97	39.80678565	-80.680880
1,800.00	0.00	0.00	1,800.00	0.00	0.00	14,456,537,28	1,730,037.97	39.80678565	-80,680880
1,900.00	0.00	0.00	1,900.00	0.00	0.00	14,456,537,28	1,730,037.97	39.80678565	-80,680880
2,000.00	0.00	0.00	2,000.00	0.00	0.00	14,456,537.28	1,730,037.97	39.80678565	-80,680880
			2,000.00	0,00	0.00	17,100,007.20	11,001001101	00.000,0000	20000000
100 TO 10	jin 1°/100' bui		2,099.99	0.82	0.30	14,456,538.10	1,730,038.27	39,80678790	-80,680878
2,100.00	1.00	20.00		3.28	1.19		1,730,038.27	39,80679465	-80,680875
2,200.00		20.00	2,199.96	3.20	1.18	14,456,540.56	1,730,039.10	39.00079403	-00,00007
7 - 7 - 7	00° tangent			0.50		44.450.540.04	4 700 040 00	00 00000004	20.00007
2,300.00	2.00	20.00	2,299.90	6.56	2.39	14,456,543.84	1,730,040.36	39.80680364	-80.680871
2,400.00	2.00	20.00	2,399.84	9,84	3.58	14,456,547.12	1,730,041.55	39.80681264	-80,680867
2,500.00	2.00	20.00	2,499.78	13,12	4.77	14,456,550.40	1,730,042.74	39.80682163	-80.680862
2,600.00	2,00	20,00	2,599.72	16.40	5.97	14,456,553.68	1,730,043,94	39,80683063	-80,680858
2,700.00	2.00	20.00	2,699.65	19.68	7.16	14,456,556,96	1,730,045.13	39.80683962	-80.680854
	/100' drop								
2,800.00	1.00	20.00	2,799.62	22.14	8.06	14,456,559.42	1,730,046.03	39.80684637	-80,680851
2,900.00	0.00	20.00	2,899.61	22,96	8.36	14,456,560.24	1,730,046.32	39,80684862	-80.680850
Begin ve	rtical hold se	ction							
3,000.00	0.00	20.00	2,999.61	22.96	8.36	14,456,560.24	1,730,045.32	39.80684862	-80,680850
3,100.00	0.00	20.00	3,099.61	22.96	8.36	14,456,560.24	1,730,046.32	39.80684862	-80.680850
3,200.00	0.00	20.00	3,199.51	22,96	8.36	14,456,560.24	1,730,046.32	39.80684862	-80.680850
3,300.00	0.00	20.00	3,299.61	22.96	8.36	14,456,560.24	1,730,046.32	39.80684862	-80.680850
3,400.00	0.00	20,00	3,399.61	22,96	8.36	14,456,560.24	1,730,046.32	39,80684862	-80,680850
3,500.00	0.00	20,00	3,499.61	22.96	8.36	14,456,560.24	1,730,046.32	39.80684862	-80.680850
3,600.00	0.00	20.00	3,599.51	22.96	8.36	14,456,560.24	1,730,046,32	39,80684862	-80,680850
3,700.00	0.00	20.00	3,699.61	22.96	8.36	14,456,560.24	1,730,046.32	39.80684862	-80.680850
3,800.00	0.00	20.00	3,799.61	22.96	8.36	14,456,560.24	1,730,046.32	39.80684862	-80.680850
3,900.00	0.00	20.00	3,899.61	22.96	8.36	14,456,560.24	1,730,046.32	39.80684862	-80.680850
4,000.00	0.00	20.00	3,999.61	22.96	8,36	14,456,560.24	1,730,046.32	39,80684862	-80.680850
4,100.00	0.00	20.00	4,099.61	22.96	8.36	14,456,560.24	1,730,046.32	39,80684862	-80,68085
4,200.00	0.00	20.00	4,199.61	22.96	8.36	14,456,560.24	1,730,046.32	39,80684862	-80,68085
4,300.00	0.00	20.00	4,299.61	22.96	8.36	14,456,560.24	1,730,046.32	39.80684862	-80.68085
4,400.00	0.00	20.00	4,399.61	22.96	8.36	14,456,560.24	1,730,046.32	39.80684862	-80.68085
4,500.00	0.00	20.00	4,499.61	22.96	8.36	14,456,560.24	1,730,046.32	39.80684862	-80.68085
4,600.00	0.00	20.00	4,599.61	22.96	8.36	14.456,560.24	1,730,046.32	39.80684862	-80.680850
4,700.00	0.00	20.00	4,699.61	22.96	8.36	14,456,560.24	1,730,046.32	39.80684862	-80.680850
4,800.00	0.00	20.00	4,799.61	22,96	8.36	14.456,560.24	1,730,046.32	39.80684862	-80.680850
4,900.00	0.00	20.00	4,899.61	22.96	8.36	14,456,560.24	1,730,046.32	39.80684862	-80.680850

Office of Oil and Gas HEREINER



APR 9 2018





Planning Report - Geographic

WV Department of Environmental Protection

Database: Company: Project:

DB_Jul2216dt_v14 Tug Hill Operating LLC Marshall County, West Virginia

Ten High Site:

Ten High 1S-16HU (D) Well: Original Hole Wellbore:

Local Co-ordinate Reference: TVD Reference:

MD Reference: North Reference:

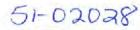
Survey Calculation Method:

Well Ten High 1S-16HU (D) GL=1310 @ 1310.00usft GL=1310 @ 1310,00usft

Grid

sign:	rev2								
anned Survey									
Measured Depth	Inclination	Azimuth	Vertical Depth	+N/-S	+E/-W	Map Northing	Map Easting		
(usft)	(°)	(°)	(usft)	(usft)	(usft)	(usft)	(usft)	Latitude	Longitude
5,000.00	0.00	20.00	4,999.61	22.96	8,36	14,456,560,24	1,730,046.32	39.80684862	-80.680850
5,100.00	0.00	20.00	5,099.61	22.96	B.36	14,456,560,24	1,730,046.32	39.80684862	-80,680850
5,200.00	0.00	20.00	5,199.61	22,96	8,36	14,456,560.24	1,730,046.32	39,80684862	-80.68085
5,300.00	0.00	20.00	5,299.61	22.96	8.36	14,456,560.24	1,730,046.32	39.80684862	-80,68085
5,400.00	0.00	20.00	5,399.61	22.96	8.36	14,456,560.24	1,730,046.32	39,80684862	-80.68085
5,500.00	0.00	20.00	5,499,61	22.96	8.36	14,456,560.24	1,730,046,32	39.80684862	-80.68085
5,600.00	0.00	20.00	5,599.61	22.96	8.36	14,456,560.24	1,730,046.32	39.80584862	-80.68085
5,700.00	0.00	20.00	5,699.61	22.96	8.36	14,456,560.24	1,730,046.32	39.80684862	-80.68085
5,800.00	0.00	20.00	5,799.61	22.96	8.36	14,456,560.24	1,730,046.32	39.80684862	-80.68085
5,900.00	0.00	20.00	5,899,61	22.96	8.36	14,456,560.24	1,730,046.32	39.80684862	-80.68085
6,000.00	0.00	20.00	5,999.61	22.96	8.36	14,456,560.24	1,730,046.32	39.80684862	-80.68085
6,100.00	0.00	20.00	6,099.61	22.96	8.36	14,456,560.24	1,730,046.32	39.80884862	-80.68085
6,200.00	0.00	20.00	6,199.61	22,96	8.36	14,456,560.24	1,730,046.32	39.80684862	-80,68085
6,300.00	0.00	20.00	6,299.61	22.96	8.36	14,456,560.24	1,730,046.32	39.80684862	-80.6808
6,400.00	0.00	20.00	6,399,61	22,95	8.36	14,456,560.24	1,730,046.32	39.80684862	-80.68085
6,500.00	0.00	20.00	6,499.61	22.96	8.36	14,456,560.24	1,730,046,32	39.80684862	-80.6808
	0.00	20.00	6,599.61	22.96	8.36	14,456,560.24	1,730,046,32	39,80684862	-80.6808
6,600.00	0.00	20.00	6,699.61	22.96	8.36	14,456,560.24	1,730,046.32	39.80684862	-80.6808
6,700.00			6,799,61	22.96	8.36	14,456,560.24	1,730,046.32	39.80684862	-80.6808
6,800.00	0.00	20.00	7.00			The state of the s		39.80684862	-80.6808
6,900.00	0.00	20,00	6,899.61	22.96	8.36	14,456,560,24	1,730,046.32		-80.6808
7,000.00	0.00	20.00	6,999.61	22.96	8,36	14,456,560.24	1,730,046.32	39.80684862	
7,000,39	0.00	20.00	7,000.00	22.96	8.36	14,456,560.24	1,730,046.32	39.80684862	-80.6808
The state of the s	/100' build/tui								
7,100.00	1,99	46.74	7,099.59	24.14	9.62	14,456,561.43	1,730,047.59	39.80685186	-80,6808-
7,200.00	3.99	46.74	7,199,45	27.72	13.42	14,456,565.01	1,730,051.39	39,80686165	-80.68083
7,300.00	5.99	46.74	7,299.07	33,68	19.76	14,456,570.97	1,730,057.72	39.80687796	-80.6808
7,400.00	7.99	46.74	7,398.32	42.02	28,62	14,456,579.31	1,730,066,59	39.80690078	-80,6807
7,500.00	9.99	46.74	7,497.09	52.73	40.00	14,456,590.02	1,730,077.97	39.80693008	-80.6807
7,600.00	11.99	46.74	7,595.25	65.80	53.89	14,456,603.08	1,730,091.86	39.80696583	-80.6806
7,700.00	13.99	45.74	7,692.68	81.21	70.26	14,455,618.49	1,730,108.23	39.80700797	-80,68063
7,800.00	15.99	46.74	7,789.27	98.93	89.10	14,456,636.22	1,730,127.07	39.80705647	-80,6805
7,900.00	17.99	46.74	7,884.90	118.96	110.39	14,456,656.24	1,730,148.36	39.80711125	-80.6804
7,947.59	18.94	46.74	7,930.04	129.29	121.37	14,458,666.57	1,730,159.34	39.80713952	-80,6804
	.94° tangent								
8,000.00	18.94	46.74	7,979.61	140.95	133.76	14,456,678.23	1,730,171.73	39.80717141	-80.6804
8,100.00	18.94	46.74	8,074.20	163.19	157.40	14,456,700.48	1,730,195.37	39,80723227	-80.6803
8,200.00	18.94	46.74	8,168.78	185.44	181.05	14,456,722.72	1,730,219.02	39.80729314	-80.6802
8,300.00	18.94	46.74	8,263.36	207.68	204.69	14,456,744.97	1,730,242.66	39.80735400	-80.6801
8,400.00	18.94	46.74	8,357.95	229.93	228.34	14,456,767.22	1,730,242.66	39.80741486	-80.6800
8,500.00	18.94	45.74	8,452.53	252.18	251.98	14,456,789.46	1,730,289.95	39.80747572	-80.6799
		46.74						39.80753658	-80.6798
8,600.00 8,700.00	18.94 18.94	46.74	8,547.11 8,641.70	274.42 296.67	275.62 299,27	14,456,811.71 14,458,833,95	1,730,313.59 1,730,337.24	39.80759744	-80.6798
			8,736,28					39.80765831	-80.6797
8,800.00	18.94	46.74	11.	318.92	322.91	14,456,856.20	1,730,360.88		
8,900.00	18.94	46.74	8,830.86	341.16	346.56	14,456,878.45	1,730,384.53	39.80771917	-80,6796
9,000.00	18.94	46.74	8,925.45	363.41	370.20	14,456,900.69	1,730,408.17	39.80778003	-80.6795
9,100.00	18,94	46.74	9,020.03	385.66	393,85	14,456,922,94	1,730,431.81	39.80784089	-80.6794
9,200.00	18.94	46.74	9,114.61	407.90	417.49	14,456,945,19	1,730,455.46	39.80790175	-80.6793
9,300.00	18,94	46.74	9,209,20	430.15	441,13	14,456,967.43	1,730,479,10	39.80796261	-80,6793
9,400.00	18,94	46.74	9,303,78	452.39	464,78	14,456,989.68	1,730,502.75	39,80802347	-80,6792
9,500.00	18.94	46.74	9,398.36	474.64	488,42	14,457,011.93	1,730,526,39	39.80808433	-80.6791
9,600.00	18.94	46.74	9,492.95	496.89	512.07	14,457,034.17	1,730,550.04	39.80814520	-80.6790
9,700.00	18.94	48.74	9,587.53	519.13	535,71	14,457,056.42	1,730,573.68	39.80820606	-80.67898
9,800.00	18.94	46.74	9,682.12	541.38	559.36	14,457,078.66	1,730,597.32	39.80826692	-80,67888
9,900.00	18.94	46.74	9,776.70	563.63	583.00	14,457,100.91	1,730,620.97	39.80832778	-80.6787

APR 9 2018





Planning Report - Geographic



Database: Company: Project: DB_Jul2216dt_v14 Tug Hill Operating LLC Marshall County, West Virginia

Site: Ten High

Well: Ten High 1S-16HU (D)
Wellbore: Original Hole

Design: rev2

Local Co-ordinate Reference:

TVD Reference: MD Reference: North Reference:

Survey Calculation Method:

Well Ten High 1S-16HU (D) GL=1310 @ 1310.00usft GL=1310 @ 1310.00usft Grid

ned Survey									
Measured Depth (usft)	Inclination (°)	Azimuth	Vertical Depth (usft)	+N/-S (usft)	+E/-W (usft)	Map Northing (usft)	Map Easting (usft)	Latitude	Longitude
10,000,00	18.94	46.74	9,871.28	585.87	606.64	14,457,123.16	1,730,644.61	39.80838864	-80.678713
10,100.00	18.94	46.74	9,965.87	608.12	630,29	14,457,145.40	1,730,668.26	39.80844950	-80.67862
10,200.00	18.94	46.74	10,060.45	630.37	653,93	14,457,167.65	1,730,691.90	39,80851036	-80.67854
10,300.00	18.94	46.74	10,155.03	652,61	677.58	14,457,189.90	1,730,715.55	39.80857122	-80,67845
10,400.00	18.94	46.74	10,249.62	674.86	701.22	14,457,212.14	1,730,739.19	39.80863208	-80.67837
10,500.00	18.94	46,74	10,344.20	697.10	724.87	14,457,234.39	1,730,762,83	39.80869294	-80.67829
10,600.00	18.94	46.74	10,438.78	719.35	748.51	14,457,256.64	1,730,786.48	39.80875380	-80.67820
10,700.00	18.94	46.74	10,533.37	741.60	772.15	14,457,278.88	1,730,810.12	39.80881466	-80.67812
10,800.00	18.94	45.74	10,627.95	763.84	795.80	14,457,301.13	1,730,833.77	39.80887552	-80,67803
10,900.00	18.94	46.74	10,722.53	786.09	819.44	14,457,323.37	1,730,857.41	39.80893638	-80.67795
11,000.00	18.94	46.74	10,817.12	808.34	843.09	14,457,345.62	1,730,881.06	39.80899724	-80.67786
11,100.00	18.94	46.74	10,911.70	830.58	866.73	14,457,367.87	1,730,904.70	39.80905810	-80.67778
11,200.00	18.94	46.74	11,006.29	852.83	890.38	14,457,390.11	1,730,928.34	39.80911896	-80.67769
11,253.65	18.94	46.74	11,057.03	864.76	903.06	14,457,402.05	1,730,941.03	39.80915162	-80.67765
	0°/100' build/tı		11,007.00	004.70	555,05	14,457,452.05	1,700,041.00	00.00010102	
The second second second	18.47	61.15	11,100,95	873.47	914.98	14,457,410.75	1,730,952.95	39.80917539	-80.67761
11,300.00			11,100.93	881.11	946.90	14,457,418.40	1,730,984.87	39.80919608	-80.67749
11,400.00	21.07	90.04			986.50		1,731,024.47	39.80917456	-80,67735
11,500.00	27.19	109.60	11,286.64	873.42		14,457,410.70		39.80911147	-80.67719
11,600.00	35.04	121.70	11,372.27	850.61	1,032.57	14,457,387.90	1,731,070.54 1,731,121.68	39.80900873	-80.67701
11,700.00	43.68	129.67	11,449.56	813.39	1,083.71	14,457,350.67	201 CO. 10 CO. 1	**************************************	-80.67681
11,800.00	52.73	135.41	11,516.17	762,87	1,138.36	14,457,300.16	1,731,176.33	39,80886947	-80.67661
11,900.00	61.99	139.90	11,570.06	700.61	1,194.87	14,457,237.90	1,731,232.83	39.80869792	-80.67641
12,000.00	71.37	143.67	11,609.61	628,49	1,251.51	14,457,165.77	1,731,289.48	39,80849929	
12,100.00	80.83	147,04	11,633,62	548.70	1,306.57	14,457,085.98	1,731,344.54	39.80827961	-80.67622
12,186.22	89.00	149.80	11,641.26	475.59	1,351.49	14,457,012.88	1,731,389,46	39,80807841	-80,67606
	0.00° lateral se							22.222.222	Se second
12,200.00	89.00	149.80	11,641.50	463,69	1,358.42	14,457,000.97	1,731,396.39	39.80804564	-80.67603
12,300.00	89.00	149.80	11,643.24	377,27	1,408.72	14,456,914.56	1,731,446.68	39.80780783	-80,67585
12,400.00	89.00	149.80	11,644.99	290,86	1,459.01	14,456,828.14	1,731,496.98	39.80757001	-80,67568
12,500.00	89.00	149.80	11,645.73	204.44	1,509.30	14,456,741.73	1,731,547.27	39.80733220	-80,67550
12,600.00	89.00	149.80	11,648.48	118.03	1,559.60	14,456,655,31	1,731,597.57	39.80709438	-80,67532
12,700.00	89.00	149.80	11,650.22	31.61	1,609.89	14,456,568.90	1,731,647.86	39.80685657	-80.67514
12,800.00	89.00	149.80	11,651.97	-54.80	1,660.19	14,456,482.49	1,731,698.16	39,80661875	-80.67496
12,900.00	89.00	149.80	11,653.71	-141.21	1,710,48	14,456,396,07	1,731,748.45	39.80638094	-80.67479
13,000.00	89.00	149.80	11,655.46	-227.63	1,760.78	14,456,309.66	1,731,798.74	39.80614312	-80.6746
13,100.00	89.00	149.80	11,657.20	-314.04	1,811.07	14,456,223.24	1,731,849.04	39.80590530	-80.67443
13,200.00	89.00	149.80	11,658.95	-400.46	1,861.37	14,456,136.83	1,731,899.33	39.80566749	-80.6742
13,300.00	89.00	149.80	11,660.69	-486.87	1,911.66	14,456,050.41	1,731,949.63	39.80542967	-80.67407
13,400.00	89,00	149.80	11,662.44	-573.29	1,961.95	14,455,964.00	1,731,999.92	39.80519185	-80.67390
13,500.00	89.00	149.80	11,664.19	-659.70	2,012.25	14,455,877.58	1,732,050.22	39.80495403	-80.67372
13,600.00	89.00	149.80	11,665.93	-746.11	2,062.54	14,455,791.17	1,732,100.51	39.80471621	-80.67354
13,700.00	89.00	149.80	11,667.68	-832.53	2,112.84	14,455,704.76	1,732,150,81	39.80447840	-80.67336
13,800,00	89.00	149.80	11,669.42	-918.94	2,163.13	14,455,618.34	1,732,201.10	39,80424058	-80.67318
13,900.00	89,00	149.80	11,671.17	-1,005.36	2,213.43	14,455,531.93	1,732,251,39	39,80400276	-80,6730
14,000.00	89.00	149.80	11,672.91	-1,091.77	2,263.72	14,455,445.51	1,732,301.69	39.80376494	-80,67283
14,100.00	89.00	149.80	11,674,66	-1,178.19	2,314.01	14,455,359,10	1,732,351.98	39,80352712	-80,67265
14,200.00		149.80	11,676.40	-1,264.60	2,364.31	14,455,272.68	1,732,402.28	39.80328930	-80,67247
14,300.00	89.00	149.80	11,678.15	-1,351.01	2,414.60	14,455,186.27	1,732,452,57	39,80305148	-80,67229
14,400.00		149.80	11,679.89	-1,437.43	2,464.90	14,455,099.86	1,732,502.87	39,80281366	-80,67212
14,500.00		149.80	11,681.64	-1,523.84	2,515.19	14,455,013.44	1,732,553,16	39.80257584	-80.6719
14,600.00	89.00	149.80	11,683.38	-1,610.26	2,565.49	14,454,927.03	1,732,603.45	39.80233802	-80.67176
14,700.00		149.80	11,685,13	-1,696.67	2,615.78	14,454,840.61	1,732,653.75	39,80210019	-80.67158
14,800.00		149.80	11,686,87	-1,783.09	2,666.07	14,454,754.20	1,732,704.04	39.80186237	-80.6714
14,900.00		149.80	11,688.62	-1,869.50	2,716.37	14,454,667.78	1,732,754.34	39.80162455	-80.67123













Database: Company: Project:

DB_Jul2216dt_v14
Tug Hill Operating LLC Marshall County, West Virginia

Ten High Site:

Ten High 1S-16HU (D) Well: Original Hole

Wellbore:

Local Co-ordinate Reference:

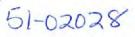
TVD Reference: MD Reference: North Reference:

Survey Calculation Method:

Well Ten High 1S-16HU (D) GL=1310 @ 1310.00usft GL=1310 @ 1310.00usft

Grid

esign:	rev2	iai riole							
lanned Survey	7								
Measured Depth (usft)	Inclination (°)	Azimuth	Vertical Depth (usft)	+N/-S (usft)	+E/-W (usft)	Map Northing (usft)	Map Easting (usft)	Latitude	Longitude
15,000.00	89.00	149,80	11,690.36	-1,955.91	2,766.66	14,454,581.37	1,732,804.63	39,80138673	-80.6710543
15,100.00	89.00	149.80	11,692,11	-2.042.33	2,816.96	14,454,494.96	1,732,854.93	39,80114891	-80.6708764
15,200.00	89.00	149.80	11,693.85	-2,128.74	2,867.25	14,454,408.54	1,732,905.22	39.80091108	-80,6706985
15,300.00	89.00	149.80	11,695.60	-2,215,16	2,917.55	14,454,322.13	1,732,955,51	39.80067326	-80.6705203
15,400,00	89.00	149.80	11,697.34	-2,301,57	2,967.84	14,454,235.71	1,733,005.81	39.80043544	-80,670342
15,500.00	89.00	149.80	11,699.09	-2,387.99	3,018.13	14,454,149.30	1,733,056.10	39.80019761	-80,670164
15,600.00	89.00	149.80	11,700.84	-2,474.40	3,068.43	14,454,062.88	1,733,106.40	39.79995979	-80.669986
15,700.00	89.00	149.80	11,702.58	-2,560.81	3,118.72	14,453,976,47	1,733,156.69	39.79972197	-80.669808
15,800.00	89.00	149.80	11,704.33	-2,647.23	3,169.02	14,453,890.06	1,733,206.99	39.79948414	-80,669630
15,900.00	89.00	149.80	11,706.07	-2,733.64	3,219.31	14,453,803.64	1,733,257.28	39,79924632	-80.669452
16,000.00	89.00	149.80	11,707.82	-2,820.06	3,269,61	14,453,717.23	1,733,307.57	39.79900849	-80.669275
16,100.00	89.00	149,80	11,709.56	-2,906,47	3,319.90	14,453,630.81	1,733,357.87	39.79877067	-80.669097
16,200.00	89.00	149.80	11,711.31	-2,992.89	3,370.20	14,453,544.40	1,733,408.16	39.79853284	-80.668919
16,300.00	89.00	149.80	11,713.05	-3,079.30	3,420.49	14,453,457.98	1,733,458.46	39.79829502	-80.668741
16,400.00	89.00	149.80	11,714.80	-3,165.71	3,470.78	14,453,371.57	1,733,508,75	39,79805719	-80,668563
16,500.00	89.00	149.80	11,716.54	-3,252.13	3,521.08	14,453,285.16	1,733,559.05	39.79781936	-80,668385
16,600.00	89.00	149.80	11,718.29	-3,338.54	3,571.37	14,453,198.74	1,733,609,34	39.79758154	-80,668207
16,700.00	89.00	149.80	11,720.03	-3,424.96	3,621,67	14,453,112.33	1,733,659.64	39.79734371	-80,668029
16,800.00	89.00	149.80	11,721.78	-3,511.37	3,671.96	14,453,025.91	1,733,709.93	39.79710588	-80,667851
16,900.00	89,00	149.80	11,723,52	-3,597.79	3,722,26	14,452,939.50	1,733,760,22	39.79686806	-80.667673
17,000.00	89.00	149.80	11,725.27	-3,684.20	3,772.55	14,452,853.08	1,733,810.52	39.79663023	-80.667495
17,100.00	89.00	149.80	11,727.01	-3,770.62	3,822,84	14,452,766.67	1,733,860.81	39.79639240	-80.667317
17,200.00	89.00	149.80	11,728.76	-3,857.03	3,873.14	14,452,680.26	1,733,911.11	39.79615457	-80.667140
17,300.00	89.00	149.80	11,730.50	-3,943.44	3,923.43	14,452,593.84	1,733,961.40	39.79591674	-80,666962
17,400.00	89.00	149.80	11,732.25	-4,029.86	3,973.73	14,452,507.43	1,734,011.70	39.79567891	-80.666784
17,500.00	89.00	149.80	11,733.99	-4,116.27	4,024.02	14,452,421.01	1,734,061.99	39,79544109	-80.666606
17,600.00	89.00	149.80	11,735.74	-4,202.69	4,074.32	14,452,334.60	1,734,112.28	39.79520326	-80.666428
17,700.00	89.00	149.80	11,737.49	-4,289.10	4,124.61	14,452,248.18	1,734,162.58	39,79496543	-80.666250
17,800.00	89.00	149.80	11,739.23	-4,375.52	4,174.90	14,452,161.77	1,734,212.87	39.79472760	-80.666072
17,900.00	89.00	149.80	11,740.98	-4,461.93	4,225.20	14,452,075.35	1,734,263.17	39,79448977	-80.665894
18,000.00	89.00	149.80	11,742.72	-4,548.34	4,275.49	14,451,988.94	1,734,313.46	39,79425194	-80.665716
18,100.00	89.00	149.80	11,744.47	-4,634.76	4,325.79	14,451,902.53	1,734,363.76	39.79401411	-80,665538
18,200.00	89.00	149.80	11,746.21	-4,721.17	4,376.08	14,451,816.11	1,734,414.05	39,79377627	-80,665360
18,300.00	89.00	149.80	11,747.96	-4,807.59	4,426.38	14,451,729.70	1,734,464.34	39.79353844	-80,665183
18,400.00	89.00	149.80	11,749.70	-4,894.00	4,476.67	14,451,643.28	1,734,514.64	39,79330061	-80,665005
18,500.00	89.00	149.80	11,751.45	4,980.42	4,526.96	14,451,556,87	1,734,564.83	39.79306278	-80,664827
18,600.00	89.00	149.80	11,753.19	-5,066,83	4,577.26	14,451,470.45	1,734,615.23	39.79282495	-80,664649
18,700.00	89.00	149.80	11,754.94	-5,153,24	4,627.55	14,451,384.04	1,734,665.52	39.79258711	-80.664471
18,800.00	89.00	149.80	11,756.68	-5,239.66	4,677.85	14,451,297.63	1,734,715.82	39.79234928	-80.664293
18,900.00	89.00	149.80	11,758.43	-5,326.07	4,728.14	14,451,211.21	1,734,766.11	39.79211145	-80.664115
19,000.00	89.00	149.80	11,760.17	-5,412.49	4,778.44	14,451,124,80	1,734,816.40	39.79187362	-80.663937
19,100.00	89.00	149.80	11,761.92	-5,498.90	4,828.73	14,451,038.38	1,734,866,70	39.79163578	-80.663759
19,200.00	89.00	149.80	11,763.66	-5,585.32	4,879.03	14,450,951.97	1,734,916.99	39.79139795	-80.663582
19,300.00	89.00	149.80	11,765.41	-5,671.73	4,929.32	14,450,865.55	1,734,967.29	39.79116011	-80.663404
19,400.00	89.00	149.80	11,767.15	-5,758.14	4,979.61	14,450,779.14	1,735,017.58	39.79092228	-80.663226
19,500.00	89.00	149.80	11,768.90	-5,844.56	5,029.91	14,450,692,73	1,735,067,88	39.79068445	-80,663046
19,600.00	89.00	149.80	11,770.64	-5,930,97	5,080.20	14,450,606.31	1,735,118.17	39,79044661	-80,662870
19,700.00	89.00	149.80	11,772.39	-6,017.39	5,130.50	14,450,519.90	1,735,168.47	39.79020878	-80,662692
19,800,00	89.00	149.80	11,774.14	-6,103.80	5,180.79	14,450,433,48	1,735,218.76	39,78997094	-80,662514
19,900.00	89.00	149.80	11,775.88	-6,190.22	5,231.09	14,450,347.07	1,735,269.05	39.78973310	-80.662336
20,000.00	89.00	149.80	11,777.63	-6,276.63	5,281.38	14,450,260.65	1,735,319.35	39,78949527	-80,662158
20,100.00	89.00	149.80	11,779.37	-6,363.04	5,331.67	14,450,174.24	1,735,369.64	39.78925743	-80,66198
20,200,00	89.00	149.80	11,781.12	-6,449.46	5,381.97	14,450,087.83	1,735,419.94	39,78901960	-80.661803
20,300.00	89.00	149.80	11,782.86	-6,535.87	5,432.26	14,450,001.41	1,735,470.23	39.78878176	-80.661625
20,400.00	89.00	149.80	11,784.61	-6,622.29	5,482.56	14,449,915.00	1,735,520.53	39.78854392	-80.661447





Planning Report - Geographic



Database: Company: Project: DB_Jul2216dt_v14 Tug Hill Operating LLC Marshall County, West Virginia

Site: Ten High

Well: Ten High 1S-16HU (D)
Wellbore: Original Hole

Wellbore: Origi Design: rev2 Local Co-ordinate Reference:

TVD Reference: MD Reference:

North Reference: Survey Calculation Method: Well Ten High 1S-16HU (D) GL=1310 @ 1310.00usft GL=1310 @ 1310.00usft

Grid

Measured Depth (usft)	Inclination (°)	Azimuth	Vertical Depth (usft)	+N/-S (usft)	+E/-W (usft)	Map Northing (usft)	Map Easting (usft)	Latitude	Longitude
20,500,00	89.00	149.80	11,786.35	-6,708.70	5,532.85	14,449,828.58	1,735,570.82	39,78830608	-80.66126961
20,600.00	89.00	149.80	11,788.10	-6,795.12	5,583.15	14,449,742.17	1,735,621.11	39.78806825	-80,66109174
20,700,00	89.00	149.80	11,789.84	-6,881.53	5,633.44	14,449,655.75	1,735,671.41	39.78783041	-80,6609138
20,800.00	89.00	149.80	11,791.59	-6,967.94	5,683.73	14,449,569.34	1,735,721.70	39,78759257	-80.6607360
20,900.00	89.00	149.80	11,793.33	-7,054.36	5,734.03	14,449,482.93	1,735,772.00	39.78735473	-80,6605581
21,000.00	89.00	149.80	11,795.08	-7,140.77	5,784.32	14,449,396.51	1,735,822,29	39.78711689	-80,6603802
21,100.00	89.00	149.80	11,796.82	-7,227.19	5,834.62	14,449,310.10	1,735,872.59	39.78687905	-80.6602024
21,200.00	89.00	149.80	11,798.57	-7,313.60	5,884.91	14,449,223.68	1,735,922.88	39.78664121	-80.6600245
21,300.00	89.00	149.80	11,800.31	-7,400.02	5,935.21	14,449,137.27	1,735,973.17	39.78640338	-80.6598466
21,400.00	89.00	149.80	11,802.06	-7,486.43	5,985.50	14,449,050.85	1,736,023.47	39.78616554	-80.6596688
21,500.00	89.00	149.80	11,803.80	-7,572.85	6,035.79	14,448,964.44	1,736,073.76	39.78592770	-80.6594909
21,511.22	89.00	149.80	11,804.00	-7,582.54	6,041.44	14,448,954.74	1,736,079.41	39.78590100	-80.6594710

Design Targets									
Target Name - hit/miss target - Shape	Dip Angle	Dip Dir.	TVD (usft)	+N/-S (usft)	+E/-W (usft)	Northing (usft)	Easting (usft)	Latitude	Longitude
Ten High 1S-16HU LP r1 - plan misses target - Point				506.27 D (11638.85 T	1,316.46 VD, 513.67 N	14,457,043.55 , 1326.70 E)	1,731,354.43	39.80816300	-80,67618600
Ten High 1S-16HU BHL - plan hits target cen - Point	0.00 ter	0.01	11,804.00	-7,582.54	6,041.44	14,448,954.74	1,736,079.41	39.78590100	-80.65947100

asing Points	Measured Depth (usft)	Vertical Depth (usft)	Name	Casing Diameter (")	Hole Diameter (")
	1,175.00	1,175.00	20" Casing @ 1175 TVD	20	24
	2,980.39	2,980.00	13 3/8" Casing @ 2980 TVD	13-3/8	17-1/2
	10,691.15	10,525.00	9 5/8" Casing @ 10525 TVD	9-5/8	12-1/4

lan Annotations	Moderal	Local Coor	Marke		
Measured Depth (usft)	Vertical Depth (usft)	+N/-S (usft)	+E/-W (usft)	Comment	
2,000.0	0 2,000,00	0.00	0.00	KOP Begin 1°/100' build	
2,200.0	0 2,199,96	3.28	1.19	Begin 2.00° tangent	RECEIVED
2,700.0	0 2,699,65	19.68	7.16	Begin 1°/100' drop	Office of Oil and Ga
2,900.0	0 2,899.61	22.96	8.36	Begin vertical hold section	
7,000.3	9 7.000.00	22.96	8.36	Begin 2°/100' build/turn	ADD 0.2040
7,947.5		129.29	121.37	Begin 18.94° tangent	APR 9 2018
11,253.6		864.76	903.06	Begin 10°/100' build/turn	
12,186.2		475.59	1,351.49	Begin 89.00° lateral section	WV Department of
21.511.2		-7.582.54	6.041.44	PBHL/TD 21511.22 MD/11804.00 TVD	Environmental Protect

API Number 47 - 051

7705102028 Operator's Well No. Ten High 1N-16HU

RECEIVED Office of Oil and Gas

APR 9 2018

STATE OF WEST VIRGINIA DEPARTMENT OF ENVIRONMENTAL PROTECTION OFFICE OF OIL AND GAS

FLUIDS/ CUTTINGS DISPOSAL & RECLAMATION PLAN

	WV Department of Environmental Protection
_	

Operator Name Tug Hill Operating, LLC	OP Code 494510851	Environmental Prote
Watershed (HUC 10) Fish Creek	Quadrangle Glen Easton 7.5'	
Do you anticipate using more than 5,000 bbls of water	to complete the proposed well work? Yes No	
Will a pit be used? Yes No V		
If so, please describe anticipated pit waste:	AST Tanks with proper containment will be used for staging fresh water for frac and fli	ow back water
Will a synthetic liner be used in the pit? Yes		
Proposed Disposal Method For Treated Pit Wa	astes:	
Land Application		
	C Permit Number UIC 2459, UIC 965, UIC 359, UIC 2D0732540, UIC	2D0732523)
Reuse (at API Number	orm WW-9 for disposal location))
Other (Explain_	orm ww-9 for disposal focation)	
Will closed loop system be used? If so, describe: Yes	s - For Vertical and Horizontal Drilling	
	horizontal)? Air, freshwater, oil based, etc. Air for vertical / O	il for Horizontal
-If oil based, what type? Synthetic, petroleum	n, etc. Synthetic Oil Base	
Additives to be used in drilling medium? Barite for weigh	ight	
Drill cuttings disposal method? Leave in pit, landfill, r	removed offsite, etc. All drill cuttings to be disposed of in a Landfi	II .
-If left in pit and plan to solidify what medium		
-Landfill or offsite name/permit number? Weize	tel County Sanitary Landfii (SWF-10217 WV0109185) and Westmoreland Sanitary Landfill, LLC (SAN14057	PA DEP EC#1386425)
	Oil and Gas of any load of drill cuttings or associated waste provided within 24 hours of rejection and the permittee shall	
on August 1, 2005, by the Office of Oil and Gas of the provisions of the permit are enforceable by law. Viol law or regulation can lead to enforcement action. I certify under penalty of law that I have perapplication form and all attachments thereto and the	5	or other applicable submitted on this ly responsible for
2184	a heart and	
Subscribed and sworn before me this 3 Pt d	day of August, 2014	
Jenni gu Jupi	Notary Pu EOMMONWEA	LTH OF PENNSYLVANI
My commission expires March 12, 2	Jennifer Cecil Twp	Lupi, Notary Public
	MEMBER, PENNSYLV	on Explos M200/2, 20188

Lime 3 Tons/acre or to competitive Tons/acre or to competi	rect to pH 6.5	
Fertilizer amount 500		
0.5	lbs/acre	
Mulch 2.5	Tons/acre	
	Seed Mixtures	
Temporary	Perma	nent
Seed Type lbs/acre	Seed Type	lbs/acre
Annual Ryegrass 40	Orchard Grass	12
Spring Oats 96	Ladino	3
	White Clover	2
Photocopied section of involved 7.5' topographic sheet	et.	
Plan Approved by: Jun Tulols	~	
Comments:		

PROPOSED TEN HIGH 1S - 15HU

RECEIVED Office of Oil and Gas

APR 9 2018

W Department of Entiron Principles of Section 1999 (2) Bowman (2)

NOTE: CLOSEST WATER PURVEYOR GRANDVIEW - DOOLIN PUBLIC SERVICE DISTRICT PROCTOR, WV

LAT: 39.7137712 LON: -80.8258327 LOCATED: S 51°03'40" W AT 52,970' FROM TEN HIGH 1S -15HU SURFACE LOCATION



	TOPO SI	ECTION:	TUG HILL OPERATING, LLC						
	GLEN EAS	STON 7.5'							
	COUNTY	DISTRICT	380 SOUTHPOINTE BLVD						
	MARSHALL	MEADE	SUITE 200 CANONSBURG, PA 15317						
34	DRAWN BY	JOB NO.	DATE	SCALE					
344	K.G.M.	8655	08-14-17	1" - 2000'					

(21)



WW-6A1 (5/13)

Operator's Well No.	Ten High 1S-16HU

INFORMATION SUPPLIED UNDER WEST VIRGINIA CODE Chapter 22, Article 6A, Section 5(a)(5) IN LIEU OF FILING LEASE(S) AND OTHER CONTINUING CONTRACT(S)

Under the oath required to make the verification on page 1 of this Notice and Application, I depose and say that I am the person who signed the Notice and Application for the Applicant, and that –

- (1) the tract of land is the same tract described in this Application, partly or wholly depicted in the accompanying plat, and described in the Construction and Reclamation Plan;
- (2) the parties and recordation data (if recorded) for lease(s) or other continuing contract(s) by which the Applicant claims the right to extract, produce or market the oil or gas are as follows:

Lease Name or Number

Grantor, Lessor, etc.

Grantee, Lessee, etc.

Royalty

Book/Page

*See attached pages

Office of Oil and Gas

APR 9 2018

WV Department of Environmental Protection

Acknowledgement of Possible Permitting/Approval In Addition to the Office of Oil and Gas

The permit applicant for the proposed well work addressed in this application hereby acknowledges the possibility of the need for permits and/or approvals from local, state, or federal entities in addition to the DEP, Office of Oil and Gas, including but not limited to the following:

- WV Division of Water and Waste Management
- WV Division of Natural Resources WV Division of Highways
- U.S. Army Corps of Engineers
- U.S. Fish and Wildlife Service
- County Floodplain Coordinator

The applicant further acknowledges that any Office of Oil and Gas permit in no way overrides, replaces, or nullifies the need for other permits/approvals that may be necessary and further affirms that all needed permits/approvals should be acquired from the appropriate authority before the affected activity is initiated.

Well Operator: Tug Hill Operating, LLC

By: Amy L. Miller Wy Stulle

Its: Permitting Specialist - Appalachia Region

Page 1 of ____



8/2/28/18

Well Site Safety Plan Tug Hill Operating, LLC

Well Name: Ten High 1S-16HU

Pad Location: Ten High

Marshall County, West Virginia

UTM (meters), NAD83, Zone 17: NORTHING -4,406,361.38 EASTING -527,316.63

March 2018

7	WW-6A1	Supplement
~	~~	

WW-6A1 Supplemen	it											Operat	or's Well No. Ten High 1S-16HU
\mathcal{A}													
Lease Name or No.	Tag Parcel	Grantor, Lessor, etc.			_	Grantee, Lessee, etc.	Royalty	Deed Boo	k & Page	Assignment	Assignment	Assignment	Assignment
10*15662	A 9-7-24	LARRY LEE CONKLE	σ		ment of Protection	CHEVRON USA INC	1/8+	863	354	N/A	N/A	N/A	Chevron to Tug Hill: 36/148
O 10*15663	A 9-7-24	ROY A CONKLE SR	Q	<u>∞</u>	<u> </u> မ	CHEVRON USA INC	1/8+	863	311	N/A	N/A	N/A	Chevron to Tug Hill: 36/148
10*15664	A 9-7-24	THERESA ANNE HUGHES	SECEIVED of Oil and (2018	g z	CHEVRON USA INC	1/8+	863	343	N/A	N/A	N/A	Chevron to Tug Hill: 36/148
10*15666	A 9-7-24	BRENDA J WHETZEL	ᄪᄪ		ĔŒ	CHEVRON USA INC	1/8+	863	635	N/A	N/A	N/A	Chevron to Tug Hill: 36/148
€ 10*16049	A 9-7-24	DANNY SHAWN KERNS AND AMY LYNN KERNS	≣≍	ဓာ	WV Departn wironmental I	TH EXPLORATION LLC	1/8+	905	518	N/A	N/A	N/A	N/A
10*16138	A 9-7-24	LARRY W KUHN AND VICKIE B KUHN, HUSBAND AND WIFE	<u></u>		e ĝ	TH EXPLORATION LLC	1/8+	905	522	N/A	N/A	N/A	N/A
10*16139	A 9-7-24	HUBERT DEAN KUHN AND ANDREA KUHN	黑 o	P.	ڲٚڡٞ	TH EXPLORATION LLC	1/8+	905	524	N/A	N/A	N/A	N/A
10*16140	A 9-7-24	ANDY PAUL & JACKIE KUHN	ؽۣ	AP	≥્રંટ	TH EXPLORATION LLC	1/8+ 1/8+	905 905	526 528	N/A	N/A N/A	N/A	N/A
10*16141	A 9-7-24	HOWARD L KUHN AND MARY L KUHN	Offic	~	>:₹	TH EXPLORATION LLC TH EXPLORATION LLC	1/8+	919	237	N/A N/A	N/A N/A	N/A N/A	N/A N/A
10*16820	A 9-7-24	ROBERTA ANN AND DAVID S GIBB	•		핃	TH EXPLORATION LLC	1/8+	927	268	N/A	N/A	N/A	N/A N/A
10*17365	A 9-7-24 A 9-7-24	MYSTI JOANNE GOODMAN KELLY JUNE GOODMAN				TH EXPLORATION LLC	1/8+	927	470	N/A	N/A	N/A	N/A N/A
10*17370 10*18256	A 9-7-24 A 9-7-24	JEFFREY STEPHEN GOODMAN				TH EXPLORATION LLC	1/8+	929	1	N/A	N/A	N/A	N/A
10*47051.295.10	A 9-7-24 A 9-7-24	DEENA J PALOMO				TH EXPLORATION LLC	1/8+	905	470	N/A	N/A	N/A	N/A
10*47051.295.11	A 9-7-24	REGINA D FIGUEROA AND DAVID FIGUEROA				TH EXPLORATION LLC	1/8+	905	435	N/A	N/A	N/A	N/A
10*47051.295.12	A 9-7-24	EARL D WELLMAN				TH EXPLORATION LLC	1/8+	905	432	N/A	N/A	N/A	N/A
10*47051.295.12	A 9-7-24	THE DOLLYE F WOOD REVOCABLE TRUST BY NICHOLAS CHARLES WO	OD AS TRI	USTEE		TH EXPLORATION LLC	1/8+	904	641	N/A	N/A	N/A	N/A
10*47051.295.3	A 9-7-24	HAZEL ARIZONA MOORE REYNOLDS				TH EXPLORATION LLC	1/8+	904	632	N/A	N/A	N/A	N/A
10*47051.295.4	A 9-7-24	LLOYD D MOORE				TH EXPLORATION LLC	1/8+	904	459	N/A	N/A	N/A	N/A
10*47051.295.5	A 9-7-24	DALE R MOORE				TH EXPLORATION LLC	1/8+	904	635	N/A	N/A	N/A	N/A
10*47051.295.6	A 9-7-24	MARY I BURKHART				TH EXPLORATION LLC	1/8+	904	638	N/A	N/A	N/A	N/A
10*47051.295.7	A 9-7-24	JEANNE V MELCHIORI				TH EXPLORATION LLC	1/8+	904	462	N/A	N/A	N/A	N/A
10*47051.295.9	A 9-7-24	JAMES E HIMELRICK JR AND KAREN HIMELRICK				TH EXPLORATION LLC	1/8+	904	465	N/A	N/A	N/A	N/A
10*15501	В 9-7-12.	I RONALD AND EDNA MOORE				TRIENERGY INC	1/8+	661	449	TriEnergy to AB Resources: 20/252	AB Resources to Chief et al: 24/319	Chief et al to Chevron: 25/1	Chevron to Tug Hill: 36/148
10*19117	C 9-7-11	MARK H FOX				TH EXPLORATION LLC	1/8/+	864	163	N/A	N/A	Tug Hill to Chevron: 36/168	Chevron to Tug Hill: 40/127
10*19565	D 9-7-11.	1 WV DEPARTMENT OF TRANSPORTATION DIVISION OF HIGHWAYS				TH EXPLORATION LLC	1/8+	947	566	N/A	N/A	N/A	N/A
10*19183	E 9-7-28.	L EVELYN M WILLIAMS				TRIENERGY HOLDINGS LLC	1/8+	720	180	N/A	TRIENERGY TO NPAR: 24/430	NPAR TO Chevron: 756/332	Chevron to Tug Hill: 40/127
10*19135	F 9-7-29	CAROL J ANDERSON ET AL				CHEVRON USA INC	1/8+	772	228	N/A	N/A	N/A	Chevron to Tug Hill: 40/127
10*15481	G 9-7-25.	2 DEAN P RIGBY AND SUSAN RIGBY				TH EXPLORATION LLC	1/8+	908	197	N/A	N/A	N/A	N/A
10*15482	G 9-7-25.	2 SUSAN NELSON				TH EXPLORATION LLC	1/8+	908	203	N/A	N/A	N/A	N/A
10*15686		2 JOHN OMER BOLTZ				TH EXPLORATION LLC	1/8+	908	160	N/A	N/A	N/A	N/A
10*15750		2 SANDRA K TRULL				TH EXPLORATION LLC	1/8+	908	229	N/A	N/A	N/A	N/A
10*16058		2 MATTIE RUTH JACKSON PRESCOTT				TH EXPLORATION LLC	1/8+	908	231	N/A	N/A	N/A	N/A
10*16118		2 RUBY RIDDLE JACKSON				TH EXPLORATION LLC	1/8+	908	233	N/A	N/A	N/A	N/A
10*16297		2 ROBERT A LEADBETTER AND M REBECCA LEADBETTER				TH EXPLORATION LLC	1/8+	908	235	N/A	N/A	N/A	N/A
10*16298		2 GEOFFREY A SHIEFER AND STEPHANIE L SCHIEFER				TH EXPLORATION LLC	1/8+	908	238	N/A	N/A	N/A	N/A
10*16383		2 ROBERT STEPHEN DRIGGERS				TH EXPLORATION LLC TH EXPLORATION LLC	1/8+ 1/8+	908 908	224 208	N/A N/A	N/A N/A	N/A N/A	N/A N/A
10*16414		2 MARY ELIZABETH DRIGGERS				TH EXPLORATION LLC	1/8+	908	213	N/A	N/A	N/A	N/A
10*16415		2 TERENCE J ANDERSON AND NANCY J ANDERSON				TH EXPLORATION LLC	1/8+	908	219	N/A	N/A	N/A	N/A
10*16416		2 CYNTHIA HUDSON 2 ROBERT J RIGBY				TH EXPLORATION LLC	1/8+	908	241	N/A	N/A	N/A	N/A
10*16424		2 RALPH LAND JUANITA L CRIM				TH EXPLORATION LLC	1/8+	908	584	N/A	N/A	N/A	N/A
10*16448 10*16478		2 MARION L AND EMILY CAMPBELL				TH EXPLORATION LLC	1/8+	908	245	N/A	N/A	N/A	N/A
10*16514		2 ALEX RUSSELL AND JOYCE A CAMPBELL				TH EXPLORATION LLC	1/8+	908	248	N/A	N/A	N/A	N/A
10*16515		2 ANNA MARIE JACKSON				TH EXPLORATION LLC	1/8+	908	251	N/A	N/A	N/A	N/A
10*16516		2 WILSON ANDREW JACKSON				TH EXPLORATION LLC	1/8+	908	253	N/A	N/A	N/A	N/A
10*16545		2 ROBERT G & ELLEN FOUNDS				TH EXPLORATION LLC	1/8+	908	260	N/A	N/A	N/A	N/A
10*16662		2 RICHARD THOMAS AND VICKI J MIMS				TH EXPLORATION LLC	1/8+	908	863	N/A	N/A	N/A	N/A
10*16666		2 MICHAEL P PYLE				TH EXPLORATION LLC	1/8+	908	255	N/A	N/A	N/A	N/A
10*16667		2 CHARLES F AND GAIL ANN PYLE				TH EXPLORATION LLC	1/8+	908	266	N/A	N/A	N/A	N/A
10*16668	G 9-7-25.	2 JACK I AND MERRILEE PYLE				TH EXPLORATION LLC	1/8+	908	257	N/A	N/A	N/A	N/A
10*16669	G 9-7-25.	2 JOHN S AND PATRICIA S DADO				TH EXPLORATION LLC	1/8+	908	269	N/A	N/A	N/A	N/A
10*16686	G 9-7-25.	2 CHERYLE M TRACEY				TH EXPLORATION LLC	1/8+	927	475	N/A	N/A	N/A	N/A
10*16688	G 9-7-25.	2 SHERRYL PYLE BAIR				TH EXPLORATION LLC	1/8+	927	481	N/A	N/A	N/A	N/A
10*16689	G 9-7-25.	2 JOHN C FOUNDS				TH EXPLORATION LLC	1/8+	927	478	N/A	N/A	N/A	N/A
10*16690	G 9-7-25.	2 RICARDO ORTIZ				TH EXPLORATION LLC	1/8+	921	352	N/A	N/A	N/A	N/A

WW-6A1 Supplement
Operator's Well No. Ten High 15-16HU

\sim												
0 10*16720	C. 0.7.25.2. DOMAIA ELAINE DRACVETT				TH EXPLORATION LLC	1/8+	921	152	N/A	N/A	N/A	N/A
9 10*16738	G 9-7-25.2 DONNA ELAINE BRASKETT G 9-7-25.2 CHARLES A RINE AND RUTH K RINE				TH EXPLORATION LLC	1/8+	908	274	N/A	N/A	N/A	N/A
10*16742	G 9-7-25.2 PAUL C WILSON				TH EXPLORATION LLC	1/8+	927	490	N/A	N/A	N/A	N/A
0 10*16747	G 9-7-25.2 WILLIAM DALE BRASKETT				TH EXPLORATION LLC	1/8+	921	96	N/A	N/A	N/A	N/A
10*16798	G 9-7-25.2 PATRICK A RANKIN AND ROBIN A RANKIN				TH EXPLORATION LLC	1/8+	921	364	N/A	N/A	N/A	N/A
10*16800	G 9-7-25.2 JAMES KENNETH JACKSON AND JULIE JACKSON				TH EXPLORATION LLC	1/8+	921	93	N/A	N/A	N/A	N/A
10 16802	G 9-7-25.2 CHRISTOPHER AND TAMMY RICHARDSON				TH EXPLORATION LLC	1/8+	921	495	N/A	N/A	N/A	N/A
10*16804	G 9-7-25.2 WILLIAM N AND SHERRY D TAYLOR				TH EXPLORATION LLC	1/8+	921	510	N/A	N/A	N/A	N/A
10*16806	G 9-7-25.2 VIRGINIA WHITMAN TRUST DTD 7-25-1984 JON WHITMAN TRU	STEE			TH EXPLORATION LLC	1/8+	921	528	N/A	N/A	N/A	N/A
10*16807	G 9-7-25.2 DAVID TULLER AND SUSAN STORTS TULLER				TH EXPLORATION LLC	1/8+	921	513	N/A	N/A	N/A	N/A
10*16808	G 9-7-25.2 MICHAELLORTIZ				TH EXPLORATION LLC	1/8+	921	349	N/A	N/A	N/A	N/A
10*16815	G 9-7-25.2 HAROLD W PYLE				TH EXPLORATION LLC	1/8+	921	357	N/A	N/A	N/A	N/A
10*16819	G 9-7-25.2 TERESA ORTIZ BIGGS				TH EXPLORATION LLC	1/8+	921	147	N/A	N/A	N/A	N/A
10*16821	G 9-7-25.2 SHEILA BRASKETT WEICHEY				TH EXPLORATION LLC	1/8+	921	516	N/A	N/A	N/A	N/A
10*16836	G 9-7-25.2 RICK A AND LENORE A STORTS			_	TH EXPLORATION LLC	1/8+	921	507	N/A	N/A	N/A	N/A
10*16837	G 9-7-25.2 TERRY LAND THELMA A POFF			등	TH EXPLORATION LLC	1/8+	927	472	N/A	N/A	N/A	N/A
10*16838	G 9-7-25.2 ROBERT G FUNARI	8		WV Department of Environmental Protection	TH EXPLORATION LLC	1/8+	921	82	N/A	N/A	N/A	N/A
10*16839	G 9-7-25.2 JAMES B FOUNDS AND LYNN M MOWERY	RECEIVED Office of Oil and Ga	2018	£ £	TH EXPLORATION LLC	1/8+	921	73	N/A	N/A	N/A	N/A
10*16863	G 9-7-25.2 TINA MOORE	55	ಣ	ρŽ	TH EXPLORATION LLC	1/8+	921	334	N/A	N/A	N/A	N/A
10*16868	G 9-7-25.2 MICHAEL W STORTS AND JESSICA M STORTS	ΞЩ	တ	ÈË	TH EXPLORATION LLC	1/8+	921	504	N/A	N/A	N/A	N/A
10*16879	G 9-7-25.2 MARK E AND LESLEY A STORTS	ЩÖ	U J	, gg	TH EXPLORATION LLC	1/8+	921	501	N/A	N/A	N/A	N/A
10*16880	G 9-7-25.2 BEVERLY ANN STORTS	ద్దా		<u> </u>	TH EXPLORATION LLC	1/8+	921	498	N/A	N/A	N/A	N/A
10*16902	G 9-7-25.2 MARY BARCAW DUKE	m ö	PR	25	TH EXPLORATION LLC	1/8+	921	105	N/A	N/A	N/A	N/A
10*16962	G 9-7-25.2 DENNIS P AND BARBARA EZELL FLORY	£	ΑF	₹2	TH EXPLORATION LLC	1/8+	921	70	N/A	N/A	N/A	N/A
10*16976	G 9-7-25.2 LESTER G AND CONSTANCE B NICKOLSON	δ	_	<u> </u>	TH EXPLORATION LLC	1/8+	921	343	N/A	N/A	N/A	N/A
10*16977	G 9-7-25.2 JEREMY COCHENOUR			ш	TH EXPLORATION LLC	1/8+	921	102	N/A	N/A	N/A	N/A
10*16987	G 9-7-25.2 LAURIE EZELL PERRY				TH EXPLORATION LLC	1/8+	921	355	N/A	N/A	N/A	N/A
10*16989	G 9-7-25.2 BRITTANY RICHARDSON				TH EXPLORATION LLC	1/8+	921	376	N/A	N/A	N/A	N/A
10*16991	G 9-7-25.2 MARYELLEN FOUNDS AND LAUREN FOUNDS				TH EXPLORATION LLC	1/8+	921	79	N/A	N/A	N/A	N/A
10*16996	G 9-7-25.2 THOMAS RANKIN				TH EXPLORATION LLC	1/8+	917	75	N/A	N/A	N/A	N/A
10*17130	G 9-7-25.2 CINDY L BARGER				TH EXPLORATION LLC	1/8+	921	137	N/A	N/A	N/A	N/A
10*17155	G 9-7-25.2 JESSE LEON JR AND TERESA GAIL EZELLE				TH EXPLORATION LLC	1/8+	921	118	N/A	N/A	N/A	N/A
10*17156	G 9-7-25.2 HENRI NELL JACKSON KENT BARNES				TH EXPLORATION LLC	1/8+	921	139	N/A	N/A	N/A	N/A
10*17157	G 9-7-25.2 JAMES N REEVES JR AND RITA M REEVES				TH EXPLORATION LLC	1/8+	921	367	N/A	N/A	N/A	N/A
10*17198	G 9-7-25.2 THOMAS G AND DIANE W BAYLESS				TH EXPLORATION LLC	1/8+	921	141	N/A	N/A	N/A	N/A
10*17205	G 9-7-25.2 SANDRA JEAN WILSON				TH EXPLORATION LLC	1/8+	921	524	N/A	N/A	N/A	N/A
10*17208	G 9-7-25.2 PATRICK S GALLAGHER AND JOYCE ANN FOUNDS				TH EXPLORATION LLC	1/8+	921	86	N/A	N/A	N/A	N/A
10*17274	G 9-7-25.2 DAVID H WILSON				TH EXPLORATION LLC	1/8+	921	474	N/A	N/A	N/A	N/A
10*17275	G 9-7-25.2 JOHN R REEVES AND MONA G REEVES				TH EXPLORATION LLC	1/8+	921	373	N/A	N/A	N/A	N/A
10*17276	G 9-7-25.2 BERTHA EZELL WYATT				TH EXPLORATION LLC	1/8+	921	526	N/A	N/A	N/A	N/A
10*17278	G 9-7-25.2 MICHAEL L EZELLE				TH EXPLORATION LLC	1/8+	921 921	121 76	N/A	N/A N/A	N/A	N/A
10*17339	G 9-7-25.2 JOSEPH W FOUNDS				TH EXPLORATION LLC TH EXPLORATION LLC	1/8+ 1/8+	921 921	76 123	N/A N/A	N/A N/A	N/A N/A	N/A N/A
10*17377	G 9-7-25.2 MILTON HOWARD EZELLE JR AND ELIZABETH A EZELLE				TH EXPLORATION LLC	1/8+	921	346	N/A	N/A N/A	•	N/A N/A
10*17416	G 9-7-25.2 ANDREW M ORTIZ				TH EXPLORATION LLC	1/8+	921	476	N/A	N/A	N/A N/A	N/A
10*17438	G 9-7-25.2 DENNIS M WILSON				TH EXPLORATION LLC	1/8+	927	484	N/A	N/A N/A	N/A N/A	N/A
10*17440	G 9-7-25.2 KENDRA WALISA				TH EXPLORATION ELC	1/8+	921	522	N/A	N/A	N/A	N/A
10*17441	G 9-7-25.2 RALPH J WILSON G 9-7-25.2 SHANE ALLEN AND MENDY JEAN ALLEN				TH EXPLORATION LLC	1/8+	921	134	N/A	N/A	N/A	N/A
10*17442 10*17443	G 9-7-25.2 SHANE ALLEN AND MENDT JEAN ALLEN G 9-7-25.2 MICHELLE MORROW-BACK				TH EXPLORATION LLC	1/8+	921	337	N/A	N/A	N/A	N/A
10*17444	G 9-7-25.2 MICHELLE MORROW-BACK G 9-7-25.2 KELLY FOUNDS CAMPBELL				TH EXPLORATION LLC	1/8+	921	99	N/A	N/A	N/A	N/A
10*17444	G 9-7-25.2 PHYLLIS J BLAKE				TH EXPLORATION LLC	1/8+	921	150	N/A	N/A	N/A	N/A
10*17449	G 9-7-25.2 TERESA EZELLE RALYA AND DAVID L RALYA				TH EXPLORATION LLC	1/8+	927	487	N/A	N/A	N/A	N/A
10*17482	G 9-7-25.2 FICHARD I PYLE				TH EXPLORATION LLC	1/8+	921	359	N/A	N/A	N/A	N/A
10*17484	G 9-7-25.2 NELDA S JACKSON				TH EXPLORATION LLC	1/8+	921	330	N/A	N/A	N/A	N/A
10*17485	G 9-7-25.2 MARGIE ANN JACKSON ROBBINS GRAHAM				TH EXPLORATION LLC	1/8+	921	91	N/A	N/A	N/A	N/A
10*17526	G 9-7-25.2 JEFFREY L REEVES AND JODY L REEVES				TH EXPLORATION LLC	1/8+	921	370	N/A	N/A	N/A	N/A
10*17527	G 9-7-25.2 JAMES MICHAEL EZELL AND LUCILLE D EZELL				TH EXPLORATION LLC	1/8+	921	111	N/A	N/A	N/A	N/A
						•			•	•	•	. •

WW-6A1 Supplement
Operator's Well No. Ten High 1S-16HU

						_					_	
10*17552	G 9-7-25.2 JOHN BEVACQUA AND PATRICIA A BEVACQUA				TH EXPLORATION LLC	1/8+	921	144	N/A	N/A	N/A	N/A
10*17554	G 9-7-25.2 MICHAELT RANKIN				TH EXPLORATION LLC	1/8+	921	361	N/A	N/A	N/A	N/A
10*17561	G 9-7-25.2 ROGER L TYRELL AND KATHRYN L TYRELL				TH EXPLORATION LLC	1/8+	921	519	N/A	N/A	N/A	N/A
10*17564	G 9-7-25.2 JAMES RONALD NICKOLSON AND TRACEY E NICKOLSON				TH EXPLORATION LLC	1/8+	921	340	N/A	N/A	N/A	N/A
10*17565	G 9-7-25.2 JESSE ALLEN JACKSON AND ELIZABETH D JACKSON				TH EXPLORATION LLC	1/8+	921	327	N/A	N/A	N/A	N/A
10*17566	G 9-7-25.2 NATHAN P ERDOSSY AND BARBARA T ERDOSSY				TH EXPLORATION LLC	1/8+	921	108	N/A	N/A	N/A	N/A
	G 9-7-25.2 JAMES M JACKSON				TH EXPLORATION LLC	1/8+	921	325	N/A	N/A	N/A	N/A
10*17588					TH EXPLORATION LLC	1/8+	921	332	N/A	N/A	N/A	N/A
10*17589	G 9-7-25.2 MARY CHRISTINE MCKENNA				TH EXPLORATION LLC	1/8+	921	89	N/A	N/A		·
10*17677	G 9-7-25.2 GEORGE M GONTA JR					•		116	N/A	•	N/A	N/A
10*17744	G 9-7-25.2 SAM PRESLEY EZELL			_	TH EXPLORATION LLC	1/8+	921			N/A	N/A	N/A
10*18021	G 9-7-25.2 CHRISTOPHER & JACKIE HANIFAN	~		<u>.</u> ē	TH EXPLORATION LLC	1/8+	927	267	N/A	N/A	N/A	N/A
10*18022	G 9-7-25.2 DALE P & CYNTHIA J WARD	Gas	~	75 75	TH EXPLORATION LLC	1/8+	927	264	N/A	N/A	N/A	N/A
10*47051.223.12	G 9-7-25.2 ALICE GORBY MARTIN	9	2018	ment of Protection	TH EXPLORATION LLC	1/8+	908	52	N/A	N/A	N/A	N/A
10*47051.223.13	G 9-7-25.2 JAMES A GORBY	EIVED Oil and	ຊ	<u> </u>	TH EXPLORATION LLC	1/8+	908	42	N/A	N/A	N/A	N/A
10*47051.223.15	G 9-7-25.2 LARRY D TAUNT AND NANCY L TAUNT	₽.	တ	##	TH EXPLORATION LLC	1/8+	908	14	N/A	N/A	N/A	N/A
10*47051.223.20	G 9-7-25.2 BARBARA A BUZZARD	四〇	Ų,	oartr ntal	TH EXPLORATION LLC	1/8+	908	24	N/A	N/A	N/A	N/A
10*47051.223.21	G 9-7-25.2 GARY T WARD AND SHARON D WARD	<u> </u>		500 (A)	TH EXPLORATION LLC	1/8+	908	19	N/A	.N/A	N/A	N/A
10*47051.223.30	G 9-7-25.2 LAURIE DRIGGERS MANDERSON	88.0	\simeq	WV De vironmé	TH EXPLORATION LLC	1/8+	908	165	N/A	N/A	N/A	N/A
10*47051.223.33	G 9-7-25.2 NANCY CIAFFAGLIONE HOUSLEY		يە	ૅ્રૅ	TH EXPLORATION LLC	1/8+	908	185	N/A	N/A	N/A	N/A
		<u>Ş</u>	¥	≶∹⋚	TH EXPLORATION LLC	1/8+	908	190	N/A	N/A	N/A	N/A
10*47051.223.35	G 9-7-25.2 DEBRA L CIAFFAGLIONE	U		ភ្ជ	TH EXPLORATION LLC	1/8+	907	634	N/A	N/A	N/A	N/A
10*47051.223.6	G 9-7-25.2 JOSHUA RINE AND REBECCA RINE							32	N/A		•	
10*47051.223.9	G 9-7-25.2 LINDA DELBERT				TH EXPLORATION LLC	1/8+	908		•	N/A	N/A	N/A
10*47051.303.1	G 9-7-25.2 THOMAS R WHITFIELD				TH EXPLORATION LLC	1/8+	890	401	N/A	N/A	N/A	N/A
10*47051.303.2	G 9-7-25.2 KIMBERLY A WHITFIELD				TH EXPLORATION LLC	1/8+	890	403	N/A	N/A	N/A	N/A
10*47051.303.1	H 9-7-25.1 THOMAS R WHITFIELD				TH EXPLORATION LLC	1/8+	890	401	N/A	N/A	N/A	N/A
10*47051.303.2	H 9-7-25.1 KIMBERLY A WHITFIELD				TH EXPLORATION LLC	1/8+	890	403	N/A	N/A	N/A	N/A
10*47051.303.1	I 9-7-25 THOMAS R WHITFIELD				TH EXPLORATION LLC	1/8+	890	401	N/A	N/A	N/A	N/A
10*47051.303.2	I 9-7-25 KIMBERLY A WHITFIELD				TH EXPLORATION LLC	1/8+	890	403	N/A	N/A	N/A	N/A
10*15481	J 9-12-4 DEAN P RIGBY AND SUSAN RIGBY				TH EXPLORATION LLC	1/8+	908	197	N/A	N/A	N/A	N/A
10*15482	J 9-12-4 SUSAN NELSON				TH EXPLORATION LLC	1/8+	908	203	N/A	N/A	N/A	N/A
10*15686	J 9-12-4 JOHN OMER BOLTZ				TH EXPLORATION LLC	1/8+	908	160	N/A	N/A	N/A	N/A
	J 9-12-4 SANDRA KTRULL				TH EXPLORATION LLC	1/8+	908	229	N/A	N/A	N/A	N/A
10*15750					TH EXPLORATION LLC	1/8+	908	231	N/A	N/A	N/A	N/A
10*16058					TH EXPLORATION LLC	1/8+	908	233	N/A	N/A	N/A	N/A
10*16118	J 9-12-4 RUBY RIDDLE JACKSON				TH EXPLORATION LLC	-	908	235	N/A	N/A		•
10*16297	J 9-12-4 ROBERT A LEADBETTER AND M REBECCA LEADBETTER					1/8+		233	N/A	*	N/A	N/A
10*16298	J 9-12-4 GEOFFREY A SHIEFER AND STEPHANIE L SCHIEFER				TH EXPLORATION LLC	1/8+	908		•	N/A	N/A	N/A
10*16383	J 9-12-4 ROBERT STEPHEN DRIGGERS				TH EXPLORATION LLC	1/8+	908	224	N/A	N/A	N/A	N/A
10*16414	J 9-12-4 MARY ELIZABETH DRIGGERS				TH EXPLORATION LLC	1/8+	908	208	N/A	N/A	N/A	N/A
10*16415	J 9-12-4 TERENCE J ANDERSON AND NANCY J ANDERSON				TH EXPLORATION LLC	1/8+	908	213	N/A	N/A	N/A	N/A
10*16416	J 9-12-4 CYNTHIA HUDSON				TH EXPLORATION LLC	1/8+	908	219	N/A	N/A	N/A	N/A
10*16424	J 9-12-4 ROBERT J RIGBY				TH EXPLORATION LLC	1/8+	908	241	N/A	N/A	N/A	N/A
10*16448	J 9-12-4 RALPH L AND JUANITA L CRIM				TH EXPLORATION LLC	1/8+	908	584	N/A	N/A	N/A	N/A
10*16478	J 9-12-4 MARION LAND EMILY CAMPBELL				TH EXPLORATION LLC	1/8+	908	245	N/A	N/A	N/A	N/A
10*16514	J 9-12-4 ALEX RUSSELL AND JOYCE A CAMPBELL				TH EXPLORATION LLC	1/8+	908	248	N/A	N/A	N/A	N/A
10*16515	J 9-12-4 ANNA MARIE JACKSON				TH EXPLORATION LLC	1/8+	908	251	N/A	N/A	N/A	N/A
10*16516	J 9-12-4 WILSON ANDREW JACKSON				TH EXPLORATION LLC	1/8+	908	253	N/A	N/A	N/A	N/A
10*16545	J 9-12-4 ROBERT G & ELLEN FOUNDS				TH EXPLORATION LLC	1/8+	908	260	N/A	N/A	N/A	N/A
					TH EXPLORATION LLC	1/8+	908	863	N/A	N/A	N/A	N/A
10*16662					TH EXPLORATION LLC	1/8+	908	255	N/A	N/A	N/A	N/A
10*16666	J 9-12-4 MICHAEL P PYLE					-	908	266	N/A	N/A	•	•
10*16667	J 9-12-4 CHARLES F AND GAIL ANN PYLE				TH EXPLORATION LLC	1/8+			•	•	N/A	N/A
10*16668	J 9-12-4 JACK I AND MERRILEE PYLE				TH EXPLORATION LLC	1/8+	908	257	N/A	N/A	N/A	N/A
10*16669	J 9-12-4 JOHN S AND PATRICIA S DADO				TH EXPLORATION LLC	1/8+	908	269	N/A	N/A	N/A	N/A
10*16686	J 9-12-4 CHERYLE M TRACEY				TH EXPLORATION LLC	1/8+	927	475	N/A	N/A	N/A	N/A
10*16688	J 9-12-4 SHERRYL PYLE BAIR				TH EXPLORATION LLC	1/8+	927	481	N/A	N/A	N/A	N/A
10*16689	J 9-12-4 JOHN C FOUNDS				TH EXPLORATION LLC	1/8+	927	478	N/A	N/A	N/A	N/A
10*16690	J 9-12-4 RICARDO ORTIZ				TH EXPLORATION LLC	1/8+	921	352	N/A	N/A	N/A	N/A
10*16720	J 9-12-4 DONNA ELAINE BRASKETT				TH EXPLORATION LLC	1/8+	921	152	N/A	N/A	N/A	N/A
	***											•

WW-6A1 Supplement	
Q	
10*16738 10*16742	
10*16747	

2													
()	1 0 13 4	CHARLES A RINE AND RUTH K RINE				TH EXPLORATION LLC	1/8+	908	274	N/A	N/A	N/A	N/A
010*16738 10*16742		PAUL C WILSON				TH EXPLORATION LLC	1/8+	924	490	N/A	N/A	N/A	N/A
	J 9-12-4	WILLIAM DALE BRASKETT				TH EXPLORATION LLC	1/8+	921	96	N/A	N/A	N/A	N/A
10*16747	J 9-12-4 J 9-12-4	HERBERT B CAMPBELL & DONNA D CAMPBELL				TH EXPLORATION LLC	1/8+	942	451	N/A	N/A	N/A	N/A
		PATRICK A RANKIN AND ROBIN A RANKIN				TH EXPLORATION LLC	1/8+	921	364	N/A	N/A	N/A	N/A
10*16798						TH EXPLORATION LLC	1/8+	921	93	N/A	N/A	N/A	N/A
10*16800	J 9-12-4	JAMES KENNETH JACKSON AND JULIE JACKSON				TH EXPLORATION LLC	1/8+	921	495	N/A	N/A	N/A	N/A
10*16802	J 9-12-4	CHRISTOPHER AND TAMMY RICHARDSON				TH EXPLORATION LLC	1/8+	921	510	N/A	N/A	N/A	N/A
10*16804	J 9-12-4	WILLIAM N AND SHERRY D TAYLOR VIRGINIA WHITMAN TRUST DTD 7-25-1984 JON WHITMAN TRUSTEE				TH EXPLORATION LLC	1/8+	921	528	N/A	N/A	N/A	N/A
10*16806	J 9-12-4					TH EXPLORATION LLC	1/8+	921	513	N/A	N/A	N/A	N/A
10*16807	J 9-12-4	DAVID TULLER AND SUSAN STORTS TULLER				TH EXPLORATION LLC	1/8+	921	349	N/A	N/A	N/A	N/A
10*16808	J 9-12-4	MICHAEL L ORTIZ				TH EXPLORATION LLC	1/8+	921	357	N/A	N/A	N/A	N/A
10*16815	J 9-12-4	HAROLD W PYLE			ment of Protection	TH EXPLORATION LLC	1/8+	921	147	N/A	N/A	N/A	N/A
10*16819	J 9-12-4	TERESA ORTIZ BIGGS	m			TH EXPLORATION LLC	1/8+	921	516	N/A N/A	N/A N/A	N/A N/A	
10*16821	J 9-12-4	SHEILA BRASKETT WEICHEY	ğ	∞	<u> </u>	TH EXPLORATION LLC	1/8+	921	507	N/A N/A	N/A	·	N/A
10*16836	J 9-12-4	RICK A AND LENORE A STORTS	9	2018	ませ	TH EXPLORATION LLC	1/8+	927	472	N/A	N/A	N/A	N/A
10*16837	J 9-12-4	TERRY L AND THELMA A POFF	ខ្លួ	7	<u>ይ</u> ኟ			927 921	472 82	N/A N/A		N/A	N/A
10*16838	J 9-12-4	ROBERT G FUNARI	≥=	တ	五五	TH EXPLORATION LLC	1/8+		82 73	N/A N/A	N/A N/A	N/A	N/A
10*16839	J 9-12-4	JAMES B FOUNDS AND LYNN M MOWERY	RECEIVED ffice of Oil and Gav		partr ental	TH EXPLORATION LLC	1/8+	921	73 334	N/A N/A	N/A	N/A	N/A
10*16863	J 9-12-4	TINA MOORE	딦	α	Öğ	TH EXPLORATION LLC	1/8+	921	534 504	· · · · · · · · · · · · · · · · · · ·	N/A	N/A	N/A
10*16868	J 9-12-4	MICHAEL W STORTS AND JESSICA M STORTS	E &	4	> g	TH EXPLORATION LLC	1/8+	921	504 501	N/A	N/A	N/A	N/A
10*16879	J 9-12-4	MARK E AND LESLEY A STORTS	Ĕ	AP	> \\\\\\\\\\\\\\\\\\\\\\\\\\\\\\\\\\\\	TH EXPLORATION LLC	1/8+	921		N/A	N/A	N/A	N/A
10*16880	J 9-12-4	BEVERLY ANN STORTS	Ò		W	TH EXPLORATION LLC	1/8+	921	498	N/A	N/A	N/A	N/A
10*16902	J 9-12-4	MARY BARCAW DUKE			- 11	TH EXPLORATION LLC	1/8+	921	105	N/A	N/A	N/A	N/A
10*16962	J 9-12-4	DENNIS P AND BARBARA EZELL FLORY				TH EXPLORATION LLC	1/8+	921	70	N/A	N/A	N/A	N/A
10*16976	J 9-12-4	LESTER G AND CONSTANCE B NICKOLSON				TH EXPLORATION LLC	1/8+	921	343	N/A	N/A	N/A	N/A
10*16977	J 9-12-4	JEREMY COCHENOUR				TH EXPLORATION LLC	1/8+	921	102	N/A	N/A	N/A	N/A
10*16987	J 9-12-4	LAURIE EZELL PERRY				TH EXPLORATION LLC	1/8+	921	355	N/A	N/A	N/A	N/A
10*16989	J 9-12-4	BRITTANY RICHARDSON				TH EXPLORATION LLC	1/8+	916	135	N/A	N/A	N/A	N/A
10*16991	J 9-12-4	MARYELLEN FOUNDS AND LAUREN FOUNDS				TH EXPLORATION LLC	1/8+	921	79	N/A	N/A	N/A	N/A
10*16996	J 9-12-4	THOMAS RANKIN				TH EXPLORATION LLC	1/8+	917	75	N/A	N/A	N/A	N/A
10*17130	J 9-12-4	CINDY L BARGER				TH EXPLORATION LLC	1/8+	921	137	N/A	N/A	N/A	N/A
10*17155	J 9-12-4	JESSE LEON JR AND TERESA GAIL EZELLE				TH EXPLORATION LLC	1/8+	921	118	N/A	N/A	N/A	N/A
10*17156	J 9-12-4	HENRI NELL JACKSON KENT BARNES				TH EXPLORATION LLC	1/8+	921	139	N/A	N/A	N/A	N/A
10*17157	J 9-12-4	JAMES N REEVES JR AND RITA M REEVES				TH EXPLORATION LLC	1/8+	921	367	N/A	N/A	N/A	N/A
10*17198	J 9-12-4	THOMAS G AND DIANE W BAYLESS				TH EXPLORATION LLC	1/8+	921	141	N/A	N/A	N/A	N/A
10*17205	J 9-12-4	SANDRA JEAN WILSON				TH EXPLORATION LLC	1/8+	921	524	N/A	N/A	N/A	N/A
10*17208	J 9-12-4	PATRICK S GALLAGHER AND JOYCE ANN FOUNDS				TH EXPLORATION LLC	1/8+	921	86	N/A	N/A	N/A	N/A
10*17274	J 9-12-4	DAVID H WILSON				TH EXPLORATION LLC	1/8+	921	474	N/A	N/A	N/A	N/A
10*17275	J 9-12-4	JOHN R REEVES AND MONA G REEVES				TH EXPLORATION LLC	1/8+	921	373	N/A	N/A	N/A	N/A
10*17276	J 9-12-4	BERTHA EZELL WYATT				TH EXPLORATION LLC	1/8+	921	526	N/A	N/A	N/A	N/A
10*17278	J 9-12-4	MICHAEL L EZELLE				TH EXPLORATION LLC	1/8+	921	121	N/A	N/A	N/A	N/A
10*17339	J 9-12-4	JOSEPH W FOUNDS				TH EXPLORATION LLC	1/8+	921	76	N/A	N/A	N/A	N/A
10*17377	J 9-12-4	MILTON HOWARD EZELLE JR AND ELIZABETH A EZELLE				TH EXPLORATION LLC	1/8+	921	123	N/A	N/A	N/A	N/A
10*17416	J 9-12-4	ANDREW M ORTIZ				TH EXPLORATION LLC	1/8+	921	346	N/A	N/A	N/A	N/A
10*17438	J 9-12-4	DENNIS M WILSON				TH EXPLORATION LLC	1/8+	921	476	N/A	N/A	N/A	N/A
10*17440	J 9-12-4	KENDRA WALISA				TH EXPLORATION LLC	1/8+	927	484	N/A	N/A	N/A	N/A
10*17441	J 9-12-4	RALPH J WILSON				TH EXPLORATION LLC	1/8+	921	522	N/A	N/A	N/A	N/A
10*17442	J 9-12-4	SHANE ALLEN AND MENDY JEAN ALLEN				TH EXPLORATION LLC	1/8+	921	134	N/A	N/A	N/A	N/A
10*17443	J 9-12-4	MICHELLE MORROW-BACK				TH EXPLORATION LLC	1/8+	921	337	N/A	N/A	N/A	N/A
10*17444	J 9-12-4	KELLY FOUNDS CAMPBELL				TH EXPLORATION LLC	1/8+	921	99	N/A	N/A	N/A	N/A
10*17449	J 9-12-4	PHYLLIS J BLAKE				TH EXPLORATION LLC	1/8+	921	150	N/A	N/A	N/A	N/A
10*17482	J 9-12-4	TERESA EZELLE RALYA AND DAVID L RALYA				TH EXPLORATION LLC	1/8+	927	487	N/A	N/A	N/A	N/A
10*17483	J 9-12-4	RICHARD I PYLE				TH EXPLORATION LLC	1/8+	921	359	N/A	N/A	N/A	N/A
10*17484	J 9-12-4					TH EXPLORATION LLC	1/8+	921	330	N/A	N/A	N/A	N/A
10*17485	J 9-12-4					TH EXPLORATION LLC	1/8+	921	91	N/A	N/A	N/A	N/A
10*17526	J 9-12-4	JEFFREY L REEVES AND JODY L REEVES				TH EXPLORATION LLC	1/8+	921	370	N/A	N/A	N/A	N/A
10*17527	J 9-12-4	JAMES MICHAEL EZELL AND LUCILLE D EZELL				TH EXPLORATION LLC	1/8+	921	111	N/A	N/A	N/A	N/A
	•												

WW-6A1 Supplement	
10	

10														
O	*17538	J 9-12-4	CHERYL RANKIN KING				TH EXPLORATION LLC	1/8+	952	160	N/A	N/A	N/A	N/A
	*17552	J 9-12-4 J 9-12-4	JOHN BEVACQUA AND PATRICIA A BEVACQUA				TH EXPLORATION LLC	1/8+	921	144	N/A	N/A	N/A	N/A
1		J 9-12-4	MICHAELT RANKIN				TH EXPLORATION LLC	1/8+	921	361	N/A	N/A	N/A	N/A
(V) 10°		J 9-12-4	ROGER L TYRELL AND KATHRYN L TYRELL				TH EXPLORATION LLC	1/8+	921	519	N/A	N/A	N/A	N/A
		J 9-12-4	JAMES RONALD NICKOLSON AND TRACEY E NICKOLSON				TH EXPLORATION LLC	1/8+	921	340	N/A	N/A	N/A	N/A
		J 9-12-4	JESSE ALLEN JACKSON AND ELIZABETH D JACKSON			e G	TH EXPLORATION LLC	1/8+	921	327	N/A	N/A	N/A	N/A
		J 9-12-4 J 9-12-4	NATHAN P ERDOSSY AND BARBARA T ERDOSSY			. <u></u>	TH EXPLORATION LLC	1/8+	921	108	N/A	N/A	N/A	N/A
		J 9-12-4	JAMES M JACKSON	Gas	~	ment of Protection	TH EXPLORATION LLC	1/8+	921	325	N/A	N/A	N/A	N/A
	*17589	J 9-12-4 J 9-12-4	MARY CHRISTINE MCKENNA	<u>o</u>	2018	ಕಕ	TH EXPLORATION LLC	1/8+	921	332	N/A	N/A	N/A	N/A
	*17677	J 9-12-4 J 9-12-4	GEORGE M GONTA JR	EIVED Oil and	\approx	5g	TH EXPLORATION LLC	1/8+	921	89	N/A	N/A	N/A	N/A
	*17744	J 9-12-4	SAM PRESLEY EZELL	≅ <u>e</u>	ക	ずって	TH EXPLORATION LLC	1/8+	921	116	N/A	N/A	N/A	N/A
	*17744	J 9-12-4	HOLLY SUE CUTHBERT	河口	•	äξ	TH EXPLORATION LLC	1/8+	925	380	N/A	N/A	N/A	N/A
	*18021	J 9-12-4	CHRISTOPHER & JACKIE HANIFAN	RECE	~	WV Departir Environmental F	TH EXPLORATION LLC	1/8+	927	267	N/A	N/A	N/A	N/A
	*18021 *18022	J 9-12-4	DALE P & CYNTHIA J WARD	Œρ	APR	55	TH EXPLORATION LLC	1/8+	927	264	N/A	N/A	N/A	N/A
	*19524	J 9-12-4	ESTATE OF AGNES IRENE E CLARK	Ĕ	A	≶.¥	TH EXPLORATION LLC	1/8+	942	633	N/A	N/A	N/A	N/A
	*19693	J 9-12-4	MARIO R FUNARI BY HIS AIF ROBERT FUNARI	Ö		<u>ج</u> َ.	TH EXPLORATION LLC	1/8+	936	145	N/A	N/A	N/A	N/A
	*19695	J 9-12-4	VIRGINIA P FOUNDS KASSERMAN			ш	TH EXPLORATION LLC	1/8+	944	333	N/A	N/A	N/A	N/A
	*19939	J 9-12-4	ROBERT J MILLS & SHERRA SUE MILLS				TH EXPLORATION LLC	1/8+	949	212	N/A	N/A	N/A	N/A
		J 9-12-4 J 9-12-4	JEAN ANNE GORBY STORCH				TH EXPLORATION LLC	1/8+	877	216	N/A	N/A	N/A	N/A
	*47051.223.10	J 9-12-4	ROBERT E GORBY				TH EXPLORATION LLC	1/8+	908	47	N/A	N/A	N/A	N/A
	*47051.223.11	J 9-12-4	ELIZABETH ESTEP				TH EXPLORATION LLC	1/8+	908	37	N/A	N/A	N/A	N/A
	*47051.223.12	J 9-12-4	ALICE GORBY MARTIN				TH EXPLORATION LLC	1/8+	908	52	N/A	N/A	N/A	N/A
	*47051.223.13	J 9-12-4	JAMES A GORBY				TH EXPLORATION LLC	1/8+	908	42	N/A	N/A	N/A	N/A
	*47051.223.14	J 9-12-4 J 9-12-4	JUSTIN RINE AND BECKY RINE				TH EXPLORATION LLC	1/8+	907	639	N/A	N/A	N/A	N/A
	*47051.223.15	J 9-12-4	LARRY D TAUNT AND NANCY L TAUNT				TH EXPLORATION LLC	1/8+	908	14	N/A	N/A	N/A	N/A
)*47051.223.16	J 9-12-4	BETTY LOU STERN AND WILLIAM KEITH STERN				TH EXPLORATION LLC	1/8+	908	64	N/A	N/A	N/A	N/A
	*47051.223.17	J 9-12-4	RALPH E HUNTER JR AND CHARLOTTE HUNTER				TH EXPLORATION LLC	1/8+	908	9	N/A	N/A	N/A	N/A
	*47051.223.18	J 9-12-4	BRITTNEY MENEAR				TH EXPLORATION LLC	1/8+	908	57	N/A	N/A	N/A	N/A
	*47051.223.19	J 9-12-4	JASON RINE AND HEATHER RINE				TH EXPLORATION LLC	1/8+	907	629	N/A	N/A	N/A	N/A
	*47051.223.20	J 9-12-4	BARBARA A BUZZARD				TH EXPLORATION LLC	1/8+	908	24	N/A	N/A	N/A	N/A
	*47051.223.21	J 9-12-4	GARY T WARD AND SHARON D WARD				TH EXPLORATION LLC	1/8+	908	19	N/A	N/A	N/A	N/A
	*47051.223.22	J 9-12-4	SALLY COLE				TH EXPLORATION LLC	1/8+	908	74	N/A	N/A	N/A	N/A
	*47051.223.23	J 9-12-4	RONALD S CRIM				TH EXPLORATION LLC	1/8+	908	79	N/A	N/A	N/A	N/A
	*47051.223.24	J 9-12-4	JO DEE K DAVIS				TH EXPLORATION LLC	1/8+	908	136	N/A	N/A	N/A	N/A
	*47051.223.25	J 9-12-4	JOANNE WELCH				TH EXPLORATION LLC	1/8+	908	141	N/A	N/A	N/A	N/A
	*47051.223.26	J 9-12-4	WENDY L SMARKEL				TH EXPLORATION LLC	1/8+	908	69	N/A	N/A	N/A	N/A
	*47051.223.27	J 9-12-4	TIMI J HOBBS				TH EXPLORATION LLC	1/8+	908	277	N/A	N/A	N/A	N/A
	*47051.223.28	J 9-12-4	KAREN S GAST				TH EXPLORATION LLC	1/8+	908	150	N/A	N/A	N/A	N/A
	*47051.223.29	J 9-12-4	PATSY JO RAJU				TH EXPLORATION LLC	1/8+	908	155	N/A	N/A	N/A	N/A
	*47051.223.30	J 9-12-4	LAURIE DRIGGERS MANDERSON				TH EXPLORATION LLC	1/8+	908	165	N/A	N/A	N/A	N/A
	*47051.223.31	J 9-12-4	JANICE M GONTA GAVALIK				TH EXPLORATION LLC	1/8+	908	180	N/A	N/A	N/A	N/A
	*47051.223.32	J 9-12-4	JOSEPH GORBY DAKAN				TH EXPLORATION LLC	1/8+	908	175	N/A	N/A	N/A	N/A
	*47051.223.33	J 9-12-4	NANCY CIAFFAGLIONE HOUSLEY				TH EXPLORATION LLC	1/8+	908	185	N/A	N/A	N/A	N/A
	*47051.223.34	J 9-12-4	JOHN CIAFFAGLIONE				TH EXPLORATION LLC	1/8+	927	267	N/A	N/A	N/A	N/A
	*47051.223.35	J 9-12-4	DEBRA L CIAFFAGLIONE				TH EXPLORATION LLC	1/8+	927	264	N/A	N/A	N/A	N/A
	*47051.223.5	J 9-12-4	HAROLD S BROWN II AND MARIA A BROWN				TH EXPLORATION LLC	1/8+	907	641	N/A	N/A	N/A	N/A
	*47051.223.6	J 9-12-4	JOSHUA RINE AND REBECCA RINE				TH EXPLORATION LLC	1/8+	907	634	N/A	N/A	N/A	N/A
	*47051.223.7	J 9-12-4	JACK R WILSON JR AND JANE A WILSON				TH EXPLORATION LLC	1/8+	908	4	N/A	N/A	N/A	N/A
	*47051.223.8	J 9-12-4	DAVID M WILSON				TH EXPLORATION LLC	1/8+	907	649	N/A	N/A	N/A	N/A
	*47051.223.9	J 9-12-4	LINDA DELBERT				TH EXPLORATION LLC	1/8+	908	32	N/A	N/A	N/A	N/A
	0*47051.222.1	K 9-12-5	DONALD D MCCARDLE AND LUCY MCCARDLE				TH EXPLORATION LLC	1/8+	879	314	N/A	N/A	N/A	N/A
	0*47051.222.1		DONALD D MCCARDLE AND LUCY MCCARDLE				TH EXPLORATION LLC	1/8+	879	314	N/A	N/A	N/A	N/A
	0*47051.222.1	M 9-12-6	DONALD D MCCARDLE AND LUCY MCCARDLE				TH EXPLORATION LLC	1/8+	87 9	314	N/A	N/A	N/A	N/A
	0*47051.222.1	N 9-12-7	DONALD D MCCARDLE AND LUCY MCCARDLE				TH EXPLORATION LLC	1/8+	879	314	N/A	N/A	N/A	N/A
	0*47051.222.10	N 9-12-7	CHRISTINA CAIN				TH EXPLORATION LLC	1/8+	905	27	N/A	N/A	N/A	N/A
	0*47051.222.11	N 9-12-7	MARK DAVID HUNT				TH EXPLORATION LLC	1/8+	904	451	N/A	N/A	N/A	N/A
	0*47051.222.12	N 9-12-7	MELISSA ELAINE SCHROTH				TH EXPLORATION LLC	1/8+	904	453	N/A	N/A	N/A	N/A

WW-6A1 Supplement
Operator's Well No. Ten High 15-16HU

λ ₂													
00 10*47051.222.13	N 0127	BRETT J LAUSIN SR				TH EXPLORATION LLC	1/8+	907	205	N/A	N/A	N/A	N/A
		MICHAEL E LAUSIN AND SHARON G LAUSIN				TH EXPLORATION LLC	1/8+	913	526	N/A	N/A	N/A	N/A
○ 10*47051.222.14 ○ 10*47051.222.14	N 9-12-7 N 9-12-7	PATRICIA A GULUTZ AND THOMAS L GULUTZ				TH EXPLORATION LLC	1/8+	888	640	N/A	N/A	N/A	N/A
10*47051.222.2 10*47051.222.3	N 9-12-7	SHARON L SMITH				TH EXPLORATION LLC	1/8+	894	487	N/A	N/A	N/A	N/A
10*47051.222.4	N 9-12-7	KENNETH M MCCARDLE AND DELORES MCCARDLE				TH EXPLORATION LLC	1/8+	888	642	N/A	N/A	N/A	N/A
10*47051.222.5	N 9-12-7	DONALD B WESLEY AND SUSAN J WESLEY				TH EXPLORATION LLC	1/8+	895	76	N/A	N/A	N/A	N/A
10 47051.222.5	N 9-12-7	DIANA S GRAFTON AND TIMOTHY A GRAFTON			Ë	TH EXPLORATION LLC	1/8+	898	571	N/A	N/A	N/A	N/A
10*47051.222.7	N 9-12-7 N 9-12-7	FREDRICK M YEATER AND SHERI C YEATER	Ø		- -∺	TH EXPLORATION LLC	1/8+	898	626	N/A	N/A	N/A	N/A
10*47051.222.8	N 9-12-7	LEONARD O HABERBOSCH	RECEIVED e of Oil and Gas	2018	ment of Protection	TH EXPLORATION LLC	1/8+	902	442	N/A	N/A	N/A	N/A
10*47051.222.9	N 9-12-7	TERRIE L LAUSIN	οğ	5	2 2	TH EXPLORATION LLC	1/8+	904	591	N/A	N/A	N/A	N/A
10*47051.289.1	0 9-12-8	JANICE M HIXSON AND HARRY C HIXSON	田富		ĔŒ	TH EXPLORATION LLC	1/8+	898	461	N/A	N/A	N/A	N/A
10*47051.289.2	0 9-12-8	KENNETH D MCMECHEN	2.5	ರಾ	epartn iental l	TH EXPLORATION LLC	1/8+	898	463	N/A	N/A	N/A	N/A
10*15474		CLARK C SAMPSON	<u>85</u>		8.5	TH EXPLORATION LLC	1/8+	907	495	N/A	N/A	N/A	N/A
10*15480		DOTTIE HERSMAN	ЩÕ	α	WV De Environm	TH EXPLORATION LLC	1/8+	907	497	N/A	N/A	N/A	N/A
10*15491		NORMAN L WOOD	<u>س ق</u>	ية	≥ַֿֿ	TH EXPLORATION LLC	1/8+	907	507	N/A	N/A	N/A	N/A
10*15691		ALLIETTA J RUCKER AND RONALD R RUCKER	5	⋖	⋝∙⋚	TH EXPLORATION LLC	1/8+	907	509	N/A	N/A	N/A	N/A
10*15692		EVA A COULTER	U		山	TH EXPLORATION LLC	1/8+	907	511	N/A	N/A	N/A	N/A
10*15693		EVERETT A WOOD				TH EXPLORATION LLC	1/8+	907	513	N/A	N/A	N/A	N/A
10*15732		JOAN R CUNNINGHAM AND MARK A CUNNINGHAM				TH EXPLORATION LLC	1/8+	907	515	N/A	N/A	N/A	N/A
10*15745		BRENDA L KING				TH EXPLORATION LLC	1/8+	907	517	N/A	N/A	N/A	N/A
10*16010		DONNA M RIGGS AND ROBERT H RIGGS				TH EXPLORATION LLC	1/8+	907	519	N/A	N/A	N/A	N/A
10*16012		PAULA K PAGE AND PHILLIP G PAGE				TH EXPLORATION LLC	1/8+	907	522	N/A	N/A	N/A	N/A
10*16013		HERBERT H BURKHART AND BETTY J BURKHART				TH EXPLORATION LLC	1/8+	907	524	N/A	N/A	N/A	N/A
10*16014		MARY KAY KESSLER AND ROY LEE KESSLER				TH EXPLORATION LLC	1/8+	907	526	N/A	N/A	N/A	N/A
10*16022	P 9-12-22	ALBERT D BURKHART				TH EXPLORATION LLC	1/8+	907	528	N/A	N/A	N/A	N/A
10*16023		BARBARA J BROWN				TH EXPLORATION LLC	1/8+	907	530	N/A	N/A	N/A	N/A
10*16057		CORA ALICE DAUBE				TH EXPLORATION LLC	1/8+	907	532	N/A	N/A	N/A	N/A
10*16119		JEFFREY L EWASKEY				TH EXPLORATION LLC	1/8+	907	569	N/A	N/A	N/A	N/A
10*16151	P 9-12-22	JOHN HARRIS AND HELEN VIRGINIA HARRIS				TH EXPLORATION LLC	1/8+	907	573	N/A	N/A	N/A	N/A
10*16193		NANCY L WOLFE				TH EXPLORATION LLC	1/8+	907	575	N/A	N/A	N/A	N/A
10*16195	P 9-12-22	DAVID P NIERATKO AND JUDY C NIERATKO				TH EXPLORATION LLC	1/8+	929	344	N/A	N/A	N/A	N/A
10*16245	P 9-12-22	MARGARET D STRAUSSER AND GREGORY L STRAUSSER				TH EXPLORATION LLC	1/8+	907	577	N/A	N/A	N/A	N/A
10*16293	P 9-12-22	DANIEL LEE AND DIANA M WEST				TH EXPLORATION LLC	1/8+	907	579	N/A	N/A	N/A	N/A
10*16294	P 9-12-22	DONNA G AND PAUL L CHMELYNSKI				TH EXPLORATION LLC	1/8+	907	581	N/A	N/A	N/A	N/A
10*16296	P 9-12-22	DOUGLAS E COURTWRIGHT AND JESSAMINE L COURTWRIGHT				TH EXPLORATION LLC	1/8+	907	583	N/A	N/A	N/A	N/A
10*16361	P 9-12-22	ROBERT M WOOD AND CAROL ANN WOOD				TH EXPLORATION LLC	1/8+	907	499	N/A	N/A	N/A	N/A
10*16371	P 9-12-22	VERA L APPLEGARTH				TH EXPLORATION LLC	1/8+	907	503	N/A	N/A	N/A	N/A
10*16411	P 9-12-22	BONNIE L WOOD				TH EXPLORATION LLC	1/8+	907	501	N/A	N/A	N/A	N/A
10*16419	P 9-12-22	MELVIN B WOOD				TH EXPLORATION LLC	1/8+	907	505	N/A	N/A	N/A	N/A
10*16427	P 9-12-22	LURIA ALWANDA COOLEY				TH EXPLORATION LLC	1/8+	907	585	N/A	N/A	N/A	N/A
10*16430	P 9-12-22	EULELAH V RIDDLE				TH EXPLORATION LLC	1/8+	907	587	N/A	N/A	N/A	N/A
10*16449	P 9-12-22	BILLIE ALBERTA MIDDLETON				TH EXPLORATION LLC	1/8+	907	613	N/A	N/A	N/A	N/A
10*16450	P 9-12-22	JAMES D RAYNER AND PATRICIA ANN RAYNER				TH EXPLORATION LLC	1/8+	907	615	N/A	N/A	N/A	N/A
10*16451	P 9-12-22	JAMIE A SMITH AND JOSHUA C SMITH				TH EXPLORATION LLC	1/8+	907	617	N/A	N/A	N/A	N/A
10*16466	P 9-12-22	KAREN J AND MICHAEL E BRUGGEMAN				TH EXPLORATION LLC	1/8+	907	619	N/A	N/A	N/A	N/A
10*16467	P 9-12-22	CHARLES A AND GARY LYNN ECKHARDT				TH EXPLORATION LLC	1/8+	907	621	N/A	N/A	N/A	N/A
10*16542	P 9-12-22	CAROL ANN YEATER AND RICKEY A YEATER				TH EXPLORATION LLC	1/8+	907	623	N/A	N/A	N/A	N/A
10*16543	P 9-12-22	JERRY R AND JACQUELYNN E RUTHERS				TH EXPLORATION LLC	1/8+	907	625	N/A	N/A	N/A	N/A
10*16544	P 9-12-22	NORMA JEAN ROGERS AND DONALD L ROGERS SR				TH EXPLORATION LLC	1/8+	907	627	N/A	N/A	N/A	N/A
10*16681	P 9-12-22					TH EXPLORATION LLC	1/8+	929	350	N/A	N/A	N/A	N/A
10*16682		CYNTHIA A AND WILLIAM D FETTY				TH EXPLORATION LLC	1/8+	929	616	N/A	N/A	N/A	N/A
10*16683	P 9-12-22	FRANKLIN CLARK PATRICIA FENSTERMACHER				TH EXPLORATION LLC	1/8+	929	346	N/A	N/A	N/A	N/A
10*16846	P 9-12-22	PAMELA SUE BURGE				TH EXPLORATION LLC	1/8+	929	348	N/A	N/A	N/A	N/A
10*16847	P 9-12-22					TH EXPLORATION LLC	1/8+	929	352	N/A	N/A	N/A	N/A
10*16889	P 9-12-22					TH EXPLORATION LLC	1/8+	929	354	N/A	N/A	N/A	N/A
10*16921		HAZEL CLARK ROSENLUND				TH EXPLORATION LLC	1/8+	929	356	N/A	N/A	N/A	N/A
10*16974	P 9-12-22	BRANDY L WOOD				TH EXPLORATION LLC	1/8+	929	360	N/A	N/A	N/A	N/A

WW-6A1 Supplement
Operator's Well No. Ten High 1S-16HU

10*16975	P 9-12-22 TIMOTHY J WOOD				TH EXPLORATION LLC	1/8+	929	358	N/A	N/A	N/A	N/A
10*16988	P 9-12-22 CHAD ERIC BENNETT AND MARY A BENNETT			ment of Protection	TH EXPLORATION LLC	1/8+	929	584	N/A	N/A	N/A	N/A
10*16998	P 9-12-22 MISTY JO WOOD AND GARY A MORRIS	Q		~ ∺∺	TH EXPLORATION LLC	1/8+	929	362	N/A	N/A	N/A	N/A
∂₀ 10*17183	P 9-12-22 TARA E BENNETT	Gas	2018	ည်ရွှ	TH EXPLORATION LLC	1/8+	929	586	N/A	N/A	N/A	N/A
∯ 10*17277	P 9-12-22 GUY C ANDO AND WENDY PYLES ANDO	EIVED Oil and	Ò	E 2	TH EXPLORATION LLC	1/8+	929	594 502	N/A	N/A	N/A	N/A
0°17280 10°17281	P 9-12-22 BONNIE M KIDD AND CHARLES R KIDD	回面		Ē	TH EXPLORATION LLC	1/8+	929	592 590	N/A N/A	N/A N/A	N/A N/A	N/A N/A
O 10*17281	P 9-12-22 STACY R BENNETT	面河	6	WV Departri Environmental f	TH EXPLORATION LLC TH EXPLORATION LLC	1/8+ 1/8+	929 929	588	N/A N/A	N/A N/A	N/A N/A	N/A N/A
10*17282	P 9-12-22 CARLIS LEON CLARK	<u> </u>		<u>ਉ</u> ਕੁ	TH EXPLORATION LLC	1/8+	929	596	N/A	N/A	N/A N/A	N/A N/A
10*17423	P 9-12-22 LORI ANN WEST		∝	ΩĘ	TH EXPLORATION LLC	1/8+	929	598	N/A	N/A	N/A	N/A
√ 10*17424	P 9-12-22 CAROL A CLARK	Office	APR	≥₫	TH EXPLORATION LLC	1/8+	929	600	N/A	N/A	N/A	N/A
10*17446	P 9-12-22 GREGORY DEAN CLARK AND MARY ANN CLARK	₽	_	> ≥	TH EXPLORATION LLC	1/8+	929	604	N/A	N/A	N/A	N/A
10*17488	P 9-12-22 SUSANNA M DENIS	_		ណ៊	TH EXPLORATION LLC	1/8+	929	608	N/A	N/A	N/A	N/A
10*17495	P 9-12-22 KEVIN R CLARK AND NANCY G CLARK P 9-12-22 MICHAEL R DODD AND LISA M DODD				TH EXPLORATION LLC	1/8+	929	614	N/A	N/A	N/A	N/A
10*17498	P 9-12-22 BETTY LOU MCMILLAN AND WILLIAM A MCMILLAN				TH EXPLORATION LLC	1/8+	929	610	N/A	N/A	N/A	N/A
10*17521 10*17522	P 9-12-22 RONALD D CLARK AND TAMMY C CLARK				TH EXPLORATION LLC	1/8+	929	612	N/A	N/A	N/A	N/A
10*17522	P 9-12-22 ROBERT R CLARK II				TH EXPLORATION LLC	1/8+	929	620	N/A	N/A	N/A	N/A
10*17529	P 9-12-22 HARRY C BURGE JR AND CAROL S BURGE				TH EXPLORATION LLC	1/8+	929	602	N/A	N/A	N/A	N/A
10*17558	P 9-12-22 SHIRLEY IRENE VANOVER				TH EXPLORATION LLC	1/8+	929	618	N/A	N/A	N/A	N/A
10*17585	P 9-12-22 DEBORAH L LUGO AND RONALD J LUGO				TH EXPLORATION LLC	1/8+	929	622	N/A	N/A	N/A	N/A
10*17587	P 9-12-22 DONNA SUE BEVERIDGE AND EARL P BEVERIDGE				TH EXPLORATION LLC	1/8+	929	626	N/A	N/A	N/A	N/A
10*17624	P 9-12-22 SHIRLEY E ELKINS				TH EXPLORATION LLC	1/8+	928	557	N/A	N/A	N/A	N/A
10*17704	P 9-12-22 BETTY L & ROY S PEARCE				TH EXPLORATION LLC	1/8+	929	628	N/A	N/A	N/A	N/A
10*17714	P 9-12-22 RUSSELL A CLARK AND CATHERINE CLARK				TH EXPLORATION LLC	1/8+	929	630	N/A	N/A	N/A	N/A
10*18106	P 9-12-22 TIMOTHY HEWITT				TH EXPLORATION LLC	1/8+	929	628	N/A	N/A	N/A	N/A
10*18237	P 9-12-22 CLARENCE LEE CLARK				TH EXPLORATION LLC	1/8+	930	3	N/A	N/A	N/A	N/A
10*18238	P 9-12-22 KATHRYN LATWELL				TH EXPLORATION LLC	1/8+	930	1	N/A	N/A	N/A	N/A
10*18239	P 9-12-22 VERA S CAIN				TH EXPLORATION LLC	1/8+	929	649	N/A	N/A	N/A	N/A
10*18240	P 9-12-22 JODY CLARK ELLIOTT				TH EXPLORATION LLC	1/8+	929	647	N/A	N/A	N/A	N/A
10*18241	P 9-12-22 VENCON E DAVIS				TH EXPLORATION LLC	1/8+	934	596	N/A	N/A	N/A	N/A
10*18242	P 9-12-22 WILLIAM R DODD AND NANCY DODD				TH EXPLORATION LLC	1/8+	929	645	N/A	N/A	N/A	N/A
10*47051.289.1	P 9-12-22 JANICE M HIXSON AND HARRY C HIXSON				TH EXPLORATION LLC	1/8+	898	461	N/A	N/A	N/A	N/A
10*47051.289.2	P 9-12-22 KENNETH D MCMECHEN				TH EXPLORATION LLC	1/8+	898	463	N/A	N/A	N/A	N/A
10*47051.289.3	P 9-12-22 NELLIE JOANN CLARK				TH EXPLORATION LLC	1/8+	907	493	N/A	N/A	N/A	N/A
					AMERICAN PETROLEUM							
10*19724	Q 9-12-24 VENABLE ROYALTY LTD AND VENRO LTD				PARTNERS OPERATING LLC	1/8+	935	216	N/A	N/A	N/A	APP to Tug Hill: 40/408
10*15484	R 9-12-29 LISA R IMHOFF AND CHAD IMHOFF				TH EXPLORATION LLC	1/8+	913	552	N/A	N/A	N/A	N/A
10*15681	R 9-12-29 THELMA W BIRDWELL				TH EXPLORATION LLC	1/8+	921	482	N/A	N/A	N/A	N/A
10*15685	R 9-12-29 TRACY RAND				TH EXPLORATION LLC	1/8+	90é	4	N/A	N/A	N/A	N/A
10*16033	R 9-12-29 MELINDA M GREENOUGH AND DOUGLAS CORWIN GREENOUGH				TH EXPLORATION LLC	1/8+	926	616	N/A	N/A	N/A	N/A
10*16036	R 9-12-29 CLARISSA MALONE				TH EXPLORATION LLC	1/8+	926	614	N/A	N/A	N/A	N/A
10*16111	R 9-12-29 KATHLEEN D AND STEVEN MONIGOLD				TH EXPLORATION LLC	1/8+	926	619	N/A	N/A	N/A	N/A
10*16283	R 9-12-29 RHONDA L PALASOTA AND SAM A PALASOTA				TH EXPLORATION LLC	1/8+	913	583	N/A	N/A	N/A	N/A
10*16334	R 9-12-29 LOLA F BLEVINS				TH EXPLORATION LLC	1/8+	914	416 418	N/A	N/A	N/A	N/A
10*16364	R 9-12-29 STEVEN P ROBERTS				TH EXPLORATION LLC	1/8+ 1/8+	914 926	611	N/A N/A	N/A	N/A N/A	N/A N/A
10*16380	R 9-12-29 DONNA BURNS	D 20711 201	•		TH EXPLORATION LLC	1/8+	926	637	N/A N/A	N/A N/A	N/A N/A	N/A N/A
10*16525	R 9-12-29 THE JENNIFER TEACHNOR GAFFEY LIVING TRUST DATED OCTOBI	K 301H 201	3		TH EXPLORATION LLC TH EXPLORATION LLC	1/8+	927	4	N/A	N/A	N/A N/A	N/A
10*16527	R 9-12-29 ROSELLA M HORR AND WILLARD L HORR				TH EXPLORATION LLC	1/8+	919	252	N/A	N/A	N/A	N/A
10*16606	R 9-12-29 WILLIAM T AND BARBARA W PAUL R 9-12-29 LOUISE M AND WILSON D MCELHINNY				TH EXPLORATION LLC	1/8+	909	72	N/A	N/A	N/A	N/A
10*16607					TH EXPLORATION LLC	1/8+	926	639	N/A	N/A	N/A	N/A
10*16748	R 9-12-29 KATHRYN BROWN AND BRUCE G BROWN R 9-12-29 THE TESTAMENTARY TRUST OF CAREY B PAUL III				TH EXPLORATION LLC	1/8+	919	252	N/A	N/A	N/A	N/A
10*17815	R 9-12-29 THE TESTAMENTARY TROST OF CARET B PAUL III R 9-12-29 MARY E HAMM				TH EXPLORATION LLC	1/8+	924	552	N/A	N/A	N/A	N/A
10*17882	R 9-12-29 MAKE HAMM R 9-12-29 JANICE MEDER TRST MEDER LIVING	-			TH EXPLORATION LLC	1/8+	905	545	N/A	N/A	N/A	N/A
10*17890 10*17893	R 9-12-29 FRIC D & AMANDA N PETRUCCI				TH EXPLORATION LLC	1/8+	924	545	N/A	N/A	N/A	N/A
10*17893 10*17978	R 9-12-29 MARGARET INGALLS SCHICK				TH EXPLORATION LLC	1/8+	925	366	N/A	N/A	N/A	N/A
10*17978	R 9-12-29 KATHARINE & WILLIAM BUCKHAM				TH EXPLORATION LLC	1/8+	927	280	N/A	N/A	N/A	N/A
10, 19019	II 3-12-23 IVITISHING & MICCONTRIBUTION					_,				*******		.4

WW-6A1 Supplement
Operator's Well No. Ten High 1S-16HU

∞												
10*18171	R 9-12-29	MARYANNE I & HOWARD R BAUM			TH EXPLORATION LLC	1/8+	928	74	N/A	N/A	N/A	N/A
0 10*47051.318.1		JOSEPH PAUL FOX AND MARGARET H FOX		r of ection	TH EXPLORATION LLC	1/8+	905	569	N/A	N/A	N/A	N/A
10*47051 318 25	R 9-12-29	MARIANN T DARGUSCH AND JONATHON DARGUSCH	A	क्रंहें	TH EXPLORATION LLC	1/8+	905	549	N/A	N/A	N/A	N/A
10*47051.318.30	R 9-12-29	CYNTHIA TEACHNOR GRAHAM	2018	## ##	TH EXPLORATION LLC	1/8+	905	553	N/A	N/A	N/A	N/A
O 10*47051.318.31	R 9-12-29	WILLIAM RICHARD FOX		nent Prote	TH EXPLORATION LLC	1/8+	905	561	N/A	N/A	N/A	N/A
10*47051.318.33	R 9-12-29	J RONALD FOX	<u></u>		TH EXPLORATION LLC	1/8+	905	565	N/A	N/A	N/A	N/A
10*47051.318.35 10*47051.318.36	R 9-12-29			parti ntal	TH EXPLORATION LLC	1/8+	905	573	N/A	N/A	N/A	N/A
	R 9-12-29	DANNY CARMICHAEL III	₩.	ie je	TH EXPLORATION LLC	1/8+	905	576	N/A	N/A	N/A	N/A
10*47051.318.4	R 9-12-29	MART ELISE CAMP		WV De	TH EXPLORATION LLC	1/8+	905	557	N/A	N/A	N/A	N/A
10*47051.318.56			AP Ho	. ≶. <u>₽</u>	TH EXPLORATION LLC	1/8+	905	614	N/A	N/A	N/A	N/A
10*47051.318.9	R 9-12-29		ō	, E	TH EXPLORATION LLC	1/8+	905	545	N/A	N/A	N/A	N/A
10*47051.311.0	5 9-12-23	MICHAEL J GUNTO AND ROSEMARY GUNTO		ш	TH EXPLORATION LLC	1/8+	905	16	N/A	N/A	N/A	N/A
10*47051.140.1	T 9-12-32				TH EXPLORATION LLC TH EXPLORATION LLC	1/8+ 1/8+	866 873	318 501	N/A N/A	N/A N/A	N/A	N/A
10*47051.140.2	T 9-12-32 U 9-12-21				TH EXPLORATION LLC	1/8+	866	318	N/A N/A	N/A	N/A N/A	N/A N/A
10*47051.140.1 10*47051.140.2	U 9-12-21				TH EXPLORATION LLC	1/8+	873	501	N/A	N/A	N/A	N/A N/A
10*47051.140.1	V 9-12-33	DAVID P CHAPMAN & DEBORAH BORCK-CHAPMAN			TH EXPLORATION LLC	1/8+	866	318	N/A	N/A	N/A	N/A
10*47051.140.2	V 9-12-33				TH EXPLORATION LLC	1/8+	873	501	N/A	N/A	N/A	N/A
10*16402	W 9-15-4	VALIE L WAGNER			TH EXPLORATION LLC	1/8+	921	464	N/A	N/A	N/A	N/A
10*16421	W 9-15-4	SAMUEL EDGAR LEWIS AND ELIZABETH LEWIS			TH EXPLORATION LLC	1/8+	921	449	N/A	N/A	N/A	N/A
10*16491	W 9-15-4	BELA N WELLENREITER			TH EXPLORATION LLC	1/8+	921	467	N/A	N/A	N/A	N/A
10*17325	W 9-15-4	PHYLLIS ADAMS AND JOSEPH ADAMS			TH EXPLORATION LLC	1/8+	909	520	N/A	N/A	N/A	N/A
10*17341	W 9-15-4	JUDITH V RICHARDSON AND DENNIS L ROBICHAUD			TH EXPLORATION LLC	1/8+	921	456	N/A	N/A	N/A	N/A
10*17412	W 9-15-4	CHARLES L SHILLITO			TH EXPLORATION LLC	1/8+	921	458	N/A	N/A	N/A	N/A
10*17439	W 9-15-4	WILLARD D MCCALL JR AND ADELE HUEY MCCALL			TH EXPLORATION LLC	1/8+	921	454	N/A	N/A	N/A	N/A
10*17509	W 9-15-4	BRIAN A MCCALL			TH EXPLORATION LLC	1/8+	921	451	N/A	N/A	N/A	N/A
10*17525	W 9-15-4	PAUL W STIFEL AND MARY M GROVER-STIFEL			TH EXPLORATION LLC	1/8+	921	460	N/A	N/A	N/A	N/A
10*18294	W 9-15-4	MARY M AND WINFRED K MARTIN			TH EXPLORATION LLC	1/8+	929	342	N/A	N/A	N/A	N/A
10*22089	W 9-15-4	MARCIA A LUKE			TH EXPLORATION LLC	1/8+	961	333	N/A	N/A	N/A	N/A
10*22108	W 9-15-4	KATHLEEN A MCNEILL AND MICHAEL MCNEILL			TH EXPLORATION LLC	1/8+	961	511	N/A	N/A	N/A	N/A
10*22124	W 9-15-4	WILLIAM B EVENS JR AND PENNY EVENS			TH EXPLORATION LLC	1/8+	PENDI	NG	N/A	N/A	N/A	N/A
10*22124 10*22257	W 9-15-4 W 9-15-4	WILLIAM B EVENS JR AND PENNY EVENS CHARLES F ALLEY TRUST			TH EXPLORATION LLC TH EXPLORATION LLC	1/8+ 1/8+	PENDI PENDI	NG NG	N/A N/A	N/A N/A	N/A N/A	N/A N/A
10*22124 10*22257 10*22380	W 9-15-4 W 9-15-4 W 9-15-4	WILLIAM B EVENS JR AND PENNY EVENS CHARLES F ALLEY TRUST JUDITH S KNIGHT			TH EXPLORATION LLC TH EXPLORATION LLC TH EXPLORATION LLC	1/8+ 1/8+ 1/8+	PENDI PENDI 962	NG NG 276	N/A N/A N/A	N/A N/A N/A	N/A N/A N/A	N/A N/A N/A
10*22124 10*22257 10*22380 10*47051.318.46	W 9-15-4 W 9-15-4 W 9-15-4 W 9-15-4	WILLIAM B EVENS JR AND PENNY EVENS CHARLES F ALLEY TRUST JUDITH S KNIGHT CAROL L BOBBY AND DONALD J BOBBY			TH EXPLORATION LLC TH EXPLORATION LLC TH EXPLORATION LLC TH EXPLORATION LLC	1/8+ 1/8+ 1/8+ 1/8+	PENDI PENDI 962 905	NG NG 276 603	N/A N/A N/A N/A	N/A N/A N/A N/A	N/A N/A N/A N/A	N/A N/A N/A N/A
10*22124 10*22257 10*22380 10*47051.318.46 10*47051.318.48	W 9-15-4 W 9-15-4 W 9-15-4 W 9-15-4 W 9-15-4	WILLIAM B EVENS JR AND PENNY EVENS CHARLES F ALLEY TRUST JUDITH S KNIGHT CAROL L BOBBY AND DONALD J BOBBY DEBORAH SUE KYLE 231 EAST 24TH AVENUE			TH EXPLORATION LLC	1/8+ 1/8+ 1/8+ 1/8+ 1/8+	PENDI PENDI 962 905 905	NG NG 276 603 600	N/A N/A N/A N/A N/A	N/A N/A N/A N/A N/A	N/A N/A N/A N/A N/A	N/A N/A N/A N/A
10*22124 10*22257 10*22380 10*47051.318.46 10*47051.318.48 10*15752	W 9-15-4 W 9-15-4 W 9-15-4 W 9-15-4 W 9-15-4 X 9-15-3	WILLIAM B EVENS JR AND PENNY EVENS CHARLES F ALLEY TRUST JUDITH S KNIGHT CAROL L BOBBY AND DONALD J BOBBY DEBORAH SUE KYLE 231 EAST 24TH AVENUE KIM O CHAMBERS AND DEBRA CHAMBERS			TH EXPLORATION LLC	1/8+ 1/8+ 1/8+ 1/8+ 1/8+	PENDI PENDI 962 905 905 906	NG NG 276 603 600 258	N/A N/A N/A N/A N/A N/A	N/A N/A N/A N/A N/A N/A	N/A N/A N/A N/A N/A N/A	N/A N/A N/A N/A N/A N/A
10*22124 10*22257 10*22380 10*47051.318.46 10*47051.318.48 10*15752 10*16017	W 9-15-4 W 9-15-4 W 9-15-4 W 9-15-4 X 9-15-3 X 9-15-3	WILLIAM B EVENS JR AND PENNY EVENS CHARLES F ALLEY TRUST JUDITH S KNIGHT CAROL L BOBBY AND DONALD J BOBBY DEBORAH SUE KYLE 231 EAST 24TH AVENUE KIM O CHAMBERS AND DEBRA CHAMBERS FLOYD A MCFADDEN			TH EXPLORATION LLC	1/8+ 1/8+ 1/8+ 1/8+ 1/8+	PENDI PENDI 962 905 905	NG NG 276 603 600	N/A N/A N/A N/A N/A	N/A N/A N/A N/A N/A	N/A N/A N/A N/A N/A N/A	N/A N/A N/A N/A N/A N/A
10*22124 10*22257 10*22380 10*47051.318.46 10*47051.318.48 10*15752 10*16017	W 9-15-4 W 9-15-4 W 9-15-4 W 9-15-4 X 9-15-3 X 9-15-3 X 9-15-3	WILLIAM B EVENS JR AND PENNY EVENS CHARLES F ALLEY TRUST JUDITH S KNIGHT CAROL L BOBBY AND DONALD J BOBBY DEBORAH SUE KYLE 231 EAST 24TH AVENUE KIM O CHAMBERS AND DEBRA CHAMBERS			TH EXPLORATION ILC	1/8+ 1/8+ 1/8+ 1/8+ 1/8+ 1/8+	PENDI PENDI 962 905 905 906 906	NG 276 603 600 258 260	N/A N/A N/A N/A N/A N/A	N/A N/A N/A N/A N/A N/A	N/A N/A N/A N/A N/A N/A	N/A N/A N/A N/A N/A N/A
10*22124 10*22257 10*22380 10*47051.318.46 10*47051.318.48 10*15752 10*16017	W 9-15-4 W 9-15-4 W 9-15-4 W 9-15-4 X 9-15-3 X 9-15-3	WILLIAM B EVENS JR AND PENNY EVENS CHARLES F ALLEY TRUST JUDITH S KNIGHT CAROL L BOBBY AND DONALD J BOBBY DEBORAH SUE KYLE 231 EAST 24TH AVENUE KIM O CHAMBERS AND DEBRA CHAMBERS FLOYD A MCFADDEN BARBARA MCFADDEN ALBRIGHT			TH EXPLORATION ILC	1/8+ 1/8+ 1/8+ 1/8+ 1/8+ 1/8+ 1/8+	PENDI PENDI 962 905 905 906 906	NG 276 603 600 258 260	N/A N/A N/A N/A N/A N/A N/A	N/A N/A N/A N/A N/A N/A N/A	N/A N/A N/A N/A N/A N/A N/A	N/A N/A N/A N/A N/A N/A N/A
10*22124 10*22257 10*22380 10*47051.318.46 10*47051.318.48 10*15752 10*16017 10*16018 10*16143	W 9-15-4 W 9-15-4 W 9-15-4 W 9-15-4 W 9-15-3 X 9-15-3 X 9-15-3 X 9-15-3	WILLIAM B EVENS JR AND PENNY EVENS CHARLES F ALLEY TRUST JUDITH S KNIGHT CAROL L BOBBY AND DONALD J BOBBY DEBORAH SUE KYLE 231 EAST 24TH AVENUE KIM O CHAMBERS AND DEBRA CHAMBERS FLOYD A MCFADDEN BARBARA MCFADDEN BARBARA MCFADDEN ALBRIGHT MARY LOU CHAMBERS			TH EXPLORATION ILC	1/8+ 1/8+ 1/8+ 1/8+ 1/8+ 1/8+ 1/8+ 1/8+	PENDI PENDI 962 905 905 906 906 906	NG 276 603 600 258 260 262	N/A N/A N/A N/A N/A N/A N/A N/A	N/A N/A N/A N/A N/A N/A N/A N/A	N/A N/A N/A N/A N/A N/A N/A	N/A N/A N/A N/A N/A N/A N/A
10*22124 10*22257 10*22380 10*47051.318.46 10*47051.318.48 10*15752 10*16017 10*16018 10*16143 10*16144	W 9-15-4 W 9-15-4 W 9-15-4 W 9-15-4 X 9-15-3 X 9-15-3 X 9-15-3 X 9-15-3 X 9-15-3	WILLIAM B EVENS JR AND PENNY EVENS CHARLES F ALLEY TRUST JUDITH S KNIGHT CAROL L BOBBY AND DONALD J BOBBY DEBORAH SUE KYLE 231 EAST 24TH AVENUE KIM O CHAMBERS AND DEBRA CHAMBERS FLOYD A MCFADDEN BARBARA MCFADDEN BARBARA MCFADDEN ALBRIGHT MARY LOU CHAMBERS PATTIE S MADRID			TH EXPLORATION ILC	1/8+ 1/8+ 1/8+ 1/8+ 1/8+ 1/8+ 1/8+ 1/8+	PENDI PENDI 962 905 905 906 906 906 906	NG 276 603 600 258 260 262 276 278	N/A N/A N/A N/A N/A N/A N/A N/A N/A	N/A N/A N/A N/A N/A N/A N/A N/A	N/A N/A N/A N/A N/A N/A N/A N/A	N/A N/A N/A N/A N/A N/A N/A N/A
10*22124 10*22257 10*22380 10*47051.318.46 10*47051.318.48 10*15752 10*16017 10*16018 10*16143 10*16144 10*16180	W 9-15-4 W 9-15-4 W 9-15-4 W 9-15-4 X 9-15-3 X 9-15-3 X 9-15-3 X 9-15-3 X 9-15-3	WILLIAM B EVENS JR AND PENNY EVENS CHARLES F ALLEY TRUST JUDITH S KNIGHT CAROL L BOBBY AND DONALD J BOBBY DEBORAH SUE KYLE 231 EAST 24TH AVENUE KIM O CHAMBERS AND DEBRA CHAMBERS FLOYD A MCFADDEN BLOYD A MCFADDEN HARRY LOU CHAMBERS PATTIE S MADRID LARRY L CHAMBERS	RT ALBERT 1	TRUSTEES	TH EXPLORATION ILC	1/8+ 1/8+ 1/8+ 1/8+ 1/8+ 1/8+ 1/8+ 1/8+	PENDI PENDI 962 905 906 906 906 906 906 906 906	NG 276 603 600 258 260 262 276 278 280 281	N/A N/A N/A N/A N/A N/A N/A N/A N/A	N/A N/A N/A N/A N/A N/A N/A N/A N/A	N/A N/A N/A N/A N/A N/A N/A N/A N/A	N/A N/A N/A N/A N/A N/A N/A N/A N/A
10*22124 10*22257 10*22380 10*47051.318.46 10*47051.318.48 10*15752 10*16017 10*16018 10*16143 10*16144 10*16180 10*16181	W 9-15-4 W 9-15-4 W 9-15-4 W 9-15-3 X 9-15-3	WILLIAM B EVENS JR AND PENNY EVENS CHARLES F ALLEY TRUST JUDITH S KNIGHT CAROL L BOBBY AND DONALD J BOBBY DEBORAH SUE KYLE 231 EAST 24TH AVENUE KIM O CHAMBERS AND DEBRA CHAMBERS FLOYD A MCFADDEN BARBARA MCFADDEN ALBRIGHT MARY LOU CHAMBERS PATTIE S MADRID LARRY L CHAMBERS NORMA CHRISTINE WHIPP AND GERALD WAYNE BLACK	RT ALBERT 1	TRUSTEES	TH EXPLORATION ILC	1/8+ 1/8+ 1/8+ 1/8+ 1/8+ 1/8+ 1/8+ 1/8+	PENDI PENDI 962 905 905 906 906 906 906 906 906 906 906	NG 276 603 600 258 260 262 276 278 280 281 283 287	N/A N/A N/A N/A N/A N/A N/A N/A N/A N/A	N/A N/A N/A N/A N/A N/A N/A N/A N/A N/A	N/A N/A N/A N/A N/A N/A N/A N/A N/A N/A	N/A N/A N/A N/A N/A N/A N/A N/A N/A N/A
10*22124 10*22257 10*22380 10*47051.318.46 10*47051.318.48 10*15752 10*16017 10*16018 10*16144 10*16180 10*16181 10*16182	W 9-15-4 W 9-15-4 W 9-15-4 W 9-15-3 X 9-15-3	WILLIAM B EVENS JR AND PENNY EVENS CHARLES F ALLEY TRUST JUDITH S KNIGHT CAROL L BOBBY AND DONALD J BOBBY DEBORAH SUE KYLE 231 EAST 24TH AVENUE KIM O CHAMBERS AND DEBRA CHAMBERS FLOYD A MCFADDEN BARBARA MCFADDEN ALBRIGHT MARY LOU CHAMBERS PATTIE S MADRID LARRY L CHAMBERS NORMA CHRISTINE WHIPP AND GERALD WAYNE BLACK FIRST CHRISTIAN CHURCH OF MOUNDSVILLE BY ROGER FRANCIS AND ROBE ANGELA L OLDFIELD AND KENNETH W OLDFIELD JOHN A SHUTZ AND CYNTHIA J SHUTZ	RT ALBERT T	TRUSTEES	TH EXPLORATION ILC	1/8+ 1/8+ 1/8+ 1/8+ 1/8+ 1/8+ 1/8+ 1/8+	PENDI PENDI 962 905 905 906 906 906 906 906 906 906 906	NG 276 603 600 258 260 262 276 278 280 281 283 287 291	N/A N/A N/A N/A N/A N/A N/A N/A N/A N/A	N/A N/A N/A N/A N/A N/A N/A N/A N/A N/A	N/A	N/A N/A N/A N/A N/A N/A N/A N/A N/A N/A
10*22124 10*22257 10*22380 10*47051.318.46 10*47051.318.48 10*15752 10*16017 10*16018 10*16143 10*16144 10*16181 10*16181 10*16182 10*16239 10*16285 10*16441	W 9-15-4 W 9-15-4 W 9-15-4 W 9-15-3 X 9-15-3	WILLIAM B EVENS JR AND PENNY EVENS CHARLES F ALLEY TRUST JUDITH S KNIGHT CAROL L BOBBY AND DONALD J BOBBY DEBORAH SUE KYLE 231 EAST 24TH AVENUE KIM O CHAMBERS AND DEBRA CHAMBERS FLOYD A MCFADDEN BARBARA MCFADDEN ALBRIGHT MARY LOU CHAMBERS PATTIE S MADRID LARRY L CHAMBERS NORMA CHRISTINE WHIPP AND GERALD WAYNE BLACK FIRST CHRISTIAN CHURCH OF MOUNDSVILLE BY ROGER FRANCIS AND ROBE ANGELA L OLDFIELD AND KENNETH W OLDFIELD JOHN A SHUTZ AND CYNTHIA J SHUTZ GEORGE FRANKLIN AND NANCY ANN REED	RT ALBERT 1	TRUSTEES	TH EXPLORATION ILC	1/8+ 1/8+ 1/8+ 1/8+ 1/8+ 1/8+ 1/8+ 1/8+	PENDI PENDI 962 905 905 906 906 906 906 906 906 906 906 906 906	NG 276 603 600 258 260 262 276 278 280 281 283 287 291 619	N/A N/A N/A N/A N/A N/A N/A N/A N/A N/A	N/A N/A N/A N/A N/A N/A N/A N/A N/A N/A	N/A	N/A N/A N/A N/A N/A N/A N/A N/A N/A N/A
10*22124 10*22257 10*22380 10*47051.318.46 10*47051.318.48 10*15752 10*16017 10*16018 10*16143 10*16144 10*16180 10*16181 10*16182 10*16239 10*16285 10*16441 10*16442	W 9-15-4 W 9-15-4 W 9-15-4 W 9-15-3 X 9-15-3	WILLIAM B EVENS JR AND PENNY EVENS CHARLES F ALLEY TRUST JUDITH S KNIGHT CAROL L BOBBY AND DONALD J BOBBY DEBORAH SUE KYLE 231 EAST 24TH AVENUE KIM O CHAMBERS AND DEBRA CHAMBERS FLOYD A MCFADDEN BARBARA MCFADDEN ALBRIGHT MARY LOU CHAMBERS PATTIE S MADRID LARRY L CHAMBERS NORMA CHRISTINE WHIPP AND GERALD WAYNE BLACK FIRST CHRISTINE WHIPP AND GERALD WAYNE BLACK FIRST CHRISTIAN CHURCH OF MOUNDSVILLE BY ROGER FRANCIS AND ROBE ANGELA L OLDFIELD AND KENNETH W OLDFIELD JOHN A SHUTZ AND CYNTHIA J SHUTZ GEORGE FRANKLIN AND NANCY ANN REED FRED T AND JERRY L CHAMBERS	RT ALBERT 1	TRUSTEES	TH EXPLORATION ILC	1/8+ 1/8+ 1/8+ 1/8+ 1/8+ 1/8+ 1/8+ 1/8+	PENDI PENDI 962 905 905 906 906 906 906 906 906 906 906 906 906	NG 276 603 600 258 260 262 276 278 280 281 283 287 291 619 174	N/A	N/A	N/A	N/A N/A N/A N/A N/A N/A N/A N/A N/A N/A
10*22124 10*22257 10*22380 10*47051.318.46 10*47051.318.48 10*15752 10*16017 10*16018 10*16144 10*16180 10*16181 10*16182 10*16239 10*16285 10*16441 10*16442 10*16443	W 9-15-4 W 9-15-4 W 9-15-4 W 9-15-3 X 9-15-3	WILLIAM B EVENS JR AND PENNY EVENS CHARLES F ALLEY TRUST JUDITH S KNIGHT CAROL L BOBBY AND DONALD J BOBBY DEBORAH SUE KYLE 231 EAST 24TH AVENUE KIM O CHAMBERS AND DEBRA CHAMBERS FLOYD A MCFADDEN BARBARA MCFADDEN ALBRIGHT MARY LOU CHAMBERS PATTIE S MADRID LARRY L CHAMBERS NORMA CHRISTINE WHIPP AND GERALD WAYNE BLACK FIRST CHRISTIAN CHURCH OF MOUNDSVILLE BY ROGER FRANCIS AND ROBE ANGELA L OLDFIELD AND KENNETH W OLDFIELD JOHN A SHUTZ AND CYNTHIA J SHUTZ GEORGE FRANKLIN AND NANCY ANN REED FRED T AND JERRY L CHAMBERS BARBARA BROWN CHAMBERS	RT ALBERT 1	TRUSTEES	TH EXPLORATION ILC	1/8+ 1/8+ 1/8+ 1/8+ 1/8+ 1/8+ 1/8+ 1/8+	PENDI PENDI 962 905 905 906 906 906 906 906 906 906 906 906 906	NG 276 603 600 258 260 262 276 278 280 281 283 287 291 619 174 6621	N/A	N/A	N/A	N/A N/A N/A N/A N/A N/A N/A N/A N/A N/A
10*22124 10*22257 10*22380 10*47051.318.46 10*47051.318.48 10*15752 10*16017 10*16018 10*16144 10*16180 10*16181 10*16239 10*16285 10*16241 10*16441 10*16442 10*16443 10*16444	W 9-15-4 W 9-15-4 W 9-15-4 W 9-15-3 X 9-15-3	WILLIAM B EVENS JR AND PENNY EVENS CHARLES F ALLEY TRUST JUDITH S KNIGHT CAROL L BOBBY AND DONALD J BOBBY DEBORAH SUE KYLE 231 EAST 24TH AVENUE KIM O CHAMBERS AND DEBRA CHAMBERS FLOYD A MCFADDEN BARBARA MCFADDEN ALBRIGHT MARY LOU CHAMBERS PATTIE S MADRID LARRY L CHAMBERS NORMA CHRISTINE WHIPP AND GERALD WAYNE BLACK FIRST CHRISTIAN CHURCH OF MOUNDSVILLE BY ROGER FRANCIS AND ROBE ANGELA L OLDFIELD AND KENNETH W OLDFIELD JOHN A SHUTZ AND CYNTHIA J SHUTZ GEORGE FRANKLIN AND NANCY ANN REED FRED T AND JERRY L CHAMBERS BARBARA BROWN CHAMBERS CATHERINE ELLEN CHAMBERS	RT ALBERT 1	TRUSTEES	TH EXPLORATION ILC	1/8+ 1/8+ 1/8+ 1/8+ 1/8+ 1/8+ 1/8+ 1/8+	PENDI PENDI 962 905 905 906 906 906 906 906 906 906 906 906 906	NG 276 603 600 258 260 262 276 278 280 281 283 287 291 619 174 6621 623	N/A	N/A	N/A	N/A N/A N/A N/A N/A N/A N/A N/A N/A N/A
10*22124 10*22257 10*22380 10*47051.318.46 10*47051.318.48 10*15752 10*16017 10*16018 10*16143 10*16180 10*16181 10*16182 10*16239 10*16239 10*16244 10*16441 10*16442 10*16443 10*16444 10*16445	W 9-15-4 W 9-15-4 W 9-15-4 W 9-15-3 X 9-15-3	WILLIAM B EVENS JR AND PENNY EVENS CHARLES F ALLEY TRUST JUDITH S KNIGHT CAROL L BOBBY AND DONALD J BOBBY DEBORAH SUE KYLE 231 EAST 24TH AVENUE KIM O CHAMBERS AND DEBRA CHAMBERS FLOYD A MCFADDEN BARBARA MCFADDEN ALBRIGHT MARY LOU CHAMBERS PATTIE S MADRID LARRY L CHAMBERS NORMA CHRISTINE WHIPP AND GERALD WAYNE BLACK FIRST CHRISTIAN CHURCH OF MOUNDSVILLE BY ROGER FRANCIS AND ROBE ANGELA L OLDFIELD AND KENNETH W OLDFIELD JOHN A SHUTZ AND CYNTHIA J SHUTZ GEORGE FRANKLIN AND NANCY ANN REED FRED T AND JERRY L CHAMBERS BARBARA BROWN CHAMBERS CATHERINE ELLEN CHAMBERS DOUGLAS C AND GWENDLYN D LEWTON	RT ALBERT 1	TRUSTEES	TH EXPLORATION ILC	1/8+ 1/8+ 1/8+ 1/8+ 1/8+ 1/8+ 1/8+ 1/8+	PENDI PENDI 962 905 905 906 906 906 906 906 906 906 906 906 906	NG 276 603 600 258 260 262 276 278 280 281 283 287 291 619 174 6621 6623 123	N/A	N/A	N/A	N/A N/A N/A N/A N/A N/A N/A N/A N/A N/A
10*22124 10*22257 10*22380 10*47051.318.46 10*47051.318.48 10*15752 10*16018 10*16143 10*16144 10*16181 10*16182 10*16239 10*16285 10*16441 10*16442 10*16443 10*16444	W 9-15-4 W 9-15-4 W 9-15-4 W 9-15-3 X 9-15-3	WILLIAM B EVENS JR AND PENNY EVENS CHARLES F ALLEY TRUST JUDITH S KNIGHT CAROL L BOBBY AND DONALD J BOBBY DEBORAH SUE KYLE 231 EAST 24TH AVENUE KIM O CHAMBERS AND DEBRA CHAMBERS FLOYD A MCFADDEN BARBARA MCFADDEN ALBRIGHT MARY LOU CHAMBERS PATTIE S MADRID LARRY L CHAMBERS NORMA CHRISTINE WHIPP AND GERALD WAYNE BLACK FIRST CHRISTIAN CHURCH OF MOUNDSVILLE BY ROGER FRANCIS AND ROBE ANGELA L OLDFIELD AND KENNETH W OLDFIELD JOHN A SHUTZ AND CYNTHIA J SHUTZ GEORGE FRANKLIN AND NANCY ANN REED FRED T AND JERRY L CHAMBERS BARBARA BROWN CHAMBERS CATHERINE ELLEN CHAMBERS COTHERINE ELLEN CHAMBERS DOUGLAS C AND GWENDLYN D LEWTON JOHN C AND BARBARA H WINTER	RT ALBERT 1	TRUSTEES	TH EXPLORATION ILC	1/8+ 1/8+ 1/8+ 1/8+ 1/8+ 1/8+ 1/8+ 1/8+	PENDI PENDI 962 905 905 906 906 906 906 906 906 906 906 906 906	NG NG 276 603 600 258 260 262 276 278 280 281 283 287 291 619 174 621 623 123 178	N/A	N/A	N/A	N/A N/A N/A N/A N/A N/A N/A N/A N/A N/A
10*22124 10*22257 10*22380 10*47051.318.46 10*47051.318.48 10*15752 10*16017 10*16018 10*16143 10*16144 10*16180 10*16181 10*16182 10*16239 10*16239 10*16241 10*16441 10*16441 10*16442 10*16443 10*16443 10*16444	W 9-15-4 W 9-15-4 W 9-15-4 W 9-15-3 X 9-15-3	WILLIAM B EVENS JR AND PENNY EVENS CHARLES F ALLEY TRUST JUDITH S KNIGHT CAROL L BOBBY AND DONALD J BOBBY DEBORAH SUE KYLE 231 EAST 24TH AVENUE KIM O CHAMBERS AND DEBRA CHAMBERS FLOYD A MCFADDEN BARBARA MCFADDEN ALBRIGHT MARY LOU CHAMBERS PATTIE S MADRID LARRY L CHAMBERS NORMA CHRISTINE WHIPP AND GERALD WAYNE BLACK FIRST CHRISTIAN CHURCH OF MOUNDSVILLE BY ROGER FRANCIS AND ROBE ANGELA L OLDFIELD AND KENNETH W OLDFIELD JOHN A SHUTZ AND CYNTHIA J SHUTZ GEORGE FRANKLIN AND NANCY ANN REED FRED T AND JERRY L CHAMBERS BARBARA BROWN CHAMBERS CATHERINE ELLEN CHAMBERS DOUGLAS C AND GWENDLYN D LEWTON JOHN C AND BARBARA H WINTER DAVID ALAN WILKINSON AND PATRICIA LYNN WILKINSON	RT ALBERT 1	TRUSTEES	TH EXPLORATION ILC	1/8+ 1/8+ 1/8+ 1/8+ 1/8+ 1/8+ 1/8+ 1/8+	PENDI PENDI 962 905 905 906 906 906 906 906 906 906 906 924 924 924 924 924 924	NG NG 276 603 600 258 260 262 276 278 280 281 283 287 291 619 174 621 623 178 180	N/A	N/A	N/A	N/A N/A N/A N/A N/A N/A N/A N/A N/A N/A
10*22124 10*22257 10*22380 10*47051.318.46 10*47051.318.48 10*15752 10*16017 10*16018 10*16143 10*16180 10*16181 10*16182 10*16239 10*16285 10*16285 10*16441 10*16442 10*16443 10*16443 10*16445 10*16448 10*16448	W 9-15-4 W 9-15-4 W 9-15-4 W 9-15-3 X 9-15-3	WILLIAM B EVENS JR AND PENNY EVENS CHARLES F ALLEY TRUST JUDITH S KNIGHT CAROL L BOBBY AND DONALD J BOBBY DEBORAH SUE KYLE 231 EAST 24TH AVENUE KIM O CHAMBERS AND DEBRA CHAMBERS FLOYD A MCFADDEN BARBARA MCFADDEN ALBRIGHT MARY LOU CHAMBERS PATTIE S MADRID LARRY L CHAMBERS NORMA CHRISTINE WHIPP AND GERALD WAYNE BLACK FIRST CHRISTIAN CHURCH OF MOUNDSVILLE BY ROGER FRANCIS AND ROBE ANGELA L OLDFIELD AND KENNETH W OLDFIELD JOHN A SHUTZ AND CYNTHIA J SHUTZ GEORGE FRANKLIN AND NANCY ANN REED FRED T AND JERRY L CHAMBERS BARBARA BROWN CHAMBERS CATHERINE ELLEN CHAMBERS DOUGLAS C AND GWENDLYN D LEWTON JOHN C AND BARBARA H WINTER DAVID ALAN WILKINSON AND PATRICIA LYNN WILKINSON WILLIAM H AND MERRY C COTTON	RT ALBERT 1	TRUSTEES	TH EXPLORATION ILC	1/8+ 1/8+ 1/8+ 1/8+ 1/8+ 1/8+ 1/8+ 1/8+	PENDI PENDI 962 905 905 906 906 906 906 906 906 906 906 906 906	NG NG 276 603 600 258 260 262 276 278 280 281 283 287 291 619 174 621 623 123 178	N/A	N/A	N/A	N/A N/A N/A N/A N/A N/A N/A N/A N/A N/A
10*22124 10*22257 10*22380 10*47051.318.46 10*47051.318.48 10*15752 10*16017 10*16018 10*16144 10*16180 10*16181 10*16182 10*16239 10*16239 10*16285 10*16441 10*16442 10*16443 10*16444 10*16445 10*16445 10*16486 10*16486 10*16490 10*16540	W 9-15-4 W 9-15-4 W 9-15-4 W 9-15-3 X 9-15-3	WILLIAM B EVENS JR AND PENNY EVENS CHARLES F ALLEY TRUST JUDITH S KNIGHT CAROL L BOBBY AND DONALD J BOBBY DEBORAH SUE KYLE 231 EAST 24TH AVENUE KIM O CHAMBERS AND DEBRA CHAMBERS FLOYD A MCFADDEN BARBARA MCFADDEN ALBRIGHT MARY LOU CHAMBERS PATTIE S MADRID LARRY L CHAMBERS NORMA CHRISTINE WHIPP AND GERALD WAYNE BLACK FIRST CHRISTIAN CHURCH OF MOUNDSVILLE BY ROGER FRANCIS AND ROBE ANGELA L OLDFIELD AND KENNETH W OLDFIELD JOHN A SHUTZ AND CYNTHIA J SHUTZ GEORGE FRANKLIN AND NANCY ANN REED FRED T AND JERRY L CHAMBERS BARBARA BROWN CHAMBERS BARBARA BROWN CHAMBERS CATHERINE ELLEN CHAMBERS DOUGLAS C AND GWENDLYN D LEWTON JOHN C AND BARBARA H WINTER DAVID ALAN WILKINSON AND PATRICIA LYNN WILKINSON WILLIAM H AND MERRY C COTTON JAMES A WINTER AND CONNIE G WINTER	RT ALBERT 1	TRUSTEES	TH EXPLORATION ILC	1/8+ 1/8+ 1/8+ 1/8+ 1/8+ 1/8+ 1/8+ 1/8+	PENDI PENDI 962 905 905 906 906 906 906 906 906 906 906 924 924 924 924 924 924 924	NG 276 603 600 258 260 262 276 278 280 281 283 287 291 619 174 621 623 123 178 180 176	N/A	N/A	N/A	N/A N/A N/A N/A N/A N/A N/A N/A N/A N/A
10*22124 10*22257 10*22380 10*47051.318.46 10*47051.318.48 10*15752 10*16017 10*16018 10*16144 10*16181 10*16182 10*16239 10*16285 10*16285 10*16441 10*16442 10*16443 10*16443 10*16445 10*16445 10*16486 10*16490 10*16540 10*16580	W 9-15-4 W 9-15-4 W 9-15-4 W 9-15-3 X 9-15-3	WILLIAM B EVENS JR AND PENNY EVENS CHARLES F ALLEY TRUST JUDITH S KNIGHT CAROL L BOBBY AND DONALD J BOBBY DEBORAH SUE KYLE 231 EAST 24TH AVENUE KIM O CHAMBERS AND DEBRA CHAMBERS FLOYD A MCFADDEN BARBARA MCFADDEN ALBRIGHT MARY LOU CHAMBERS PATTIE S MADRID LARRY L CHAMBERS NORMA CHRISTINE WHIPP AND GERALD WAYNE BLACK FIRST CHRISTIAN CHURCH OF MOUNDSVILLE BY ROGER FRANCIS AND ROBE ANGELA L OLDFIELD AND KENNETH W OLDFIELD JOHN A SHUTZ AND CYNTHIA J SHUTZ GEORGE FRANKLIN AND NANCY ANN REED FRED T AND JERRY L CHAMBERS BARBARA BROWN CHAMBERS CATHERINE ELLEN CHAMBERS COUGLAS C AND GWENDLYN D LEWTON JOHN C AND BARBARA H WINTER DAVID ALAN WILKINSON AND PATRICIA LYNN WILKINSON WILLIAM H AND MERRY C COTTON JAMES A WINTER AND CONNIE G WINTER	RT ALBERT 1	TRUSTEES	TH EXPLORATION ILC	1/8+ 1/8+ 1/8+ 1/8+ 1/8+ 1/8+ 1/8+ 1/8+	PENDI PENDI 962 905 906 906 906 906 906 906 906 906 906 924 924 924 924 924 924 924 924	NG 276 603 600 258 260 262 276 278 280 281 283 287 291 619 174 621 623 178 180 176 184	N/A	N/A	N/A	N/A N/A N/A N/A N/A N/A N/A N/A N/A N/A
10*22124 10*22257 10*22380 10*47051.318.46 10*47051.318.48 10*15752 10*16017 10*16018 10*16144 10*16180 10*16181 10*16182 10*16239 10*16239 10*16285 10*16441 10*16442 10*16443 10*16444 10*16445 10*16445 10*16486 10*16486 10*16490 10*16540	W 9-15-4 W 9-15-4 W 9-15-4 X 9-15-3	WILLIAM B EVENS JR AND PENNY EVENS CHARLES F ALLEY TRUST JUDITH S KNIGHT CAROL L BOBBY AND DONALD J BOBBY DEBORAH SUE KYLE 231 EAST 24TH AVENUE KIM O CHAMBERS AND DEBRA CHAMBERS FLOYD A MCFADDEN BARBARA MCFADDEN ALBRIGHT MARY LOU CHAMBERS PATTIE S MADRID LARRY L CHAMBERS NORMA CHRISTINE WHIPP AND GERALD WAYNE BLACK FIRST CHRISTIAN CHURCH OF MOUNDSVILLE BY ROGER FRANCIS AND ROBE ANGELA L OLDFIELD AND KENNETH W OLDFIELD JOHN A SHUTZ AND CYNTHIA J SHUTZ GEORGE FRANKLIN AND NANCY ANN REED FRED T AND JERRY L CHAMBERS BARBARA BROWN CHAMBERS CATHERINE ELLEN CHAMBERS CATHERINE ELLEN CHAMBERS DOUGLAS C AND GWENDLYN D LEWTON JOHN C AND BARBARA H WINTER DAVID ALAN WILKINSON AND PATRICIA LYNN WILKINSON WILLIAM H AND MERRY C COTTON JAMES A WINTER AND CONNIE G WINTER HAROLD C MCFADDEN RONALD J AND JENNIFER CHAMBERS FICCA	RT ALBERT 1	TRUSTEES	TH EXPLORATION ILC	1/8+ 1/8+ 1/8+ 1/8+ 1/8+ 1/8+ 1/8+ 1/8+	PENDI PENDI 962 905 906 906 906 906 906 906 906 906 924 924 924 924 924 924 924 924 924	NG 276 603 600 258 260 262 276 278 280 281 283 287 291 619 174 621 623 123 178 180 176 184 480	N/A	N/A	N/A	N/A N/A N/A N/A N/A N/A N/A N/A N/A N/A

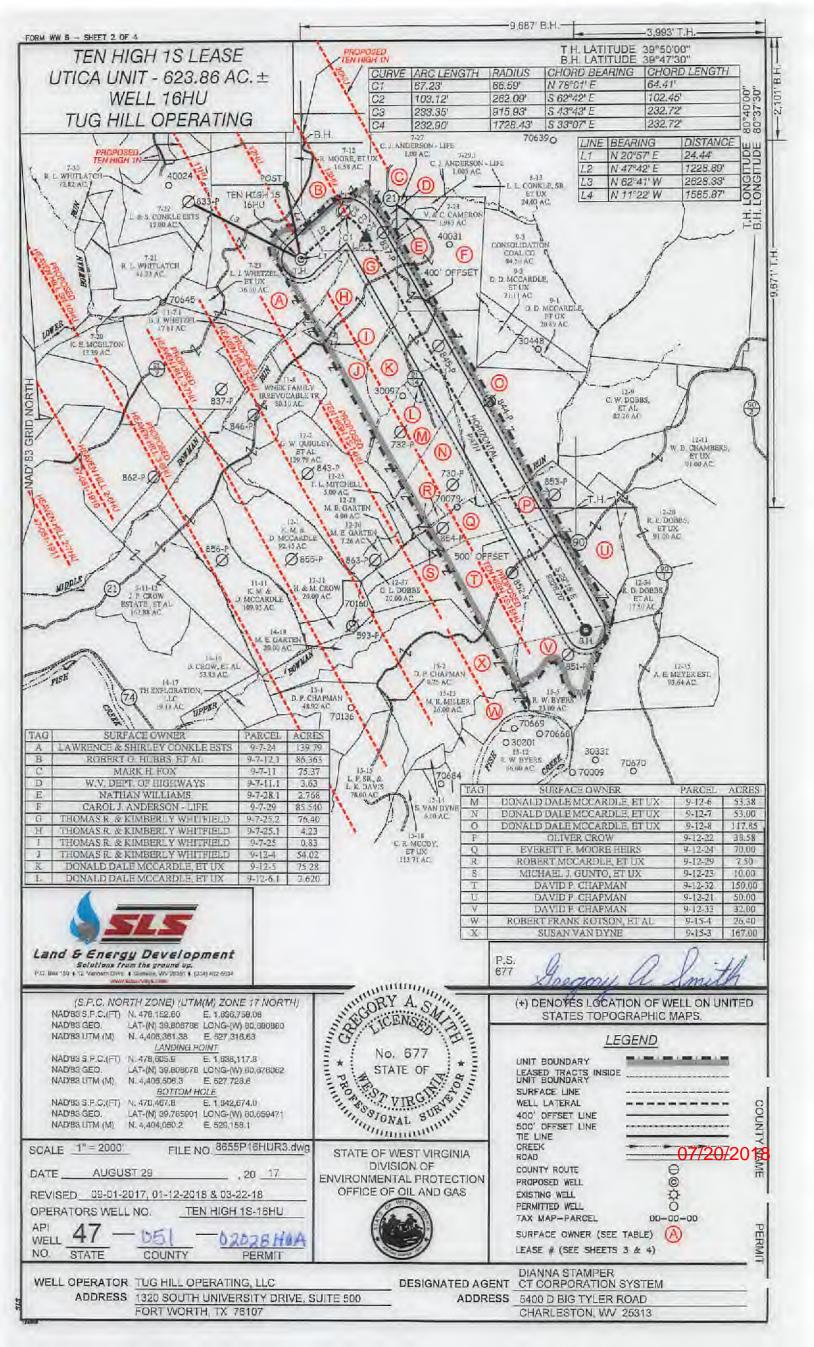
9											
10*16733	X 9-15-3	SARAH L BISHOP			_	TH EXPLORATION LLC	1/8	R+	924	172	
10*16835	X 9-15-3	ERNEST CARL AUGUSTINE JR			2	TH EXPLORATION LLC	1/8		924	188	
10*16948	X 9-15-3	FREDERICK M LEWTON	SS SS		ਝੜ	TH EXPLORATION LLC	1/8		924	136	
10*16949	X 9-15-3	STEVEN R AND BRIANNE L UTT	RECEIVED Office of Oil and Gas	2018	WV Department of Environmental Protection	TH EXPLORATION LLC	1/8		924	138	
< 10*16950	X 9-15-3	JAY E AND CECILIA E LEWTON	5.5	2	P C	TH EXPLORATION LLC	1/8		924	134	
\	X 9-15-3	RUSSELL D HERVEY	щ	6	ĒΈ	TH EXPLORATION LLC	1/8		924	132	
V 10*16952	X 9-15-3	DONALD T AND JEAN K HOGAN	ᄪ	0 3	z z	TH EXPLORATION LLC	1/8		924	140	
10*16990	X 9-15-3	ROSEMARY H BEAVERS	ပ္ပည္		e e	TH EXPLORATION LLC	1/8		924	152	
10*16992	X 9-15-3	LINDA C ABRAHAM	E 0	∝	으늘	TH EXPLORATION LLC	1/8		924	148	
10*16993	X 9-15-3	JULIA HOOVER	یّ	APR	≥₫	TH EXPLORATION LLC	1/8		924	150	
10*16995	X 9-15-3	DIANE ELSIE RAMSEY	Ď		>.≥	TH EXPLORATION LLC	1/1		924	146	
10*17129	X 9-15-3	ROBERTA JANE PARKINSON	•		ŭ	TH EXPLORATION LLC	1/1		924	142	
10*17131	X 9-15-3	LAURA E TOTTEN AND LONNIE R TOTTEN				TH EXPLORATION LLC	1/3		924	154	
10*17134	X 9-15-3	UNITED CHRISTIAN MISSIONARY SOCIETY				TH EXPLORATION LLC	1/3		924	14	
10*17209	X 9-15-3	GAYLE S SHANNON				TH EXPLORATION LLC	1/3		924	168	
10*17289	X 9-15-3	HAROLD R HUNT JR AND ELIZABETH A HUNT				TH EXPLORATION LLC	1/3		924	170	
10*17396	X 9-15-3	CHRISTINE L KIDD				TH EXPLORATION LLC	1/3		924	158	
10*17413	X 9-15-3	ROBERT M CHAMBERS AND CHARLOTTE A CHAMBERS				TH EXPLORATION LLC	1/3		924	160	
10*17436	X 9-15-3	ANDREW M HOOVER AND DINAH R HOOVER				TH EXPLORATION LLC	1/3		924	156	
10*17448	X 9-15-3	FREDERICK L HERVEY AND CATHY J HERVEY				TH EXPLORATION LLC	1/3		924	162	
10*17452	X 9-15-3	ALAN H & MARY K DEGARMO				TH EXPLORATION LLC	1/3		924	164	
10*17486	X 9-15-3	JOSELYN M KEELY				TH EXPLORATION LLC	1/3		929	364	
10*17487	X 9-15-3	DEBORAH R MOKOSH				TH EXPLORATION LLC	1/3		924	166	
10*17563	X 9-15-3	DONALD L WOOD				TH EXPLORATION LLC	1/		923	523	
10*17617	X 9-15-3	UNITED DISCIPLES OF CHRIST CHURCH				TH EXPLORATION LLC	1/		924	129	
10*17674	X 9-15-3	HOWARD L WOOD AND BETH E WOOD				TH EXPLORATION LLC	1/		923	505	
10*17675	X 9-15-3	GREGORY DEANE WIBLE AND CAROLYN JEAN WIBLE				TH EXPLORATION LLC	1/		923	507	
10*17701	X 9-15-3	SUE ANN WORD				TH EXPLORATION LLC	1/		923	470	
10*17702	X 9-15-3	TAMMY BETH RAMSEY				TH EXPLORATION LLC	1/		925	500	
10*18416	X 9-15-3	BETH W WISHARD & GREG WISHARD				TH EXPLORATION LLC	1/3		932	584	
10*19523	X 9-15-3	CHRISTIAN CHURCH DISCIPLES OF CHRIST				TH EXPLORATION LLC	1/		943	6	
10*19539	X 9-15-3	SUSAN VAN DYNE NKA SUSAN ASTON				TH EXPLORATION LLC	1/		936	505	
10*19946	X 9-15-3	THE ESTATE OF CHARLIN GUDGEL				TH EXPLORATION LLC	1/		948	301	
10*19952	X 9-15-3	THE JOHN C BURNS SUPPLEMENTAL NEEDS TRUST				TH EXPLORATION LLC	1/		948	212	
10*21109	X 9-15-3	WILLIAM JUDSON HERVEY III AND THERESA HERVEY				TH EXPLORATION LLC	1/		953	98	
10*21110	X 9-15-3	JAMES ROBERT HERVEY AND KAREN HERVEY				TH EXPLORATION LLC	1/		953	100	
10*21869	X 9-15-3	DAVID A WEBER AND JUDITH V WEBER				TH EXPLORATION LLC	1/		953	495	
10*21931	X 9-15-3	DONALD M BURNS SUPPLEMENT NEEDS TRUST				TH EXPLORATION LLC	1/		953	491	
10*21932	X 9-15-3	VAUGHN D BURNS SUPPLEMENT NEEDS TRUST				TH EXPLORATION LLC	1/		953	487	
10*22192	X 9-15-3	WILLIAM SHEPHERD AND JERRY LEA SHEPHERD				TH EXPLORATION LLC	1/		954	347	
10*47051.325.1	X 9-15-3	JUDITH A LEWANDOSKY AND ALAN E LEWANDOSKY				TH EXPLORATION LLC	1/		906	225	
10*47051.325.3	X 9-15-3	NICHOLAS D PAVLIK AND GLORIA K PAVLIK				TH EXPLORATION LLC	1/		906	228	
10*47051.325.4	X 9-15-3	JAMES H WHITE AND RITA FRANKS WHITE				TH EXPLORATION LLC	1/		906	230	
10*47051.325.5	X 9-15-3	SAMUEL ALAN MCCORD AND WINIFRED A MCKEE				TH EXPLORATION LLC	-	8+	906	232	
10*47051,325.6	X 9-15-3	THOMAS O MCCORD				TH EXPLORATION LLC		8+	906	235	
10*47051.325.7	X 9-15-3	SHERON JONES				TH EXPLORATION LLC	1/		906	237	
10*47051.325.8	X 9-15-3	RICK PAVLIK				TH EXPLORATION LLC	1/		906	239	
							-4				


N/A	N/A	N/A
N/A	N/A	N/A
N/A	N/A	N/A
N/A	N/A	N/A
N/A	N/A N/A	N/A N/A
N/A	N/A N/A	
N/A	N/A N/A	N/A } N∕a⊤
N/A N/A	N/A	N/A
N/A	N/A	N/A
N/A N/A	N/A N/A	N/A N/A
N/A	N/A	N/A
N/A	N/A N/A	N/A
N/A	N/A N/A	N/A
N/A	N/A N/A	N/A
N/A N/A	N/A	N/A
N/A	N/A	N/A
14/5	11/2	11/1

N/A N/A N/A N/A N/A N/A N/A N/A N/A

N/A N/A

N/A N/A N/A N/A





TEN HIGH 1S LEASE UTICA UNIT - 623.86 AC. ± WELL 16HU TUG HILL OPERATING

têu.	Lease Name or No.	Yag	Parcel.	CH & Gas Boyalty Owners LARRYSEE CONKIE	Depd Boo	254 254
2	10*15863	A.	9-7-24	ADVA CONKLESK	863	311
3 4	10*15664 10*15665	4	9-7-24	TITUTESA ANNE HUGHES BRENDA J WHETZEL	663	343 A35
5	10,12000	A	9.7.24	DANNY SHAWN KERNS AND AMY EYNN KERNS	705	518
6	10*16136	A	97/24	LASATWIKUHN AND VICKLED KUHN, ITUSBAND AND WIFE	905	522
7 8	10*161#	A	9-7-24	HUBERT DEAN KUNN AND ANDREA KUNN ANDY PAIR & TACKIE KUNN	905	526
6	10,18141	A	9.7:74	HOWARD E KURIN AND MARYE KURIN	905	528
10	10,1499	A	5-7-24 5-8-24	ROBERTA ANN AND DAVID 5 GIBS ARISTI JOANNE GOODMAN	919	257
12	10*17370	A	9.7-24	MILLY / UNE GOODMAN	927	470
11	10*1E256	A	97-24	/EFFREY STEPHEN GOODMAN	925	1
15	10*47051,295,10	A	9-7-24	CTENA J PALGMO REGINA D FIGUEROA AND DAVID FIGUEROA	905	435
16	10*47051.296.12	A	9-7-24	EARLD WELLMAN	.905	432
17	ID*47051.295.13	Α.	3-7-24	THE DOLLYE F WOOD REVOCABLE TRUST BY NUCLOUAS CHARLES WOOD AS TRUSTEE	904	641
19	10*47051 255.3	A	9.7-24	HAZEL ARIZONA MAGGIE BOYNOLDS	904	459
20	10*47051.295.5	A	9.7.34	DALER MOORE	904	CHS
21	10*47051.295.5	A	9-7-24 5-7-24	MARYI BURGUART ITANNE V MELENDRI	904	618
21	10*47051 295.1	A	9-7-24	IAMELE HIMELIUCK IR AND KAREN HIMELRICK	504	465
24	10*15501	В	27121	RONALD AND EDNA MOORE	661 864	161
25	10*19117	D	9-7-11.1	MARSH FOX WY DERARTMENT OF TRANSPORTATION, DIVISION OF HISHWAYS	947	36
27	1D,18183	E	0-7-28.1	EVELYN MWILLIAMS	720	150
26	10*15135	1	57.252	CANOL I ANDERSON ET AL	908	19
30	10*15481 10*15482	6	0.7.25.2	DOAN PRIGHTAND SUSAN RIGHT SUSAN NUISON	908	20
11	10*15556	G	57.25.2	JOHN DIMER BOLTZ	908	16
17	10*15750	G G	0.7.25.2	SANDIA ETRULI. MATTIL HUMI JACKSON PRESCOTT	908	22
34	10*16118	G.	0:7-25-2	NUMY RIDDLE JACKSON	508	23
35	10*16297	2	D-7-25-2	ROBERT A LEADBETTER AND MIRRIED STREET	908	23
37	10/16298	3	9-7-25.2	GEOGRAF STEPHEN DRIGGERS	906 906	22
28	10*16414	a.	0.7.25.2	MARY ELIZABETH CRIGGERS	208	20
4D	10*16415 10*16415	G	9.7-25.2	TERENCES ANDERSON AND MANCY LANDERSON CVNTHIA HUDSON	900	21
41	30*16424	G	5 7 25 2	NO BERT I TRIGET	908	24
42	10*16448	U	97252	BALFIEL AND JUANITA'S CRIM.	908	53b
44	10*16478	ū	9-7-25-2	MARION LAND EMELY CAMPBELL ALEX BUSSELL AND JOYCE A CAMPBELL	308	24
45	10*16515	- 6	9.7.252	AHNA MARIEJACKSON	50%	25
46	10*16545	III.	9-7-25-2	WILLION ANDREW IACKSON ROSERT G.& CLICK FOLIVOS	204	25
48	10*16662	G	9.7.25.2	RICHARD THOMAS AND VICIO. MIMS	306	86
49	10*16666	Ii.	9.7-25.2	MICHAEL P.PYLE	908	25
51	10*16667	G	9-7-25.3	LACKTAND MERRILEE PYLE	908	25
57	10*16663	15	19.7-25.2	JOHN S AND PATRICIA S DADO	504	24
54	10*16688 10*16688	8	9-7-25.2	DIERYLE M.TRACEY SIERRYL PYLE DAIR	917	47
59	10*15580	n n	57.25.2	JOHN C FOLINGS	227	47
34	10*15690	16	9-7-25-7	BICARDO ONTIZ	721	25
57 58	10*16720	6	5.7.25.2	DOWNA STAINS BRASKETT CHARLES A KINE AND RITH K KINE	306	27
50	10*16742	ū	2.7-25.2	PALICUILSON	327	AG
61	10*16747	ŭ.	5-7-25-2 0-7-25-2	WILLIAM DALE BINASKETT	321	26
62	10*16798 10*16800	G	9.7.25.2	PATRICS A RANGO AND ROBIN A RANGO JAMES KENNETHIACKSON AND BUILE JACKSON	921	36
63	10*16802	G	9-7-25.2	CHRISTOPHER AND TANMY RICHARDSON	921	45
65	10472808 10472804	G	9-7-25.2	WILLIAMN AND SHERRY DITAYLOR VIRGINIA WHITMAN TRUST DITO T-28-1094 JON WHITMAN TRUSTED	921	51
66	10*15507	G	3-7-25.3	DAVID TULLER AND SIMAN STORTS TULLER	321	3.1
RT CR	10116508	6	B 7.252	IMCHAEL I ORTIZ	521	34
65	10*16019	E .		TERCIA DATE BIGGS	921	35
70	10*18821		0.7-25.2	SHELA BRASKETT WEICHEY	921	- 51
71	10*16836	6	97.252	MICK A AND LENDRE A STORTS	521	50
72 73	10*15637	G	9.7.25.2	TERRY LAND THELMA A POFF	927	8.
74	10*16838	G	8-7-25.2	JAMES B FOUNDS AND LYNN M MOWERY	821	7.
75	10*16883 10*16888	G	5-7-25.2 5-7-25.2	THA MODRE MICHAEL WISTORTS AND JESSICA MISTORTS	921	50
77	10*14579	6	5-7-25.2	MARK E AND LESIET A STORES	371	- 50
78. 79	10*16880 10*16880	5		REVERLY ANN STORTS	921 921	10
79	10*16962	E E	97252	MARY BARCAW DURE CENNIS F AND BARBANA CZELL FLORT	121	71
81	10*18075	8	9.7.25.3	DENNIS PAND BARBARA CZELL FLORT LESTER G AND CONSTANCE B NICKOLLON	321	34
82 83	10°16977 10°16087	G		JEREMY COCHENDUR LAURIE EZELL PERRY	921	30
114	10*1#8#I	- a	9.7.25.2	BRITTANY MICHARDSON	921	37
86	10114941	6		MARVELLEN FOUNDS AND LAUREN FOUNDS	021	- 2
86	10*17495	6	9-7-25-2	CHOY SARGER	921	13
ES	10*17155	G	5.7-25.2	JESSE LEDN JR AND TERESA GAIL EZELLE	921	11
90	10*17156	6	# 7/25/2 # 7/25/2	HENRI MELL JACKSON A DIT BARNES JAMES N REEVES JA AND REA MINEVES	921	20
P1	10*17158	1ã	79.7-25.7	THOMAS IS AND DIANE W BAYLESY	321	24
92	10*17305	11		SANDRA / EAN WILSON	521	5.2
93 94	10*17208	6	3-7-25.2	PATRICK'S GALLAGHER AND JOYCE ANN FOUNDS DAVIDH WILSON	921	47
65	10*17275	G	3-7-25-2	KINN B BEEVES AND MONA G REEVES	911	37
56	10*17275 10*17275	G	9.7.25 2	BERTHA FZELL WYATT BECHAFL LEZELLE	931	52
98	10*17330	G		JOSEPH W FOUNDS	971	7/
29	10*17377	Ti.	5.7.25.2	MILTON HOWARD EZELLEJA AND ELIZABETH A EZELE	931	3.2
100	10*17415	6		DEALING M SUREDA	12f	347
1/1	10*17438 10*17440	G		DENNIS M WALSON KENDRA WALISA	921	42
100	20*17441	G	9-7-25.2	RALPHI WILSON	321	52
104	10*17441 10*17443	G	5-7-25-2 5-7-25-2	SHANE ALLEN AND MENDYZEAN ALLEN. MACHELLE NICEROW-BACK	311	13
1.06	30°17444	0	9-7-25-2	KENTY FOUNDS CAMPBELL	901	3.5
107	10*17449	п	3/7/23/2	PHYLLISTOLAKE	321	- 15
100	10*17487	6		TERESA EZELLE RALYA ANO DAVID LEALYA IR CHARD I IYU.E	927	33
110	10*17464	G	9 7-25.2	NELDA S JACKSON	921	23
111	10*17485	ų.	9.7.25.2	MARGIE ANN JACKSON ROBBINS GRAHAM	971	9
111	10*17525 10*17527	E B	0.5.575	RETRICY ERCEVES AND JODY ERREVES JAMES M. CRASS SEEL AND LUCRES D CZELL	501	37
114	30*17552	R	0.7-25.2	JADHM BEVACIDAR AND PATRICIA A BEVACIDIA	221	34
115	30*17554	6		MICHAELTRANKIN	921	- 36



Va.	Lease Name or No.	76.	Parcel	OIL & Got Toyouty Owner + Continued	Deed Bes	52
26	10*47031.723.12	6	9-7-252 9-7-252	ALICE GORBY MARTIN	206	42
28	30°47051.271.15	G	9-7-252	LARRY D TAUNT AND HANCY L'TAUNT	908	14
30	10*47051.723.20	G	9-7-25.2	BAHBARAA BUZZARD GARYTWARD AND SHARON D WARD	5XM 5XM	15
31	10*47051.223.30	G	9-7-25.2	LAURIEDRIGGERS MANDERSON	908	16
81	10°47081.729.33	G	9-7-25.2	HANCY CLAFFAILLONE HOUSTLY	908	18
34	10*47051.228.85	6	3-7-25.2 3-7-25.2	DEBRA LCIAFFAGIONE JOSHUA RINE AND REDICCA RINE	507	63
35	10°47051.EF1.9	6	5-7-257	LINDA DILBERT	900	9.7
37	10*47051.303.1	G	9-7-252	THOMAS A WHITHELD GIMBERLY A WHITHELD	200	40
134	10*47051.303.1	11	9-7-25.1	THOMAS R WHITFIELD	830	40
35	10*47051.505.2	- 96	9-7(25.1	XIMBERLY A WHITHELD	890. 890	40
14G 141	10°47051.303.1	1	9-7-25 9-7-25	THOMAS R WHITPIELD RIMBERLY A WHITPIELD	890	40
142	10*15481	1	5-12-4	DEAN P.R. GBY AND SUSAN RIGBY	908	19
144	10*15482 10415484	1	D-12-4 D-12-4	SUSAN NELSON JOHN OMER BOLTZ	900	15
145	10*15586	1	D-17-4	SANDMAK TRUIL	908	22
145	10*16058	1	9-12-4	MATTIE BUTH JACKSON PRESCRITT BUBY RIDCLE JACKSON	908 908	23
145	10*16118	1	9-12-4 9-12-4	ROBERT A LEADRETTER AND M RESECCA LEADSETTER	908	13
1.40	10*16296	9	9-12-4	GEOFFREY A SHIEFER AND STEPHANIE LISCHEFER	908	73
1.50	10*16414	1	9-12-4 9-12-4	ROBERT STEPHEN DRIGGERS MARY ELIZABETH DRIGGERS	908	70
152	10*16415	.1	9-12-4	TERENCE LANDERSON AND HANCY LANDERSON	908	71
1.53	10,38416	4	9124	CYNTHIA HUGSON	908	24
154	10*16424	1	9-12-4	RALPH LAND JUANITA LITHIM	9.8	M
136	10,750.9	140	D-13-4	MARION LAND EMILY CAMPBELL	908	- 24
1.57	30*36514 30*36515	1	9-12-4	ALEX RUSTELL AND SOYES A CAMPBELL ANNA MARIE JACKSON	908	25
1.59	10/16516	1	5-12-4	WILSON ANDREW JACKSON	900	2.5
1.60	10*16545	1	9-12-4 9-12-4	BICHARD THOMAS AND VIEW I MIMS	908 908	26
152	10*16666	4	9-12-4 9-12-4	MICHAELE PYLE	908	2.5
163	10*16667	1	9-12-4	CHARLES F AND GALLARY FYLE	906	26
164	10*16863 10*16863	4	9-12-4 9-12-4	JOHN'S AND PATRICIA'S DADO	908	25
186.	10*1688G	3	9-12-4	CHERYLE M TRACEY	927	62
167 168	10*16685 10*16689	1	9-12-4 9-12-4	SHERRYL PYLE BARR JOHN C FOLINDS	907	41
166	10*16880	1	9134	RICARDO CRITIZ	WI	8.
120	10*16770	-1	9-13-4	DONNA FLAINE BRASKETT	90.	1.
171	10*16738 10*16742	1	9-12-4	CHARLES A RINE AND RUDLE RINE PAUL C WILSON	924	A.
173	10*15747	J	9-12-4	WILLIAM DALE ERASKETT	921	1
175	10*16798 10*16800	1	9-12-4 9-12-4	PATRICKA RANIUN AND ROBIN A FANKIN JAMES KENNETH JACKSON AND JULIE JACKSON	921	34
176	10*16402	1	9-12-4	CHRISTOPHER AND TAXABLY FICHARDSON	901	4
1.77	10*16804	3	9-12-4	WILLIAM N AND SHERRYD TAYLOR	901	2
78	10*16806 10*16807	1	9-12-4 9-12-4	VIRGINIA WHITMAN TRUST DTD 7-25-2984 JON WHITMAN TRUSTEE DAVID TULLER AND SUSAN STORTS THELER	921	51
160	10*16808	1	3411-4	MOHAELLORTIZ	921	3.0
181	10*16815	1	9-12-4	TERESA ORTIZA GGS	921	3.5
183	10*15821	1	9-12-4	SHEILA BRASEETT WEICHEY	921	5
184	10915835	1	9-12-4	RICK & AND LENGRE & STORTS	921	5
185	10*16637	1	9-12-4	TERRY LAND THEIMA A POFF BOBERT & FUNANI	901	4
187	10*16639	1	9-12-4	JAMES B FOUNDS AND LYTH M MOWERY	921	7
188	10*16863	1	9-12-4	TINA MODRE	921	3
150	10*16568 10*16879	1	9-12-4 M-12-4	MICHAEL W STORES AND RESIGN M STORES MARK & AND LESLEY A STORES	921	- 5
191	10*16880	-1	3-12-4	BEVERLY ANN STORTS	621	4
192	10*16902	J.	9-12-4 5-12-4	DENNIS PAND BARBARA EZELFLORY	921	7
154	1011/876	1	>124	LESTER GAND CONSTANCE & HICKOLSON	971	5
195	10*19977	1	9-12-4	JEREMY COCHENDUR LAURIE ZIELL PERRY	921	3.1
197	10*16969	1	9-12-4	BRITTANY MCHARDSON	916	1
198	10*15991	1	9-12-4	MARYELIEN POLINOS AND LAUREN FOUNCS THOMAS BANKIN	921	7
100	10,11110	1	912-4	CINOTS BARRER	921	1
201	10*17155	-1	9-12-4	JESSE LEON IN AND TERESA GAIL EZELLE	921	-1
200	10*17136	1	9-12-4	HENRI MELLIAEKSON KENT BARNES JAMES N REEVES IR AND RITA MIRECES	921 921	3.
204	10*17194	1	5-12-4	THOMAS & AND DIANE W BAYLESS	971	1
105 106	10*17105	1	9-12-4	SANDRA JEAN WILSON PATRICE'S GALLAGHER AND JOYCE ANN FOLINGS	921	2
107	10*17278	1	9-12-4	DAVID II WILSON	921	4
204	10*1725	J	9-12-4	JOHN II REEVES AND MONA G REEVES	921	3
220	10*17/78	1	9-12-4	BERTHA EZELLWYATT	921	1.
111	10*17339	1	9-12-4	JOSEPH W FOUNDS	921	- 7
232	10*17877	1	9-12-4 9-12-4	MILTON HOWARD EXELE JA AND EXZABETH A EZELLE ANDREW MORTIZ	971	1 3
214	10*17436	1	9-12-4	DENNIS M WILSON	921	4
115	1017440	1	9-12-4	KENDRA WALITA	917	4
117	10*17441 10*17441	1	9-12-4	BALPH J WILSON SHANE ALLEN AND MENOTSEAN ALLEN	317	1
214	10*57445	1	9-12-4	MICHELLE MORROW-BACK	911	1
239	10*17444 10*17448	1	9-12-4 9-12-4	KELLYFOUNDS CAMPBELL PHYLLIS I IRAKE	921	1
121	10*17452	1	9124	TERESA EZELLE RALYA AND DAVID LIRALYA	927	4
122	10*17464	1	912-4	RIGHARD I PYLE NELDA S JACKSON	921	3. E
24	10*17465	1	9-12-4	MARCIE ANN JACKSON ROBBINS GRAHAM	921	- 2
125	10*17526	1	39-12-4	JEFFREY LAKEVES AND JODY L REEVES	921	3
27	10*17507	1	9-12-4	JOHN BEVACQUA AND PATRICIA A BEVACQUA	921	1
222	10*17552	-1	5-12-4	MICHAELTBANKIN	921	- 34
299	10*17561	1	9-12-4	ROGER L TYREIL AND KATHRYN L TYRELL JAMES RONALD NICKOLSON AND TRACEY E NICKOLSON	921	3.4
31.	10*17565	1	9-12-4	JESSE ALLEN JACKSON AND ELIZABETH DIACKSON	921	8.
232	10*17566	J	9-12-4	NATHAN P ERDOSSY AND BARBARA T ERDOSSY	921	31
233	10*17588 10*17588	1	9-12-4	JAMES MJACKSON MARY CHRISTINE MCKENNA	921	3.
135	10*17677	1	9-12-4	GEORGE M GONTA JR	121	354
136	10*17746	1	9-12-4 9-12-4	SAMPRESLEY CZELL, CHRISTOPHER & JACKIENANIPAN	921	21
138	10*18022	1	3-12-4	DALE # & CHITHIA I WARD	917	21
133	10147011.2231	1	9124	JEAN ANNEMDRAYSTORDI	877	1
240	10147031,773.10	1	9-12-4	ROBERT E GORRY ELIZABETH ESTEP	906	1
142	10*4703L223.12	1	5-12-4	AUCE GURRY MARTIN	906	
145	10*47051.223.13	1	9124	JAMES A GORBY	906	
104	10*47051.225.14	J	9-12-4 8-12-4	JUSTIN RINE AND BICKY RINE LARRY D'TAUNTAND NANCY L'TAUNT	907	8.7
245	10*4703L 223.15			BETTY LOUISTERN AND WILLIAM KEITH STERK		6
245	10*47051.213.16	1	9-12-4		906	
145		1	9-12-4 9-12-4 9-13-4	BALTH EMINTER IN AND CHARLOTTE HUNTER BAITTINY MENTAR	906	- 5

FILE NO. 8655P16HUR3.dwg

DATE____AUGUST 29 _____, 20 ___17

REVISED 09-01-2017, 01-12-2018 & 03-22-18

OPERATORS WELL NO.

TEN HIGH 1S-16HU

WELL

COUNTY

PERMIT

No. 677
STATE OF VIRGINIA

STATE OF WEST VIRGINIA DIVISION OF ENVIRONMENTAL PROTECTION OFFICE OF OIL AND GAS



WELL OPERATOR TUG HILL OPERATING, LLC

ADDRESS 1320 SOUTH UNIVERSITY DRIVE, SUITE 500 FORT WORTH, TX 76107

DESIGNATED AGENT

DIANNA STAMPER CT CORPORATION SYSTEM

ADDRESS 5400 D BIG TYLER ROAD CHARLESTON, WV 25313

TEN HIGH 1S LEASE UTICA UNIT - 623.86 AC. ± WELL 16HU TUG HILL OPERATING



19a 5	reservame or his.	Jag	Partei	Oil & Gas Repully Denner - Constraint	Pared No.	
	0*47051,723.71	1	9124	GARY TWARD AND SHARIN IN WARD	90n	74
522 3	0*47051,223.22	1		SALLY COLC NONALD 5 CRIM	978	70
	0*47051.223.23 0*47051.223.24	1		O DEE & DAVIS	908	136
255 3	0*47051.223.25	1		CANNE WELCH	906	100
	0*47051.223.36	1		WENDY L SMARKEL. TIMI J HORRES	ECN	m
	0*47051.721.28	1	3-12-4	KARINS GAST	908 908	150
	10*47081.221.29	1	0-13-4	PARSE DAIGHTAS MANDERSON	508	165
	10*47051 223.30 10*47051 223.31	1		JANKE M GONTA SAVALIR	908	125
762	111 47/051 220.32	T.	5-12-4	CASEPH SCROY DARAN	908	185
	10*47051.223.34	1	9-12-4	NANCY CLAFFAGLIONE HOUSESY JOHN CHAFFAGLIONE	977	767
	10*47051.223.35	1	9 12-4	DEBIA LEIAFFAIGONE	977	541
20%	10*47051.223.5	1	9 12-4	HAMDED'S BROWN ILEND MARIA'N BROWN ACTION RINE AND RESECTA MINE	307	614
268	10*47051 321.6	1	9124	JACK R WILSON JE AND JANE AWILLIAN	200	648
263	10*47051 723.8	10	9-12-4	DAVID M WILSON	907	32
770	10*47/51.223.9 18*47(51.222.1	4	9-12-5	UNDA DELETAT DONALD B MCCARDLE AND THOS MCCARDLE	879	314
272	18*47051.222.1	1	9-12-6.1	DONALD DI MCCARDLEAND LUCY MCCARDLE	879	314
278	10*47051.272.1	100	9.12-7	DONALD O MECARDIE AND LUCY MEDARDLE DONALD O MECARDIE AND LUCY METARDLE	871	314
27A 275	10*47051.773.1 10*47051.222.10	N	8-12.7	CHRISTINA CAIN	905	27
275	10*47051 222 11	N	0:12-7	MARK DAVID HUNT RALISSA ELADVE SCHROTTI	3904 3904	453
271	10*47051.222.12	N N	5-12-7 15-12-7	BRETT J LACIDIN SR	207	205
278	10*47051.217.14	N	9-12-7	IMICHAELE LAUSIN AND SHARON G LAUSIN	913	526
290	10*47061 772.7	N.	9.12-7	PATRICIA A BUILUTZ AND THOMAS L BIRLITZ SHAHDIN ESMITH	854	49.7
281	10*47081 227.3 10*47081 227.4	N	9-12-7	KENNETH AN MCCAROLE AND DELDRES MCCARDLE	AVA.	647
283	10147051 722.5	N	9.127	DONALO D WOSLEY AND SUBAN I WESLEY	99% 898	571
284	10*47051:322.6	14	#-12-7 #-12-7	DIAMA'S GRAFTON AND TIMOTHY A GRAFTON FREDRICK MYTEATER AND SHURIC YEATER	ESB	625
296	10*47051.222.8	N	9-12-7	LEDNARD O HABERBUSCH	902	#42 591
267	10*47051.222.9	N o	9-12-7	TERRIE LUALISM. JANUCE SETHINSON AND HARRY CHINSON	504 838	461
288	10*47051.78ff L	0	9-12-8	KENNETH D WOMBOIEN	506	455
293	10*15474	P	9-12-27	CLARK C SAMPSON	907	495
291	10*15480 10*15491	P	9-12-22	DOTTIE HERSMAN NORMAN L WOOD	900	507
293	10*15491	P	9/12/21	ALLIETTA I RUCYER AND RONALD II RUCKER	9/17	503
294	10*15802	P	5 12-22	EVENETTA WOOD	907	511
295	10*15/01	P	9-12-22	EVENETT A WOOD FOAN R CUNHINGSTAM AND MARK A CUNHINGSTAM	301	515
297	10*15745	P	9-12-22	BRENDA LICHG	907	517 519
298	10°16010		9-12-22	DOWNA MAIGGS AND POBERT II RIGGS PALEAR PAGE AND PHILLIP G PAGE	907	522
300	10*15013		9-12-22	HTHREAT H BURKHART AND BETTY / GURKHART	907	524
301	10*18014	P	3-12-22	MARY KAY KESSLER AND NOV LEE KESSLER! ALBERT D BURKHART	907	528
302	10*16022	la la	9 12-22 1 12-23	EAREARA, I FROWN	902	530
104	10*1867	P	9-12-22	CORA ALICE DAUBE	907	532
305	10,16118	9	6-12-21	CON HAR OF AND HELEN VIRGINIA HARRIS	2017	573
306	10-16121	9	B-12-27	NAMEY L WOLFE	507	575
BOE	10*16195	9	5-12-22	DAVID FINITIATED AND INDICHIDATED	907	577
31.0	10*16365	P	9-12-22	MARGAREE D STRAUSSER AND GREGGRY L STRAUSSER DARSE LECAND DIAMA M WEST	907	575
311	10*16294	P	0-12-22	DONNA G AND FALL LOWING THE	907	581
312	10*1625	P	9-17-22	DOUGLAS & COURTWRIGHT AND JESSAMINE & GOURTWRIGHT HOBERT M WOOD AND CARDLANN WOOD	907	403
313	10*16361 20*26371		9-12-22	VFRA CAPPLEIGARTH	902	SID
312	10*15411	P	9-12-22	DOMNIE L WOODD	917	501
315	10*16419	P	9-12-22 9-12-22	LURIA ALWANDA CODLEY	907	585
218	10*18430	.2	5-12-33	EURIAN V & DOLE	907	687
315	3016449	P	9-12-72	INTEL ALBERTA MODILETON IAMES DIRAYNER AND PATRICIA ANN RAYNER	907	813
371	10*16451	P	9-12-22	JAMEA SWITH AND JOSHIA C SMITH	= #07	617
321	10*16466	P	9-12-33	KAREN J AND MICHAEL E BELGGEMAN	907	821
323	10*16467 10*18643	P	9-12-23		907	621
325	10*16543		9-12-22	SERRY IN AND JACQUELYN IS ENUTRIERS	507	625
326	10*16544	p	9-17-23	NORMAJEAN ROGERS AND BONALO L ROGERS SR	907	350
327 328	10*15681 10*15882	p.	9-12-2. 5-12-2.	CYNTHIA A AND WILLIAM DIFFTY	528	616
325	10"16663	10	8-12-22	FRANKUN CLARK PATRICIA FENSTERMACHEE	829	346
330	10*16846	70	0.13.2	PAMELA SUE BURGE WILLIAM LANDJENNIFER R EMASKEY	529	349
352	10*18867 10*18886	p	9-12-Z	HAROLDHOLARCIR	529	154
3300	10*16921	Þ	9-12-2	HAZEL CLARIC ROSCINLUND	928	356
334	10°16974	P	9-13-7		929	158
254	10,14000	P	5 12-7	CHAC ENC BENNETT AND MANY A BENNETT	nzh	584
337	10*16988 10*17181	P	9-12-2	MISTYJO WOOD AND GARKA MORRIS	923	362
339	10*17307		9 12-2	GUY CANDO AND WENDY FYLES ANDO	929	564
340	10*17.00	P	5-12-7	SONNIE M WEDD AND CHARLES B CIDO	525	182 500
341	10*17381 10*17382	P	5-12-2		929	\$300 \$8.6
343	10*17423	P	9-12-2	LORI ANN WIST	929	556
345	10*17446	P	9-12-2		929	500
345	10*1746	9	5 12-2	SUSANIIA M DENIS	920	504
347	30*17495	P.	9-12-2	REVIN A CLARK AND NANCTE CLARC	573	508 514
343	10*17498	P	9-12-3 9-13-2		979	638
350	10*17572	-	9:12:3	RONALD D CLARK AND TAMMY C CLARK	925	512
252	10*17521	P	5 12-2		929	520 502
253	10*17529 10*17558	P	9.12.2	SHIRLEY MENEVANOVER	920	618
254	10+17585		8 12-2	DEBORAH I LUGO AND RONALD / EUGO	020	522
255	10*17587 10*17624	P	9-12-1		923	626 557
257	10*17704	P	5-12-2	DETTY LB NOVS PEARCE	929	62.5
258	10*17714	P	5-12-2 5-12-2		929	530 528
260	\$37\$H257	P	9-12-2		930	3
362	10*18.038	P	9.12-2	SATHRYN LATWELL	930	1
252	10*18340	P	9-12-2		929	543
363	10*18241	P	9-12-2	VENCON C DAVIS	934	586
364		1 1	9-12-2		1/2)	645
364 365	10*18787	P		KENNETH II MEMECHEN	708	461
364	10*18382 10*47051 209 1 10*47051 209 2		5-12-7	PROBLEM SECURITY	750	467
364 365 366 367 368	10° 47051, 784 1 10° 47051, 789 7 10° 47051, 789 3	P	5-12-7 5-12-7	NEILIE IDANN CLARE	750 1907	433
364 365 366 367	10*47051 788 1 10*47051 789 7 10*47051 789 3 10*19774	P	5-13-7 5-13-7 5-12-2	VENABLE ROYALTYITO AND VENBO ETO	907 928	410
364 365 367 368 368 300 370 371	10*47051 2881 10*47051 289.7 10*47051 289.3 10*19724 10*15724 10*15484	P P Q A	5-12-7 5-12-7 5-12-7 5-12-7	ACTIVE IDAMN CLARE VEXABLE ROWALTY-ETS AND VENIOS ETO LUCA REMINISTER AND CLIAD INMOSE THERMAN WE BROWNELS	928 928 913 521	433
364 365 386 367 368 369 370	10*47051 204 1 10*47051 209 7 10*47051 209 7 10*47051 209 3 10*15724 10*15454 10*15485	P P Q R	5-12-7 5-12-7 5-12-7 5-12-7 6-12-7 6-12-7	INCLE FRANCE ARE VERNABLE ROYALTYTO AND VERRO ETO LOSA BENEFOR AND CINAD INSUCET THISBAN AS DIRECTORY THACK AREA	913 521 521 506	493 216 352 493
364 345 346 367 368 369 370 371 972	10*47051 2881 10*47051 289.7 10*47051 289.3 10*19724 10*15724 10*15484	P P Q R A A	5-12-2 5-12-2 5-12-2 5-12-2 6-12-2 6-12-2 6-12-2	NOTE FOANN ELARK VENABLE BOYKLTYTD AND VENBO ETD USA E BINNETS AND CLIAD INBIGGT I HIGHAN W ERROWELL TRACK ANNU MIRRIERA ME REZENOUERIAND EXCUEDAS CORMAN CHEERQUER	928 928 913 521	493 116 352 461

16.6 TO	lame Hame or Ho.	Tet	Pain	On a start flow or Decemen Construction	Died foot	
		R		BHONDA LEALASOTA AND SAMA FAIASUTA	913	SBS
376	10*16165			LOLA F BLEVINS	814	416
377	10*16514	R		STEVEN PROBRATS	814	41.5
378	10*10M4	9	Section Section	CAMPA MORDS	826	611
179	10116580	R	5-12-29	DOMNA BURRS THE JENNIFER TEACHNOR GAFFEY LIVING TRUST DATED OCTOBER 30TH 2013	826	637
360	10*16925	P	9-12-29	THE JUNE PER TEACHINGS GAFFET DAING INCOME DATE OF TOTAL AND THE	527	
381	TOTALITY	P	9-12-29	ROSELLA M HORF AND WILLARD L HORR	919	157
342	10*16606	R.	9-12-29	WILDAMT AND BARBARA W PAUL	973	72
3.63	10116607	n	9-12-28	LOUISE MAND WILSON D MICELHRINY	985	10.9
384	10136748	A	9-12-29	KATHRYN PROWN AND ERUCE G BROWN		757
345	10*17815		9-12-29	THE RESTAMENTARY TRUST OF CAPEY & PAUL III	919	
356	10*17662	1	\$-12·19	MARYEHADM	974	202
CONTRACTOR OF		n	9-12-29	JANUCE MEDER TRAT MEDER LIVING	905	545
357	10*17800	R	9-12-79	ERIC DIA ANNANDA N. FETRICCI	924	345
385	10*17693		9-12-79	MARIBARET INGALLS SCHICK	825	165
389	10717974	R	9-12-28	KATRARINE & WILLIAM BUCKHAM	927	280
350	10,31011			MILARYANNE I B. HOWARD R BAUM	STR	74
391	12*18171	-1	2.11-19	MAKIARRE I & HOWARD & HARDS	905	569
391	10*47051.818-1	1	5-12-28	JOSTEH PAUL MY AND MARGARET H FOX	905	549
393	10°47051 31A25	π	9 12-29	MAJEANN TO A RELOCK AND LONATHON DARGUSCH	905	.551
394	1014705131830	- R	9-11-29	CYNTHIA TEACHINGR GRAHAM	905	501
335	10*47051.518.31	R.	9-12-29	WILLIAM RICHARD FOX	7000	555
395	10*47081.318.33	TR.	9-12-01	IRONALD FOX	905	571
397	11C 47051.318.35	R.	9-15-13	ANNA MAE PATTERSON	903	576
59E	W*4705: 315.34	B.	9-12-75	DANNY CARMICHAELIE	905	857
3.96	10*47051.318.4	R	5-12-20	MARY ELISE CAMP	_	E14
400	30°47051.318.36		9-11-22	SALLI MERRICO	905	
401	10142051.516.5	R	9-12/29	JANICE M NEDER	905	545
402	10*47071 311.0	5	942-25	MICHAELI SUNTO AND ROSEMANY GUNTO	905	16
Arm.	10*47071.140.1	1	9-12-61	DAVID F CHAPMAN & DEBORAH SORCK-CHAPMAN	ANG	378
		T	9-12-11	DOROTHY SULLIVAN POALAMES HELD SULLIVAN	873	501
404	10*47051.140.2			DAVID P CHAPMAN & DEBORAN BORCE-CHAPMAN	Reid	518
405	10*47051,140.1	II.	9-12-21	DOROTHY SULLIVAN POA JAMES REID BULLIVAN	878	301
406	10*47051.140.2			DAVID P CHAPANA & DEBORAN BORG-CHAPMAN	Mis	Sta.
207	10*47051.140.1	V.	5-12-13	DOEDTHY STAMYAN POA JAMES RED SULLIVAN	873	TO.
406	10*47051,140.2	V.	9-12-23	CONTRACTOR SHAPE AND STREET STATE OF THE STA	921	449
109	10*16421	W	3-15-4	SAMUEL EDGAR LEW SAND ELITABETH LEWIS	921	467
410	ID-16481	W	3-15-4	SELA NI WELLENA STEEL	900	500
431	10*17325	W	5-15-4	PRINCIPS ADAMS AND IDSEPH ADAMS	922	156
412	10*17341	W	9-15-4	JUDITH V RICHARDSON AND DENNIS EROBICHADO	921	454
413	10*17412	W	9-15-4	CHARLES LIGHTLITTI		654
414	10*17#19	W.	9-15-E	WILLIAMS DIMOCALL RAND ADDITHULY MCCALL	90	451
415	10*17529	W	F154	SRIAN A MCCALL	973	
416	10*17525	W	9-15-4	PAUL W STIEEL AND MART MIGHOVER-STIPEL	973	M()
417	10*1A294	W	9-15-4	MARY M AND WIN FRED K MARTIN	975	342
418	10147051.312.46	W	9154	CARDLL ROBBY AND DONALD LEDBRY	905	tas
		W	9/19/4	DEMORAN SUE KYLEZEL EAST ZATH AVENUE	.905	900
419	10*A7C51.318 48	X	9-15-3	KIMIO CHAMBERS AND DEBRA CHAMBERS	306	258
420	10*15752		915-3	FLOYD A M. YADQIA	976	760
421	10*15017	Y		PROPERTY AND ALCOHOLD ALCOHOLD TO	906	767
422	10,78018	X	3153	BARBARA MCPAUDEN ALAMSHT	906	275
47.1	10*18145	X	5453	MARY LOUCHAMBERS	105	27E
42.4	10,16144	X	9.151	PATTIES MAGRID	806	280
415	10*18140	¥	9151	LABRY LC-AMBERS	900	281
426	10*1E1A1	1	9153	NORMA ORRESTING WHIPF AND GERALD WILYNE SLACK		285
427	10*18182	H	9453	PHOLY CHRISTIAN CHURCH OF MOUNDS VILLE BY ROGER FRANCIS AND ROBERT ALBERT	100	2.87
42.6	10*16239	N.	9-15-9	ANGELA LOLDFIELD AND KENNETH WIGHTHELD		
429	10*16285	X	9-15-8	JOHN A SHUTZAND EYNTHIA / SHUTZ	200	291
430	10*16441	X	#-15-3	GEDAGE FRANKEIN AND NANCY ANN ELET	924	619
431	10*16442	X	9-15-3	PRED TAND JERRY LCHAMBERS.	824	174
432	10*16443	X	B-153	BARBARA BROWN CHAMBERS	524	621
433		X	8-15-3	CATHERINE ELLEN CHAMBERS	924	67.1
	10*16445	X	5-15-3	DOUGLAS E AND GWENDLYN D LEWYON	975	173
434	10*16465	T	9-153	IOHN CAND BARBARA H WINTER	924	174
4.15		1	9-13-5	DRVID ALAN WILFINSON AND PATRICIA LYNN WILFINSON	934	187
4.80	30*36466			WILLIAM B AND MERRY C COTTON	324	176
457	10*16490	E	9.158	WILLIAM BYRD MINT CLOTTON	974	184
488	10*16540	X	9.13-3	JAMES A WINTER AND ECHNIE GWINTER	907	ABO
439	10*16560	X	9153	HAROED C MC/ADDEN	924	186
-440	10*16680	X	9154	ROMALD LAND ISHNIFFE CHAMBERS FIECA	924	182
AAY	10*16725	X	9-15-1	LESKY K-WHITE	324	1/2
442	10*16748	X	9-13-3	SARAH ERITHOP		
443	10"18885	×	3-153	ERNEST CARL AUGUSTINE IR	924	136
444	10*16965	X	9151	PREDERICK M LEWTON	504	
845	10'16945	×	9451	STEVEN RAND BRIANNE LUTT	524	1.88
466	10716950	×		JAYE AND CECIUA ELEWION	524	184
447	10*18962	×	5-15-1	RESSELL DIMERVEY	924	131
446	10718653	Y	9-15-3	DONALD TAND JEAN K HOSAN	52A	140
849	10*16560	R	9-15-3	AGSEMARY H BEAVERS	92A	151
450	10*16560	*	9-15-3	UNDA CABRAHAM	924	146
450	10*16363	A	9153	IUUA HOOVEE	574	150
452		×	9-15-3		524	146
	10*16995				974	142
455	10*17129	X			924	154
454	10*17181	×			974	24
455	10*17134	×	8-15-8	UNITED CHRISTIAN MISSIGNARYSOCIETY	574	168
4.95	10*17209	X			924	170
A.57	10*17249	X				
ASE	10*1788	X	9-15-5	CHRISTINE L'XIDO	524	156
459	10*17413	X	9158		924	160
460	10*17414	X			924	156
461	10*17445	7			924	262
462	10-17452	1 2			524	364
463	10*17485	1 2	and the same of the same of		929	364
464	10*17487	- x			524	186
		1 4			923	523
485		_	_		524	129
456		1 3		THE PROPERTY OF STREET STREET	923	505
	10717674	2		HOWARD L WOOD AND BETH E WOOD.	923	507
457		12				
ASA	10*17675		9-15:		923	470
		- 3	2.45		1125	500
ASA	10*17675 10*17301					
456 459 470	10*17675 10*17701 10*17702	3 X	9-15-5	BETH W WISHARD & GREG WISHARD	932	564
456 470 471	10*17675 10*17701 10*17702 10*18416	X	9-15-5 9-15-5	BETH W WISHARD & GREG WISHARD		725
456 459 470 471 472	10*17675 10*17701 10*17702 10*17702 10*15416 10*47081.315.7	X	9-15-5 9-15-5 9-15-5	JUDITH A LEWANDDSKY AND ALAN E LEWANDOSKY	932	
456 459 470 471 472 473	10*17675 10*17701 10*17702 10*17702 10*18416 10*47081.325; 10*47081.325;	3 X X	9-15-5 9-15-5 9-15-5	BITH W WISHARD A GREEWISHAND AUDITH A LEWANDDSKY AND ALAH E LEWANDDSKY MCHQLAS D PAYLIK AND REGREE R FAVILE	902 906	725
456 470 471 472 473 474	10*17675 10*17701 10*17702 10*18416 10*47081.825.7 10*47081.835.1 10*47081.835.1	3 3 3 3	9-15-5 9-15-5 9-15-5 9-15-5	BETH W WISHARD A GRICEWISHARD ADITH A LEWANDOKY AND ALAH E LIWANDOKY MICHOLAS O PAVILE AND GLIGHA E PAVILE JAMOSH WHITEAND ALTA PRANKS WHITE	902 906 906	725 728 230
456 470 471 472 473 474 475	10*17675 10*17701 10*17702 10*18416 10*47081.325, 10*47081.325, 10*47081.325,	3 3 3 3 3 3 3 3 3	9-15-5 5-15-5 9-15-5 9-15-5 9-15-5	BLTH W WIBHARD & GROWNSHARD ABITHA KURWANDOOK AND ALAH EUWANDOOKY WEHOLAS D PAYUKANDHICRIA K YAYUK AAMETI WHITEAN DATA FRANSS WHITE SAMALE, AARA MCCRID ARD WINWIRFIED A MCRET	902 906 906 906 906	225 226 230 232
456 470 471 472 473 474 475 476	10*17673 10*17701 10*17702 10*15116 10*47051.325. 10*47051.325. 10*47051.325. 10*47051.325.	3 3 3 3 3 3 3 3 3	9-15-5 9-15-3 9-15-3 9-15-3 9-15-3	BATH W WIBHARD & GROWNSHARD AUDITH A LEWINDESKY AND ALAH E LIWANDOSKY INCHOLAS D PAVILE AND ALAH E LIWANDOSKY INCHOLAS D PAVILE AND ALGORIA ** A VIJE JAMASH WHITE AND AUTA FRANKS WHITE \$ SAMLE, ALAH IN CODED AND WIRIPRID A MONEY THOMAS D MCCORD AND WIRIPRID A MONEY	902 906 906 906 906 906	225 226 230 232 235
456 470 471 472 473 474 475	10*17673 10*17701 10*17702 10*15116 10*47051.325. 10*47051.325. 10*47051.325. 10*47051.325.	3 X X X X X X X X X X X X X X X X X X X	9-15-3 9-15-3 9-15-3 9-15-3 9-15-3 9-15-3 9-15-3	BITH W WIBHARD & GRIGWYSHARD AUFTHA LIWAMDOSKY SICHOLAS D PAVUE AWARDICKIAN E WAVIE AMMS II WHIELAND RUTA FRANKS WHITE SAMLE LARD MCCIND AND WIBHARD A MCNET THORAS D MCCIND SHENDE NOTE.	902 906 906 906 906	225 226 230 232

FILE NO. 8655P16HUR3.dwg

AUGUST 29 . 20 17

REVISED 09-01-2017, 01-12-2018 & 03-22-18

OPERATORS WELL NO. TEN HIGH 1S-16HU

WELL 47 NO. COUNTY

D202844 PERMIT



STATE OF WEST VIRGINIA DIVISION OF ENVIRONMENTAL PROTECTION OFFICE OF OIL AND GAS



WELL OPERATOR TUG HILL OPERATING, LLC

ADDRESS 1320 SOUTH UNIVERSITY DRIVE, SUITE 500 FORT WORTH, TX 76107

677

DIANNA STAMPER CT CORPORATION SYSTEM

ADDRESS 5400 D BIG TYLER ROAD CHARLESTON, WV 25313



July 18, 2017

WV Department of Environmental Protection Office of Oil & Gas 601 57th Street, SE Charleston, WV 25304 Attention: Laura Adkins

RE: Ten High 1S-16HU

Dear Laura:

Tug Hill Operating, LLC (ThO) hereby submits this letter as confirmation that THO has obtained the right to drill, extract and produce the minerals under Marshall County Route 21/9 and 21/11 in the area reflected on the Ten High 1S-16HU well plat. THO has conducted a full title search in the relevant Court House to confirm its' ownership under said County Routes and is not currently aware of any recorded document that would suggest an ownership other than THO.

If your office has any questions or concerns regarding the contents of this letter, please do not hesitate to contact me at 304-376-0111 or by email at amiller@tug-hillop.com.

Sincerely,

Amy L. Miller

Permit Specialist - Appalachia

RECEIVED Office of Oil and Gas

APR 9 2018

STATE OF WEST VIRGINIA DEPARTMENT OF ENVIRONMENTAL PROTECTION, OFFICE OF OIL AND GAS NOTICE CERTIFICATION

Date of Notic	e Certification: 04/04/2018		API No. 47- 051					
				Well No. Ten H				
		· \	Vell Pad N	Name: Ten High	<u> </u>			
Notice has b								
	e provisions in West Virginia Code	§ 22-6A, the Operator has provi	ded the rec	quired parties w	ith the Notice Forms listed			
	tract of land as follows:	_						
State:	West Virginia		Easting:	527,316.63				
County:	Marshall	r	Northing:	4,406,361.38	- 10 - D1 01/01			
District:	Meade	Public Road Acces			ane (Co. Rt. 21/9)			
Quadrangle:	Glen Easton 7.5'	Generally used far	m name:	LAWRENCE & SP	HIRLEY CONKLE, ESTS			
Watershed:	(HUC 10) Fish Creek							
it has provide information re of giving the requirements Virginia Code	the secretary, shall be verified and ed the owners of the surface descrequired by subsections (b) and (c), surface owner notice of entry to of subsection (b), section sixteen a § 22-6A-11(b), the applicant shall have been completed by the applications.	ribed in subdivisions (1), (2) an section sixteen of this article; (ii) survey pursuant to subsection (a of this article were waived in vertice the tender proof of and certify to the	d (4), substitution that the re), section the vriting by	section (b), sec quirement was ten of this artic the surface ow	tion ten of this article, the deemed satisfied as a result cle six-a; or (iii) the notice mer; and Pursuant to West			
that the Ope	West Virginia Code § 22-6A, the Crator has properly served the requirect ALL THAT APPLY		s Notice C	ertification	OOG OFFICE USE ONLY			
☐ 1. NO	FICE OF SEISMIC ACTIVITY o	r NOTICE NOT REQUIRE SEISMIC ACTIVITY WAS		i i	RECEIVED/			
■ 2. NO	ΓICE OF ENTRY FOR PLAT SUR	VEY or NO PLAT SURVE	Y WAS C	ONDUCTED	☐ RECEIVED			
☐ 3. NO	FICE OF INTENT TO DRILL OF	NOTICE NOT REQUIRE NOTICE OF ENTRY FOR PEWAS CONDUCTED or		3	☐ RECEIVED/ NOT REQUIRED			
		☐ WRITTEN WAIVER B (PLEASE ATTACH)	Y SURFA	CE OWNER				
■ 4. NO	FICE OF PLANNED OPERATION	1	RECEI\	/ED and Gas	RECEIVED			
■ 5. PUE	BLIC NOTICE	_		2018	☐ RECEIVED			
■ 6. NO	FICE OF APPLICATION		MM/ Depart		☐ RECEIVED			

Required Attachments:

The Operator shall attach to this Notice Certification Form all Notice Forms and Certifications of Notice that have been provided to the required parties and/or any associated written waivers. For the Public Notice, the operator shall attach a copy of the Class II Legal Advertisement with publication date verification or the associated Affidavit of Publication. The attached Notice Forms and Certifications of Notice shall serve as proof that the required parties have been noticed as required under West Virginia Code § 22-6A. Pursuant to West Virginia Code § 22-6A-11(b), the Certification of Notice to the person may be made by affidavit of personal service, the return receipt card or other postal receipt for certified mailing.

WW-6AC (1/12)

Certification of Notice is hereby given:

THEREFORE, I Amy L. Miller Willer, have read and understand the notice requirements within West Virginia Code § 22-6A. I certify that as required under West Virginia Code § 22-6A, I have served the attached copies of the Notice Forms, identified above, to the required parties through personal service, by registered mail or by any method of delivery that requires a receipt or signature confirmation. I certify under penalty of law that I have personally examined and am familiar with the information submitted in this Notice Certification and all attachments, and that based on my inquiry of those individuals immediately responsible for obtaining the information, I believe that the information is true, accurate and complete. I am aware that there are significant penalties for submitting false information, including the possibility of fine and imprisonment.

Well Operator: Tug Hill Operating, LLC

Amy Miller

By: Its:

Permit Specialist - Appalachia

Telephone:

724-749-8388

Address:

380 Southpointe Blvd, Southepointe Plaza II, Suite 200

Canonsburg, PA 15317

Facsimile: 724-338-2030

Subscribed and sworn before me this

Email: amiller@tug-hillop.com

4th day of April 2018.

COMMONWEALTH OF FENNSYLVANIA

NOTARIAL SEAL Chester Arthur West IV, Notary Public Pine Twp., Allegheny County My Commission Expires Feb. 10, 2020 MEMBER, PENNSYLVANIA ASSOCIATION OF NOTARIES

Notary Public

My Commission Expires

Oil and Gas Privacy Notice:

The Office of Oil and Gas processes your personal information, such as name, address and telephone number, as part of our regulatory duties. Your personal information may be disclosed to other State agencies or third parties in the normal course of business or as needed to comply with statutory or regulatory requirements, including Freedom of Information Act requests. Our office will appropriately secure your personal information. If you have any questions about our use or your personal information, please contact DEP's Chief Privacy Officer at depprivacyofficer@wv.gov.

> RECEIVED Office of Oil and Gas

9 2018

WW-6A (9-13) API NO. 47- 051 OPERATOR WELL NO. Ten High 1S-16HU
Well Pad Name: Ten High

STATE OF WEST VIRGINIA DEPARTMENT OF ENVIRONMENTAL PROTECTION, OFFICE OF OIL AND GAS NOTICE OF APPLICATION

Notic	e Time Requirem	ent: notice shall be provi	ided no later th	an the filing	g date of permit applica	tion.	
Date	of Notice: 3/28/2018	Date Permit Applica	tion Filed: 4/3/	2018			
Notic							
V	PERMIT FOR AN WELL WORK		CATE OF API		OR THE JNDMENT OR PIT		
	WEEL WORK	CONST	to crion or	. II , II MI O	SINDINE III SICIII		
Deliv	ery method pursu	ant to West Virginia C	ode § 22-6A-1	0(b)			
	PERSONAL	✓ REGISTERED	☐ METH	OD OF DI	ELIVERY THAT REQU	IRES A	
	SERVICE	MAIL			GNATURE CONFIRMA		
sedim the su oil and descri operat more well v impou have a provid propo subsec- record provis Code	tent control plan required the tract of the tract of digas leasehold being the digas leasehold being the digas leasehold being the digas leasehold being the digas leasens; (4) The work, if the surface to the digas water well, spring digas de water for consuminated with the digas water well as	uired by section seven of a which the well is or is property and sediment control plants event the tract of land on wowners of record of the stract is to be used for the pascribed in section nine of or water supply source location by humans or dome ity is to take place. (c)(1) It ion hold interests in the latired to be maintained pure the contrary, notice to a latires, in part, that the open	this article, and opposed to be loc sed well work, is submitted pursu which the well purface tract or trollacement, const this article; (5) cated within one stic animals; and f more than through, the application in holder is no rator shall also part of the local part of the purpose.	the well pla cated; (2) The f the surface ant to subsect proposed to be acts overly in ruction, enladany surface thousand f d (6) The op- ce tenants in ant may serve eight, article t notice to a provide the	confirmation, copies of the to each of the following person of the following person of the extract is to be used for road ction (c), section seven of the defilled is located [sic] is not the oil and gas leasehold argement, alteration, repair owner or water purveyor when the total common or the constant of any natural gas a common or other co-owner the documents required the total common or the common of landowner, unless the lier well Site Safety Plan ("Wo	persons: (1) The surface tract or t ds or other land this article; (3) is known to be ur d being developer, removal or above to the well person to the surface of the well person the person this code. (2) Not holder is the lar SSP") to the surface.	owners of record of racts overlying the disturbance as The coal owner, iderlain by one or ed by the proposed andonment of any the applicant to ad which is used to in which the described in described in the otwithstanding any indowner. W. Va.
					I in section 15 of this rule. Plat Notice is hereby process.		
	RFACE OWNER(1		OWNER OR LESSEE	1	
Name		Shirley Mae Conkle c/o Roy Conkle	,/	Name:	Murray Energy Corporation		
Addre	ess: 75 Arlington Avenu	9		Address:	46226 National Road	1	*) =(
	Moundsville, WV 2	6041			St. Clairsville, OH 43950		
Name		CHARLES CO.		☑ COAL	OPERATOR		
Addre	ess: 75 Arlington Avenu				ame as above coal owner		3
-	Moundsville, WV 2		-	Address:			-
	The state of the s	s) (Road and/or Other Di	sturbance)				
Name			-	and the second state of the	ACE OWNER OF WATE		
Addre	ess: 132 Shepherds Rid		_		WATER PURVEYOR(2.5	
	Glen Easton, WV 2		-1		See supplement page 1A attached		
Name	-		_	Address:			
Addre	ess:		-	- Chris	ATON OF ANY MARKET	AT CAR GROT	A CE EIEL D
T CY D	DEACE OWNER	s) (Impoundments or Pits	N.		ATOR OF ANY NATUR	AL GAS STOR	AGE FIELD
	. Mann			Name: N			-
			-	Address:			3
Addit			-	*Please a	ttach additional forms if	nececcami	-
		0.6	- RECEIVED fice of Oil and C		accor additional forms II	necessary	
		(J)	10001				

APR 9 2018

RECEIVED Office of Oil and Gas

WW-6A (8-13)

APR 9 2018

API NO. 47-051 OPERATOR WELL NO. Ten High 1S-16HU
Well Pad Name: Ten High

WV Department of Environmental Protection

Notice is hereby given:

Pursuant to West Virginia Code § 22-6A-10(b), notice is hereby given that the undersigned well operator has applied for a permit for well work or for a certificate of approval for the construction of an impoundment or pit.

This Notice Shall Include:

Pursuant to W. Va. Code § 22-6A-10(b), this notice shall include: (1) copies of the application; (2) the erosion and sediment control plan required by section seven of this article; and (3) the well plat.

Pursuant to W. Va. Code § 22-6A-10(f), this notice shall include: (1) a statement of the time limits for filing written comments: (2) who may file written comments; (3) the name and address of the secretary for the purpose of filing the comments and obtaining additional information; and (4) a statement that the persons may request, at the time of submitting written comments, notice of the permit decision and a list of persons qualified to test water.

Pursuant to W. Va. Code R. § 35-8-5.7.a, the operator shall provide the Well Site Safety Plan to the surface owner and any water purveyor or surface owner subject to notice and water testing as provided in section 15 of this rule.

Pursuant to W. Va. Code R. § 35-8-15.2.c, this notice shall: (1) contain a statement of the surface owner's and water purveyor's right to request sampling and analysis; (2) advise the surface owner and water purveyor of the rebuttable presumption for contamination or deprivation of a fresh water source or supply; advise the surface owner and water purveyor that refusal to allow the operator to conduct a pre-drilling water well test constitutes a method to rebut the presumption of liability; (3) advise the surface owner and water purveyor of his or her independent right to sample and analyze any water supply at his or her own expense; advise the surface owner and water purveyor whether or not the operator will utilize an independent laboratory to analyze any sample; and (4) advise the surface owner and or water purveyor that he or she can obtain from the Chief a list of water testing laboratories in the subject area capable of and qualified to test water supplies in accordance with standard acceptable methods.

Additional information related to horizontal drilling may be obtained from the Secretary, at the WV Department of Environmental Protection headquarters, located at 601 57th Street, SE, Charleston, WV 25304 (304-926-0450) or by visiting www.dep.wv.gov/oil-and-gas/pages/default.aspx.

Well Location Restrictions

Pursuant to W. Va. Code § 22-6A-12, Wells may not be drilled within two hundred fifty feet measured horizontally from any existing water well or developed spring used for human or domestic animal consumption. The center of well pads may not be located within six hundred twenty-five feet of an occupied dwelling structure, or a building two thousand five hundred square feet or larger used to house or shelter dairy cattle or poultry husbandry. This limitation is applicable to those wells, developed springs, dwellings or agricultural buildings that existed on the date a notice to the surface owner of planned entry for surveying or staking as provided in section ten of this article or a notice of intent to drill a horizontal well as provided in subsection (b), section sixteen of this article was provided, whichever occurs first, and to any dwelling under construction prior to that date. This limitation may be waived by written consent of the surface owner transmitted to the department and recorded in the real property records maintained by the clerk of the county commission for the county in which such property is located. Furthermore, the well operator may be granted a variance by the secretary from these distance restrictions upon submission of a plan which identifies the sufficient measures, facilities or practices to be employed during well site construction, drilling and operations. The variance, if granted, shall include terms and conditions the department requires to ensure the safety and protection of affected persons and property. The terms and conditions may include insurance, bonding and indemnification, as well as technical requirements. (b) No well pad may be prepared or well drilled within one hundred feet measured horizontally from any perennial stream, natural or artificial lake, pond or reservoir, or a wetland, or within three hundred feet of a naturally reproducing trout stream. No well pad may be located within one thousand feet of a surface or ground water intake of a public water supply. The distance from the public water supply as identified by the department shall be measured as follows: (1) For a surface water intake on a lake or reservoir, the distance shall be measured from the boundary of the lake or reservoir. (2) For a surface water intake on a flowing stream, the distance shall be measured from a semicircular radius extending upstream of the surface water intake. (3) For a groundwater source, the distance shall be measured from the wellhead or spring. The department may, in its discretion, waive these distance restrictions upon submission of a plan identifying sufficient measures, facilities or practices to be employed during well site construction, drilling and operations to protect the waters of the state. A waiver, if granted, shall impose any permit conditions as the secretary considers necessary. (c) Notwithstanding the foregoing provisions of this section, nothing contained in this section prevents an operator from conducting the activities permitted or authorized by a Clean Water Act Section 404 permit or other approval from the United States Army Corps of Engineers within any waters of the state or within the restricted areas referenced in this section. (d) The well location restrictions set forth in this section shall not apply to any well on a multiple well pad if at least one of the wells was permitted prior to the effective date of this article, (e) The secretary shall, by December 31, 2012, report to the Legislature on the noise, light, dust and volatile organic compounds generated by the drilling of horizontal wells as they relate to the well location restrictions regarding occupied dwelling structures pursuant to this section. Upon a finding, if any, by the secretary that the well location restrictions regarding occupied dwelling structures are inadequate or otherwise require alteration to address the items

Office of Oil and Gas

4705102028

APR 9 2018

WW-6A (8-13)

WV Department of Environmental Protection API NO. 47-051 OPERATOR WELL NO. Ten High 1S-16HU
Well Pad Name: Ten High

examined in the study required by this subsection, the secretary shall have the authority to propose for promulgation legislative rules establishing guidelines and procedures regarding reasonable levels of noise, light, dust and volatile organic compounds relating to drilling horizontal wells, including reasonable means of mitigating such factors, if necessary.

Water Well Testing:

Pursuant to West Virginia Code § 22-6A-10(d), notification shall be made, with respect to surface landowners identified in subsection (b) or water purveyors identified in subdivision (5), subsection (b) of this section, of the opportunity for testing their water well. The operator shall provide an analysis to such surface landowner or water purveyor at their request.

Water Testing Laboratories:

Pursuant to West Virginia Code § 22-6A-10(i), persons entitled to notice pursuant to subsection (b) of this section may contact the department to ascertain the names and locations of water testing laboratories in the subject area capable and qualified to test water supplies in accordance with standard accepted methods. In compiling that list of names the department shall consult with the state Bureau for Public Health and local health departments. A surface owner and water purveyor has an independent right to sample and analyze any water supply at his or her own expense. The laboratory utilized by the operator shall be approved by the agency as being certified and capable of performing sample analyses in accordance with this section.

Rebuttable Presumption for Contamination or Deprivation of a Fresh Water Source or Supply:

W. Va. Code § 22-6A-18 requires that (b) unless rebutted by one of the defenses established in subsection (c) of this section, in any action for contamination or deprivation of a fresh water source or supply within one thousand five hundred feet of the center of the well pad for horizontal well, there is a rebuttable presumption that the drilling and the oil or gas well or either was the proximate cause of the contamination or deprivation of the fresh water source or supply. (c) In order to rebut the presumption of liability established in subsection (b) of this section, the operator must prove by a preponderance of the evidence one of the following defenses: (1) The pollution existed prior to the drilling or alteration activity as determined by a predrilling or prealteration water well test. (2) The landowner or water purveyor refused to allow the operator access to the property to conduct a predrilling or prealteration water well test. (3) The water supply is not within one thousand five hundred feet of the well. (4) The pollution occurred more than six months after completion of drilling or alteration activities. (5) The pollution occurred as the result of some cause other than the drilling or alteration activity. (d) Any operator electing to preserve its defenses under subdivision (1), subsection (c) of this section shall retain the services of an independent certified laboratory to conduct the predrilling or prealteration water well test. A copy of the results of the test shall be submitted to the department and the surface owner or water purveyor in a manner prescribed by the secretary. (e) Any operator shall replace the water supply of an owner of interest in real property who obtains all or part of that owner's supply of water for domestic, agricultural, industrial or other legitimate use from an underground or surface source with a comparable water supply where the secretary determines that the water supply has been affected by contamination, diminution or interruption proximately caused by the oil or gas operation, unless waived in writing by that owner. (f) The secretary may order the operator conducting the oil or gas operation to: (1) Provide an emergency drinking water supply within twenty-four hours; (2) Provide temporary water supply within seventy-two hours; (3) Within thirty days begin activities to establish a permanent water supply or submit a proposal to the secretary outlining the measures and timetables to be used in establishing a permanent supply. The total time in providing a permanent water supply may not exceed two years. If the operator demonstrates that providing a permanent replacement water supply cannot be completed within two years, the secretary may extend the time frame on case-by-case basis; and (4) Pay all reasonable costs incurred by the real property owner in securing a water supply. (g) A person as described in subsection (b) of this section aggrieved under the provisions of subsections (b), (e) or (f) of this section may seek relief in court... (i) Notwithstanding the denial of the operator of responsibility for the damage to the real property owner's water supply or the status of any appeal on determination of liability for the damage to the real property owner's water supply, the operator may not discontinue providing the required water service until authorized to do so by the secretary or a court of competent jurisdiction.

Written Comment:

Pursuant to West Virginia Code § 22-6A-11(a), all persons described in subsection (b), section ten of this article may file written comments with the secretary as to the location or construction of the applicant's proposed well work within thirty days after the application is filed with the secretary. All persons described in West Virginia Code § 22-6A-10(b) may file written comments as to the location or construction of the applicant's proposed well work to the Secretary at:

Chief, Office of Oil and Gas Department of Environmental Protection 601 57th St. SE Charleston, WV 25304 (304) 926-0450

Such persons may request, at the time of submitting written comments, notice of the permit decision and a list of persons qualified to test water. NOTE: YOU ARE NOT REQUIRED TO FILE ANY COMMENT.

RECEIVED Office of Oil and Gas 4705102028

WW-6A (8-13) APR 9 2018

WV Department of Environmental Protection API NO. 47- 051 OPERATOR WELL NO. Ten High 1S-16HU
Well Pad Name: Ten High

Time Limits and Methods for Filing Comments.

The law requires these materials to be served on or before the date the operator files its Application. You have THIRTY (30) DAYS after the filing date to file your comments. Comments must be filed in person or received in the mail by the Chief's office by the time stated above. You may call the Chief's office to be sure of the date. Check with your postmaster to ensure adequate delivery time or to arrange special expedited handling. If you have been contacted by the well operator and you have signed a "voluntary statement of no objection" to the planned work described in these materials, then the permit may be issued at any time.

Pursuant to West Virginia Code § 22-6A-11(c)(2), Any objections of the affected coal operators and coal seam owners and lessees shall be addressed through the processes and procedures that exist under sections fifteen, seventeen and forty, article six of this chapter, as applicable and as incorporated into this article by section five of this article. The written comments filed by the parties entitled to notice under subdivisions (1), (2), (4), (5) and (6), subsection (b), section ten of this article shall be considered by the secretary in the permit issuance process, but the parties are not entitled to participate in the processes and proceedings that exist under sections fifteen, seventeen or forty, article six of this chapter, as applicable and as incorporated into this article by section five of this article.

Comment Requirements

Your comments must be in writing and include your name, address and telephone number, the well operator's name and well number and the approximate location of the proposed well site including district and county from the application. You may add other documents, such as sketches, maps or photographs to support your comments.

Disclaimer: All comments received will be placed on our web site http://www.dep.wv.gov/oil-and-gas/Horizontal-Permits/Pages/default.aspx and the applicant will automatically be forwarded an email notice that such comments have been submitted. The applicant will be expected to provide a response to comments submitted by any surface owner, water purveyor or natural gas storage operator noticed within the application.

Permit Denial or Condition

The Chief has the power to deny or condition a well work permit. Pursuant to West Virginia Code § 22-6A-8(d), the permit may not be issued or be conditioned, including conditions with respect to the location of the well and access roads prior to issuance if the director determines that:

- (1) The proposed well work will constitute a hazard to the safety of persons;
- (2) The plan for soil erosion and sediment control is not adequate or effective;
- (3) Damage would occur to publicly owned lands or resources; or
- (4) The proposed well work fails to protect fresh water sources or supplies.

A permit may also be denied under West Virginia Code § 22-6A-7(k), the secretary shall deny the issuance of a permit if the secretary determines that the applicant has committed a substantial violation of a previously issued permit for a horizontal well, including the applicable erosion and sediment control plan associated with the previously issued permit, or a substantial violation of one or more of the rules promulgated under this article, and in each instance has failed to abate or seek review of the violation within the time prescribed by the secretary pursuant to the provisions of subdivisions (1) and (2), subsection (a), section five of this article and the rules promulgated hereunder, which time may not be unreasonable.

Pursuant to West Virginia Code § 22-6A-10(g), any person entitled to submit written comments to the secretary pursuant to subsection (a), section eleven of this article, shall also be entitled to receive from the secretary a copy of the permit as issued or a copy of the order modifying or denying the permit if the person requests receipt of them as a part of the written comments submitted concerning the permit application. Such persons may request, at the time of submitting written comments, notice of the permit decision and a list of persons qualified to test water.

4705102028

WW-6A (8-13)

API NO. 47-051 OPERATOR WELL NO. Ten High 1S-16HU Well Pad Name: Ten High

Notice is hereby given by:

Well Operator: Tug Hill Operating, LLC

Telephone: 724-749-8388

Email: amiller@tug-hillop.com

Address: 380 Southepointe Blvd, Southpointe Plaza II, Suite 200

Canonsburg, PA 15317

Facsimile: 724-338-2030

Oil and Gas Privacy Notice:

The Office of Oil and Gas processes your personal information, such as name, address and telephone number, as part of our regulatory duties. Your personal information may be disclosed to other State agencies or third parties in the normal course of business or as needed to comply with statutory or regulatory requirements, including Freedom of Information Act requests. Our office will appropriately secure your personal information. If you have any questions about our use or your personal information, please contact DEP's Chief Privacy Officer at depprivacyofficer@wv.gov.

COMMONWEALTH OF PENNSYLVANIA

NOTARIAL SEAL MAUREEN A STEAD Notary Public CECIL TWP, WASHINGTON COUNTY My Commission Expires Jan 28, 2019

Subscribed and sworn before me this 3 day of APRIL 2018.

Notary Public

Notary Public

My Commission Expires

RECEIVED Office of Oil and Gas

9 2018

Operator Well Nos. TEN HIGH 1S-16HU

WW-6A Notice of Application Attachment 1 of 1

Surface Owner(s):

Name:

Teresa Anne Hughes and Michael J.

Address:

252 Conkle Drive

Glen Easton, WV 26039

Brenda Joyce Whetzel 1863 Shepherds Ridge Lane Glen Easton, WV 26039

Larry Lee Conkle and Donna D.

154 Conkle Drive

Glen Easton, WV 26039

RECEIVED Office of Oil and Gas

APR 9 2018

Exhibit WW-6A

Tug Hill Operating, LLC 380 Southpointe Blvd, Suite 200 Cannonsburg, PA 15137

Residences within Two-Thousand Feet (2,000')

Well:

Ten High 1S - 16HU

District:

Meade (House #'s 1-3)

State:

WV

There are three (3) residences, no businesses, no churches, no schools or no emergency facilities within two-thousand feet (2,000') of the above referenced well location.

House 1

TM 7 Pcl. 24

Lawrence & Shirley Conkle Ests/

Phone: 304-845-1808; 304-848-1808

Physical Address:

77B Shepards Lane 932 Shepherd Ridge Ln.

Glen Easton, WV 26039

Tax Address:

75 Arlington Ave.

Moundsville, WV 26041

House 2

TM 7 Pcl. 25

Thomas R. & Kimberly Whitfield

Phone: 304-843-1753

Physical Address:

53 Sallys Backbone Rd.

1834 Sally's Backbone Rd. Glen Easton, WV 26039

Tax Address:

1838 Sallys Backbone Rd.

Glen Easton, WV 26039

House 3

TM 7 Pcl. 25

Thomas R. & Kimberly Whitfield

Phone: 304-843-1753

Physical Address:

53 Sallys Backbone Rd.

1838 Sally's Backbone Rd.

Glen Easton, WV 26039

Tax Address:

Same

RECEIVED Office of Oil and Gas

APR 9 2018

51-02028

WW-6A

9 2018 APR

PROPOSED WV Department of TEN HIGH 1S - 16HU

SUPPLEMENT PG. 1B

21 11 21 1200 WELL PAD CENTER NAD83 LAT: 39.8069640 LON: -80.6808608 TEN HIGH 1S **16HU** 9 Bawman 21 278 1300

NOTE: THERE APPEARS TO BE THREE (3) POSSIBLE WATER SOURCES WITHIN 2,000'.



	TOPO SI	ECTION:	OPERATOR:			
	GLEN EAS	STON 7.5'	PREPARED FOR: TUG HILL OPERATING, LLC			
	COUNTY	DISTRICT	380 SOUTHPOINTE BLVD			
	MARSHALL	MEADE	SUITE 200 CANONSBURG, PA 15317			
	DRAWN BY	JOB NO.	DATE	SCALE		
1	K.G.M. 8655		08-29-17	1" - 1000'		



WW-6A3 (1/12)

Operator Well No. TEN HIGH 1S-16HU

STATE OF WEST VIRGINIA DEPARTMENT OF ENVIRONMENTAL PROTECTION, OFFICE OF OIL AND GAS NOTICE OF ENTRY FOR PLAT SURVEY

Notice Ti entry	me Requiremer	nt: Noti			least SEVEN (7) day	s but no more than	n FORTY-FIVE	(45) days prior to		
Date of N	otice: December 9,	2016	Date of Plan	nned Er	ntry: December 20, 2016					
Delivery	method pursua	nt to W	est Virginia C	ode § 2	2-6A-10a					
DED DED	SONAL [PE	GISTERED	-	METHOD OF DEL	IVERY THAT RE	OUIRES A			
					RECEIPT OR SIGN					
SER	VICE	MA	III.		RECEIPT OR SIGN	ATUKE CONFIR	WATION			
on to the a but no mo beneath so owner of and Sedin	surface tract to core than forty-fivuch tract that has minerals underly nent Control Ma	onduct e days p s filed a ving suc nual and	any plat surveys prior to such ent declaration pur h tract in the co d the statutes an	s require try to: (suant to unty tan d rules	filing a permit appliced pursuant to this are 1) The surface owner 2) section thirty-six, are 3 records. The notice 3 related to oil and gas 4 tion, including the ac-	ticle. Such notice s of such tract; (2) the ticle six, chapter to shall include a state exploration and pro-	shall be provided to any owner or le wenty-two of this atement that copic roduction may be	at least seven days essee of coal seams code; and (3) any es of the state Erosion obtained from the ary's web site, to		
enable the	surface owner t	to obtain	n copies from th	e secre	tary.			TOENED, ONE		
								RECEIVED Gas		
Notice is	hereby provide	d to:						0 2018		
SUR	FACE OWNER	(s)		1	■ COAI	OWNER OR LE	SSEE	AFI		
Name:	ESTATE OF LAWRENCE &		AE CONKLE dia Ray Cankia	1						
	75 ARLINGTON AVEN	NUE		-	Name: MURRAY ENERGY CORPORATION Address: 46226 NATIONAL ROAD Environmental Protes					
rudross.	MOUNDSVILLE, WV 2					ST. CLAIRSVILLE, OH 439	950	Ettaura		
Name:	ROY A CONKLE, SR.	1		-						
	75 ARLINGTON AVEN	NUE			■ MINE	RAL OWNER(s)		,		
	MOUNDSVILLE, WV 2	26041		-		ATE OF LAWRENCE & SHIRLE	EY MAE CONKLE d/o Roy C	onkle /		
Name:	LARRY CONKLE	1				5 ARLINGTON AVENUE				
Address:	154 CONKLE DRIVE				-	MOUNDSVILLE, WV 2604		**		
	GLEN EASTON, WV 2	26039	**SEE ATTACHED**	7	*please attac	additional forms if ne	cessary			
Pursuant i a plat sur	s hereby given to West Virginia vey on the tract o	Code §		otice is			l operator is plan	ning entry to conduct		
State:	WEST VIRGINI	IA.				ide & Longitude:	LAT 39.8067775 LONG -80.6809192			
County:	MARSHALL				Public Road A	ccess:	SHEPHERD RIDGE LANE (Co. RT. 21/9)			
District:	MEADE				Watershed:	25	HUC-10 FISH CREEK			
Quadrang	le: GLEN EASTON	17.5'			Generally use	d farm name:	LAWRENCE CONKLE	SR.		
may be of Charlesto obtained t	btained from the n, WV 25304 (3 from the Secretar	Secreta 304-926 ry by vi	ry, at the WV II-0450). Copies	Departm of such	al and the statutes and ent of Environmenta documents or additi v/oil-and-gas/pages/o	l Protection headquonal information re	uarters, located a	t 601 57 th Street, SE,		
INTERPORTE	hereby given	DY:			4-44-5-5					
			21.10(2)				and the state of t	the state of the s		
Well Ope	rator: TUG HILL O	PERATIN	G, LLC		Address:	380 SOUTHPOINTE BL		LAZA II, SUITE 200		
	rator: TUG HILL O	PERATIN	G, LLC		Address: Facsimile:	380 SOUTHPOINTE BL CANONSBURG, PA153		LAZA II, SUITE 200		

Oil and Gas Privacy Notice:

The Office of Oil and Gas processes your personal information, such as name, address and telephone number, as part of our regulatory duties. Your personal information may be disclosed to other State agencies or third parties in the normal course of business or as needed to comply with statutory or regulatory requirements, including Freedom of Information Act requests. Our office will appropriately secure your personal information. If you have any questions about our use or your personal information, please contact DEP's Chief Privacy Officer at deprivacyofficer@wv.gov.

Operator Well No. TEN HIGH 1S-16HU

WW-6A3 Notice of Entry for Plat Survey Attachment 1 of 1

Surface Owner(s):

Name: Address: Teresa Hughes 252 Conkle Drive

Glen Easton, WV 26039

Brenda Joyce Wetzel

RD 1, Box 79

Glen Easton, WV 26039

Surface Owner(s) Access Road:

Name:

Robert G. Hubbs and Scarlett E. Otte

132 Sheperd Ridge Lane Glen Easton, WV 26039

Mineral Owner(s):

Name:

Roy A. Conkle, Sr. 75 Arlington Avenue Moundsville, WV 26041

Larry Conkle

154 Conkle Drive

Glen Easton, WV 26039

Teresa Hughes 252 Conkle Drive

Glen Easton, WV 26039

Brenda Joyce Wetzel

RD 1, Box 79

Glen Easton, WV 26039

RECEIVED Office of Oil and Gas

9 2018 APR

WW-6A5 (1/12) Operator Well No. Ten High 1S-16HU

STATE OF WEST VIRGINIA DEPARTMENT OF ENVIRONMENTAL PROTECTION, OFFICE OF OIL AND GAS NOTICE OF PLANNED OPERATION

Notice Time Date of Noti		e shall be provided no Date Permit Ap	later than the filing oplication Filed: 04/0		application.	
Delivery me	thod pursuant to W	est Virginia Code § 2	2-6A-16(c)			
■ CERTI	FIED MAIL	П	HAND			
	RN RECEIPT REQU	ESTED	DELIVERY			
return receipt the planned or required to be drilling of a damages to the	t requested or hand de operation. The notice e provided by subsect horizontal well; and the surface affected by	elivery, give the surface required by this surface tion (b), section ten of (3) A proposed surface oil and gas operation	ce owner whose land be a be a compension of this article to a surface use and compension the date to the extent the date.	I will be used for de: (1) A copy ace owner whose sation agreement amages are com	cation, an operator shall, by certified mail or the drilling of a horizontal well notice of of this code section; (2) The information se land will be used in conjunction with the at containing an offer of compensation for pensable under article six-b of this chapter, sted in the records of the sheriff at the time	
Notice is her	eby provided to the	SURFACE OWNER	R(s)			
		s of the sheriff at the t				
	of Lawrence & Shirley Mae Co	onkle c/o Roy Conkle	Name:	Roy A. Conkle, Sr.		
Address: 75 A	ndsville, WV 26041		Address	75 Arlington Avenu Moundsville, WV 26		
operation on State:	the surface owner's West Virginia	land for the purpose o		l well on the tra Easting:	527.316.63	
County:	Marshall			Northing:	4,406,361.38	
District:	Meade		Public Road		Shepherd Ridge Lane (Co. Rt. 21/9) LAWRENCE & SHIRLEY CONKLE, ESTS	
Quadrangle: Watershed:	Glen Easton 7.5' (HUC 10) Fish Creek		Generally use	ed farm name:	LAWRENCE & SHIRLET CONRLE, ESTS	
Pursuant to V to be provide horizontal we surface affect information	ed by W. Va. Code ell; and (3) A propose ted by oil and gas of related to horizontal , located at 601 57 th	§ 22-6A-10(b) to a sed surface use and concerations to the extendrilling may be obtain	urface owner whose impensation agreeme t the damages are co and from the Secret	e land will be un nt containing ar empensable und tary, at the WV	code section; (2) The information required used in conjunction with the drilling of a n offer of compensation for damages to the ler article six-b of this chapter. Additional Department of Environmental Protection or by visiting www.dep.wv.gov/oil-and-	
Well Operato	Or: Tug Hill Operating, LLC		Address:	380 Southpointe Blv	vd, Southepointe Plaza II, Suite 200	
Telephone:	724-749-8388			Canonsburg, PA 15317		
Email:	amiller@tug-hillop.com		Facsimile:	mile: 724-338-2030		
	Privacy Notice: f Oil and Gas process	es your personal info	rmation, such as nam	e. address and t	telephone number, as part of our regulatory	

duties. Your personal information may be disclosed to other State agencies or third parties in the normal course of business or as needed to comply with statutory or regulatory requirements, including Freedom of Information Act requests. Our office will appropriately secure your personal information. If you have any questions about our use or your personal information, please contact

DEP's Chief Privacy Officer at depprivacyofficer@wv.gov.

Office of Oil and Gas

APR 9 2018

Operator Well Nos. TEN HIGH 1S-16HU

WW-6A5 Notice of Planned Operation...... Attachment 1 of 1

Surface Owner(s):

Name:

Teresa Anne Hughes and Michael J

Address: 252 Conkle Drive

Glen Easton, WV 26039

Brenda Joyce Whetzel 1863 Shepherds Ridge Lane Glen Easton, WV 26039

Larry Lee Conkle and Donna D. 154 Conkle Drive

Glen Easton, WV 26039

Robert G. Hubbs and Scarlett E. Otte

132 Shepherds Ridge Lane Glen Easton, WV 26039

> RECEIVED Office of Oil and Gas

APR 9 2018



WEST VIRGINIA DEPARTMENT OF TRANSPORTATION

Division of Highways

1900 Kanawha Boulevard East • Building Five • Room 110 Charleston, West Virginia 25305-0430 • (304) 558-3505

Thomas J. Smith, P. E. Secretary of Transportation/ Commissioner of Highways

May 16, 2017

James A. Martin, Chief Office of Oil and Gas Department of Environmental Protection 601 57th Street, SE Charleston, WV 25304

Subject: DOH Permit for the Ten High 1N Pad, Marshall County
Ten High 1S Unit-16HU Well site

Dear Mr. Martin,

Jim Justice

Governor

This well site will be accessed from a DOH permit #06-2017-0127 which has been issued to Tug Hill Operating, LLC for access to the State Road for a well site located off of Marshall County Route 21/9 SLS.

The operator has signed a STATEWIDE OIL AND GAS ROAD MAINTENANCE BONDING AGREEMENT and provided the required Bond. This operator is currently in compliance with the DOH OIL AND GAS POLICY dated January 3, 2012.

Very Truly Yours,

Gary K. Clayton, P.E.

Day K. Clayton

Regional Maintenance Engineer Central Office O&G Coordinator

Cc: Jonathan White

Tug Hill Operating, LLC

CH, OM, D-6

File

Office of Silland Case

Office of Silland Case

APR 9 2018

Environmental Entropy of the Column



PLANNED ADDITIVES TO BE USED IN FRACTURING OR STIMULATION

Well No. Ten High 1S-16HU

PRODUCT NAME:	CHEMICAL DESCRIPTION:	PRODUCT USE:	HAZARDOUS COMPONENT:
GBW-20C	Hemicellulase Breaker	Breaker - Water	None
ALPHA 1427		Biocide	Glutaraldehyde – CAS#000111-30-8 Quatemary ammonium chloride CAS# 007173-51-5 Alky dimethyl benzyl ammonium Chloride (C12-16) – CAS#068424-85-1 Ethanol – CAS# 000064-17-5 Water – CAS# 007732-18-5
FRAC SAND	Silica Sand (various Mesh sizes)	Proppant	Crystalline silica (quartz) CAS# 14808-60-7
S-8C, Sand	Silica Sand (100 mesh)	Sand	Silica – CAS# 14808-60-7
GW-3LDF		Gellant - Water	Petroleum Distillate Blend – Proprietary, (Not Associated with Diesel Fuel) Guar gum – CAS# 009000-30-0
FRW-18		Friction Reducer	Hydrotreated light distillate CAS# 064742-47-8
Scaletrol		Scale Inhibitor	Ethylene glycol – CAS# 000107-21-1 Diethylene glycol – CAS# 000111-46-6

