

west virginia department of environmental protection

Office of Oil and Gas 601 57th Street, S.E. Charleston, WV 25304 (304) 926-0450 fax: (304) 926-0452

Austin Caperton, Cabinet Secretary www.dep.wv.gov

Tuesday, June 12, 2018 WELL WORK PERMIT Horizontal 6A / New Drill

TUG HILL OPERATING, LLC 380 SOUTHPOINTE BOULEVARD, PLAZA II **SUITE 200** CANNONSBURG, PA 15317

Permit approval for WELLER 3HM Re: 47-051-02036-00-00

This well work permit is evidence of permission granted to perform the specified well work at the location described on the attached pages and located on the attached plat, subject to the provisions of Chapter 22 of the West Virginia Code of 1931, as amended, and all rules and regulations promulgated thereunder, and to any additional specific conditions and provisions outlined in the pages attached hereto. Notification shall be given by the operator to the Oil and Gas Inspector at least 24 hours prior to the construction of roads, locations, and/or pits for any permitted work. In addition, the well operator shall notify the same inspector 24 hours before any actual well work is commenced and prior to running and cementing casing. Spills or emergency discharges must be promptly reported by the operator to 1-800-642-3074 and to the Oil and Gas Inspector.

Please be advised that form WR-35, Well Operators Report of Well Work is to be submitted to this office within 90 days of completion of permitted well work, as should form WR-34 Discharge Monitoring Report within 30 days of discharge of pits, if applicable. Failure to abide by all statutory and regulatory provisions governing all duties and operations hereunder may result in suspension or revocation of this permit and, in addition, may result in civil and/or criminal penalties being imposed upon the operators.

Per 35 CSR 4-5.2.g this permit will expire in two (2) years from the issue date unless permitted well work is commenced. If there are any questions, please feel free to contact me at (304) 926-0450.

James A. Martin

Chief

Operator's Well Number:

WELLER 3HM Farm Name: ULA F. NELSON

U.S. WELL NUMBER: 47-051-02036-00-00

Horizontal 6A New Drill Date Issued: 6/12/2018

API Number: 47 05/ 02036

PERMIT CONDITIONS

West Virginia Code § 22-6A-8(d) allows the Office of Oil and Gas to place specific conditions upon this permit. Permit conditions have the same effect as law. Failure to adhere to the specified permit conditions may result in enforcement action.

CONDITIONS

- 1. This proposed activity may require permit coverage from the United States Army Corps of Engineers (USACE). Through this permit, you are hereby being advised to consult with USACE regarding this proposed activity.
- 2. If the operator encounters an unanticipated void, or an anticipated void at an unanticipated depth, the operator shall notify the inspector within 24 hours. Modifications to the casing program may be necessary to comply with W. Va. Code § 22-6A-5a (12), which requires drilling to a minimum depth of thirty feet below the bottom of the void, and installing a minimum of twenty (20) feet of casing. Under no circumstance should the operator drill more than one hundred (100) feet below the bottom of the void or install less than twenty (20) feet of casing below the bottom of the void.
- 3. When compacting fills, each lift before compaction shall not be more than 12 inches in height, and the moisture content of the fill material shall be within limits as determined by the Standard Proctor Density test of the actual soils used in specific engineered fill, ASTM D698, Standard Test Method for Laboratory Compaction Characteristics of Soil Using Standard Effort, to achieve 95 % compaction of the optimum density. Each lift shall be tested for compaction, with a minimum of two tests per lift per acre of fill. All test results shall be maintained on site and available for review.
- 4. Operator shall install signage per § 22-6A-8g (6) (B) at all source water locations included in their approved water management plan within 24 hours of water management plan activation.
- 5. Oil and gas water supply wells will be registered with the Office of Oil and Gas and all such wells will be constructed and plugged in accordance with the standards of the Bureau for Public Health set forth in its Legislative rule entitled Water Well Regulations, 64 C.S.R. 19. Operator is to contact the Bureau of Public Health regarding permit requirements. In lieu of plugging, the operator may transfer the well to the surface owner upon agreement of the parties. All drinking water wells within fifteen hundred feet of the water supply well shall be flow tested by the operator upon request of the drinking well owner prior to operating the water supply well.
- 6. Pursuant to the requirements pertaining to the sampling of domestic water supply wells/springs the operator shall, no later than thirty (30) days after receipt of analytical data provide a written copy to the Chief and any of the users who may have requested such analyses.
- 7. 24 hours prior to the initiation of the completion process the operator shall notify the Chief or his designee.
- 8. During the completion process the operator shall monitor annular pressures and report any anomaly noticed to the chief or his designee immediately.
- 9. If any explosion or other accident causing loss of life or serious personal injury occurs in or about a well or well work on a well, the well operator or its contractor shall give notice, stating the particulars of the explosion or accident, to the oil and gas inspector and the Chief, within 24 hours of said accident.
- 10. During the casing and cementing process, in the event cement does not return to the surface, the oil and gas inspector shall be notified within 24 hours.

API Number: 47 05/02036

PERMIT CONDITIONS

11. The operator shall provide to the Office of Oil and Gas the dates of each of the following within 30 days of their occurrence: completion of construction of the well pad, commencement of drilling, cessation of drilling, completion of any other permitted well work, and completion of the well. Such notice shall be provided by sending an email to DEPOOGNotify@wv.gov.

WW-6B (04/15)

API NO. 47- <u>051</u>	
OPERATOR WELL N	O. Weller 3HM
Well Pad Name: 니	у

STATE OF WEST VIRGINIA DEPARTMENT OF ENVIRONMENTAL PROTECTION, OFFICE OF OIL AND GAS WELL WORK PERMIT APPLICATION

1) Well Operator:	Tug Hill Ope	erating, LL	С	494510851	Marshall	Franklin	New Martinsville
· -				Operator ID	County	District	Quadrangle
2) Operator's Well	Number: We	eller 3HM		Well Pa	nd Name: Lily		
3) Farm Name/Sur	face Owner:	Ula F. Nels	son	Public Ro	oad Access: Ro	oute 2/2	
4) Elevation, curre	nt ground:	1273'	E	levation, proposed	l post-construct	tion: 1273'	
5) Well Type (a)	Gas X	C	oil _	Und	derground Stora	age	
Ot	her						
(b)	If Gas Sha	llow <u>x</u>		Deep			
	Hor	izontal <u>x</u>				ı	W/ ~/18
6) Existing Pad: Yo	es or No Yes	· · · · · · · · · · · · · · · · · · ·			<u> </u>	l	3/26/18
7) Proposed Target	` ,			•	- .		
Marcellus is the ta	rget formation a	at a depth of	6471'	- 6524', thickness of	53' and an antici	pated approx.	pressure of 3800 psi.
8) Proposed Total	Vertical Deptl	n: 6,624'					
9) Formation at To	tal Vertical D	epth: Onc	ndag	ja			
10) Proposed Total	Measured De	epth: 15,5	572'				
11) Proposed Horiz	zontal Leg Le	ngth: 7,92	27				
12) Approximate F	resh Water St	rata Depths	s:	70', 871'			
13) Method to Dete	ermine Fresh	Water Dept	hs:	Use shallow offset wells to determine dec	pest freshwater. Or determine usin	ng predrill tosts, testing while	a drilling or petrophysical evaluation of resistivity
14) Approximate S	altwater Dept	hs: <u>1,740'</u>		<u> </u>			
15) Approximate C	Coal Seam Dep	oths: Sewi	ckley	Coal - 778' and	Pittsburgh Co	al - 866'	
16) Approximate D	epth to Possi	ble Void (c	oal m	ine, karst, other):	None		
17) Does Proposed directly overlying o				ms Yes	N	o <u>x</u>	Office of Oil and Gas
(a) If Yes, provid	e Mine Info:	Name:					APR 1 7 2018
		Depth:					- W/2 2018
		Seam:					Environmental Protection
		Owner:					

Δ	PI	NO	47-	051	

OPERATOR WELL NO. Weller 3HM

Well Pad Name: Lily

18)

CASING AND TUBING PROGRAM

47 05 102036

TYPE	Size (in)	New or Used	Grade	Weight per ft. (lb/ft)	FOOTAGE: For Drilling (ft)	INTERVALS: Left in Well (ft)	CEMENT: Fill-up (Cu. Ft.)/CTS
Conductor	30"	NEW	BW	BW	100'	100'	216ft^3(CTS)
Fresh Water	13 3/8"	NEW	J55	54.5#	971'	971' 🗸	966ft^3(CTS)
Coal	13 3/8"	NEW	J55	54.5#	971'	971'	966ft^3(CTS)
Intermediate	9 5/8"	NEW	J55	36#	2629'	2646' V	877ft^3(CTS)
Production	5 1/2"	NEW	P110	20#	14,267'	15,572'	3985ft^3(CTS)
Tubing	2 3/8"	NEW	N80	4.7#	7,045'		
Liners							

J2/28/18

ТҮРЕ	Size (in)	Wellbore Diameter (in)	Wall Thickness (in)	Burst Pressure (psi)	Anticipated Max. Internal Pressure (psi)	Cement Type	<u>Cement</u> <u>Yield</u> (cu. ft./k)
Conductor	30"	36"	1.0	2,333	1,866	CLASS A	1.2
Fresh Water	13 3/8"	17.5"	.33	2,740	2,192	SEE#24	1.2
Coal	13 3/8"	17.5"	.33	2,740	2,192	SEE #24	1.2
Intermediate	9 5/8"	12 1/4"	.352	3,520	2,816	SEE #24	1.19
Production	5 1/2"	8 7/8_8 3/4	.361	12,640	10,112	SEE #24	1.17/1.19
Tubing	2 3/8"		.19	11,200	8,960		
Liners	7-1-51						

PACKERS

Kind:	N/A	
Sizes:	N/A	Office of Oil and
Depths Set:	N/A	APR 17 2018 WW Department of Environmental Protect

WW-6B	
(10/14)	

API NO. 47- 051	- 02034
OPERATOR WE	LL NO. Weller 3HM
Well Pad Nam	e. Lilv

19) Describe proposed well work, including the drilling and plugging back of any pilot hole:	3/28/18
Drill through the Marcellus tagging less than 100' from the top of the Onondata to get d	epths and log

Dril data. Plug back to proposed kick off point. Drill the horizontal section to planned and proposed TD. Run casing and cement to surface. Run Bond Log from app. 60 deg to surface. Make clean out run and stimulate.

20) Describe fracturing/stimulating methods in detail, including anticipated max pressure and max rate:

Well to be completed with approximately 19,817,500 lb. proppant and 306,393 barrels of water. Max rate = 80bpm; max psi = 9,000#.

- 21) Total Area to be disturbed, including roads, stockpile area, pits, etc., (acres): 11.08 acres
- 22) Area to be disturbed for well pad only, less access road (acres): 4.96 acres
- 23) Describe centralizer placement for each casing string:

Will run 3 centralizers on surface casing at equal distance. Intermediate will have 1 centralizer every other joint. Production casing will have one centralizer every other joint in lateral, one centralizer every ioint through curve, one centralizer every other joint to surface.

24) Describe all cement additives associated with each cement type:

*See attachment

25) Proposed borehole conditioning procedures:

Will circulate a minimum of 3 hours at TD, short trip to curve, circulate bottoms up, check for flower of Oil and Gas POOH.

APR 1 7 2018 WV Department of Environmental Protection

*Note: Attach additional sheets as needed.

Conductor, Coal and Fresh Water Casing Cement:

Premium NE-1 + 2% CaCl

- -Premium NE-1 Class A Portland API Spec
- -CaCl Calcium Chloride

Intermediate Casing:

Premium NE-1 + 2% bwoc CaC1₂ + 46.5% Fresh Water

- -Premium NE-1 Class A Portland API spec
- -CaCl₂ Calcium Chloride
- -Cello Flake Fluid Loss Preventer

Kick Off Plug:

Class H Cement + 1% CD-32 + .7% Sodium Metasilicate + .1% R-3 + .75 gal/100sk FP-13L + 38% Fresh Water

- -Class H Increased Compressive Strength Cement
- -Sodium Metasilicate Free Water Control; Early Strength Additive
- -R-3 Cement Retarder
- -FP-13L Anti-Foaming Agent
- -CaCl₂ Calcium Chloride
- -Cello Flake Fluid Loss Preventer

Production Casing Cement:

<u>Lead</u>: 50:50 (Poz:Premium NE-1) + .2% R-3 + .2% MPA-170 + .75 gal/100sk FP-13L

<u>Tail</u>: Premium NE-1 + .1% bwoc ASA-301 + 60lb/sk ASCA-1 + .35% bwoc BA-10A + .25% bwoc MPA-170, 44 lb sack + .5% bwoc R-3 + .75 gals/100sk FP-13L

- -Poz Fly Ash
- -Premium NE-1 Class A Portland API spec
- -R-3 Cement Retarder
- -MPA-170 Gelling Agent
- -FP-13L Anti-Foaming Agent
- -ASA-301 Free Water Control Agent
- -BA-10A Bonding Agent
- -ASCA-1 Solubility Additive





April 10, 2018

Mr. James Martin, Chief – Office of Oil and Gas WV Department of Environmental Protection 601 57th Street SE Charleston, WV 25304-2345

RE: Lily Well Pad

Mr. Martin:

As a result of conversations with the DEP earlier this month, we are submitting this letter upon your request to explain the existing wetlands on Tug Hill's Lily pad.

Gastar Exploration constructed the Lily Pad in 2012. Tug Hill obtained the pad in 2016 with the acquisition of Gastar's Appalachia assets. When the pad was obtained, the Lily pad had existing wetlands as a direct result of oil and gas operations.

In February of 2018, Tug Hill began submitting permit applications to add more wells to the existing Lily pad. No pad expansion has been proposed or constructed with the submittal of the new permit applications. The proposed wells for the Lily Pad are as follows:

Well Name	API#			
Weller 1HM	(contained in this submission)			
Weller 2HM	(contained in this submission)			
Weller 3HM	(contained in this submission)			
Weller 4HM	47-051-02020			
Weller 5HM	(contained in this submission)			
Weller 6HM	(contained in this submission)			
Weller 7HM	(contained in this submission)			

These are all the wells that are planned at this time. If we decide to add more wells in the future, this letter will be updated to reflect those changes. If you have any questions, please let me know.

Thank you for your consideration.

Sincerely.

Jonathan White Regulatory Analyst

mallon White

Office of Oil and Gas

APR 1 7 2018

WV Department of Environmental Protection 4.6

47 051 02036

Operator's Well No. Weller-3HM

Area of Review

Sources of information to Support 35CSR8 - 5.11: 9.3 et seq.

Description of process to identify potential pathways for well communication during hydraulic fracturing activities.

Data Sources Reviewed:

- 1. IHS Well Data service: Public nationwide data service that pulls directly from State agency Oil and Gas databases
- 2. Farm Maps
- 3. Topo Maps: Recent and older (contact WVGES)
- 4. Check with DPS

Contacted Devin Ducoeur 724-705-0444, <u>dducoeur@dpslandservices.com</u> DPS GIS (12/19/2016) to have him make maps of the wellbores with his information. DPS utilizes WVGES maps for their mapping seems it as the best publicly available. See attached map he provided.

Request maps for:

- 1. Wellbore with IHS All Wells Layer
- 2. Map with Farm lines overlain and any well spots identified on Farm Maps
- 3. More recent (1970s vintage) topos and older topos

Discussion with Phil Dinterman WVGES GIS Department (7/15/2016)

- WVGES has plotted every well spot they have access to and are aware of with that contains a
 coordinate. 30000, 70000, and 90000 series wells are available via the WVGES online map. Some
 locations aren't great due to vintage and manipulation of maps through time
- 30000 series any well drilled prior to 1929 APIs were not assigned to original wells
- 70000 series Well spots pulled from old Farm line maps that the WVGES has access to
- 90000 series Any sources that the WVGES has access that shows a well spot but has no additional supporting information. DEP does not have 90000 series on their maps.
- There can be duplication between wells in the 3 series
- Phil indicated that other Operators are providing a screenshot of the WVGES map with their
 planned well and using that for permits

 Office of Oil and Gas

W Department of Page 1 of Protection



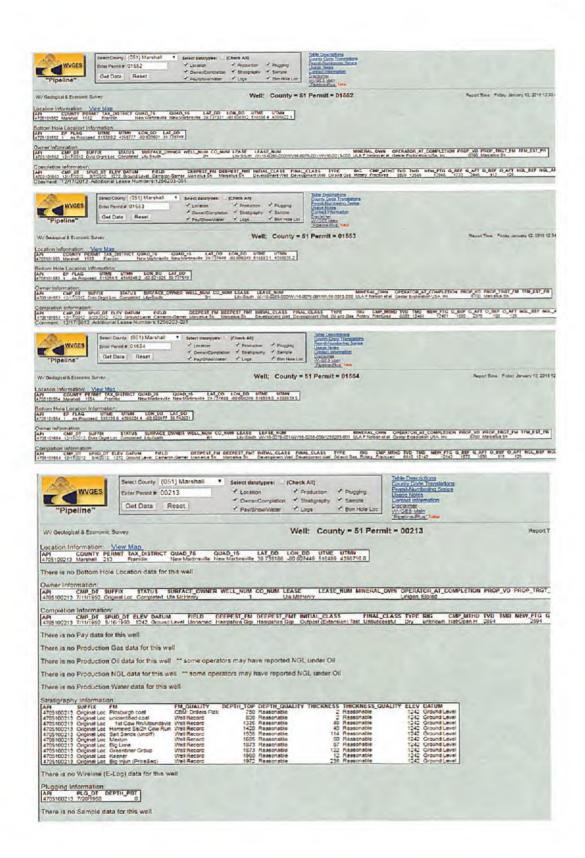
Permit well - Weller-3HM Wells within 500' Buffer

Note: Well spots depicted on Area of Review map (page 3) are derived from State held coordinates. The spots may differ from those depicted on the Well Plat herause the Plat locations represent actual field surveyed locations. Please refer to the Plat for surveyed well spots

API Number	Operator Name	Total Depth	Perforated Fms	Producing zones not perforated	Is this well "known or reasonably expected to penetrate a depth that could be within the range of Fracture propagation"? 1000' is max limit! would assign to wells that might be within in range of fracture propagation	Comments
4705101551	Tug Hill Operating	6508' TVD 12497' MD	Marcellus	Unknown	Yes, existing Marcellus producer. Proper casing and cement should prevent migration of fluids from new wellbore to existing wellbore	Producing Marcellus horizontal well. A field survey was conducted to locate this well and it was found producing at the location shown on the well plat.
4705101552	Tug Hill Operating	6508' TVD 12544' MD	Marcellus	Unknown	Yes, existing Marcellus producer. Proper casing and cement should prevent migration of fluids from new wellbore to existing wellbore	Producing Marcellus horizontal well. A field survey was conducted to locate this well and it was found producing at the location shown on the well plat.
4705101553	Tug Hill Operating	6503' TVD 12434' MD	Marcellus	Unknown	Yes, existing Marcellus producer. Proper casing and cement should prevent migration of fluids from new wellbore to existing wellbore	Producing Marcellus horizontal well. A field survey was conducted to locate this well and it was found producing at the location shown on the well plat.
4705101554	Tug Hill Operating	6512' TVD 12142' MD	Marcellus	Unknown	Yes, existing Marcellus producer. Proper casing and cement should prevent migration of fluids from new wellbore to existing wellbore	Producing Marcellus horizontal well. A field survey was conducted to locate this well and it was found producing at the location shown on the well plat.
4705100213	Elored Linigen	2894' TVD	Hampshire Group	Unknown	No, the well is not deep enough to be within the expected fracture propagation from a Marcellus stimulation. The well is plugged	Well was plugged on 7/20/1950. A field survey was conducted to locate this well and no evidence of this well was found.
4705100683	PPG Industries	3661' TVD	Benson Sd	Unknown	No, the well is not deep enough to be within the expected fracture propagation from a Marcellus stimulation.	Dry hole completed 1981/12/01. A field survey was conducted to locate this well and no evidence of this well was found.
4705170366	Unknown	Unknown	Uknown	Unknown	Uknown but unlikely. Well is likley an old shallow oil or gas well, or a coal test bore.	State records are incomplete. A field survey was conducted to locate this well and no evidence of this well was found.
4705170367		Unknown	Uknown	Unknown	Uknown but unlikely. Well is likley an old shallow oil or gas well, or a coal test bore.	State records are incomplete. A field survey was conducted to locate this well and no evidence of this well was found.



RECEIVED
Office of Oil and Gas APR 1 7 2018 WV Department of Environmental Protection Page 2 of 6

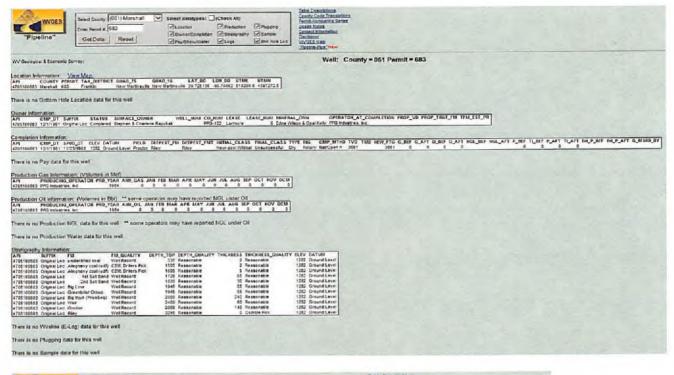


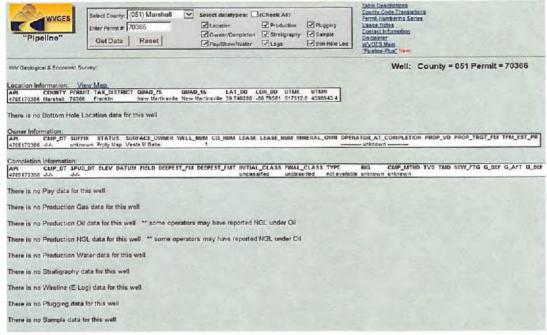
Office of Oil and Gas

APR 1 7 2018

WV Department of Environmental Protection

Page 3 of 6



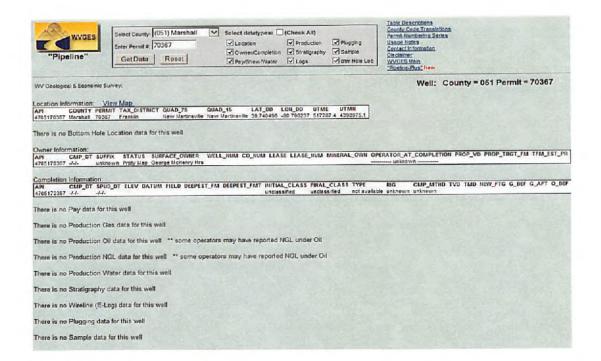


Office of Oil and Gas

APR 1 7 2018

WV Department of Environmental Protection

47 051 02036



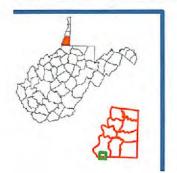
Page 5 of 6

Office of Oil and Gas

APR 1 7 2018

WV Department of Environmental Protection

4705100103 MARSHALL **FRANKLIN** 705101651 4705101653 705101647 4705101623 4705101645 4705101645 4705101645 4710300408 4710304710300408 Legend Well Locations (ims.wvgs.wvnet.edu) WVDEP O & G Permits (tagis.dep.wv.gov) 4710370303 — Weller - 3HM 4710301500 4710301500 500 Ft. Buffer



Map Created: March 9, 2018 Man Current As Of March 9, 2018

- Major Highways - Major Roads Counties

Districts

4705101522

Weller - 3HM Franklin District Marshall County, WV



Office of Oil and Gae APR 17 2018

WV Department of Environmental Protection







30" Csg @ 100' MD / 100' TVD

13 3/8" Csg @ 971'MD / 971'TVD

9 5/8" Csg @ 2,646' MD / 2,600' TVD

Weller-3HM WELL NAME: STATE:

DISTRICT:

Franklin

West Virginia county:

GI Flev:

Marshall

DF Elev: 1,273 15,572 1,273

TH Latitude 39.73731167 -80.80627108 TH Longitude BH Latitude: 39.71371958 BH Longitude: -80.79548673

FORMATION TO	JPS .
Formation	Depth TVD
Deepest Fresh Water	871
Sewickley Coal	778
Pittsburgh Coal	866
Big Lime	2013
Weir	2369
Berea	2553
Gardon	2863
Rhinestreet	5857
Geneseo/Burkett	6365
Tully	6388
Hamilton	6417
Marcellus	6471
Landing Depth	6510
Onondaga	6524
Pilot Hole Depth	6624

			CASING SUM	MARY			
Туре	Hole Size (in)	Csg Size (in)	Depth (MD)	Depth (TVD)	Weight (lb/ft)	Grade	Top of Cemen
Conductor	36	30	100'	100'	BW	BW	Surface
Surface	17.5	13 3/8	971'	971'	54.5	J55	Surface
Intermediate 1	12 1/4	9 5/8	2,546'	2,600*	36	J55	Surface
Production	87/8×83/4	5 1/2	15,572"	5,548'	20	CYHP110	Surface

	CEMENT SUMN	MARY		DRILLING DETAILS			
	Sacks	Class	Density	Fluid Type	Centralizer Notes		
Conductor	291	А	15.6	Air	None		
Surface	985	A	15.6	Air	3 Centralizers at equal distance		
Intermediate 1	861	A	15	Air	1 Centralizer every other jt		
Production	3,518	А	14.5	Air / SOBM	1 every other joint in lateral; 1 per joint in curve; every other jt to sfc		

6,774' ft MD KOP@

Pilot Hole

PH TD @ 6,624' TVD Environmental Protection

Lateral TD @ 15,572' ft MD 6,648 ft TVD



Tug Hill Operating, LLC Casing and Cement Program

Weller-3HM

		Ca	sing		
	String	Grade	Bit Size	Depth (Measured)	Cement Fill Up
Conductor	30"	BW	36"	100'	CTS
Surface	13 3/8"	J55	17 1/2"	971'	CTS
Intermediate	9 5/8"	J55	12 1/4"	2,646'	CTS
Production	5 1/2"	CYHP110	8 7/8 x 8 3/4	15,572'	CTS

Cement

Conductor:	Premium NE-1 + 2% bwoc CaC12 + 46.5% Fresh Water – Conductor Cement mixed at 15.6 ppg, Y=1.2
------------	--

Surface: Premium NE-1 + 2% bwoc CaC12 + 46.5% Fresh Water – Surface Cement mixed at 15.6 ppg, Y=1.2

Intermediate: Premium NE-1 + 1% bwoc CaC12 + 46.5% Fresh Water – Intermediate Cement mixed at 15.6 ppg, Y=1.19

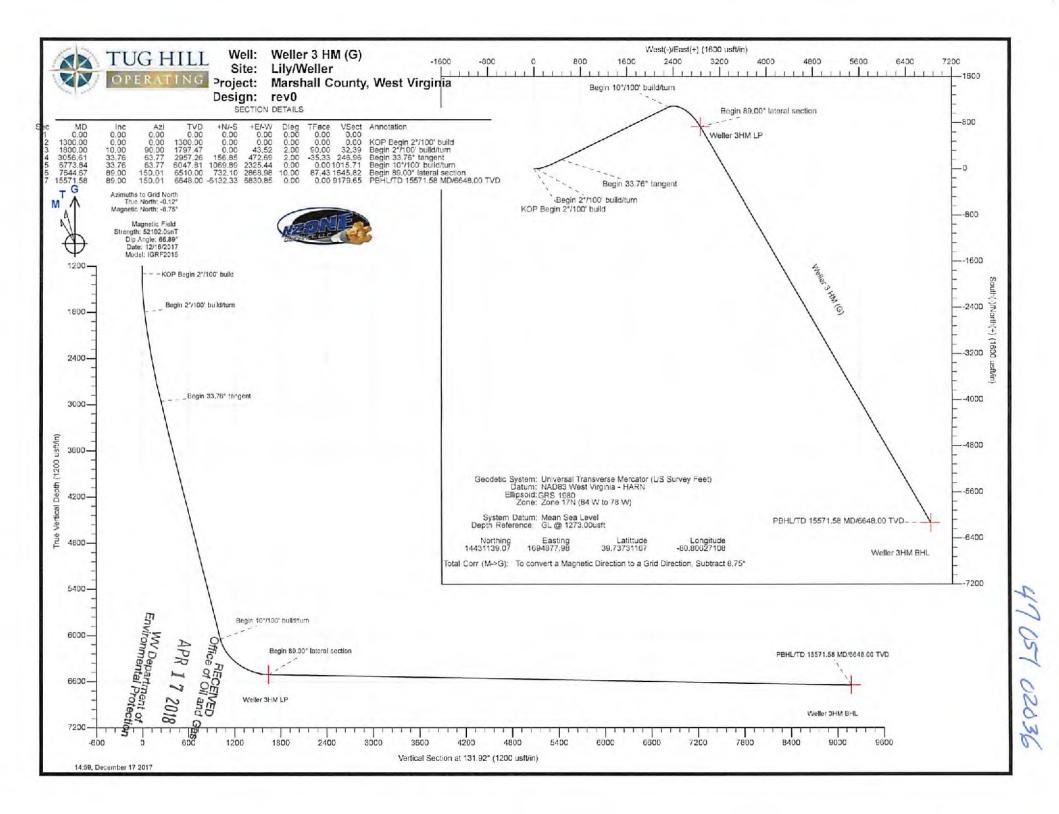
Kick Off Plug: Class H Cement + 1% CD-32 + .7% Sodium Metasilicate + .1% R-3 + .75 gal/100sk FP-13L - KOP Plug

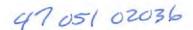
50:50 Poz: Premium NE-1 + .1% bwoc ASA-301 + 60lb/sk ASCA-1 + .35% bwoc BA-10A + .25% bwoc MPA-Production: 170, 44 lb sack + .5% bwoc R-3 + .75 gals/100sk FP-13L - Production Cement mixed at 15.2ppg, Y = 1.19

Office of Oil and Gas

APR 1 7 2018

WV Department of Environmental Protection







Database Company: DB Jul2216dt v14 Tug Hill Operating LLC

Project: Marshall County, West Virginia Lily/Weller Site: Weller 3 HM (G) Well:

Wellbore: Original Hole Design: rev0

Local Co-ordinate Reference:

TVD Reference: MD Reference: North Reference:

Survey Calculation Method:

Well Weller 3 HM (G)

GL @ 1273.00usft GL @ 1273.00usft

Grid

Minimum Curvature

Project

Marshall County, West Virginia

Map System: Geo Datum:

Universal Transverse Mercator (US Survey Feet)

NAD83 West Virginia - HARN Zone 17N (84 W to 78 W)

System Datum:

Mean Sea Level

Map Zone:

Site

Lily/Weller

Site Position: Lat/Long From: Position Uncertainty:

0.00 usft

Northing: Easting:

14,431,189.55 usft 1,694,826,67 usft 13-3/16"

Latitude: Longitude:

39.73745061 -80.80645320 Grid Convergence:

0.12°

Well Well Position Weller 3 HM (G)

+N/-S +E/-W 0.00 usft 0.00 usft

IGRF2015

Northing: Easting:

Slot Radius:

14,431,139.07 usft 1,694,877.98 usft

-8.62

Latitude: Longitude:

39,73731167 -80.80627108

Position Uncertainty

0.00 usft

Wellhead Elevation:

12/16/2017

Ground Level:

1,273.00 usft

Wellbore

Original Hole

Model Name Magnetics

Sample Date

Declination (°)

Dip Angle (°)

Field Strength (nT)

66.89

52,102.02521145

Design

rev0

Audit Notes:

Version:

Phase:

PLAN

Tie On Depth:

0.00

Vertical Section:

Depth From (TVD) (usft)

0.00

+NI-S (usft) 0.00

+E/-W (usft) 0.00

Direction (°) 131.92

Plan Survey Tool Program

12/17/2017 Date

Depth From (usft)

Depth To

Survey (Wellbore) (usft)

Tool Name

Remarks

0.00

15,571.58 rev0 (Original Hole)

MWD

MWD - Standard

in Sections										
Measured Depth (usft)	Inclination (°)	Azimuth	Vertical Depth (usft)	+N/-S (usft)	+E/-W (usft)	Dogleg Rate (°/100usft)	Build Rate (°/100usft)	Turn Rate (°/100usft)	TFO (°)	Office of Oil at
0.00	0.00	0.00	0.00	0.00	0.00	0.00	0.00	0.00	0.00	ADD
1,300.00	0.00	0.00	1,300.00	0.00	0.00	0.00	0.00	0.00	0.00	APR 172
1,800.00	10.00	90.00	1,797.47	0.00	43.52	2.00	2.00	0.00	90.00	Mari
3,056.61	33.76	63.77	2,957.26	156.85	472,69	2.00	1.89	-2.09	-35.33 Er	WV Department Wronmental Prote eller 3HM LP
6,773.84	33.76	63.77	6,047.81	1,069.89	2,325.44	0.00	0.00	0.00	0.00	""ental Prof
7,644.67	89.00	150.01	6,510.00	732.10	2,868.98	10.00	6.34	9.90	87.43 W	eller 3HM LP
15,571.58	89.00	150.01	6,648.00	-6,132.33	6,830.85	0.00	0.00	0.00	0.00 W	eller 3HM BHL



Database: Company: Project: DB_Jul2216dt_v14 Tug Hill Operating LLC Marshall County, West Virginia

Site: Lily/Weller
Well: Weller 3 HM (G)
Wellbore: Original Hole
Design: rev0

Local Co-ordinate Reference:

TVD Reference: MD Reference: North Reference:

North Reference: Survey Calculation Method: Well Weller 3 HM (G) GL @ 1273.00usft

GL @ 1273.00usft Grid

Minimum Curvature

sign:									
lanned Survey									
Measured Depth (usft)	Inclination (°)	Azimuth	Vertical Depth (usft)	+N/-S (usft)	+E/-W (usft)	Map Northing (usft)	Map Easting (usft)	Latitude	Longitude
17111117			A	The same	100000	365	35000		THE PERSON
0,00	0.00	0.00	0.00	0.00	0.00	14,431,139.07	1,694,877,98	39,73731167	-80.80627* -80,80627*
100,00	0.00	0.00	100.00	0.00	0.00	14,431,139.07	1,694,877.98	39.73731167	
200.00	0.00	0.00	200,00	0.00	0.00	14,431,139.07	1,694,877.98	39,73731167	-80.80627
300,00	0,00	0.00	300.00	0.00	0.00	14,431,139.07	1,694,877.98	39.73731167	-80,80627
400.00	0.00	0.00	400.00	0.00	0.00	14,431,139.07	1,694,877.98	39,73731167	-80.80627
500.00	0.00	0,00	500,00	0.00	0.00	14,431,139.07	1,694,877.98	39.73731167	-80,80627
600.00	0.00	0.00	600.00	0.00	0.00	14,431,139.07	1,694,877.98	39.73731167	-80.80627 -80.80627
700.00	0.00	0.00	700.00	0.00	0.00	14,431,139.07	1,694,877.98	39.73731167	
800.00	0.00	0.00	00.00	0.00	0.00	14,431,139.07	1,694,877.98	39.73731167	-80.80627
900.00	0.00	0.00	900.00	0.00	0.00	14,431,139.07	1,694,877.98	39.73731167	-80.80627
1,000.00	0.00	0.00	1,000.00	0.00	0.00	14,431,139.07	1,694,877.98	39.73731167	-80.80627
1,100.00	0.00	0.00	1,100.00	0.00	0.00	14,431,139.07	1,694,877.98	39.73731167	-80.80627
1,200.00	0.00	0.00	1,200.00	0.00	0.00	14,431,139.07	1,694,877.98	39.73731167	-80.80627
1,300.00	0.00	0.00	1,300.00	0.00	0.00	14,431,139.07	1,694,877.98	39.73731167	-80.8062
A 45 YEAR OLD AND A 50 YEAR	in 2°/100' bui							00 70704400	60 B060
1,400.00	2.00	90.00	1,399.98	0.00	1.75	14,431,139.07	1,694,879.72	39.73731166	-80.80626
1,500.00	4.00	90.00	1,499.84	0.00	6.98	14,431,139.07	1,694,884.95	39,73731163	-80.8062
1,500.00	6.00	90.00	1,599.45	0.00	15.69	14,431,139.07	1,694,893.67	39.73731158	-80.8062
1,700.00	8.00	90.00	1,698.70	0.00	27.88	14,431,139.07	1,694,905.86	39.73731151	-80.8061
1,800.00	10.00	90.00	1,797.47	0.00	43.52	14,431,139.07	1,694,921.50	39.73731141	-80.8061
	/100' build/tur							no 70704 107	00 0000
1,900.00	11.69	84.28	1,895.68	1.01	62.29	14,431,140.08	1,694,940.26	39.73731407	-80.8060
2,000.00	13.46	80.02	1,993.28	4.04	83.83	14,431,143.11	1,694,961.81	39.73732226	-80.8059
2,100.00	15.29	76.75	2,090.14	9.08	108.13	14,431,148.15	1,694,986.11	39.73733595	-80.8058
2,200.00	17.16	74.16	2,186.16	16.12	135.16	14,431,155.20	1,695,013.13	39.73735515	-80.80579
2,300.00	19.05	72.08	2,281.21	25.17	164.87	14,431,164.24	1,695,042.85	39.73737982	-80.8056
2,400.00	20,96	70,36	2,375.17	36.21	197.25	14,431,175.28	1,695,075.22	39.73740993	-80,8055
2,500.00	22.89	68.91	2,467.94	49.21	232.24	14,431,188.29	1,695,110.21	39.73744545	-80.8054
2,600.00	24.82	67.68	2,559.39	64,18	269.80	14,431,203.26	1,695,147.78	39.73748633	-80,8053
2,700.00	26.77	66.62	2,649.42	81.09	309,90	14,431,220.16	1,695,187.87	39.73753252	-80,8051
2,800.00	28.72	65.69	2,737,92	99,92	352.47	14,431,238.99	1,695,230.44	39.73758398	-80.8050
2,900.00	30.68	64.87	2,824.78	120.64	397.47	14,431,259.72	1,695,275.44	39.73764062	-80.8048
3,000.00	32.64	64.15	2,909.89	143.24	444.84	14,431,282.31	1,695,322.82	39.73770240	-80.8046
3,056.61	33,76	63.77	2,957.26	156.85	472.69	14,431,295.92	1,695,350.66	39.73773961	-80.8045
The second second	.76° tangent	272 2022		7.52.57	727.72			50.00	2222
3,100.00	33.76	63.77	2,993.34	167.51	494.32	14,431,306.58	1,695,372.29	39,73776875	-80.8045
3,200.00	33,76	63.77	3,076.48	192.07	544.16	14,431,331.14	1,695,422.13	39.73783591	-80.8043
3,300.00	33.76	63.77	3,159.62	216.63	594.00	14,431,355.71	1,695,471.98	39.73790306	-80,8041
3,400.00	33.76	63.77	3,242.76	241.19	643.84	14,431,380.27	1,695,521.82	39.73797022	-80.8039
3,500.00	33.76	63.77	3,325.90	265.76	693.69	14,431,404.83	1,695,571.66	39,73803737	-80.80380
3,600.00	33.76	63.77	3,409.04	290.32	743.53	14,431,429.39	1,695,621.50	39.73810453	-80.8036
3,700.00	33.76	63.77	3,492.18	314.88	793.37	14,431,453.95	1,695,671.35	39.73817169	-80.8034
3,800.00	33.76	63.77	3,575.32	339.44	843.21	14,431,478.52	1,695,721.19	39.73823884	-80.80326
3,900.00	33.76	63.77	3,658.47	364.01	893.05	14,431,503.08	1,695,771.03	39.73830600	-80.80309
4,000.00	33.76	63.77	3,741.61	388.57	942.90	14,431,527.64	1,695,820.87	39.73837315	-80.8029
4,100.00	33.76	63.77	3,824.75	413.13	992.74	14,431,552.20	1,695,870.71	39.73844030	-80.80273
4,200,00	33,76	63.77	3,907.89	437.69	1,042.58	14,431,576.77	1,695,920.56	39.73850746	-80.8025
4,300.00	33.76	63.77	3,991.03	462.25	1,092.42	14,431,601.33	1,695,970.40	39.73857461	-80.8023
4,400.00	33,76	63.77	4,074.17	486.82	1,142.27	14,431,625.89	1,696,020.24	39.73864177	-80.8022
4,500.00	33.76	63.77	4,157.31	511.38	1,192.11	14,431,650.45	1,696,070.08	39,73870892	-80.80202
4,600,00	33.76	63.77	4,240.45	535.94	1,241.95	14,431,675.02	1,696,119.92	39.73877607	-80.80184
4,700.00	33.76	63.77	4,323,59	560.50	1,291.79	14,431,699.58	1,696,169.77	39,73884322 RECENTED	-80.80167
4,800.00	33.76	63.77	4,406.74	585.07	1,341.63	14,431,724.14	1,696,219.60	39,73884322 REGENCED 038 fice of 39,75697 Gas	-80,80149
4,900.00	33.76	63.77	4,489,88	609.63	1,391.48	14,431,748.70	1,696,269.45	39:738977588	-80,80131

WV Department of Environmental Protection



Database: Company: Project: DB_Jul2216dt_v14 Tug Hill Operating LLC Marshall County, West Virginia

Site: Well: Wellbore: Lily/Weller Weller 3 HM (G) Original Hole Local Co-ordinate Reference:

TVD Reference: MD Reference: North Reference:

Survey Calculation Method:

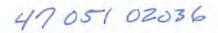
Well Weller 3 HM (G)

GL @ 1273.00usft GL @ 1273.00usft

Grid

Minimum Curvature

ilgn:	rev0								
nned Survey									
Measured			Vertical			Map	Мар		
Depth	Inclination	Azimuth	Depth	+N/-S	+E/-W	Northing	Easting		
(usft)	(°)	(°)	(usft)	(usft)	(usft)	(usft)	(usft)	Latitude	Longitude
5,000,00	33,76	63.77	4,573.02	634.19	1,441,32	14,431,773.26	1,696,319.29	39.73904468	-80,80113
5,100.00	33.76	63.77	4,656.16	658.75	1,491.16	14,431,797.83	1,696,369.14	39.73911183	-80,80096
5,200.00	33.76	63,77	4,739.30	683.32	1,541.00	14,431,822.39	1,696,418.98	39.73917898	-80.80078
5,300.00	33,76	63,77	4,822.44	707.88	1,590.84	14,431,846.95	1,696,468.82	39.73924613	-80.80060
5,400.00	33,76	63.77	4,905.58	732.44	1,640.69	14,431,871.51	1,696,518.66	39.73931329	-80.80042
5,500.00	33.76	63.77	4,988.72	757.00	1,690,53	14,431,896.08	1,696,568.50	39.73938044	-80,80025
5,600.00	33.76	63.77	5,071,87	781.56	1,740.37	14,431,920.64	1,696,618.35	39.73944759	-80.80007
5,700.00	33.76	63.77	5,155.01	805.13	1,790.21	14,431,945.20	1,696,668.19	39.73951474	-80.79989
5,800.00	33.76	63.77	5,238.15	830.69	1,840.05	14,431,969.76	1,696,718.03	39.73958189	-80.79971
5,900.00	33.76	63.77	5,321.29	855.25	1,889.90	14,431,994.33	1,696,767.87	39.73964904	-80.79954
6,000.00	33.76	63.77	5,404.43	879.81	1,939.74	14,432,018.89	1,696,817.71	39.73971618	-80.79936
6,100.00	33.76	63.77	5,487.57	904.38	1,989.58	14,432,043.45	1,696,867.56	39.73978333	-80.79918
6,200.00	33.76	63.77	5,570.71	928.94	2,039.42	14,432,068.01	1,696,917.40	39.73985048	-80.7990
6,300.00	33.76	63.77	5,653.85	953.50	2,089.27	14,432,092.57	1,696,967.24	39.73991763	-80.79883
6,400.00	33.76	63.77	5,736.99	978.06	2,139.11	14,432,117.14	1,697,017.08	39.73998478	-80,7986
6,500.00	33.76	63.77	5,820.14	1,002.63	2,188.95	14,432,141.70	1,697,066.93	39,74005193	-80.7984
6,600.00	33,78	63.77	5,903.28	1,027.19	2,238.79	14,432,166.26	1,697,116.77	39.74011907	-80,7982
6,700.00	33.76	63.77	5,986.42	1,051.75	2,288.63	14,432,190.82	1,697,166.61	39,74018622	-80.79812
6,773.84	33.76	63,77	6,047.81	1,069.89	2,325.44	14,432,208.96	1,697,203.41	39.74023580	-80.79799
			0,047.01	1,000,00	2,020,44	14,432,200.30	1,087,203.41	38.74023303	-00.7070
	/100' build/tu							00.74007400	00.7070
6,800.00	33,96	68.45	6,069.54	1,075.78	2,338.76	14,432,214.86	1,697,216.73	39.74025192	-80.7979
6,900.00	36.30	85.39	6,151.51	1,088.46	2,394.38	14,432,227.53	1,697,272.36	39,74028637	-80.7977
7,000.00	40,72	99.84	6,229.90	1,085.25	2,456.19	14,432,224.32	1,697,334.16	39.74027719	-80,7975
7,100.00	46.62	111.57	6,302.32	1,066.27	2,522.29	14,432,205,34	1,697,400.26	39.74022464	-80,7972
7,200,00	53.49	121.07	6,366.57	1,032.08	2,590.68	14,432,171.15	1,697,468.65	39.74013032	-80.7970-
7,300.00	60.99	128.95	6,420.71	983.73	2,659.28	14,432,122.80	1,697,537.25	39,73999710	-80.7968
7,400.00	68.88	135.74	6,463.08	922.68	2,726.00	14,432,061.75	1,697,603.98	39.73982903	-80.79656
7,500.00	77.02	141.83	6,492.40	850.79	2,788.83	14,431,989.86	1,697,666.81	39.73963122	-80,7963
7,600.00	85.29	147.52	6,507.78	770.25	2,845.85	14,431,909.32	1,697,723.82	39.73940966	-80.7961
7,644.67	89.00	150.01	6,510.00	732.10	2,868.98	14,431,871.18	1,697,746.95	39.73930477	-80.7960
Begin 89.	.00° lateral se	ction							
7,700.00	89.00	150.01	6,510.96	684.19	2,896.63	14,431,823.27	1,697,774.61	39.73917302	-80.79596
7,800.00	89.00	150.01	6,512.70	597.60	2,946.61	14,431,736.67	1,697,824.59	39.73893489	-80.7957
7,900.00	89.00	150.01	6,514.45	511.00	2,996.59	14,431,650.07	1,697,874.57	39.73869675	-80.7956
8,000.00	89.00	150.01	6,516.19	424.40	3,046.57	14,431,563.48	1,697,924.55	39.73845862	-80.7954
8,100.00	89.00	150.01	6,517.93	337.81	3,096.55	14,431,476.88	1,697,974.53	39.73822049	-80.7952
8,200.00	89.00	150.01	6,519.67	251.21	3,146.53	14,431,390.28	1,698,024.51	39.73798235	-80.7950
8,300.00	89.00	150.01	6,521.41	164.61	3,196.51	14,431,303.69	1,698,074.49	39.73774422	-80.7948
8,400.00	89.00	150.01	6,523.15	78.02	3,245.49	14,431,217.09	1,698,124.47	39.73750609	-80.79473
8,500.00	89.00	150.01	6,524.89	-8.58	3,296.47	14,431,130.49	1,698,174.45	39.73726795	-80.7945
8,600.00	89.00	150.01	6,526.63	-95.18	3,346.45	14,431,043.90	1,698,224.43	39.73702982	-80.79436
8,700.00	89.00	150.01	6,528.37	-181.77	3,396.43	14,430,957.30	1,698,274.41	39.73679168	-80.7941
8,800.00	89.00	150.01	6,530.11	-268.37	3,446.41	14,430,870.71	1,698,324.39	39.73655355	-80.7940
8,900.00	89.00	150.01	6,531.85	-354.97	3,496.39	14,430,784.11	1,698,374.37	39.73631541	-80,7938
9,000.00	89.00	150.01	6,533.60	-441.56	3,546.37	14,430,697.51	1,698,424,35	39,73607727	-80.7936
9,100.00	89.00	150.01	6,535.34	-528.16	3,596.35	14,430,610.92	1,698,474.33	39.73583914	-80,7934
9,200.00	89.00	150.01	6,537.08	-614.75	3,646.33	14,430,524.32	1,698,524.31	39.73560100	-80.7933
9,300.00	89.00	150.01	6,538.82	-701.35	3,696.31	14,430,437.72	1,698,574.29	39.73536286	-80,7931;
9,400,00	89.00	150,01	6,540,56	-787.95	3,746.29	14,430,351,13	1,698,624.27	39.73512473	-80.7929
9,500.00	89.00	150.01	6,542,30	-874.54	3,796.27	14,430,264.53	1,698,674.25	39.73488659	-80.7927
9,600.00	89.00	150.01	6,544.04	-961.14	3,846.25	14,430,177.93	1,698,724.23	39.73464845	-80.79259
9,700.00	89.00	150.01	6,545,78	-1,047.74	3,896.23	14,430,091.34	1,698,774.21	39 73441031	-80.79242
9,800.00	89.00	150.01	6,547.52	-1,134.33	3,945.21	14,430,004.74	1,698,824.19	39.73417217 35.550.50 Office of Oil and Gas	-80.79224
	89.00	150.01	6,549.26	- CAN C 30 TM		The second second second		Part of the same	





Database: Company: Project:

DB_Jul2216dt_v14 Tug Hill Operating LLC Marshall County, West Virginia

Site: Well: Wellbore: Lily/Weller Weller 3 HM (G) Original Hole revo

Local Co-ordinate Reference:

TVD Reference: MD Reference: North Reference: Survey Calculation Method: Well Weller 3 HM (G) GL @ 1273.00usft GL @ 1273,00usft Grid

Minimum Curvature

Design:	re
Planned Surv	еу
Measured	
Depth	Inclinati
(usft)	(*)

Measured			Vertical			Мар	Мар		
Depth (usft)	Inclination (°)	Azimuth (°)	Depth (usft)	+N/-S (usft)	+E/-W (usft)	Northing (usft)	Easting	Latitude	Longitude
10,000.00	89.00	150.01	6,551.00	-1,307.53	4,046.17	14,429,831.55	1,698,924.15	39,73369590	-80.791888
10,100.00	89.00	150,01	6,552.75	-1,394.12	4,096,15	14,429,744.95	1,698,974.13	39.73345776	-80.791711
10,200.00	89.00	150,01	6,554.49	-1,480.72	4,146.13	14,429,658.35	1,699,024.11	39.73321962	-80.791534
10,300.00	89.00	150,01	6,556.23	-1,567.32	4,196.11	14,429,571.76	1,699,074.09	39.73298148	-80.79135
10,400.00	89.00	150.01	6,557.97	-1,653.91	4,246.09	14,429,485.16	1,699,124.07	39.73274334	-80.791180
10,500.00	89.00	150.01	6,559.71	-1,740.51	4,296.07	14,429,398.56	1,699,174.05	39,73250520	-80.791003
10,600.00	89.00	150.01	6,561.45	-1,827.11	4,346.05	14,429,311.97	1,699,224.03	39.73226706	-80.790826
10,700.00	89.00	150.01	6,563.19	-1,913.70	4,396.03	14,429,225.37	1,699,274.01	39.73202892	-80.79064
10,800.00	89.00	150.01	6,564.93	-2,000.30	4,446.01	14,429,138.77	1,699,323.99	39.73179078	-80.79047
10,900.00	89.00	150.01	6,566.67	-2,086,90	4,495.99	14,429,052.18	1,699,373.97	39.73155264	-80,79029
11,000.00	89.00	150.01	6,568.41	-2,173.49	4,545.97	14,428,965,58	1,699,423.95	39.73131449	-80.79011
11,100.00	89.00	150.01	6,570.15	-2,260.09	4,595.95	14,428,878.98	1,699,473.93	39.73107635	-80.78994
11,200.00	89.00	150.01	6,571.90	-2,346.69	4,645.93	14,428,792,39	1,699,523.91	39.73083821	-80.78976-
11,300.00	89.00	150.01	6,573.64	-2,433.28	4,695.91	14,428,705.79	1,699,573.89	39.73060007	-80.78958
11,400,00	89.00	150.01	6,575.38	-2,519,88	4,745,89	14,428,619,19	1,699,623.87	39.73036193	-80.78941
11,500.00	89.00	150.01	6,577.12	-2,606.48	4,795.87	14,428,532,60	1,699,673,85	39.73012378	-80.78923
11,600.00	89.00	150.01	6,578.86	-2,693.07	4,845,85	14,428,446,00	1,699,723.83	39.72988564	-80.78905
11,700.00	89.00	150.01	6,580,60	-2,779,67	4,895.83	14,428,359,41	1,699,773,81	39.72964750	-80.78887
11,800.00	89.00	150.01	6,582.34	-2,866.27	4,945.81	14,428,272,81	1,699,823.79	39,72940935	-80.78870
11,900.00	89.00	150.01	6,584.08	-2,952.86	4,995.79	14,428,186.21	1,699,873.77	39,72917121	-80.78852
12,000.00	89.00	150.01	6,585.82	-3,039,46	5,045.77	14,428,099,62	1,699,923.75	39,72893306	-80,78834
12,100.00	89.00	150.01	6,587.56	-3,126.05	5,095.75	14,428,013.02	1,699,973.73	39.72869492	-80,78817
12,200.00	89.00	150.01	6,589.30	-3,212.65	5,145.73	14,427,926.42	1,700,023.71	39.72845677	-80.78799
12,300.00	89.00	150.01	6,591.04	-3,299.25	5,195.71	14,427,839.83	1,700,073.69	39.72821863	-80.78781
12,400.00	89.00	150.01	6,592.79	-3,385.84	5,245.69	14,427,753.23	1,700,123.67	39.72798048	-80.78763
12,500.00	89.00	150.01	6,594.53	-3,472.44	5,295.67	14,427,666.63	1,700,173.65	39.72774234	-80.78746
12,600.00	89.00	150.01	6,596.27	-3,559.04	5,345.65	14,427,580.04	1,700,223.63	39.72750419	-80.78728
12,700.00	89.00	150.01	6,598.01	-3,645.63	5,395.63	14,427,493.44	1,700,273.61	39.72726604	-80.78710
12,800.00	89.00	150.01	6,599.75	-3,732.23	5,445.61	14,427,495.44	1,700,323.59	39.72702790	-80.78693
	89.00	150.01	6,601.49					39.72678975	-80.78675
12,900.00				-3,818.83	5,495.59	14,427,320,25	1,700,373.57		-80.78657
13,000.00	89.00	150.01	6,603.23	-3,905.42	5,545.57	14,427,233.65	1,700,423.55	39.72655160 39.72631346	-80.78640
13,100.00	89.00	150.01	6,604.97	-3,992.02	5,595,55	14,427,147,05	1,700,473.53		
13,200.00	89.00	150.01	6,606.71	-4,078.62	5,645.53	14,427,060.46	1,700,523.51	39.72607531	-80.78622
13,300.00	89.00	150.01	6,608.45	-4,165.21	5,695.51	14,426,973,86	1,700,573.49	39,72583716	-80.78604
13,400.00	89.00	150.01	6,610.19	-4,251.81	5,745.49	14,426,887.26	1,700,623.47	39.72559901	-80.78586
13,500,00	89.00	150.01	6,611.94	-4,338,41	5,795.47	14,426,800,67	1,700,673.45	39,72536086	-80.78569
13,600.00	89.00	150.01	6,613.68	-4,425.00	5,845.45	14,426,714.07	1,700,723.43	39.72512272	-80.78551
13,700.00	89.00	150.01	6,615.42	-4,511.60	5,895.43	14,426,627.47	1,700,773.41	39.72488457	-80.78533
13,800,00	89.00	150.01	6,617.16	-4,598.20	5,945.41	14,426,540,88	1,700,823.39	39.72464642	-80.78516
13,900.00	89.00	150.01	6,618.90	-4,684.79	5,995,39	14,426,454,28	1,700,873.37	39.72440827	-80.78498
14,000.00	89.00	150.01	6,620.64	-4,771.39	6,045.37	14,426,367.68	1,700,923.35	39.72417012	-80.78480
14,100.00	89.00	150.01	6,622.38	-4,857.99	6,095.35	14,426,281.09	1,700,973.33	39.72393197	-80.78463
14,200.00	89.00	150.01	6,624.12	-4,944.58	6,145.33	14,426,194.49	1,701,023.31	39.72369382	-80.78445
14,300.00	89.00	150.01	6,625.86	-5,031.18	6 195.31	14,426,107.89	1,701,073.29	39.72345567	-80.78427
14,400.00	89.00	150.01	6,627.60	-5,117.78	6,245.29	14,426,021.30	1,701,123.27	39.72321752	-80.78409
14,500.00	89.00	150.01	6,629.34	-5,204.37	6.295.27	14,425,934,70	1,701,173,25	39,72297936	-80.78392
14,600.00	89.00	150.01	6,631.09	-5,290.97	6,345.25	14,425,848.11	1,701,223.23	39.72274121	-80.78374
14,700.00	89.00	150.01	6,632.83	-5,377.57	6,395,23	14,425,761,51	1,701,273.21	39.72250306	-80.78356
14,800.00	89.00	150.01	6,634.57	-5,464.16	6,445.21	14,425,674.91	1,701,323.19	39.72226491	-80.78339
14,900.00	89.00	150.01	6,636.31	-5,550,76	6,495,19	14,425,588.32	1,701,373,17	39.72202676	-80,78321
15,000.00	89.00	150.01	6,638.05	-5,637.35	6,545.17	14,425,501.72	1,701,423.15	39.72178860	-80.78303
15,100.00	89,00	150.01	6,639.79	-5,723.95	6 595,15	14,425,415.12	1,701,473.13	39,72155045	-80,78286
15,200,00	89.00	150.01	6,641.53	-5,810.55	6,645.13	14,425,328.53	1,701,523.11	39.72131230	-80.78268
15,300.00	89.00	150.01	6,643.27	-5,897.14	6,695.11	14,425,241.93	1,701,573.09	39.72107414	-80.78250
15,400.00	89.00	150.01	6,645.01	-5,983.74	6.745.10	14,425,155.33	1.701.623.57 EIVED	39,72083599	-80.78232



Database: Company: Project:

Design:

DB_Jul2216dt_v14 Tug Hill Operating LLC Marshall County, West Virginia

Site: Well: Wellbore: Lily/Weller Weller 3 HM (G) Original Hole rev0 Local Co-ordinate Reference:

TVD Reference: MD Reference: North Reference:

Survey Calculation Method:

Well Weller 3 HM (G)

GL @ 1273.00usft GL @ 1273.00usft Grid

Minimum Curvature

lanned Survey									
Measured Depth (usft)	Inclination	Azimuth	Vertical Depth (usft)	+N/-S (usft)	+E/-W (usft)	Map Northing (usft)	Map Easting (usft)	Latitude	Longitude
15,500.00	89.00	150.01	6,646.75	-6,070.34	6,795.08	14,425,068.74	1,701,673.05	39.72059784	-80.78215238
15,571.58	89.00	150.01	6,648.00	-6,132.33	6,830.85	14,425,006.75	1,701,708.83	39,72042736	-80.78202568

Design Targets									
Target Name - hit/miss target - Shape	Dip Angle	Dip Dir.	TVD (usft)	+N/-S (usft)	+E/-W (usft)	Northing (usft)	Easting (usft)	Latitude	Longitude
Weller 3HM LP - plan hits target cer - Point	0.00 hter	0.00	6,510.00	732.10	2,868.98	14,431,871.18	1,697,746.95	39.73930477	-80.79605973
Weller 3HM BHL - plan hits target cer - Point	0.00 nter	0.00	6,648.00	-6,132,33	6,830.85	14,425,006.75	1,701,708.83	39.72042736	-80.78202568

Measured	Vertical	Local Coor	dinates	
Depth	Depth	+N/-S	+E/-W	• Total 1 1 4
(usft)	(usft)	(usft)	(usft)	Comment
1,300.00	1,300.00	0.00	0.00	KOP Begin 2°/100' build
1,800.00	1,797.47	0.00	43.52	Begin 2°/100' build/turn
3,056.61	2,957.26	156.85	472.69	Begin 33.76° tangent
6,773.84	6,047.81	1,069.89	2,325.44	Begin 10°/100' build/turn
7,644.67	6,510.00	732.10	2,868.98	Begin 89,00° lateral section
15,571.58	6,648.00	-6,132.33	6,830.85	PBHL/TD 15571.58 MD/6648.00 TVD

RECEIVED Office of Oil and Gas

APR 17 2018

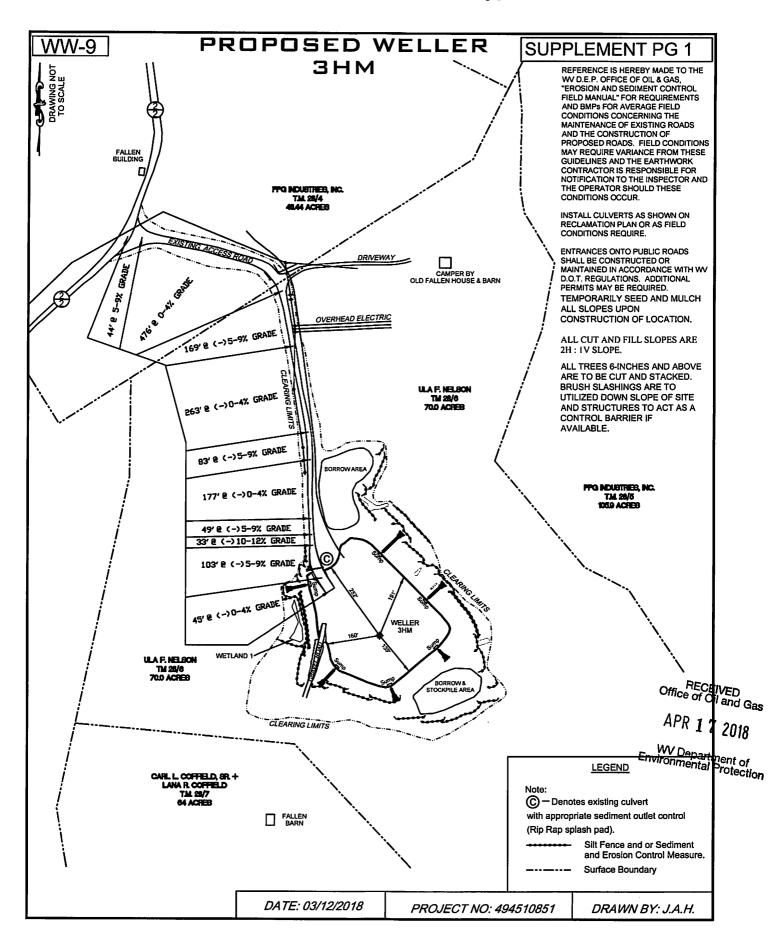
WV Department of Environmental Protection WW-9 (4/16)

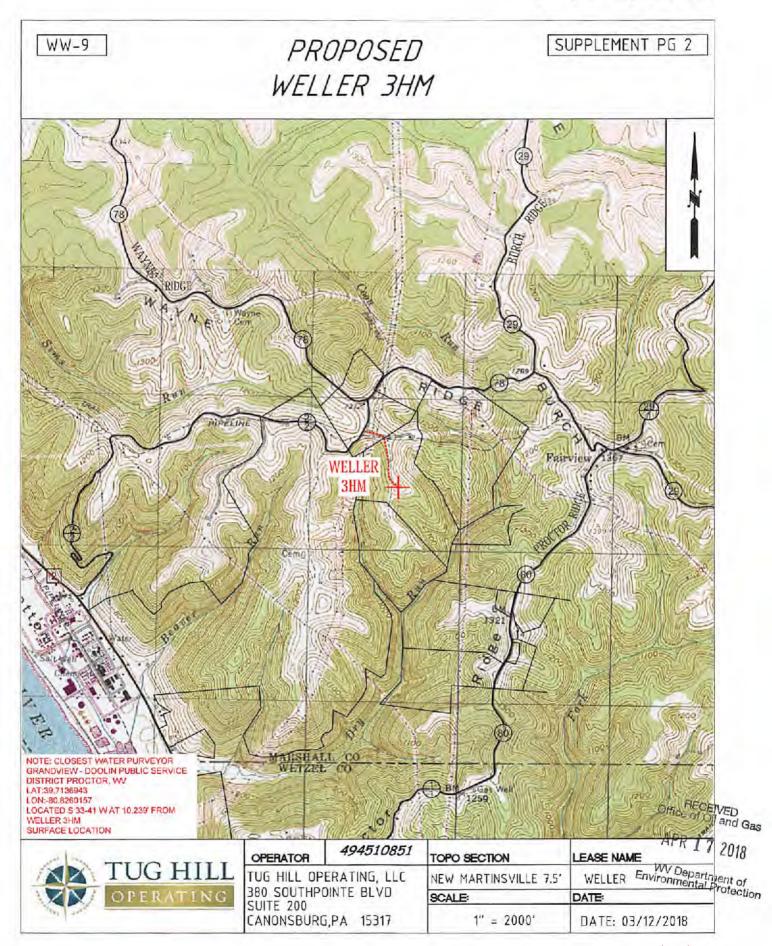
API Number 47 - 051 - Operator's Well No. Weller 3HM
STATE OF WEST VIRGINIA

DEPARTMENT OF ENVIRONMENTAL PROTECTION OFFICE OF OIL AND GAS

FLUIDS/ CUTTINGS DI	ISPOSAL & RECLAMATION PLAN
Operator Name Tug Hill Operating, LLC	OP Code _494510851
Watershed (HUC 10) French Creek - Ohio River	Quadrangic New Martinsville 7.5'
Do you anticipate using more than 5,000 bbls of water to cor	mplete the proposed well work? Yes No
Will a pit be used? Yes No V	
If so, please describe anticipated pit waste: ASTTal	onks with proper containment will be used for staging fresh water for free and flow back water
Will a synthetic liner be used in the pit? Yes	No ✓ If so, what ml.? ANT and a will be used with person containing
Proposed Disposal Method For Treated Pit Wastes:	
Land Application	110 0450 THC 085 THC 950 THC 9D0732540 THC 2D0732523
Underground Injection (UIC Per Reuse (at API Number	mit Number_ UIC 2459, UIC 965, UIC 359, UIC 2D0732540, UIC 2D0732523
Off Site Disposal (Supply form V	WW-9 for disposal location)
Other (Explain	
1000 march	V. D. J. D. W. J. D.
Will closed loop system be used? If so, describe: Yes - For	
	ontal)? Air, freshwater, oil based, etc. Air for vertical / Oil for Horizontal
-If oil based, what type? Synthetic, petroleum, etc.	Synthetic Oil Base
Additives to be used in drilling medium? Barite for weight	
Drill cuttings disposal method? Leave in pit, landfill, remov	ed offsite, etc. All drill cuttings to be disposed of in a Landfill
-If left in pit and plan to solidify what medium will	
-Landfill or offsite name/permit number? Watzel County	Sanitary Landfil (SWF-1021 / WW0 100185) and Westmoreland Sanitary Landfill, LLC (SANHOS / PA DEP ECX (280425)
	d Gas of any load of drill cuttings or associated waste rejected at any
West Virginia solid waste facility. The notice shall be provide	ded within 24 hours of rejection and the permittee shall also disclose
where it was properly disposed.	
on August 1, 2005, by the Office of Oil and Gas of the West provisions of the permit are enforceable by law. Violations law or regulation can lead to enforcement action. I certify under penalty of law that I have personal application form and all attachments thereto and that, ba	and conditions of the GENERAL WATER POLLUTION PERMIT issued a Virginia Department of Environmental Protection. I understand that the sof any term or condition of the general permit and/or other applicable ally examined and am familiar with the information submitted on this ased on my inquiry of those individuals immediately responsible for its true, accurate, and complete. I am aware that there are significant sibility of line or imprisonment.
Company Official Signature	
Company Official (Typed Name) Sean Gasser	RECEIVED
Company Official Title Engineer V	Office of Oil and Gas
	APR 1 7 2018
Subscribed and sworn before me this day of	. MAYCO
attitude Cawley Kai	WV Department of Environmental Protection
My commission expires 5 8 200	A \ KAITLIN MCCAWLEY
	Notery Public, State of Texas Comm. Expires 05-08-2021 Notary ID 06/185/2018

Form WW-9		Operator's \	Well No. Weller 3HM
Tug Hill Operating, LL	C		
Proposed Revegetation Treatmen	t: Acres Disturbed 1	1.08 Prevegetation p	H 6.0
Lime 3	_Tons/acre or to correc	ot to pH 6.5	
Fertilizer type 10-20-2	20		
Fertilizer amount 500		lbs/acre	
Mulch 2.5		_Tons/acre	
		Seed Mixtures	
Tempo	orary	Perm	anent
Seed Type	lbs/acre	Seed Type	lbs/acre
Annual Ryegrass	40	Orchard Grass	12
Spring Oats	96	Ladino	3
		White Clover	2
Photocopied section of involved Plan Approved by:	7.5 topograpmo sneet.		
Comments:			
			A William Co.
Title: Oil + Gas	luspestor	Date: 3/28/18	Office of Oil and G
Field Reviewed?	Yes () No	APR 1 7 2018
			WV Department of Environmental Protect





4705 1020 :-



Well Site Safety Plan Tug Hill Operating, LLC

3/28/18

Well Name: Weller 3HM

Pad Location: Lily Pad

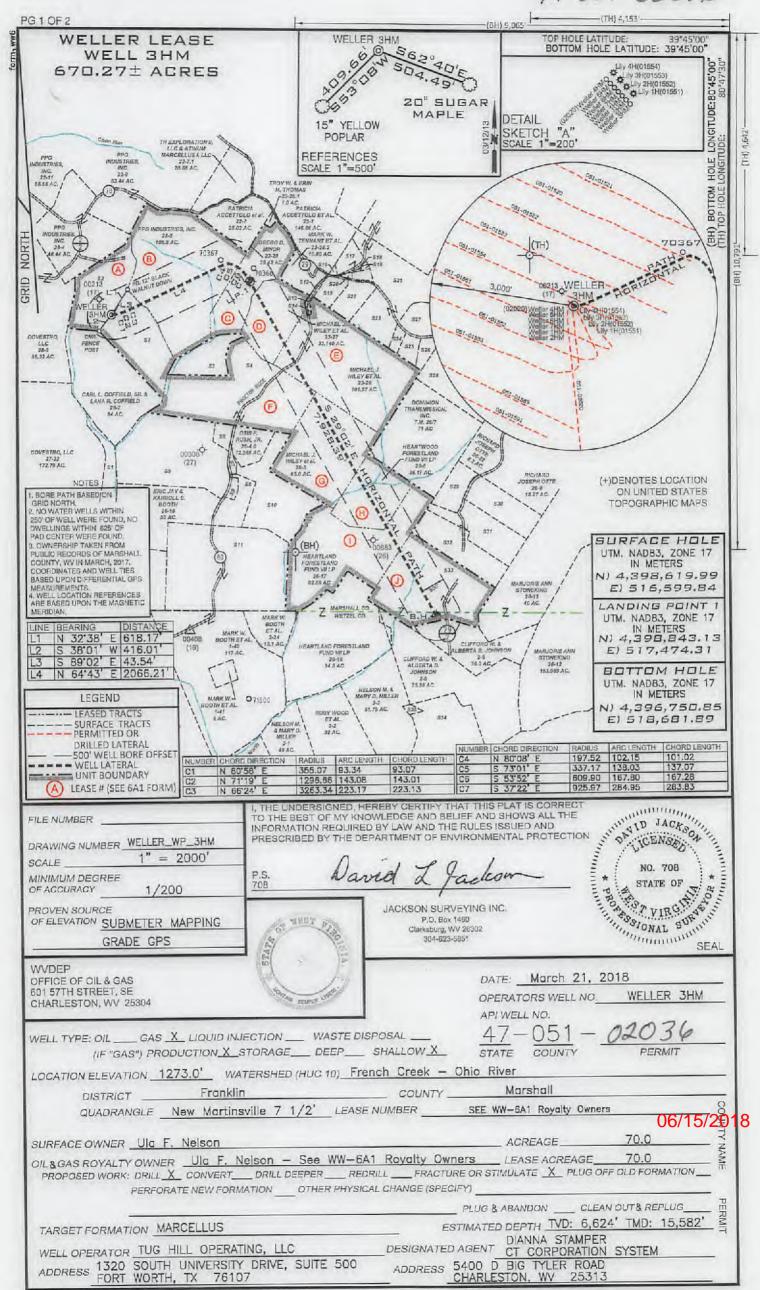
Marshall County, West Virginia

UTM (meters), NAD83, Zone 17:

Northing: 4,398,619.99 Easting: 516,599.84

March 2018






PG 2 OF 2

WELLER LEASE WELL N-3HM 670.27± ACRES

Number	TAX MAP-PARCEL	SURFACE OWNERS	ACRES
51	27-23	ROBERT F. ROTHLISBERGER	35.77
52	28-6	ULA F. NELSON	70.00
S3	26-1	EDWIN BOOTH ANDERSON & MARK W. ANDERSON	12.94
54	26-2	EDWIN BOOTH ANDERSON & MARK W. ANDERSON	67.50
S5	26-4.5	ERIC JAY BOOTH	74.388
S6	26-4	JAMES R. & MELODY A. ANDERSON	3.887
57	26-4.2	OTIS S. & GLENDA RUSH	1.58
S8	26-4.1	OTIS S. RUSH ET UX.	12.188
59	26-4.3	CRYSTAL & RANDOPH F. MATASK	2.253
510	26-4.4	OTIS F. & GLENDA M. RUSH	39.436
511	26-18	ERIC JAY BOOTH	94.00
S12	23-23	MICHAEL J. WILEY ET AL	1.00
S13	23-24	MICHAEL J. WILEY ET AL	0.25
514	23-25	ARTHUR A. WILEY	0.43
515	23-22	DANIEL D. RHYAND & LAUREL R. GREENE	6.25
S16	23-29	JAMES WILEY	0.25
S17	23-18.1	MARK A. YOHO	7.80
S18	23-20	CHRISTIAN CHURCH	0.20
S19	23-19	DOTY CEMETERY	1.00
520	23-21	MARK A. YOHO & MARK E. YOHO	0.588
521	23-18	ABE J. HOCHSTETLER	35.38
S22	23-17.1	CURTIS E. HALL, ET UX	10.05
S23	23-17.2	DICK JR. & CAROL J. ROWAN	14.920
S24	23-17.4	TAMMY D. MEADOWS	2.605
S25	23-17	TAMMY & THOMAS E, BROWN	4.62
526	23-17.3	WILLIAM & KATHERINE FLEWELLING	5.018
S27	23-16	ROY FRIEND YOHO SR.	18.03
S28	23-14	DOMINION TRANSMISSION INC.	59.50
S29	26-23	RICHARD JOSEPH OTTE	11.34
S30	26-09	THERESA A. WALTON, TRUSTEE OF ROBERT D. & BONNIE L. OLIVER TRUST	21.75
S31	26-10	THERESA A. WALTON, TRUSTEE OF ROBERT D. & BONNIE L. OLIVER TRUST	24.94
S32	26-14	THERESA A. WALTON, TRUSTEE OF ROBERT D. & BONNIE L. OLIVER TRUST	27.56
S33	26-15	THERESA A. WALTON, TRUSTEE OF ROBERT D. & BONNIE L. OLIVER TRUST	69.00
534	2-4	EDITH SALEM & LISA G. LARSON	56.25
S35	2-4.1	TYRONE SULTZBACH & RICHARD WOLF	1.00



P.S. David L Jackson

06/15/2018



OPERATOR'S

WELL#: Weller 3HM

DISTRICT: Franklin

COUNTY: Marshall

STATE: WV

WELL PLAT

PAGE 2 OF 2

DATE: 03/21/2018

4705102036

WW-6A1 (5/13)

Operator's Well No.	Weller 3HM	
---------------------	------------	--

INFORMATION SUPPLIED UNDER WEST VIRGINIA CODE Chapter 22, Article 6A, Section 5(a)(5) IN LIEU OF FILING LEASE(S) AND OTHER CONTINUING CONTRACT(S)

Under the oath required to make the verification on page 1 of this Notice and Application, I depose and say that I am the person who signed the Notice and Application for the Applicant, and that –

- the tract of land is the same tract described in this Application, partly or wholly depicted in the accompanying plat, and described in the Construction and Reclamation Plan;
- (2) the parties and recordation data (if recorded) for lease(s) or other continuing contract(s) by which the Applicant claims the right to extract, produce or market the oil or gas are as follows:

Lease Name or Number

Grantor, Lessor, etc.

Grantee, Lessee, etc.

Royalty

Book/Page

*See attached pages

Acknowledgement of Possible Permitting/Approval In Addition to the Office of Oil and Gas

The permit applicant for the proposed well work addressed in this application hereby acknowledges the possibility of the need for permits and/or approvals from local, state, or federal entities in addition to the DEP, Office of Oil and Gas, including but not limited to the following:

- WV Division of Water and Waste Management
- WV Division of Natural Resources WV Division of Highways
- U.S. Army Corps of Engineers
- · U.S. Fish and Wildlife Service
- County Floodplain Coordinator

The applicant further acknowledges that any Office of Oil and Gas permit in no way overrides, replaces, or nullifies the need for other permits/approvals that may be necessary and further affirms that all needed permits/approvals should be acquired from the appropriate authority before the affected activity is initiated.

Well Operator:	Tug Hill Operating, LLC	
By:	Amy L. Miller any Sulle	
Its:	Permitting Specialist - Appalachia Region	

Page 1 of

Wy Department of ironmental protection

WW-6A1 Su	ppleme	nt		Office of Stayled APR 1 7 2018 WV Department of of other other of other of other oth							Operator's Well	No. <u>Weller - 3HM</u>
Lease No.	Tags	Parcel	Lessor	Resee C EQ	Royalty	Book	Page	Assignment	Assignment	Assignment	Assignment	Assignment
10*14572	A	5-28-6	VICKI LYNN WOOD	Office of SHIVED APR 172018 Environmental Pont of otection	1/8+	681		1 '	21/41 Gastar Exploration USA, Inc merger Gastar Exploration Inc	36/9 Gastar Exploration Inc to TH Exploration II, LLC	40/552 TH Exploration II, LLC to TH Exploration, LLC	N/A
10*14573	A	5-28-6	AARON D LITMAN	CHESAPEAKE APPALACHIA LLC	1/8+	681			21/41 Gastar Exploration USA, Inc merger Gastar Exploration Inc	36/9 Gastar Exploration Inc to TH Exploration II, LLC	40/552 TH Exploration II, LLC to TH Exploration, LLC	N/A
					2/0	-01		22/200 Chesapeake Appalachia LLC to Statoil USA Onshore	27/321 Chesapeake Appalachia LLC and Statoil USA Onshore Properties Inc to Gastar Exploration USA, Inc and Atinum Marcellus I LLC	21/41 Gastar Exploration USA, Inc merger Gastar Exploration Inc	36/9 Gastar Exploration Inc to	40/552 TH Exploration II,
10*14574	A A	5-28-6 5-28-6	REVA JUNE ICARD	CHESAPEAKE APPALACHIA LLC CHESAPEAKE APPALACHIA LLC	1/8+	681		22/200 Chesapeake Appalachia LLC to Statoil USA Onshore	27/321 Chesapeake Appalachia LLC and Statoil USA Onshore	21/41 Gastar Exploration USA, Inc merger Gastar Exploration Inc	TH Exploration II, LLC 36/9 Gastar Exploration Inc to TH Exploration II, LLC	
10*14576	A	5-28-6	WILLIAM L LITMAN	CHESAPEAKE APPALACHIA LLC	1/8+	681	329	22/200 Chesapeake Appalachia LLC to Statoil USA Onshore	27/321 Chesapeake Appalachia LLC and Statoil USA Onshore Properties Inc to Gastar Exploration USA, Inc and Atinum Marcellus I LLC	21/41 Gastar Exploration USA, Inc merger Gastar Exploration Inc	36/9 Gastar Exploration Inc to TH Exploration II, LLC	40/552 TH Exploration II, LLC to TH Exploration, LLC
10*14577	A	5-28-6	ULA NELSON	CHESAPEAKE APPALACHIA LLC	1/8+	681	332	22/200 Chesapeake Appalachia LLC to Statoil USA Onshore	27/321 Chesapeake Appalachia LLC and Statoil USA Onshore Properties Inc to Gastar Exploration USA, Inc and Atinum Marcellus I LLC	21/41 Gastar Exploration USA, Inc merger Gastar Exploration Inc	36/9 Gastar Exploration Inc to TH Exploration II, LLC	40/552 TH Exploration II, LLC to TH Exploration, LLC
10*14578	A	5-28-6	BETTY KNOWLES	GASTAR EXPLORATION USA INC	1/8+	767	36		21/41 Gastar Exploration USA, Inc merger Gastar Exploration Inc	36/9 Gastar Exploration Inc to TH Exploration II, LLC	40/552 TH Exploration II, LLC to TH Exploration, LLC	N/A
10*14300	В	5-28-5	PPG INDUSTRIES, INC.	GASTAR EXPLORATION USA, INC.	1/8+	725	123	36/9 Gastar Exploration Inc to TH Exploration II, LLC	N/A	N/A	N/A	N/A

										98 L		
Lease No.	Tags	Parcel	Lessor	Lessee	Royalty	Book	Page	Assignment	Assignment	20 ignmants	Assignment	Assignment
10*14304	В	5-28-5	RUTH MAE DULANEY	GASTAR EXPLORATION USA INC	1/8+	749	530	36/9 Gastar Exploration Inc to TH Exploration II, LLC	Assignment Assignment O O 40/552 TH Exploration II, LLC to TH Exploration, LLC	APR 1720	N/A	N/A
10*14305	В	5-28-5	HELEN BOWMAN	GASTAR EXPLORATION USA INC	1/8+	749		1	40/552 TH Exploration II, LLC to	N/A	N/A	N/A
10*14306	В	5-28-5	RANDY GODDARD	GASTAR EXPLORATION USA INC	1/8+	759	248		40/552 TH Exploration II, LLC to TH Exploration, LLC	N/A	N/A	N/A
10*21218	c	5-23-28	GREGG D MINOR	TH EXPLORATION, LLC	1/8+	952	647	N/A	N/A	N/A	N/A	N/A
		3 25 25									170	IV/A
10*14707	D	5-23-27	MICHELLE BAKER	TH EXPLORATION, LLC	1/8+	963	642	N/A	N/A	N/A	N/A	N/A
10*14708	D	5-23-27	MICHAEL WILEY	TH EXPLORATION, LLC	1/8+	963	640	N/A	N/A	N/A	N/A	N/A
10*14709	D	5-23-27	JOLINE FRIEDLY REINHART	GASTAR EXPLORATION USA INC	1/8+	797	191	36/9 Gastar Exploration Inc to TH Exploration II, LLC	N/A	N/A	N/A	N/A
								36/9 Gastar Exploration Inc to				
10*14710	D	5-23-27	ROBERT L FRIEDLY	GASTAR EXPLORATION USA INC	1/8+	800	408		N/A	N/A	N/A	N/A

4705102036

Operator's Well No. Weller - 3HM

WW-6A1 Supplement

Lease No.	Tags	Parcel	Lessor	Lessee	Royalty	Book	Page	Assignment	Assignment	Assig 9 ment	Assignment	Assignment
10*19421	D	5-23-27	CAYCE DAVENPORT FRIEDLY	TH EXPLORATION LLC	1/8+	940	262	n/a	N/A	Office of Oil and Games APR I 7 2018 W Department of	Assignment Of the Control of the Con	N/A
						:				Off At Environn		
10*19721	D	5-23-27	MARK FRIEDLY AND ANNA FRIEDLY	TH EXPLORATION LLC	1/8+	944	579	N/A	N/A	N/A	N/A	N/A
10*22019	D	5-23-27	BARBARIE HILL	TH EXPLORATION, LLC	1/8+	960	548	N/A	N/A	:N/A	N/A	N/A
10*14742	E		SUSAN GORE	GASTAR EXPLORATION USA INC	1/8+	790		36/9 Gastar Exploration Inc to TH Exploration II, LLC	N/A	N/A	N/A	N/A
10*14744	Ε	5-23-26	THE SAMUEL MILTON SHEETS TRUST	GASTAR EXPLORATION USA INC	1/8+	791	637	36/9 Gastar Exploration Inc to TH Exploration II, LLC	N/A	N/A	N/A	N/A
10*14745	E	5-23-26	RALPH B. TAYLOR	GASTAR EXPLORATION USA INC	1/8+	794	485	36/9 Gastar Exploration Inc to TH Exploration II, LLC	N/A	N/A	N/A	N/A
10*14746	E	5-23-26	CHESTNUT HOLDINGS INC	GASTAR EXPLORATION INC	1/8+	827		36/9 Gastar Exploration Inc to TH Exploration II, LLC	40/552 TH Exploration II, LLC to TH Exploration, LLC	N/A	N/A	N/A
10*17716	E	5-23-26	MICHAEL J AND BARBARA L WILEY	TH EXPLORATION LLC	1/8+	919	638	N/A	N/A	N/A	N/A	N/A

05/02036

WW-6A1 Su	ppleme	nt								TED GAR	Operator's We	ll No. <u>Weller - 3HN</u>
Lease No.	Tags	Parcel	Lessor	Lessee	Royalty	Book	Page	Assignment	Assignment	Assignment 50	Assignment	Assignment
10°17777	E		MICHELLE E AND ROBERT T BAKER	TH EXPLORATION LLC	1/8+	921	128	N/A	N/A	APR I	N/A	Assignment N/A
10*21420	E	5-23-26	DAVID D BURKETT	TH EXPLORATION, LLC	1/8+	957	3	N/A	N/A	n/a	N/A	n/a
10*21421	E	5-23-26	BRYANNA FLYNN RANKIN	TH EXPLORATION LLC	1/8+	957	5	N/A	N/A	N/A	N/A	N/A
						957		N/A	N/A	N/A	N/A	N/A
10*21437	E		REBECCA AND ROBERT MCMILLAN	TH EXPLORATION, LLC	1/8+	957	631	N/A		N/A	N/A	N/A
10*21821	E	5-23-26	LINDA K TAYLOR AND RAY P MAGEE	TH EXPLORATION LLC	1/8+	836			40/552 TH Exploration II, LLC to	N/A	N/A	N/A
10*14916	F	5-26-2	MARK W BOOTH	GASTAR EXPLORATION INC				36/9 Gastar Exploration Inc to	40/552 TH Exploration II, LLC to			
10*14917	F	5-26-2	EDWIN BOOTH ANDERSON	GASTAR EXPLORATION INC	1/8+	836	108	TH Exploration II, LLC 36/9 Gastar Exploration Inc to	TH Exploration, LLC	N/A	N/A	N/A
10*14742	G	5-26-5	SUSAN GORE	GASTAR EXPLORATION USA INC	1/8+	790	505	TH Exploration II, LLC	N/A	N/A	N/A	N/A

Operator's Well No. Weller - 3HM

WW-6A1 Supplement

Operator's Well No. Weller - 3HM

WW-6A1 Su	ıppleme	nt							i.	APP I 2018 Environme Season of the Constant of	Operator's Well	No. <u>Weller - 3HM</u>
Lease No.	Tags	Parcel	Lessor	Lessee	Royalty	Book	Page	Assignment	Assignment	Assignment	Assignment	Assignment
10*14744	G	5-26-5	THE SAMUEL MILTON SHEETS TRUST	GASTAR EXPLORATION USA INC	1/8+	791	637	36/9 Gastar Exploration Inc to TH Exploration II, LLC		Environme	N/A	N/A
10*14745	G	5-26-5	RALPH B. TAYLOR	GASTAR EXPLORATION USA INC	1/8+	794	485	36/9 Gastar Exploration Inc to TH Exploration II, LLC	N/A	N/A	N/A	N/A
10*14746	G	5-26-5	CHESTNUT HOLDINGS INC	GASTAR EXPLORATION INC	1/8+	827	542	36/9 Gastar Exploration Inc to TH Exploration II, LLC	40/552 TH Exploration II, LLC to TH Exploration, LLC	N/A	N/A	N/A
10*17716	G	5-26-5	MICHAEL J AND BARBARA L WILEY	TH EXPLORATION LLC	1/8+	919	638	N/A	N/A	N/A	N/A	N/A
10*17777	G	5-26-5	MICHELLE E AND ROBERT T BAKER	TH EXPLORATION LLC	1/8+	921	128	N/A	N/A	N/A	N/A	N/A
10231430		E 26 E	DAVID D BURKETT	TH EXPLORATION, LLC	1/8+	957	3	N/A	N/A	N/A	N/A	N/A
10*21420	G	5-26-5	DAVIO D BURKETT	III EAFLOWATION, LLC	1/01	33,					1970	
10*21421	G	5-26-5	BRYANNA FLYNN RANKIN	TH EXPLORATION LLC	1/8+	957	5	N/A	N/A	N/A	N/A	N/A
10*21437	G	5-26-5	REBECCA AND ROBERT MCMILLAN	TH EXPLORATION, LLC	1/8+	957	1	N/A	N/A	N/A	N/A	N/A

WW-6A1 Supplement

Operator's Well No. Weller - 3HM

WW-6A1 Sup	oplemei	nt								APP 1 2018 W Departies of the control of the contro	Operator's Well No. <u>Weller - 3</u> F				
Lease No.	Tags	Parcel	Lessor	Lessee	Royalty	Book	Page	Assignment	Assignment	Assignment	Assignment	Assignment			
										in in its					
10*21821	G	5-26-5	LINDA K TAYLOR AND RAY P MAGEE	TH EXPLORATION LLC	1/8+	951		N/A 41/380 American Petroleum	N/A	N/A	N/A	N/A			
				AMERICAN PETROLEUM PARTNERS		l		Partners Operating, LLC to TH	l		l	l			
WV-MAR-0287	н	5-26-6	VENABLE ROYALTY, LTD	OPERATING LLC	1/8+	923	572	Exploration, LLC 41/380 American Petroleum	N/A	N/A	N/A	N/A			
	1			AMERICAN PETROLEUM PARTNERS				Partners Operating, LLC to TH							
WV-MAR-0287	Н	5-26-6	VENRO, LTD	OPERATING LLC	1/8+	923	572	Exploration, LLC 41/411 Chevron U.S.A. Inc. to	N/A	N/A	N/A	N/A			
953928	1	5-26-17	APPALACHIAN BASIN MINERALS, LP	CHEVRON USA INC	1/8+	950		TH Exploration, LLC 41/411 Chevron U.S.A. Inc. to	N/A	N/A	N/A	N/A			
953931	1	5-26-17	MARCELLUS TX MINERAL PARTNERS LTD	CHEVRON USA INC	1/8+	950		TH Exploration, LLC 41/411 Chevron U.S.A. Inc. to TH Exploration, LLC	N/A	N/A	N/A	N/A			
953930	1	5-26-17	MCCROW ENERGY PARTNERS II LLC					41/411 Chevron U.S.A. Inc. to							
953929	1	5-26-17	PENN MARC RESOURCES II LP	CHEVRON USA INC	1/8+	950	137	TH Exploration, LLC 41/411 Chevron U.S.A. Inc. to	N/A	N/A	N/A	N/A			
953913	1 .	5-26-17	PURPLEBURGH VENTURES LLC	CHEVRON USA INC	1/8+	950	125	TH Exploration, LLC	N/A	N/A	N/A	N/A			

47 051 95030

WW-6A1 Supplement

										HP Massignments		
Lease No.	Tags	Parcel	Lessor	Lessee	Royalty	Book	Page	Assignment	Assignment	# & Passignmentro	Assignment	Assignment
WV-MAR-0287	<u> </u>		VENABLE ROYALTY, LTD	AMERICAN PETROLEUM PARTNERS OPERATING LLC	1/8+	923		41/380 American Petroleum Partners Operating, LLC to TH Exploration, LLC	N/A	APR Environmen	N/A	N/A
WV-MAR-0287	1	5-26-17	VENRO, LTD	AMERICAN PETROLEUM PARTNERS OPERATING LLC	1/8+	923	1	41/380 American Petroleum Partners Operating, LLC to TH Exploration, LLC	N/A	N/A	N/A	N/A
953927	ı	5-26-17	WILDES MINERAL INTERESTS, LLC	CHEVRON USA INC	1/8+	950		41/411 Chevron U.S.A. Inc. to TH Exploration, LLC	N/A	N/A	N/A	N/A
10*22341		5-26-15	ROBERT DANIEL & BONNIE OLIVER	TH EXPLORATION, LLC	1/8+	965	488	N/A	N/A	N/A	N/A	N/A

က္ခ်ဳပ္ပြဲ မိုင္တာ Operator's Well No. <u>Weller - 3HM</u>

Jan Pest MARSHALL County 01:22:38 PM Instrument No 1403489 Date Recorded 04/27/2016 Document Type ASN Pages Recorded 77 Book-Page Recording Fee \$77.00 Additional \$13.00

WHEN RECORDED RETURN TO: TH Exploration II, LLC 1320 South University Drive, Suite 500 Fort Worth, Texas 76107 Attn: David Kalish

Execution Version

ASSIGNMENT AND BILL OF SALE

STATE OF WV § KNOW ALL MEN BY THESE PRESENTS: § COUNTY OF MARSHALL §

THIS ASSIGNMENT AND BILL OF SALE (this "Assignment"), dated April 7, 2016, but effective as of 7:00 A.M. Houston time on January 1, 2016 (the "Effective Time"), is between Gastar Exploration Inc., a Delaware corporation, whose address is 1331 Lamar Street, Suite 650 Houston, Texas 77010 ("Assignor"), and TH Exploration II, LLC, a Texas limited liability company, whose address is 1320 South University Drive, Suite 500, Fort Worth, Texas 76107 ("Assignee"). Assignor and Assignee are each, individually, referred to herein as a "Party" and, collectively, as the "Parties".

Capitalized terms used but not defined herein shall have the respective meanings set forth in that certain Purchase and Sale Agreement (the "Purchase Agreement"), dated as of February 19, 2016, by and between Assignor and Assignee (as successor-in-interest).

Section 1. Assignment. The conveyance and assignment herein shall be deemed effective as of the Effective Time.

For Ten Dollars (\$10.00) and other good and valuable consideration (the receipt and sufficiency of which are hereby acknowledged), Assignor does hereby forever GRANT, BARGAIN, SELL, CONVEY, ASSIGN, TRANSFER, SET OVER AND DELIVER unto Assignee, all of Assignor's right, title and interest in and to the following interests and properties (such right, title and interest described in subsections (a) through (k) of this Section 1, less and except the Excluded Assets, collectively, the "Conveyed Interests"):

- all oil, gas and/or mineral leases of Assignor, together with any and all other right, title and interest of Assignor in and to the leasehold estates created thereby, including subleases, royalties, overriding royalties, net profits interest, carried interests or similar rights or interests in such leases, and together with all rights, privileges, benefits and powers conferred upon Assignor with respect to the use and occupation of the lands covered thereby that may be necessary, convenient or incidental to the possession and enjoyment of such leases, located in Marshall, Wetzel, Doddridge, Harrison, Lewis, Marion, and Monongalia Counties, West Virginia and Greene, Butler, Fayette, Somerset, and Clearfield Counties, Pennsylvania, including those described on Exhibit A-Part 1 attached hereto (subject to any reservations, limitations or depth restrictions described on Exhibit A-Part 1), (Assignor's interest in such leases and other right, title and interest as so limited, the "Leases");
- (b) all rights and interests in, under or derived from an uninzation agreement of effect with respect to any of the Leases and the units created thereby, including those described WV Department of Environmental Protection

Office of Oil and Gas

APR 1 7 2018

ASSIGNMENT OF OIL AND GAS LEASES

This ASSIGNMENT OF OIL AND GAS LEASES (the "Assignment") is made and entered into this 29th day of November, 2017 (the "Effective Date"), from TH Exploration II, LLC, a Texas limited liability company, having an address at 1320 S. University Drive, Suite 500, Fort Worth, TX 76107 (hereinafter "Assignor"), and TH Exploration, LLC, a Texas limited liability company, having an address at 1320 S. University Drive, Suite 500, Fort Worth, TX 76107 (hereinafter "Assignee").

WITNESSETH:

WHEREAS, Assignor is the owner of the right, title, and interest in those certain Oil and Gas Leases situated in Marshall County, West Virginia, which are described in Exhibit "A" and Exhibit "A-1" attached hereto and made a part hereof (hereinafter the "Leases"); and

WHEREAS, subject to the exceptions and reservations herein contained, Assignor desires to assign, set over, and transfer to Assignee all of Assignor's right, title, and interest in and to the Leases.

NOW, THEREFORE, for good and valuable consideration, the receipt and sufficiency of which are hereby acknowledged, and subject to the limited warranties, restrictions and conditions hereinafter mentioned, the parties hereto, intending to be legally bound, do covenant and agree as follows:

1. Assignment. Assignor does hereby grant, bargain, sell, convey, deliver, assign, set over and transfer, as of the Effective Date, to Assignee, its respective successors and assigns, forever, subject to the terms, reservations, waivers and provisions as hereinafter set forth, an undivided interest of all of Assignor's right, title and interest in and to the Leases and all oil, natural gas, natural gas liquids, condensate, casinghead gas and other liquefied or gaseous hydrocarbons or products ("Hydrocarbons") thereby held, in any and all depths and formations ("Assigned Formations"), together with any and all other rights that are reasonably necessary or convenient to explore for and produce Hydrocarbons from the Assigned Formations, including, but not limited to, the right of surface access, use and occupancy, the right of ingress and egress, the right to conduct geophysical and other exploratory activities, the right to lay pipeline, the right to drill through, but not perforate or stimulate, all other depths and formations necessary for the purpose of reaching the Assigned Formations and to conduct operations therein.

TO HAVE AND TO HOLD such right, title and interest in and to the Leases unto Assignees or their designee, and their respective successors and assigns, forever, in accordance with the provisions of this Assignment.

2. <u>Representations and Warranties</u>. Assignor represents and warrants that such Assignor has not conveyed or otherwise encumbered its interest in the Leases since the time that Assignor obtained its interests in the Leases.

Assignor represents and warrants that, as to its interests in the Leases, Assignor has paid all royalties, overriding royalties, and other payments required by the Leases which were due for the period in which Assignor held its interests in the Leases, including, but not limited to, the interests assigned hereunder, and that Assignor has fully performed all conditions necessary to maintain the Leases in full force and effect during such period.

Assignor represents and warrants that, as to its interests in the Leases, Assignor shall not, by virtue of this Assignment or otherwise, retain any interest in the Assigned Formations, including, without limitation, any overriding royalty interest or working interest therein or with respect thereto.

 Successors and Assigns. The terms of this Assignment shall be binding upon and inure to the benefit of the parties hereto and each of their respective successors Office of Oil and Gas

APR 1 7 2018

WV Department of Environmental Protection

· BOOK O'O 4 | PAGE 0 2 2 4

STATE OF WEST VIRGINIA

COUNTY OF MARSHALL

Marshall County
Jan Pest, Clerk
Instrument 1436500
02/14/2018 @ 01:32:11 PM
ASSIGNMENTS
Book 41 @ Pase 224
Pases Recorded 7
Recording Cost \$ 13.00

ASSIGNMENT AND CONVEYANCE

Ş

THIS ASSIGNMENT AND CONVEYANCE (the "Assignment") is made and entered into this 5th day of February, 2018, and made effective December 12, 2017 (the "Effective Date"), by and between AMERICAN PETROLEUM PARTNERS OPERATING, LLC, (hereinafter "Assignor") and TH EXPLORATION, LLC (hereinafter "Assignee") pursuant to the terms of that certain Acreage Trade Agreement between the Assignor and the Assignee dated December 12, 2017 (the "Acreage Trade Agreement"). Capitalized terms used but not defined herein and defined in the Acreage Trade Agreement shall have the meanings given to such terms in the Acreage Trade Agreement.

WITNESSETH:

WHEREAS, Assignor desires to assign, set over, and transfer to Assignee all of Assignor's right, title, and interest in and to those certain Oil and Gas Leases situated in Marshall County, West Virginia, as described in Exhibit "A", attached hereto and made a part hereof (hereinafter the "Leases"); and

WHEREAS, Assignor desires to assign, set over, and transfer to Assignee all of Assignor's right, title, and interest in and to the Leases as described below.

NOW, THEREFORE, for good and valuable consideration, the receipt and sufficiency of which are hereby acknowledged, and subject to the limited warranties, restrictions and conditions hereinafter mentioned, the parties hereto, intending to be legally bound, do covenant and agree as follows:

1. <u>Assignment</u>. Assignor does hereby grant, bargain, sell, convey, deliver, assign, set over and transfer, as of the Effective Date, to Assignee, its respective successors and assigns, forever, all of Assignor's right, title and interest in and to the Leases, and the lands covered thereby, together with all rights incident thereto and appurtenances thereon.

TO HAVE AND TO HOLD such right, title and interest in and to the Leases unto Assignee or its designee, and their respective successors and assigns, forever, in accordance with the provisions of this Assignment.

2. <u>Special Warranty</u>. Assignor represents and warrants that Assignor has not conveyed or otherwise encumbered (other than Permitted Encumbrances) its interest in the



BOOK OO LI PAGE O 3:840

Santa State Salamana California

STATE OF WEST VIRGINIA §

COUNTY OF MARSHALL §

Marshall County
Jan Pest, Clerk
Instrument 1438635
04/06/2018 @ 12:17:52 PM
ASSIGNMENTS
Book 41 @ Page 380
Pages Recorded 7
Recording Cost \$ 13.00

ASSIGNMENT AND CONVEYANCE

THIS ASSIGNMENT AND CONVEYANCE (the "Assignment") is made and entered into this 5th day of April, 2018, and made effective December 12, 2017 (the "Effective Date"), by and between AMERICAN PETROLEUM PARTNERS OPERATING, LLC, (hereinafter "Assignor") and TH EXPLORATION, LLC (hereinafter "Assignoe") pursuant to the terms of that certain Acreage Trade Agreement between the Assignor and the Assignee dated December 12, 2017 (the "Acreage Trade Agreement"). Capitalized terms used but not defined herein and defined in the Acreage Trade Agreement shall have the meanings given to such terms in the Acreage Trade Agreement.

WITNESSETH:

WHEREAS, Assignor desires to assign, set over, and transfer to Assignee all of Assignor's right, title, and interest in and to those certain Oil and Gas Leases situated in Marshall County, West Virginia, as described in Exhibit "A", attached hereto and made a part hereof (hereinafter the "Leases"); and

WHEREAS, Assignor desires to assign, set over, and transfer to Assignee all of Assignor's right, title, and interest in and to the Leases as described below.

NOW, THEREFORE, for good and valuable consideration, the receipt and sufficiency of which are hereby acknowledged, and subject to the limited warranties, restrictions and conditions hereinafter mentioned, the parties hereto, intending to be legally bound, do covenant and agree as follows:

Assignment. Assignor does hereby grant, bargain, sell, convey, deliver, assign, set over and transfer, as of the Effective Date, to Assignee, its respective successors and assigns, forever, all of Assignor's right, title and interest in and to the Leases, and the lands covered thereby, together with all rights incident thereto and appurtenances thereon.

TO HAVE AND TO HOLD such right, title and interest in and to the Leases unto Assignee or its designee, and their respective successors and assigns, forever, in accordance with the provisions of this Assignment.

 Special Warranty. Assignor represents and warrants that Assignor has not conveyed or otherwise encumbered (other than Permitted Encumbrances) its interest in the

Office of Oil and Gas

APR 1 7 2018

W. Department of Environmental Protection

DPS LAND SERVICES CORP 6000 TOWN CENTER DOWN EVARD, SUITE 145 CANONSBURG PA 15317-5841 47 051 02036

BORDOLI PAGE OLI!

STATE OF WEST VIRGINIA
COUNTY OF MARSHALL

ASSIGNMENT AND CONVEYANCE

THIS ASSIGNMENT AND CONVEYANCE (the "Assignment") is made and entered into this 7th day of February, 2018 (the "Effective Date"), by and between CHEVRON U.S.A. INC. (hereinafter "Assignor") and TH EXPLORATION, LLC (hereinafter "Assignee") pursuant to the terms of that certain Acreage Trade Agreement between the Assignor and the Assignee dated August 1, 2018 (the "Acreage Trade Agreement"). Capitalized terms used but not defined herein and defined in the Acreage Trade Agreement shall have the meanings given to such terms in the Acreage Trade Agreement.

WITNESSETH:

WHEREAS, Assignor desires to assign, set over, and transfer to Assignee all of Assignor's right, title, and interest in and to those certain Oil and Gas Leases situated in Marshall County, West Virginia, as described in Exhibit "A", attached hereto and made a part hereof (hereinafter the "Leases"); and

WHEREAS, Assignor desires to assign, set over, and transfer to Assignee all of Assignor's right, title, and interest in and to the Leases as described below.

NOW, THEREFORE, for good and valuable consideration, the receipt and sufficiency of which are hereby acknowledged, and subject to the limited warranties, restrictions and conditions hereinafter mentioned, the parties hereto, intending to be legally bound, do covenant and agree as follows:

1. Assignment. Assignor does hereby grant, bargain, sell, convey, deliver, assign, set over and transfer, as of the Effective Date, to Assignee, its respective successors and assigns, forever, all of Assignor's right, title and interest in and to the Leases, and the lands covered thereby, together with all rights incident thereto and appurtenances thereon, and that Assignor excepts and reserves from this Assignment the Chevron ORRI previously conveyed to Assignor and as described in that certain Memorandum of Assignment of Oil and Gas Lease Interests dated November 6, 2012 by and between Cornell Holdings Incorporated and Chevron U.S.A. Inc., which is recorded at Book 0028, Page 0239 in the Office of the County Clerk of Marshall County, West Virginia.

TO HAVE AND TO HOLD such right, title and interest in and to the Leases unto Assignee or its designee, and their respective successors and assigns, forever, in accordance with the provisions of this Assignment.

2. Special Warranty. Assignor represents and warrants that Assignor has not conveyed or otherwise encumbered (other than Permitted Encumbrances) its interest in the Leases since the time that Assignor obtained its interests in the Leases. Assignor does covenant, promise and agree, to and with the Assignee, its respective successors and assigns, to forever specially warrant and defend the title to the Leases or portions thereof included under this Assignment, unto the Assignee and its respective successors and assigns, against the lawful claims of Assignor, and all persons claiming, or to claim, the same or any part thereof, by, through or under Assignor.

Office of Oil and Gas

APR 1 7 2018

WV Department of Environmental Protection

ASSIGNMENT OF OIL AND GAS LEASES

This ASSIGNMENT OF OIL AND GAS LEASES (the "Assignment") is made and entered into this 29th day of November, 2017 (the "Effective Date"), from TH Exploration II, LLC, a Texas limited liability company, having an address at 1320 S. University Drive, Suite 500, Fort Worth, TX 76107 (hereinafter "Assignor"), and TH Exploration, LLC, a Texas limited liability company, having an address at 1320 S. University Drive, Suite 500, Fort Worth, TX 76107 (hereinafter "Assignee").

WITNESSETH:

WHEREAS, Assignor is the owner of the right, title, and interest in those certain Oil and Gas Leases situated in Marshall County, West Virginia, which are described in Exhibit "A" and Exhibit "A-1" attached hereto and made a part hereof (hereinafter the "Leases"); and

WHEREAS, subject to the exceptions and reservations herein contained, Assignor desires to assign, set over, and transfer to Assignee all of Assignor's right, title, and interest in and to the Leases.

NOW, THEREFORE, for good and valuable consideration, the receipt and sufficiency of which are hereby acknowledged, and subject to the limited warranties, restrictions and conditions hereinafter mentioned, the parties hereto, intending to be legally bound, do covenant and agree as follows:

1. Assignment. Assignor does hereby grant, bargain, sell, convey, deliver, assign, set over and transfer, as of the Effective Date, to Assignee, its respective successors and assigns, forever, subject to the terms, reservations, waivers and provisions as hereinafter set forth, an undivided interest of all of Assignor's right, title and interest in and to the Leases and all oil, natural gas, natural gas liquids, condensate, casinghead gas and other liquefied or gaseous hydrocarbons or products ("Hydrocarbons") thereby held, in any and all depths and formations ("Assigned Formations"), together with any and all other rights that are reasonably necessary or convenient to explore for and produce Hydrocarbons from the Assigned Formations, including, but not limited to, the right of surface access, use and occupancy, the right of ingress and egress, the right to conduct geophysical and other exploratory activities, the right to lay pipeline, the right to drill through, but not perforate or stimulate, all other depths and formations necessary for the purpose of reaching the Assigned Formations and to conduct operations therein.

TO HAVE AND TO HOLD such right, title and interest in and to the Leases unto Assignees or their designee, and their respective successors and assigns, forever, in accordance with the provisions of this Assignment.

 Representations and Warranties. Assignor represents and warrants that such Assignor has not conveyed or otherwise encumbered its interest in the Leases since the time that Assignor obtained its interests in the Leases.

Assignor represents and warrants that, as to its interests in the Leases, Assignor has paid all royalties, overriding royalties, and other payments required by the Leases which were due for the period in which Assignor held its interests in the Leases, including, but not limited to, the interests assigned hereunder, and that Assignor has fully performed all conditions necessary to maintain the Leases in full force and effect during such period.

Assignor represents and warrants that, as to its interests in the Leases, Assignor shall not, by virtue of this Assignment or otherwise, retain any interest in the Assigned Formations, including, without limitation, any overriding royalty interest or working interest therein or with respect thereto.

3. <u>Successors and Assigns</u>. The terms of this Assignment shall be binding upon and inure to the benefit of the parties hereto and each of their respective successors

RECEIVED
Office of Oil and Gas

APR 1 7 2018

WV Department of Environmental Protection BOOK O O 4 | PAGE O 256

ASSIGNMENT AND CONVEYANCE

This Assignment and Conveyance (this "Assignment") is from SWN PRODUCTION COMPANY, LLC, a Texas limited liability company ("Assignor"), to TH Exploration, LLC, a Texas limited liability company ("Assignee"), and is executed on December 18, 2017 (the "Effective Date"). Assignor and Assignee may be referred to herein collectively as the "Parties," or individually as a "Party." Capitalized terms used herein but not otherwise defined herein (including in Section 3.7) shall have the meanings given such terms in that certain Acreage Trade Agreement between the Assignor and the Assignee dated August 24, 2017 (the "Acreage Trade Agreement").

ARTICLE 1 ASSIGNMENT OF ASSETS

Section 1.1 Assignment. For good and valuable consideration, the receipt and sufficiency of which are hereby acknowledged, Assignor hereby GRANTS, BARGAINS, ASSIGNS, CONVEYS AND TRANSFERS unto Assignee all of Assignor's right, title and interest in and to (i) the oil and gas leases described in more detail on Exhibit A attached hereto (the "Leases") INSOFAR AND ONLY INSOFAR as they cover those lands described on Exhibit A (the "Leasehold Rights") and (ii) any surface use agreements that relate to such Leasehold Rights (collectively with the Leasehold Rights, the "Conveyed Assets").

TO HAVE AND TO HOLD the Conveyed Assets, together with all and singular the rights, privileges, contracts and appurtenances, in any way appertaining or belonging thereto, unto Assignee, its successors and assigns, forever, subject, to the terms and conditions of this Assignment.

Section 1.2 Assignment Subject to Acreage Trade Agreement. This Assignment is made in accordance with and is subject to the terms, covenants and conditions contained in that certain Acreage Trade Agreement. In the event of a conflict between the provisions of the Acreage Trade Agreement and this Assignment, the provisions of the Acreage Trade Agreement shall control. The execution and delivery of this Assignment by Assignor, and the execution and acceptance of this Assignment by Assignee, shall not operate to release or impair any surviving rights or obligations of either Party with respect to the other under the Acreage Trade Agreement.

ARTICLE 2 SPECIAL WARRANTY OF TITLE AND DISCLAIMERS

Section 2.1 Special Warranty of Title. Assignor hereby agrees to warrant and defend Defensible Title to the Leases unto Assignee, its successors and assigns, against every Person whomsoever lawfully claiming or to claim the same or any part thereof by, through or under Assignor or any of its Affiliates, but not otherwise.

on APR 1 7 2018

WW Department of Environmental Protection

Section 2.2 <u>Disclaimers of Warranties and Representations</u>.

(a) EXCEPT AS EXPRESSLY REPRESENTED OTHERWISE IN <u>SECTION</u>
<u>VI</u> OF THE ACREAGE TRADE AGREEMENT OR THIS ASSIGNMENT, ASSIGNOR MAKES NO, AND HEREBY EXPRESSLY DISCLAIMS, ANY REPRESENTATION OR

BOOK 004 | PAGE 0256

ASSIGNMENT AND CONVEYANCE

This Assignment and Conveyance (this "Assignment") is from SWN PRODUCTION COMPANY, LLC, a Texas limited liability company ("Assignor"), to TH Exploration, LLC, a Texas limited liability company ("Assignee"), and is executed on December 18, 2017 (the "Effective Date"). Assignor and Assignee may be referred to herein collectively as the "Parties," or individually as a "Party." Capitalized terms used herein but not otherwise defined herein (including in Section 3.7) shall have the meanings given such terms in that certain Acreage Trade Agreement between the Assignor and the Assignee dated August 24, 2017 (the "Acreage Trade Agreement").

ARTICLE 1 ASSIGNMENT OF ASSETS

Section 1.1 <u>Assignment</u>. For good and valuable consideration, the receipt and sufficiency of which are hereby acknowledged, Assignor hereby GRANTS, BARGAINS, ASSIGNS, CONVEYS AND TRANSFERS unto Assignee all of Assignor's right, title and interest in and to (i) the oil and gas leases described in more detail on <u>Exhibit A</u> attached hereto (the "Leases") INSOFAR AND ONLY INSOFAR as they cover those lands described on <u>Exhibit A</u> (the "Leasehold Rights") and (ii) any surface use agreements that relate to such Leasehold Rights (collectively with the Leasehold Rights, the "Conveyed Assets").

TO HAVE AND TO HOLD the Conveyed Assets, together with all and singular the rights, privileges, contracts and appurtenances, in any way appertaining or belonging thereto, unto Assignee, its successors and assigns, forever, subject, to the terms and conditions of this Assignment.

Section 1.2 Assignment Subject to Acreage Trade Agreement. This Assignment is made in accordance with and is subject to the terms, covenants and conditions contained in that certain Acreage Trade Agreement. In the event of a conflict between the provisions of the Acreage Trade Agreement and this Assignment, the provisions of the Acreage Trade Agreement shall control. The execution and delivery of this Assignment by Assignor, and the execution and acceptance of this Assignment by Assignee, shall not operate to release or impair any surviving rights or obligations of either Party with respect to the other under the Acreage Trade Agreement.

ARTICLE 2 SPECIAL WARRANTY OF TITLE AND DISCLAIMERS

Section 2.1 Special Warranty of Title. Assignor hereby agrees to warrant and defend Defensible Title to the Leases unto Assignee, its successors and assigns, against every Person whomsoever lawfully claiming or to claim the same or any part thereof by, through or under Assignor or any of its Affiliates, but not otherwise.

Section 2.2 <u>Disclaimers of Warranties and Representations</u>.

(a) EXCEPT AS EXPRESSLY REPRESENTED OTHERWISE IN <u>SECTION</u>
<u>VI</u> OF THE ACREAGE TRADE AGREEMENT OR THIS ASSIGNMENT, ASSIGNOR
MAKES NO, AND HEREBY EXPRESSLY DISCLAIMS, ANY REPRESENTATION OR

RECEIVED
Office of Oil and Gas
APR 17 2018

WW Department of Environmental Protection



April 13, 2018

WV Department of Environmental Protection Office of Oil & Gas 601 57th Street, SE Charleston, WV 25304 Attention: Laura Adkins

RE: Weller 3HM

Subject: Marshall County Route 80 Road Crossing Letter

Dear Laura:

Tug Hill Operating, LLC (THO) hereby submits this letter as confirmation that THO has obtained the right to drill, extract and produce the minerals under Marshall County Route 80 in the area reflected on the Weller 3HM well plat. THO has conducted a full title search in the relevant Court House to confirm its ownership under said County Routes and is not currently aware of any recorded document that would suggest an ownership other than THO.

If your office has any questions or concerns regarding the contents of this letter, please do not hesitate to contact me directly at 304-376-0111, or by email at amiller@tug-hillop.com.

Sincerely,

Amy Miller

Permit Specialist – Appalachia Region

Cell 304-376-0111

any well

Email: amiller@tug-hillop.com

Office of Oil and Gas

APR 1 7 2018

WW Department of Environmental Protection

STATE OF WEST VIRGINIA DEPARTMENT OF ENVIRONMENTAL PROTECTION, OFFICE OF OIL AND GAS NOTICE CERTIFICATION

		Or	perator's Well No. V	Veller 3HM
			ell Pad Name: Lily	
ursuant to th	been given: ne provisions in West Virginia Code §			
	tract of land as follows:			
State:	West Virginia		sting: 516,599.84	
County:	Marshall	No.	orthing: 4,398,619.99)
District:	Franklin	Public Road Access:		
Quadrangle:	New Martinsville 7.5'	Generally used farm	name: Ula F. Nelsor	1
	French Creek (Ohio River) West Virginia Code § 22-6A-7(b), the secretary, shall be verified and s			
f giving the equirements irginia Cod	equired by subsections (b) and (c), se surface owner notice of entry to su of subsection (b), section sixteen o e § 22-6A-11(b), the applicant shall t have been completed by the applican	rivey pursuant to subsection (a), f this article were waived in wr ender proof of and certify to the	section ten of this a	article six-a; or (iii) the notice owner; and Pursuant to West
that the Ope	West Virginia Code § 22-6A, the Operator has properly served the require ECK ALL THAT APPLY		Notice Certification	OOG OFFICE USE
				OHLI
☐ 1. NO	TICE OF SEISMIC ACTIVITY or	■ NOTICE NOT REQUIRED SEISMIC ACTIVITY WAS CO		RECEIVED/ NOT REQUIRED
	TICE OF SEISMIC ACTIVITY or	SEISMIC ACTIVITY WAS C	ONDUCTED	☐ RECEIVED/ NOT REQUIRED
■ 2. NO		SEISMIC ACTIVITY WAS C	ONDUCTED WAS CONDUCTE D BECAUSE	RECEIVED/ NOT REQUIRED
■ 2. NO	TICE OF ENTRY FOR PLAT SURV	SEISMIC ACTIVITY WAS COVEY OF NO PLAT SURVEY NOTICE NOT REQUIRED NOTICE OF ENTRY FOR PLAT	ONDUCTED WAS CONDUCTE D BECAUSE AT SURVEY	RECEIVED/ NOT REQUIRED RECEIVED RECEIVED/ NOT REQUIRED
■ 2. NO	TICE OF ENTRY FOR PLAT SURV	SEISMIC ACTIVITY WAS COVEY OF NO PLAT SURVEY IN NOTICE NOT REQUIRED NOTICE OF ENTRY FOR PLAY WAS CONDUCTED OF WRITTEN WAIVER BY	ONDUCTED WAS CONDUCTE D BECAUSE AT SURVEY	RECEIVED/ NOT REQUIRED RECEIVED RECEIVED/ NOT REQUIRED
■ 2. NO □ 3. NO □ 4. NO	TICE OF ENTRY FOR PLAT SURV	SEISMIC ACTIVITY WAS COVEY OF NO PLAT SURVEY IN NOTICE NOT REQUIRED NOTICE OF ENTRY FOR PLAY WAS CONDUCTED OF WRITTEN WAIVER BY	ONDUCTED WAS CONDUCTE D BECAUSE AT SURVEY	RECEIVED/ NOT REQUIRED RECEIVED RECEIVED/ NOT REQUIRED

Required Attachments:

The Operator shall attach to this Notice Certification Form all Notice Forms and Certifications of Notice that have been provided to the required parties and/or any associated written waivers. For the Public Notice, the operator shall attach a copy of the Class II Legal Advertisement with publication date verification or the associated Affidavit of Publication. The attached Notice Forms and Certifications of Notice shall serve as proof that the required parties have been noticed as required under West Virginia Code § 22-6A. Pursuant to West Virginia Code § 22-6A-11(b), the Certification of Notice to the person may be made by affidavit of personal service, the return receipt card or other postal receipt for certified mailing.

47 051 02036

WW-6AC (1/12)

Certification of Notice is hereby given:

THEREFORE, I Amy L. Miller West Virginia Code § 22-6A. I certify that as required under West Virginia Code § 22-6A. I have served the attached copies of the Notice Forms, identified above, to the required parties through personal service, by registered mail or by any method of delivery that requires a receipt or signature confirmation. I certify under penalty of law that I have personally examined and am familiar with the information submitted in this Notice Certification and all attachments, and that based on my inquiry of those individuals immediately responsible for obtaining the information, I believe that the information is true, accurate and complete. I am aware that there are significant penalties for submitting false information, including the possibility of fine and imprisonment.

 Well Operator:
 Tug Hill Operating, LLC
 Address:
 380 Southpointe Boulevard, Plaza II, Suite 200

 By:
 Amy L. Miller
 Canonsburg, PA 15317

 Its:
 Permitting Specialist - Appalachia Region
 Facsimile:
 724-338-2030

 Telephone:
 724-749-8388
 Email:
 amiller@tug-hillop.com

COMMONWEATHPOF PENNSYLVANIA

NOTARIAL SEAL
MAUREEN A STEAD
Notary Public
CECIL TWP, WASHINGTON COUNTY
My Commission Expires Jan 28, 2019

Subscribed and sworn before me this 13 day of APRIL 2018.

Notary Public

My Commission Expires

Oil and Gas Privacy Notice:

The Office of Oil and Gas processes your personal information, such as name, address and telephone number, as part of our regulatory duties. Your personal information may be disclosed to other State agencies or third parties in the normal course of business or as needed to comply with statutory or regulatory requirements, including Freedom of Information Act requests. Our office will appropriately secure your personal information. If you have any questions about our use or your personal information, please contact DEP's Chief Privacy Officer at depprivacyofficer@wv.gov.

Office of Oil and Gas

APR 1 7 2018

WV Department of Environmental Protection

Ţ

API NO. 47- <u>05/</u> -	02036
OPERATOR WELL	
Well Pad Name: Lily	·

STATE OF WEST VIRGINIA DEPARTMENT OF ENVIRONMENTAL PROTECTION, OFFICE OF OIL AND GAS NOTICE OF APPLICATION

Notice Time Ro	equirement: notice shall be provi	ded no later than	the filing date of permit application.	
Date of Notice: Notice of:	4/10/2018 Date Permit Applica	tion Filed: 4/13/20	018	
PERMIT I WELL W			OVAL FOR THE N IMPOUNDMENT OR PIT	
Delivery metho	od pursuant to West Virginia Co	ode § 22-6A-10(l	b)	
PERSONA SERVICE			D OF DELIVERY THAT REQUIRES A T OR SIGNATURE CONFIRMATION	
registered mail of sediment control the surface of the oil and gas lease described in the operator or lesse more coal seams well work, if the impoundment of have a water we provide water for proposed well we subsection (b) or records of the shorovision of this Code R. § 35-8-water purveyor of the surface of the subsection (c) or code R. § 35-8-water purveyor of the surface of the subsection of this code R. § 35-8-water purveyor of the surface of the su	or by any method of delivery that re- l plan required by section seven of the tract on which the well is or is pro- hold being developed by the propose erosion and sediment control plans e, in the event the tract of land on very (4) The owners of record of the sur- er surface tract is to be used for the propose point as described in section nine of the section section nine of the second of the section of the section of the section of the second of the section of the section of the section of the second of the secon	quires a receipt or this article, and the posed to be located well work, if the submitted pursuant which the well proposed tract or traced lacement, construct this article; (5) Are tated within one the stic animals; and (if more than three ands, the applicant is usuant to section eiten holder is not mater shall also prond water testing and the section and water testing and the section of the s	as required by this article shall deliver, by personal signature confirmation, copies of the application, the well plat to each of the following persons: (1) The ed; (2) The owners of record of the surface tract or the surface tract is to be used for roads or other land at to subsection (c), section seven of this article; (3) posed to be drilled is located [sic] is known to be units overlying the oil and gas leasehold being develop ction, enlargement, alteration, repair, removal or about surface owner or water purveyor who is known to nousand five hundred feet of the center of the well processes the operator of any natural gas storage field with tenants in common or other co-owners of interests of may serve the documents required upon the person ght, article one, chapter eleven-a of this code. (2) Notice to a landowner, unless the lien holder is the latic the Well Site Safety Plan ("WSSP") to the sure provided in section 15 of this rule.	ne erosion and owners of record of tracts overlying the disturbance as The coal owner, nderlain by one or ned by the proposed andonment of any othe applicant to not which is used to nin which the described in described in the otwithstanding any andowner. W. Va.
SURFACE C			☑ COAL OWNER OR LESSEE Name: PPG Industries, Inc.	
Name: Ula F. Nels	V. Yale Avenue, Unit # 3703	_	Address: One PPG Place	-
Denvier, CO 80227	V. Tale Avenue, Officer 5705	_ _	Pittsburgh, PA 15272 *See attached list	_
	ffield, Sr. and Lana R. Coffield		COAL OPERATOR	_
				
Address: 970 All Akron, OH 44036	Bridgle Avenue	_	Name:Address:	_
	WNER(s) (Road and/or Other Di	 isturbance)	71441055.	_
Name: PPG Indus		star carree)	☑ SURFACE OWNER OF WATER WELL	_
Address: One Pi		_	AND/OR WATER PURVEYOR(s)	
Pittsburgh, PA 1527		_	Name: Ula F. Nelson	
Name: Ula F. Nel			Address: 7101 W. Yale Avenue, Unit #3703	
	V. Yale Avenue, Unit # 3703	_	Denver, CO 80227	<u></u>
Denver, CO 80227		<u> </u>	☐ OPERATOR OF ANY NATURAL GAS STO	RAGE FIELD
□ SURFACE C	WNER(s) (Impoundments or Pits	<u>s)</u>	Name:	Pro
_			Address:	Gas
Address:			*Please attach additional forms if necessary	APR 1 7 2018
			Triease attach additional forms if necessary	
				WV Department of Environmental Protection

API NO. 47-05/- 02036 OPERATOR WELL NO. Weller 3HM Well Pad Name: Lily

Notice is hereby given:

Pursuant to West Virginia Code § 22-6A-10(b), notice is hereby given that the undersigned well operator has applied for a permit for well work or for a certificate of approval for the construction of an impoundment or pit.

This Notice Shall Include:

Pursuant to W. Va. Code § 22-6A-10(b), this notice shall include: (1) copies of the application; (2) the erosion and sediment control plan required by section seven of this article; and (3) the well plat.

Pursuant to W. Va. Code § 22-6A-10(f), this notice shall include: (1) a statement of the time limits for filing written comments; (2) who may file written comments; (3) the name and address of the secretary for the purpose of filing the comments and obtaining additional information; and (4) a statement that the persons may request, at the time of submitting written comments, notice of the permit decision and a list of persons qualified to test water.

Pursuant to W. Va. Code R. § 35-8-5.7.a, the operator shall provide the Well Site Safety Plan to the surface owner and any water purveyor or surface owner subject to notice and water testing as provided in section 15 of this rule.

Pursuant to W. Va. Code R. § 35-8-15.2.c, this notice shall: (1) contain a statement of the surface owner's and water purveyor's right to request sampling and analysis; (2) advise the surface owner and water purveyor of the rebuttable presumption for contamination or deprivation of a fresh water source or supply; advise the surface owner and water purveyor that refusal to allow the operator to conduct a pre-drilling water well test constitutes a method to rebut the presumption of liability; (3) advise the surface owner and water purveyor of his or her independent right to sample and analyze any water supply at his or her own expense; advise the surface owner and water purveyor whether or not the operator will utilize an independent laboratory to analyze any sample; and (4) advise the surface owner and or water purveyor that he or she can obtain from the Chief a list of water testing laboratories in the subject area capable of and qualified to test water supplies in accordance with standard acceptable methods.

Additional information related to horizontal drilling may be obtained from the Secretary, at the WV Department of Environmental BECEIVED Protection headquarters, located at 601 57th Street, SE, Charleston, WV 25304 (304-926-0450) or by visiting www.dep.wv.gov/oil of Oil and Gas and-gas/pages/default.aspx.

Well Location Restrictions

Pursuant to W. Va. Code § 22-6A-12, Wells may not be drilled within two hundred fifty feet measured horizontally from the particular protection. The center of well pads may not be located within six protection. water well or developed spring used for human or domestic animal consumption. The center of well pads may not be located within six hundred twenty-five feet of an occupied dwelling structure, or a building two thousand five hundred square feet or larger used to house or shelter dairy cattle or poultry husbandry. This limitation is applicable to those wells, developed springs, dwellings or agricultural buildings that existed on the date a notice to the surface owner of planned entry for surveying or staking as provided in section ten of this article or a notice of intent to drill a horizontal well as provided in subsection (b), section sixteen of this article was provided, whichever occurs first, and to any dwelling under construction prior to that date. This limitation may be waived by written consent of the surface owner transmitted to the department and recorded in the real property records maintained by the clerk of the county commission for the county in which such property is located. Furthermore, the well operator may be granted a variance by the secretary from these distance restrictions upon submission of a plan which identifies the sufficient measures, facilities or practices to be employed during well site construction, drilling and operations. The variance, if granted, shall include terms and conditions the department requires to ensure the safety and protection of affected persons and property. The terms and conditions may include insurance, bonding and indemnification, as well as technical requirements. (b) No well pad may be prepared or well drilled within one hundred feet measured horizontally from any perennial stream, natural or artificial lake, pond or reservoir, or a wetland, or within three hundred feet of a naturally reproducing trout stream. No well pad may be located within one thousand feet of a surface or ground water intake of a public water supply. The distance from the public water supply as identified by the department shall be measured as follows: (1) For a surface water intake on a lake or reservoir, the distance shall be measured from the boundary of the lake or reservoir. (2) For a surface water intake on a flowing stream, the distance shall be measured from a semicircular radius extending upstream of the surface water intake. (3) For a groundwater source, the distance shall be measured from the wellhead or spring. The department may, in its discretion, waive these distance restrictions upon submission of a plan identifying sufficient measures, facilities or practices to be employed during well site construction, drilling and operations to protect the waters of the state. A waiver, if granted, shall impose any permit conditions as the secretary considers necessary. (c) Notwithstanding the foregoing provisions of this section, nothing contained in this section prevents an operator from conducting the activities permitted or authorized by a Clean Water Act Section 404 permit or other approval from the United States Army Corps of Engineers within any waters of the state or within the restricted areas referenced in this section. (d) The well location restrictions set forth in this section shall not apply to any well on a multiple well pad if at least one of the wells was permitted prior to the effective date of this article. (e) The secretary shall, by December 31, 2012, report to the Legislature on the noise, light, dust and volatile organic compounds generated by the drilling of horizontal wells as they relate to the well location restrictions regarding occupied dwelling structures pursuant to this section. Upon a finding, if any, by the secretary that the well location restrictions regarding occupied dwelling structures are inadequate or otherwise require alteration to address the items

API NO. 47-057-02036
OPERATOR WELL NO. Weller 3HM
Well Pad Name: Lily

examined in the study required by this subsection, the secretary shall have the authority to propose for promulgation legislative rules establishing guidelines and procedures regarding reasonable levels of noise, light, dust and volatile organic compounds relating to drilling horizontal wells, including reasonable means of mitigating such factors, if necessary.

Water Well Testing:

Pursuant to West Virginia Code § 22-6A-10(d), notification shall be made, with respect to surface landowners identified in subsection (b) or water purveyors identified in subdivision (5), subsection (b) of this section, of the opportunity for testing their water well. The operator shall provide an analysis to such surface landowner or water purveyor at their request.

Water Testing Laboratories:

Pursuant to West Virginia Code § 22-6A-10(i), persons entitled to notice pursuant to subsection (b) of this section may contact the department to ascertain the names and locations of water testing laboratories in the subject area capable and qualified to test water supplies in accordance with standard accepted methods. In compiling that list of names the department shall consult with the state Bureau for Public Health and local health departments. A surface owner and water purveyor has an independent right to sample and analyze any water supply at his or her own expense. The laboratory utilized by the operator shall be approved by the agency as being certified and capable of performing sample analyses in accordance with this section.

Rebuttable Presumption for Contamination or Deprivation of a Fresh Water Source or Supply:

W. Va. Code § 22-6A-18 requires that (b) unless rebutted by one of the defenses established in subsection (c) of this section, in any action for contamination or deprivation of a fresh water source or supply within one thousand five hundred feet of the center of the well pad for horizontal well, there is a rebuttable presumption that the drilling and the oil or gas well or either was the proximate cause of the contamination or deprivation of the fresh water source or supply. (c) In order to rebut the presumption of liability established in subsection (b) of this section, the operator must prove by a preponderance of the evidence one of the following defenses: (1) The pollution existed prior to the drilling or alteration activity as determined by a predrilling or prealteration water well test. (2) The landowner or water purveyor refused to allow the operator access to the property to conduct a predrilling or prealteration water well test. (3) The water supply is not within one thousand five hundred feet of the well. (4) The pollution occurred more than six months after completion of drilling or alteration activities. (5) The pollution occurred as the result of some cause other than the drilling or alteration activity. (d) Any operator electing to preserve its defenses under subdivision (1), subsection (c) of this section shall retain the services of an independent certified laboratory to conduct the predrilling or prealteration water well test. A copy of the results of the test shall be submitted to the department and the surface owner or water purveyor in a manner prescribed by the secretary. (e) Any operator shall replace the water supply of an owner of interest in real property who obtains all or part of that owner's supply of water for domestic, agricultural, industrial or other legitimate use from an underground or surface source with a comparable water supply where the secretary determines that the water supply has been affected by contamination, diminution or interruption proximately caused by the oil or gas operation, unless waived in writing by that owner. (f) The secretary may order the operator conducting the oil or gas operation to: (1) Provide an emergency drinking water supply within twenty-four hours; (2) Provide temporary water supply within seventy-two hours; (3) Within thirty days begin activities to establish a permanent water supply or submit a proposal to the secretary outlining the measures and timetables to be used in establishing a permanent supply. The total time in providing a permanent water supply may not exceed two years. If the operator demonstrates that providing a permanent replacement water supply cannot be completed within two years, the secretary may extend the time frame on case-by-case basis; and (4) Pay all reasonable costs incurred by the real property owner in securing a water supply. (g) A person as described in subsection (b) of this section aggrieved under the provisions of subsections (b), (e) or (f) of this section may seek relief in court... (i) Notwithstanding the denial of the operator of responsibility for the damage to the real property owner's water supply or the status of any appeal on determination of liability for the damage to the real property owner's water supply, the operator may not discontinue providing the required water service until authorized to do so by the secretary or a court of competent jurisdiction.

Written Comment:

Pursuant to West Virginia Code § 22-6A-11(a), all persons described in subsection (b), section ten of this article may file written comments with the secretary as to the location or construction of the applicant's proposed well work within thirty days after the application is filed with the secretary. All persons described in West Virginia Code § 22-6A-10(b) may file written comments as to the location or construction of the applicant's proposed well work to the Secretary at:

RECEIVED
Office of Oil and Gas**

Chief, Office of Oil and Gas
Department of Environmental Protection
601 57th St. SE
Charleston, WV 25304
(304) 926-0450

APR 1 7 2018

WV Department of Environmental Protection

Such persons may request, at the time of submitting written comments, notice of the permit decision and a list of persons qualified to test water. NOTE: YOU ARE NOT REQUIRED TO FILE ANY COMMENT.

API NO. 47-05/-0203/OPERATOR WELL NO. Weller 3HM
Well Pad Name: Lily

Time Limits and Methods for Filing Comments.

The law requires these materials to be served on or before the date the operator files its Application. You have THIRTY (30) DAYS after the filing date to file your comments. Comments must be filed in person or received in the mail by the Chief's office by the time stated above. You may call the Chief's office to be sure of the date. Check with your postmaster to ensure adequate delivery time or to arrange special expedited handling. If you have been contacted by the well operator and you have signed a "voluntary statement of no objection" to the planned work described in these materials, then the permit may be issued at any time.

Pursuant to West Virginia Code § 22-6A-11(c)(2), Any objections of the affected coal operators and coal seam owners and lessees shall be addressed through the processes and procedures that exist under sections fifteen, seventeen and forty, article six of this chapter, as applicable and as incorporated into this article by section five of this article. The written comments filed by the parties entitled to notice under subdivisions (1), (2), (4), (5) and (6), subsection (b), section ten of this article shall be considered by the secretary in the permit issuance process, but the parties are not entitled to participate in the processes and proceedings that exist under sections fifteen, seventeen or forty, article six of this chapter, as applicable and as incorporated into this article by section five of this article.

Comment Requirements

Your comments must be in writing and include your name, address and telephone number, the well operator's name and well number and the approximate location of the proposed well site including district and county from the application. You may add other documents, such as sketches, maps or photographs to support your comments.

Disclaimer: All comments received will be placed on our web site http://www.dep.wv.gov/oil-and-gas/Horizontal-Permits/Pages/default.aspx and the applicant will automatically be forwarded an email notice that such comments have been submitted. The applicant will be expected to provide a response to comments submitted by any surface owner, water purveyor or natural gas storage operator noticed within the application.

Permit Denial or Condition

The Chief has the power to deny or condition a well work permit. Pursuant to West Virginia Code § 22-6A-8(d), the permit may not be issued or be conditioned, including conditions with respect to the location of the well and access roads prior to issuance if the director determines that:

- (1) The proposed well work will constitute a hazard to the safety of persons;
- (2) The plan for soil erosion and sediment control is not adequate or effective;
- (3) Damage would occur to publicly owned lands or resources; or
- (4) The proposed well work fails to protect fresh water sources or supplies.

A permit may also be denied under West Virginia Code § 22-6A-7(k), the secretary shall deny the issuance of a permit if the secretary determines that the applicant has committed a substantial violation of a previously issued permit for a horizontal well, including the applicable erosion and sediment control plan associated with the previously issued permit, or a substantial violation of one or more of the rules promulgated under this article, and in each instance has failed to abate or seek review of the violation within the time prescribed by the secretary pursuant to the provisions of subdivisions (1) and (2), subsection (a), section five of this article and the rules promulgated hereunder, which time may not be unreasonable.

Pursuant to West Virginia Code § 22-6A-10(g), any person entitled to submit written comments to the secretary pursuant to subsection (a), section eleven of this article, shall also be entitled to receive from the secretary a copy of the permit as issued or a copy of the order modifying or denying the permit if the person requests receipt of them as a part of the written comments submitted concerning the permit application. Such persons may request, at the time of submitting written comments, notice of the permit decision and a list of persons qualified to test water.

Office of Oil and Gas APR 1 7 2018

WV Department of Environmental Protection

4

API NO. 47-051- 020 36 OPERATOR WELL NO. Weller 3HM Well Pad Name: Lily

Notice is hereby given by:

Well Operator: Tug Hill Operating, LLC

Telephone: 724-749-8388

Email: amiller@tug-hillop.com UNLY & ULLL

Address: 380 Southpointe Boulevard, Plaza II, Suite 200

Canonsburg, PA 15317

Facsimile: 724-338-2030

Oil and Gas Privacy Notice:

The Office of Oil and Gas processes your personal information, such as name, address and telephone number, as part of our regulatory duties. Your personal information may be disclosed to other State agencies or third parties in the normal course of business or as needed to comply with statutory or regulatory requirements, including Freedom of Information Act requests. Our office will appropriately secure your personal information. If you have any questions about our use or your personal information, please contact DEP's Chief Privacy Officer at depprivacyofficer@wv.gov.

COMMONWEALTH OF PENNSYLVANIA

NOTARIAL SEAL MAUREEN A STEAD Notary Public CECIL TWP, WASHINGTON COUNTY My Commission Expires Jan 28, 2019

Subscribed and sworn before me this 10 day of APRIV 2018.

Notary Public

Mu Commission Funiss.

1/28/19

My Commission Expires

RECEIVED
Office of Oil and Gas

APR 1 7 2018

WV Department of Environmental Protection

06/15/2018

WW-6A Notice of Application Attachment

Surface Owner(s) Access Road

PPG Industries, LLC
One PPG Place
Pittsburgh, PA 15272

Coal Owner or Lessee (Well Pad)

Appalachian Power Company P.O. Box 16428 Columbus, OH 43216-6428

Betty Knowles 1230 Elm Street Mountain Home, ID 83647

William L. Litman 15 Linden Avenue Wheeling, WV 26003

Vicki Lynn Wood 1204 Center Street Moundsville, WV 26041

Aaron D. Litman 67 Olive Street Moundsville, WV 26041

Klova Morris 1681 Rivermont Road Columbus, OH 43223

Reva Junne Icard 319 7th Street Moundsville, WV 26041

Professional Land Resources, LLC P.O. Box 965 Dellslow, WV 26531 Weller 3HM

RECEIVED
Office of Oil and Gas
APR 1 7 2018

WV Department of Environmental Protection

WW-6A

Supplement Pg. 1A

Tug Hill Operating, LLC 380 Southpointe BLVD, Suite 200 Canonsburg, PA 15317

WATER WELL REPORT

Well: WELLER No. 3HM

District: Franklin County: Marshall State: WV

There appears to be one (1) possible water source within 2,000 feet of the above referenced well location.

Topo spot #1		
TM 28 Par.6		
Ula F. Nelson		
303-502-7711(C)		
7101 W. Yale Ave.		
Unit #3703		
Denver, CO 80227		

Office of Oil and Gas

APR 1 7 2018

WV Department of Environmental Protection

WW-6A SUPPLEMENT PG 1 PROPOSED WELLER 3HM There appears to be One (1) possible water sources within 2,000'. Wayne Cem Fairv WELLER ЗНМ 2,000' radius CENTER OF PAD NAD 1983 LAT:39.737479 LON:-80.806308 Cema and Gas 494510851 LEASE NAME WV Department of WELLER Wironmental Protection **OPERATOR** TOPO SECTION TUG HILI TUG HILL OPERATING, LLC **NEW MARTINSVILLE 7.5'** 380 SOUTHPOINTE BLVD SUITE 200 OPERATING DATE: SCALE: CANONSBURG, PA 15317 1" = 1000' DATE: 03/12/2018

Operator Well No. Weller 3HM

STATE OF WEST VIRGINIA DEPARTMENT OF ENVIRONMENTAL PROTECTION, OFFICE OF OIL AND GAS NOTICE OF ENTRY FOR PLAT SURVEY

	Time Rec	quirement: Notice shall be prov	ided at	least SEVEN (7) days	but no more than	FORTY-FIVE (45) days prior	to
entry Date of	Notice:	Date of Plan	ned E	ntry: 12/12/2017				
Deliver	y method	pursuant to West Virginia Co	nde § 2	2-6A-10a				
☐ PE	RSONAI	REGISTERED		METHOD OF DELI	VERY THAT RE	QUIRES A		
SE	RVICE	MAIL		RECEIPT OR SIGNA	TURE CONFIR	MATION		
on to the but no n beneath owner of and Sed Secretar enable t	e surface nore than such trac of mineral liment Co ry, which he surface	Virginia Code § 22-6A-10(a), Fitract to conduct any plat surveys forty-five days prior to such entit that has filed a declaration purs underlying such tract in the control Manual and the statutes an statement shall include contact e owner to obtain copies from the provided to:	s requir ry to: (suant to unty ta d rules informa	ed pursuant to this arti 1) The surface owner of a section thirty-six, art ax records. The notice related to oil and gas of ation, including the add	cle. Such notice s of such tract; (2) t cle six, chapter to shall include a sta exploration and pr	hall be provided at le o any owner or lesse wenty-two of this coo tement that copies of roduction may be obt	east seven de of coal se le; and (3) af the state Eained from	lays ams any Crosion the
_		OWNER(s)		■ COAL	OWNER OR LE	SSEE		
		(Pad and Access Road)		Name: *See		SSEE		
	P.C. Box							
r ruan co.	Denver, C							
Name:	Cari L. Coffield	, Sr. and Lana R. Coffield (Pad and Access Road	+ 1					
	: 970 Allen			■ MINE	RAL OWNER(s)			
	Akron, OH	44036		Name: 'See	attached list			
Name:	PPG Industri	es, Inc. (Access Road)		Address:				
Address	: One PPG	Place						
	Pittsburg	h, PA 15272	_	*please attach	additional forms if ne	cessary		
Pursuan a plat su State: County:	nt to West urvey on t	by given: Virginia Code § 22-6A-10(a), r the tract of land as follows: ast Virginia arshall	otice is	Approx. Latitue	le & Longitude:	operator is planning 39.7374506; -80.8064532 Wells Hill Road - County Ro		onduct
District	: Fra	anklin		Watershed:		HUC-10: French Creek - C	hio River	
Quadra	ngle: Ne	w Martinsville 7.5'		Generally used	farm name:	Nelson, Ula F.		
may be Charles	obtained ton, WV	te Erosion and Sediment Contro from the Secretary, at the WV I 25304 (304-926-0450). Copies e Secretary by visiting www.der	Departn of suc	nent of Environmental h documents or addition	Protection headqual information r	uarters, located at 60	1 57 th Stree Irilling may	t, SE, be
Notice	is hereb	by given by:					Office of	CEIVED Oil and Gas
		Tug Hill Operating, LLC		Address:	380 Southpointe Boulev	ard, Plaza II, Suite 200		
Telepho		724-749-8388			Canonsburg, PA 15317		APR :	1 7 2018
Email:		amiller@tug-hillop.com	_	Facsimile:	724-338-2030			
							Invironmen	artment of Ital Protection

Oil and Gas Privacy Notice:

The Office of Oil and Gas processes your personal information, such as name, address and telephone number, as part of our regulatory duties. Your personal information may be disclosed to other State agencies or third parties in the normal course of business or as needed to comply with statutory or regulatory requirements, including Freedom of Information Act requests. Our office will appropriately secure your personal information. If you have any questions about our use or your personal information, please contact DEP's Chief Privacy Officer at deprivacyofficer@wv.gov.

470	551	02036
Operator Well No.	Weller 3HM	

STATE OF WEST VIRGINIA DEPARTMENT OF ENVIRONMENTAL PROTECTION, OFFICE OF OIL AND GAS NOTICE OF ENTRY FOR PLAT SURVEY

beneath such tract that has filed a declaration pursuant to section thirty-six, article six, chapter twenty-two of this code; and (3) any owner of minerals underlying such tract in the county tax records. The notice shall include a statement that copies of the state Erosion and Sediment Control Manual and the statutes and rules related to oil and gas exploration and production may be obtained from the Secretary, which statement shall include contact information, including the address for a web page on the Secretary's web site, to enable the surface owner to obtain copies from the secretary. Notice is hereby provided to: SURFACE OWNER(s) Name: Unif - Nelson (Ped and Access Road) Address: P.O. Rex 27438 Denver, CO 80227 Name: Co 14. Coffield, Sr. and Lane R. Ceffeld (Ped and Access Road) Address: 970 Allondade Avanua Alaron, OH 44036 Name: Pel Industries, Inc. (Access Road) Address: One PPG Place Pilistangh, PA 15272 **please attach additional forms if necessary **Notice is hereby given: Pursuant to West Virginia Code § 22-6A-10(a), notice is hereby given that the undersigned well operator is planning entry to conduct a plat survey on the tract of land as follows: State: West Virginia Code § 22-6A-10(a), notice is hereby given that the undersigned well operator is planning entry to conduct a plat survey on the tract of land as follows: State: West Virginia Code § 22-6A-10(a), notice is hereby given that the undersigned well operator is planning entry to conduct a plat survey on the tract of land as follows: State: West Virginia Code § 22-6A-10(a), notice is hereby given that the undersigned well operator is planning entry to conduct a plat survey on the tract of land as follows: State: West Virginia Code § 22-6A-10(a), notice is hereby given that the undersigned well operator is planning entry to conduct a plat survey on the tract of land as follows: State: West Virginia Code § 22-6A-10(a), notice is hereby given that the undersigned well operator is planning entry to conduct a plat survey on the			equirement:	Notice shall be prov	ided at	least SEVEN (7) day	s but no more than	FORTY-FIVE (4	5) days prior to
Delivery method pursuant to West Virginia Code § 22-6A-10a PERSONAL REGISTERED METHOD OF DELIVERY THAT REQUIRES A SERVICE MAIL RECEIPT OR SIGNATURE CONFIRMATION Pursuant to West Virginia Code § 22-6A-10(a), Prior to filing a permit application, the operator shall provide notice of planned entry on to the surface tract to conduct any plat surveys required pursuant to this article. Such notice shall be provided at least seven days but no more than forty-five days prior to such entry to: (1) The surface owner of such tract; (2) to any owner of least seven days but no more than forty-five days prior to such entry to: (1) The surface owner of such tract; (2) to any owner of least seven days but no more than forty-five days prior to such entry to: (1) The surface owner of such tract; (2) to any owner of least seven days but no more than forty-five days prior to such as a statement that copies of the state Erosion and Sediment Control Manual and the statutes and rules related to oil and gas exploration and production may be obtained from the Secretary, which statement shall include contact information, including the address for a web page on the Secretary's web site, to enable the surface owner to obtain copies from the secretary. Notice is hereby provided to: SURFACE OWNER(s)			12/19/2017	Date of Plan	ned E	ntry: 12/26/2017			
□ PERSONAL □ REGISTERED □ METHOD OF DELIVERY THAT REQUIRES A SERVICE MAIL RECEIPT OR SIGNATURE CONFIRMATION Pursuant to West Virginia Code § 22-6A-10(a), Prior to filing a permit application, the operator shall provide notice of planned entry on to the surface tract to conduct any plat surveys required pursuant to this article. Such notice shall be provided at least seven days but no more than forty-five days prior to such entry to: (1) The surface owner of such tract; (2) to any owner of lesses of coal seams beneath such tract that has filed a declaration pursuant to section thirty-six, article six, chapter twenty-two of this code; and (3) any owner of minerals underlying such tract in the county tax records. The notice shall include a statement that copies of the state Erosion and Sediment Control Manual and the statutes and rules related to oil and gas exploration and production and produ				to West Virginia C	ode § 2	2-6A-10a			
Pursuant to West Virginia Code § 22-6A-10(a), Prior to filing a permit application, the operator shall provide notice of planned entry on to the surface tract to conduct any plat surveys required pursuant to this article. Such notice shall be provided at least seven days but no more than forty-five days prior to such entry to: (1) The surface owner of such tract (2) to any owner or lessee of coal seams beneath such tract that has filed a declaration pursuant to section thirty-six, article six, chapter twenty-two of this code; and (3) any owner of minerals underlying such tract in the county tax records. The notice shall include a statement that copies of the state Erosion and Sediment Control Manual and the statutes and rules related to oil and gas exploration and production may be obtained from the Secretary, which statement shall include contact information, including the address for a web page on the Secretary's web site, to enable the surface owner to obtain copies from the secretary. Notice is hereby provided to: Surface Owner(s) Surface Owner(s) Surface Owner(s) Name: Usf. Nation (Pret and Access Read) Address: Oscient (Pret and Access Read) Address: Osc	_		_		111				
Pursuant to West Virginia Code § 22-6A-10(a), Prior to filing a permit application, the operator shall provide notice of planned entry on to the surface tract to conduct any plat surveys required pursuant to this article. Such notice shall be provided at least seven days but no more than forty-five days prior to such entry to: (1) The surface owner of such tract; (2) to any owner or lessee of coal seams beneath such tract that has filed a declaration pursuant to section thirty-six, article six, chapter twenty-not of this code; and (3) any owner of minerals underlying such tract in the county tax records. The notice shall include a statement that copies of the state Erosion and Sediment Control Manual and the statutes and rules related to oil and gas exploration and production may be obtained from the Secretary, which statement shall include contact information, including the address for a web page on the Secretary's web site, to enable the surface owner to obtain copies from the secretary. Notice is hereby provided to: SURFACE OWNER(s) Name: Ula F. Neiten (Pest and Access Read) Address: Denvir CO 90027 Name: Coalt-Colled, 8: even time R. Ceffield Ped and Access Read) Address: On Address: On Hondride Access Read) Address: Name: Pest industries, inc. (Access Read) Address:		PERSON.	AL L	REGISTERED					
on to the surface tract to conduct any plat surveys required pursuant to this article. Such notice shall be provided at least seven days but no more than forty-five days prior to such entry to: (1) The surface owner of such tract; (2) to any owner or lessee of coal seams beneath such tract that has filed a declaration pursuant to section thirty-six, article six, chapter twenty-two of this code; and (3) any owner or lessee of coal seams beneath such tract that has filed a declaration pursuant to section thirty-six, article six, chapter twenty-two of this code; and (3) any owner of minerals underlying such tract in the county tax records. The notice shall be provided at text control Manual and the statutes and rules related to oil and gas exploration and production may be obtained from the Secretary, which statement shall include contact information, including the address for a web page on the Secretary's web site, to enable the surface owner to obtain copies from the secretary. Notice is hereby provided to: SURFACE OWNER(s) Name: Yellar, Nelson (Ped and Accoss Road) Address: Yellar, Nel		SERVICE		MAIL		RECEIPT OR SIGN	ATURE CONFIR	MATION	
SURFACE OWNER(s) Name: Ula F. Nelson (Ped and Accoss Road) Address: P.O. Box 27439 Denver. CO 80227 Name: ant. Ceffield, Sr. and Lann R. Ceffield [Pad and Accoss Road] Address: 970 Allandiale Avanus Address: 970 Allandiale	on to but r bene own and Secr enab	the surface no more that eath such treer of miner Sediment Cretary, which le the surface	e tract to cond in forty-five d act that has fil als underlying Control Manua in statement slace owner to co	duct any plat survey, ays prior to such en- led a declaration pure such tract in the co- al and the statutes an hall include contact obtain copies from the	s requir try to: (suant to unty ta: informa	ed pursuant to this art 1) The surface owner o section thirty-six, ar x records. The notice related to oil and gas ttion, including the ad	icle. Such notice s of such tract; (2) t ticle six, chapter to shall include a sta exploration and pro-	hall be provided at o any owner or less wenty-two of this co stement that copies roduction may be o	least seven days see of coal seams ode; and (3) any of the state Erosion btained from the
Name: Ula F, Nelson (Ped and Access Road) Address: Deriver, CO 80227 Name: Carl L Coffield, St. end Lann R. Coefficit (Ped and Access Road) Address: One PG Place Altern, OH 44036 Name: PFG Industries, Inc., (Access Road) Address: Notice is hereby given: Pursuant to West Virginia Code § 22-6A-10(a), notice is hereby given that the undersigned well operator is planning entry to conduct a plat survey on the tract of land as follows: State: West Virginia Ocunty: Marshall Public Road Access: Wests Hill Road - County Roads 2/2 District: Pranklin Quadrangle: New Mertineville 7.5' Generally used farm name: Nelson, Ula F Copies of the state Erosion and Sediment Control Manual and the statutes and rules related to oil and gas exploration and production may be obtained from the Secretary, at the WV Department of Environmental Protection headquarters, located at 601 57th Street, SE, Charleston, WV 25304 (304-926-0450). Copies of such documents or additional information related to horizontal drilling may be obtained from the Secretary by visiting www.dep.wv.gov/oil-and-gas/pages/default.aspx. Office of Cill and Gas. APR 17 2010	_			0:					
Address: P.O. Box 27439 Denover, CO 80227 Name: Card L. Coffield, Sr. end Lana R. Ceffield [Pad and Access Road) Address: 976 Allendale Avanus Akron, OH 44036 Name: PFG Industries, Inc. (Access Road) Address: One PFG Placa Pittsburgh, PA 15272 *please attach additional forms if necessary Notice is hereby given: Pursuant to West Virginia Code § 22-6A-10(a), notice is hereby given that the undersigned well operator is planning entry to conduct a plat survey on the tract of land as follows: State: West Virginia Code § 22-6A-10(a), notice is hereby given that the undersigned well operator is planning entry to conduct a plat survey on the tract of land as follows: State: West Virginia Public Road Access: Nesson and Sediment Control Manual and the statutes and rules related to oil and gas exploration and production may be obtained from the Secretary, at the WV Department of Environmental Protection headquarters, located at 601 57th Street, SE, Charleston, WV 25304 (304-926-0450). Copies of such documents or additional information related to horizontal drilling may be obtained from the Secretary by visiting www.dep.wv.gov/oil-and-gas/pages/default.aspx. **Please attached list **Address:** **Approx. Latitude & Long								SSEE	
Name: PPG Industries, Inc. (Access Road) Address: One PPG Place Pillsburgh, PA 15272 Notice is hereby given: Pursuant to West Virginia Code § 22-6A-10(a), notice is hereby given that the undersigned well operator is planning entry to conduct a plat survey on the tract of land as follows: State: Went Virginia Code § 22-6A-10(a), notice is hereby given that the undersigned well operator is planning entry to conduct a plat survey on the tract of land as follows: State: Went Virginia Public Road Access: Watershed: HUC-10: French Croek - Ohio River District: Franklin Watershed: HUC-10: French Croek - Ohio River Ouadrangle: New Martineville 7.5' Copies of the state Erosion and Sediment Control Manual and the statutes and rules related to oil and gas exploration and production may be obtained from the Secretary, at the WV Department of Environmental Protection headquarters, located at 601 \$7^{th} Street, SE, Charleston, WV 25304 (304-926-0450). Copies of such documents or additional information related to horizontal drilling may be obtained from the Secretary by visiting www.dep.wv.gov/oil-and-gas/pages/default.aspx. District is hereby given by: Well Operator: Tug Hill Operating, LLC Address: 380 Southpeinte Boulevard, Plaza II, Suite 260 APR 17 2010				ss Road)		And the second s	attached list		_
Name: Carl L. Coffield, Sr. end Lann R. Ceffield (Pad and Access Road) Address: 970 Allondale Avenue Akron, OH 44036 Name: PPG Industries, Inc. (Access Road) Address: One PPG Place Pittsburgh, PA 15272 Notice is hereby given: Pursuant to West Virginia Code § 22-6A-10(a), notice is hereby given that the undersigned well operator is planning entry to conduct a plat survey on the tract of land as follows: State: West Virginia Approx. Latitude & Longitude: 39-7874506; 480-8064532 County: Morshall Public Road Access: Wells Hill Road - County Route 272 District: Franklin Watershed: Huc.10: Franklin Pad Marineville 7.5' Generally used farm name: Netson, Ula F Copies of the state Erosion and Sediment Control Manual and the statutes and rules related to oil and gas exploration and production may be obtained from the Secretary, at the WV Department of Environmental Protection headquarters, located at 601 57 th Street, SE, Charleston, WV 25304 (304-926-0450). Copies of such documents or additional information related to horizontal drilling may be obtained from the Secretary by visiting www.dep.wv.gov/oil-and-gas/pages/default.aspx. Public Road Access: Wells oil And gas exploration and production may be obtained from the Secretary by visiting www.dep.wv.gov/oil-and-gas/pages/default.aspx. Office of Oil and Gas APR 17 2010	Add				_	Address:			_
Address: 970 Allendale Avenue Akron, OH 44036 Name: "See attached list Name: "See attached list Address: Address: Address: Address: Address: Address: One PPG Place Piltsburgh, PA 15272 *please attach additional forms if necessary Notice is hereby given: Pursuant to West Virginia Code § 22-6A-10(a), notice is hereby given that the undersigned well operator is planning entry to conduct a plat survey on the tract of land as follows: State: West Virginia Approx. Latitude & Longitude: State: West Virginia Public Road Access: Wells Hill Road - County Route 2/2 District: Franklin Watershed: HUC-10: French Creek - Ohio River Quadrangle: New Marinsville 7.5' Generally used farm name: Nelson, Ula F Copies of the state Erosion and Sediment Control Manual and the statutes and rules related to oil and gas exploration and production may be obtained from the Secretary, at the WV Department of Environmental Protection headquarters, located at 601 57th Street, SE, Charleston, WV 25304 (304-926-0450). Copies of such documents or additional information related to horizontal drilling may be obtained from the Secretary by visiting www.dep.wv.gov/oil-and-gas/pages/default.aspx. Office of Oil and Gas APR 17 2010	1.4					_			_
Name: PPG Industries, Inc. (Access Road) Address:				Coffield (Pad and Access Road)	■ MNE	DAL OWNER(a)		
Name: PFG Industries, Inc. (Access Road) Address: One PFG Place Pittsburgh, PA 15272 *please attach additional forms if necessary Notice is hereby given: Pursuant to West Virginia Code § 22-6A-10(a), notice is hereby given that the undersigned well operator is planning entry to conduct a plat survey on the tract of land as follows: State: West Virginia Approx. Latitude & Longitude: 39.7374506; 40.8964532 County: Morshall Public Road Access: Wells Hill Road - County Route 2/2 District: Franklin Watershed: HUC-10: French Creek - Ohio River Quadrangle: New Mertineville 7.5' Generally used farm name: Nelson, Ula F Copies of the state Erosion and Sediment Control Manual and the statutes and rules related to oil and gas exploration and production may be obtained from the Secretary, at the WV Department of Environmental Protection headquarters, located at 601 57th Street, SE, Charleston, WV 25304 (304-926-0450). Copies of such documents or additional information related to horizontal drilling may be obtained from the Secretary by visiting www.dep.wv.gov/oil-and-gas/pages/default.aspx. Notice is hereby given by: Well Operator: Tug Hill Operating, LLC Address: 380 Southpointe Boulevard, Plaza II, Suite 200 APR 17 2010	Add				_				
Address: One PPG Place Pittsburgh, PA 15272 **please attach additional forms if necessary Notice is hereby given: Pursuant to West Virginia Code § 22-6A-10(a), notice is hereby given that the undersigned well operator is planning entry to conduct a plat survey on the tract of land as follows: State: West Virginia Approx. Latitude & Longitude: 39.7374506; -80.8064532 County: Morshall Public Road Access: Wells Hill Road - County Route 2/2 District: Franklin Watershed: HUC-10: French Creek - Ohio River Quadrangle: New Mertinsville 7.5' Generally used farm name: Nelson, Ula F Copies of the state Erosion and Sediment Control Manual and the statutes and rules related to oil and gas exploration and production may be obtained from the Secretary, at the WV Department of Environmental Protection headquarters, located at 601 57th Street, SE, Charleston, WV 25304 (304-926-0450). Copies of such documents or additional information related to horizontal drilling may be obtained from the Secretary by visiting www.dep.wv.gov/oil-and-gas/pages/default.aspx. Notice is hereby given by: Well Operator: Tug Hill Operating, LLC Address: 380 Southpointe Boulevard, Plaza II, Suite 200 APR 17 2010				D4\	-	3300 40	attached list		-
Notice is hereby given: Pursuant to West Virginia Code § 22-6A-10(a), notice is hereby given that the undersigned well operator is planning entry to conduct a plat survey on the tract of land as follows: State: West Virginia Approx. Latitude & Longitude: 39.7374506;-80.8064532 County: Morshall Public Road Access: Wells Hill Road - County Route 2/2 District: Franklin Watershed: HUC-10: Frank Creek - Ohio River Quadrangle: New Mertinsville 7.5' Generally used farm name: Nelson, Uln F. Copies of the state Erosion and Sediment Control Manual and the statutes and rules related to oil and gas exploration and production may be obtained from the Secretary, at the WV Department of Environmental Protection headquarters, located at 601 57th Street, SE, Charleston, WV 25304 (304-926-0450). Copies of such documents or additional information related to horizontal drilling may be obtained from the Secretary by visiting www.dep.wv.gov/oil-and-gas/pages/default.aspx. Notice is hereby given by: Well Operator: Tug Hill Operating, LLC Address: 380 Southpointe Boulevard, Plaza II, Suite 200 APR 17 2010				K080)	-	Address:			-
Notice is hereby given: Pursuant to West Virginia Code § 22-6A-10(a), notice is hereby given that the undersigned well operator is planning entry to conduct a plat survey on the tract of land as follows: State: West Virginia Approx. Latitude & Longitude: 39.7374506; -80.8064532 County: Marshall Public Road Access: Wells Hill Road - County Route 2/2 District: Franklin Watershed: HUC-10: Frank Creek - Ohio River Quadrangle: New Martinsville 7.5' Generally used farm name: Nelson, Ula F. Copies of the state Erosion and Sediment Control Manual and the statutes and rules related to oil and gas exploration and production may be obtained from the Secretary, at the WV Department of Environmental Protection headquarters, located at 601 57 th Street, SE, Charleston, WV 25304 (304-926-0450). Copies of such documents or additional information related to horizontal drilling may be obtained from the Secretary by visiting www.dep.wv.gov/oil-and-gas/pages/default.aspx. Office of Oil and Gas Well Operator: Tug Hill Operating, LLC Address: 380 Southpointe Boulevard, Plaza II, Suite 200 APR 17 2010	Add		THE PARTY OF THE P		-	¥ 1-1-1-11-11	- 1.12d - 0.01 female 20 a.s.	O SLOVEY	_
Pursuant to West Virginia Code § 22-6A-10(a), notice is hereby given that the undersigned well operator is planning entry to conduct a plat survey on the tract of land as follows: State: West Virginia Approx. Latitude & Longitude: 39.7374506; -80.8064532 County: Morshall Public Road Access: Wells Hill Road - County Route 2/2 District: Franklin Watershed: HUC-10: Franch Creek - Ohio River Quadrangle: New Martinsville 7.5' Generally used farm name: Nelson, Ula F. Copies of the state Erosion and Sediment Control Manual and the statutes and rules related to oil and gas exploration and production may be obtained from the Secretary, at the WV Department of Environmental Protection headquarters, located at 601 57th Street, SE, Charleston, WV 25304 (304-926-0450). Copies of such documents or additional information related to horizontal drilling may be obtained from the Secretary by visiting www.dep.wv.gov/oil-and-gas/pages/default.aspx. Notice is hereby given by: Well Operator: Tug Hill Operating, LLC Address: 380 Southpointe Boulevard, Plaza II, Suite 200 APR 17 2010		Pilisbi	irgn, PA 15272		-	*please attach	additional forms if ne	cessary	
Quadrangle: New Martinsville 7.5' Generally used farm name: Nelson, Ula F Copies of the state Erosion and Sediment Control Manual and the statutes and rules related to oil and gas exploration and production may be obtained from the Secretary, at the WV Department of Environmental Protection headquarters, located at 601 57th Street, SE, Charleston, WV 25304 (304-926-0450). Copies of such documents or additional information related to horizontal drilling may be obtained from the Secretary by visiting www.dep.wv.gov/oil-and-gas/pages/default.aspx . Notice is hereby given by: Well Operator: Tug Hill Operating, LLC Address: 380 Southpointe Boulevard, Plaza II, Suite 200 APR 17 2010	Purs a pla State	suant to We at survey or e:	est Virginia Co n the tract of l West Virginia		notice is	Approx. Latite	ide & Longitude:	39.7374506; -80.806453	2
Copies of the state Erosion and Sediment Control Manual and the statutes and rules related to oil and gas exploration and production may be obtained from the Secretary, at the WV Department of Environmental Protection headquarters, located at 601 57th Street, SE, Charleston, WV 25304 (304-926-0450). Copies of such documents or additional information related to horizontal drilling may be obtained from the Secretary by visiting www.dep.wv.gov/oil-and-gas/pages/default.aspx . Notice is hereby given by: Well Operator: Tug Hill Operating, LLC Address: 380 Southpointe Boulevard, Plaza II, Suite 200	Dist	rict:	Franklin			THE DAY OF SHE SHADE		HUC-10: French Creek	Ohio River
may be obtained from the Secretary, at the WV Department of Environmental Protection headquarters, located at 601 57th Street, SE, Charleston, WV 25304 (304-926-0450). Copies of such documents or additional information related to horizontal drilling may be obtained from the Secretary by visiting www.dep.wv.gov/oil-and-gas/pages/default.aspx . Notice is hereby given by: Well Operator: Tug Hill Operating, LLC Address: 380 Southpointe Boulevard, Plaza II, Suite 200 APR 17 2010	Qua	drangle:	New Martinsville 7.	5'		Generally used	d farm name:	Nelson, Ula F.	
Well Operator: Tug Hill Operating, LLC Address: 380 Southpointe Boulevard, Plaza II, Suite 200 APR 17 2019	may Cha obta	be obtaine rleston, W nined from	ed from the Se V 25304 (304 the Secretary	cretary, at the WV I 4-926-0450). Copies by visiting <u>www.de</u>	Departn s of suc	nent of Environmenta h documents or additi	l Protection headq onal information r	uarters, located at 6	01 57 th Street, SE, drilling may be
Telephone: 724-749-8388 Canonsburg, PA 15317 WV Department of Environmental Entry						Address:	380 Southpointe Boulev	ard, Plaza II, Suite 200	APR 17 2010
Email: amiller@tug-hillop.com Facsimile: 724-338-2030 Environmental of	Tele	ephone:	724-749-8388				Canonsburg, PA 15317		4018
	Ema	ail:	amiller@tug-hille	op.com		Facsimile:	724-338-2030	E	nvironmental pent of

Oil and Gas Privacy Notice:

The Office of Oil and Gas processes your personal information, such as name, address and telephone number, as part of our regulatory duties. Your personal information may be disclosed to other State agencies or third parties in the normal course of business or as needed to comply with statutory or regulatory requirements, including Freedom of Information Act requests. Our office will appropriately secure your personal information. If you have any questions about our use or your personal information, please contact DEP's Chief Privacy Officer at depprivacyofficer@wv.gov.

WW-6A3 Attachment

Weller 3HM

Mineral Owner (s) Well Pad

Ula F. Nelson P.O. Box 27439 Denver, CO 80227

Betty Knowles 1230 Elm Street Mountain Home, ID 83647

William L. Litman 15 Linden Avenue Wheeling, WV 26003

Vicki Lynn Wood 1204 Center Street Moundsville, WV 26041

Coal Owner or Lessee(s) Well Pad

Appalachian Power Company P.O. Box 16428 Columbus, OH 43216-6428

Ula F. Nelson P.O. Box 27439 Denver, CO 80227

Betty Knowles 1230 Elm Street Mountain Home, ID 83647

William L. Litman 15 Linden Avenue Wheeling, WV 26003

Vicki Lynn Wood 1204 Center Street Moundsville, WV 26041 Aaron D. Litman 67 Olive Street Moundsville, WV 26041

Reva June Icard 379 7th Street Moundsville, WV 26041

Klova Ann Morris 1681 Rivermont Road Columbus, OH 43223

Professional Land Resources, LLC P.O. Box 965 Dellslow, WV 26531

Aaron D. Litman 67 Olive Street Moundsville, WV 26041

Reva June Icard 379 7th Street Moundsville, WV 26041

Klova Ann Morris 1581 Wyandotte Road Columbus, OH 43212

Professional Land Resources, LLC P.O. Box 965 Dellslow, WV 26531

Office of Oil and Gas

APR 1 7 2018

WV Department of Environmental Protection

WW-6A5 (1/12)

47 05 (02036 Operator Well No. Weller 3HM

STATE OF WEST VIRGINIA DEPARTMENT OF ENVIRONMENTAL PROTECTION, OFFICE OF OIL AND GAS NOTICE OF PLANNED OPERATION

Date of Notic	e: 04/10/2018 Date Per	mit Application Filed: 04/1	3/2018	
Delivery met	hod pursuant to West Virginia C	ode § 22-6A-16(c)		
■ CERTII	FIED MAIL	☐ HAND		
KETUR	RN RECEIPT REQUESTED	DELIVERY		
return receipt the planned of required to be drilling of a lidamages to the (d) The notice of notice.	requested or hand delivery, give the operation. The notice required by a provided by subsection (b), section norizontal well; and (3) A propose a surface affected by oil and gas or as required by this section shall be subset of the surface affected by oil and gas or as required by this section shall be subset of the surface affected by oil and gas or as required by this section shall be subset of the surface	ne surface owner whose land this subsection shall include the number of this article to a surface and surface use and compens perations to the extent the date given to the surface owner a	will be used for de: (1) A copy ace owner whos ation agreemen mages are com	cation, an operator shall, by certified mail or the drilling of a horizontal well notice of of this code section; (2) The information see land will be used in conjunction with the at containing an offer of compensation for pensable under article six-b of this chapter, sted in the records of the sheriff at the time
(at the addres Name: Ula F. No	s listed in the records of the sheriff		Carl L. Coffield, Sr. an	ad Jana R. Coffield
Name, ng r. m			970 Allendale Ave	
	Vale Avenue Unit # 3703			ild o
Address: 7101 Denver, CO 8022 Notice is her Pursuant to W	eby given: /est Virginia Code § 22-6A-16(c), 1	Akron, Of	4 44036 ne undersigned	well operator has developed a planned
Address: 7101 Denver, CO 8022 Notice is her Pursuant to W operation on State:	eby given: /est Virginia Code § 22-6A-16(c), 1 the surface owner's land for the pu West Virginia	Akron, Of	ne undersigned of levell on the transcription. Easting:	well operator has developed a planned act of land as follows: 516,599.84
Address: 7101 Denver, CO 8022 Notice is her Pursuant to W operation on State: County:	eby given: /est Virginia Code § 22-6A-16(c), the surface owner's land for the pu West Virginia Marshall	Akron, Ol notice is hereby given that the rpose of drilling a horizonta UTM NAD 8	ne undersigned of well on the transcriptions: Basting: Northing:	well operator has developed a planned act of land as follows: 516,599.84 4,398,619.99
Address: 7101 Denver, CO 8022 Notice is her Pursuant to W operation on State: County: District:	eby given: /est Virginia Code § 22-6A-16(c), i the surface owner's land for the pu West Virginia Marshall Franklin	Akron, Ole notice is hereby given that the rpose of drilling a horizonta UTM NAD 8 Public Road	ne undersigned of well on the transcription in the	well operator has developed a planned act of land as follows: 516,599.84
Address: 7101 Denver, CO 8022 Notice is her Pursuant to W	eby given: /est Virginia Code § 22-6A-16(c), the surface owner's land for the pu West Virginia Marshall	Akron, Ol notice is hereby given that the rpose of drilling a horizonta UTM NAD 8	ne undersigned of well on the transcription in the	well operator has developed a planned act of land as follows: 516,599.84 4,398,619.99 Route 2/2
Address: 7101 Denver, CO 8022 Notice is her. Pursuant to Woperation on State: County: District: Quadrangle: Watershed: This Notice S Pursuant to W to be provide horizontal we surface affect information r	eby given: /est Virginia Code § 22-6A-16(c), 1 the surface owner's land for the pu West Virginia Marshall Franklin New Martinsville 7.5' Fish Creek (Chio River) Shall Include: /est Virginia Code § 22-6A-16(c), 2d by W. Va. Code § 22-6A-10(b) Ilt; and (3) A proposed surface use 22-6d by oil and gas operations to the clated to horizontal drilling may be located at 601 57th Street, SE,	Akron, Olemotice is hereby given that the rpose of drilling a horizonta UTM NAD 8 Public Road A Generally use this notice shall include: (1) to a surface owner whose and compensation agreement extent the damages are contained from the Secret	the undersigned of well on the transport of the second of this is a land will be undersigned ary, at the WV	well operator has developed a planned act of land as follows: 516,599.84 4,398,619.99 Route 2/2
Address: 7101 Denver, CO 8022 Notice is her Pursuant to Woperation on State: County: District: Quadrangle: Watershed: This Notice S Pursuant to W to be provide horizontal we surface affect information r headquarters, gas/pages/def	eby given: //est Virginia Code § 22-6A-16(c), the surface owner's land for the pu // West Virginia Marshall Franklin New Martinsville 7.5' Fish Creek (Ohio River) Shall Include: //est Virginia Code § 22-6A-16(c), ed by W. Va. Code § 22-6A-10(b) Il; and (3) A proposed surface use led by oil and gas operations to the lelated to horizontal drilling may be located at 601 57th Street, SE, fault.aspx.	Akron, Olemotice is hereby given that the rpose of drilling a horizonta UTM NAD 8 Public Road A Generally use this notice shall include: (1) to a surface owner whose and compensation agreement extent the damages are contained from the Secret	the undersigned of level on the transport of the level on the transport of the level of the leve	well operator has developed a planned act of land as follows: 516,599.84 4,398,619.99 Route 2/2 Ula F. Nelson code section; (2) The information required used in conjunction with the drilling of an offer of compensation for damages to the der article six-b of this chapter. Additional Department of Environmental Protection or by visiting www.dep.wv.gov/oil-and-
Address: 7101 Denver, CO 8022 Notice is her. Pursuant to Woperation on State: County: District: Quadrangle: Watershed: This Notice S Pursuant to Wood be provide thorizontal we surface affect information releadquarters,	eby given: //est Virginia Code § 22-6A-16(c), the surface owner's land for the pu // West Virginia Marshall Franklin New Martinsville 7.5' Fish Creek (Ohio River) Shall Include: //est Virginia Code § 22-6A-16(c), ed by W. Va. Code § 22-6A-10(b) Il; and (3) A proposed surface use led by oil and gas operations to the lelated to horizontal drilling may be located at 601 57th Street, SE, fault.aspx.	Akron, Of the control	the undersigned of level on the transport of the level on the transport of the level of the leve	well operator has developed a planned act of land as follows: 516,599.84 4,398,619.99 Route 2/2 Ula F. Nelson code section; (2) The information required used in conjunction with the drilling of an offer of compensation for damages to the der article six-b of this chapter. Additional Department of Environmental Protection or by visiting www.dep.wv.gov/oil-and-bulevard, Plaza II, Suite 300

The Office of Oil and Gas processes your personal information, such as name, address and telephone number, as part of our regulatory duties. Your personal information may be disclosed to other State agencies or third parties in the normal course of business or as needed to comply with statutory or regulatory requirements, including Freedom of Information Act requests. Our office will appropriately secure your personal information. If you have any questions about our use or your personal information, please contact DEP's Chief Privacy Officer at depprivacyofficer@wv.gov.

APR 1 7 2018

WW Department of Environmental Protection



WEST VIRGINIA DEPARTMENT OF TRANSPORTATION

Division of Highways

1900 Kanawha Boulevard East • Building Five • Room 110 Charleston, West Virginia 25305-0430 • (304) 558-3505

Jim Justice Governor

Thomas J. Smith, P. E. Secretary of Transportation/ Commissioner of Highways

December 7, 2017

James A. Martin, Chief Office of Oil and Gas Department of Environmental Protection 601 57th Street, SE Charleston, WV 25304

Subject: DOH Permits for the Lily Well Pad, Marshall County

Weller 3HM Well Site

Dear Mr. Martin,

This well site will be accessed from Permit #06-2012-0131 transferred to Tug Hill Operating for access to the State Road for a well site located off of Marshall County Route 2/2 SLS.

The operator has signed a DISTRICT WIDE OIL AND GAS ROAD MAINTENANCE BONDING AGREEMENT and provided the required Bond. This operator is currently in compliance with the DOH OIL AND GAS POLICY dated January 3, 2012.

Very Truly Yours,

Gary K. Clayton, P.E.

Day K. Clayton

Regional Maintenance Engineer Central Office O&G Coordinator

Jonathan White Cc: Tug Hill Operating

CH, OM, D-6 File

APR 1 7 2018

WV Department of Environmental Protection

06/15/2018



PLANNED ADDITIVES TO BE USED IN FRACTURING OR STIMULATION

Well No. Weller 3HM

PRODUCT NAME: CHEMICAL DESCRIPTION: PRODUCT USE: HAZARDOUS COMPONENT:

GBW-20C Hemicellulase Breaker Breaker - Water None

ALPHA 1427 Biocide Glutaraldehyde – CAS#000111-30-8

Quatemary ammonium chloride

CAS# 007173-51-5

Alky dimethyl benzyl ammonium Chloride (C12-16) – CAS#068424-85-1

Ethanol – CAS# 000064-17-5 Water – CAS# 007732-18-5

FRAC SAND Silica Sand (various Mesh Proppant Crystalline silica (quartz)

sizes) CAS# 14808-60-7

S-8C, Sand Silica Sand (100 mesh) Sand Silica – CAS# 14808-60-7

GW-3LDF Gellant - Water Petroleum Distillate Blend – Proprietary,

(Not Associated with Diesel Fuel) Guar gum – CAS# 009000-30-0

FRW-18 Friction Reducer Hydrotreated light distillate

CAS# 064742-47-8

Scaletrol Scale Inhibitor Ethylene glycol – CAS# 000107-21-1

Diethylene glycol – CAS# 000111-46-6





3/19/2018

Site Design, Lily

Erosion and S Tug I Mar

Longitue

Latitude

Fran

Haynes Run -

Exhibit A: Final De



Φ

Φ



J9774044794 -80.00025363 39.7404794 -80.00025363 39.73735629 -80.00059607

From the intersection of OH R1 7 and WV R1 2 near New Martianville, WV, Tarvel North on WV R1 2 for 6.1 int. Turn Eight onto Co R1 27 (Neills Hill Rd). Follow Co R1 27 for 2.3 mit. The site entrance will be on the Right (Ent') side of the read.

Georechical Engineer
America Georech, Inc.
Kanti Peril
104-340-4777 Off Zachary Sagge-rifeld 104-442-0220 Off Served Kelly Survey and Engineer

greater than 2,500 SF used for poultry or delay-

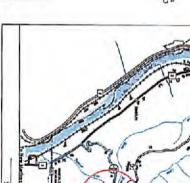
opographic information shown berein to based on Jahr ography by Blue Mountain Aerial Mapping, Burton,

d Delineations as provided by All duted December 5, 2017

110 Others on Encroschment Petral (Ports AMA-109) attment of Transportation, Division of Highways, manencement of any construction activities

WVDEP Website files show that there are ive and/or abandoned gas wells within the AOI







φ

Tog Hill Operating Project Contacts

Good Radie - V.F. Production 117-632-5200 Oct. constian White - Regulatory Analyst 724-485-2000 Off. 304-685-7676 Cell THE WASSESSEED OF STATE OF STA

MISS UTILITY OF WEST VIRGINIA
1-800-245-4848
PORT VIRGINIA SIGNATURE STORY CONTINUE STORY CONTIN

IT'S THE LAW



The WV Mines Website was consulted. Previous (Current) mine activities are not within the ADI.

