

west virginia department of environmental protection

Office of Oil and Gas 601 57<sup>th</sup> Street, S.E. Charleston, WV 25304 (304) 926-0450 fax: (304) 926-0452

Austin Caperton, Cabinet Secretary www.dep.wv.gov

Thursday, June 14, 2018 WELL WORK PERMIT Horizontal 6A / New Drill

#### TUG HILL OPERATING, LLC 380 SOUTHPOINTE BOULEVARD, PLAZA II SUITE 200 CANNONSBURG, PA 15317

# Re: Permit approval for WELLER 5HM 47-051-02037-00-00

This well work permit is evidence of permission granted to perform the specified well work at the location described on the attached pages and located on the attached plat, subject to the provisions of Chapter 22 of the West Virginia Code of 1931, as amended, and all rules and regulations promulgated thereunder, and to any additional specific conditions and provisions outlined in the pages attached hereto. Notification shall be given by the operator to the Oil and Gas Inspector at least 24 hours prior to the construction of roads, locations, and/or pits for any permitted work. In addition, the well operator shall notify the same inspector 24 hours before any actual well work is commenced and prior to running and cementing casing. Spills or emergency discharges must be promptly reported by the operator to 1-800-642-3074 and to the Oil and Gas Inspector.

Please be advised that form WR-35, Well Operators Report of Well Work is to be submitted to this office within 90 days of completion of permitted well work, as should form WR-34 Discharge Monitoring Report within 30 days of discharge of pits, if applicable. Failure to abide by all statutory and regulatory provisions governing all duties and operations hereunder may result in suspension or revocation of this permit and, in addition, may result in civil and/or criminal penalties being imposed upon the operators.

Per 35 CSR 4-5.2.g this permit will expire in two (2) years from the issue date unless permitted well work is commenced. If there are any questions, please feel free to contact me at (304) 926-0450.

James A. Martin Chief

Operator's Well Number:<br/>Farm Name:WELLER 5HM<br/>ULA F. NELSONU.S. WELL NUMBER:<br/>Horizontal 6A47-051-02037-00-00Date Issued:6/14/2018

Promoting a healthy environment.

API Number: 4705102037

# **PERMIT CONDITIONS**

West Virginia Code § 22-6A-8(d) allows the Office of Oil and Gas to place specific conditions upon this permit. Permit conditions have the same effect as law. <u>Failure to adhere to the specified permit</u> conditions may result in enforcement action.

## **CONDITIONS**

- 1. This proposed activity may require permit coverage from the United States Army Corps of Engineers (USACE). Through this permit, you are hereby being advised to consult with USACE regarding this proposed activity.
- 2. If the operator encounters an unanticipated void, or an anticipated void at an unanticipated depth, the operator shall notify the inspector within 24 hours. Modifications to the casing program may be necessary to comply with W. Va. Code § 22-6A-5a (12), which requires drilling to a minimum depth of thirty feet below the bottom of the void, and installing a minimum of twenty (20) feet of casing. Under no circumstance should the operator drill more than one hundred (100) feet below the bottom of the void or install less than twenty (20) feet of casing below the bottom of the void.
- 3. When compacting fills, each lift before compaction shall not be more than 12 inches in height, and the moisture content of the fill material shall be within limits as determined by the Standard Proctor Density test of the actual soils used in specific engineered fill, ASTM D698, Standard Test Method for Laboratory Compaction Characteristics of Soil Using Standard Effort, to achieve 95 % compaction of the optimum density. Each lift shall be tested for compaction, with a minimum of two tests per lift per acre of fill. All test results shall be maintained on site and available for review.
- 4. Operator shall install signage per § 22-6A-8g (6) (B) at all source water locations included in their approved water management plan within 24 hours of water management plan activation.
- 5. Oil and gas water supply wells will be registered with the Office of Oil and Gas and all such wells will be constructed and plugged in accordance with the standards of the Bureau for Public Health set forth in its Legislative rule entitled *Water Well Regulations*, 64 C.S.R. 19. Operator is to contact the Bureau of Public Health regarding permit requirements. In lieu of plugging, the operator may transfer the well to the surface owner upon agreement of the parties. All drinking water wells within fifteen hundred feet of the water supply well shall be flow tested by the operator upon request of the drinking well owner prior to operating the water supply well.
- 6. Pursuant to the requirements pertaining to the sampling of domestic water supply wells/springs the operator shall, no later than thirty (30) days after receipt of analytical data provide a written copy to the Chief and any of the users who may have requested such analyses.
- 7. 24 hours prior to the initiation of the completion process the operator shall notify the Chief or his designee.
- 8. During the completion process the operator shall monitor annular pressures and report any anomaly noticed to the chief or his designee immediately.
- 9. If any explosion or other accident causing loss of life or serious personal injury occurs in or about a well or well work on a well, the well operator or its contractor shall give notice, stating the particulars of the explosion or accident, to the oil and gas inspector and the Chief, within 24 hours of said accident.
- 10. During the casing and cementing process, in the event cement does not return to the surface, the oil and gas inspector shall be notified within 24 hours.

API Number: <u>47 051 02037</u>

# **PERMIT CONDITIONS**

11. The operator shall provide to the Office of Oil and Gas the dates of each of the following within 30 days of their occurrence: completion of construction of the well pad, commencement of drilling, cessation of drilling, completion of any other permitted well work, and completion of the well. Such notice shall be provided by sending an email to DEPOOGNotify@wv.gov.

API NO. 47-051 -	02037
OPERATOR WELL	NO. Weller 5HM

Well Pad Name: Lily

### STATE OF WEST VIRGINIA DEPARTMENT OF ENVIRONMENTAL PROTECTION, OFFICE OF OIL AND GAS WELL WORK PERMIT APPLICATION

1) Well Operator:	Tug Hill Ope	erating, LLC	494510851	Marshall	Franklin	New Martinsville 7
· ·			Operator ID	County	District	Quadrangle
2) Operator's Well	Number: We	eller 5HM	Well P	ad Name: Lily		
3) Farm Name/Sur	face Owner:	Ula F. Nelson	Public Ro	bad Access: Ro	oute 2/2	
4) Elevation, curre	nt ground:	1273' E	Elevation, propose	d post-construc	tion: <u>1273'</u>	
5) Well Type (a) Of	) Gas <u>×</u> :her	Oil _	Un	derground Stora	age	
(b	)If Gas Sha	llow <u>x</u>	Deep			
6) Existing Pad: Y		izontal <u>×</u>	,		JN 6/1	13/18
7) Proposed Targe Marcellus is the ta	· · ·		•			pressure of 3800 psi.
8) Proposed Total	Vertical Deptl	n: 6622'				
9) Formation at To		<b>•</b> •	ga			
10) Proposed Tota	l Measured De	epth: 13,463'	· · · · · · · · · · · · · · · · · · ·	10 × 0 × 0		
11) Proposed Hori	zontal Leg Le	ngth: <u>5,970'</u>				
12) Approximate I	Fresh Water St	rata Depths:	70', 871'			
<ul><li>13) Method to Det</li><li>14) Approximate S</li></ul>		· _ •	Use shallow offset wells to determine de	epest freshwater. Or determine usir	ig predrä tests, testing while	drilling or petrophysical evaluation of resistivity
15) Approximate (	Coal Seam Dep	pths: Sewickle	y Coal - 778' and	Pittsburgh Co	al - 866'	
16) Approximate I						
17) Does Proposed directly overlying				N	o <u>×</u>	
(a) If Yes, provid	le Mine Info:	Name:				
- <del>-</del>		Depth:				
		Seam:				
		Owner:				

Page 1 of 3

API NO. 47-051 \_ 02037

OPERATOR WELL NO. Weller 5HM Well Pad Name: Lity

WW-6B (04/15)

18)

# CASING AND TUBING PROGRAM

TYPE	<u>Size</u> (in)	<u>New</u> or <u>Used</u>	Grade	<u>Weight per ft.</u> (lb/ft)	FOOTAGE: For Drilling (ft)	INTERVALS: Left in Well (ft)	<u>CEMENT:</u> <u>Fill-up</u> (Cu. Ft.)/CTS
Conductor	30"	NEW	BW	BW	120'	120'	216ft^3(CTS)
Fresh Water	13 3/8"	NEW	J55	54.5#	971'	971'	966ft^3(CTS)
Coal	13 3/8"	NEW	J55	54.5#	971'	971'	966ft^3(CTS)
Intermediate	9 5/8"	NEW	J55	36#	2632'	2632'	872ft^3(CTS)
Production	5 1/2"	NEW	P110	20#	13,463'	13,463'	3454ft^3(CTS)
Tubing	2 3/8"	NEW	N80	4.7#	7,411'		
Liners							
L	•	<u> </u>				JN 6/13/	18

ТҮРЕ	<u>Size (in)</u>	<u>Wellbore</u> Diameter (in)	<u>Wall</u> <u>Thickness</u> <u>(in)</u>	<u>Burst Pressure</u> (psi)	<u>Anticipated</u> <u>Max. Internal</u> <u>Pressure (psi)</u>	<u>Cement</u> <u>Type</u>	<u>Cement</u> <u>Yield</u> (cu. ft./k)
Conductor	30"	36"	1.0	2,333	1,866	CLASS A	1.2
Fresh Water	13 3/8"	17.5"	.33	2,740	2,192	SEE#24	1.2
Coal	13 3/8"	17.5"	.33	2,740	2,192	SEE #24	1.2
Intermediate	9 5/8"	12 1/4"	.352	3,520	2,816	SEE #24	1.19
Production	5 1/2"	8 7/8_8 3/4	.361	12,640	10,112	SEE #24	1.17/1.19
Tubing	2 3/8"		.19	11,200	8,960		
Liners							

## PACKERS

Kind:	N/A		
Sizes:	N/A		
Depths Set:	N/A		

Page 2 of 3

WW-6B (10/14)

API NO. 47-051 - 02037

OPERATOR WELL NO. Weller 5HM

Well Pad Name: Lily JN 6/13/18

### 19) Describe proposed well work, including the drilling and plugging back of any pilot hole:

Drill through the Marcellus tagging less than 100' from the top of the Onondata to get depths and log data. Plug back to proposed kick off point. Drill the horizontal section to planned and proposed TD. Run casing and cement to surface. Run Bond Log from app. 60 deg to surface. Make clean out run and stimulate.

20) Describe fracturing/stimulating methods in detail, including anticipated max pressure and max rate:

Well to be completed with approximately 14,925,000 lb. proppant and 230,751 barrels of water. Max rate = 80bpm; max psi = 9,000#.

21) Total Area to be disturbed, including roads, stockpile area, pits, etc., (acres): 11.08 acres

22) Area to be disturbed for well pad only, less access road (acres): 4.96 acres

23) Describe centralizer placement for each casing string:

Will run 3 centralizers on surface casing at equal distance. Intermediate will have 1 centralizer every other joint. Production casing will have one centralizer every other joint in lateral, one centralizer every joint through curve, one centralizer every other joint to surface.

24) Describe all cement additives associated with each cement type:

\*See attachment

25) Proposed borehole conditioning procedures:

Will circulate a minimum of 3 hours at TD, short trip to curve, circulate bottoms up, check for flow, POOH.

\*Note: Attach additional sheets as needed.

#### WW-6B Attachment to #24

## Conductor, Coal and Fresh Water Casing Cement:

Premium NE-1 + 2% CaCl

-Premium NE-1 – Class A Portland API Spec -CaCl – Calcium Chloride

# Intermediate Casing:

Premium NE-1 + 2% bwoc CaC1<sub>2</sub> + 46.5% Fresh Water -Premium NE-1 – Class A Portland API spec -CaCl<sub>2</sub> – Calcium Chloride -Cello Flake – Fluid Loss Preventer

## Kick Off Plug:

Class H Cement + 1% CD-32 + .7% Sodium Metasilicate + .1% R-3 + .75 gal/100sk FP-13L + 38% Fresh Water

-Class H – Increased Compressive Strength Cement

-Sodium Metasilicate - Free Water Control; Early Strength Additive

-R-3 – Cement Retarder

-FP-13L – Anti-Foaming Agent

 $-CaCl_2 - Calcium Chloride$ 

-Cello Flake – Fluid Loss Preventer

## **Production Casing Cement:**

<u>Lead</u>: 50:50 (Poz:Premium NE-1) + .2% R-3 + .2% MPA-170 + .75 gal/100sk FP-13L <u>Tail</u>: Premium NE-1 + .1% bwoc ASA-301 + 60lb/sk ASCA-1 + .35% bwoc BA-10A + .25% bwoc MPA-170, 44 lb sack + .5% bwoc R-3 + .75 gals/100sk FP-13L

-Poz – Fly Ash -Premium NE-1 – Class A Portland API spec -R-3 – Cement Retarder -MPA-170 – Gelling Agent -FP-13L – Anti-Foaming Agent -ASA-301 – Free Water Control Agent -BA-10A – Bonding Agent -ASCA-1 – Solubility Additive

> RECEIVED Office of Oil and Gas

APR 17 2018

WV Department of Environmental Protection

# 47 05 102037

47 05 102037



## Tug Hill Operating, LLC Casing and Cement Program

#### Weller-5HM

		Ca	sing		
	String	Grade	Bit Size	Depth (Measured)	Cement Fill Up
Conductor	30"	BW	36"	100'	CTS
Surface	13 3/8"	J55	17 1/2"	971'	CTS
Intermediate	9 5/8"	J55	12 1/4"	2,632'	CTS
Production	5 1/2"	CYHP110	8 7/8 x 8 3/4	13,463'	CTS

# Cement

Conductor:	Premium NE-1 + 2% bwoc CaC12 + 46.5% Fresh Water - Conductor Cement mixed at 15.6 ppg, Y=1.2
Surface:	Premium NE-1 + 2% bwoc CaC12 + 46.5% Fresh Water - Surface Cement mixed at 15.6 ppg, Y=1.2
Intermediate:	Premium NE-1 + 1% bwoc CaC12 + 46.5% Fresh Water – Intermediate Cement mixed at 15.6 ppg, Y=1.19
Kick Off Plug:	Class H Cement + 1% CD-32 + .7% Sodium Metasilicate + .1% R-3 + .75 gal/100sk FP-13L - KOP Plug
Production:	50:50 Poz: Premium NE-1 + .1% bwoc ASA-301 + 60lb/sk ASCA-1 + .35% bwoc BA-10A + .25% bwoc MPA- 170, 44 lb sack + .5% bwoc R-3 + .75 gals/100sk FP-13L – Production Cement mixed at 15.2ppg, Y = 1.19

RECEIVED Office of Oil and Gas

APR 17 2018

WV Department of Environmental Protection

4705102037



April 10, 2018

Mr. James Martin, Chief – Office of Oil and Gas WV Department of Environmental Protection 601 57<sup>th</sup> Street SE Charleston, WV 25304-2345

RE: Lily Well Pad

Mr. Martin:

As a result of conversations with the DEP earlier this month, we are submitting this letter upon your request to explain the existing wetlands on Tug Hill's Lily pad.

Gastar Exploration constructed the Lily Pad in 2012. Tug Hill obtained the pad in 2016 with the acquisition of Gastar's Appalachia assets. When the pad was obtained, the Lily pad had existing wetlands as a direct result of oil and gas operations.

In February of 2018, Tug Hill began submitting permit applications to add more wells to the existing Lily pad. No pad expansion has been proposed or constructed with the submittal of the new permit applications. The proposed wells for the Lily Pad are as follows:

Well Name	API#	
Weller 1HM	(contained in this submission)	
Weller 2HM	(contained in this submission)	
Weller 3HM	(contained in this submission)	
Weller 4HM	47-051-02020	
Weller 5HM	(contained in this submission)	
Weller 6HM	(contained in this submission)	
Weller 7HM	(contained in this submission)	

These are all the wells that are planned at this time. If we decide to add more wells in the future, this letter will be updated to reflect those changes. If you have any questions, please let me know.

Thank you for your consideration.

Sincerely,

onathan White

Jonathan White Regulatory Analyst

Office of Oil and Gas APR 1 7 2018

WV Department of Environmental Protection 06/15/2018

#### Area of Review

#### Sources of information to Support 35CSR8 - 5.11: 9.3 et seq.

Description of process to identify potential pathways for well communication during hydraulic fracturing activities.

Data Sources Reviewed:

1. IHS Well Data service: Public nationwide data service that pulls directly from State agency Oil and Gas databases

- 2. Farm Maps
- 3. Topo Maps: Recent and older (contact WVGES)
- 4. Check with DPS

Contacted Devin Ducoeur 724-705-0444, <u>dducoeur@dpslandservices.com</u> DPS GIS (12/19/2016) to have him make maps of the wellbores with his information. DPS utilizes WVGES maps for their mapping seems it as the best publicly available. See attached map he provided.

#### Request maps for:

- 1. Wellbore with IHS All Wells Layer
- 2. Map with Farm lines overlain and any well spots identified on Farm Maps
- 3. More recent (1970s vintage) topos and older topos

Discussion with Phil Dinterman WVGES GIS Department (7/15/2016)

- WVGES has plotted every well spot they have access to and are aware of with that contains a coordinate. 30000, 70000, and 90000 series wells are available via the WVGES online map. Some locations aren't great due to vintage and manipulation of maps through time
- 30000 series any well drilled prior to 1929 APIs were not assigned to original wells
- 70000 series Well spots pulled from old Farm line maps that the WVGES has access to
- 90000 series Any sources that the WVGES has access that shows a well spot but has no additional supporting information. DEP does not have 90000 series on their maps.
- There can be duplication between wells in the 3 series
- Phil indicated that other Operators are providing a screenshot of the WVGES map with their planned well and using that for permits

Office of Oil and Gas APD 17 2018 Page 1 of 51 7 2018 WV Department of Environmental Protection

# 47 051 02037

#### Permit well - Weller-5HM

Wells within 500' Buffer

Note: Well spots depicted on Area of Review map (page 3) are derived from State held coordinates. The spots may differ from those depicted on the Well Plat because the Plat locations represent actual field surveyed locations. Please refer to the Plat for surveyed well spots

		-	1			
API Number	Operator Name	Total Depth	Perforated Fms	Producing zones not perforated	Is this well "known or reasonably expected to penetrate a depth that could be within the range of Fracture propagation"? 1000' is max limit I would assign to wells that might be within in range of fracture propagation	Comments
4705101551	Tug Hill Operating	6508' TVD 12497' MD	Marcellus	Unknown	Yes, existing Marcellus producer. Proper casing and cement should prevent migration of fluids from new wellbore to existing wellbore	Producing Marcellus horizontal well. A field survey was conducted to locate this well and it was found producing at the location shown on the well plat.
4705101552	Tug Hill Operating	6508' TVD 12544' MD	Marcellus	Unknown	Yes, existing Marcellus producer. Proper casing and cement should prevent migration of fluids from new wellbore to existing wellbore	Producing Marcellus horizontal well. A field survey was conducted to locate this well and it was found producing at the location shown or the well plat.
4705101553	Tug Hill Operating	6503' TVD 12434' MD	Marcellus	Unknown	Yes, existing Marcellus producer. Proper casing and cement should prevent migration of fluids from new wellbore to existing wellbore	Producing Marcellus horizontal well. A field survey was conducted to locate this well and it was found producing at the location shown or the well plat.
4705101554	Tug Hill Operating	6512' TVD 12142' MD	Marcellus	Unknown	Yes, existing Marcellus producer. Proper casing and cement should prevent migration of fluids from new wellbore to existing wellbore	Producing Marcellus horizontal well. A field survey was conducted to locate this well and it was found producing at the location shown or the well plat.
4705100213	Elored Linigen	2894' TVD	Hampshire Group	Unknown	No, the well is not deep enough to be within the expected fracture propagation from a Marcellus stimulation. The well is plugged	Well was plugged on 7/20/1950. A field survey was conducted to locate this well and no evidence of this well was found.
4710371600	Manufacturers Light & Heat	3500' TVD	Unknown	Unknown	Uknown but unlikely. Well is likley an old shallow oil or gas well, or a coal test bore.	State records are incomplete. A field survey was conducted to locate this well and no evidence of this well was found.

"Pipeline"	Select County (051) Marshall Enter Remit # 01551 Get Data Reset	Select datatypes: (Check All)     Cleck All)     Classing     Comprision Compution    Statigneshy    San     DaysSiconJulate     Copy    Days		
W. Geological & Economic 1 Location Information ARI COURTY PER ATOMICS Meshall 155 Betteen Hole Location Info ARI EP FLAG ATOMICS I A Process	View Map San't Law Destriant Goldo 75 d t Explain Hey Managuta II doministra Urine Urine Low Do La	2140-15 LAT_DO LON_DO UMME UMM Rev.Mageeville 2017/222 -00.000226 514621 -2965	unty = 61 Permit = 01651	Report Theor. Pholog. January 12, 2019 12 2
Completion Information	Ad Dright Las Congressed Ulg-South	NER WELL, MUM COUNT LEADE LEASE MUM TH LAPSON WITH COUNT WITH COUNT OLEPICST FM DELFEST FMT NIELAL CLA Count Mansaul In Mansaul In Divisioned 2001		ATOR_AT_COMPLETION PROF UD PROF TRAT FM THM_F31_94 Post Marries 25 DO Marries 25 DI NO NEW FIG C. BET C. AT O, BET Q. AT NO., BET NOL., 1. 2015 2015 2015 2015 2015 2015 2015 2015

Page 2 of 5

# 47 051 02037

"Pipeline"	Select County (051) Marshall Enter Penell # 01552 Oet Data Renet	+ Loodim	* Production * Physical * Bransprophy * Barryce	Table Department Contro Local Interior and Parties Local Interior and Parties Information Contract Information Contract Parties Contract Parties Contract Parties		
Wy Geological & Economic	Sarvey		Well: County -			Report Time Friday, January 12, 2015 12:30
API EP FLAG 4705101552 1 As Propos	Vew Map Her TAK DETRICT QUAD_75 O 2 Perfer New Missewills II Iormation UTAK UTAN LON CO LAY HE STENDO 2 4141777 -39620501 397	00 8749				
API CMP_DT_SA 4705101552_12/17/2012_D	UFFIX STATUS SURFACE_OW	NER WELL_NUM CO_NUM	LINSE LEASE NOW	MINERAL_OW	OPERATOR AT COMPLETION I IN OHINE Exploration USA Inc	CON MACHINE ST
Completion information API CMP_DT SI 4705101542 12117(2012	AUD OT ELEV DATUM FIELD	DEEPEST FM DEE	PEST PMT INITIAL CLASS PINAL	CLASS TYPE AND CMP A	THE TVO TWO NEW FTA 4 M	F G AFT D BEF O AFT HOL BEF HOL AF
-	Select Courty (051) Marshall					
"Pipeline"	Enter Permit # 01553	Lecation	Production * Perioding * Stratigraphy * Sample	Telefa Descriptions Factor Contracting Section Manual Number Section Contract Information Description WY/2025 Mate FluctuationsPlane New		
W/ Geological & Economic				61 Permit = 01553		Report Tone Friday January 12, 2018 12:54
	View Man Real TAS_NETRICT GUAD_75 6 17 Feeting Theshorteside 7		LON DD UTHE UTHN -00 000349 516500 1 4368035.2			
Bottom Hole Location in API EP FLAG 4704101442 1 As Proper	Mormation UTME UTMM LON DO LA set 1112111 1 4201040 2 -50 821V05 35	1, 60 (7)7519				
			LEASE LEASE NIN	MINERAL OW	N OPERATOR AT COMPLETION	PROP VO PROP TROT PM TEM EST PR
Completion Information	PUD OF BLEV DATUM FIELD	DEEPEST, FM DE	EPEST_PMF DRITAL CLASS _ FINA	LCLASS TYPE NO CMP.	WIND THE THE NEW FIG OF	EF GLAFT OLDEF OLAFT NGLUBEF NOLLF
4705101553 12/17/2012 8 Common: 12/17/2012	Additional Lease Numbers:125620	Gener Martelus Sh. Mar 33-001	telus on Development Well Deve		eed 6603 12461 12461 1	100 2275 100 129
WVGES "Pipeline"	Select County (DS1) Marshall Driter Reset & D1554 Get Data Reset	<ul> <li>Select delatypes:</li> <li>Location</li> <li>Owner/Completion</li> <li>ReytShow/Water</li> </ul>	<ul> <li>Production * Plugging</li> <li>Stratigraphy * Sample</li> </ul>	Table Descertions Course Core Internations Particle Core Internations Unser Index Context Internation Context Internation Context Internation Context Internation Context Internation		
W/ Georges & Economie	Survey		Well: County -	61 Permit = 01654		Report Time Priday January 12 2018 12
Location Information	View Map RMT TAX DISTRICT QUAD_M St Frachen Her Matchede	DUAD 15 LAT DO	LON DD UTINE UTINN -DD ROADS - S - S - S - S - S - S - S - S - S -			
	nformation: OTME UTMN LON OD L Mag. 111210.5 4705204.4 -09.520077 3					
				10000		HOP VO PROP_TRGT_PM THM_EST_PR 6700 Mattebus Sh
API CMP.01 5 4705101554 12/17/2012	PUD OT ELEV DATUM FIELD	Garrer Magenia Se Ma	EPEST FMT INITIAL CLASS FIN	AL CLASS TYPE Rid Con-	MIND TVO THO NEW FIG G	BET GATT O BET DATT NOL BET NOL
"Pipeline	GES Select County (051 Enter Permit # 002 Get Data Re		Select datatypes: Check Context of Context	Production Plugging Stratigraphy & Sample	Teble Descriptions County Code Transfelions Parmit-Numberions Series Useco Notos Centes Information Disclaring WVGES Main Pipeline-Plust New	
WV Geological & Es	conomic Survey		We	II: County = 51 Perm	lt = 00213	Report T
Location Informa API COUN	tion: View Map. TY PERMIT TAX_DISTRICT C will 213 Franklin h	UAD_76 QUAD	15 LAT DD LON	DD UTME UTMN		
	om Hole Location data for th					
Owner Informatio	DT SUFFIX STATUS SU	RFACE OWNER WE	LE NUM CO NUM LEASE	LEASE NUM MINERAL	WN OPERATOR AT COMP	LETION PROP_VD PROP_TRGT_
4705100213 7/11/1	950 Original Loc Completed Uk	McHenry	1 Ule Mch	tenry	Lingen Elared	
Completion Information	DT SPUD_DT ELEV DATUM 950 \$/16/1950 1242 Ground L	FIELD DEER	PEST_FM_DEEPEST_FMT_I	NITIAL_CLASS FINAL_C Dutpost (Extension) Test Unsucce	LASS TYPE RIG CMP	MTHO TVO TMO NEW_FTG G
There is no Pay of	data for this well					
A DECK OF THE OWNER OF	luction Gas data for this well luction Oil data for this well		may brun reported NG	Lunder Oil		
	luction NGL data for this we					
There is no Prod	luction Water data for this w	ell				
Stratigraphy Info API SUFFI	rmation: IX FM	FM_OUALITY DE	PTH TOP DEPTH QUALITY	THICKNESS THICKNESS OU	ALITY ELEV DATUM	
4705100213 Origin 4705100213 Origin 4705100213 Origin	IX FM Ial Loc Pittsburgh coal Ial Loc unidentified coal Ial Loc Int Cow RoMoundsvie Ial Loc Homewol Sa/2n Coar Run Ial Loc Konsenti	Well Record Well Record	750 Reasonable 036 Reasonable 1335 Reasonable 1420 Reasonable	2 Ressonable 2 Ressonable 49 Ressonable 40 Ressonable	1242 Ground Level 1242 Ground Level 1242 Ground Level	
4705100213 Origin	al Loc Maxton	Well Record Well Record Well Record	1530 Reasonable 1685 Reasonable 1873 Reasonable	114 Reasonable 50 Reasonable 87 Reasonable	1242 Ground Level 1242 Ground Level 1242 Ground Level 1242 Ground Level	
4705100213 Origin 4705100213 Origin 4705100213 Origin	al Loc Big Lime al Loc Greenbrier Group al Loc Keener	Well Record	1873 Reasonable 1960 Reasonable	122 Reasonable 12 Reasonable 238 Reasonable	1242 Ground Level 1242 Ground Level	
	al Loc Big Injun (PriceSed) line (E-Log) data for this we	Well Record	1972 Reasonable	A30 Hersonaue	1242 Ground Level	
Plugging Informa	OT DEPTH PBT					
4705100213 7/20/1	1950 D					
There is no Sam	ple data for this well					
WNGER		Select Gewypes:		Table Descriptions Counts Code Translations Facts Alankering Esties		
"Pipeline"	GetData Reset	Cacatan Cowner/Completion	Eteratoristy Eterate	United States Contact Information Encounter WW222 Main		
WV Georges 1 Income	c Suiver			Well: County = 103	Permit = 71680	
	View Mars	UAD IS LATED L				
		en Varieraulle 16 Trifd25	10 75-1566 517466 6 4366237.2			
There is no collion Ho	de Lecation data for this woll					

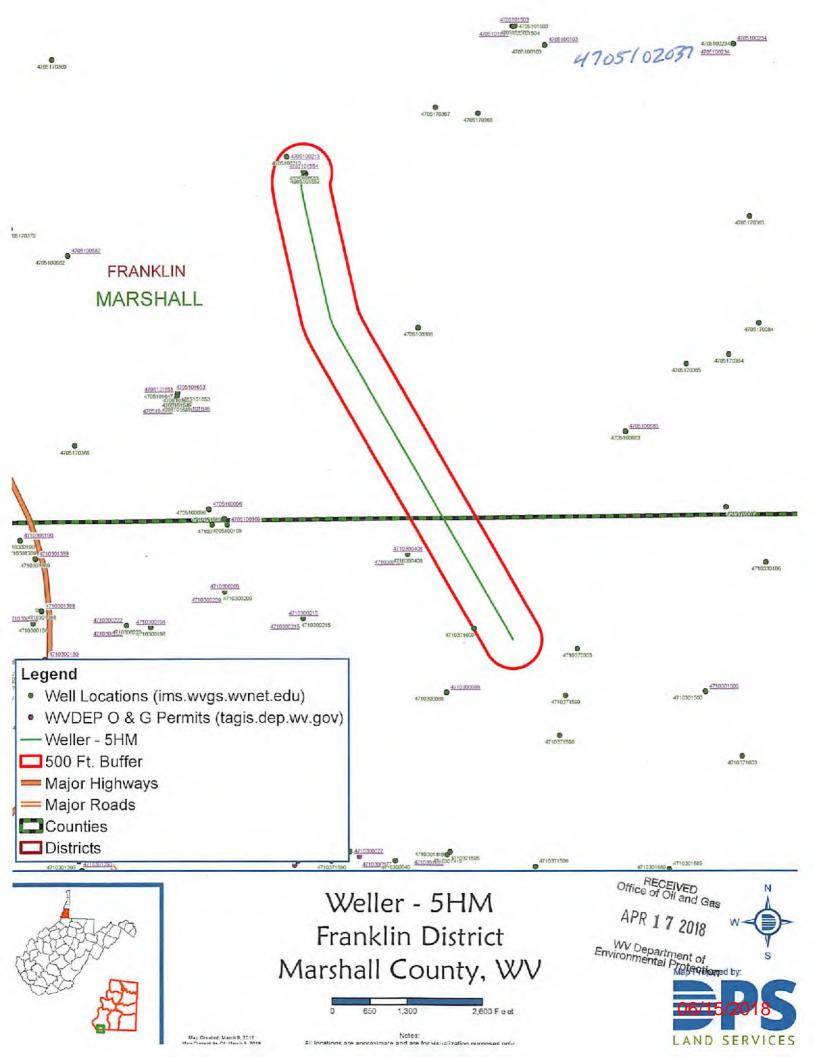
APR 17 2018

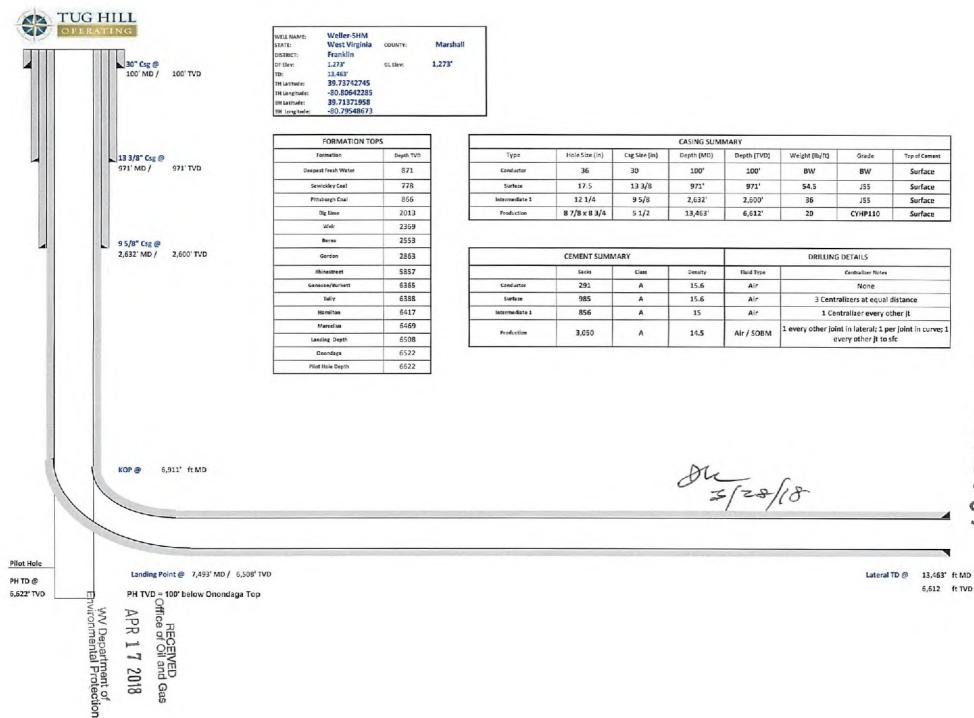
# 47051 02037

Completion Information: API CMP_DT SPV0_DT 4710371680 444 444	TELEV DATUM FIELD DEEPEST FM DEEPEST FMT	ITTAL_CLASS FINAL_CLASS TYPE addesified inclassified and aveilab	RIG CARP_NTHD TVD 1840 In unknown unknown	NEW, ITG G, BET G, AFT O, BET O	AFT NGL BEF NGL AFT P.B	TILBET PLATT TLATT DIU	P.M. BR.P.AHT G.MSROJ
There is no Pay data for this :	well						
here is no Production Gas d	lata for this well						
here is no Production Oil de	ta for this well ** some operators may have report	ted NGL under Oil					
here is no Production NGL of	data for this well ** some operators may have rep	orted NGL under Oil					
here is no Production Water	r class for this well						
here is no Stratigraphy data	for this well						
here is no Wireline (E-Log) o	data for this well						
here is no Plugging data for	this well						
There is no Sample data for t	his well						

Page 4 of 5

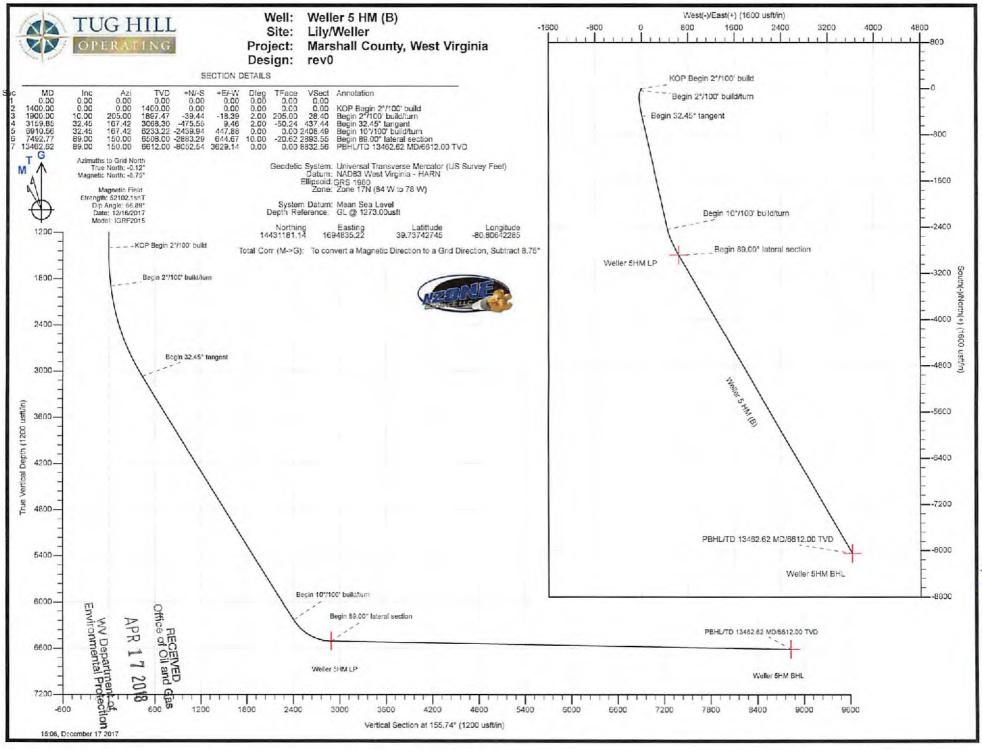
RECEIVED Office of Cil and Gas APR 1 7 2018 Environmenter 8





05,02037

-



051 0203



47 051 02037

Company: Project: Site: Vell: Vellbore: Design:	DB_Jul2216dt Tug Hill Opera Marshall Coun Lily/Weller Weller 5 HM (E Original Hole rev0	iting LLC hty, West Virgin	nia	TVD Refer MD Refer North Ref	ence:		Well Weller 5 HN GL @ 1273.00us GL @ 1273.00us Grid Minimum Curvati	ift ift	
Project	Marshall County	y, West Virgin	ia						
Geo Datum:	Universal Transv NAD83 West Virg Zone 17N (84 W	ginia - HARN	r (US Survey Feet)	System Da	itum:	Me	ean Sea Level		
Site	Lily/Weller								
Site Position: From: Position Uncertainty:	Lat/Long	0.00 usft	Northing: Easting: Slot Radius:		1,189.55 usft 1,826.67 usft 13-3/16 "	Latitude: Longitude: Grid Converg	ence:		39.73745061 -80.80645320 0.12 *
Well	Weller 5 HM (B)	,							
Well Position Position Uncertainty	+N/-S +E/-W	0.00 usft 0.00 usft 0.00 usft	Easting:	vation:	14,431,181.1 1,694,835.2	2 usft Lor	tude: gitude: und Level:		39.73742745 -80.80642285 1,273.00 usft
Wellbore	Original Hole								
Magnetics	Model Nam	ne F2015	Sample Date 12/16/2017	Declina (°)		Dip A (*	A second s	(	Strength (nT) 102.10074437
		2013	12/16/2017		-0,02		00.09	52,	102.10074437
Design Audit Notes:	rev0								
Version:			Phase:	PLAN	т	e On Depth:		0.00	
Vertical Section:		(u	rom (TVD) Isft) .00	+N/-S (usft) 0.00	+ (1	E/-W usft) 0.00		ction °) 5.74	
	gram	Date 12/17	/2017	1				-	
Plan Survey Tool Pro Depth From (usft)	Depth To (usft) S	urvey (Wellbo	ore)	Tool Name		Remarks			
Depth From	(usft) S	<b>Survey (Wellbo</b> ev0 (Original H		Tool Name MWD MWD - Stand	lard	Remarks			
Depth From (usft) 1 0.00	(usft) S			MWD	lard	Remarks			
Depth From (usft) 1 0.00	(usft) S 13,462.62 re nation Azimut	evū (Original H	dole) cal th +N/-S	MWD	Dogleg Rate (°∕100usft)	Remarks Build Rate (*/100usft)	Turn Rate (°/100usft)	TFO (")	Target
Depth From (usft) 1 0.00 Plan Sections Measured Depth Inclin (usft) (*	(usft) S 13,462.62 re nation Azimut *) (*) 0.00	ev0 (Original H Vertic th Dep (usf 0.00	Hole) al th +N/-S t) (usft) 0.00 0.0	MWD MWD - Stand +E/-W (usft) 00 0.00	Dogleg Rate (°/100usft) 0.00	Build Rate (*/100usft) 0.00	Rate (°/100usft) 0.00	(°) 0.00	
Depth From (usft) 1 0.00 Plan Sections Measured Depth Inclin (usft) (* 0.00 1.400.00	(usft) S 13,462.62 re nation Azimut *) (*) 0.00 0.00	ev0 (Original H Vertic th Dep (usf 0.00 0.00 1,44	Hole) al +N/-S th +N/-S t) (usft) 0.00 0.0 00.00 0.0	MWD MWD - Stand +E/-W (usft) 00 0.00 00 0.00	Dogleg Rate (*/100usft) 0.00 0.00	Build Rate (*/100usft) 0.00 0.00	Rate (*/100usft) 0.00 0.00	(°) 0.00 0.00	RECEIVED Office of Oil and
Depth From (usft) 1 0.00 Plan Sections Measured Depth (usft) Inclin (* 0.00 1.400,00 1.900.00	(usft) S 13,462.62 re nation Azimut e) (°) 0.00 0.00 10.00 20	ev0 (Original H Vertic th Depi (usf 0.00 0.00 1,44 )5.00 1,83	tole) al +N/-S th +N/-S t) (usft) 0.00 0.0 00.00 0.0 97.47 -39.4	MWD MWD - Stand +E/-W (usft) 00 0.00 00 0.00 14 -18.39	Dogleg Rate (*/100usft) 0.00 0.00 2.00	Build Rate (*/100usft) 0.00 0.00 2.00	Rate (°/100usft) 0.00 0.00 0.00	(°) 0.00 0.00 205.00	RECEIVED Office of Oil and
Depth From (usft) 1 0.00 Plan Sections Measured Depth Inclin (usft) (* 0.00 1.400.00	(usft) S 13,462.62 re nation Azimut e) (°) 0.00 0.00 10.00 20 32.45 16	ev0 (Original H Vertic th Depi (usf 0.00 0.00 1,44 05.00 1,83 07,42 3,00	Hole) al +N/-S th +N/-S t) (usft) 0.00 0.0 00.00 0.0	MWD MWD - Stand +E/-W (usft) 00 0.00 00 0.00 14 -18.39 55 9.46	Dogleg Rate (*/100usft) 0.00 0.00	Build Rate (*/100usft) 0.00 0.00 2.00 1.78	Rate (*/100usft) 0.00 0.00	(") 0.00 0.00 205.00 -50.24	



Database:	DB_Jul2216dt_v14	Local Co-ordinate Reference:	Well Weller 5 HM (8)
Company:	Tug Hill Operating LLC	TVD Reference:	GL @ 1273.00usft
Project:	Marshall County, West Virginia	MD Reference:	GL @ 1273.00usft
Site:	Lily/Weller	North Reference:	Grid
Well:	Weller 5 HM (B)	Survey Calculation Method:	Minimum Curvature
Wellbore:	Original Hole		
Design:	rev0		

#### Planned Survey

Measured Depth (usft)	Inclination (°)	Azimuth (°)	Vertical Depth (usft)	+N/-S (usft)	+E/-W (usft)	Map Northing (usft)	Map Easting (usft)	Latitude	Longitude
0.00	0.00	0.00	0.00	0.00	0.00	14,431,181.14	1,694,835.22	39,73742745	-80.80642285
100.00	0.00	0.00	100.00	0.00	0.00	14,431,181.14	1,694,835.22	39.73742745	-80.80642285
200.00	0.00	0.00	200.00	0.00	0.00	14,431,181.14	1,694,835,22	39.73742745	-80.80642285
300.00	0.00	0.00	300.00	0.00	0.00	14,431,181,14	1,694,835.22	39,73742745	-80.80642285
400.00	0.00	0.00	400.00	0.00	0.00	14,431,181.14	1,694,835.22	39.73742745	-80.80642285
500.00	0.00	0.00	500.00	0.00	0.00	14,431,181.14	1,694,835.22	39,73742745	-80.80642285
600.00	0.00	0.00	600.00	0.00	0.00	14,431,181.14	1,694,835.22	39.73742745	-80.80642285
700.00	0.00	0.00	700.00	0.00	0.00	14,431,181,14	1,694,835.22	39.73742745	-80.80642285
800.00	0.00	0.00	800.00	0.00	0.00	14,431,181.14	1,694,835.22	39.73742745	-80.80642285
900.009	0.00	0.00	900.00	0.00	0.00	14,431,181.14	1,694,835.22	39.73742745	-80.80642285
1,000.00	0.00	0.00	1,000.00	0.00	0.00	14,431,181.14	1,694,835.22	39.73742745	-80.80642285
1,100.00	0.00	0.00	1,100.00	0.00	0.00	14,431,181.14	1,694,835.22	39.73742745	-80.80642285
1,200.00	0.00	0.00	1,200.00	0.00	0.00	14,431,181.14	1,694,835.22	39,73742745	-80.80642285
1,300.00	0.00	0.00	1,300.00	0.00	0.00	14,431,181.14	1,694,835.22	39.73742745	-80.80642285
1,400.00	0.00	0.00	1,400.00	0.00	0.00	14,431,181.14	1,694,835,22	39,73742745	-80.80642285
	jin 2°/100' bui		diseres.				thes desires		
1,500.00	2.00	205.00	1,499.98	-1.58	-0.74	14,431,179.58	1,694,834,48	39.73742311	-80.80642549
1,600.00	4.00	205.00	1,599.84	-6.32	-2.95	14,431,174.82	1,694,832.27	39.73741010	-80.80643339
1,700.00	6.00	205.00	1,699.45	-14.22	-6.63	14,431,166.92	1,694,828.59	39.73738843	-80.80644655
1,800.00	8.00	205.00	1,798.70	-25.27	-11.78	14,431,155.87	1,694,823.44	39.73735813	-80.80646496
1,900.00	10.00	205.00	1,897.47	-39.44	-18.39	14,431,141.70	1,694,816.82	39,73731923	-80.80648858
			1,037.47	-33.44	-10.55	14,451,141.70	1,034,010,02	00,70701020	-00.00040000
	/100' build/tur		1 005 70	50.71			4 884 848 84	20 20202422	-80.80651214
2,000.00	11.38	197.19	1,995.73	-56.74	-24.98	14,431,124.40	1,694,810.24	39.73727177	-80.80653035
2,100.00	12.93	191.13	2,093.49	-77.15	-30.05	14,431,103.99	1,694,805.16	39.73721576	
2,200.00	14.58	186.38	2,190.63	-100.63	-33.61	14,431,080.51	1,694,801.61	39.73715129	-80.80654319 -80.80655064
2,300.00	16.31	182.60	2,287.01	-127.16	-35.65	14,431,053.98	1,694,799.57	39.73707843	
2,400.00	18.09	179,54	2,382.54	-156,72	-36,16	14,431,024,42	1,694,799.06	39.73699727	-80,80655269
2,500.00	19.92	177.02	2,477.09	-189.26	-35.15	14,430,991.88	1,694,800.07	39.73690790	-80.80654934
2,600.00	21.77	174.90	2,570.54	-224.74	-32,62	14,430,956,40	1,694,802.60	39,73681044	-80.80654060
2,700.00	23,65	173.11	2,662.79	-263.12	-28.56	14,430,918.02	1,694,806.66	39.73670501	-80,80652648
2,800.00	25.54	171.56	2,753,71	-304.36	-22.99	14,430,876,78	1,694,812.22	39,73659173	-80.80650698
2,900.00	27.45	170.22	2,843.21	-348.40	-15.92	14,430,832,74	1,694,819.30	39.73647074	-80.80648214
3,000.00	29.37	169.04	2,931.16	-395,19	-7.34	14,430,785.95	1,694,827.88	39,73634219	-80.80645199
3,100.00	31.30	167.99	3,017,47	-444.67	2.73	14,430,736.47	1,694,837.95	39.73620624	-80.80641656
3,159.85	32.45	167.42	3,068.30	-475.55	9.46	14,430,705.59	1,694,844.68	39.73612140	-80.80639285
The second s	.45° tangent								
3,200.00	32.45	167.42	3,102.18	-496.58	14.15	14,430,684.56	1,694,849.37	39,73606362	-80.80637632
3,300.00	32.45	167.42	3,186.56	-548,95	25.84	14,430,632,19	1,694,861.06	39.73591971	-80.80633514
3,400.00	32.45	167.42	3,270.94	-601.32	37.53	14,430,579.82	1,694,872.75	39.73577581	-80.80629397
3,500.00	32.45	167.42	3,355.32	-653.70	49.22	14,430,527.44	1,694,884.44	39.73563191	-80.80625279
3,600.00	32.45	167.42	3,439.70	-706.07	60.91	14,430,475.07	1,694,896.13	39.73548800	-80.80621162
3,700.00	32.45	167.42	3,524.09	-758.45	72.60	14,430,422.69	1,694,907.82	39.73534410	-80.80617044
3,800.00	32.45	167.42	3,608.47	-810.82	84.29	14,430,370.32	1,694,919.51	39.73520020	-80.80612927
3,900.00	32.45	167.42	3,692.85	-863.19	95.98	14,430,317.95	1,694,931.19	39.73505629	-80.80608809
4,000.00	32.45	167,42	3,777.23	-915.57	107.66	14,430,265.57	1,694,942.88	39.73491239	-80.80604692
4,100.00	32.45	167.42	3,861.61	-967.94	119.35	14,430,213.20	1,694,954.57	39.73476848	-80.80600574
4,200.00	32.45	167.42	3,946.00	-1,020.31	131.04	14,430,160.83	1,694,966.26	39.73462458	-80.80596457
4,300.00	32.45	167.42	4,030.38	-1,072.69	142.73	14,430,108.45	1,694,977.95	39.73448068	-80.80592339
4,400.00	32.45	167.42	4,114.76	-1,125.06	154.42	14,430,056.08	1,694,989,64	39.73433677	-80.80588222
4,500.00	32.45	167.42	4,199.14	-1,177.44	166.11	14,430,003.70	1,695,001.33	39.73419287	-80.80584104
4,600.00	32.45	167.42	4,283.53	-1,229.81	177.80	14,429,951.33	1,695,013.02	39,73404896	-80.80579987
4,700.00	32.45	167.42	4,367.91	-1,282.18	189.49	14,429,898.96	1,695,024.71	39,73390506	-80.80575870
4,800.00	32.45	167.42	4,452.29	-1,334.56	201.18	14,429,846.58	1,695,036,39	39.73376116	-80.80571752
4,900.00	32.45	167.42	4,536.67	-1,386.93	212.87	14,429,794.21	1,695,048.08 Off	RECESVE181725	-80.80567635

12/17/2017 3:08:15PM

APR 1 7 2018 COMPASS 5000. 14 Build 85

06/15/2018

47 051 02037



Database: Company: Project:	DB_Jul2216dt_v14 Tug Hill Operating LLC Marshall County, West Virginia Lilv/Weller	Local Co-ordinate Reference: TVD Reference: MD Reference:	Well Weller 5 HM (B) GL @ 1273.00usft GL @ 1273.00usft Grid
Site: Well: Wellbore:	Weller 5 HM (B) Original Hole	North Reference: Survey Calculation Method:	Minimum Curvature
Design:	rev0		

## Planned Survey

Measured Depth (usft)	Inclination (°)	Azimuth	Vertical Depth (usft)	+N/-S (usft)	+E/-W (usft)	Map Northing (usft)	Map Easting (usft)	Latitude	Longitude
6-16				-1,439,30	224.55	14,429,741.83	1,695,059.77	39,73347335	-80.80563518
5,000.00	32.45	167.42	4,621.05		236.24		1,695,071.46	39.73332945	-80,80559400
5,100.00	32.45	167.42	4,705.44	-1,491.68		14,429,689.46		39.73318554	-80,80555283
5,200.00	32.45	167.42	4,789.82	-1,544.05	247.93	14,429,637.09	1,695,083.15	39.73304164	-80.80551166
5,300.00	32.45	167.42	4,874.20	-1,596.43	259.62	14,429,584.71	1,695,094.84	39.73289773	-80.80547048
5,400.00	32.45	167.42	4,958.58	-1,648.80	271.31	14,429,532.34	1,695,106.53	39.73275383	-80.80542931
5,500.00	32.45	167.42	5,042.97 5,127.35	-1,701.17	283.00	14,429,479.97	1,695,118.22	39.73260993	-80.80538814
5,600.00	32.45	167.42	and the second second	-1,753.55	294.69 306.38	14,429,427.59	1,695,129.91	39.73246602	-80.80534697
5,700.00	32.45	167.42	5,211.73	-1,805.92	318.07	14,429,375.22	1,695,141.60	39.73232212	-80.80530579
5,800.00	32.45	167.42	5,296.11	-1,858.30		14,429,322.84	1,695,153.28	39.73217821	-80.80526462
5,900.00	32.45	167.42	5,380.49	-1,910.67	329.75	14,429,270.47	1,695,164.97	39.73203431	-80.80522345
6,000.00	32.45	167.42	5,464.88	-1,963.04	341.44	14,429,218.10	1,695,176.66	39.73189040	-80.80518228
6,100.00	32.45	167.42	5,549.26	-2,015.42	353.13	14,429,165.72	1,695,188.35		-80.80514111
6,200.00	32.45	167.42	5,633.64	-2,067.79	364.82	14,429,113.35	1,695,200.04	39.73174650	-80.80509994
6,300.00	32.45	167.42	5,718.02	-2,120.16	376.51	14,429,060.98	1,695,211.73	39.73160260	
6,400.00	32.45	167.42	5,802.41	-2,172.54	388.20	14,429,008.60	1,695,223.42	39.73145869	-80.80505877
6,500.00	32.45	167.42	5,886.79	-2,224.91	399.89	14,428,956.23	1,695,235.11	39.73131479	-80,80501760
6,600.00	32.45	167.42	5,971.17	-2,277.29	411.58	14,428,903.85	1,695,246.80	39,73117088	-80.80497643
6,700.00	32.45	167.42	6,055.55	-2,329.66	423.27	14,428,851.48	1,695,258.48	39.73102698	-80.80493525
6,800.00	32.45	167.42	6,139.93	-2,382.03	434,96	14,428,799.11	1,695,270.17	39.73088307	-80.80489408
6,900.00	32.45	167.42	6,224.32	-2,434.41	446.64	14,428,746.73	1,695,281.86	39.73073917	-80.80485291
6,910.56	32,45	167.42	6,233.23	-2,439.94	447.88	14,428,741.20	1,695,283.10	39.73072398	-80.80484857
Begin 10	°/100' build/tu								
7,000.00	40.93	162.63	6,304.89	-2,491.43	461.88	14,428,689.71	1,695,297.10	39.73058249	-80.80479915
7,100.00	50.58	158.91	6,374.60	-2,558.90	485.62	14,428,622.24	1,695,320.84	39.73039705	-80.80471523
7,200.00	60.31	156.11	6,431.26	-2.634.84	517.20	14,428,546.30	1,695,352,41	39.73018830	-80.80460353
7,300.00	70.09	153.80	6,473.16	-2,716.94	555.64	14,428,464.20	1,695,390.86	39.72996259	-80.80446743
7,400.00	79,89	151.77	6,499.03	-2,802.71	599.78	14,428,378.43	1,695,435.00	39.72972677	-80.80431108
7,492.77	89.00	150.00	6,508.00	-2,883.29	644.67	14,428,297.85	1,695,479.89	39.72950521	-80.80415206
Begin 89	.00° lateral se	ction							
7,500.00	89.00	150.00	6,508.13	-2,889.55	648.28	14,428,291.59	1,695,483.50	39,72948800	-80.80413926
7,600.00	89.00	150.00	6,509.87	-2,976,14	698.28	14,428,205.00	1,695,533,49	39,72924990	-80.80396212
7,700.00	89.00	150.00	6,511.61	-3,062.73	748.27	14,428,118.41	1,695,583.49	39.72901180	-80.80378498
7,800.00	89.00	150.00	6,513.35	-3,149.32	798.26	14,428,031.82	1,695,633.48	39.72877370	-80.80360785
7,900.00	89.00	150.00	6,515.09	-3,235.91	848.25	14,427,945.23	1,695,683.47	39.72853560	-80.80343071
B,000.00	89.00	150.00	6,516.84	-3,322.50	898.25	14,427,858.64	1,695,733.46	39.72829749	-80.80325358
B,100.00	89.00	150.00	6,518.58	-3,409.09	948.24	14,427,772.05	1,695,783.46	39.72805939	-80.80307645
B,200.00	89.00	150.00	6,520.32	-3,495.68	998.23	14,427,685.46	1,695,833.45	39.72782129	-80,80289932
8,300.00	89.00	150.00	6,522.06	-3,582.28	1,048.22	14,427,598.88	1,695,883.44	39.72758319	-80.80272219
8,400.00	89.00	150.00	6,523.80	-3,668.85	1,098.21	14,427,512.29	1,695,933,43	39.72734508	-80.80254506
8,500.00	89.00	150.00	6,525.55	-3,755.44	1,148.21	14,427,425.70	1,695,983,43	39.72710698	-80.80236794
8,600.00	89.00	150.00	6,527.29	-3,842.03	1,198.20	14,427,339.11	1,696,033.42	39.72686887	-80.80219081
8,700.00	89.00	150.00	6,529.03	-3,928.62	1,248.19	14,427,252.52	1,696,083.41	39.72663077	-80.80201369
8,800.00	89.00	150.00	6,530.77	-4.015.21	1,298.18	14,427,165.93	1,696,133.40	39,72639267	-80.80183656
8,900.00	89.00	150.00	6,532.52	-4,101.80	1,348.18	14,427,079.34	1,696,183,40	39.72615456	-80.80165944
9,000.00	89.00	150.00	6,534,26	-4,188,39	1,398.17	14,426,992.75	1,696,233.39	39,72591646	-80,80148232
9,100.00	89.00	150.00	6,536.00	-4,274.98	1,448.16	14,426,906.16	1,696,283.38	39.72567835	-80.80130520
9,200.00	89.00	150.00	6,537.74	-4,361.57	1,498.15	14,426,819.57	1,696,333.37	39.72544025	-80.80112808
9,300.00	89.00	150.00	6,539,48	-4,448.16	1,548.15	14,426,732.98	1,696,383,36	39.72520214	-80.80095097
9,400.00	89.00	150.00	6,541.23	-4,534.75	1,598.14	14,426,646.39	1,696,433.36	39,72496403	-80,80077385
9,500.00	89.00	150.00	6,542.97	-4,621.34	1,648.13	14,426,559.80	1,696,483.35	39.72472593	-80.80059674
9,600.00	89.00	150.00	6,544.71	-4.707.93	1,698.12	14,426,473.21	1,696,533.34	39.72448782	-80.80041962
9,700.00	89.00	150.00	6,546.45	-4,794.52	1,748.12	14,426,388.62	1,696,583.33	39.72424971	-80.80024251
9,800.00	89.00	150.00	6,548.19	-4,881.11	1,798.11	14,426,300.03	1,696,633.33	39.72401161	-80,80006540
	89.00	150.00	6,549.94	-4,967.70	1,848.10	14,426,213.44	1,696,683.32	39.72377350	-80.79988829

Page 3

Office of Oil and Gas APR 17 2018

COMPASS 5000.14 Build 85

47 051 02037

06/15/2018



47 051 02037

Database: Company:	DB_Jul2216dt_v14 Tug Hill Operating LLC	Local Co-ordinate Reference: TVD Reference:	Well Weller 5 HM (B) GL @ 1273.00usft
Project:	Marshall County, West Virginia	MD Reference:	GL @ 1273.00usft
Site:	Lily/Weller	North Reference:	Grid
Well:	Weller 5 HM (B)	Survey Calculation Method:	Minimum Curvature
Wellbore:	Original Hole		
Design:	rev0		

#### Planned Survey

Measured Depth (usft)	Inclination (°)	Azimuth (°)	Vertical Depth (usft)	+N/-S (usft)	+E/-W (usft)	Map Northing (usft)	Map Easting (usft)	Latitude	Longitude
10,000.00	89.00	150.00	6,551.68	-5,054.28	1,898.09	14,426,126.86	1,696,733.31	39,72353539	-80.79971118
10,100.00	89.00	150.00	6,553.42	-5,140.87	1,948.09	14,426,040.27	1,696,783.30	39,72329728	-80.79953407
10,200.00	89.00	150.00	6,555.16	-5,227.46	1,998.08	14,425,953.68	1,696,833.30	39.72305918	-80.79935697
10,300.00	89.00	150.00	6,556,90	-5,314.05	2,048.07	14,425,867,09	1,696,883.29	39,72282107	-80.79917986
10,400.00	89.00	150.00	6,558.65	-5,400.64	2,098.06	14,425,780.50	1,696,933.28	39.72258296	-80,79900276
10,500.00	89.00	150.00	6,560,39	-5,487.23	2,148.06	14,425,693,91	1,696,983.27	39,72234485	-80.79882566
10,600.00	89.00	150.00	6,562.13	-5,573.82	2,198.05	14,425,607.32	1,697,033.27	39.72210674	-80.79864856
10,700.00	89.00	150.00	6,563.87	-5,660.41	2,248.04	14,425,520.73	1,697,083.26	39.72186863	-80.79847146
10,800.00	89.00	150.00	6,565.61	-5,747.00	2,298.03	14,425,434.14	1,697,133.25	39.72163052	-80.79829436
10,900.00	89.00	150.00	6,567.36	-5,833.59	2,348.03	14,425,347.55	1,697,183.24	39.72139241	-80,79811726
11,000.00	89.00	150.00	6,569.10	-5,920.18	2,398.02	14,425,260.96	1,697,233.24	39.72115430	-80.79794016
11,100.00	89.00	150.00	6,570.84	-6,006.77	2,448.01	14,425,174.37	1,697,283.23	39.72091619	-80.79776307
11,200.00	89.00	150.00	6,572.58	-6,093.36	2,498.00	14,425,087.78	1,697,333.22	39.72067808	-80.79758597
11,300.00	89.00	150.00	6,574.33	-6,179.95	2,548.00	14,425,001.19	1,697,383.21	39.72043997	-80,79740888
11,400.00	89.00	150.00	6,576.07	-6,266.54	2,597,99	14,424,914,60	1,697,433.21	39,72020186	-80,79723179
11,500.00	89.00	150.00	6,577.81	-6,353.13	2,647.98	14,424,828,01	1,697,483.20	39.71996374	-80.79705470
11,600.00	89.00	150.00	6,579.55	-6,439.71	2,697,97	14,424,741,43	1,697,533.19	39,71972563	-80.7968776
11,700.00	89.00	150.00	6,581,29	-6,526.30	2,747.96	14,424,654.84	1,697,583.18	39.71948752	-80.79670052
11,800.00	89.00	150.00	6,583.04	-6,612.89	2,797.96	14,424,568.25	1,697,633,18	39.71924941	-80,7965234
11,900.00	89.00	150.00	6,584.78	-6,699.48	2,847.95	14,424,481.66	1,697,683.17	39.71901129	-80.7963463
12,000.00	89.00	150.00	6,586.52	-6,786.07	2,897.94	14,424,395.07	1,697,733.16	39.71877318	-80,79616927
12,100.00	89.00	150.00	6,588.26	-6,872.66	2,947,93	14,424,308.48	1,697,783.15	39.71853507	-80.79599218
12,200.00	89.00	150.00	6,590.00	-6,959.25	2,997.93	14,424,221.89	1,697,833.15	39,71829695	-80.79581510
12,300.00	89.00	150.00	6,591.75	-7,045.84	3,047.92	14,424,135,30	1,697,883.14	39.71805884	-80.79563802
12,400.00	89.00	150.00	6,593.49	-7,132.43	3,097.91	14,424,048.71	1,697,933.13	39.71782072	-80.79546094
12,500.00	89.00	150.00	6,595.23	-7,219.02	3,147.90	14,423,962.12	1,697,983.12	39.71758281	-80.79528386
12,600.00	89.00	150.00	6,596.97	-7,305.61	3,197.90	14,423,875.53	1,698,033.12	39.71734449	-80.79510679
12,700.00	89.00	150.00	6,598.71	-7,392.20	3,247.89	14,423,788.94	1,698,083.11	39.71710638	-80.7949297
12,800.00	89.00	150.00	6,600.46	-7,478.79	3,297.88	14,423,702.35	1,698,133.10	39.71686826	-80.79475264
12,900.00	89.00	150.00	6,602.20	-7,565.38	3,347.87	14,423,615.76	1,698,183.09	39.71663015	-80,79457556
13,000.00	89.00	150.00	6,603.94	-7,651.97	3,397.87	14,423,529,17	1,698,233.08	39.71639203	-80.79439849
13,100.00	89.00	150.00	6,605.68	-7,738.56	3,447.86	14,423,442.58	1,698,283.08	39.71615392	-80,79422143
13,200.00	89.00	150.00	6,607.43	-7,825.15	3,497.85	14,423,355,99	1,698,333.07	39.71591580	-80.7940443
13,300.00	89.00	150.00	6,609.17	-7,911.73	3,547.84	14,423,269.41	1,698,383.06	39,71567768	-80.7938672
13,400.00	89.00	150.00	6,610.91	-7,998.32	3,597.84	14,423,182.82	1,698,433.05	39.71543957	-80.7936902
13,462.62	89.00	150.00	6,612.00	-8,052.54	3,629.14	14,423,128.60	1,698,464.36	39.71529046	-80.79357934
	13462.62 MD	6612 00 TV		and the second	entreph routes	a che atta stato	ALCONT STORY		

Design Targets Target Name - hit/miss target - Shape	Dip Angle (°)	Dip Dir. (°)	TVD (usft)	+N/-S (usft)	+E/-W (usft)	Northing (usft)	Easting (usft)	Latitude	Longitude
Weller 5HM LP - plan hits target cente - Point	0.00 ar	0.00	6,508.00	-2,883.29	644.67	14,428,297.85	1,695,479.89	39.72950521	-80.80415206
Weller 5HM BHL - plan hits target cente - Point	0.00 ar	0.00	6,612.00	-8,052.54	3,629.14	14,423,128.60	1,698,464.36	39.71529046	-80.79357934

RECEIVED Office of Oil and Gas

APR 1 7 2018

COMPASS 5000.14 Build 85

06/15/2018



47 051 02037

Database:	DB_Jul2216dt_v14	Local Co-ordinate Reference:	Well Weller 5 HM (B)
Company:	Tug Hill Operating LLC	TVD Reference:	GL @ 1273.00usft
Project:	Marshall County, West Virginia	MD Reference:	GL @ 1273.00usft
Site:	Lily/Weller	North Reference:	Grid
Well:	Weller 5 HM (B)	Survey Calculation Method:	Minimum Curvature
Wellbore:	Original Hole		
Design:	rev0		

#### Plan Annotations

Measured	Vertical	Local Coor	dinates	
Depth (usft)	Depth (usft)	+N/-S (usft)	+E/-W (usft)	
1,400.00	1,400.00	0.00	0.00	KOP Begin 2°/100' build
1,900.00	1,897.47	-39.44	-18.39	Begin 2°/100' build/turn
3,159,85	3,068.30	-475.55	9.46	Begin 32.45° tangent
6,910,56	6,233.23	-2,439.94	447.88	Begin 10°/100' build/turn
7,492.77	6,508.00	-2,883.29	644.67	Begin 89.00° lateral section
13,462.62	6,612,00	-8,052,54	3,629.14	PBHL/TD 13462.62 MD/6612.00 TVD

RECEIVED Office of Oil and Gas

APR 1 7 2018

# 4705 302037

			1100	10203	1
WW-9 (4/16)		API Num	ber 47 - 051 -		
(410)			perator's Well No. Well	er 5HM	
	STATE OF DEPARTMENT OF ENV	WEST VIRGINIA	ROTECTION		
	OFFICE (	OF OIL AND GAS			
I	LUIDS/ CUTTINGS DIS	POSAL & RECLAN	ATION PLAN		
Operator Name Tug Hill Operating, LL	c	1	OP Code _494510851		<u> </u>
Watershed (HUC 10) French Cree		Quadrangle	New Martinsville 7.5'		_
Do you anticipate using more than : Will a pit he used? Yes	5,000 bbls of water to com			No	
If so, please describe antic	ipated pit waste:AST Tank	s with proper containment w	I be used for slaging fresh water	for free and flow back wat	er .
Will a synthetic liner be us		No 🗸 If	so, what ml.? ANT THAN WE BE	assed with proper could a	
Proposed Disposal Method	For Treated Pit Wastes:				
Land Ap	plication				1
Undergre	ound Injection (UIC Perm	hit Number_UIC 2459	, UIC 965, UIC 359, UIC 2D0	732540, UIC 2D073252	3)
Reuse (a	at API Number Disposal (Supply form W	W-9 for disposal loc	ation)		
Other (E		H-> Ior disposar ior	allony		_
					1
Will closed loop system be used? I	f so, describe: Yes - For V	ertical and Horizonta	I Drilling		
Drilling medium anticipated for this	s well (vertical and horizor	ntal)? Air, freshwat	er, oil based, etc. Air fo	r vertical / Oil for Horiz	ontal
-If oil based, what type? S	synthetic, petroleum, etc	Synthetic Oil Base 🚩			
Additives to be used in drilling med					
Drill cuttings disposal method? Le		d offsite, etc. All dr	Il cuttings to be disposed o	f in a Landfill	
-If left in pit and plan to so					
-Landfill or offsite name/p	ermit number? Watzel County Sa	anilary Landii (SWP-1021 / WVD109	185] and Westmoreland Sanitary Landill,	LLC (SAN1405 / PA DEP ECHI	186420]
				the second se	
Permittee shall provide written noti West Virginia solid waste facility. ' where it was properly disposed.	ce to the Office of Oil and The notice shall be provide	Gas of any load of ed within 24 hours o	f rejection and the pern	ittee shall also dis	close
I certify that I understand on August 1, 2005, by the Office of provisions of the permit are enforce law or regulation can lead to enforce I certify under penalty of application form and all attachme obtaining the information, I believ penalties for submitting false inform	f Oil and Gas of the West V eable by law. Violations ement action. I law that // have personal enty thereto and that, bas yet hat the information is	Virginia Department of any term or cond lly examined and an sed on my inquiry true_accurate, and	of Environmental Prot lition of the general pe n familiar with the in of those individuals i complete. I am awa	formation submitted	applicable ed on this nsible for
Company Official Signature	1F				-
Company Official (Typed Name)	Sean/Gasser				RECEIVE
Company Official Title Engineer	V				Office of Oil an
					- APR 172
Subscribed and sworn before me th	is and day of_	March	2018	6	WV Departme
Karterphea	awley K	attin	Carley Public	Er	nvironmental Pr
My commission expires 5	5/2021			Notary Publi	MCCAWLEY c, State of Texas
				Notary II	ires 05-08-2021

47 051 02037

Form WW-9

Tug Hill Operating, LLC

Operator's Well No. Weller 5HM

Lime 3	Tons/acre or to corre	et to pH	
Fertilizer type 10-20-	20		
Fertilizer amount 500		lbs/acre	
Mulch 2.5		_Tons/acre	
		Seed Mixtures	
Temp	orary	Perma	nent
Seed Type	lbs/acre	Seed Type	lbs/aore
Annual Ryegrass	40	Orchard Grass	12
Spring Oats	96	Ladino	3
		White Clover	2

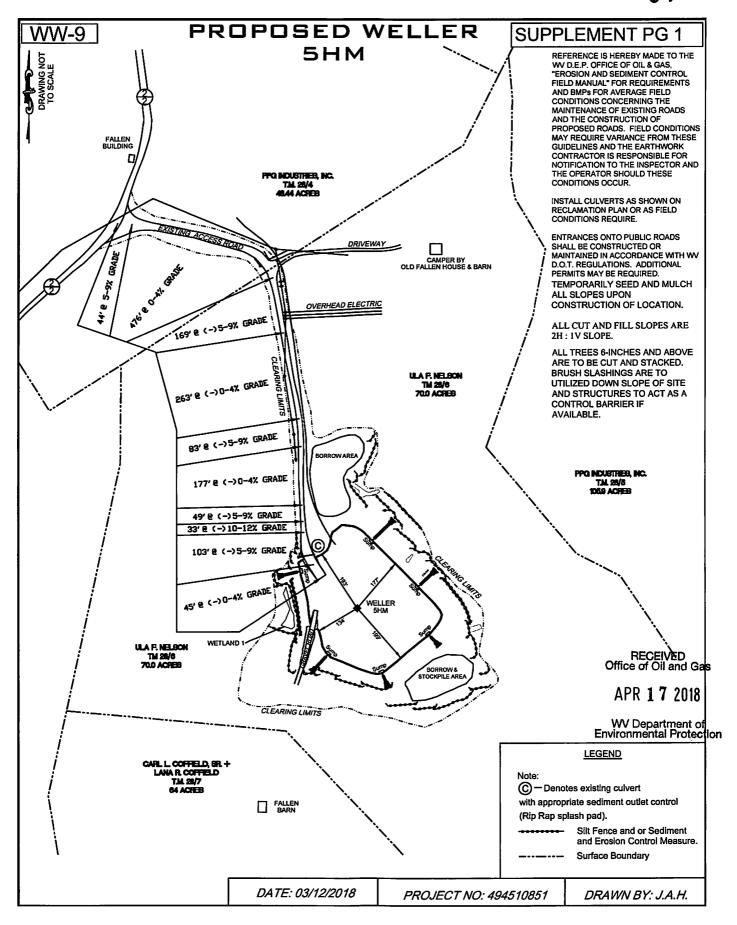
Maps(s) of road, location, pit and proposed area for land application (unless engineered plans including this info have been provided). If water from the pit will be land applied, include dimensions ( $L \times W \times D$ ) of the pit, and dimensions ( $L \times W$ ), and area in acreage, of the land application area.

Photocopied section of involved 7.5' topographic sheet.

Plan Approved by: Aug Underson	
Comments:	
Title: Oil + Gens /uspector Date: 3/28/18	
Title: Oil + Ges /uspecter Date: 3/28/18 Field Reviewed? (2) Yes ()No	RECEIVED Office of Oil and Gas
	APR 1 7 2018

WV Department of Environmental Protection


# 47 05 :02037



47 051 02037



# Well Site Safety Plan Tug Hill Operating, LLC



Well Name:Weller 5HM

Pad Location: Weller Pad

Marshall County, West Virginia

UTM (meters), NAD83, Zone 17:

Northing: 4,398,632.81 Easting: 516,586.81

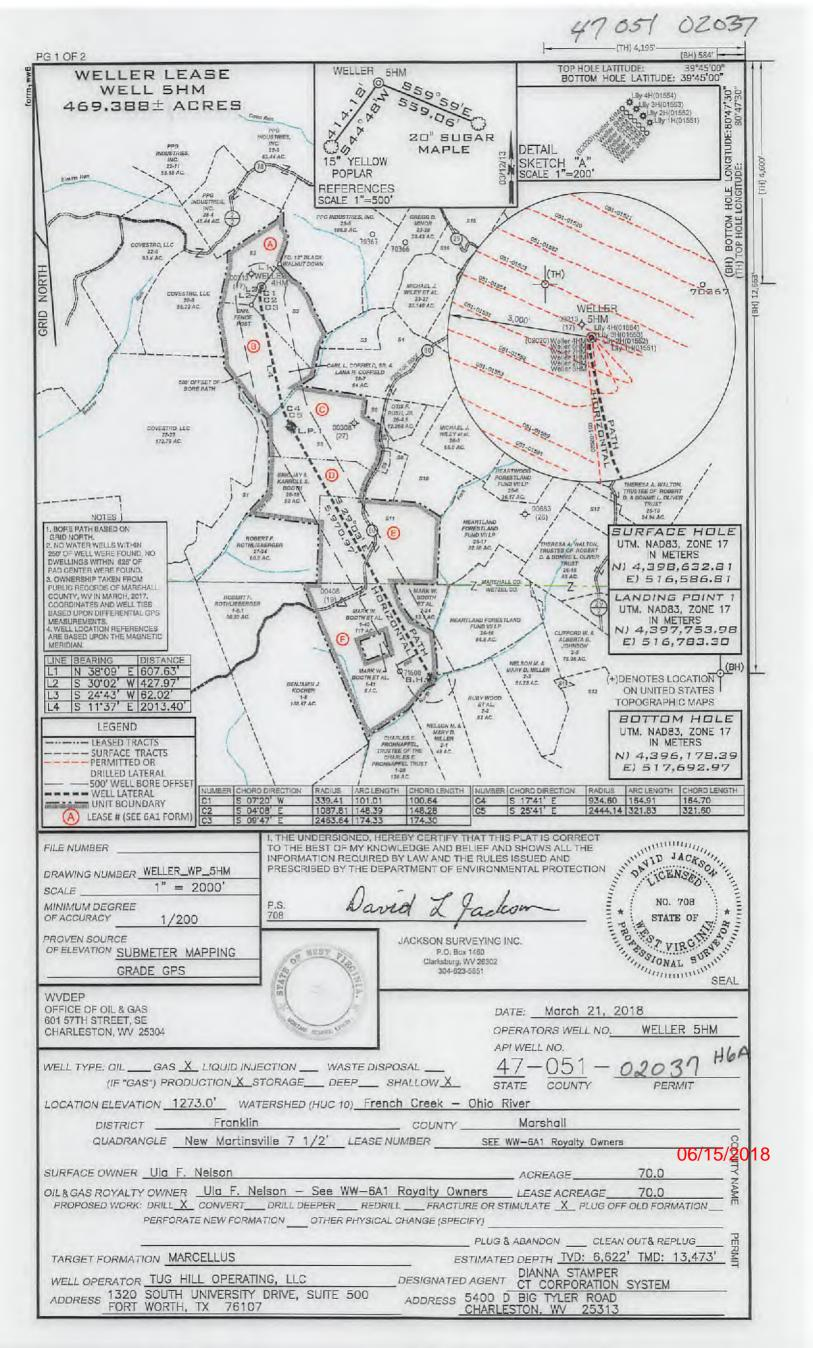
March 2018

RECEIVED Office of Oil and Gas

APR 1 7 2018

WV Department of Environmental Protection





47051 02037

WELLER LEASE WELL N-5HM 469.388± ACRES

Number	TAX MAP-PARCEL	SURFACE OWNERS	ACRES
S1	27-23	ROBERT F. ROTHLISBERGER	35.77
S2	28-6	ULA F. NELSON	70.00
\$3	26-1	EDWIN BOOTH ANDERSON & MARK W. ANDERSON	12.94
S4	26-2	EDWIN BOOTH ANDERSON & MARK W. ANDERSON	67.50
S5	26-4.5	ERIC JAY BOOTH	74.388
S6	26-4	JAMES R. & MELODY A. ANDERSON	3.887
S7	26-4.2	OTIS S. & GLENDA RUSH	1.58
S8	26-4.1	OTIS S. RUSH ET UX.	12.188
S9	26-4.3	CRYSTAL & RANDOPH F. MATASK	2.253
S10	26-4.4	OTIS F. & GLENDA M. RUSH	39.436
S11	26-18	ERIC JAY BOOTH	94.00
S12	26-14	THERESA A. WALTON, TRUSTEE OF ROBERT D. & BONNIE L. OLIVER TRUST	27.56
S13	2-4	EDITH SALEM & LISA G. LARSON	56.25
S14	2-4.1	TYRONE SULTZBACH & RICHARD WOLF	1.00
S15	23-1	PATRICIA ACCETTOLO ET AL.	146.66
S16	23-28.2	MARK W. TENNANT ET AL.	10.80



Pro David I Jacksom



OPERATOR	'S	
NELL #: _	Weller 5HM	WELL PLAT
DISTRICT:	Franklin	PAGE 2 OF 2
COUNTY:	Marshall	DATE:03/21/2018
STATE: W	V	
	Marshall	

06/15/2018

PG2OF2

wwB

form

4705102037

WW-6A1 (5/13) Operator's Well No. Weller 5HM

#### INFORMATION SUPPLIED UNDER WEST VIRGINIA CODE Chapter 22, Article 6A, Section 5(a)(5) IN LIEU OF FILING LEASE(S) AND OTHER CONTINUING CONTRACT(S)

Under the oath required to make the verification on page 1 of this Notice and Application, I depose and say that I am the person who signed the Notice and Application for the Applicant, and that –

- (1) the tract of land is the same tract described in this Application, partly or wholly depicted in the accompanying plat, and described in the Construction and Reclamation Plan;
- (2) the parties and recordation data (if recorded) for lease(s) or other continuing contract(s) by which the Applicant claims the right to extract, produce or market the oil or gas are as follows:

Number	Grantor, Lessor, etc.	Grantee, Lessee, etc.	Royalty	Book/Page
--------	-----------------------	-----------------------	---------	-----------

\*See attached pages

#### Acknowledgement of Possible Permitting/Approval In Addition to the Office of Oil and Gas

The permit applicant for the proposed well work addressed in this application hereby acknowledges the possibility of the need for permits and/or approvals from local, state, or federal entities in addition to the DEP, Office of Oil and Gas, including but not limited to the following:


- · WV Division of Water and Waste Management
- WV Division of Natural Resources WV Division of Highways
- U.S. Army Corps of Engineers
- U.S. Fish and Wildlife Service
- County Floodplain Coordinator

The applicant further acknowledges that any Office of Oil and Gas permit in no way overrides, replaces, or nullifies the need for other permits/approvals that may be necessary and further affirms that all needed permits/approvals should be acquired from the appropriate authority before the affected activity is initiated.

Well Operator:	Tug Hill Operating, LLC	
By:	Amy L. Miller any Sull	-
Its:	Permitting Specialist <sup>0</sup> Appalachia Region	

Page 1 of

Lease No.	Tags	Parcel	Lessor	Lessee	Royalty	Book	Page	Assignment	Assignment	Assignment	Assignment	Assignment
10*14572	Α	5-28-6	VICKI LYNN WOOD	CHESAPEAKE APPALACHIA LLC	1/8+	681	326	27/321 Chesapeake Appalachia LLC and Statoil USA Onshore Properties Inc to Gastar Exploration USA, Inc and Atinum Marcellus I LLC	21/41 Gastar Exploration USA, Inc merger Gastar Exploration	36/9 Gastar Exploration Inc to TH Exploration II, LLC	40/552 TH Exploration II, LLC to TH Exploration, LLC	N/A
10*14573	A	5-28-6	AARON D LITMAN	CHESAPEAKE APPALACHIA LLC	1/8+	681	317	27/321 Chesapeake Appalachia LLC and Statoil USA Onshore Properties Inc to Gastar Exploration USA, Inc and Atinum Marcellus I LLC	21/41 Gastar Exploration USA,		40/552 TH Exploration II, LLC to TH Exploration, LLC	N/A
10*14574	A	5-28-6	KLOVA ANN MORRIS	CHESAPEAKE APPALACHIA LLC	1/8+	681	320	22/200 Chesapeake Appalachia LLC to Statoil USA Onshore Properties Inc 32.5%	27/321 Chesapeake Appalachia LLC and Statoil USA Onshore Properties Inc to Gastar Exploration USA, Inc and Atinum Marcellus I LLC	21/41 Gastar Exploration USA, Inc merger Gastar Exploration Inc	36/9 Gastar Exploration Inc to TH Exploration II, LLC	40/552 TH Exploration II, LLC to TH Exploration, LLC
10*14575	A	5-28-6	REVA JUNE ICARD	CHESAPEAKE APPALACHIA LLC	1/8+	681	323	22/200 Chesapeake Appalachia LLC to Statoil USA Onshore Properties Inc 32.5%	27/321 Chesapeake Appalachia LLC and Statoil USA Onshore Properties Inc to Gastar Exploration USA, Inc and Atinum Marcellus I LLC	21/41 Gastar Exploration USA, Inc merger Gastar Exploration Inc	36/9 Gastar Exploration Inc to TH Exploration II, LLC	40/552 TH Exploration II, LLC to TH Exploration, LLC
10*14576	А	5-28-6	WILLIAM L LITMAN	CHESAPEAKE APPALACHIA LLC	1/8+	681	329	22/200 Chesapeake Appalachia LLC to Statoil USA Onshore Properties Inc 32.5%	27/321 Chesapeake Appalachia LLC and Statoil USA Onshore Properties Inc to Gastar Exploration USA, Inc and Atinum Marcellus I LLC	21/41 Gastar Exploration USA, Inc merger Gastar Exploration Inc	36/9 Gastar Exploration Inc to TH Exploration II, LLC	40/552 TH Exploration II, LLC to TH Exploration, LLC
10*14577	A	5-28-6	ULA NELSON	CHESAPEAKE APPALACHIA LLC	1/8+	681	332	22/200 Chesapeake Appalachia LLC to Statoil USA Onshore Properties Inc 32.5%	27/321 Chesapeake Appalachia LLC and Statoil USA Onshore Properties Inc to Gastar Exploration USA, Inc and Atinum Marcelius I LLC	21/41 Gastar Exploration USA, Inc merger Gastar Exploration Inc	36/9 Gastar Exploration Inc to TH Exploration II, LLC	40/552 TH Exploration II, LLC to TH Exploration, LLC
10*14578	A	5-28-6	BETTY KNOWLES	GASTAR EXPLORATION USA INC	1/8+	767	36	27/639 Gastar to Atinum Marcellus I LLC (partial assign 50%)	21/41 Gastar Exploration USA, Inc merger Gastar Exploration Inc	36/9 Gastar Exploration Inc to TH Exploration II, LLC	40/552 TH Exploration II, LLC to TH Exploration, LLC	N/A



4705102037

											Pro D	
Lease No.	Tags	Parcel	Lessor	Lessee	Royalty	Book	Page	Assignment	Assignment	Assignment	D D D D D D D D D D D D D D D D D D D	Assignment
10*14065	В	5-28-7	CARL L COFFIELD SR	GASTAR EXPLORATION USA, INC.	1/8+	665	363	21/41 Gastar Exploration USA, Inc merger Gastar Exploration Inc	36/9 Gastar Exploration Inc to TH Exploration II, LLC	40/552 TH Exploration II, LLC to TH Exploration, LLC	AN RECEINED O Office of Oil and G APR 1 1557 WW Departmental Environmental Pro	N/A
10*17137	с	5-26-4.5	MARK E AND VALERIE J SMITH	CHESAPEAKE APPALACHIA LLC	1/8+	685	521	22/235 Chesapeake Appalachia, LLC to Statoil USA Onshore Properties Inc	33/110 Chesapeake Appalachia, LLC to SWN Production Company, LLC	33/424 Statoil USA Onshore Properties Inc to SWN Exchange Titleholder LLC	19/624 SWN Exchange Titleholder LLC merge SWN Production Company, LLC	41/256 SWN Production Company, LLC to TH Exploration, LLC
10*17153	c	5-26-4.5	ALLEN J AND BARBARA A SMITH	CHESAPEAKE APPALACHIA LLC	1/8+	687	46	23/16 Chesapeake Appalachia, LLC to Statoil USA Onshore Properties Inc	33/110 Chesapeake Appalachia, LLC to SWN Production Company, LLC	33/424 Statoil USA Onshore Properties Inc to SWN Exchange Titleholder LLC	19/624 SWN Exchange Titleholder LLC merge SWN Production Company, LLC	41/256 SWN Production Company, LLC to TH Exploration, LLC
10*17187	с	5-26-4.5	MARK E AND VALERIE SMITH	CHESAPEAKE APPALACHIA LLC	1/8+	710	107	33/110 Chesapeake Appalachia, LLC to SWN Production Company, LLC	850/396 Statoil USA Onshore Properties Inc and SWN Production Company LLC	33/424 Statoil USA Onshore Properties Inc to SWN Exchange Titleholder LLC	19/624 SWN Exchange Titleholder LLC and SWN Production Company, LLC (merger)	41/256 SWN Production Company, LLC to TH Exploration, LLC
10*21935	D	5-26-19	KARROLL S & LOIS E BOOTH	AMERICAN PETROLEUM PARTNERS OPERATING, LLC	1/8+	940	493	41/224 American Petroleum Partners Operating, LLC to TH Exploration, LLC	N/A	N/A	N/A	N/A
10*22015	D	5-26-19	ERIC JAY BOOTH	AMERICAN PETROLEUM PARTNERS OPERATING, LLC	1/8+	942	217	41/224 American Petroleum Partners Operating, LLC to TH Exploration, LLC	N/A	N/A	N/A	N/A
10*19908	D	5-26-19	GOLDA K ANDERSON	TH EXPLORATION LLC	1/8+	945	434	N/A	N/A	N/A	N/A	N/A

47051 02 037

。Operato读's Well No. <u>Weller - 5HM</u> 留 笑 <u>集</u>空

Lease No.	Tags	Parcel	Lessor	Lessee	Royalty	Book	Page	Assignment	Assignment	Assignment	Assignment	Assignment
										APR 1 2018 Mercenter Gas APR 1 2018 WV Department of MVV Department of		
										Office of Oil and Gas APR 1 7 2018 WV Department of		
			GEORGE E BOOTH SR AND							20 AED	N/A	N/A
10*19733	E	5-26-18	MARGARET E BOOTH	TH EXPLORATION LLC	1/8+	944	575	N/A	N/A			1/6
										APR 1 APR 1		
			GOLDA KATHLEEN BOOTH							1 Š 1		
10*19910	E	5-26-18	ANDERSON	TH EXPLORATION LLC	1/8+	945	440	N/A	N/A	N/A	N/A	N/A
10*21450	Е	5-26-18	ERIC JAY BOOTH	TH EXPLORATION LLC	1/8+	953	258	N/A	N/A	N/A	N/A	N/A
10*21151	F	12-1-40	RICHARD KEITH AND SHIRLEY REYN		1/8+	198A	347	N/A	N/A	N/A	N/A	N/A
10-21151	<u>.</u> Р	12-1-40	KICHARD KEITH AND SHIRLET RETN		1/0+	1304	347					
10*21165	F	12-1-40	GARNET IRENE ROBINSON	TH EXPLORATION LLC	1/8+	198A	349	N/A	N/A	N/A	N/A	N/A
								173A/431 Gastar Exploration	40/552 TH Exploration II, LLC			
10*15088	F	12-1-40	MARK W BOOTH	GASTAR EXPLORATION INC	1/8+	154A	122	Inc to TH Exploration II, LLC	to TH Exploration, LLC	N/A	N/A	N/A
10*15089	F	12-1-40	MAGGIE ANN ROCKWELL	GASTAR EXPLORATION INC	1/8+	152A	437	173A/431 Gastar Exploration Inc to TH Exploration II, LLC	40/552 TH Exploration II, LLC to TH Exploration, LLC	N/A	N/A	N/A
C 13003	<u>г</u>	12-1-40		UNDIAN CAFEGORATION INC	1 40	1.520	437	ine to interprotocon in the		1.4	The second se	

Lease No.	Tags	Parcel	Lessor	Lessee	Royalty	Book	Page	Assignment	Assignment	Assignment	Assignment	Assignment
									40/552 TH Exploration II, LLC	l		
10*15090	F	12-1-40	GEORGE E BOOTH JR	GASTAR EXPLORATION INC	1/8+	152A	440	Inc to TH Exploration II, LLC	to TH Exploration, LLC		N/A	N/A
										APR 1 7 2018 WV Department of Environmental Protectio		

47 051 02037

Jan Pest 47 05102037 MARSHALL County 01:22:38 PM Instrument No 1403489 Date Recorded 04/27/2016 Document Type ASM Pages Recorded 77 Book-Page 36-9 Recording Fee \$77.00 Additional \$13.00

**Execution** Version

#### ASSIGNMENT AND BILL OF SALE

§

§

STATE OF WV

KNOW ALL MEN BY THESE PRESENTS:

COUNTY OF MARSHALL

WHEN RECORDED RETURN TO:

1320 South University Drive, Suite 500

TH Exploration II, LLC

Fort Worth, Texas 76107

Attn: David Kalish

THIS ASSIGNMENT AND BILL OF SALE (this "Assignment"), dated April 7, 2016, but effective as of 7:00 A.M. Houston time on January 1, 2016 (the "Effective Time"), is between Gastar Exploration Inc., a Delaware corporation, whose address is 1331 Lamar Street, Suite 650 Houston, Texas 77010 ("Assignor"), and TH Exploration II, LLC, a Texas limited liability company, whose address is 1320 South University Drive, Suite 500, Fort Worth, Texas 76107 ("Assignee"). Assignor and Assignee are each, individually, referred to herein as a "Party" and, collectively, as the "Parties".

Capitalized terms used but not defined herein shall have the respective meanings set forth in that certain Purchase and Sale Agreement (the "*Purchase Agreement*"), dated as of February 19, 2016, by and between Assigner and Assignee (as successor-in-interest).

Section 1. <u>Assignment</u>. The conveyance and assignment herein shall be deemed effective as of the Effective Time.

For Ten Dollars (\$10,00) and other good and valuable consideration (the receipt and sufficiency of which are hereby acknowledged), Assignor does hereby forever GRANT, BARGAIN, SELL, CONVEY, ASSIGN, TRANSFER, SET OVER AND DELIVER unto Assignee, all of Assignor's right, title and interest in and to the following interests and properties (such right, title and interest described in *subsections (a)* through (k) of this <u>Section 1</u>, less and except the Excluded Assets, collectively, the "Conveyed Interests"):

(a) all oil, gas and/or mineral leases of Assignor, together with any and all other right, title and interest of Assignor in and to the leasehold estates created thereby, including subleases, royalties, overriding royalties, net profits interest, carried interests or similar rights or interests in such leases, and together with all rights, privileges, benefits and powers conferred upon Assignor with respect to the use and occupation of the lands covered thereby that may be necessary, convenient or incidental to the possession and enjoyment of such leases, located in Marshall, Wetzel, Doddridge, Harrison, Lewis, Marion, and Monongalia Counties, West Virginia and Greene, Butler, Fayette, Somerset, and Clearfield Counties, Pennsylvania, including those described on Exhibit A—Part 1 attached hereto (subject to any reservations, limitations or depth restrictions described on Exhibit A—Part 1), (Assignor's interest in such leases and other right, title and interest as so limited, the "Leases");

(b) all rights and interests in, under or derived from all unitization agreements in effect with respect to any of the Leases and the units created thereby, including those described CEIVED Office of Oil and Gas

APR 1 7 2018

WV Department of Environmental Protection

06/15/2018

US 4080690

# BOX O O 4 O PAGE O 5 5.2 GANONSBURG PA 15317-5841

1 051 0203

#### ASSIGNMENT OF OIL AND GAS LEASES

DPS LAND SERVICES COR

This ASSIGNMENT OF OIL AND GAS LEASES (the "<u>Assignment</u>") is made and entered into this 29th day of November, 2017 (the "<u>Effective Date</u>"), from TH Exploration II, LLC, a Texas limited liability company, having an address at 1320 S. University Drive, Suite 500, Fort Worth, TX 76107 (hereinafter "<u>Assignor</u>"), and TH Exploration, LLC, a Texas limited liability company, having an address at 1320 S. University Drive, Suite 500, Fort Worth, TX 76107 (hereinafter "<u>Assignee</u>").

#### WITNESSETH:

WHEREAS, Assignor is the owner of the right, title, and interest in those certain Oil and Gas Leases situated in Marshall County, West Virginia, which are described in Exhibit "A" and Exhibit "A-1" attached hereto and made a part hereof (hereinafter the "Leases"); and

WHEREAS, subject to the exceptions and reservations herein contained, Assignor desires to assign, set over, and transfer to Assignee all of Assignor's right, title, and interest in and to the Leases.

NOW, THEREFORE, for good and valuable consideration, the receipt and sufficiency of which are hereby acknowledged, and subject to the limited warranties, restrictions and conditions hereinafter mentioned, the parties hereto, intending to be legally bound, do covenant and agree as follows:

1. <u>Assignment</u>. Assignor does hereby grant, bargain, sell, convey, deliver, assign, set over and transfer, as of the Effective Date, to Assignee, its respective successors and assigns, forever, subject to the terms, reservations, waivers and provisions as hereinafter set forth, an undivided interest of all of Assignor's right, title and interest in and to the Leases and all oil, natural gas, natural gas liquids, condensate, casinghead gas and other liquefied or gaseous hydrocarbons or products ("<u>Hvdrocarbons</u>") thereby held, in any and all depths and formations ("<u>Assigned Formations</u>"), together with any and all other rights that are reasonably necessary or convenient to explore for and produce Hydrocarbons from the Assigned Formations, including, but not limited to, the right of surface access, use and occupancy, the right of ingress and egress, the right to drill through, but not perforate or stimulate, all other depths and formations necessary for the purpose of reaching the Assigned Formations and to conduct operations therein.

TO HAVE AND TO HOLD such right, title and interest in and to the Leases unto Assignees or their designee, and their respective successors and assigns, forever, in accordance with the provisions of this Assignment.

2. <u>Representations and Warranties</u>. Assignor represents and warrants that such Assignor has not conveyed or otherwise encumbered its interest in the Leases since the time that Assignor obtained its interests in the Leases.

Assignor represents and warrants that, as to its interests in the Leases, Assignor has paid all royalties, overriding royalties, and other payments required by the Leases which were due for the period in which Assignor held its interests in the Leases, including, but not limited to, the interests assigned hereunder, and that Assignor has fully performed all conditions necessary to maintain the Leases in full force and effect during such period.

Assignor represents and warrants that, as to its interests in the Leases, Assignor shall not, by virtue of this Assignment or otherwise, retain any interest in the Assigned Formations, including, without limitation, any overriding royalty interest or working interest therein or with respect thereto.

3. <u>Successors and Assigns</u>. The terms of this Assignment shall be binding upon and inure to the benefit of the parties hereto and each of their respective successors

RECEIVED Office of Oil and Gas

APR 1 7 2018

47 05 ( 02037

## · MOKO'04 | PAGE 0224

DPS LAND SERVICES CORP 6000 TOWN CENTER HOULEVARD, SUITE 145 CANONSBURG PA 15317-5841

# STATE OF WEST VIRGINIA § SCOUNTY OF MARSHALL §

#### ASSIGNMENT AND CONVEYANCE

Marshall County Jan Pest, Clerk Instrument 1436500 02/14/2018 @ 01:32:11 FM ASSIGNMENTS Book 41 @ Page 224 Pages Recorded 7 Recording Cost \$ 13.00

THIS ASSIGNMENT AND CONVEYANCE (the "<u>Assignment</u>") is made and entered into this <u>5</u><sup>th</sup> day of February, 2018, and made effective December 12, 2017 (the "<u>Effective Date</u>"), by and between AMERICAN PETROLEUM PARTNERS OPERATING, LLC, (hereinafter "<u>Assignor</u>") and TH EXPLORATION, LLC (hereinafter "<u>Assignee</u>") pursuant to the terms of that certain Acreage Trade Agreement between the Assignor and the Assignee dated December 12, 2017 (the "<u>Acreage Trade Agreement</u>"). Capitalized terms used but not defined herein and defined in the Acreage Trade Agreement shall have the meanings given to such terms in the Acreage Trade Agreement.

#### WITNESSETH:

WHEREAS, Assignor desires to assign, set over, and transfer to Assignee all of Assignor's right, title, and interest in and to those certain Oil and Gas Leases situated in Marshall County, West Virginia, as described in Exhibit "A", attached hereto and made a part hereof (hereinafter the "Leases"); and

WHEREAS, Assignor desires to assign, set over, and transfer to Assignee all of Assignor's right, title, and interest in and to the Leases as described below.

NOW, THEREFORE, for good and valuable consideration, the receipt and sufficiency of which are hereby acknowledged, and subject to the limited warranties, restrictions and conditions hereinafter mentioned, the parties hereto, intending to be legally bound, do covenant and agree as follows:

1. <u>Assignment</u>. Assignor does hereby grant, bargain, sell, convey, deliver, assign, set over and transfer, as of the Effective Date, to Assignee, its respective successors and assigns, forever, all of Assignor's right, title and interest in and to the Leases, and the lands covered thereby, together with all rights incident thereto and appurtenances thereon.

TO HAVE AND TO HOLD such right, title and interest in and to the Leases unto Assignee or its designee, and their respective successors and assigns, forever, in accordance with the provisions of this Assignment.

2. <u>Special Warranty</u>. Assignor represents and warrants that Assignor has not conveyed or otherwise encumbered (other than Permitted Encumbrances) its interest in the

RECEIVED Office of Oil and Gas

APR 1 7 2018

WV Department of Environmental Protection 06/15/2018

1320 S UNIVERSITY STE 500 FURT WIRTH TX 76107-5732

TH EXPLORATION LLC

§

§

7 051 02037

fight shell a demanant when all

#### STATE OF WEST VIRGINIA

COUNTY OF MARSHALL

### ASSIGNMENT AND CONVEYANCE

Marshall County Jan Pest, Clerk Instrument 1438635 04/06/2018 @ 12:17:52 PM ASSIGNENTS Book 41 @ Page 380 Pages Recorded 7 Recording Cost \$ 13.00

THIS ASSIGNMENT AND CONVEYANCE (the "Assignment") is made and entered into this 5th day of April, 2018, and made effective December 12, 2017 (the "Effective Date"), by and between AMERICAN PETROLEUM PARTNERS OPERATING, LLC, (hereinafter "Assignor") and TH EXPLORATION, LLC (hereinafter "Assignee") pursuant to the terms of that certain Acreage Trade Agreement between the Assignor and the Assignee dated December 12, 2017 (the "Acreage Trade Agreement"). Capitalized terms used but not defined herein and defined in the Acreage Trade Agreement shall have the meanings given to such terms in the Acreage Trade Agreement.

#### WITNESSETH:

WHEREAS, Assignor desires to assign, set over, and transfer to Assignee all of Assignor's right, title, and interest in and to those certain Oil and Gas Leases situated in Marshall County, West Virginia, as described in Exhibit "A", attached hereto and made a part hereof (hereinafter the "Leases"); and

WHEREAS, Assignor desires to assign, set over, and transfer to Assignee all of Assignor's right, title, and interest in and to the Leases as described below.

NOW, THEREFORE, for good and valuable consideration, the receipt and sufficiency of which are hereby acknowledged, and subject to the limited warranties, restrictions and conditions hereinafter mentioned, the parties hereto, intending to be legally bound, do covenant and agree as follows:

1. <u>Assignment</u>. Assignor does hereby grant, bargain, sell, convey, deliver, assign, set over and transfer, as of the Effective Date, to Assignee, its respective successors and assigns, forever, all of Assignor's right, title and interest in and to the Leases, and the lands covered thereby, together with all rights incident thereto and appurtenances thereon.

TO HAVE AND TO HOLD such right, title and interest in and to the Leases unto Assignee or its designee, and their respective successors and assigns, forever, in accordance with the provisions of this Assignment.

2. <u>Special Warranty</u>. Assignor represents and warrants that Assignor has not conveyed or otherwise encumbered (other than Permitted Encumbrances) its interest in the

RECEIVED Office of Oil and Gas

APR 17.2018

WV Department of Environmental Protection 06/15/2018 DPS LAND SERVICES CORP 6000 TOWN CENTER BOULEVARD, SUITE 145 CANONSBURG PA 15317-5841

17 051 02037

HING OL I ME OL I

• •

#### STATE OF WEST VIRGINIA

#### COUNTY OF MARSHALL

δ

#### ASSIGNMENT AND CONVEYANCE

THIS ASSIGNMENT AND CONVEYANCE (the "<u>Assignment</u>") is made and entered into this 7th day of February, 2018 (the "<u>Effective Date</u>"), by and between CHEVRON U.S.A. INC. (hereinafter "<u>Assignor</u>") and TH EXPLORATION, LLC (hereinafter "<u>Assignee</u>") pursuant to the terms of that certain Acreage Trade Agreement between the Assignor and the Assignee dated August 1, 2018 (the "<u>Acreage Trade Agreement</u>"). Capitalized terms used but not defined herein and defined in the Acreage Trade Agreement shall have the meanings given to such terms in the Acreage Trade Agreement.

#### WITNESSETH:

WHEREAS, Assignor desires to assign, set over, and transfer to Assignee all of Assignor's right, title, and interest in and to those certain Oil and Gas Leases situated in Marshall County, West Virginia, as described in Exhibit "A", attached hereto and made a part hereof (hereinafter the "Leases"); and

WHEREAS, Assignor desires to assign, set over, and transfer to Assignee all of Assignor's right, title, and interest in and to the Leases as described below.

NOW, THEREFORE, for good and valuable consideration, the receipt and sufficiency of which are hereby acknowledged, and subject to the limited warranties, restrictions and conditions hereinafter mentioned, the parties hereto, intending to be legally bound, do covenant and agree as follows:

1. <u>Assignment</u>. Assignor does hereby grant, bargain, sell, convey, deliver, assign, set over and transfer, as of the Effective Date, to Assignee, its respective successors and assigns, forever, all of Assignor's right, title and interest in and to the Leases, and the lands covered thereby, together with all rights incident thereto and appurtenances thereon, and that Assignor excepts and reserves from this Assignment the Chevron ORRI previously conveyed to Assignor and as described in that certain Memorandum of Assignment of Oil and Gas Lease Interests dated November 6, 2012 by and between Cornell Holdings Incorporated and Chevron U.S.A. Inc., which is recorded at Book 0028, Page 0239 in the Office of the County Clerk of Marshall County, West Virginia.

TO HAVE AND TO HOLD such right, title and interest in and to the Leases unto Assignee or its designee, and their respective successors and assigns, forever, in accordance with the provisions of this Assignment.

2. <u>Special Warranty</u>. Assignor represents and warrants that Assignor has not conveyed or otherwise encumbered (other than Permitted Encumbrances) its interest in the Leases since the time that Assignor obtained its interests in the Leases. Assignor does covenant, promise and agree, to and with the Assignee, its respective successors and assigns, to forever specially warrant and defend the title to the Leases or portions thereof included under this Assignment, unto the Assignee and its respective successors and assigns, against the lawful claims of Assignor, and all persons claiming, or to claim, the same or any part thereof, by, through or under Assignor.

3. 3į

APR 17 2018

WV Department of Environmental Protection 06/15/2018 MORALD ME0552

#### DPS LAND SERVICES CORP 6000 TOWN CENTER BOULEVARD, SUITE 145 CANONSBURG PA 15317-5841

#### ASSIGNMENT OF OIL AND GAS LEASES

This ASSIGNMENT OF OIL AND GAS LEASES (the "Assignment") is made and entered into this 29th day of November, 2017 (the "Effective Date"), from TH Exploration II, LLC, a Texas limited liability company, having an address at 1320 S. University Drive, Suite 500, Fort Worth, TX 76107 (hereinafter "Assignor"), and TH Exploration, LLC, a Texas limited liability company, having an address at 1320 S. University Drive, Suite 500, Fort Worth, TX 76107 (hereinafter "Assignee").

#### WITNESSETH:

WHEREAS, Assignor is the owner of the right, title, and interest in those certain Oil and Gas Leases situated in Marshall County, West Virginia, which are described in Exhibit "A" and Exhibit "A-1" attached hereto and made a part hereof (hereinafter the "Leases"); and

WHEREAS, subject to the exceptions and reservations herein contained, Assignor desires to assign, set over, and transfer to Assignee all of Assignor's right, title, and interest in and to the Leases.

NOW, THEREFORE, for good and valuable consideration, the receipt and sufficiency of which are hereby acknowledged, and subject to the limited warranties, restrictions and conditions hereinafter mentioned, the parties hereto, intending to be legally bound, do covenant and agree as follows:

Assignment. Assignor does hereby grant, bargain, sell, convey, deliver, assign, set over and transfer, as of the Effective Date, to Assignee, its respective successors and assigns, forever, subject to the terms, reservations, waivers and provisions as hereinafter set forth, an undivided interest of all of Assignor's right, title and interest in and to the Leases and all oil, natural gas, natural gas liquids, condensate, casinghead gas and other liquefied or gaseous hydrocarbons or products ("Hydrocarbons") thereby held, in any and all depths and formations ("Assigned Formations"), together with any and all other rights that are reasonably necessary or convenient to explore for and produce Hydrocarbons from the Assigned Formations, including, but not limited to, the right of surface access, use and occupancy, the right of ingress and egress, the right to conduct geophysical and other exploratory activities, the right to lay pipeline, the right to drill through, but not perforate or stimulate, all other depths and formations necessary for the purpose of reaching the Assigned Formations and to conduct operations therein.

TO HAVE AND TO HOLD such right, title and interest in and to the Leases unto Assignees or their designee, and their respective successors and assigns, forever, in accordance with the provisions of this Assignment.

Representations and Warranties. Assignor represents and warrants that such Assignor has not conveyed or otherwise encumbered its interest in the Leases since the time that Assignor obtained its interests in the Leases.

Assignor represents and warrants that, as to its interests in the Leases, Assignor has paid all royalties, overriding royalties, and other payments required by the Leases which were due for the period in which Assignor held its interests in the Leases, including, but not limited to, the interests assigned hereunder, and that Assignor has fully performed all conditions necessary to maintain the Leases in full force and effect during such period.

Assignor represents and warrants that, as to its interests in the Leases, Assignor shall not, by virtue of this Assignment or otherwise, retain any interest in the Assigned Formations, including, without limitation, any overriding royalty interest or working interest therein or with respect thereto.

Successors and Assigns. The terms of this Assignment shall be binding 3. upon and inure to the benefit of the parties hereto and each of their respective successors

RECEIVED Office of Oil and Gas APR 1 7 2018

W Department of Environmental Protection

7 051 02037

DPS LAND SERVICES CORP 6000 TOWN CENTER ROULEVARD, SUITE 145 CANONSBURG PA 15317-5841

# BOOK 004 | PAGE 0256

#### ASSIGNMENT AND CONVEYANCE

This Assignment and Conveyance (this "Assignment") is from SWN PRODUCTION COMPANY, LLC, a Texas limited liability company ("Assignor"), to TH Exploration, LLC, a Texas limited liability company ("Assignee"), and is executed on December 18, 2017 (the "Effective Date"). Assignor and Assignee may be referred to herein collectively as the "Parties," or individually as a "Party." Capitalized terms used herein but not otherwise defined herein (including in Section 3.7) shall have the meanings given such terms in that certain Acreage Trade Agreement between the Assignor and the Assignee dated August 24, 2017 (the "Acreage Trade Agreement").

# ARTICLE 1

# ASSIGNMENT OF ASSETS

Section 1.1 <u>Assignment</u>. For good and valuable consideration, the receipt and sufficiency of which are hereby acknowledged, Assignor hereby GRANTS, BARGAINS, ASSIGNS, CONVEYS AND TRANSFERS unto Assignee all of Assignor's right, title and interest in and to (i) the oil and gas leases described in more detail on <u>Exhibit A</u> attached hereto (the "Leases") INSOFAR AND ONLY INSOFAR as they cover those lands described on <u>Exhibit A</u> (the "Leasehold Rights") and (ii) any surface use agreements that relate to such Leasehold Rights (collectively with the Leasehold Rights, the "Conveyed Assets").

TO HAVE AND TO HOLD the Conveyed Assets, together with all and singular the rights, privileges, contracts and appurtenances, in any way appertaining or belonging thereto, unto Assignee, its successors and assigns, forever, subject, to the terms and conditions of this Assignment.

Section 1.2 <u>Assignment Subject to Acreage Trade Agreement</u>. This Assignment is made in accordance with and is subject to the terms, covenants and conditions contained in that certain Acreage Trade Agreement. In the event of a conflict between the provisions of the Acreage Trade Agreement and this Assignment, the provisions of the Acreage Trade Agreement shall control. The execution and delivery of this Assignment by Assignor, and the execution and acceptance of this Assignment by Assignee, shall not operate to release or impair any surviving rights or obligations of either Party with respect to the other under the Acreage Trade Agreement.

#### ARTICLE 2

#### SPECIAL WARRANTY OF TITLE AND DISCLAIMERS

Section 2.1 <u>Special Warranty of Title</u>. Assignor hereby agrees to warrant and defend Defensible Title to the Leases unto Assignee, its successors and assigns, against every Person whomsoever lawfully claiming or to claim the same or any part thereof by, through or under Assignor or any of its Affiliates, but not otherwise.

#### Section 2.2 Disclaimers of Warranties and Representations.

(a) EXCEPT AS EXPRESSLY REPRESENTED OTHERWISE IN <u>SECTION</u> <u>VI</u> OF THE ACREAGE TRADE AGREEMENT OR THIS ASSIGNMENT, ASSIGNOR MAKES NO, AND HEREBY EXPRESSLY DISCLAIMS, ANY REPRESENTATION OR

1

47 051 02037

WV Department of Englight Protection Englight Protection

### dps land services corp 6000 town center Boulevard, suite 145 canonsburg pa 15317-5841

47051 02037

RECEIVED Office of Oil and Gas

APR 17 2018

WV Department of Environmental Protection 06/15/2018

# 'BUKO04 | ME0256

#### ASSIGNMENT AND CONVEYANCE

This Assignment and Conveyance (this "Assignment") is from SWN PRODUCTION COMPANY, LLC, a Texas limited liability company ("Assignor"), to TH Exploration, LLC, a Texas limited liability company ("Assignee"), and is executed on December 18, 2017 (the "Effective Date"). Assignor and Assignee may be referred to herein collectively as the "Parties," or individually as a "Party." Capitalized terms used herein but not otherwise defined herein (including in Section 3.7) shall have the meanings given such terms in that certain Acreage Trade Agreement between the Assignor and the Assignee dated August 24, 2017 (the "Acreage Trade Agreement").

## **ARTICLE 1**

# ASSIGNMENT OF ASSETS

Section 1.1 <u>Assignment</u>. For good and valuable consideration, the receipt and sufficiency of which are hereby acknowledged, Assignor hereby GRANTS, BARGAINS, ASSIGNS, CONVEYS AND TRANSFERS unto Assignee all of Assignor's right, title and interest in and to (i) the oil and gas leases described in more detail on <u>Exhibit A</u> attached hereto (the "Leases") INSOFAR AND ONLY INSOFAR as they cover those lands described on <u>Exhibit A</u> (the "Leasehold Rights") and (ii) any surface use agreements that relate to such Leasehold Rights (collectively with the Leasehold Rights, the "Conveyed Assets").

TO HAVE AND TO HOLD the Conveyed Assets, together with all and singular the rights, privileges, contracts and appurtenances, in any way appertaining or belonging thereto, unto Assignee, its successors and assigns, forever, subject, to the terms and conditions of this Assignment.

Section 1.2 <u>Assignment Subject to Acreage Trade Agreement</u>. This Assignment is made in accordance with and is subject to the terms, covenants and conditions contained in that certain Acreage Trade Agreement. In the event of a conflict between the provisions of the Acreage Trade Agreement and this Assignment, the provisions of the Acreage Trade Agreement shall control. The execution and delivery of this Assignment by Assignor, and the execution and acceptance of this Assignment by Assignee, shall not operate to release or impair any surviving rights or obligations of either Party with respect to the other under the Acreage Trade Agreement.

#### ARTICLE 2

#### SPECIAL WARRANTY OF TITLE AND DISCLAIMERS

Section 2.1 <u>Special Warranty of Title</u>. Assignor hereby agrees to warrant and defend Defensible Title to the Leases unto Assignee, its successors and assigns, against every Person whomsoever lawfully claiming or to claim the same or any part thereof by, through or under Assignor or any of its Affiliates, but not otherwise.

#### Section 2.2 Disclaimers of Warranties and Representations.

(a) EXCEPT AS EXPRESSLY REPRESENTED OTHERWISE IN <u>SECTION</u> <u>VI</u> OF THE ACREAGE TRADE AGREEMENT OR THIS ASSIGNMENT, ASSIGNOR MAKES NO, AND HEREBY EXPRESSLY DISCLAIMS, ANY REPRESENTATION OR

1



April 13, 2018

WV Department of Environmental Protection Office of Oil & Gas 601 57<sup>th</sup> Street, SE Charleston, WV 25304 Attention: Laura Adkins

RE: Weller 5HM

Subject: Marshall County Route 80 Road Crossing Letter

Dear Laura:

Tug Hill Operating, LLC (THO) hereby submits this letter as confirmation that THO has obtained the right to drill, extract and produce the minerals under Marshall County Route 80 in the area reflected on the Weller 5HM well plat. THO has conducted a full title search in the relevant Court House to confirm its ownership under said County Routes and is not currently aware of any recorded document that would suggest an ownership other than THO.

If your office has any questions or concerns regarding the contents of this letter, please do not hesitate to contact me directly at 304-376-0111, or by email at amiller@tug-hillop.com.

Sincerely,

any tilles

Amy Miller Permit Specialist – Appalachia Region Cell 304-376-0111 Email: amiller@tug-hillop.com

Office of Oil and Gas

# STATE OF WEST VIRGINIA DEPARTMENT OF ENVIRONMENTAL PROTECTION, OFFICE OF OIL AND GAS <u>NOTICE CERTIFICATION</u>

Date of Notice Certification: 04/13/2018

API No. 47- 051	. 02031
<b>Operator's Well N</b>	0. Weller 5HM
Well Pad Name:	Lily

#### Notice has been given:

Pursuant to the provisions in West Virginia Code § 22-6A, the Operator has provided the required parties with the Notice Forms listed below for the tract of land as follows:

State:	West Virginia	UTM NAD 83	Easting:	516,586.81	
County:	Marshall	UTMINAD 83	Northing:	4,398,632.81	
District:	Franklin	Public Road Acce	ess:	Route 2/2	
Quadrangle:	New Martinsville 7.5'	Generally used fa	rm name:	Ula F. Nelson	
Watershed:	French Creek (Ohio River)				

Pursuant to West Virginia Code § 22-6A-7(b), every permit application filed under this section shall be on a form as may be prescribed by the secretary, shall be verified and shall contain the following information: (14) A certification from the operator that (i) it has provided the owners of the surface described in subdivisions (1), (2) and (4), subsection (b), section ten of this article, the information required by subsections (b) and (c), section sixteen of this article; (ii) that the requirement was deemed satisfied as a result of giving the surface owner notice of entry to survey pursuant to subsection (a), section ten of this article six-a; or (iii) the notice requirements of subsection (b), section sixteen of this article were waived in writing by the surface owner; and Pursuant to West Virginia Code § 22-6A-11(b), the applicant shall tender proof of and certify to the secretary that the notice requirements of successful tender te

Pursuant to West Virginia Code § 22-6A, the Operator has attached proof to this Notice Certification that the Operator has properly served the required parties with the following: *PLEASE CHECK ALL THAT APPLY	OOG OFFICE USE ONLY
□ 1. NOTICE OF SEISMIC ACTIVITY or ■ NOTICE NOT REQUIRED BECAUSE NO SEISMIC ACTIVITY WAS CONDUCTED	RECEIVED/ NOT REQUIRED
■ 2. NOTICE OF ENTRY FOR PLAT SURVEY or $\Box$ NO PLAT SURVEY WAS CONDUCTED	RECEIVED
<ul> <li>3. NOTICE OF INTENT TO DRILL or INOTICE NOT REQUIRED BECAUSE NOTICE OF ENTRY FOR PLAT SURVEY WAS CONDUCTED or</li> <li>WRITTEN WAIVER BY SURFACE OWNER</li> </ul>	RECEIVED/ NOT REQUIRED
(PLEASE ATTACH)	
4. NOTICE OF PLANNED OPERATION	□ RECEIVED
■ 5. PUBLIC NOTICE	RECEIVED
■ 6. NOTICE OF APPLICATION	□ RECEIVED

#### **Required Attachments:**

The Operator shall attach to this Notice Certification Form all Notice Forms and Certifications of Notice that have been provided to the required parties and/or any associated written waivers. For the Public Notice, the operator shall attach a copy of the Class II Legal Advertisement with publication date verification or the associated Affidavit of Publication. The attached Notice Forms and Certifications of Notice shall serve as proof that the required parties have been noticed as required under West Virginia Code § 22-6A. Pursuant to West Virginia Code § 22-6A-11(b), the Certification of Notice to the person may be made by affidavit of person for the required parties, the return receipt card or other postal receipt for certified mailing.

APR 17 2018

WV Department of Environ 00/14/5/2018 WW-6AC (1/12)

#### Certification of Notice is hereby given:

THEREFORE, I Amy L. Miller Multiplication, have read and understand the notice requirements within West Virginia Code § 22-6A. I certify that as required under West Virginia Code § 22-6A, I have served the attached copies of the Notice Forms, identified above, to the required parties through personal service, by registered mail or by any method of delivery that requires a receipt or signature confirmation. I certify under penalty of law that I have personally examined and am familiar with the information submitted in this Notice Certification and all attachments, and that based on my inquiry of those individuals immediately responsible for obtaining the information, I believe that the information is true, accurate and complete. I am aware that there are significant penalties for submitting false information, including the possibility of fine and imprisonment.

Well Operator:	Tug Hill Operating, LLC	Address:	380 Southpointe Boulevard, Plaza II, Suite 200
By:	Amy L. Miller		Canonsburg, PA 15317
Its:	Permitting Specialist - Appalachia Region	Facsimile:	724-338-2030
Telephone:	724-749-8388	Email:	amiller@tug-hillop.com
Telephone:	724-749-8388	Email:	amiller@tug-hillop.com
			13 13 APRIL 2018

COMMON WEATH & SFEMNSYLVANIA	Subscribed and sworn before me this day of APRIL 2018
NOTARIAL SEAL MAUREEN A STEAD Notary Public	Maurun A Hary Notary Public
CECIL TWP, WASHINGTON COUNTY My Commission Expires Jan 28, 2019	My Commission Expires 1/28/19

#### Oil and Gas Privacy Notice:

The Office of Oil and Gas processes your personal information, such as name, address and telephone number, as part of our regulatory duties. Your personal information may be disclosed to other State agencies or third parties in the normal course of business or as needed to comply with statutory or regulatory requirements, including Freedom of Information Act requests. Our office will appropriately secure your personal information. If you have any questions about our use or your personal information, please contact DEP's Chief Privacy Officer at <u>depprivacyofficer@wv.gov</u>.

Office of Oil and Gas APR 17 2018

47 051 02037

WV Department of Environmental Protection

WW-6A
(9-13)

API NO. 47-	130	'- C	,203	7

OPERATOR WE	ELL NO.	Weller 5HM
Well Pad Name:	Lily	

## STATE OF WEST VIRGINIA DEPARTMENT OF ENVIRONMENTAL PROTECTION, OFFICE OF OIL AND GAS <u>NOTICE OF APPLICATION</u>

Notice Time Requirement: notice shall be provided no later than the filing date of permit application.

Date of Notice: 4/10/2018 Date Permit Application Filed: 4/13/2018

PERMIT FOR ANY	CERTIFICATE OF APPROVAL FOR THE
WELL WORK	CONSTRUCTION OF AN IMPOUNDMENT OR PIT

Delivery method pursuant to West Virginia Code § 22-6A-10(b)

PERSONAL	REGISTERED	METHOD OF DELIVERY THAT REQUIRES A
SERVICE	MAIL	RECEIPT OR SIGNATURE CONFIRMATION

Pursuant to W. Va. Code § 22-6A-10(b) no later than the filing date of the application, the applicant for a permit for any well work or for a certificate of approval for the construction of an impoundment or pit as required by this article shall deliver, by personal service or by registered mail or by any method of delivery that requires a receipt or signature confirmation, copies of the application, the erosion and sediment control plan required by section seven of this article, and the well plat to each of the following persons: (1) The owners of record of the surface of the tract on which the well is or is proposed to be located; (2) The owners of record of the surface tract or tracts overlying the oil and gas leasehold being developed by the proposed well work, if the surface tract is to be used for roads or other land disturbance as described in the erosion and sediment control plan submitted pursuant to subsection (c), section seven of this article; (3) The coal owner, operator or lessee, in the event the tract of land on which the well proposed to be drilled is located [sic] is known to be underlain by one or more coal seams; (4) The owners of record of the surface tract or tracts overlying the oil and gas leasehold being developed by the proposed well work, if the surface tract is to be used for the placement, construction, enlargement, alteration, repair, removal or abandonment of any impoundment or pit as described in section nine of this article; (5) Any surface owner or water purveyor who is known to the applicant to have a water well, spring or water supply source located within one thousand five hundred feet of the center of the well pad which is used to provide water for consumption by humans or domestic animals; and (6) The operator of any natural gas storage field within which the proposed well work activity is to take place. (c)(1) If more than three tenants in common or other co-owners of interests described in subsection (b) of this section hold interests in the lands, the applicant may serve the documents required upon the person described in the records of the sheriff required to be maintained pursuant to section eight, article one, chapter eleven-a of this code. (2) Notwithstanding any provision of this article to the contrary, notice to a lien holder is not notice to a landowner, unless the lien holder is the landowner. W. Va. Code R. § 35-8-5.7.a requires, in part, that the operator shall also provide the Well Site Safety Plan ("WSSP") to the surface owner and any water purveyor or surface owner subject to notice and water testing as provided in section 15 of this rule.

Application Notice WSSP Notice E&S Plan Notice Well Plat Notice is hereby provided to:

SURFACE OWNER(s)	COAL OWNER OR LESSEE	
Name: Ula F. Nelson	Name: PPG Industries, Inc.	_
Address: 7101 W. Yale Avenue, Unit # 3703	Address: One PPG Place	
Denvier, CO 80227	Pittsburgh, PA 15272 *See attached list	
Name: Carl L. Coffield, Sr. and Lana R. Coffield	COAL OPERATOR	RECEIVED
Address: 970 Allendale Avenue	Name:	Office of Oil and Gas
Akron, OH 44036	Address:	- APR 1 7 2018
SURFACE OWNER(s) (Road and/or Other Disturbance)		- AFK 1 / 2010
Name: PPG Industries, Inc.	SURFACE OWNER OF WATER WELL	MA/ Department of
Address: One PPG Place	AND/OR WATER PURVEYOR(s)	WV Department of Environmental Protection
Pittsburgh, PA 15272	Name: Ula F. Nelson	_
Name: Ula F. Nelson	Address: 7101 W. Yale Avenue, Unit #3703	
Address: 7101 W. Yale Avenue, Unit # 3703	Denver, CO 80227	
Denver, CO 80227 *See attached list	OPERATOR OF ANY NATURAL GAS STO	RAGE FIELD
□ SURFACE OWNER(s) (Impoundments or Pits)	Name:	_
Name:	Address:	_
Address:		_
	*Please attach additional forms if necessary	

API NO. 47-057 - 02037 OPERATOR WELL NO. Weller 5HM Well Pad Name: uly

Notice is hereby given:

Pursuant to West Virginia Code § 22-6A-10(b), notice is hereby given that the undersigned well operator has applied for a permit for well work or for a certificate of approval for the construction of an impoundment or pit.

#### This Notice Shall Include:

Pursuant to W. Va. Code § 22-6A-10(b), this notice shall include: (1) copies of the application; (2) the erosion and sediment control plan required by section seven of this article; and (3) the well plat.

Pursuant to W. Va. Code § 22-6A-10(f), this notice shall include: (1) a statement of the time limits for filing written comments; (2) who may file written comments; (3) the name and address of the secretary for the purpose of filing the comments and obtaining additional information; and (4) a statement that the persons may request, at the time of submitting written comments, notice of the permit decision and a list of persons qualified to test water.

Pursuant to W. Va. Code R. § 35-8-5.7.a, the operator shall provide the Well Site Safety Plan to the surface owner and any water purveyor or surface owner subject to notice and water testing as provided in section 15 of this rule.

Pursuant to W. Va. Code R. § 35-8-15.2.c, this notice shall: (1) contain a statement of the surface owner's and water purveyor's right to request sampling and analysis; (2) advise the surface owner and water purveyor of the rebuttable presumption for contamination or deprivation of a fresh water source or supply; advise the surface owner and water purveyor that refusal to allow the operator to conduct a pre-drilling water well test constitutes a method to rebut the presumption of liability; (3) advise the surface owner and water purveyor of his or her independent right to sample and analyze any water supply at his or her own expense; advise the surface owner and water purveyor whether or not the operator will utilize an independent laboratory to analyze any sample; and (4) advise the surface owner and or water purveyor that he or she can obtain from the Chief a list of water testing laboratories in the subject area capable of and qualified to test water supplies in accordance with standard acceptable methods.

Additional information related to horizontal drilling may be obtained from the Secretary, at the WV Department of Environmented of Oil and Gas Protection headquarters, located at 601 57<sup>th</sup> Street, SE, Charleston, WV 25304 (304-926-0450) or by visiting <u>www.dep.wv.gov/oil-</u> and-gas/pages/default.aspx.

#### Well Location Restrictions

# WV Department of

Pursuant to W. Va. Code § 22-6A-12, Wells may not be drilled within two hundred fifty feet measured horizontally from any existing Protection water well or developed spring used for human or domestic animal consumption. The center of well pads may not be located within six hundred twenty-five feet of an occupied dwelling structure, or a building two thousand five hundred square feet or larger used to house or shelter dairy cattle or poultry husbandry. This limitation is applicable to those wells, developed springs, dwellings or agricultural buildings that existed on the date a notice to the surface owner of planned entry for surveying or staking as provided in section ten of this article or a notice of intent to drill a horizontal well as provided in subsection (b), section sixteen of this article was provided, whichever occurs first, and to any dwelling under construction prior to that date. This limitation may be waived by written consent of the surface owner transmitted to the department and recorded in the real property records maintained by the clerk of the county commission for the county in which such property is located. Furthermore, the well operator may be granted a variance by the secretary from these distance restrictions upon submission of a plan which identifies the sufficient measures, facilities or practices to be employed during well site construction, drilling and operations. The variance, if granted, shall include terms and conditions the department requires to ensure the safety and protection of affected persons and property. The terms and conditions may include insurance, bonding and indemnification, as well as technical requirements. (b) No well pad may be prepared or well drilled within one hundred feet measured horizontally from any perennial stream, natural or artificial lake, pond or reservoir, or a wetland, or within three hundred feet of a naturally reproducing trout stream. No well pad may be located within one thousand feet of a surface or ground water intake of a public water supply. The distance from the public water supply as identified by the department shall be measured as follows: (1) For a surface water intake on a lake or reservoir, the distance shall be measured from the boundary of the lake or reservoir. (2) For a surface water intake on a flowing stream, the distance shall be measured from a semicircular radius extending upstream of the surface water intake. (3) For a groundwater source, the distance shall be measured from the wellhead or spring. The department may, in its discretion, waive these distance restrictions upon submission of a plan identifying sufficient measures, facilities or practices to be employed during well site construction, drilling and operations to protect the waters of the state. A waiver, if granted, shall impose any permit conditions as the secretary considers necessary. (c) Notwithstanding the foregoing provisions of this section, nothing contained in this section prevents an operator from conducting the activities permitted or authorized by a Clean Water Act Section 404 permit or other approval from the United States Army Corps of Engineers within any waters of the state or within the restricted areas referenced in this section. (d) The well location restrictions set forth in this section shall not apply to any well on a multiple well pad if at least one of the wells was permitted prior to the effective date of this article, (e) The secretary shall, by December 31, 2012, report to the Legislature on the noise, light, dust and volatile organic compounds generated by the drilling of horizontal wells as they relate to the well location restrictions regarding occupied dwelling structures pursuant to this section. Upon a finding, if any, by the secretary that the well location restrictions regarding occupied dwelling structures are inadequate or otherwise require alteration to address the items

APINO. 47-051. 0203 OPERATOR WELL NO. Weller 5HM Well Pad Name: Lily

examined in the study required by this subsection, the secretary shall have the authority to propose for promulgation legislative rules establishing guidelines and procedures regarding reasonable levels of noise, light, dust and volatile organic compounds relating to drilling horizontal wells, including reasonable means of mitigating such factors, if necessary.

# Water Well Testing:

Pursuant to West Virginia Code § 22-6A-10(d), notification shall be made, with respect to surface landowners identified in subsection (b) or water purveyors identified in subdivision (5), subsection (b) of this section, of the opportunity for testing their water well. The operator shall provide an analysis to such surface landowner or water purveyor at their request.

# Water Testing Laboratories:

Pursuant to West Virginia Code § 22-6A-10(i), persons entitled to notice pursuant to subsection (b) of this section may contact the department to ascertain the names and locations of water testing laboratories in the subject area capable and qualified to test water supplies in accordance with standard accepted methods. In compiling that list of names the department shall consult with the state Bureau for Public Health and local health departments. A surface owner and water purveyor has an independent right to sample and analyze any water supply at his or her own expense. The laboratory utilized by the operator shall be approved by the agency as being certified and capable of performing sample analyses in accordance with this section.

# Rebuttable Presumption for Contamination or Deprivation of a Fresh Water Source or Supply:

W. Va. Code § 22-6A-18 requires that (b) unless rebutted by one of the defenses established in subsection (c) of this section, in any action for contamination or deprivation of a fresh water source or supply within one thousand five hundred feet of the center of the well pad for horizontal well, there is a rebuttable presumption that the drilling and the oil or gas well or either was the proximate cause of the contamination or deprivation of the fresh water source or supply. (c) In order to rebut the presumption of liability established in subsection (b) of this section, the operator must prove by a preponderance of the evidence one of the following defenses: (1) The pollution existed prior to the drilling or alteration activity as determined by a predrilling or prealteration water well test. (2) The landowner or water purveyor refused to allow the operator access to the property to conduct a predrilling or prealteration water well test. (3) The water supply is not within one thousand five hundred feet of the well. (4) The pollution occurred more than six months after completion of drilling or alteration activities. (5) The pollution occurred as the result of some cause other than the drilling or alteration activity. (d) Any operator electing to preserve its defenses under subdivision (1), subsection (c) of this section shall retain the services of an independent certified laboratory to conduct the predrilling or prealteration water well test. A copy of the results of the test shall be submitted to the department and the surface owner or water purveyor in a manner prescribed by the secretary. (e) Any operator shall replace the water supply of an owner of interest in real property who obtains all or part of that owner's supply of water for domestic, agricultural, industrial or other legitimate use from an underground or surface source with a comparable water supply where the secretary determines that the water supply has been affected by contamination, diminution or interruption proximately caused by the oil or gas operation, unless waived in writing by that owner. (f) The secretary may order the operator conducting the oil or gas operation to: (1) Provide an emergency drinking water supply within twenty-four hours; (2) Provide temporary water supply within seventy-two hours; (3) Within thirty days begin activities to establish a permanent water supply or submit a proposal to the secretary outlining the measures and timetables to be used in establishing a permanent supply. The total time in providing a permanent water supply may not exceed two years. If the operator demonstrates that providing a permanent replacement water supply cannot be completed within two years, the secretary may extend the time frame on case-by-case basis; and (4) Pay all reasonable costs incurred by the real property owner in securing a water supply. (g) A person as described in subsection (b) of this section aggrieved under the provisions of subsections (b), (e) or (f) of this section may seek relief in court... (i) Notwithstanding the denial of the operator of responsibility for the damage to the real property owner's water supply or the status of any appeal on determination of liability for the damage to the real property owner's water supply, the operator may not discontinue providing the required water service until authorized to do so by the secretary or a court of competent jurisdiction.

# Written Comment:

Pursuant to West Virginia Code § 22-6A-11(a), all persons described in subsection (b), section ten of this article may file written comments with the secretary as to the location or construction of the applicant's proposed well work within thirty days after the application is filed with the secretary. All persons described in West Virginia Code § 22-6A-10(b) may file written comments as to the location or construction of the applicant's proposed well work to the Secretary at:

Chief, Office of Oil and Gas Department of Environmental Protection 601 57<sup>th</sup> St. SE Charleston, WV 25304 (304) 926-0450

APR 17 2018

WV Department of Environmental Protection

Such persons may request, at the time of submitting written comments, notice of the permit decision and a list of persons qualified to test water. NOTE: YOU ARE NOT REQUIRED TO FILE ANY COMMENT.

API NO. 47- 057 - 0	2037
OPERATOR WELL NO.	Weller 5HM
Well Pad Name: Lily	

#### Time Limits and Methods for Filing Comments.

The law requires these materials to be served on or before the date the operator files its Application. You have **THIRTY (30) DAYS** after the filing date to file your comments. Comments must be filed in person or received in the mail by the Chief's office by the time stated above. You may call the Chief's office to be sure of the date. Check with your postmaster to ensure adequate delivery time or to arrange special expedited handling. If you have been contacted by the well operator and you have signed a "voluntary statement of no objection" to the planned work described in these materials, then the permit may be issued at any time.

Pursuant to West Virginia Code § 22-6A-11(c)(2), Any objections of the affected coal operators and coal seam owners and lessees shall be addressed through the processes and procedures that exist under sections fifteen, seventeen and forty, article six of this chapter, as applicable and as incorporated into this article by section five of this article. The written comments filed by the parties entitled to notice under subdivisions (1), (2), (4), (5) and (6), subsection (b), section ten of this article shall be considered by the secretary in the permit issuance process, but the parties are not entitled to participate in the processes and proceedings that exist under sections fifteen, seventeen or forty, article six of this chapter, as applicable and as incorporated into this article by section five of this article.

#### **Comment Requirements**

Your comments must be in writing and include your name, address and telephone number, the well operator's name and well number and the approximate location of the proposed well site including district and county from the application. You may add other documents, such as sketches, maps or photographs to support your comments.

Disclaimer: All comments received will be placed on our web site http://www.dep.wv.gov/oil-and-gas/Horizontal-

<u>Permits/Pages/default.aspx</u> and the applicant will automatically be forwarded an email notice that such comments have been submitted. The applicant will be expected to provide a response to comments submitted by any surface owner, water purveyor or natural gas storage operator noticed within the application.

#### Permit Denial or Condition

The Chief has the power to deny or condition a well work permit. Pursuant to West Virginia Code § 22-6A-8(d), the permit may not be issued or be conditioned, including conditions with respect to the location of the well and access roads prior to issuance if the director determines that:

- (1) The proposed well work will constitute a hazard to the safety of persons;
- (2) The plan for soil erosion and sediment control is not adequate or effective;
- (3) Damage would occur to publicly owned lands or resources: or
- (4) The proposed well work fails to protect fresh water sources or supplies.

A permit may also be denied under West Virginia Code § 22-6A-7(k), the secretary shall deny the issuance of a permit if the secretary determines that the applicant has committed a substantial violation of a previously issued permit for a horizontal well, including the applicable erosion and sediment control plan associated with the previously issued permit, or a substantial violation of one or more of the rules promulgated under this article, and in each instance has failed to abate or seek review of the violation within the time prescribed by the secretary pursuant to the provisions of subdivisions (1) and (2), subsection (a), section five of this article and the rules promulgated hereunder, which time may not be unreasonable.

Pursuant to West Virginia Code § 22-6A-10(g), any person entitled to submit written comments to the secretary pursuant to subsection (a), section eleven of this article, shall also be entitled to receive from the secretary a copy of the permit as issued or a copy of the order modifying or denying the permit if the person requests receipt of them as a part of the written comments submitted concerning the permit application. Such persons may request, at the time of submitting written comments, notice of the permit decision and a list of persons qualified to test water.

RECEIVED Office of Oil and Gas

APR 1 7 2018

WV Department of Environmental Protection

API NO. 47-051-	0	2037	
OPERATOR WELL NO	).	Weller 5HM	
and the second sec			

Well Pad Name: Lity

### Notice is hereby given by:

Telephone: 724-749-8388	
Email: amiller@tug-hillcp.com	any Shellen

Address: 360 Southpointe Boulevard, Plaza II, Suite 200 Canonsburg, PA 15317 Facsimile: 724-338-2030

#### **Oil and Gas Privacy Notice:**

The Office of Oil and Gas processes your personal information, such as name, address and telephone number, as part of our regulatory duties. Your personal information may be disclosed to other State agencies or third parties in the normal course of business or as needed to comply with statutory or regulatory requirements, including Freedom of Information Act requests. Our office will appropriately secure your personal information. If you have any questions about our use or your personal information, please contact DEP's Chief Privacy Officer at <u>depprivacyofficer@wv.gov</u>.

COMMONWEALTH OF PENNSYLVANIA NOTARIAL SEAL MAUREEN A STEAD Notary Public CECIL TWP, WASHINGTON COUNTY My Commission Expires Jan 28, 2019

Subscribed and sworn before		of APRIL 2018
Mauren A S	tead	Notary Public
My Commission Expires	1/281	119

RECEIVED Office of Oil and Gas

APR 1 7 2018

WV Department of Environmental Protection

06/15/2018

Environmental Protection

APR 2 7 2016

HECEIVED Office of Oil and Gos

the state

 $(a,b) \in \mathcal{A}_{2}^{(n)}$ 

 $(1, 1, 2, 2, 3, 5) \in \mathbb{R}^{2}$  is  $(1, 2, 3, 5) \in \mathbb{R}^{2}$  . The set of  $(1, 2, 3, 5) \in \mathbb{R}^{2}$  is the set of  $(1, 2, 3, 5) \in \mathbb{R}^{2}$  .

• •

A. I. Sid

110

3

13 M. -

REPLE SUID

1.2

COMMONWEALTH OF PENHSYLVANIA NOTARIAL SEAL ŝ MAUREEN A STEAD Notary Public CECIL TWP, WASHINGTON COUNTY My Commission Expires Jan 28, 2019 a characterization in agents, e pas

ever an haar oo wu

10.17

Same PANE

345 8

2.77.7

:

47 051 02037

# WW-6A Notice of Application Attachment

# Weller 5HM

#### Surface Owner(s) Access Road

PPG Industries, LLC One PPG Place Pittsburgh, PA 15272

# **Coal Owner or Lessee (Well Pad)**

Appalachian Power Company P.O. Box 16428 Columbus, OH 43216-6428

Betty Knowles 1230 Elm Street Mountain Home, ID 83647

William L. Litman 15 Linden Avenue Wheeling, WV 26003

Vicki Lynn Wood 1204 Center Street Moundsville, WV 26041

Aaron D. Litman 67 Olive Street Moundsville, WV 26041

Klova Morris 1681 Rivermont Road Columbus, OH 43223

Reva Junne Icard 319 7<sup>th</sup> Street Moundsville, WV 26041

Professional Land Resources, LLC P.O. Box 965 Dellslow, WV 26531

> RECEIVED Office of Oil and Gas

APR 1 7 2018

WV Department of Environmental Protection 06/15/2018

47051 02037

WW-6A

Supplement Pg. 1A

Tug Hill Operating, LLC 380 Southpointe BLVD, Suite 200 Canonsburg, PA 15317

# WATER WELL REPORT

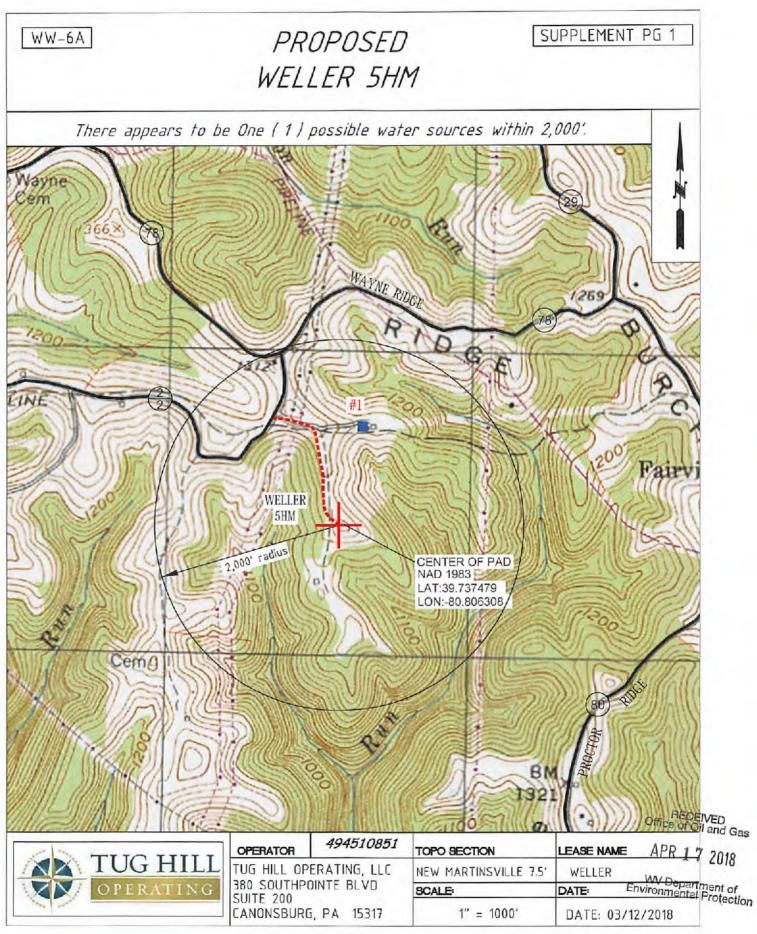
Well:WELLER No. 5HMDistrict:FranklinCounty:MarshallState:WV

There appears to be one (1) possible water source within 2,000 feet of the above referenced well location.

Topo spot #1	
TM 28 Par.6	
Ula F. Nelson	
303-502-7711(C)	
7101 W. Yale Ave.	
Unit #3703	
Denver, CO 80227	

RECEIVED Office of Oil and Gas APR 1 7 2018 WV Department of Environmental Protection

# 4705102037



entry

# STATE OF WEST VIRGINIA DEPARTMENT OF ENVIRONMENTAL PROTECTION, OFFICE OF OIL AND GAS <u>NOTICE OF ENTRY FOR PLAT SURVEY</u>

Notice Time Requirement: Notice shall be provided at least SEVEN (7) days but no more than FORTY-FIVE (45) days prior to

Date of Notice: 12/5/2017 Date of Planned Entry: 12/12/2017

Delivery method pursuant to West Virginia Code § 22-6A-10a

PERSONAL SERVICE REGISTERED MAIL METHOD OF DELIVERY THAT REQUIRES A RECEIPT OR SIGNATURE CONFIRMATION

Pursuant to West Virginia Code § 22-6A-10(a), Prior to filing a permit application, the operator shall provide notice of planned entry on to the surface tract to conduct any plat surveys required pursuant to this article. Such notice shall be provided at least seven days but no more than forty-five days prior to such entry to: (1) The surface owner of such tract; (2) to any owner or lessee of coal seams beneath such tract that has filed a declaration pursuant to section thirty-six, article six, chapter twenty-two of this code; and (3) any owner of minerals underlying such tract in the county tax records. The notice shall include a statement that copies of the state Erosion and Sediment Control Manual and the statutes and rules related to oil and gas exploration and production may be obtained from the Secretary, which statement shall include contact information, including the address for a web page on the Secretary's web site, to enable the surface owner to obtain copies from the secretary.

#### Notice is hereby provided to:

SUR	FACE OWNER(s)	COAL OWNER OR LESSEE
Name: U	a F. Nelson (Pad and Access Road)	Name: 'See attached list
Address:	P.O. Box 27439	Address:
	Denver, CO 80227	
Name: Ca	arl L. Coffield, Sr. and Lana R. Coffield (Pad and Access Road)	
and the second	970 Allendale Avenue	MINERAL OWNER(s)
	Akron, OH 44036	Name: "See attached list
Name: PI	PG Industries, Inc. (Access Road)	Address:
Address:	One PPG Place	
	Pittsburgh, PA 15272	*please attach additional forms if necessary

#### Notice is hereby given:

Pursuant to West Virginia Code § 22-6A-10(a), notice is hereby given that the undersigned well operator is planning entry to conduct a plat survey on the tract of land as follows:

State:	West Virginia	Approx. Latitude & Longitude:	39.7374506; -80.8064532	
County:	Marshall	Public Road Access:	Wells Hill Road - County Route 2/2	
District:	Franklin	Watershed:	HUC-10: French Creek - Ohio River	
Quadrangle:	New Martinsville 7.5"	Generally used farm name:	Nelson, Ula F.	

Copies of the state Erosion and Sediment Control Manual and the statutes and rules related to oil and gas exploration and production may be obtained from the Secretary, at the WV Department of Environmental Protection headquarters, located at 601 57<sup>th</sup> Street, SE, Charleston, WV 25304 (304-926-0450). Copies of such documents or additional information related to horizontal drilling may be obtained from the Secretary by visiting <u>www.dep.wv.gov/oil-and-gas/pages/default.aspx</u>.

Notice is here	by given by:			RECEIVED
Well Operator:	Tug Hill Operating, LLC	Address:	380 Southpointe Boulevard, Plaza II, Suite 200	RECEIVED Office of Oil and Gas
Telephone:	724-749-8388		Canonsburg, PA 15317	APR 1 7 2018
Email:	amiller@tug-hillop.com	Facsimile:	724-338-2030	11 1 2018
				11

#### Oil and Gas Privacy Notice:

WV Department of Environmental Protection

The Office of Oil and Gas processes your personal information, such as name, address and telephone number, as part of our regulatory duties. Your personal information may be disclosed to other State agencies or third parties in the normal course of business or as needed to comply with statutory or regulatory requirements, including Freedom of Information Act requests. Our office will appropriately secure your personal information. If you have any questions about our use or your personal information, please contact DEP's Chief Privacy Officer at <u>deprivacyofficer@wv.gov</u>.

entry

# STATE OF WEST VIRGINIA DEPARTMENT OF ENVIRONMENTAL PROTECTION, OFFICE OF OIL AND GAS NOTICE OF ENTRY FOR PLAT SURVEY

Notice Time Requirement: Notice shall be provided at least SEVEN (7) days but no more than FORTY-FIVE (45) days prior to

Date of Notice:	12/19/2017	Date of Planned Entry: 12/26/2017	

Delivery method pursuant to West Virginia Code § 22-6A-10a

PERSONAL	□ REGISTERED	METHOD OF DELIVERY THAT REQUIRES A
SERVICE	MAIL	RECEIPT OR SIGNATURE CONFIRMATION

Pursuant to West Virginia Code § 22-6A-10(a). Prior to filing a permit application, the operator shall provide notice of planned entry on to the surface tract to conduct any plat surveys required pursuant to this article. Such notice shall be provided at least seven days but no more than forty-five days prior to such entry to: (1) The surface owner of such tract; (2) to any owner or lessee of coal seams beneath such tract that has filed a declaration pursuant to section thirty-six, article six, chapter twenty-two of this code; and (3) any owner of minerals underlying such tract in the county tax records. The notice shall include a statement that copies of the state Erosion and Sediment Control Manual and the statutes and rules related to oil and gas exploration and production may be obtained from the Secretary, which statement shall include contact information, including the address for a web page on the Secretary's web site, to enable the surface owner to obtain copies from the secretary.

#### Notice is hereby provided to:

SUR	FACE OWNER(s)	COAL OWNER OR LESSEE
Name: Ula F. Nelson (Pad and Access Road)		Name: "See attached list
Address:	P.O. Box 27439	Address:
	Denver, CO 80227	
Name: Ca	rl L. Coffield, Sr. and Lana R. Coffield (Pad and Access Road)	
Address:	970 Allendale Avenue	MINERAL OWNER(s)
	Akron, OH 44036	Name: *See attached list
Name: PF	PG Industries, Inc. (Access Road)	Address:
Address:	One PPG Place	
	Pittsburgh, PA 15272	*please attach additional forms if necessary

#### Notice is hereby given:

Pursuant to West Virginia Code § 22-6A-10(a), notice is hereby given that the undersigned well operator is planning entry to conduct a plat survey on the tract of land as follows:

est Virginia	Approx. Latitude & Longitude:	39.7374506; -80.8064532	
rshall	Public Road Access:	Wells Hill Road - County Route 2/2	
inklin	Watershed:	HUC-10: French Creek - Ohio River	
w Martinsville 7.5'	Generally used farm name:	Nelson, Ula F.	_
1	rshall nklin	rshall Public Road Access: nklin Watershed:	rshall Public Road Access: Wells Hill Road - County Route 2/2 nklin Watershed: HUC-10: French Creek - Ohio River

Copies of the state Erosion and Sediment Control Manual and the statutes and rules related to oil and gas exploration and production may be obtained from the Secretary, at the WV Department of Environmental Protection headquarters, located at 601 57th Street, SE, Charleston, WV 25304 (304-926-0450). Copies of such documents or additional information related to horizontal drilling may be obtained from the Secretary by visiting www.dep.wv.gov/oil-and-gas/pages/default.aspx.

# Notice is hereby given by:

Well Operator:	Tug Hill Operating, LLC	Address:	380 Southpointe Boulevard, Plaza II, Suite 200	Office of Oil ED
Telephone:	724-749-8388		Canonsburg, PA 15317	A Do
Email:	amiller@tug-hillop.com	Facsimile:	724-338-2030	APR 17 2018
				-010

WV Department of Oil and Gas Privacy Notice: The Office of Oil and Gas processes your personal information, such as name, address and telephone number, as part of our regulatory ection duties. Your personal information may be disclosed to other State agencies or third parties in the normal course of business or as needed to comply with statutory or regulatory requirements, including Freedom of Information Act requests. Our office will appropriately secure your personal information. If you have any questions about our use or your personal information, please contact DEP's Chief Privacy Officer at depprivacyofficer@wv.gov.

47051 02037

# WW-6A3 Attachment

# Weller 5HM

#### Mineral Owner (s) Well Pad

Ula F. Nelson P.O. Box 27439 Denver, CO 80227

Betty Knowles 1230 Elm Street Mountain Home, ID 83647

William L. Litman 15 Linden Avenue Wheeling, WV 26003

Vicki Lynn Wood 1204 Center Street Moundsville, WV 26041

# Coal Owner or Lessee(s) Well Pad

Appalachian Power Company P.O. Box 16428 Columbus, OH 43216-6428

Ula F. Nelson P.O. Box 27439 Denver, CO 80227

Betty Knowles 1230 Elm Street Mountain Home, ID 83647

William L. Litman 15 Linden Avenue Wheeling, WV 26003

Vicki Lynn Wood 1204 Center Street Moundsville, WV 26041 Aaron D. Litman 67 Olive Street Moundsville, WV 26041

Reva June Icard 379 7<sup>th</sup> Street Moundsville, WV 26041

Klova Ann Morris 1681 Rivermont Road Columbus, OH 43223

Professional Land Resources, LLC P.O. Box 965 Dellslow, WV 26531

Aaron D. Litman 67 Olive Street Moundsville, WV 26041

Reva June Icard 379 7<sup>th</sup> Street Moundsville, WV 26041

Klova Ann Morris 1581 Wyandotte Road Columbus, OH 43212

Professional Land Resources, LLC P.O. Box 965 Dellslow, WV 26531

> RECEIVED Office of Oil and Gas

APR 1 7 2018

WV Department of Environmental Protection



# STATE OF WEST VIRGINIA DEPARTMENT OF ENVIRONMENTAL PROTECTION, OFFICE OF OIL AND GAS NOTICE OF PLANNED OPERATION

Notice Time Requirement: notice shall be provided no later than the filing date of permit application. Date of Notice: 04/10/2018 Date Permit Application Filed: 04/13/2018

Delivery method pursuant to West Virginia Code § 22-6A-16(c)

CERTIFIED MAIL	HAND	
RETURN RECEIPT REQUESTED	DELIVERY	

Pursuant to W. Va. Code § 22-6A-16(c), no later than the date for filing the permit application, an operator shall, by certified mail return receipt requested or hand delivery, give the surface owner whose land will be used for the drilling of a horizontal well notice of the planned operation. The notice required by this subsection shall include: (1) A copy of this code section; (2) The information required to be provided by subsection (b), section ten of this article to a surface owner whose land will be used in conjunction with the drilling of a horizontal well; and (3) A proposed surface use and compensation agreement containing an offer of compensation for damages to the surface affected by oil and gas operations to the extent the damages are compensable under article six-b of this chapter. (d) The notices required by this section shall be given to the surface owner at the address listed in the records of the sheriff at the time of notice.

#### Notice is hereby provided to the SURFACE OWNER(s)

(at the address listed in the records of the sheriff at the time of notice):

Name: Ula F. Nelson	Name: Carl L. Coffield, Sr. and Lana R. Coffield	
Address: 7101 Yale Avenue, Unit # 3703	Address: 970 Allendale Avenue	
Denver, CO 80227	Akron, OH 44036	

# Notice is hereby given:

Pursuant to West Virginia Code § 22-6A-16(c), notice is hereby given that the undersigned well operator has developed a planned operation on the surface owner's land for the purpose of drilling a horizontal well on the tract of land as follows:

State:	West Virginia	UTM NAD 83	Easting:	516,586.81
County:	Marshall	- UTMINAD 85	Northing:	4,398,632.81
District:	Franklin	Public Road Acc	ess:	Route 2/2
Quadrangle:	New Martinsville 7.5	Generally used f	arm name:	Ula F. Nelson
Watershed:	Fish Creek (Ohio River)			

#### This Notice Shall Include:

Pursuant to West Virginia Code § 22-6A-16(c), this notice shall include: (1)A copy of this code section; (2) The information required to be provided by W. Va. Code § 22-6A-10(b) to a surface owner whose land will be used in conjunction with the drilling of a horizontal well; and (3) A proposed surface use and compensation agreement containing an offer of compensation for damages to the surface affected by oil and gas operations to the extent the damages are compensable under article six-b of this chapter. Additional information related to horizontal drilling may be obtained from the Secretary, at the WV Department of Environmental Protection headquarters, located at 601 57<sup>th</sup> Street, SE, Charleston, WV 25304 (304-926-0450) or by visiting <u>www.dep.wv.gov/oil-and-gas/pages/default.aspx</u>.

Well Operator:	Tug Hill Operating, LLC	Address:	380 Southpointe Boulevard, Plaza II, Suite 300	
Telephone:	724-749-8388		Canonsburg, PA 15317	
Email:	amiller@tug-hillop.com	Facsimile:	724-338-2030	-

#### Oil and Gas Privacy Notice:

The Office of Oil and Gas processes your personal information, such as name, address and telephone number, as part of our regulatory duties. Your personal information may be disclosed to other State agencies or third parties in the normal course of business or as needed to comply with statutory or regulatory requirements, including Freedom of Information Act requests. Our office will appropriately secure your personal information. If you have any questions about our use or your personal information, please contact DEP's Chief Privacy Officer at depprivacyofficer@wv.gov.

APR 1 7 2018

WV Department of Environmental Protection

47 051 02037



WEST VIRGINIA DEPARTMENT OF TRANSPORTATION

**Division of Highways** 1900 Kanawha Boulevard East • Building Five • Room 110 Charleston, West Virginia 25305-0430 • (304) 558-3505

Thomas J. Smith, P. E. Secretary of Transportation/ **Commissioner of Highways** 

December 7, 2017

James A. Martin, Chief Office of Oil and Gas Department of Environmental Protection 601 57<sup>th</sup> Street, SE Charleston, WV 25304

Subject: DOH Permits for the Lily Well Pad, Marshall County

# Weller 5HM Well Site

Dear Mr. Martin,

**Jim Justice** 

Governor

This well site will be accessed from Permit #06-2012-0131 transferred to Tug Hill Operating for access to the State Road for a well site located off of Marshall County Route 2/2 SLS.

The operator has signed a DISTRICT WIDE OIL AND GAS ROAD MAINTENANCE BONDING AGREEMENT and provided the required Bond. This operator is currently in compliance with the DOH OIL AND GAS POLICY dated January 3, 2012.

Very Truly Yours,

Dany K. Clayton

Gary K. Clayton, P.E. **Regional Maintenance Engineer** Central Office O&G Coordinator

Jonathan White Cc: **Tug Hill Operating** CH, OM, D-6 File

RECEIVED Office of Oil and Gas

APR 1 7 2018

WV Department of Environmental Protection 06/15/2018



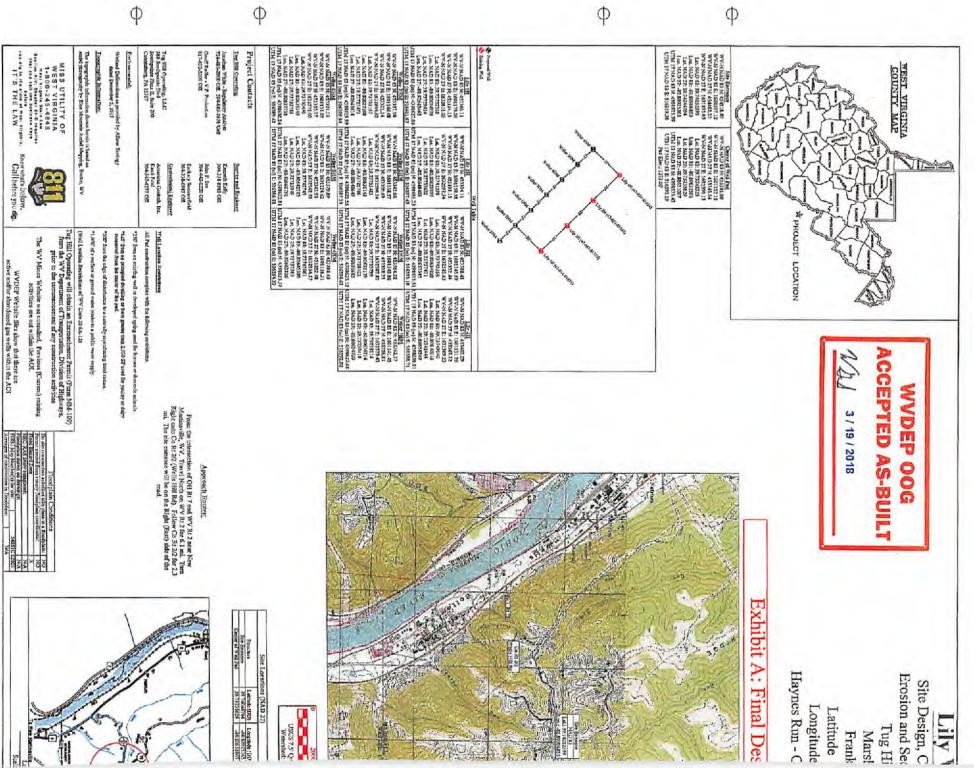
# PLANNED ADDITIVES TO BE USED IN FRACTURING OR STIMULATION

Well No. Weller 5HM			
PRODUCT NAME:	CHEMICAL DESCRIPTION:	PRODUCT USE:	HAZARDOUS COMPONENT:
GBW-20C	Hemicellulase Breaker	Breaker - Water	None
ALPHA 1427		Biocide	Glutaraldehyde – CAS#000111-30-8 Quatemary ammonium chloride CAS# 007173-51-5 Alky dimethyl benzyl ammonium Chloride (C12-16) – CAS#068424-85-1 Ethanol – CAS# 000064-17-5 Water – CAS# 007732-18-5
FRAC SAND	Silica Sand (various Mesh sizes)	Proppant	Crystalline silica (quartz) CAS# 14808-60-7
S-8C, Sand	Silica Sand (100 mesh)	Sand	Silica – CAS# 14808-60-7
GW-3LDF		Gellant - Water	Petroleum Distillate Blend – Proprietary, (Not Associated with Diesel Fuel) Guar gum – CAS# 009000-30-0
FRW-18		Friction Reducer	Hydrotreated light distillate CAS# 064742-47-8
Scaletrol		Scale Inhibitor	Ethylene glycol – CAS# 000107-21-1 Diethylene glycol – CAS# 000111-46-6

RECEIVED Office of Oil and Gas

APR 1 7 2018

MV Department of Environmental Protection



φ

