

west virginia department of environmental protection

Office of Oil and Gas 601 57th Street, S.E. Charleston, WV 25304 (304) 926-0450 fax: (304) 926-0452

Austin Caperton, Cabinet Secretary www.dep.wv.gov

Tuesday, October 23, 2018 WELL WORK PERMIT Horizontal 6A / New Drill

TUG HILL OPERATING, LLC 380 SOUTHPOINTE BLVD

CANONSBURG, PA 15317

Re: Permit approval for WOODFORD 3HM 47-051-02115-00-00

This well work permit is evidence of permission granted to perform the specified well work at the location described on the attached pages and located on the attached plat, subject to the provisions of Chapter 22 of the West Virginia Code of 1931, as amended, and all rules and regulations promulgated thereunder, and to any additional specific conditions and provisions outlined in the pages attached hereto. Notification shall be given by the operator to the Oil and Gas Inspector at least 24 hours prior to the construction of roads, locations, and/or pits for any permitted work. In addition, the well operator shall notify the same inspector 24 hours before any actual well work is commenced and prior to running and cementing casing. Spills or emergency discharges must be promptly reported by the operator to 1-800-642-3074 and to the Oil and Gas Inspector.

Please be advised that form WR-35, Well Operators Report of Well Work is to be submitted to this office within 90 days of completion of permitted well work, as should form WR-34 Discharge Monitoring Report within 30 days of discharge of pits, if applicable. Failure to abide by all statutory and regulatory provisions governing all duties and operations hereunder may result in suspension or revocation of this permit and, in addition, may result in civil and/or criminal penalties being imposed upon the operators.

Per 35 CSR 4-5.2.g this permit will expire in two (2) years from the issue date unless permitted well work is commenced. If there are any questions, please feel free to contact me at (304) 926-0450.

James A. Martin

Operator's Well Number
Farm Name:WOODFORD 3HM
CNX RCPC, LLCU.S. WELL NUMBER:
Horizontal 6A47-051-02115-00-00Date Issued:10/23/2018

Chief hoff.

Promoting a healthy environment.

API Number:

PERMIT CONDITIONS 4705102115

West Virginia Code § 22-6A-8(d) allows the Office of Oil and Gas to place specific conditions upon this permit. Permit conditions have the same effect as law. Failure to adhere to the specified permit conditions may result in enforcement action.

CONDITIONS

- This proposed activity may require permit coverage from the United States Army Corps of Engineers (USACE). Through this permit, you are hereby being advised to consult with USACE regarding this proposed activity.
- 2. If the operator encounters an unanticipated void, or an anticipated void at an unanticipated depth, the operator shall notify the inspector within 24 hours. Modifications to the casing program may be necessary to comply with W. Va. Code § 22-6A-5a (12), which requires drilling to a minimum depth of thirty feet below the bottom of the void, and installing a minimum of twenty (20) feet of casing. Under no circumstance should the operator drill more than one hundred (100) feet below the bottom of the void or install less than twenty (20) feet of casing below the bottom of the void.
- 3. When compacting fills, each lift before compaction shall not be more than 12 inches in height, and the moisture content of the fill material shall be within limits as determined by the Standard Proctor Density test of the actual soils used in specific engineered fill, ASTM D698, Standard Test Method for Laboratory Compaction Characteristics of Soil Using Standard Effort, to achieve 95 % compaction of the optimum density. Each lift shall be tested for compaction, with a minimum of two tests per lift per acre of fill. All test results shall be maintained on site and available for review.
- 4. Operator shall install signage per § 22-6A-8g (6) (B) at all source water locations included in their approved water management plan within 24 hours of water management plan activation.
- 5. Oil and gas water supply wells will be registered with the Office of Oil and Gas and all such wells will be constructed and plugged in accordance with the standards of the Bureau for Public Health set forth in its Legislative rule entitled *Water Well Regulations*, 64 C.S.R. 19. Operator is to contact the Bureau of Public Health regarding permit requirements. In lieu of plugging, the operator may transfer the well to the surface owner upon agreement of the parties. All drinking water wells within fifteen hundred feet of the water supply well shall be flow tested by the operator upon request of the drinking well owner prior to operating the water supply well.
- 6. Pursuant to the requirements pertaining to the sampling of domestic water supply wells/springs the operator shall, no later than thirty (30) days after receipt of analytical data provide a written copy to the Chief and any of the users who may have requested such analyses.
- 7. 24 hours prior to the initiation of the completion process the operator shall notify the Chief or his designee.
- 8. During the completion process the operator shall monitor annular pressures and report any anomaly noticed to the chief or his designee immediately.
- 9. If any explosion or other accident causing loss of life or serious personal injury occurs in or about a well or well work on a well, the well operator or its contractor shall give notice, stating the particulars of the explosion or accident, to the oil and gas inspector and the Chief, within 24 hours of said accident.
- 10. During the casing and cementing process, in the event cement does not return to the surface, the oil and gas inspector shall be notified within 24 hours.

API Number: ______ 4705102115 PERMIT CONDITIONS

11. The operator shall provide to the Office of Oil and Gas the dates of each of the following within 30 days of their occurrence: completion of construction of the well pad, commencement of drilling, cessation of drilling, sending an email to DEPOOGNotify@wv.gov.

API NO. 47-051 -OPERATOR WELL NO. Woodford 3HM Well Pad Name Woodford 2 4 4

5

WW-6B (04/15)

<u>STATE OF WEST VIRGINIA</u> <u>DEPARTMENT OF ENVIRONMENTAL PROTECTION, OFFICE OF OIL AND GAS</u> <u>WELL WORK PERMIT APPLICATION</u>

1) Well Opera	tor: Tug Hi	II Operating	LLC	494510851	Marshall	Franklin	Powhatan Point 7
				Operator ID	County	District	Quadrangle
2) Operator's	Well Numbe	r: Woodford	ЗНМ	Well P	ad Name: Woo	odford	
3) Farm Name	/Surface Ow	mer: CNX R	CPC, LI	LC Public Ro	oad Access: Bu	rch Ridge Ro	oad (County Route 29)
4) Elevation, c	urrent groun	d: 1250'	1	Elevation, propose	d post-construc	tion: 1233.	51
5) Well Type	(a) Gas	x	_ Oil _	Un	derground Stor	age	
	Other						
	(b)If Gas	Shallow	x	Deep			
		Horizontal	<u>x</u>			Vigle	3
6) Existing Pa	d: Yes or No	No			_	8/01	
· · · · · · · · · · · · · · · · · · ·	0			icipated Thickness ' - 6371', thickness of	· · · · · · · · · · · · · · · · · · ·		pressure of 3800 psi.
8) Proposed To	otal Vertical	Depth: 647	1'				
9) Formation a	t Total Verti	cal Depth:	Ononda	ga			
10) Proposed	Fotal Measur	ed Depth:	15,666'				
11) Proposed I	Horizontal Lo	eg Length:	8,401.58	8'			
12) Approxima	ate Fresh Wa	ater Strata De	pths:	70' ; 805'			
13) Method to	Determine F	resh Water D	Depths:	Use shallow offset wells to determine de	epest freshwaler. Or determine usi	ng predrill tests, tosting while	drilling or petrophysical avaluation of resistivity
14) Approxima	ate Saltwater	Depths: 1,7	740'				
15) Approxim	ate Coal Sear	m Depths: S	ewickle	y Coal - 701' and	Pittsburgh Co	oal - 799'	
16) Approxim	ate Depth to	Possible Voi	d (coal n	nine, karst, other):	None		
17) Does Prop directly overly					N	o <u>x</u>	
(a) If Yes, pr	ovide Mine I	Info: Name					
		Depth	:				
		Seam:					RECEIVED Office of Oil and Gas
		Owner	r:				AUG 1 4 2018
							WV Department of Environmental Protection

API NO. 47- 051 -OPERATOR WELL NO. Woodford 3HM

Well Pad Name: Woodford 4705 902115

CASING AND TUBING PROGRAM

TYPE	Size (in)	<u>New</u> <u>or</u> <u>Used</u>	Grade	<u>Weight per ft.</u> (lb/ft)	<u>FOOTAGE: For</u> <u>Drilling (ft)</u>	INTERVALS: Left in Well (ft)	CEMENT: Fill-up (Cu. Ft.)/CTS
Conductor	30"	NEW	BW	BW	120'	120'	259ft^3(CTS)
Fresh Water	13 3/8"	NEW	J55	54.5#	905'	905'	979ft^3(CTS)
Coal	13 3/8"	NEW	J55	54.5#	905'	905'	979ft^3(CTS)
Intermediate	9 5/8"	NEW	J55	36#	2700'	2700'	893ft^3(CTS)
Production	5 1/2"	NEW	P110	20#	15,666'	15,666'	3998ft^3(CTS)
Tubing	2 3/8"	NEW	N80	4.7#	6,795'		
Liners							
	,					08/8/18	

TYPE Wall Anticipated Cement Wellbore **Burst Pressure** Cement Max. Internal Yield Thickness Size (in) Diameter (in) (psi) Type Pressure (psi) (cu. ft./k) (in) Conductor 30" 36" 1,866 CLASS A 1.2 1.0 2,333 Fresh Water 1.2 2,192 13 3/8" 17.5" .33 2,740 **SEE#24** Coal 17.5" .33 2,192 **SEE #24** 1.2 13 3/8" 2,740 Intermediate 1.19 9 5/8" 12 1/4" .352 2,816 **SEE #24** 3,520 Production **SEE #24** 1.17/1.19 10,112 87/8 83/4 .361 12,640 5 1/2" Tubing .19 11,200 8,960 2 3/8" Liners

PACKERS

Kind:	N/A	RECEIVED Office of Oil and Gas
Sizes:	N/A	AUG 14'2018
Depths Set:	N/A	WV Department of Environmental Protection

WW-6B (04/15)

18)

WW-6B (10/14)

API NO. 47- 051	-
OPERATOR W Well Pac Nam	ELL NO. Woodford 3HM
vveli maorivaun	
	8 18/18

19) Describe proposed well work, including the drilling and plugging back of any pilot hole:

Drill through the Marcellus tagging less than 100' from the top of the Onondata to get depths and log data. Plug back to proposed kick off point. Drill the horizontal section to planned and proposed TD. Run casing and cement to surface. Run Bond Log from app. 60 deg to surface. Make clean out run and stimulate.

20) Describe fracturing/stimulating methods in detail, including anticipated max pressure and max rate:

Well to be completed with approximately 21,000,000 lb. proppant and 324,675 barrels of water. Max rate = 80bpm; max psi = 9,000#.

21) Total Area to be disturbed, including roads, stockpile area, pits, etc., (acres): 44.34 acres

22) Area to be disturbed for well pad only, less access road (acres): 6.01 acres

23) Describe centralizer placement for each casing string:

Will run 3 centralizers on surface casing at equal distance. Intermediate will have 1 centralizer every other joint. Production casing will have one centralizer every other joint in lateral, one centralizer every joint through curve, one centralizer every other joint to surface.

24) Describe all cement additives associated with each cement type:

*See attachment

25) Proposed borehole conditioning procedures:

Will circulate a minimum of 3 hours at TD, short trip to curve, circulate bottoms up, check for flow, POOH.

AUG 1 4 2018

WV Department of Environmental Protection

*Note: Attach additional sheets as needed.



Tug Hill Operating, LLC Casing and Cement Program

Woodford-3HM

	Casing							
	String	Grade	Bit Size	Depth (Measured)	Cement Fill Up			
Conductor	30"	BW	36"	120'	CTS			
Surface	13 3/8"	J55	17 1/2"	905'	CTS			
Intermediate	9 5/8"	J55	12 1/4"	2,707'	CTS			
Production	5 1/2"	CYHP110	8 7/8 x 8 3/4	15,666'	CTS			

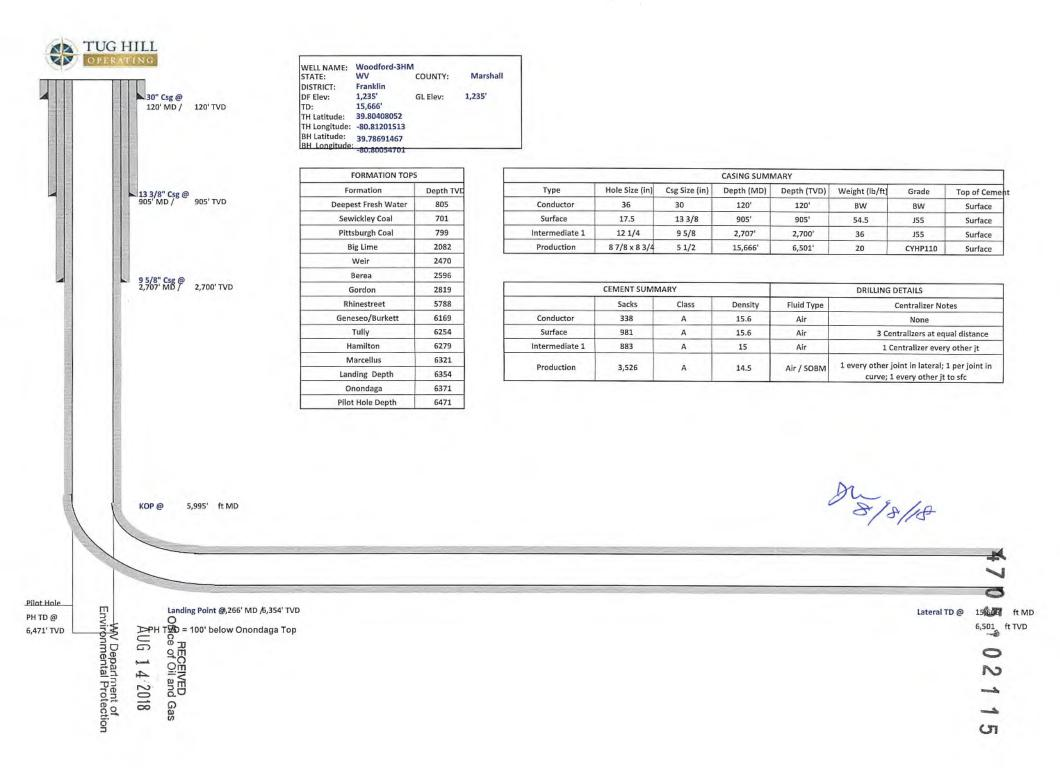
Cement

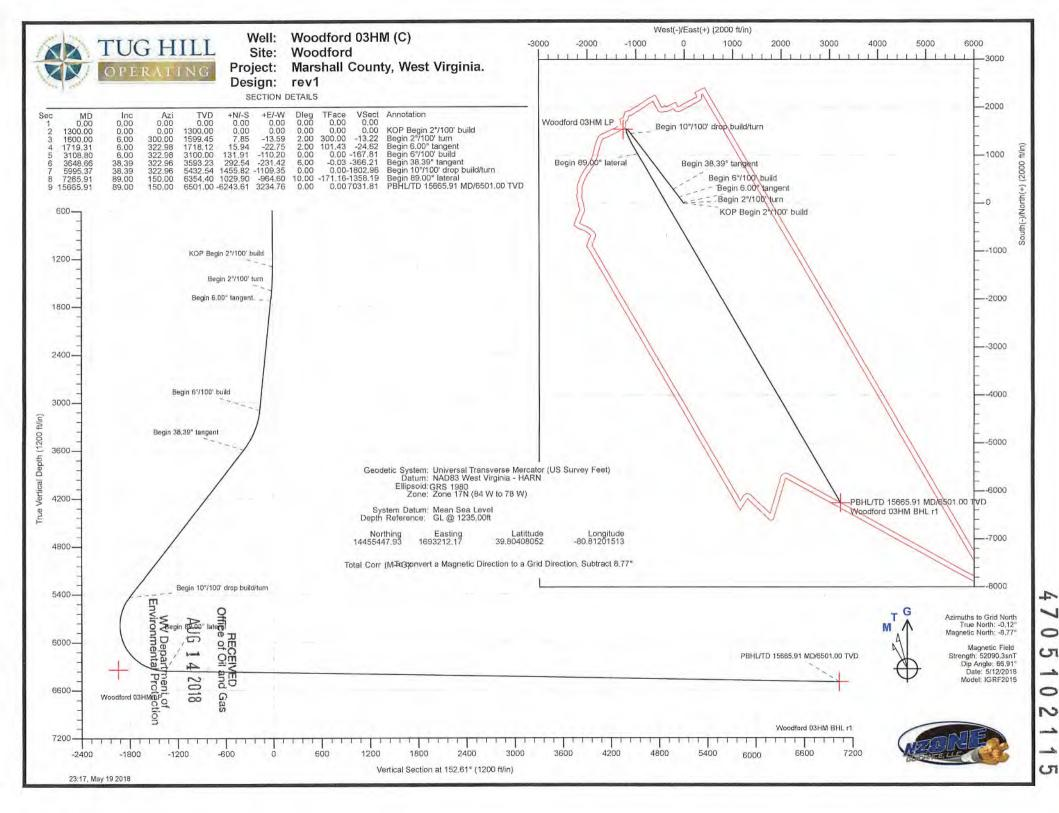
Conductor:	Premium NE-1 + 2% bwoc CaC12 + 46.5% Fresh Water – Conductor Cement mixed at 15.6 ppg, Y=1.2
Surface:	Premium NE-1 + 2% bwoc CaC12 + 46.5% Fresh Water - Surface Cement mixed at 15.6 ppg, Y=1.2
Intermediate:	Premium NE-1 + 1% bwoc CaC12 + 46.5% Fresh Water – Intermediate Cement mixed at 15.6 ppg, Y=1.19
Kick Off Plug:	Class H Cement + 1% CD-32 + .7% Sodium Metasilicate + .1% R-3 + .75 gal/100sk FP-13L - KOP Plug
Production:	50:50 Poz: Premium NE-1 + .1% bwoc ASA-301 + 60lb/sk ASCA-1 + .35% bwoc BA-10A + .25% bwoc MPA- 170, 44 lb sack + .5% bwoc R-3 + .75 gals/100sk FP-13L – Production Cement mixed at 15.2ppg, Y = 1.19

RECEIVED Office of Oil and Gas

AUG 1 4 2018

WV Department of Environmental Protection







Planning Report - Geographic

4705 + 02115

Company: Project: Site: Vell: Vellbore: Design:	DB_Jul2216dt_v14 Tug Hill Operating LLC Marshall County, West Virginia. Woodford Woodford 03HM (C) Original Hole rev1				Local Co-ordinate Reference:Well Woodford 03HM (C)TVD Reference:GL @ 1235.00ftMD Reference:GL @ 1235.00ftNorth Reference:GridSurvey Calculation Method:Minimum Curvature						
Project	Marshal	I County, West	t Virginia.								
Map System: Geo Datum: Map Zone:	NAD83 W	Transverse M Vest Virginia - H I (84 W to 78 V		urvey Feet)	System Datu	ım:	Mea	an Sea Level			
Site	Woodfor	rd		an diano a			and the second				
Site Position: From: Position Uncertai	Lat/L	-	Northi Eastin .00 ft Slot R			471.78 usft 217.70 usft 13-3/16 "	Latitude: Longitude: Grid Converge	nce:		39.80414597 -80.81199526 0.12 °	
Well	Woodfor	d 03HM (C)				0 00 M	a state and the				
Well Position Position Uncertain	+N/-S +E/-W		0.00 ft Ea	orthing: sting: ellhead Elevat		4,455,447.93 1,693,212.17	usft Long	ude: jitude: ind Level:		39.80408052 -80.81201513 1,235.00 ft	
Position oncertain	ity		0.00 11 11				Gibt			1,200,000 1	
Wellbore	Origina	I Hole									
Magnetics	Mod	del Name	Sample		Declinat (°)		Dip Ar (°)	1	(1	Strength nT)	
		IGRF2015		5/12/2018		-8.65		66.91	52,0	090.28078775	
	- Andrews										
Design	rev1						_				
Audit Notes:	rev1		Phase	a. E	PLAN	Tie	On Depth:		0.00		
Audit Notes: Version:	rev1	Þ	Phase Phase		PLAN +N/-S		On Depth:		0.00		
Audit Notes: Version:	rev1	D	Phase Pepth From (T\ (ft)		PLAN +N/-S (ft)	+E	On Depth: :/-W ft)	Dire	0.00 ection (°)		
Design Audit Notes: Version: Vertical Section:	rev1	D	epth From (T)		+N/-S	+E (Dire (ction		
Audit Notes: Version: Vertical Section: Plan Survey Tool Depth From (ft)	Program Depth (ft)	Date	(Wellbore)		+N/-S (ft)	+E (:/-W ft)	Dire (ction (°)		
Audit Notes: Version: Vertical Section: Plan Survey Tool Depth From (ft)	Program Depth (ft)	Date To Survey	(Wellbore)		+N/-S (ft) 0.00 Tool Name MWD	+E (2/-W ft) .00	Dire (ction (°)		
Audit Notes: Version: Vertical Section: Plan Survey Tool Depth From (ft) 1 0. Plan Sections Measured	Program Depth (ft)	Date To Survey	(Wellbore)		+N/-S (ft) 0.00 Tool Name MWD	+E (2/-W ft) .00	Dire (ction (°)	Target	
Audit Notes: Version: Vertical Section: Plan Survey Tool Depth From (ft) 1 0. Plan Sections Measured Depth Ir	Program Depth (ft) 00 15,6	Date To Survey 65.91 rev1 (O Azimuth	Vertical Depth From (TV (ft) 0.00 5/19/2018 (Wellbore) riginal Hole)	/D) +N/-S	+N/-S (ft) 0.00 Tool Name MWD MWD - Standa	+E ((0.	E/-W ft) .00 Remarks Build Rate	Dire (15: Turn Rate	rction °) 2.61 TFO (°)	RECEIVED	
Audit Notes: Version: Vertical Section: Plan Survey Tool Depth From (ft) 1 0. Plan Sections Measured Depth Ir (ft) Ir 0.00 1,300.00	Program Depth (ft) 00 15,6 nclination (°) 0.00 0.00	Date To Survey 65.91 rev1 (O Azimuth (°)	Vertical Depth (ft) 0.00 5/19/2018 (Wellbore) riginal Hole) Vertical Depth (ft) 0.00 1,300.00	/D) +N/-S (ft) 0.00 0.00	+N/-S (ft) 0.00 Tool Name MWD MWD - Standa +E/-W (ft) 0.00 0.00	+E ((0. 0. 0. 0. 0.00 0.00 0.00	E/-W ft) .00 Remarks Build Rate (°/100ft) 0.00 0.00	Dire (152 152 152 152 152 152 152 152 (*/100ft) 0.00 0.00	TFO (°) 0.00 ¹ 0.00	RECEIVED Office of Oil and Ga	
Audit Notes: Version: Vertical Section: Plan Survey Tool Depth From (ft) 1 0. Plan Sections Measured Depth Ir (ft) Ir 0.00 1,300.00 1,600.00	Program Depth (ft) 00 15,6 nclination (°) 0.00 0.00 6,00	Date 1 To 5 Survey 65.91 rev1 (O Azimuth (°) 0.00 0.00 300.00	Vertical Depth (ft) 0.00 5/19/2018 (Wellbore) riginal Hole) Vertical Depth (ft) 0.00 1,300.00 1,599.45	/D) +N/-S (ft) 0.00 0.00 7.85	+N/-S (ft) 0.00 Tool Name MWD MWD - Standa +E/-W (ft) 0.00 0.00 -13.59	+E ((0. 0. 0. 0. 0. 0.00 0.00 2.00	E/-W ft) .00 Remarks Build Rate (*/100ft) 0.00 0.00 2.00	Dire (152 152 152 152 152 152 152 (*/100ft) 0.00 0.00 0.00 0.00	TFO (°) 0.00 0.00 300.00	RECEIVED	
Audit Notes: /ersion: /ertical Section: Plan Survey Tool Depth From (ft) 1 0. Plan Sections Measured Depth Ir (ft) Ir 0.00 1,300.00 1,600,00 1,719.31	Program Depth (ft) 00 15,6 nclination (°) 0.00 0.00 6.00 6.00 6.00	Date 1 To 5 Survey 65.91 rev1 (O Azimuth (°) 0.00 0.00 300.00 322.98	Vertical Depth (ft) 0.00 5/19/2018 (Wellbore) riginal Hole) Vertical Depth (ft) 0.00 1,300.00 1,599.45 1,718.12	/D) +N/-S (ft) 0.00 0.00 7.85 15.94	+N/-S (ft) 0.00 Tool Name MWD MWD - Standa +E/-W (ft) 0.00 0.00 -13.59 -22.75	+E ((0. 0. 0. 0. 0. 0.00 0.00 0.00 2.00 2	E/-W ft) .00 Remarks Build Rate (*/100ft) 0.00 0.00 2.00 0.00	Dire (15: 15: 15: 15: 15: 15: 15: 15: 15: 15:	TFO (°) 0.00 0.00 0.00 10143	RECEIVED Office of Oil and Ga AUG 1 4 2018	
Audit Notes: /ersion: /ertical Section: Plan Survey Tool Depth From (ft) 1 0. Plan Sections Measured Depth Ir (ft) Ir 0.00 1,300.00 1,600.00 1,719.31 3,108.80	Program Depth (ft) 00 15,6 nclination (°) 0.00 0.00 6.00 6.00 6.00 6.00	Date 5 To Survey 65.91 rev1 (O Azimuth (°) 0.00 0.00 300.00 322.98 322.98	Vertical Depth (ft) 0.00 5/19/2018 (Wellbore) riginal Hole) Vertical Depth (ft) 0.00 1,300.00 1,599.45 1,718.12 3,100.00	/D) +N/-S (ft) 0.00 0.00 7.85 15.94 131.91	+N/-S (ft) 0.00 Tool Name MWD MWD - Standa +E/-W (ft) 0.00 0.00 -13.59 -22.75 -110.20	+E ((0. 0. 0. 0. 0. 0.00 2.00 2.00 2.00 0.00	E/-W ft) .00 Remarks Build Rate (*/100ft) 0.00 0.00 2.00 0.00 0.00	Dire (15: 15: 7 7 7 7 7 7 7 7 7 7 7 7 7 7 7 7 7 7 7	TFO (°) 2.61 TFO (°) 0.00 0.00 300.00 101.43 0.00	RECEIVED Office of Oil and Ga AUG 1 4 2018	
Audit Notes: Version: Vertical Section: Plan Survey Tool Depth From (ft) 1 0. Plan Sections Measured Depth Ir (ft) 0.00 1,300.00 1,600.00 1,719.31 3,108.80 3,648.66	Program Depth (ft) 00 15,6 nclination (°) 0.00 0.00 6.00 6.00 6.00 6.00 38.39	Date 5 To Survey 65.91 rev1 (O Azimuth (°) 0.00 0.00 300.00 322.98 322.98 322.96	Vertical Depth (ft) 0.00 5/19/2018 (Wellbore) riginal Hole) Vertical Depth (ft) 0.00 1,300.00 1,599.45 1,718.12 3,100.00 3,593.23	/D) +N/-S (ft) 0.00 0.00 7.85 15.94 131.91 292.54	+N/-S (ft) 0.00 Tool Name MWD MWD - Standa +E/-W (ft) 0.00 0.00 -13.59 -22.75 -110.20 -231.42	+E ((0. 0. 0. 0. 0. 0.00 2.00 2.00 2.00 0.00 6.00	E/-W ft) .00 Remarks Build Rate (*/100ft) 0.00 0.00 2.00 0.00 0.00 0.00 0.00 0.0	Dire (152 152 152 152 152 152 152 152 152 152	TFO (°) 2.61 TFO (°) 0.00 ¹ 0.00 300.00 101.43 0.00 -0.03	RECEIVED Office of Oil and Ga	
Audit Notes: Version: Vertical Section: Plan Survey Tool Depth From (ft) 1 0. Plan Sections Measured Depth Ir (ft) Ir 0.00 1,300.00 1,600.00 1,719.31 3,108.80	Program Depth (ft) 00 15,6 nclination (°) 0.00 0.00 6.00 6.00 6.00 6.00	Date 5 To Survey 65.91 rev1 (O Azimuth (°) 0.00 0.00 300.00 322.98 322.98	Vertical Depth (ft) 0.00 5/19/2018 (Wellbore) riginal Hole) Vertical Depth (ft) 0.00 1,300.00 1,599.45 1,718.12 3,100.00	/D) +N/-S (ft) 0.00 0.00 7.85 15.94 131.91	+N/-S (ft) 0.00 Tool Name MWD MWD - Standa +E/-W (ft) 0.00 0.00 -13.59 -22.75 -110.20	+E ((0. 0. 0. 0. 0. 0.00 2.00 2.00 2.00 0.00	E/-W ft) .00 Remarks Build Rate (*/100ft) 0.00 0.00 2.00 0.00 0.00	Dire (15: 15: 7 7 7 7 7 7 7 7 7 7 7 7 7 7 7 7 7 7 7	TFO (°) 2.61 TFO (°) 0.00 0.00 300.00 101.43 0.00	RECEIVED Office of Oil and Ga AUG 1 4 2018	



Planning Report - Geographic

4705102115

DB_Jul2216dt_v14 Local Co-ordinate Reference: Well Woodford 03HM (C) Database: Company: Tug Hill Operating LLC GL @ 1235.00ft **TVD Reference:** Project: Marshall County, West Virginia. MD Reference: GL @ 1235.00ft Site: Woodford North Reference: Grid Well: Woodford 03HM (C) Survey Calculation Method: Minimum Curvature Wellbore: Original Hole rev1 Design:

Planned Survey

leasured Depth (ft)	Inclination (°)	Azimuth (°)	Vertical Depth (ft)	+N/-S (ft)	+E/-W (ft)	Map Northing (usft)	Map Easting (usft)	Latitude	Longitude
0.00	0.00	0.00	0.00	0.00	0.00	14,455,447.93	1,693,212.17	39.80408052	-80.812015
100.00	0.00	0.00	100.00	0.00	0.00	14,455,447.93	1,693,212.17	39.80408052	-80.812015
200.00	0.00	0.00	200.00	0.00	0.00	14,455,447.93	1,693,212.17	39.80408052	-80.812015
300.00	0.00	0.00	300.00	0.00	0.00	14,455,447.93	1,693,212.17	39.80408052	-80.812015
400.00	0.00	0.00	400.00	0.00	0.00	14,455,447.93	1,693,212.17	39.80408052	-80.812015
500.00	0.00	0.00	500.00	0.00	0.00	14,455,447.93	1,693,212.17	39.80408052	-80.812015
	0.00	0.00	600.00	0.00	0.00	14,455,447.93	1,693,212.17	39.80408052	-80.812015
600.00			700.00	0.00	0.00	14,455,447.93	1,693,212.17	39.80408052	-80.81201
700.00	0.00	0.00			0.00	and the second	1,693,212.17	39.80408052	-80.81201
800.00	0.00	0.00	800.00	0.00		14,455,447.93	the second s	39.80408052	-80.81201
900.00	0.00	0.00	900.00	0.00	0.00	14,455,447.93	1,693,212.17		
1,000.00	0.00	0.00	1,000.00	0.00	0.00	14,455,447.93	1,693,212.17	39.80408052	-80.81201
1,100.00	0.00	0.00	1,100.00	0.00	0.00	14,455,447.93	1,693,212.17	39.80408052	-80.81201
1,200.00	0.00	0.00	1,200.00	0.00	0.00	14,455,447.93	1,693,212.17	39.80408052	-80.81201
1,300.00	0.00	0.00	1,300.00	0.00	0.00	14,455,447.93	1,693,212.17	39.80408052	-80.81201
KOP Beg	jin 2°/100' bui	ld							
1,400.00	2.00	300.00	1,399.98	0.87	-1.51	14,455,448.80	1,693,210.66	39.80408293	-80.81202
1,500.00	4.00	300.00	1,499.84	3.49	-6.04	14,455,451.42	1,693,206.13	39.80409014	-80.81203
1,600.00	6.00	300.00	1,599.45	7.85	-13.59	14,455,455.78	1,693,198.58	39.80410215	-80.81206
	/100' turn								
1,700.00	5.94	319,32	1,698.92	14.38	-21.49	14,455,462.31	1,693,190.68	39.80412014	-80,81209
1,719.31	6.00	322.98	1,718.12	15.94	-22.75	14,455,463.88	1,693,189.42	39.80412444	-80.81209
		022.00	1,710,12	10.01			010001000000		
	00° tangent	000.00	1,798.37	22.68	-27.83	14,455,470.61	1,693,184.35	39.80414296	-80.81211
1,800.00	6.00	322.98					1,693,178.05	39.80416592	-80.81213
1,900.00	6.00	322.98	1,897.83	31.02	-34.12	14,455,478.96		39,80418888	-80.81215
2,000.00	6.00	322.98	1,997.28	39,37	-40.41	14,455,487.30	1,693,171.76		-80.81218
2,100.00	6.00	322.98	2,096.73	47.72	-46.71	14,455,495.65	1,693,165.46	39.80421183	-80.81210
2,200.00	6.00	322.98	2,196.18	56.06	-53.00	14,455,503.99	1,693,159.17	39.80423479	
2,300.00	6.00	322.98	2,295.63	64.41	-59.29	14,455,512.34	1,693,152.88	39.80425774	-80.81222
2,400.00	6.00	322.98	2,395.09	72.75	-65.59	14,455,520.69	1,693,146.58	39.80428070	-80.81224
2,500.00	6.00	322.98	2,494.54	81.10	-71.88	14,455,529.03	1,693,140.29	39,80430366	-80.81227
2,600.00	6.00	322.98	2,593.99	89.45	-78.17	14,455,537.38	1,693,134.00	39.80432661	-80.81229
2,700.00	6.00	322.98	2,693.44	97.79	-84.47	14,455,545.72	1,693,127.70	39.80434957	-80.81231
2,800.00	6.00	322.98	2,792.90	106.14	-90.76	14,455,554.07	1,693,121.41	39.80437253	-80.81233
2,900.00	6.00	322.98	2,892.35	114.48	-97.05	14,455,562.41	1,693,115.12	39.80439548	-80.81235
3,000.00		322.98	2,991.80	122.83	-103.35	14,455,570.76	1,693,108.82	39.80441844	-80.81238
3,100.00	6.00	322.98	3,091.25	131.17	-109.64	14,455,579.11	1,693,102.53	39.80444139	-80.81240
3,108.80	6.00	322.98	3,100.00	131,91	-110.20	14,455,579.84	1,693,101.98	39.80444341	-80.81240
	/100' build								
3,200.00		322.97	3,190.11	142.96	-118.53	14,455,590.89	1,693,093.64	39.80447382	-80.81243
3,200.00		322.96	3,286.89	162.90	-133.58	14,455,610.84	1,693,078.59	39.80452867	-80.81248
3,400.00		322.96	3,380,54	190.81	-154.64	14,455,638.74	1,693,057,53	39.80460543	-80.81256
		322.96	3,470.01	226.37	-181.48	14,455,674.31	1,693,030.69	39.80470325	-80.81265
3,500.00		322.96	3,554.34	269.21	-213.80	14,455,717.14	1,692,998.37	39.80482107	-80.81277
3,600.00				292.54	-213.60	14,455,740.48	1,692,980.76	39.80488526	-80.81283
3,648.66		322.96	3,593.23	202.04	-201.42	14,400,140,40	1,002,000.70	00.00400020	00.01200
	8.39° tangent				050.05		4 000 004 55	20 20405502	-80.81290
3,700.00		322.96	3,633.47	317.99	-250.62	14,455,765.93	1,692,961.55	39.80495526	
3,800.00		322.96	3,711.85	367.56	-288.03	14,455,815.50	1,692,924.14	39.80509161	-80.81303
3,900.00		322.96	3,790.22	417.13	-325.45	14,455,865.07	1,692,886.73	39.80522796	-80,81317
4,000.00		322.96	3,868.60	466.71	-362.86	14,455,914.64	1,692,849.31	39.80536430	-80.81330
4,100.00	38.39	322.96	3,946.98	516.28	-400.27	14,455,964.21	1,692,811.90	39.80550065	-80.81343
4,200.00	38.39	322.96	4,025.36	565.85	-437.68	14,456,013.78	1,692,774.49	39.80563700	-80.81356
4,300.00	38.39	322.96	4,103.74	615.42	-475.09	14,456,063.35	1,692,737.08	39.80577335	-80.81370
4,400.00	38.39	322.96	4,182.12	664.99	-512.50	14,456,112.92	1,692,699.67	RECEIVE 00590969	-80,81383
4,500.00	38.39	322.96	4,260.49	714.56	-549.91	14,456,162.49	1,692,662016	ce of Oibarad604604	-80.81396

AUG 1 4 2018 COMPASS 5000.14 Build 85



4705 + 02115

DB_Jul2216dt_v14 Well Woodford 03HM (C) Database: Local Co-ordinate Reference: Tug Hill Operating LLC Company: GL @ 1235.00ft TVD Reference: Marshall County, West Virginia. Project: GL @ 1235.00ft MD Reference: Site: Woodford Grid North Reference: Woodford 03HM (C) Minimum Curvature Well: Survey Calculation Method: Original Hole Wellbore: rev1 Design:

Planned Survey

leasured Depth (ft)	Inclination (°)	Azimuth (°)	Vertical Depth (ft)	+N/-S (ft)	+E/-W (ft)	Map Northing (usft)	Map Easting (usft)	Latitude	Longitude
4,600.00	38,39	322,96	4,338.87	764.13	-587.33	14,456,212.06	1,692,624.85	39.80618239	-80.814100
4,700,00	38.39	322.96	4,417.25	813.70	-624.74	14,456,261.63	1,692,587.43	39.80631873	-80,814233
4,800.00	38.39	322.96	4,495.63	863.27	-662.15	14,456,311.20	1,692,550.02	39,80645508	-80.814366
4,900.00	38.39	322.96	4,574.01	912.84	-699.56	14,456,360.77	1,692,512.61	39.80659143	-80.814499
5,000.00	38.39	322.96	4,652.39	962.41	-736.97	14,456,410.34	1,692,475.20	39.80672777	-80.81463
5,100.00	38.39	322.96	4,730.76	1,011.98	-774.38	14,456,459.91	1,692,437.79	39.80686412	-80.81476
5,200.00	38.39	322.96	4,809.14	1,061.55	-811.79	14,456,509.48	1,692,400.38	39.80700047	-80.81489
5,300.00	38.39	322.96	4,887.52	1,111.12	-849.21	14,456,559.05	1,692,362.97	39.80713681	-80.81503
5,400.00	38.39	322.96	4,965.90	1,160.69	-886.62	14,456,608.62	1,692,325.56	39.80727316	-80.81516
5,500.00	38.39	322.96	5,044.28	1,210.26	-924.03	14,456,658.19	1,692,288.14	39.80740950	-80.81529
5,600.00	38.39	322.96	5,122.66	1,259.83	-961.44	14,456,707.76	1,692,250.73	39.80754585	-80.81542
5,700.00	38.39	322.96	5,201.03	1,309.40	-998.85	14,456,757.33	1,692,213.32	39.80768219	-80.81556
5,800.00	38.39	322.96	5,279.41	1,358.97	-1,036.26	14,456,806.90	1,692,175.91	39.80781854	-80.81569
	38.39	322.96	5,357.79	1,408.54	-1,073.67	14,456,856.47	1,692,138.50	39.80795488	-80.81582
5,900.00				1,455.82	-1,109.35	14,456,903.75	1,692,102.82	39.80808492	-80.81595
5,995.37	38.39	322.96	5,432.54	1,455.62	-1,109.30	14,430,803.75	1,032,102.02	55.0000452	-00.01000
and the second se	°/100' drop bi			1 150 10			4 000 404 00	00 00000110	-80,81596
6,000.00	37.93	322.84	5,436.18	1,458.10	-1,111.08	14,456,906.03	1,692,101.09	39.80809119	
6,100.00	28.09	319.56	5,519.94	1,500.62	-1,145.00	14,456,948.55	1,692,067.17	39.80820817	-80.81608
6,200.00	18.40	313.16	5,611.73	1,529.41	-1,171.86	14,456,977.34	1,692,040.32	39.80828739	-80.81617
6,300.00	9.35	294.33	5,708.75	1,543.60	-1,190.82	14,456,991.52	1,692,021.35	39.80832644	-80.81624
6,400.00	5.98	216.15	5,808.07	1,542.74	-1,201.32	14,456,990.67	1,692,010.85	39.80832414	-80,81628
6,500.00	13.54	173.35	5,906.65	1,526.86	-1,203.05	14,456,974.79	1,692,009.13	39,80828056	-80.81628
6,600.00	23.03	162,93	6,001.52	1,496.46	-1,195.93	14,456,944.39	1,692,016.24	39.80819702	-80,81626
6,700.00	32.81	158.45	6,089,78	1,452.45	-1,180.20	14,456,900.38	1,692,031.98	39.80807606	-80.81620
6,800.00	42.69	155.87	6,168.76	1,396.17	-1,156.33	14,456,844.09	1,692,055.85	39.80792136	-80,81612
6,900.00	52.60	154.11	6,236.05	1,329.32	-1,125.04	14,456,777.25	1,692,087.14	39.80773762	-80.8160
7,000.00	62.54	152.76	6,289.60	1,253.95	-1,087.28	14,456,701.88	1,692,124.89	39.80753041	-80,81587
7,100.00	72.49	151.64	6,327.80	1,172.34	-1,044.22	14,456,620.27	1,692,167.96	39.80730604	-80.81572
7,200.00	82.44	150.63	6,349.48	1,086.97	-997.14	14,456,534.90	1,692,215.04	39.80707132	-80.8155
7,265.91	89.00	150.00	6,354.40	1,029.90	-964.61	14,456,477.83	1,692,247.57	39,80691441	-80.81544
Begin 89	.00° lateral								
7,300.00	89.00	150.00	6,354.99	1,000.38	-947.56	14,456,448.31	1,692,264.61	39,80683325	-80.8153
7,400.00	89.00	150.00	6,356.74	913.79	-897.57	14,456,361.72	1,692,314.60	39.80659517	-80.8152
7,500.00	89.00	150.00	6,358.49	827.20	-847.58	14,456,275.13	1,692,364.59	39.80635709	-80.8150
7,600.00	89.00	150.00	6,360.23	740.61	-797.59	14,456,188.54	1,692,414.59	39.80611901	-80.8148
7,700.00	89.00	150.00	6,361.98	654.02	-747.59	14,456,101.95	1,692,464.58	39.80588093	-80.8146
7,800.00	89.00	150.00	6,363.72	567.43	-697.60	14,456,015.36	1,692,514.57	39.80564284	-80.8144
7,900.00	89.00	150.00	6,365,47	480.84	-647.61	14,455,928,78	1,692,564.56	39.80540476	-80,8143
8,000.00	89.00	150.00	6,367.21	394.26	-597.62	14,455,842.19	1,692,614.56	39.80516668	-80.81414
8,100.00	89.00	150.00	6,368.96	307.67	-547.62	14,455,755.60	1,692,664.55	39.80492860	-80.8139
8,200.00	89.00	150.00	6,370.70	221.08	-497.63	14,455,669.01	1,692,714.54	39.80469051	-80.81378
8,300.00	89.00	150.00	6,372.45	134.49	-447.64	14,455,582.42	1,692,764.53	39.80445243	-80.8136
8,400.00	89.00	150.00	6,374.19	47.90	-397.65	14,455,495.83	1,692,814.53	39.80421435	-80.81343
8,500.00	89.00	150.00	6,375.94	-38.69	-347.65	14,455,409.24	1,692,864.52	39.80397626	-80.8132
8,600.00	89.00	150.00	6,377.68	-125.28	-297.66	14,455,322.65	1,692,914.51	39,80373818	-80.8130
8,700.00	89.00	150.00	6,379.43	-211.87	-247.67	14,455,236.06	1,692,964.50	39.80350009	-80.8128
8,800.00		150.00	6,381.17	-298.46	-197.68	14,455,149.47	1,693,014.49	39,80326201	-80.8127
8,900.00		150.00	6,382.92	-385.05	-147.68	14,455,062.88	1,693,064.49	39.80302393	-80.8125
9,000.00		150.00	6,384.66	-471.64	-97.69	14,454,976.29	1,693,114.48	39.80278584	-80.8123
9,100.00		150.00	6,386.41	-558.23	-47.70	14,454,889.71	1,693,164.47	39.80254775	-80.8121
		150.00	6,388.15	-644.82	2.29	14,454,803.12	1,693,214.46	39.80230967	-80.8120
9,200.00		150.00	6,389.90	-731.41	52.28	14,454,716.53	1,693,264.46	39.80207158	-80.8118
9,300.00				-818.00	102.28	14,454,629.94	1 693 314 45	39 80183350	-80.8116
9,400.00	89.00 89.00	150.00 150.00	6,391.64 6,393.39	-904.59	152.27	14,454,543.35	1,000,014.40	RECEIVE 20159541	-80.8114

Page 3

AUG 1 4 2018 COMPASS 5000.14 Build 85



Well Woodford 03HM (C) Database: DB_Jul2216dt_v14 Local Co-ordinate Reference: Tug Hill Operating LLC GL @ 1235.00ft Company: TVD Reference: Marshall County, West Virginia. GL@ 1235.00ft Project: MD Reference: Site: Woodford Grid North Reference: Woodford 03HM (C) Minimum Curvature Well: Survey Calculation Method: Original Hole Wellbore: rev1 Design:

Planned Survey

Measured Depth (ft)	Inclination (°)	Azimuth (°)	Vertical Depth (秔)	+N/-S (ft)	+E/-W (ft)	Map Northing (usft)	Map Easting (usft)	Latitude	Longitude
9,600.00	89.00	150.00	6,395.14	-991.17	202.26	14,454,456.76	1,693,414.43	39.80135732	-80.81130240
9,700.00	89.00	150.00	6,396.88	-1,077.76	252.25	14,454,370.17	1,693,464,42	39.80111924	-80.81112505
9,800.00	89.00	150.00	6,398.63	-1.164.35	302.25	14,454,283.58	1,693,514.42	39.80088115	-80.81094771
9,900.00	89.00	150.00	6,400.37	-1,250.94	352.24	14,454,196.99	1,693,564.41	39.80064306	-80.81077037
10,000.00	89.00	150.00	6,402.12	-1,337.53	402.23	14,454,110.40	1,693,614.40	39.80040497	-80.81059302
10,100.00	89.00	150.00	6,403.86	-1,424.12	452.22	14,454,023.81	1,693,664.39	39.80016689	-80.81041568
10,200.00	89.00	150.00	6,405.61	-1,510.71	502.22	14,453,937.22	1,693,714.39	39.79992880	-80.81023835
10,300.00	89.00	150.00	6,407.35	-1,597.30	552.21	14,453,850.64	1,693,764.38	39,79969071	-80.81006101
10,400.00	89.00	150.00	6,409.10	-1,683.89	602.20	14,453,764.05	1,693,814.37	39,79945262	-80.80988367
10,500.00	89.00	150.00	6,410.84	-1,770.48	652.19	14,453,677.46	1,693,864.36	39,79921453	-80.80970634
10,600.00	89.00	150.00	6,412.59	-1,857.07	702.19	14,453,590.87	1,693,914.36	39.79897644	-80.80952900
10,700.00	89.00	150.00	6,414.33	-1,943.66	752.18	14,453,504.28	1,693,964.35	39.79873835	-80.80935167
10,800.00	89.00	150.00	6,416.08	-2,030.25	802.17	14,453,417.69	1,694,014.34	39.79850026	-80.80917434
10,900.00	89.00	150.00	6,417.82	-2,116.84	852.16	14,453,331.10	1,694,064.33	39.79826217	-80.80899701
11,000.00	89.00	150.00	6,419.57	-2,203.43	902.16	14,453,244.51	1,694,114.32	39.79802408	-80.80881968
11,100.00	89.00	150.00	6,421.31	-2,290.01	952.15	14,453,157.92	1,694,164.32	39.79778599	-80.80864235
11,200.00	89.00	150.00	6,423.06	-2,376.60	1,002.14	14,453,071.33	1,694,214.31	39,79754790	-80.80846502
11,300.00	89.00	150.00	6,424.80	-2,463.19	1,052,13	14,452,984.74	1,694,264.30	39,79730981	-80.80828770
11,400.00	89.00	150.00	6,426.55	-2,549.78	1,102.12	14,452,898.15	1,694,314.29	39.79707171	-80.80811037
11,500.00	89.00	150.00	6,428.29	-2,636.37	1,152.12	14,452,811.56	1,694,364.29	39.79683362	-80.80793305
11,600.00	89.00	150.00	6,430.04	-2,722.96	1,202.11	14,452,724.98	1,694,414.28	39,79659553	-80.80775573
11,700.00	89.00	150.00	6,431.79	-2,809.55	1.252.10	14,452,638.39	1,694,464.27	39,79635744	-80.80757841
11,800.00	89.00	150.00	6,433.53	-2,896.14	1,302.09	14,452,551.80	1,694,514.26	39.79611934	-80.80740109
11,900.00	89.00	150.00	6,435.28	-2,982.73	1,352.09	14,452,465.21	1,694,564.26	39.79588125	-80.80722377
12,000.00	89.00	150.00	6,437.02	-3,069.32	1,402.08	14,452,378.62	1,694,614.25	39,79564316	-80,80704645
12,100.00	89.00	150.00	6,438.77	-3,155.91	1,452.07	14,452,292.03	1,694,664.24	39,79540506	-80,80686914
12,100.00	89.00	150.00	6,440.51	-3,242.50	1,502.06	14,452,205.44	1,694,714.23	39.79516697	-80.80669182
12,300.00	89.00	150.00	6,442.26	-3,329.09	1,552.06	14,452,118.85	1,694,764.22	39.79492887	-80.80651451
12,400.00	89.00	150.00	6,444.00	-3,415.68	1,602.05	14,452,032.26	1,694,814.22	39,79469078	-80,80633720
12,500.00	89.00	150.00	6,445.75	-3,502.27	1,652.04	14,451,945,67	1,694,864.21	39,79445268	-80.80615988
12,600.00	89.00	150.00	6,447.49	-3,588.86	1,702.03	14,451,859.08	1,694,914.20	39.79421459	-80.80598257
12,700.00	89.00	150.00	6,449.24	-3,675,44	1,752.03	14,451,772.49	1,694,964.19	39.79397649	-80.80580527
12,800.00	89.00	150.00	6,450.98	-3,762.03	1,802.02	14,451,685,91	1,695,014.19	39,79373840	-80.80562796
12,900.00	89.00	150.00	6,452.73	-3,848.62	1,852.01	14,451,599.32	1,695,064.18	39.79350030	-80.80545065
13,000.00	89.00	150.00	6,454.47	-3,935.21	1,902.00	14,451,512.73	1,695,114.17	39.79326221	-80.80527335
13,100.00	89.00	150.00	6,456,22	-4,021.80	1,952.00	14,451,426.14	1,695,164.16	39.79302411	-80.80509604
13,200.00	89.00	150.00	6,457.96	-4,108.39	2,001.99	14,451,339.55	1,695,214.15	39,79278601	-80.80491874
13,300.00		150.00	6,459.71	-4,194.98	2,051.98	14,451,252.96	1,695,264.15	39.79254792	-80.80474144
13,400.00	89.00	150.00	6,461.45	-4,281.57	2,101.97	14,451,166.37	1,695,314.14	39.79230982	-80.80456414
13,500.00	89.00	150.00	6,463.20	-4,368.16	2,151.97	14,451,079.78	1,695,364.13	39.79207172	-80.80438684
13,600.00		150.00	6,464.94	-4,454.75	2,201.96	14,450,993.19	1,695,414.12	39.79183362	-80.80420954
13,700.00		150.00	6,466.69	-4,541.34	2,251.95	14,450,906.60	1,695,464.12	39.79159552	-80.80403225
13,800.00		150.00	6,468.44	-4,627.93	2,301.94	14,450,820.01	1,695,514.11	39.79135743	-80.80385495
13,900.00	89.00	150.00	6,470.18	-4,714.52	2,351.93	14,450,733.42	1,695,564.10	39.79111933	-80.80367766
14,000.00	89.00	150.00	6,471.93	-4,801.11	2,401.93	14,450,646.84	1,695,614.09	39.79088123	-80.80350037
14,100.00		150.00	6,473,67	-4,887.70	2,451.92	14,450,560.25	1,695,664.09	39.79064313	-80.80332307
14,200.00		150.00	6,475.42	-4,974.28	2,501.91	14,450,473.66	1,695,714.08	39.79040503	-80.80314578
14,300.00		150.00	6,477.16	-5,060.87	2,551.90	14,450,387.07	1,695,764.07	39.79016693	-80.80296850
14,400.00		150.00	6,478.91	-5,147.46	2,601.90	14,450,300.48	1,695,814.06	39.78992883	-80.80279121
14,400.00		150.00	6,480.65	-5,234.05	2,651.89	14,450,213.89	1,695,864.05	39.78969073	-80.80261392
14,600.00		150.00	6,482.40	-5,320.64	2,701.88	14,450,127.30	1,695,914.05	39.78945263	-80.80243664
14,700.00		150.00	6,484.14	-5,407.23	2,751.87	14,450,040.71	1,695,964.04	39.78921453	-80.80225935
14,800.00		150.00	6,485.89	-5,493.82	2,801.87	14,449,954.12	1,696,014.03	39.78897643	-80.80208207
14,900.00		150.00	6,487.63	-5,580.41	2,851.86	14,449,867.53	1,696,064.02		-80.80190479
15,000.00		150.00	6,489.38	-5,667.00	2,901.85	14,449,780.94	1.696 114-02	ce of Oiban 8858022	-80.80172751

5/19/2018 11:19:13PM

Page 4

AUG 1 4 2018 COMPASS 5000.14 Build 85

WV Department of Environmental Protection



Database:	DB_Jul2216dt_v14	Local Co-ordinate Reference:	Well Woodford 03HM (C)
Company:	Tug Hill Operating LLC	TVD Reference:	GL @ 1235.00ft
Project:	Marshall County, West Virginia.	MD Reference:	GL @ 1235.00ft
Site:	Woodford	North Reference:	Grid
Well:	Woodford 03HM (C)	Survey Calculation Method:	Minimum Curvature
Wellbore:	Original Hole		
Design:	rev1		

Planned Survey

leasured Depth (ft)	Inclination (°)	Azimuth (°)	Vertical Depth (ft)	+N/-S (ft)	+E/-W (ft)	Map Northing (usft)	Map Easting (usft)	Latitude	Longitude
15,100.00	89.00	150.00	6,491.12	-5,753.59	2,951.84	14,449,694.35	1,696,164.01	39,78826212	-80.80155023
15,200.00	89.00	150.00	6,492.87	-5,840.18	3,001.84	14,449,607.77	1,696,214.00	39.78802402	-80.80137295
15,300.00	89.00	150.00	6,494.61	-5,926.77	3,051.83	14,449,521.18	1,696,263.99	39.78778592	-80.80119567
15,400.00	89.00	150.00	6,496.36	-6,013.36	3,101.82	14,449,434.59	1,696,313.99	39.78754781	-80.80101840
15,500.00	89.00	150.00	6,498.10	-6,099.95	3,151.81	14,449,348.00	1,696,363.98	39.78730971	-80.80084112
15,600.00	89.00	150.00	6,499.85	-6,186.54	3,201.81	14,449,261.41	1,696,413.97	39.78707161	-80,80066385
15.665.91	89.00	150.00	6,501.00	-6,243.61	3,234.76	14,449,204.34	1,696,446.92	39.78691467	-80.80054701

Design Targets									
Target Name - hit/miss target - Shape	Dip Angle (°)	Dip Dir. (°)	TVD (ft)	+N/-S (ft)	+E/-W (ft)	Northing (usft)	Easting (usft)	Latitude	Longitude
Woodford 03HM LP - plan misses target - Point	0.00 center by 246.	0.00 66ft at 6800	6,344.00 0.00ft MD (61	1,537.21 68.76 TVD, 13	-1,257.50 396.17 N, -11	14,456,985.14 56.33 E)	1,69 <mark>1,9</mark> 54.67	39.80830928	-80.81648136
Woodford 03HM BHL r1 - plan hits target cen - Point	0.00 ter	0.00	6,501.00	-6,243.61	3,234.76	14,449,204.33	1,696,446.92	39.78691466	-80.80054700

Plan Annotations

Measured	Vertical	Local Coor	dinates	
Depth (ft)	Depth (ft)	+N/-S (ft)	+E/-W (ft)	Comment
1,300.00	1,300.00	0.00	0.00	KOP Begin 2°/100' build
1,600.00	1,599.45	7.85	-13.59	Begin 2°/100' turn
1.719.31	1,718.12	15.94	-22.75	Begin 6.00° tangent
3,108.80	3,100.00	131.91	-110.20	Begin 6°/100' build
3,648.66	3,593.23	292.54	-231.42	Begin 38.39° tangent
5,995.37	5,432.54	1,455.82	-1,109.35	Begin 10°/100' drop build/turn
7,265.91	6,354.40	1,029.90	-964.61	Begin 89.00° lateral
15,665,91	6.501.00	-6,243.61	3,234.76	PBHL/TD 15665.91 MD/6501.00 TVD

RECEIVED Office of Oil and Gas

AUG 1 4'2018

Operator's Well No. Woodford-3HM

Area of Review

Sources of information to Support 35CSR8 - 5.11: 9.3 et seq.

Description of process to identify potential pathways for well communication during hydraulic fracturing activities.

Data Sources Reviewed:

1. IHS Well Data service: Public nationwide data service that pulls directly from State agency Oil and Gas databases

- 2. Farm Maps
- 3. Topo Maps: Recent and older (contact WVGES)

4. Check with DPS

Contacted Devin Ducoeur 724-705-0444, dducoeur@dpslandservices.com DPS GIS (7/2/2018) to have him make maps of the wellbores with his information. DPS utilizes WVGES maps for their mapping seems it as the best publicly available. See attached map he provided.

Request maps for:

1. Wellbore with IHS All Wells Layer

2. Map with Farm lines overlain and any well spots identified on Farm Maps

3. More recent (1970s vintage) topos and older topos

Discussion with Phil Dinterman WVGES GIS Department (7/15/2016)

- WVGES has plotted every well spot they have access to and are aware of with that contains a coordinate. 30000, 70000, and 90000 series wells are available via the WVGES online map. Some locations aren't great due to vintage and manipulation of maps through time
- 30000 series any well drilled prior to 1929 APIs were not assigned to original wells .
- 70000 series Well spots pulled from old Farm line maps that the WVGES has access to .
- 90000 series Any sources that the WVGES has access that shows a well spot but has no additional supporting information. DEP does not have 90000 series on their maps.
- There can be duplication between wells in the 3 series •
- RECEIVED Office of Oil and Gas Phil indicated that other Operators are providing a screenshot of the WVGES map with their . AUG 1 4'2018 planned well and using that for permits

WV Department of Environmental Protection

Page 1 of 4

Permit well - Woodford-3HM

Wells within 500' Buffer

Note: Well spots depicted on Area of Review map (page 3) are derived from State held coordinates. The spots may differ from those depicted on the Well Plat because the Plat locations represent actual field surveyed locations. Please refer to the Plat for surveyed well spots

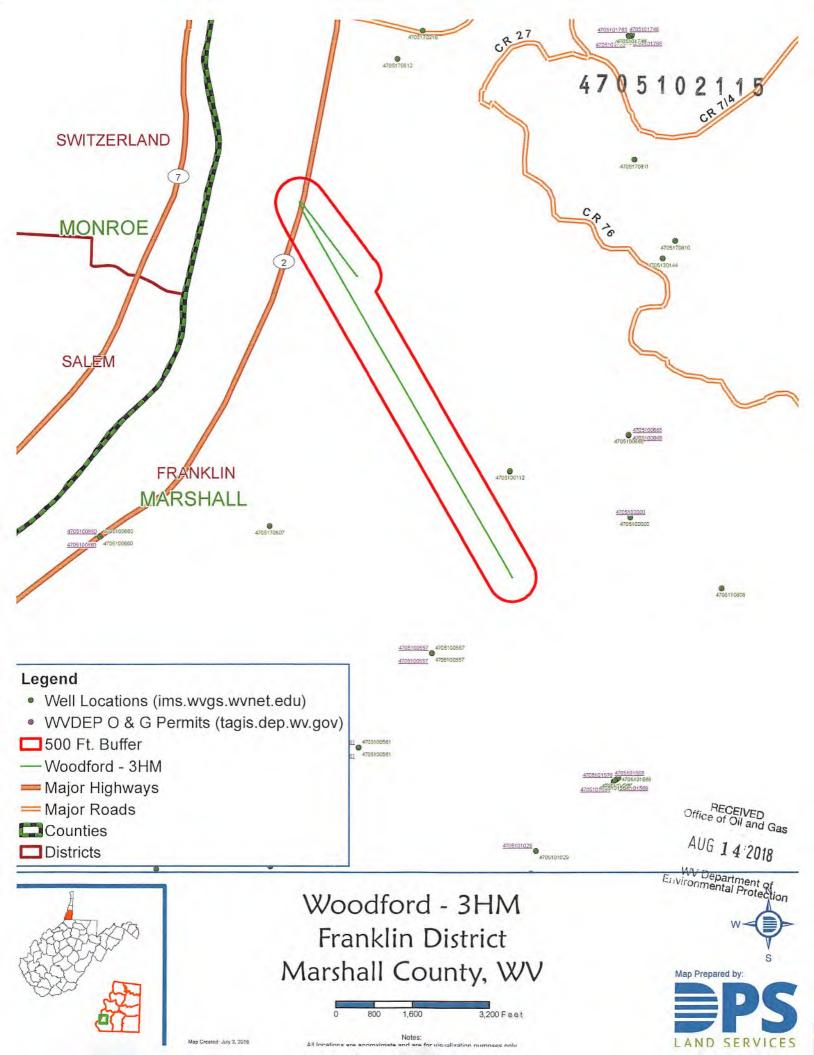
None N/A N/A N/A N/A N/A N/A Image: Imag	API Number	Operator Name	Total Depth	Perforated Fms	Producing zones not perforated	Is this well "known or reasonably expected to penetrate a depth that could be within the range of Fracture propagation"? 1000' is max limit I would assign to wells that might be within in range of fracture propagation	Comments
	None	N/A	N/A	N/A	N/A	N/A	N/A
	7						

Page 2 of 4

RECEIVED Office of Oil and Gas

AUG 1 4 2018

WV Department of Environmental Protection



API Number 47 - 051

Operator's Well No. wapdfrd 304 51 02115 STATE OF WEST VIRGINIA DEPARTMENT OF ENVIRONMENTAL PROTECTION OFFICE OF OIL AND GAS

FLUIDS/ CUTTINGS DISPOSAL & RECLAMATION PLAN

Operator Name_ Tug Hill Operating, LLC	OP Code 494510851
Watershed (HUC 10) French Creek - Ohio River	Quadrangle _ Powhatan Point 7.5'
Do you anticipate using more than 5,000 bbls of water to co Will a pit be used? Yes No	nplete the proposed well work? Yes <u>V</u> No
If so, please describe anticipated pit waste:	ks with proper containment will be used for staging fresh water for frac and flow back water
Will a synthetic liner be used in the pit? Yes	No If so, what ml.? AST Tanks will be used with proper contain
Proposed Disposal Method For Treated Pit Wastes:	
Land Application Underground Injection (UIC Per Reuse (at API Number Off Site Disposal (Supply form V Other (Explain	nit NumberUIC 2459, UIC 965, UIC 359, UIC 2D0732540, UIC 2D0732523)
Will closed loop system be used? If so, describe: Yes - For	Vertical and Horizontal Drilling
	ntal)? Air, freshwater, oil based, etc. Air for vertical / Oil for Horizontal
-If oil based, what type? Synthetic, petroleum, etc.	Synthetic Oil Base
Additives to be used in drilling medium? Barite for weight	
Drill cuttings disposal method? Leave in pit, landfill, remov	ed offsite, etcAll drill cuttings to be disposed of in a Landfill
-If left in pit and plan to solidify what medium will	be used? (cement, lime, sawdust) N/A
-Landfill or offsite name/permit number?	Canitary Landfil (SWF-1021 / WV0109185) and Westmoteland Sanitary Landfill, LLC (SAN1405 / PA DEP EC#1386426)
	I Gas of any load of drill cuttings or associated waste rejected at any ed within 24 hours of rejection and the permittee shall also disclose
on August 1, 2005, by the Office of Oil and Gas of the West provisions of the permit are enforceable by law. Violation law or regulation can lead to enforcement action. I certify under penalty of law that I have person application form and all attachments thereto and that, b	d conditions of the GENERAL WATER POLLUTION PERMIT issued Virginia Department of Environmental Protection. I understand that the of any term or condition of the general permit and/or other applicable Ily examined and am familiar with the information submitted on this sed on my inquiry of those individuals immediately responsible for s true, accurate, and complete. I am aware that there are significant ibility of fine or imprisonment.
Company Official Signature Journ A. Jon	cahi
Company Official (Typed Name) Jim Pancake	
Company Official Title Vice President - Geoscience	RECEIVED Office of Oil and Gas
	AUG 1 4 2018
Subscribed and sworn before me this 7 day of	AVG. 20 18 WV Department of COMMONWEALTWICE PERINTAL RELEASED
My commission expires 428/19	Notary Public NOTARIAL SEAL MAUREEN A STEAD Notary Public

Notary Public CECIL TWP, WASHINGTON COUNTY My Commission Expires Jan 26, 2019

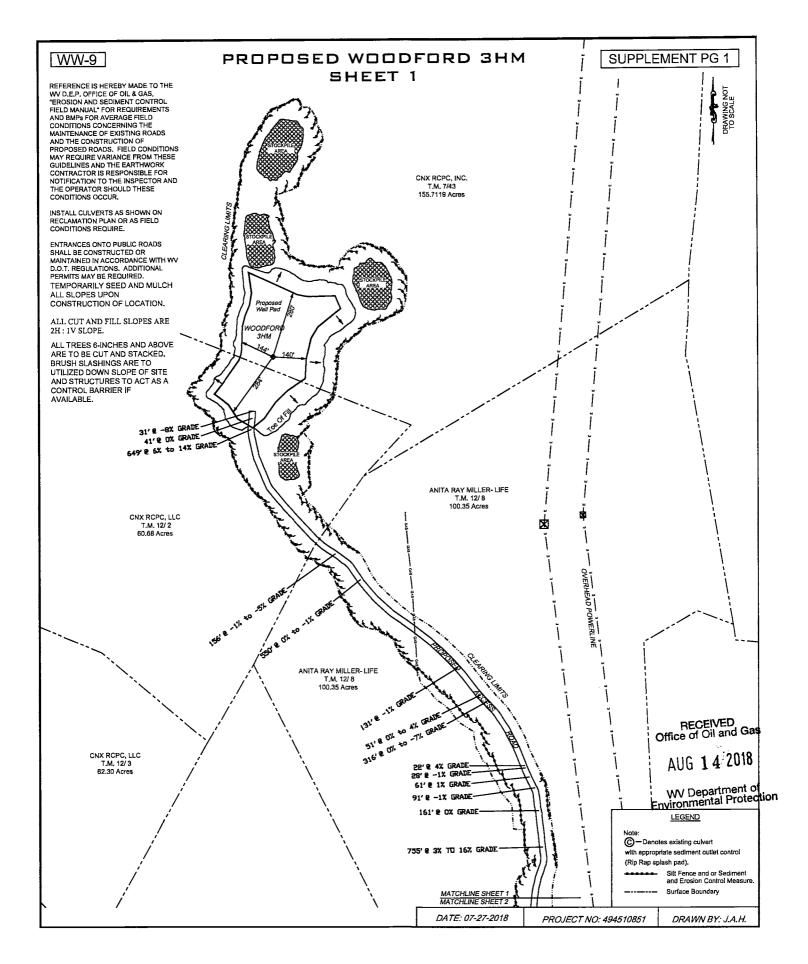
Form WW-9

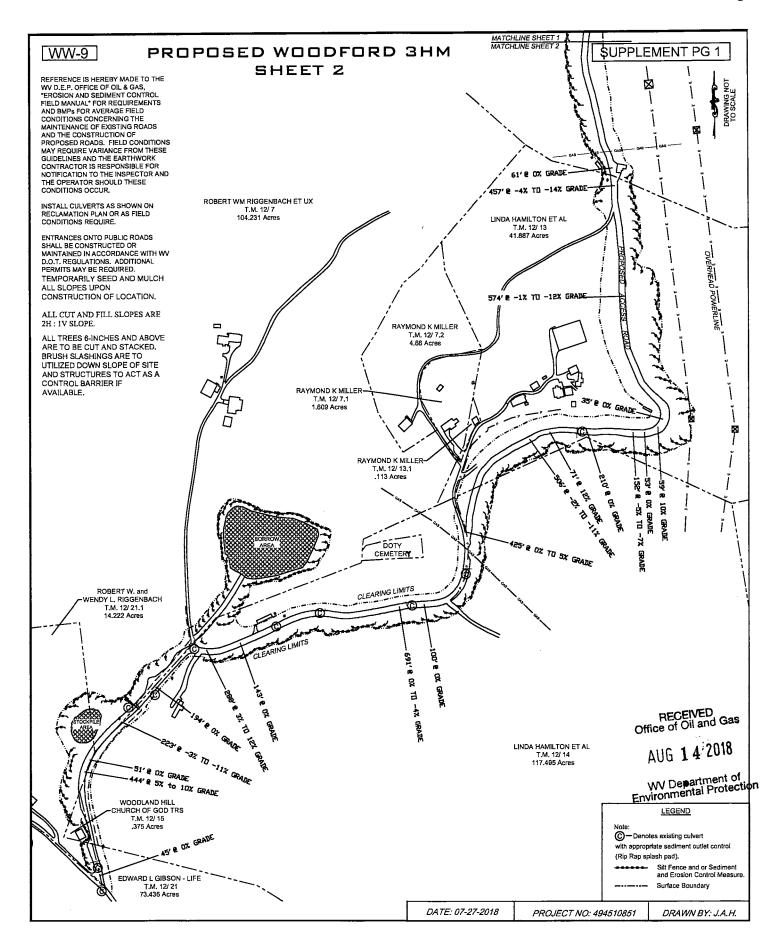
Operator's Well No. Woodford 3HM

Proposed Revegetation Treatmen	nt: Acres Disturbed 44.34 ac	Prevegetation pH	6.0
	_ Tons/acre or to correct to pH		
Fertilizer type 10-20-2	20		
Fertilizer amount 500	lbs	s/acre	
Mulch 2.5	Tons/a	cre	
	Seed	Mixtures	
Temp	orary	Perma	nent
Seed Type	lbs/acre	Seed Type	lbs/acre
Annual Ryegrass	40	Orchard Grass	12
Spring Oats	96	Ladino	3
		White Clover	2
Attach:			
Maps(s) of road, location, pit an		ation (unless engineered plans includ	
provided). If water from the pit	will be land applied, include dir	nensions (L x W x D) of the pit, and	dimensions (L x W), and ar

Plan Approved by: June Uesterban	
Comments:	
Title: Oil and Gas Inspector Date:	8/18 RECEIVED Office of Oil and Gas
Field Reviewed?	Office of Oil and Gas

WV Department of Environmental Protection







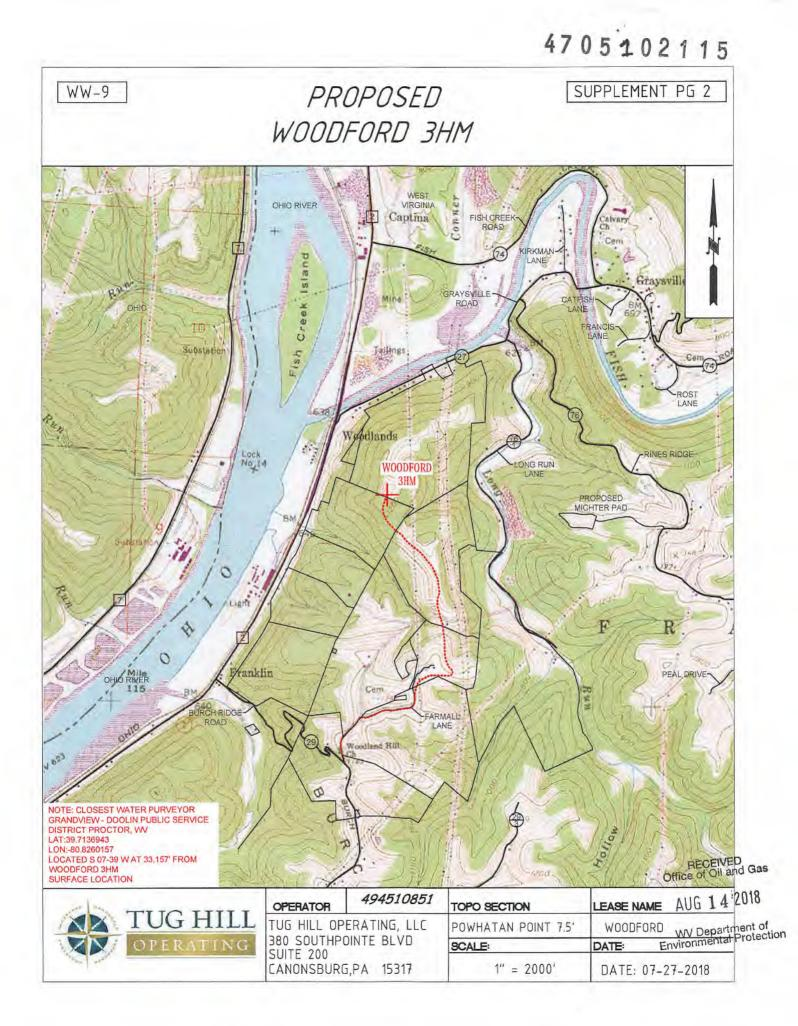
Well Site Safety Plan Tug Hill Operating, LLC

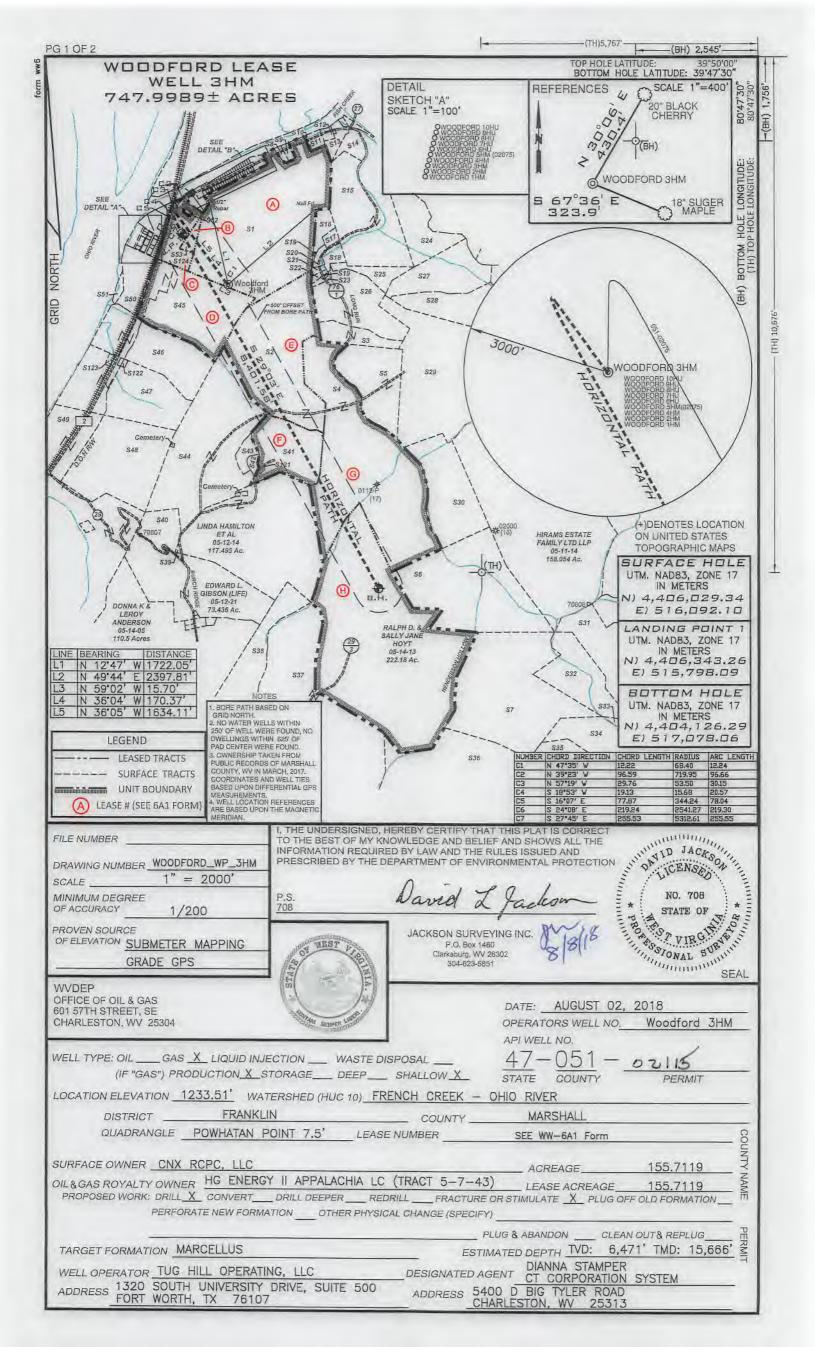
Well Name:Woodford 3HM Pad Location: Woodford Pad Marshall County, West Virginia UTM (meters), NAD83, Zone 17: Northing: 4,406,029.34 Easting: 516,092.10

> August 2018 RECEIVED Office of Oil and Gas

AUG 1 4'2018

WV Department of Environmental Protection





G 2 OF 2								
	WEL	IRD LEASE L 3HM					568	
5	747.998	39± ACRES				Moene	566 TA (569	
		\$100 \$104 \$108 \$112 \$107 \$103 \$999 \$1021 \$105 \$110 \$1099 \$1021 \$105 \$1091	Totol ToToT	T		a la s	65 + E 1 50 T	
	1			212		567	to the seat here	
1	571	577 577 577 577 577 577 577 577 587 588 588	589 592 592 592	551 S96		H- 14	S63 550 556	
1	570	S75 LS76	()			1 44	11 550 1 550 1 1 1 1 1 1 1 1 1 1 1 1 1 1	
	11	DETAIL "A"				S50	The line	No.
		Scale 1*=500*			Y	() DE	TAIL "B"	1
Number 1 S1	TAX MAP-PARCEL 05-07-43	ADJOINER OWNER CNX RCPC, LLC	ACRES 155.7119	Number	TAX MAP-PARCEL	1	Scale "=500" ER OWNER	ACRES
S2 S3	05-12-08	Amita Rae Miller (Life) Consolidation Coal Co./	100.35 13.76	S51 S52	05-12-01 05-07-43.4		of America Campbell	1.68 0.403
S4	05-12-12.1	Murray Energy Lionel L. Persinger, Et Ux.	148.09	S53 S54	05-07-43.1 05-7A-17	Carol Martin	ad Commission & Harry L. Yoho	1.48
S5 S6	05-12-12 05-11-15	Lionel L. Persinger, Et Ux. Lionel L. Persinger, Et Ux.	45 93	S55 S56	05-7A-18 05-7A-19	Barba	ra Anderson ra Anderson	0.1530
S7	05-15-01	Marcus Sharp & David Schlabach, Hrs.	121	S57 S58	05-7A-20 05-7A-24	Rick	ty Sexton A. Kosky	0.1204 0.3152 0.3067
S8 S9 S10	05-7B-49 05-7B-48 05-07-43.3	Cassidy Rain Carpenter Cassidy Rain Carpenter M. Frank Mason	1.1441 1.325 0.327	S59 S60 S61	05-7A-23 05-7A-22 05-7A-21	Richard	. Young, et ux I Hyer, et ux I A. Beyser	0.1530
S10 S11 S12	05-07-43.2	M. Frank Mason M. Frank Mason John K. Persinger, Et Ux.	1.36	S62 S63	05-7A-21 05-7A-25 05-7A-26	Rick	A. Kosky nce Clark	0.1638
S12 S13 S14	05-07-36	John K. Persinger Samuel L. Persinger	4.329	S64 S65	05-7A-28 05-7A-27 05-7A-28	Paul	W. Barrett Hyer, et ux	0.1495
S15 S16	05-07-39	Lionel L. Persinger, et ux Holly Rice	57	S66 S67	05-7A-29 05-7A-30	Richard	Hyer, et ux Hyer, et ux Hyer, et ux	0.1085
S17 S18	05-07-41	James A. Wade Matthew V. Conner, et al	1 3.791	S68 S69	05-7A-31 05-7A-32	WVA Dept. of	Natural Resources	3.18 0.3091
S19 S20	05-07-42 05-07-44	Tracy M. Kesterson Crystal B. Darrah	0.53	S70 S71	05-7A-02 05-7A-01	CNX Luc	RCPC, LLC ille Myers	2.23 0.529
S21 S22	05-07-42.2	Steven & Rhonda Lloyd Joshua David Hartley	0.85	572 573	05-7B-25 05-7B-26	Cinc	dy D. Aliff dy D. Aliff	0.1673
S23 S24	05-07-42.4 05-07-33	Jason Reed Hartley William N. Roupe	0.94 24.6	574 575	05-7B-27 05-7B-28	Patricio	a A. Johnson a A. Johnson	0.1148
S25 S26	05-12-09 05-12-10.1	Lionel & Mary Lee Persinger Consolidation Coal Co./	10.15 38.48	S76 S77	05-7B-28.1 05-7B-29	Patricio	a A. Johnson a A. Johnson	0.0574
S27	05-11-1.4	Murray Energy Larry W. Dunlap, et al	32.493	S78 S79	05-7B-30 05-7B-31	Cindy	D. Aliff, et al D. Aliff, et al	0.1148
S28	05-11-1.1	Larry W. Dunlap & Charles Leroy Dunlap	34,405	580 581	05-7B-32 05-7B-33	Albert J.	Anderson, Jr. Anderson, Jr.	0.1148
S29 S30	05-11-21 05-12-11	Karen Reed, et al Wesley B. Bryan & Wesley R. Bryan II	112.67 52.478	S82 S83 S84	05-7B-34 05-7B-35 05-7B-36	Albert J.	Anderson, Jr. Anderson, Jr. Anderson, Jr.	0.1148 0.1217 0.1148
S31 S32	05-15-04	Joseph J. Kramer, et ux Joseph J. Kramer, et ux	41.106 36.10	S85 S86	05-7B-37 05-7B-38	Teresa & Th	nomas Gouldsberry nomas Gouldsberry	0.1148
S33 S34	05-15-02 05-15-14	John David Petrock, et ux John David Petrock, et ux	5	S87 S88	05-7B-39 05-7B-40	Teresa & Th	nomas Gouldsberry nomas Gouldsberry	0.1148
S35 S36	05-15-12 05-15-15	John David Petrock, et ux Robert L. Shields, et al	150.23 49	S89 S90	05-7B-41 05-7B-42	Teresa & Th	nomas Gouldsberry nomas Gouldsberry	0.1148
S37 S38	05-14-12 05-14-10	Dale R. Gallaher, et al Wanda P. Rine (Life)	135.100 107.372	S91 S92	05-7B-43 05-7B-44	Daniel D. &	nomas Gouldsberry Mary E. Robinson	0.1148
S39	05-12-15	Woodland Hills Church of God Trs.	0.375	\$93 \$94	05-7B-45 05-7B-46	Daniel D.	Mary E. Robinson Robinson, et ux	0.1148
S40	05-12-21.1	Robert W. Jr. & Wendy L. Riggenbach	14.222	S95 S96	05-7B-47 05-7B-24	Cine	Robinson, et ux dy D. Aliff	0.1148
S41 S42 S43	05-12-13 05-12-7.1	Linda Hamilton, et al Raymond K. Miller	41.887	S97 S98	05-7B-23 05-7B-22	Patricio	dy D. Aliff a A. Johnson a A. Johnson	0.0471
S44 S45	05-12-7.2 05-12-07 05-12-02	Raymond K. Miller Robert Wm. Riggenbach, et ux CNX RCPC, LLC	4.66 104.231 60.68	<u>\$99</u> <u>\$100</u> \$101	05-7B-21 05-7B-21.1 05-7B-20	Patricio	a A. Johnson a A. Johnson a A. Johnson	0.0287 0.0296 0.0626
S46 S47	05-12-03 05-12-05	CNX LAND, LLC CNX LAND, LLC	62.30 61.883	S102 S103	05-7B-19 05-7B-18	Cindy	D. Aliff, et al D. Aliff, et al	0.0712
S48 S49	05-12-06	CNX RCPC, LLC Consolidation Coal Co./	70.81	S104 S105	05-7B-17 05-7B-16	Albert J.	Anderson, Jr. Anderson, Jr.	0.0849
S50	05-12-2.1	Murray Energy Consolidation Coal Co./	22	S106 S107	05-7B-15 05-7B-14	Albert J. Albert J.	Anderson, Jr. Anderson, Jr.	0.0970
	munn	Murray Energy		S108 S109	05-7B-13 05-7B-12	Teresa & Th	. Anderson, Jr. homas Gouldsberry	0.1067
In AV	NO. 708 STATE OF TONAL SUB			S110 S111	05-7B-11 05-7B-10	Teresa & Th	nomas Gouldsberry nomas Gouldsberry	0.1159
- And	TOTHORD	AU111		S112 S113	05-7B-09 05-7B-08	Teresa & Th	homas Gouldsberry homas Gouldsberry homas Gouldsberry	0.1240
*	STATE OF			S114 S115 S116	05-7B-07 05-7B-06 05-7B-05	Teresa & Th	nomas Goulasberry nomas Gouldsberry Mary E. Robinson	0.1331 0.1377 0.1418
ROE	T VIRGIN 40	inter.		S117 S118	05-7B-04 05-7B-04 05-7B-03	Daniel D. &	Mary E. Robinson Robinson, et ux	0.1418
111155	TONAL SUR			S119 S120	05-7B-02 05-7B-01	Daniel D.	Robinson, et ux L. Robinson	0.1550
				S121 S122	05-12-13.1 05-12-5.1	Raymo	ond K. Miller RCPC, LLC	0.113
s. Na	und L	Jacksom		S123 S124	05-12-04 Rt. 2	CNX State Ro	RCPC, LLC ad Commission	0.93 17.62(Calc
	1	/		S125	R.R. RATOR'S		ransportation	4.99(Calc
1	14	TIOIT	TTT			FORD 3HM	WELL PLAT	
1		TUG H	ILL	_ DIST	RIC <u>TI Fran</u>	aklin	PAGE 2 OF	2
	N	OPENALI	MC	COU	NTYI Mar	shall	DATE: 08/	02/201
X		OPERATI	NG					
	1			SIA	TE: <u>wv</u>			

form ww6

Operator's Well No. Woodford 3HM

WW-6A1 (5/13)

4705 02115 INFORMATION SUPPLIED UNDER WEST VIRGINIA CODE Chapter 22, Article 6A, Section 5(a)(5) IN LIEU OF FILING LEASE(S) AND OTHER CONTINUING CONTRACT(S)

Under the oath required to make the verification on page 1 of this Notice and Application, I depose and say that I am the person who signed the Notice and Application for the Applicant, and that –

- (1) the tract of land is the same tract described in this Application, partly or wholly depicted in the accompanying plat, and described in the Construction and Reclamation Plan;
- (2) the parties and recordation data (if recorded) for lease(s) or other continuing contract(s) by which the Applicant claims the right to extract, produce or market the oil or gas are as follows:

Lease Name or		End of States of States	and the second second	
Number	Grantor, Lessor, etc.	Grantee, Lessee, etc.	Royalty	Book/Page

*See attached pages

RECEIVED Office of Oil and Gas

AUG 14'2018

WV Department of Environmental Protection

Acknowledgement of Possible Permitting/Approval In Addition to the Office of Oil and Gas

The permit applicant for the proposed well work addressed in this application hereby acknowledges the possibility of the need for permits and/or approvals from local, state, or federal entities in addition to the DEP, Office of Oil and Gas, including but not limited to the following:

- · WV Division of Water and Waste Management
- WV Division of Natural Resources WV Division of Highways
- U.S. Army Corps of Engineers
- U.S. Fish and Wildlife Service
- County Floodplain Coordinator

The applicant further acknowledges that any Office of Oil and Gas permit in no way overrides, replaces, or nullifies the need for other permits/approvals that may be necessary and further affirms that all needed permits/approvals should be acquired from the appropriate authority before the affected activity is initiated.

Tug Hill Operating, LLC
Amy L. Miller any Stuller
Permitting Specialist

Page 1 of ____

WW-6A1 Supplement

Lease ID	Parcel	Tag	Grantor, Lessor, Etc.	Grantee, Lessee, Etc.	Royalty	Deed B	ook/Page	Assignment	Assignment		Assignment	Assignment	Assignment
N	i di ter	146			Noyarcy	Deeu D		Assignment			Assignment	Assignment	Memorandum of
0										G 14 20 Departmen			Operating
1										Collice of Oil and Second Colliand Second Second Second Second Second Second Second Second Seco			Agreement
4-													between TH
S									CNX Land Resources		CNX Gas	Noble Energy Inc	Exploration LLC
0									Inc to CNX Gas	🛱 X Gas Comparis LLC	Company LLC to	to HG Energy II	and HG Energy II
				CNX LAND RESOURCES					Company LLC:	to Noble Energy Hic:	Noble Energy Inc:	Appalachia LLC:	Appalachia, LLC:
041112	5-7-43	A	COLUMBIAN CHEMICAL COMPANY	INC	1/8+	691	363	N/A	745/117	752/66	909/94	931/43	988/286
ム													Memorandum of
													Operating
													Agreement
													between TH
												Noble Energy Inc	Exploration LLC
												to HG Energy II	and HG Energy II
0075763000	E 7 43 1				1/0.	707	642					Appalachia LLC:	Appalachia, LLC:
Q075763000	5-7-43.1	В	WEST VIRGINIA DEPARTMENT OF TRANSPORTATION	NOBLE ENERGY INC	1/8+	797	642	N/A	N/A	N/A	N/A	39/1	988/286
													Memorandum of
													Operating
													Agreement
												Noble Energy Inc	between TH
		ĺ										to HG Energy II	Exploration LLC and HG Energy II
	STATE ROAD											Appalachia LLC:	Appalachia, LLC:
Q088417001	COMMISSION	с	WEST VIRGINIA DEPARTMENT OF TRANSPORTATION	NOBLE ENERGY INC	1/8+	845	332	N/A	N/A	N/A	N/A	39/407	988/286
						0.0						55,467	Memorandum of
													Operating
													Agreement
													between TH
								CNX Land Resources			CNX Gas	Noble Energy Inc	Exploration LLC
								Inc to CNX Gas	CNX Gas Company LLC	CNX Gas Company LLC	Company LLC to	to HG Energy II	and HG Energy II
								Company LLC:	to Noble Energy Inc:	to Noble Energy Inc:			Appalachia, LLC:
041112	5-12-2	D	COLUMBIAN CHEMICAL COMPANY	CNX LAND RESOURCES IN	1/8+	691	363	745/117	752/66	851/220	909/94	931/43	988/286
10*18827	5-12-8	E	ERIN E SCHOLL	TH EXPLORATION LLC	1/8+	937	626	N/A	N/A	N/A	N/A	N/A	N/A
10*18835	5-12-8		REBECCA LYNN KIER AND ERIC JAMES KIER	TH EXPLORATION LLC	1/8+	937	405	N/A	N/A	N/A	N/A	N/A	N/A
10*18968	5-12-8	E	E SHIELA PAVLOVICH	TH EXPLORATION LLC	1/8+	940	291	N/A	N/A	N/A	N/A	N/A	N/A
10*18969	5-12-8	E	JEANNE MARIE VAN GROL AND RICHARD ARTHUR VAN GROL	TH EXPLORATION LLC	1/8+	941	289	N/A	N/A	N/A	N/A	N/A	N/A
10*19500	5-12-8	E	JAMES CONTRERAS AND CATHERINE CONTRERAS	TH EXPLORATION LLC	1/8+	942	608	N/A	N/A	N/A	N/A	N/A	N/A
10*19825	5-12-8	E	THOMAS A POWDERLY	TH EXPLORATION LLC	1/8+	945	639	N/A	N/A	N/A	N/A	N/A	N/A
10*19826	5-12-8	E	TERRANCE V POWDERLY SR	TH EXPLORATION LLC	1/8+	945	637	N/A	N/A	N/A	N/A	N/A	N/A
10*19827	5-12-8	E	CORINNE E VERNA AND JONATHAN C VERNA SR	TH EXPLORATION LLC	1/8+	945	635	N/A	N/A	N/A	N/A	N/A	N/A
10*19828	5-12-8	E		TH EXPLORATION LLC	1/8+	945	633	N/A	N/A	N/A	N/A	N/A	N/A
10*19829	5-12-8 5-12-8	E	MARGARET J WHITFORD AND LANCE W WHITFORD	TH EXPLORATION LLC	1/8+	945	631	N/A	N/A	N/A	N/A	N/A	N/A
10*19830	5-12-8	E	DAVID POWDERLY AND NANCY A POWDERLY	TH EXPLORATION LLC	1/8+	945	629	N/A	N/A	N/A	N/A	N/A	N/A

WW-6A1 Supplement



Operator's Well No. <u>Woodford - 3HM</u>

										art			
Lease ID	Parcel	Tag	Grantor, Lessor, Etc.	Grantee, Lessee, Etc.	Royalty	Deed Bo	ook/Page	Assignment	Assignment	ອີອີ Assignment	Assignment	Assignment	Assignment
10*21002	5-12-8	E	STANLEY EUGENE STOWE	TH EXPLORATION LLC	1/8+	951	215	N/A		Mi N/A	N/A	N/A	N/A
10*21045	5-12-8	E	SANDRA J HARMON AND WALTER D HARMON	TH EXPLORATION LLC	1/8+	951	217	N/A		ŠĘ N∕A	N/A	N/A	N/A
10*21190	5-12-8	E	MARGARET CLICKNER	TH EXPLORATION LLC	1/8+	941	283	N/A	N9A	N/A	N/A	N/A	N/A
10*21223	5-12-8	E	EUGENE C GRIEB AND SHIRLEY K GRIEB	TH EXPLORATION LLC	1/8+	961	468	N/A	N/A	N/A	N/A	N/A	N/A
10*21607	5-12-8	E	SHERLEY R STOWE & KAREN M STOWE	TH EXPLORATION LLC	1/8+	959	474	N/A	N/A	N/A	N/A	N/A	N/A
10*21924	5-12-8	E	BEVERLY A MILLER	TH EXPLORATION LLC	1/8+	953	533	N/A	N/A	N/A	N/A	N/A	N/A
10*21926	5-12-8	E	VIOLA JANE BREON AND JAMES RONALD BREON	TH EXPLORATION LLC	1/8+	953	360	N/A	N/A	N/A	N/A	N/A	N/A
10*21929	5-12-8	E	BENNY MILLER	TH EXPLORATION LLC	1/8+	960	177	N/A	N/A	N/A	N/A	N/A	N/A
10*21930	5-12-8	E	JAMES A GRENOBLE AND MARY JANE GRENOBLE	TH EXPLORATION LLC	1/8+	953	263	N/A	N/A	N/A	N/A	N/A	N/A
10*21938	5-12-8	E	SEAN M GRENOBLE AND CHERYL A GRENOBLE	TH EXPLORATION LLC	1/8+	960	91	N/A	N/A	N/A	N/A	N/A	N/A
10*23004	5-12-8	E	KLOVA A MORRIS	TH EXPLORATION LLC	1/8+	977	382	N/A	N/A	N/A	N/A	N/A	N/A
10*21939	5-12-8	E	ULA F NELSON	TH EXPLORATION LLC	1/8+	960	96	N/A	N/A	N/A	N/A	N/A	N/A
10*22051	5-12-8	E	NOEL A PARKS	TH EXPLORATION LLC	1/8+	960	509	N/A	N/A	N/A	N/A	N/A	N/A
				AMERICAN PETROLEUM									American Petroleum Partners Operating LLC to
10*22349	5-12-8	Ε	ANITA RAE MILLER	PARTNERS LLC	1/0.	010	152	N/A	N/A	N/A	N/A	N/A	TH Exploration
10*22408	5-12-8	E	REBECCA S TARR	TH EXPLORATION LLC	1/8+	910 962		N/A N/A	N/A	N/A	N/A N/A	N/A N/A	LLC: 42/109
10*22604	5-12-8	E	WILLIAM LEESON	TH EXPLORATION LLC	1/8+	962	578 499	N/A N/A	N/A	N/A	N/A N/A		N/A
10*22605	5-12-8	E	MICHAEL R LEESON AND BRENDA R LEESON	TH EXPLORATION LLC	1/8+	966	499	N/A N/A	N/A N/A	N/A N/A	N/A N/A	N/A N/A	N/A
10*22744	5-12-8	E	BRIDGET A POWDERLY								· · ·		N/A
10*22858	5-12-8		THOMAS C DAVIS AND MARY ELLEN DAVIS	TH EXPLORATION LLC	1/8+	968	206	N/A	N/A	N/A	N/A	N/A	N/A
10*22858	5-12-8	E		TH EXPLORATION LLC	1/8+	977	63	N/A	N/A	N/A	N/A	N/A	N/A
10*22309	5-12-8		AARON D LITMAN AND BETTY J LITMAN	TH EXPLORATION LLC	1/8+	963	408	N/A	N/A	N/A	N/A	N/A	N/A
10*22311	5-12-8	E	WILLIAM L LITMAN AND VICKIE L LITMAN	TH EXPLORATION LLC	1/8+	963	404	N/A	N/A	N/A	N/A	N/A	N/A
10*22312		E	RICHARD WOOD AND VICKI WOOD	TH EXPLORATION LLC	1/8+	962	528	N/A	N/A	N/A	N/A	N/A	N/A
	5-12-8	E	SHARON TOLER WILLIAMS & HERVY WILLIAMS	TH EXPLORATION LLC	1/8+	966	194	N/A	N/A	N/A	N/A	N/A	N/A
10*21769	5-12-13	F	BETTY HAMILTON	TH EXPLORATION LLC	1/8+	957	419	N/A	N/A	N/A	N/A	N/A	N/A
10*21770	5-12-13	F	SUSAN WINLAND AND PAUL MICHAEL WINLAND	TH EXPLORATION LLC	1/8+	957	421	N/A	N/A	N/A	N/A	N/A	N/A
10*21776	5-12-13	F		TH EXPLORATION LLC	1/8+	957	417	N/A	N/A	N/A	N/A	N/A	N/A
10*16918	5-12-12.1	G	LIONEL L AND MARY LEE PERSINGER	TH EXPLORATION LLC	1/8+	976	617	N/A	N/A	N/A	N/A	N/A	N/A
				GASTAR EXPLORATION							Gastar Exploration USA Inc to Atinum Marcellus I LLC:	Merger - Gastar Exploration USA Inc into Gastar Exploration Inc:	Gastar Exploration nc to TH Exploration II LLC:
10*14067	5-14-13	н	REVA FRANZE	USA, INC.	1/8+	666	51	N/A	N/A	N/A	23/353	21/41	36/9

AFFIDAVIT

STATE OF TEXAS	ş
	§ SS
COUNTY OF TARRANT	ş

On this 18th day of October _____, 2016, before me, the undersigned authority, personally appeared David D. Kalish ("Affiant") who being first duly sworn under oath, deposes and saith:

- 1. TH Exploration, LLC, TH Exploration II, LLC and TH Exploration III, LLC are wholly owned subsidiaries of THQ Appalachia I, LLC.
- 2. Tug Hill Operating, LLC provides oil and gas operations services to THQ Appalachia I, LLC under an Operating Services Agreement dated July 23, 2014.
- 3. David D. Kalish, the Affiant, is the Vice President of Tug Hill Operating, LLC, THQ Appalachia I, LLC, TH Exploration, LLC, TH Exploration II, LLC and TH Exploration III, LLC, and;
- 3. Tug Hill Operating, LLC is authorized to operate and maintain the assets owned by THQ Appalachia I, LLC, including, as referenced above, TH Exploration, LLC, TH Exploration II, LLC, and TH Exploration III, LLC, including oil and gas leases, wells, pipelines, surface facilities, and other all other assets that support the business of THQ Appalachia I, LLC, and;
- 4. Specifically, Tug Hill Operating, LLC is authorized to submit and obtain well work permits and carry out all activities pursuant to such work permits for assets owned by TH Exploration, LLC, TH Exploration II, LLC, TH Exploration III, LLC.

FURTHER, AFFIANT SAITH NOT.

IN WITNESS WHEREOF, we have hereunto set our hands and seals this 18th day of October 2016.

Affiant: David D. Kalish

STATE OF TEXAS

COUNTY OF TARRANT

JURAT

Jan Pest MARSHALL County 03:44:28 PM Instrument No 1416299 Date Recorded 10/19/2016 Document Type MIS Pages Recorded 1 Book-Page 28-62 Recording Fee \$5.00 Additional \$5.00

RECEIVED Office of Oil and Gas

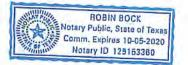
4705102115

WV Department of Environmental Protection

Sworn and subscribed to (or affirmed) before me on this, the 18th day of October, 2016, by David D. Kalish

IN WITNESS WHEREOF, I hereunto set my hand and official seal.

§ SS §



My Commission Expires: 10 - 05 - 2020 Signature/Notary Public: Name/Notary Public (Print): Robin P

AUG 1 4'2018

MEMORANDUM OF OPERATING AGREEMENT AND FINANCING STATEMENT

MIK 0988 PAGE 0286

This Memorandum of Operating Agreement and Financing Statement (hereinafter referred to as "Memorandum") is executed to be effective concurrently with that certain Operating Agreement (the "Operating Agreement") by and between TH Exploration, LLC, as Operator, and HG Energy II Appalachia, LLC and TH Exploration II, LLC, as Non-Operators, covering, among other things, the development and production of crude oil, natural gas and associated substances from the leases (hereinafter called the "Contract Area") described on Exhibit "A-1" and Exhibit "A-2" attached hereto and owned by Operator and Non-Operator in the respective percentages of shares indicated on Exhibit "A" to the Operating Agreement.

The Operating Agreement contains an Accounting Procedure, along with provisions giving the parties hereto mutual liens and security interests where one or more parties hereto are or may become Debtors to one or more other parties hereto. This Memorandum incorporates by reference all of the terms and conditions of the Operating Agreement, including but not limited to the lien and security interest provisions.

The purpose of this Memorandum is to place third parties on notice of the Operating Agreement, and to secure and perfect the mutual liens and security interests of the parties hereto.

The Operating Agreement specifically provides and the parties do hereby confirm and agree that:

- The Operator shall conduct and direct and have full control of all operations on the Contract Area as permitted and required by, and within the limits of, the Operating Agreement.
- The liability of the parties under the Operating Agreement shall be several, not joint or collective. Each party shall be responsible only for its obligations and shall be liable only for its proportionate share of costs.
- Each Non-Operator grants to Operator a lien upon its oil and gas rights, oil and 3. gas leases and mineral interests in the Contract Area, and a security interest in its share of oil and/or gas when extracted and its interest in all fixtures, inventory, personal property and equipment located on or used on the Contract Area and in all its contract rights and receivables related thereto and arising therefrom to secure payment of its present and future share of costs and expenses, together with interest thereon at the rate provided in the Accounting Procedure referred to above. To the extent that Operator has a security interest under the Uniform Commercial Code ("Code") of the state or states in which the Contract Area is located, Operator without prejudice and in addition to all other legal, equitable and contractual remedies which are expressly reserved, shall be entitled to exercise the rights and remedies of a secured party under the Code. The bringing of a suit and the obtaining of judgment by Operator for the secured indebtedness shall not be deemed an election of remedies or otherwise affect the rights or security interests for the payment thereof.
- 4. The Operator grants to Non-Operator a lien and security interest equivalent to that granted to Operator as described in Paragraph 3 above, to secure payment by Operator of its own share of costs and expenses when due.

HOLK 0 988 PALE 04 7,0 5 1 0 2 1 1 5

As reflected above, either or both Operator and Non-Operator may become Debtors if they default in their payment obligations under the terms of the Operating Agreement. On default, the non-defaulting party(ies) will be considered secured party(ies).

The Operating Agreement contains other provisions which do not conflict but supplement the above-described provisions, including, but not limited to, non-consent provisions which provide that parties who elect not to participate in certain operations shall be deemed to have relinquished their interest until the consenting parties are able to recover their costs of such operations plus a specified amount. Should any person or firm desire additional information regarding the Operating Agreement or wish to inspect a copy of the Operating Agreement, said person or firm should contact the Operator.

For purposes of protecting said liens and security interest, the undersigned parties agree that this Memorandum covers all right, title and interest of the Debtors in:

Property Subject to Security Interests:

- (A) All personal property located upon or used in connection with the Contract Area.
- (B) All fixtures on the Contract Area.
- (C) All oil, gas and associated substances of value in, on or under the Contract Area, or which may be extracted therefrom.
- (D) All accounts and receivables resulting from the sale of the items described in subparagraph (C) at the wellhead of every well located on the Contract Area or on lands pooled therewith.
- (E) All items used, useful, or purchased for the production, treatment, handling, storage, transportation, processing, manufacture, or sale of the items described in subparagraph (C).
- (F) All accounts, contract rights, rights under any gas balancing agreement, general intangibles, equipment, inventory, farmout rights, option farmout rights, acreage and/or cash contributions, and conversions rights, whether now owned or existing or hereafter acquired or arising, including but not limited to all interest in any enterprise that holds, owns, or controls any interest in the Contract Area or in any property encumbered by this Memorandum.
- (G) All severed and extracted oil, gas and associated substances now or hereafter produced from or attributable to the Contract Area, including without limitation, oil, gas and associated substances in tanks or pipelines or otherwise held by any person or entity for treatment, storage, transportation, manufacture, processing or sale.
- (H) All the proceeds and products of the items described in the foregoing paragraphs now existing or hereafter arising, and all substitutions therefore, improvements and enhancements thereto, replacements thereof, or accessions thereto.
- (I) All personal property and fixtures now and hereafter acquired in furtherance of the purposes of this Operating Agreement. Certain of the above-described items are, or are to become, fixtures on the Contract Area.
- (J) The proceeds and products of collateral are also specifically covered.

Property Subject to Liens:

- (A) All real property, within the Contract Area, including all oil, gas and associated substances of value in, on or under the Contract Area, or which may be extracted therefrom.
- (B) All fixtures within the Contract Area.
- (C) All real property and fixtures now and hereafter acquired in furtherance of the purposes of this Operating Agreement.

The above items will be financed at the wellhead of the well or wells located on the Contract Area, and this Memorandum is to be filed for record in the real estate records of the county and in the Uniform Commercial Code records in which the Contract Area is located.

On default of any covenant or condition of the Operating Agreement, in addition to any other remedy afforded by law, each party to the Operating Agreement and any successor to such party by assignment, operation of law, or otherwise, shall have, and is hereby given and vested with, the power and authority to take possession of and sell any interest which the defaulting party has in property identified above securing the obligations provided in the Operating Agreement and to foreclose this lien and security interest in the manner provided by law.

Upon expiration of the Operating Agreement and the satisfaction of all debts and outstanding interest, the Operator shall file of record a release and termination on behalf of all parties concerned. Upon the filing of such release and termination, all benefits and obligations under this Memorandum shall terminate as to all parties who have executed or ratified this Memorandum. In addition, the Operator shall have the right to file a continuation statement on behalf of all parties who have executed or ratified this Memorandum shall be executed or ratified this Memorandum.

It is understood and agreed by the parties hereto that if any part, term or provision of this Memorandum is held to be illegal or in conflict with any applicable state or federal law or regulation, the validity of the remaining portions or provisions shall not be affected, and the rights and obligations of the parties shall be construed and enforced as if the Memorandum did not contain the particular part, term or provision held to be invalid.

This Memorandum shall be binding upon and shall inure to the benefit of the parties hereto and to their respective heirs, devisees, legal representatives, successors and assigns.

A party having an interest in the Contract Area can ratify this Memorandum by execution hereof or a separate counterpart hereof or by execution and delivery of an instrument of ratification, adopting the provisions of this Memorandum or agreeing to be bound by the terms hereof. Any such ratification shall have the same effect as if the ratifying party had executed this Memorandum or a counterpart thereof. By execution or ratification of this Memorandum, such party hereby consents to its ratification and adoption by any party who may have or may acquire any interest in the Contract Area.

The parties hereto agree to execute, acknowledge and deliver or cause to be executed, acknowledged and delivered any instrument, or take any action necessary or appropriate to effectuate the terms of the Operating Agreement or any Exhibit, instrument, certificate or other document pursuant thereto.

This Memorandum may be executed or ratified in one or more counterparts and all of the executed or ratified counterparts shall together constitute one instrument. For purpose of recording, only one copy of this Memorandum with individual signature pages attached thereto needs to be filed of record.

Executed this 1st day of July, 2018.

OPERATOR: TH Exploration, LLC

By: Name: Sean Willis

Name: Sean Willis Title: Sr. Vice President

NON-OPERATOR: HG Energy II Appalachia, LLC

By:

Name: Jared Hall Title: President

NON-OPERATOR: TH Exploration II, LLC

By: David D. Kalil

Name: David Kalish Title: Sr. Vice President - Land

間底 0 9 8 6) 脇艇	02	90
------------	------	----	----

ACKNOWLEDGEMENT

4705102115

COMMONWEALTH OF _ TENNSYLVANIA)) SS:	
COUNTY OF WASHINGTON)	33:

On this the 11th day of July 2018, before me, a notary public, the undersigned authority, personally appeared Sean Willis, who acknowledged his self to be the Sr. Vice President of TH Exploration, LLC, a limited liability company, and that he as such Sr. Vice President being authorized to do so, executed the foregoing instrument for the purposed therein contained by signing the name of the limited liability company by his self as Sr. Vice President.

IN WITNESS WHEREOF, I hereunto set my hand and official seal.	
My Commission Expires: 2/16/2020_Signature/Notary Public:	D. D. Th
Name/Notary Public (print): DADIO G. DeLTUCO	COMMONWEALTH OF PENNSYLVANIA NOTARIAL SEAL David Gabriel DeLailo, Notary Public Cecil Township, Washington County My Commission Expires February 16, 2020
ACKNOWLEDGEMENT	
COMMONWEALTH OF Peans St JAN 1A)) SS: COUNTY OF Washington)	

On this the 11th day of July 2018, before me, a notary public, the undersigned authority, personally appeared David D. Kalish, who acknowledged his self to be the Sr. Vice President - Land of TH Exploration II, LLC, a limited liability company, and that he as such Sr. Vice President – Land being authorized to do so, executed the foregoing instrument for the purposed therein contained by signing the name of the limited liability company by his self as Sr. Vice President - Land.

IN WITNESS WHEREOF, I hereunto set my hand and official seal. My Commission Expires: 2/16/2020 Signature/Notary Public:
Name/Notary Public (print): DAD G. DE(ALLO NOTARIAL SEAL David Gabriel DeLaito, Notary Public Cecil Township, Weshington County My Commission Expires February 16, 2020
ACKNOWLEDGEMENT
STATE OF <u>WEST VIRGINIA</u>)) SS: COUNTY OF <u>WOOD</u>)
This instrument was acknowledged before me on the day of, 2018 by Jared Hall, as President of HG Energy II Appalachia, LLC, a Delaware limited liability company, on behalf of said company.
Given under my hand and seal this the day of, 2018.
President of HG Energy II Appalachia, LLC, a Delaware limited liability company, on behalf of said company.

Notary Public, State of _____

Prepared by and please return to: TH Exploration, LLC 380 Southpointe Boulevard, Suite 200 Canonsburg, PA 15317

BOOK 0 9 8 8 PAGE 4 28 10 5 1 0 2 1 1 5

The parties hereto agree to execute, acknowledge and deliver or cause to be executed, acknowledged and delivered any instrument, or take any action necessary or appropriate to effectuate the terms of the Operating Agreement or any Exhibit, instrument, certificate or other document pursuant thereto.

This Memorandum may be executed or ratified in one or more counterparts and all of the executed or ratified counterparts shall together constitute one instrument. For purpose of recording, only one copy of this Memorandum with individual signature pages attached thereto needs to be filed of record.

Executed this 1st day of July, 2018.

OPERATOR: TH Exploration, LLC

By: _____ Name: _____ Title:

NON-OPERATOR: HG Energy II Appalachia, LLC

Name: Jared Hall By: ¢

Title: President

NON-OPERATOR: TH Exploration II, LLC

100K 0 9 8 8 PAGE 0 2 9 2

4705102115

ACKNOWLEDGEMENT

STATE OF _____) SS:

COUNTY OF

2018, before me, a notary public, the undersigned On this the day of authority, personally appeared Sean Willis, who acknowledged his self to be the Sr. Vice President of TH Exploration, LLC, a limited liability company, and that he as such Sr. Vice President being authorized to do so, executed the foregoing instrument for the purposed therein contained by signing the name of the limited liability company by his self as Sr. Vice President.

IN WITNESS WHEREOF, I hereunto set my hand and official seal.

My Commission Expires: Signature/Notary Public:

Name/Notary Public (print):

ACKNOWLEDGEMENT

STATE OF) SS:

COUNTY OF

On this the _____ day of _____ 2018, before me, a notary public, the undersigned authority, personally appeared David D. Kalish, who acknowledged his self to be the Sr. Vice President -Land of TH Exploration II, LLC, a limited liability company, and that he as such Sr. Vice President - Land being authorized to do so, executed the foregoing instrument for the purposed therein contained by signing the name of the limited liability company by his self as Sr. Vice President - Land.

IN WITNESS WHEREOF, I hereunto set my hand and official seal.

Signature/Notary Public: My Commission Expires:

Name/Notary Public (print):

ACKNOWLEDGEMENT

STATE OF WEST VIRGINIA SS:

COUNTY OF WOOD

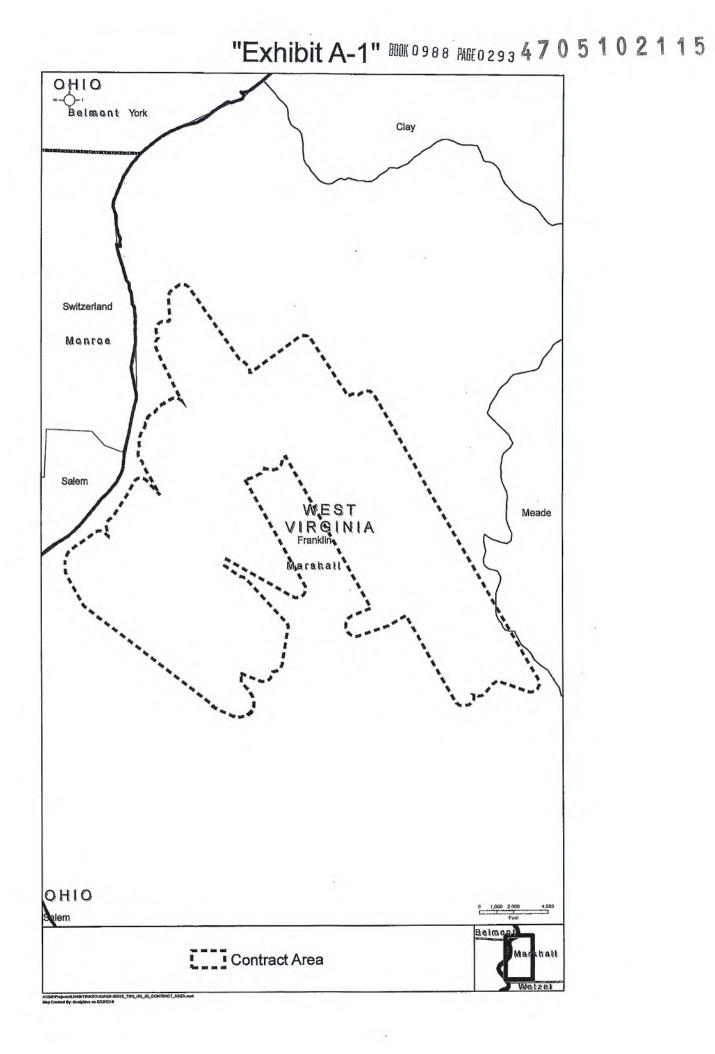
This instrument was acknowledged before me on the 11 day of 3uly, 2018 by Jared Hall, as President of HG Energy II Appalachia, LLC, a Delaware limited liability company, on behalf of said company.

Given under my hand and seal this the 11 day of July_, 2018.



Prepared by and please return to: TH Exploration, LLC 380 Southpointe Boulevard, Suite 200 Canonsburg, PA 15317

Jeanine M. Saulton Notary Public, State of Wish Virginia



MAK 0 988 MAE 0 294

	Exhibit ' TH Explora								
	TH Explorat								
SPECIFIC LEASES SUBJECT TO THIS AGREEMENT									
il:UcescalD	Contraction Contraction Contraction	slease Date	County .	Seie	Book	Par			
10*14042	RALPH B TAYLOR	12/4/2007	Marshall	wv	665	487			
10*14043	PATRICK R. WALSH	1/4/2011	Marshall	wv	725	566			
10*14044	JOSEPH WESLEY GALLAHER, II	1/4/2011	Marshall	wv	724	232			
10*14045	LAMOYNE BAKER	1/4/2011	Marshall	WV	724	236			
10*14046	CHARLES THOMPSON GALLAHER, II	1/4/2011	Marshall	wv	724	234			
10*14047	LESLIE ANN BLYTHE	2/2/2011	Marshall	WV	726	645			
10*14048	BRYANNA FLYNN RANKIN	1/11/2011	Marshall	WV	727	3			
10*14049	WILDA WINTERS	1/25/2011	Marshall	wv	726	643			
10*14050	JUDITH L. CHAMBERS	1/4/2011	Marshall	WV	726	647			
10*14051	AMANDA L. SMITH	1/4/2011	Marshall	WV	727	572			
10*14052	MAY ELIZABETH GALLAHER BROWNIN	1/4/2011	Marshall	wv	727	568			
10*14053	LARRY D. MCWHORTER	2/2/2011	Marshall	WV	727	570			
10*14054	RUDOLPH RAUKAR, JR.	2/22/2011	Marshall	WV	730	189			
10*14055	VICTOR PEDDICORD	1/11/2011	Marshall	WV	730	193			
10*14056	WALLACE T. BERRY	4/5/2011	Marshall	WV	731	156			
10*14057	THE SAMUEL MILTON SHEETS TRUST	4/7/2011	Marshall	WV	732	624			
10*14058	NANCY HOFSTATTER	4/5/2011	Marshall	WV	732	628			
10*14059	LAURA BERRY MCGLYNN	4/5/2011	Marshall	WV	732	622			
10*14060	SUSAN E GORE	5/2/2012	Marshall	WV	768	488			
10*14061		5/2/2012	Marshall	WV	770	476			
10*14062	REBECCA MCMILLAN	9/4/2011	Marshall	WV	803	482			
10*14063	DAVID BURKETT	9/4/2011	Marshall	WV	803 843	480 452			
10*14064 10*14067	CIRRUS MINERALS LLC REVA FRANZE	6/1/2011 1/25/2008	Marshall Marshall	WV WV	666	452			
10*14099	SOUTHERN COUNTRY FARMS INC	1/18/2008	Marshall	wv	666	489			
10*14100 10*14101 10*14102 10*14103 10*14103 10*14104 10*14105 10*14106	SAMMY EDWARD WHITLATCH RICHARD P WHITLATCH GLORIA TERRILL ROSE R DAUGHERTY AND JAMES N GLENNA ANDERSON AND DALE ANDER WENDELL RINE AND CAROLYN RINE GARY E RINE	11/9/2007 11/9/2007 3/18/2010 3/18/2010 3/18/2010 3/18/2010 3/18/2010	Marshall Marshall Marshall Marshall Marshall Marshall Marshall	wv wv wv wv wv wv	665 665 698 698 698 698 698 698	369 366 633 635 625 627 629			
10*14107	ARCHIE WAYNE WHIPKEY	3/18/2010	Marshall	wv	698	631			
10*14108	LOIS M MYERS	3/18/2010	Marshall	wv	698	637			

MUK 0988 MAF0.295

		WV	720	236
/10/2008	Marshall	wv	669	374
/25/2014	Marshall	wv	827	566
/10/2008	Marshall	wv	669	367
/10/2008	Marshall	wv	669	360
/15/2013	Marshall	wv	813	450
/15/2013	Marshall	wv	813	450
/15/2013	Marshall	wv	813	448
/15/2013	Marshall	wv	813	446
/1/2014	Marshall	WV	833	525
/1/2014	Marshall	wv	836	96
/1/2014	Marshall	wv	836	94
/26/2010	Marshall	WV	695	460
/20/2010	Marshall	wv	720	233
/15/2006	Marshall	wv	655	547
/25/2011	Marshall	wv	725	141
/27/2011	Marshall	wv	727	1
/26/2011	Marshall	wv	749	532
/22/2012	Marshall	wv	764	302
/13/2012	Marshall	wv	772	69
/1/2014	Marshall	wv	840	165
/9/2009	Marshall	wv	681	507
		wv		515
/20/2009	Marshall	VVV	681	513
/29/2010	Marshall	WV	708	107
/25/2014	Marshall	WV	827	556
/10/2010	Marshall	wv	715	414
6	6/10/2010	6/10/2010 Marshall	6/10/2010 Marshall WV	6/10/2010 Marshall WV 715

10*14620	ANITA R MILLER	6/10/2010	Marshall	wv	715	416
10*14621	WILLIAM DALE AND NOREEN G MILL	6/10/2010	Marshall	wv	715	415

BOOK	8860	PAGE 0 2 9 7
		HULUZYI

					1029	1	
10*14622	KELLY D MILLER	6/29/2010	Marshall	wv	713	606	
10*14623	DUANE D MILLER	6/29/2010	Marshal)	wv	717	149	-

<u>BOOK O</u>	988 附近0298	·····	·			
10*14524	DOUGLAS E MILLER	7/6/2010	Marshal!	wv	725	559
10 *146 25	JACQUELYN J JOHNSON	8/4/2010	Marshall	wv	715	616

的做0988 M健0299

.

	······································			DO PAU	EU 2 9 (9
10 * 14626	STEVEN POND	8/13/2010	Marshall	wv	715	622
10*14627	BRIAN AND LENA POND	7/28/2010	Marshall	wv	717	51

<u> </u>	<u>8 Maro 300</u>					
10*14628	TEXYN L AND GEORGIA A MILLER	7/22/2010	Marshall	wv	715	514
10*14629	GERALD R AND LEE A MILLER	7/22/2010	Marshall	wv	717	1

· · · · · · · · · · · · · · · · · · ·						<u> </u>
10*14630	BARBARA K BURLEY	7/22/2010	Marshail	wv	716	637
10*14631	LISA ANN MILLER	8/13/2010	Marshall	wv	715	520
10*14632	DELORES J. MYERS	8/21/2010	Marshall	wv	716	643

·

<u>100K 0 9 8</u>	8 MED 30 2	<u></u>		r	· ····· -	r
10*14633	MARIA T. FLORES	7/22/2010	Marshall	wv	719	318
10*14634	RUSSELL BLAKE & MARY BLAKE	7/9/2012	Marshall	wv	773	568
10*14635	COMMERCIAL OPTICAL MANUFACTURING INC	4/18/2012	Marshall	wv	775	21
10*14636	WANDA RIDING	4/5/2013	Marshall	wv	794	503
10*14637	KIMBERLY S. DENNY	4/4/2013	Marshall	wv	794	511
10*14638	HUGH YOHO	4/4/2013	Marshall	wv	794	478
10*14639	GARY PARSONS	4/4/2013	Marshall	wv	794	521
10*14640	SHERRI SNYDER	5/13/2013	Marshall	wv	799	545
10*14641	LORA LANGLEY	6/6/2013	Marshall	wv	800	621
10*14642	MARY B. FERRIS BY REBECCA R. F	7/27/2013 [,]	Marshall	w	808	457
10*14643	MARTHA RENEE ROBINSON	5/3/2013	Marshall	wv	809	541
10*14644	CHERYL HILL	9/25/2013	Marshail	wv	809	517

NIK 0988 NEF0303

•

-

.

	······································		BUUN	0988	<u> Mar o</u>	303
10*14645	RANDY BERISFORD	9/5/2013	Marshall	wv	810	328
10*14646	PENNY ELAINE MENENDEZ	3/12/2014	Marshall	wv	822	266
10*14647	JAMES W ROBINSON III	7/3/2014	Marshail	wv	836	102
10*14648	LORI ANN ROBINSON	7/3/2014	Marshall	wv	836	104
10*14649	DONALD GARY GROVES II	7/18/2014	Marshall	wv	842	382
10*14650	TIMOTHY DWIGHT GROVES	9/8/2014	Marshali	wv	842	384
10*14651	DAVID V CALDWELL	7/3/2014	Marshall	wv	842	386
10*14652	CANDICE GUTIERREZ	9/26/2013	Marshall	wv	842	388
10*14653	KRISTIN DOUGLAS	9 /4/201 4	Marshall	wv	.842	390
10*14654	KATHY JO RUNYON AND ROBERT PAT	2/11/2015	Marshall	wv	854	607
10*14655	RONALD R JOHNSON	3/17/2011	Marshall	wv	737	483
10*14688	DEBBIE RICHMOND	11/30/2012	Marshali	wv	786	398
10*14690	DANA HAMBEL	1/10/2013	Marshall	wv .	789	289
10*14692	BARBARA ANN DEEM	8/21/2013	Marshall	wv	804	247
10*14693	CHARLES DOWNS	8/30/2013	Marshall	wv	809	501
10 *14694	MARY FUNK	2/5/2014	Marshali	wv	821	36
10*14695	KATHY MITCHELL	2/6/2014	Marshall	wv	822	258
10*14696	MCKENZIE ANN ADAMS	2/6/2014	Marshall	wy	827	224
10*14697	ANGELA ADAMS WILHITE	1/23/2014	Marshail	wv	839	533
10*14698	JASON ADAMS	9/5/2014	Marshail	wv	842	372

.

•

800K 0 9 8 8 PAE 0 3 0 4

د

-				[l	
10*14699	CNX GAS COMPANY LLC AND NOBLE	6/11/2014	Marshall	wv	833	514
10*14701	ROSEITA THORNTON	11/19/2015	Marshall	wv	885	600
10*14702	BOUNTY MINERALS LLC	4/2/2010	Marshall	wv	708	71
10*14778	RALPH RANDY HOYT	4/4/2013	Marshall	wv	794	507
10*14892	DEBORAH BLOUGH	10/1/2013	Marshall	wv	808	489
10*14893	ROBERT CRAIG MONTGOMERY	10/1/2013	Marshall	wv	808	487
10*14894	MARILYN JEAN NOEL	9/27/2013	Marshal]	wv	808	485
10*14895	DENISE ANN GALE	10/23/2013	Marshall	wv	815	242
10*14896	DEBRA JANE GALE	10/23/2013	Marshall	wv	818	566

			BOOK G	988	PAGE O. 3	05
10*14898	SHERLEY RAY STOWE	11/19/2013	Marshall	wv	813	444
10*14899	SANDRA J HARMON AND WALTER D HARMON	11/19/2013	Marshali	wv	813	442

. 800	X0988 PAGE0306	_				
10*14900	STANLEY EUGENE STOWE	11/19/2013	Marshall	wv	813	440
10*14901	MARGARET CLICKNER	12/5/2013	Marshall	wv	815	244

10°14902 BENNY MILLER 7/10/2014 Marshall WV 836 98					<u>800k o 9</u>	8-8 M	<u>[030</u>	7
	10*14	4902	BENNY MILLER	7/10/2014	Marshali	wv	836	98
		4903	SUE PRUITT	7/10/2014	Marshall	wv	836	100

.

,

BOOK 0 9 8 8 PAGE 0 3 0 8

		·····	_ <u></u>			
10*14904	LEROY MILLER	10/21/2014	Marshall	w	846	398
10*14905	JAMES K MILLER	3/5/2015	Marshali	w	854	610

	· · · · · · · · · · · · · · · · · · ·			888 (ANE O 3	09
10*14906	MARY LOU MILLER-HORTON	3/5/2015	Marshali	w	862	417
10*14911	FORREST MILLER	2/4/2014	Marshall	wv	819	316
10*14914	CHESTNUT HOLDINGS, INC.	3/25/2014	Marshail	wv	827	548
10*14915	CHESTNUT HOLDINGS, INC.	3/25/2014	Marshall	wv	827	552
10*14918	CHESTNUT HOLDINGS INC	7/1/2014	Marshall	WV	836	115
10*14919	CHESTNUT HOLDINGS INC	7/1/2014 7/1/2014	Marshall Marshall	wv	836 836	117 119
10*14920	CHESTNUT HOLDINGS INC		Marshall	wv	840	444
10*14925 10*14928	MOUNTAIN TOP PRODUCTIONS LLC	3/27/2014 3/29/2007	Marshall	wv	660	517
10*14938	CHARLES F HAYNES AND DIANA L H	7/30/2010	Marshali	wv	711	306
10*14941	HILDA DELORIS BAXTER	7/12/2012	Marshall	wv	775	53
10*14942	AARON PAUL HOLDREN	9/23/2010	Marshall	wv_	720	132
10*14945	LEROY ANDERSON AND DONNA K AND	2/17/2011	Marshall	wv	735	433
10*16609	C PATRICIA WOBIG	10/3/2016	Marshall	wv	916	118
10 10000	RICHARD B SMITH SR AND EVELYN MARIE SMITH	10/3/2016	Marshall	wv	916	120
10*16610	KICHARD B SIGITTI SK AND EVELTIN MARKE SMITTI					
	ROBERT L SHIELDS AND REBECCA A SHIELDS	1/25/2017	Marshall	wv	942	27

HOK 0988 PAGE 0310

.

			r	· · · · · · · · · · · · · · · · · · ·		
10*16875	CHRISTOPHER M EARICH AND BREA D EARICH	2/17/2017	Marshali	wv	917	99
10*16877	RENEE E CAIN AND GERALD D CAIN JR	2/18/2017	Marshall	wv	917	89
10*16878	DIANE L GOODE	2/18/2017	Marshall	wv	917	91
10*16908	LIONEL L AND MARY LEE PERSINGER	12/10/2016	Marshali	wv	910	51
10*16913	LIONEL L AND MARY LEE PERSINGER	12/10/2016	Marshall	wv	910	57
10*16914	LIONEL L AND MARY LEE PERSINGER	12/10/2016	Marshall	wv	910	54
10*16918	LIONEL LAND MARY LEE PERSINGER	12/10/2016	Marshall	wv	910	60
10*16940	PATRICIA A RICHMOND	2/28/2017	Marshali	wv	915	127
10*16994	MARTHA M RUTAN	2/22/2017	Marshall	wv	942	31
10*17329	JOHN P ICARD AND REVA J ICARD	1/3/2017	Marshall	wv	943	524
10*17454	MARGARET A BONNETT	1/12/2017	Marshall	wv	940	431
10*17492	DIANA L WELLMAN	1/14/2017	Marshall	wv	940	434
10*17493	DENNIS D CALDWELL AND APRIL N CALDWELL	1/21/2017	Marshali	wv	942	409
10*17512	BONNIE LOU POSTLEWAIT	2/20/2017	Marshall	wv	917	68
10*17530	WOODROW N WARD AND HILDA A WARD	2/7/2017	Marshall	wv	916	208

		·	<u> MMK 0 9 8</u>	8 MAR	<u>031</u>	
10*17547	JAMES CONTRERAS AND CATHERINE CONTRERAS	2/15/2017	Marshall	WV	942	400
10*17548	RICHARD ARTHUR VAN GROL AND JEANNE MARIE VAN GROL	2/23/2017	Marshall	wv	942	398
10*17600	KENNETH ALLEN AND CARLA JO ALLEN	3/6/2017	Marshall	wv	916	129
10*17627	NATHAN D YODER	3/17/2017	Marshall	wv	917	62
10*17635	SARAH K SCHNEIDER AND DANIEL K SCHEIDER	3/13/2017	Marshall	wv	942	414
10*17643	DONALD R SLAUGHTER AND LOLA SLAUGHTER	3/11/2017	Marshail	wv	940	445

NOK 0 9 8 8 PAGE 0 3 1 2

							1
10*17718	MARY ELLEN & THOMAS C DAVIS	3/16/2017	Marshall	wv	TBD	TBD	¥
10*17812	POTOMAC MINERAL GROUP LLC	4/3/2017	Marshall	wv	940	437	
10*17826	ALLDALE MINERALS II LP	4/7/2017	Marshall	wv	940	439	
10*17916	MARY E BISHOP	4/17/2017	Marshall	wv	927	167	

10*17968	IDA RUTAN	3/9/2017	Marshall	wv	958	402
10*18045	KLOVA ANN MORRIS	4/25/2017	Marshall	wv	927	114
10*18046	BRIAN A & CHARLOTTIE MULL	4/27/2017	Marshall	wv	TBD	TBD
10*18051	WILLIAM R LEVASSEUR JR	3/24/2017	Marshall	wv	919	257
10*18054	TOM KROL AND DAWN E KROL	3/24/2017	Marshall	wv	923	434
10*18068	CHRISTINA BOARDWINE AND BOBBY W BOARDWINE	3/24/2017	Marshall	wv	919	247
10*18121	LAWRENCE EUGENE ANDERSON AND NICOLE M ANDERSON	5/5/2017	Marshall	wv	927	68
10*18124	DAVID E YOHO	4/26/2017	Marshall	wv	927	70
10*18126	BARBARA ANN ADKINS JOHNSON	5/12/2017	Marshall	WV	929	556
10*18174	THE ESTATE OF ROY JOSEPH LEACH	5/18/2017	Marshall	WV	927	647
10*18202	TERRANCE V POWDERLY SR	5/1/2017	Marshall	wv	929	85

MMK 0 988 PAGE 0 3 1 4

00007 0 -		r—				
10*18209	CORRINE E VERNA & JONATHAN C VERNA	5/9/2017	Marshali	wv	929	82
10*18210	DAVID F POWEDERLY JR AND NANCY A POWDERLY	5/11/2017	Marshall	wv	929	87

------·

<u> </u>	r		<u> </u>	988	PAGE O 3	1.5
10*18211	REBECCA LYNN KIER AND ERIC JAMES KIER	5/19/2017	Marshall	wv	929	90
10*18212	THOMAS C DAVIS AND MARY ELLEN DAVIS	4/26/2017	Marshall	wv	929	92

BOOK O	988 AAGO 316					
10*18213	THOMAS A POWDERLY	5/11/2017	Marshall	w	929	94
10*18214	ANNE M AND JOHN LEACH	5/10/2017	Marshall	wv	929	96

10°18215 MARGARET J WHITFORD AND LANCE W WHITFORD 5/5/2017 Marshall WV 929 103 10°18217 JODY LANE ANDERSON AND MICHELE MARIE 5/2/2017 Marshall WV 929 101 10°18217 JODY LANE ANDERSON AND MICHELE MARIE 5/2/2017 Marshall WV 929 101 10°18217 IODY LANE ANDERSON S/2/2017 Marshall WV 929 101 10°18218 ERIN E SCHOLL 5/11/2017 Marshall WV 929 106				<u> </u>	9 88 {	AGE O 3	, 7
10°18217 Marshall WV 92.9 101 ANDERSON 5/2/2017 Marshall WV 92.9 101	10*18215	MARGARET J WHITFORD AND LANCE W WHITFORD	5/5/2017	Marshall	wv	929	103
10*18218 ERIN E SCHOLL 5/11/2017 Marshall WV 929 106	10*18217		5/2/2017	Marshall	wv	929	101
	10*18218	ERIN E SCHOLL	5/11/2017	Marshall	wv	929	106

··· —

10*18270	GERALD L BISHOP III	5/26/2017	Marshall	wv	943	10
10*18280	DEBRA L RICHEY AND JAMES F RICHEY SR	5/12/2017	Marshall	wv	929	108
10*18335	MEGAN HAGERTY	6/2/2017	Marshall	wv (TBD	TBD
		k				
10*18339	RESOURCE MINERALS HEADWATER I LP	6/9/2017	Marshall	wv	940	448
10*18339 10*18373	RESOURCE MINERALS HEADWATER I LP SARAH K SCHNEIDER AND DANIEL K SCHEIDER	6/9/2017 6/2/2017	Marshall Marshall	wv	940 931	448 391
10*18373	SARAH K SCHNEIDER AND DANIEL K SCHEIDER	6/2/2017	Marshall	wv	931	391
10*18373 10*18375	SARAH K SCHNEIDER AND DANIEL K SCHEIDER DENNIS D CALDWELL AND APRIL N CALDWELL	6/2/2017 5/26/2017	Marshall Marshall	wv	931 931	391 394
10*18373 10*18375 10*18396	SARAH K SCHNEIDER AND DANIEL K SCHEIDER DENNIS D CALDWELL AND APRIL N CALDWELL LOUIS AULENBAUCHER	6/2/2017 5/26/2017 6/22/2017 6/27/2017 6/29/2017	Marshall Marshall Marshall Marshall Marshall	wv wv wv wv wv	931 931 932 932 932	391 394 468 536 186
10*18373 10*18375 10*18396 10*18403	SARAH K SCHNEIDER AND DANIEL K SCHEIDER DENNIS D CALDWELL AND APRIL N CALDWELL LOUIS AULENBAUCHER ANGELA B CRAWFORD AND DANA ALAN CRAWFORD	6/2/2017 5/26/2017 6/22/2017 6/27/2017 6/29/2017 6/28/2017	Marshall Marshall Marshall Marshall	wv wv wv wv	931 931 932 932	391 394 468 536
10*18373 10*18375 10*18396 10*18403 10*18454	SARAH K SCHNEIDER AND DANIEL K SCHEIDER DENNIS D CALDWELL AND APRIL N CALDWELL LOUIS AULENBAUCHER ANGELA B CRAWFORD AND DANA ALAN CRAWFORD IMALEE D LLOYD AND GARY R LLOYD	6/2/2017 5/26/2017 6/22/2017 6/27/2017 6/29/2017	Marshall Marshall Marshall Marshall Marshall	wv wv wv wv wv	931 931 932 932 932	391 394 468 536 186
10*18373 10*18375 10*18396 10*18403 10*18454 10*18455	SARAH K SCHNEIDER AND DANIEL K SCHEIDER DENNIS D CALDWELL AND APRIL N CALDWELL LOUIS AULENBAUCHER ANGELA B CRAWFORD AND DANA ALAN CRAWFORD IMALEE D LLOYD AND GARY R LLOYD DEBRA HARTLEY AND RICHARD HARTLEY	6/2/2017 5/26/2017 6/22/2017 6/27/2017 6/29/2017 6/28/2017	Marshall Marshall Marshall Marshall Marshall Marshall	wv wv wv wv wv wv	931 931 932 932 933 933	391 394 468 536 186 183

MIKO988 MGEO319

	·····			1 8 8 H	IGE 0.3.	A
10*18597	MARK ALLEN LENENBERG	7/5/2017	Marshall	wv	934	638
10*18636	CHERYL STEFFEN AND GREGORY STEFFEN	7/18/2017	Marshall	wv	936	240
10*18637	THOMAS RICHMOND YOUNG ANITA A YOUNG	7/14/2017	Marshail	wv	936	244
10*18638	TAMMY L MITCHELL AND ADAM J MITCHELL	7/24/2017	Marshall	wv	936	248
10*18655	LESLIE A RUBCICH	7/13/2017	Marshall	wv	936	83
10*18672	CARLA D RAKOSKIE	7/14/2017	Marshall	wv	936	87
10*18680	SAMANTHA A RADER	7/19/2017	Marshail	wv	936	137
10*18689	THE ESTATE OF ROY JOSEPH LEACH	7/19/2017	Marshall	wv	936	141
10*18722	HIRAMS ESTATE FAMILY LIMITED LIABILITY LIMITED PARTNERSHIP	7/30/2017	Marshall	wv	938	523
10*18724	TRACY M KESTERSON	7/31/2017	Marshall	wv	938	521
10*18730	TOM KROL AND DAWN E KROL	6/7/2017	Marshall	wv_	935	129
10*18731	CHRISTINA BOARDWINE AND BOBBY W BOARDWINE	6/7/2017	Marshall	wv	935	124
10*18737	PHYLLIS R CLARK AND PAUL R CLARK	7/28/2017	Marshall	wv	938	259
10*18738	DAVID W. GOULDSBERRY AND DARLENE M. GOULDSBERRY	7/28/2017	Marshall	wv	938	253
10*18739	CHERYL A SEARS AND JOHN SEARS	7/28/2017	Marshall	wv	938	251
10*18740	JOHN F CUNNINGHAM AND BERNEICE K CUNNINGHAM	7/29/2017	Marshall	wv	938	249
10*18741	RONALD GOULDSBERRY AND NANCY GOULDSBERRY	7/28/2017	Marshall	wv	938	255
10*18742	HARLEY E GOULDSBERRY	7/28/2017	Marshall		938	257
10*18743	DONALD K KIDD AND CAROLYN E KIDD	7/29/2017	Marshall	wv	938	263
10*18744	JAMES H CUNNINGHAM AND CARLENE K CUNNINGHAM	7/27/2017	Marshall	wv	938	265
10*18745	MARTA J RUBCICH	7/25/2017	Marshall	wv	938	454
10*18760	DAVID HAMBEL	7/25/2017	Marshall	wv	938	452
10*18796	DWG OIL & GAS ACQUISITIONS LLC	7/28/2017	Marshall	wv	938	476
10*18804	WILLIAM R LEVASSEUR JR	6/9/2017	Marshall	wv	935	78

10*18806 E SHIELA PAVLOVICH 6/2/2017 Marshall wv 929 576 10*18812 PATRICIA L KULAVIK AND JOHN KULAVIK 7/31/2017 · Marshall wv 938 19 10*18813 RICKY JOE KIDD AND SUSAN KIDD 7/29/2017 Marshali wv 938 21 10*18827 ERIN E SCHOLL 7/27/2017 wv Marshall 937 626 10*18835 REBECCA LYNN KIER AND ERIC JAMES KIER 7/28/2017 Marshall ŵv 937 405 10*18836 JOHN W MIDCAP AND ELDA FAYE MIDCAP 7/28/2017 Marshall wv 941 450 10*18945 DAVID E GRAY 8/12/2017 Marshall WV 939 386 10*18946 OWEN MICHAEL BARR AND TARA C BARR 8/12/2017 Marshall wv 939 388 10*18968 E SHIELA PAVLOVICH 8/17/2017 Marshail wv 940 291 JEANNE MARIE VAN GROL AND RICHARD ARTHUR 10*18969 8/16/2017 Marshall wv 941 289 VAN GROL 10*18970 DONALD E BERISFORD 8/8/2017 Marshall wv 941 287 10*18971 WONETTA V JOHNSON & NORMAN G JOHNSON wv 285 8/17/2017 Marshall 941 10*18972 MARGARET CLICKNER 8/14/2017 Marshall wv 941 281 10*18998 STEPHEN M CUNNINGHAM 353 8/18/2017 Marshail wv 940 10*18999 DENNIS E KIDD AND KIMBERLEY KIDD 8/17/2017 Marshall wv 940 351 10*19009 LAMOYNE BAKER wv 554 12/28/2007 Marshall 665 10*19012 RAYMOND K MILLER MICHELE A MILLER wv 1/8/2013 Marshall TBD TBD 10*19017 PAUL A RINE AND DEBRA A RINE 4/3/2013 Marshall ŴV TBD TBD 10*19021 MARCELLUS TX MINERAL PARTNERS LTD 6/1/2D13 Marshall wv 800 216 10*19030 KATHLEEN R CUSTEAD 9/4/2013 wv 39 Marshall 806 10*19034 JMK IRREVOCABLE TRUST 10/20/2013 145 Marshall wv 813 10*19035 PURPLEBURGH VENTURES, LLC 10/20/2013 Marshall wv 813 138 10*19036 HAROLD W HOWARD JR 10/23/2013 Marshall wv 813 91 10*19037 NEVELLE SEELEY wv 116 10/23/2013 Marshall 813 10*19038 PHYLLIS L PARSONS 10/23/2013 Marshall wv 814 379 10*19039 RALPH B RUSSELL MARY ANN RUSSELL 10/24/2013 Marshall wv 813 106 10*19040 RUTHANNE RUSSELL TOPPING 10/24/2013 Marshall WV 813 79 10*19041 CHERYL L HILL wv 101 10/25/2013 813 Marshall 10*19043 JACK R BERISFORD LINDA JO BERISFORD 10/30/2013 Marshall wv 96 813 10*19045 JOHN W MURDOCK HELEN CAROLINA MURDOCK 10/30/2013 Marshail wv 814 327 10*19046 **CAROL J WEINSTEIN** 10/31/2013 Marshall wv 813 33 10*19047 DEBORAH CROSTEN-PURCELL wv 11/4/2013 Marshall 813 28 10*19048 JANET FRANKHAUSER WILSON 11/4/2013 Marshall wv 817 627 10*19049 **RUTH ANN FERRIS** 11/5/2013 Marshall wv 814 313 10*19050 LARRY F JEFFERSON CATHY L JEFFERSON wv 814 473 11/5/2013 Marshall 10*19054 MARSHA BERISFORD 11/13/2013 Marshali wv 813 630

10*19055

DONNA J GORDYAN

11/18/2013

wv

814

468

Marshali

HIOK 0988 PAGE0321

			nonu o	000	rrueus	21
10*19056	LESLIE R KEYS	11/20/2013	Marshail	wv	814	463
10*19057	JACK MICHAEL FOREMAN	11/21/2013	Marshall	wv	817	640
10*19059	MARY VANESSA GILSON	11/26/2013	Marshali	wv	815	464
10*19060	ALYSIA JORDAN	12/2/2013	Marshall	wv	815	135
10*19061	ANN WOLLSCHLEGER	12/2/2013	Marshall	wv	817	615
10°19063	JULIE SPRINGWATER	12/18/2013	Marshall	wv	818	120
10*19066	MICHAEL L FRANKHAUSER	1/7/2014	Marshall	wv	818	29
10*19067	TIMOTHY M BROWN	1/10/2014	Marshail	wv	818	39
10*19068	LINDA L RUPERT	1/14/2014	Marshall	wv	820	229
10*19069	SCOTT D FRANKHAUSER	1/24/2014	Marshall	wv	822	445
10*19071	DONNA L CLAPPER	2/3/2014	Marshall	wv	820	191
10*19074	PHILIP G FRANKHAUSER	2/6/2014	Marshail	wv	822	441
10*19076	FRANKHAUSER LIVING TRUST SUSAN LIVINGSTON, TRUSTEE	2/19/2014	Marshall	wv	826	495
10*19077	DAVID RUBCICH LESLIE A RUBCICH ET AL	2/26/2014	Marshall	wv	681	512
10*19080	REVOCABLE TRUST AGREEMENT CHARLES S HAMEL	3/25/2014	Marshall	wv	835	266
10*19081	RUDINA A FRANKHAUSER	4/12/2014	Marshall	wv	831	457
10*19098	DAVID H ARRICK AND LELAH M ARRICK	6/19/2013	Marshall	wv	800	505
10*19107	ALBERT F KAZEMKA	9/4/2014	Marshall	wv	853	73
10*19109	JOHN W. MILLER AND MARY ALICE MILLER, HUSBAND AND WIFE	10/8/2014	Marshail	wv	863	275
10*19121	JOE PAUL WELLMAN MARGARET ANN BONNETT ET AL	11/10/2011	Marshall	wv	773	518
10*19126	KEVIN R. CORLEY AND ANITA L. CORLEY, HUSBAND AND WIFE	12/8/2014	Marshail	wv	859	44
10*19127	WALTER C RINE AND CHERYL A RINE	12/8/2014	Marshail	wv	956	49
10*19128	RUDOLPH G FANKHAUSER	12/16/2014	Marshall	wv	860	258
10*19129	VERLA FLORENCE SHUTLER	12/19/2011	Marshall	wv	761	366
10*19130	FRANCES O HALL	1/4/2012	Marshall	wv	763	641
10*19132	KLOVA ANN MORRIS	1/19/2012	Marshall	wv	764	28
10*19134	REVA JUNE ICARD	1/21/2012	Marshall	wv	TBD	TBD
10*19136	WILLIAM L LITMAN	2/21/2012	Marshall	wv	772	90
10*19138	AARON DEAN LITMAN	3/13/2012	Marshali	wv	769	52
10*19139	HIRAM V MOORE	3/14/2010	Marshall	wv	699	53
10*19141	ROBERT W SPENCER JR NELUE MARIE SPENCER	5/1/2010	Marshail	wv	706	468
10*19142	GLEN Y MILLER	4/5/2012	Marshail	wv	772	518
10*19146	RAY E MINOR CATHY L MINOR	4/19/2010	Marshall	wv	706	293
10*19150	ROBERT W. RIGGENBACH & SHARON RIGGENBACH, HUSBAND AND WIFE	4/22/2010	Marshall	wv	706	301
10*19151		4/23/2010	Marshall	wv	702	423
10*19152	BETTY J PARRIOTT	4/24/2012	Marshall	wv	772	192
10*19153	JACK S HUGGINS JR	4/27/2010	Marshall	wv	700	396
10*19154	ROBERT H FISH PATSY C FISH	4/29/2010	Marshall	wv	706	631
10*19158	LEONARD PARSONS CONNIE & PARSONS	5/24/2010	Marshall	wv	705	125
10*19159	FRANKLIN C FRANCIS	6/9/2010	Marshall	wv	709	41
10*19164	KATHERINE A STALNAKER	7/15/2014	Marshall	wv	839	486
10*19165	VICKI LYNN WOOD	7/17/2012	Marshali	wv	775	73
	JAY A CONNER PATTY LOUISE CONNER	7/20/2010	Marshali	wv	724	156
10*19167		-			1	5.65
10*19167 10*19168	PAUL WHITT AND SANDY WHITT	7/20/2010	Marshall	wv	715	565
	· · · · · · · · · · · · · · · · · · ·	7/20/2010 7/21/2014	Marshall Marshall	 	715 839	260
10*19168	PAUL WHITT AND SANDY WHITT					f
10*19168 10*19169	PAUL WHITT AND SANDY WHITT DANIEL L RINE	7/21/2014	Marshall	wv	839	260
10*19168 10*19169 10*19170	PAUL WHITT AND SANDY WHITT DANIEL L RINE SUSAN M SMITH	7/21/2014 7/24/2010	Marshall Marshall	wv wv	839 706	260 583

Bill OS	88 PAGE 0 3 2 2		[1	r
10*19176	. MAUNA MAXINE BEYSER	9/8/2010	Marshali	wv	710	602
10*19177	NINA L KOVACS	9/29/2010	Marshail	wv	TBD	TBD
10*19178	JOSEPH HAUGHT	9/9/2010	Marshail	wv	710	69
10*19179	KEITH HAUGHT BEVERLY HAUGHT	9/9/2010	Marshall	wv	710	587
10*19180	STEVEN HAUGHT	9/9/2010	Marshail	wv	710	67
10*19184	RANDI L PECK	9/22/2010	Marshall	wv	716	26
10*19185	HARRIETT LODUTH FOLEY	9/22/2010	Marshall	wv	710	598
10*19186	JOEL GLOVER	9/22/2010	Marshall	wv	710	600
10*19187	DAVID E GRAY	9/22/2010	Marshall	wv	710	610
10*19189	SHERRY ANN MCPHERON	9/28/2010	Marshall	wv	710	606

	1	<u> </u>	1 <mark>BAOK 0 9 8 8</mark>	PAGE O	32.3	
10*19190	SALLY LEE RIVERA	9/28/2010	Marshall	w۷	710	590
10*19191	ŞHARLA BETH WEAVER	9/28/2010	Marshall	wv	710	608
10*19192	JAMES E YOHO	9/28/2010	Marshall	wv	714	129
10*19193	LARRY A GUMP	9/29/2010	Marshail	wv	717	488
10*19201	DANIEL K YOHO	10/13/2010	Marshall	wv	714	125
10*19202	DEBORAH L WOOLEY	10/18/2010	Marshali	wv	714	131
10*19203	CAROL M YOHO	10/18/2010	Mərshəil	wv	713	205

· —

•

10*19204	DAYNA MARLENE YOHO	10/18/2010	Marshali	wv	714	127
10*19205	JEFFREY C YOHO	10/18/2010	Marshall	wv	713	203
10*19207	MARY VOLTZ	10/24/2012	Marshall	wv	786	296
10*19211	PATRICIA F PARRIOTT	11/8/2012	Marshall	wv	TBD	TBD
10*19213	KIMBERLY LAKE	11/11/2012	Marshall	wv	784	280
10*19217	JAY DEE DALLISON EDDIE D DALLISON	12/15/2008	Marshall	wv	676	463
10*19219	SCOTT E JACKSON	1/12/2011	Marshall	wv	731	102
10*19221	ROBERT H ARRICK REBECCA L ARRICK	2/19/2011	Marshall	wv	737	240
10*19223	DONALD T MILLER	3/16/2011	Marshall	wv	737	284
10*19224	AMYSUE G BAHL	3/31/2011	Marshall	wv	731	166
10*19225	LOIS BURNS	3/31/2011	Marshall	wv	731	174
10*19226	THOMAS RAY GATTS	3/31/2011	Marshall	wv	731	162
10*19227	CONNIE KRESS KNAPP	3/31/2011	Marshall	WV	734	451
10*19228	CAROLE J LAMBERT	3/31/2011	Marshall	WV	737	225
10*19229	PATRICIA A LAMBERT	3/31/2011	Marshall	WV	731	158 160
10*19230 10*19231	MARIANN VIRGINIA MUNN DALE F RADCLIFF	3/31/2011 4/5/2011	Marshall	wv wv	731	462
10*19231	SANDRA J HARMON AND WALTER D HARMON	4/7/2011	Marshall	wv	731	149
10*19233	SHERLEY R STOWE	4/7/2011	Marshali	wv	731	170
10*19234	STANLEY EUGENE STOWE	4/7/2011	Marshall	wv	732	631
10*19235	ROSE EDGE	4/11/2011	Marshall	wv	731	164
10*19236	TAMMIE S JACKSON	5/2/2011	Marshall	wv	749	213
10*19237	MARION L JACKSON	5/10/2011	Marshall	wv	735	427
10*19238	ANITA RAE MILLER	5/12/2011	Marshall	WV	742	66
10*19239	WILLIAM DALE MILLER	5/19/2011	Marshall Marshall	wv wv	TBD 753	TBD 595
10*19240 10*19241	KELLY D MILLER BARBARA K BURLEY	5/20/2011 5/24/2011	Marshall	wv	753	631
10*19242	TEXYN L MILLER AND GEORGIA A MILLER	5/27/2011	Marshall	wv	751	228
10*19244	JERRY L BLOOD	6/3/2011	Marshall	WV	736	177
10*19245	GERALD R MILLER	6/16/2011	Marshall	wv	743	423
10*19246	SHIRLEY R MILLER	6/23/2011	Marshall	wv	745	433
10*19247	JUANITA MCVEY	9/8/2011	Marshall	wv	TBD	TBD
10*19248	ALBERT F KAZEMKA	9/4/2014	Marshall	WV	TBD 914	TBD 551
10*19249	HERBERT M AULENBACHER	10/3/2014	Marshall		914	551
10*19251	RAE SUZETTE BAKER	10/11/2011	Marshall	wv	748	315

×

BOOK 0 9 8 8 PAGE 0 3 2 5

X

					1764 L94	3 E
10*19252	JOHN WILSON	10/11/2011	Marshall	wv	749	522
10*19254	JOANNE LABRY	1/23/2014	Marshall	1467	020	770
10*19255	ROBERT W. RIGGENBACH & SHARON RIGGENBACH,	5/1/2012		WV	820	320
	HUSBAND AND WIFE	5/1/2012	Marshall	wv	772	450
10*19293	JOSEPH J. KRAMAR, SR. JO ANN KRAMAR	10/18/2006	Marshall	wv	TBD	TBD
10*19294	MICHAEL R. BRYAN BRENDA K. BRYAN	12/5/2007	Marshall	wv .	TBD	TBD
10*19295	KEVIN J. KELLY PAMELA MARXEN-KELLY	3/16/2015	Marshall	wv	TBD	TBD
10*19296	MARISSA C MARXEN	2/27/2010	Marshall	wv	TBD	TBD
10*19297	PHILIP LEONARD MARXEN	2/27/2010	Marshall	wv	TBD	TBD
10*19298	BETTY J MARXEN SLEZAK	2/10/2014	Marshall	wv	TBD	TBD
19299	ANNETTE CONWAY MARXEN	12/3/2013	Marshall	wv	TBD	TBD
10*19300	DEBORAH F HAGEMAN HUPPERT	11/30/2013	Marshall	wv	TBD	TBD
10*19301	SANDRA HAGEMAN KANGAS	12/2/2013	Marshall	wv	TBD	TBD
10*19302	JEFFREY C MARXEN SAMANTHA L MARXEN	12/11/2013	Marshall	wv	TBD	TBD
0*19303	THOMAS O MARXEN	11/19/2013	Marshall	wv	TBD	TBD
0*19304	DEAN L. RINE, JR. PAMELA F. RINE	11/13/2013	Marshall	wv	TBD	TBD
0*19305	KAREN MARXEN SONDROL	11/12/2013	Marshall	wv	TBD	TBD
0*19306	RICHARD L. TATE MARCELINE RINE TATE	11/15/2013	Marshall	wv	TBD	TBD
10*19307	MARY SUE RINE-WALTER	11/19/2013	Marshall	wv	TBD	TBD
10*19308	WILLIAM WEBER	11/18/2013	Marshall	wv	TBD	TBD
10*19336	BONNIE JEAN DAWSON	10/16/2007	Marshali	wv	665	397
10*19337		7/18/2007	Marshall Marshall	wv wv	663 TBD	498 TBD
10*19338 10*19340	JAMES M. RUCKMAN KIMBERLY L. RUCKMAN	12/11/2007 12/3/2007	Marshall	wv	665	407
10*19350	JANE A TOLER FOREMAN	8/2/2017	Marshall	wv	939	329
10*19353	KATHLEEN TOLER CLEMENTS AND DAN CLEMENTS	8/17/2017	Marshall	wv	939	322
10*19374	BARBARA ANN ADKINS JOHNSON	8/10/2017	Marshall	WV	938	387
10*19388	MARY LOU CUNNINGHAM	8/18/2017	Marshall	WV	940	355
10*19420	REBECCA L RICHMOND	8/4/2017	Marshall	wv	940	264
10*19467	ROBERT R FISHER AND AUDREY L IRVIN	8/23/2017	Marshall	wv	942	592
10*19472	DAVID RUBCICH AND CYNTHIA Y RUBCICH	6/29/2017	Marshall	wv	933	83
10*19473	DANIEL JACOB ALLMAN	8/23/2017	Marshall	WV	942	567

10*19502 SUSAN BLANCHE BEYSEN 8/50/2017 Marshall WV 942 633 10*19503 FRANK DALE BERISFORD AND KATHLEEN BERISFORD 8/24/2017 Marshall WV 942 635 10*19503 SANDRA R KISCH 8/24/2017 Marshall WV 942 635 10*19553 SANDRA R KISCH 8/22/2017 Marshall WV 947 359 10*19554 LISLA ANN JACKON 6/22/2017 Marshall WV 945 255 10*19554 LISLE KARE HARCEBRODE 8/25/2017 Marshall WV 945 255 10*19554 LISSLE KARE HARCEBRODE 8/25/2017 Marshall WV 945 255 10*19554 DOUGLAS R BISHOP 8/22/2017 Marshall WV 946 252 10*19562 OLUFIAS R BISHOP 9/2/2017 Marshall WV 946 251 10*19572 DOUGLAS R BISHOP 9/2/2017 Marshall WV 946 252 10*19573 CHESTNUT HOLDINGS INC	<u></u>	<u>8 PMF0326</u>	·		T		
10*19546 SANDKA R KEECH B/2/2/037 Marshall WV 932 51 10*19551 KAREN ALOSEPH B/2/2/037 Marshall WV 937 359 10*19553 ULS ANNI ACSON B/2/2/037 Marshall WV 937 356 10*19554 LESUE KAYE HARCLERODE B/22/037 Marshall WV 935 256 10*19554 LESUE KAYE HARCLERODE B/22/037 Marshall WV 943 12 10*19572 DOUGLAS R BISHOP B/22/2017 Marshall WV 943 12 10*19608 CLIFFORD VAN SCYCC AND DENISE VAN SCYCC 9/7/2017 Marshall WV 943 237 10*19608 CLIFFORD VAN SCYCC AND DENISE VAN SCYCC 9/7/2017 Marshall WV 944 207 10*19608 CLIFFORD VAN SCYCC AND DENISE VAN SCYCC 9/7/2017 Marshall WV 944 207 10*19751 DOUGLAS R BISHOP 9/12/2017 Marshall WV 944 426 10*19752	10*1 9 502	SUSAN BLANCHE BEYSER	8/30/2017	Marshall	wv	942	623
10*19531 KAREN AUSEPH 8/22/2017 Marshall WV 937 359 10*19532 I.USA.AN JACKSON 8/22/2017 Marshall WV 937 356 10*1553 PAUL DUATRA AND JUOV S LAUTAR 8/22/2017 Marshall WV 937 356 10*19534 LISUE KAYE HARCLERODE 8/25/2017 Marshall WV 945 205 10*19572 DOUGUAS R BISHOP 8/22/2017 Marshall WV 943 12 10*19572 DOUGUAS R BISHOP 8/22/2017 Marshall WV 943 12 10*19608 CLIFFORD VAN SCYCC AND DENISE VAN SCYCC 9/7/2017 Marshall WV 943 12 10*19608 CLIFFORD VAN SCYCC AND DENISE VAN SCYCC 9/7/2017 Marshall WV 944 207 10*19608 CLIFFORD VAN SCYCC AND DENISE VAN SCYCC 9/1/2017 Marshall WV 945 15 10*19673 CHESTNUT HOLDINGS INC 9/18/2017 Marshall WV 944 425 10*	10*19503	FRANK DALE BERISFORD AND KATHLEEN BERISFORD	B/29/2017	Marshall	wv	942	625
10*19522 LISA ANI, IACKSON 8/22/2017 Marshall WV 937 362 10*13553 PAUL D LAUTAR AND JUDY B LAUTAR 8/23/2017 Marshall WV 937 355 10*13554 LISUE RAYE HARCLERODE 8/25/2017 Marshall WV 945 205 10*13554 LISUE RAYE HARCLERODE 8/25/2017 Marshall WV 943 12 10*19572 DOUGLAS R BISHOP 8/22/2017 Marshall WV 943 12 10*19608 CLIFFORD VAN SCYCC AND DENISE VAN SCYCC 9/7/2017 Marshall WV 943 12 10*19608 CLIFFORD VAN SCYCC AND DENISE VAN SCYCC 9/7/2017 Marshall WV 944 207 10*19604 NOEL A PARKS 7/28/2017 Marshall WV 944 92 10*19673 CHESTNUT HOLDINGS INC 9/14/2017 Marshall WV 944 425 10*19752 PATRICIA ANKROM 9/14/2017 Marshall WV 944 447 10*197587	10*19546	SANDRA R KEECH	8/24/2017	Marshail	wv	942	51
10**9553 PAUL D LAUTAR AND JUDY B LAUTAR 8/23/2017 Marshall WV 937 356 10*19554 LESUE KATE HARCLERODE 8/25/2017 Marshall WV 943 205 10*19554 LESUE KATE HARCLERODE 8/25/2017 Marshall WV 943 205 10*19572 DOUGLAS R BISHOP 8/22/2017 Marshall WV 943 12 10*19508 CLIFFORD VAN SCYCC AND DENISE VAN SCYCC 9/7/2017 Marshall WV 943 22 10*19508 DBRENT BERISFORD AND JEAN MARIE COSTA 9/1/2017 Marshall WV 944 207 10*19608 CHESTNUT HOLDINGS INC 9/18/2017 Marshall WV 944 92 10*19751 THOMAS L ROBINSON 9/14/2017 Marshall WV 944 426 10*19752 PATRICIA ANKROM 9/14/2017 Marshall WV 944 426 10*19752 PATRICIA ANKROM 9/14/2017 Marshall WV 944 427 10*19788	10*19551	KAREN A JOSEPH	8/22/2017	Marshall	wv	937	359
10*19554 LESUE KAYE HARCLERODE 8/25/2017 Marshall WV 945 205 10*19572 DOUGLAS R BISHOP 8/22/2017 Marshall WV 943 12 10*19608 CLIFFORD VAN SCYOC AND DENISE VAN SCYOC 9/7/2017 Marshall WV 943 12 10*19608 CLIFFORD VAN SCYOC AND DENISE VAN SCYOC 9/7/2017 Marshall WV 943 225 10*19608 CLIFFORD VAN SCYOC AND DENISE VAN SCYOC 9/7/2017 Marshall WV 944 207 10*19608 CLIFFORD VAN SCYOC AND DENISE VAN SCYOC 9/12/2017 Marshall WV 944 207 10*19673 CHESTNUT HOLDINGS INC 9/18/2017 Marshall WV 944 426 10*19751 THOMAS L ROBINSON 9/14/2017 Marshall WV 944 447 10*19752 PATRICIA ANKROM 9/14/2017 Marshall WV 948 295 10*197567 JOSEPH N POWDERLY III 7/24/2017 Marshall WV 945 639	10*19552	LISA ANN JACKSON	8/22/2017	Marshall	wv	937	362
10*19572 DOUGLAS R BISHOP 8/22/2017 Marshall WV 943 12 10*19572 DOUGLAS R BISHOP 8/22/2017 Marshall WV 953 252 10*19508 CLIFFORD VAN SCYOC AND DENISE VAN SCYOC 9/7/2017 Marshall WV 954 207 10*19500 REENT BERISFORD AND JEAN MARIC COSTA 9/12/2017 Marshall WV 944 207 10*19642 NOEL A PARKS 7/29/2017 Marshall WV 944 92 10*1973 CHESTNUT HOLDINGS INC 9/14/2017 Marshall WV 944 426 10*19751 THOMAS L ROBINSON 9/14/2017 Marshall WV 944 426 10*19752 PATRICIA ANKROM 9/14/2017 Marshall WV 944 426 10*19787 JOSEPH N POWDERLY III 7/24/2017 Marshall WV 945 630 10*19788 REX B FISHER AND DEBORAH FISHER 7/15/2017 Marshall WV 945 633 10*19825 <	10*19553	PAUL D LAUTAR AND JUDY B LAUTAR	8/23/2017	Marshall	wv	937	356
10*19608 CLIFFORD VAN SCYOC AND DENISE VAN SCYOC 9/7/2017 Marshall WV 953 252 10*19610 BRENT BERISFORD AND JEAN MARIE COSTA 9/1/2017 Marshall WV 944 207 10*19642 NOEL A PARKS 7/29/2017 Marshall WV 944 92 10*19673 CHESTNUT HOLDINGS INC 9/18/2017 Marshall WV 944 426 10*19751 THOMAS L ROBINSON 9/14/2017 Marshall WV 944 426 10*19752 PATRICIA ANKROM 9/14/2017 Marshall WV 944 447 10*19752 PATRICIA ANKROM 9/14/2017 Marshall WV 944 447 10*19787 JOSEPH N POWDERLY III 7/24/2017 Marshall WV 945 639 10*19787 JOSEPH N POWDERLY III 7/15/2017 Marshall WV 945 639 10*19788 REX B FISHER AND DEBORAH FISHER 7/15/2017 Marshall WV 945 639 10*19825	10*19554	LESLIE KAYE HARCLERODE	8/25/2017	Marshall	wv	945	205
10*19510 BRENT BERISFORD AND JEAN MARIE COSTA 9/1/2017 Marshall WV 944 207 10*19642 NOEL A PARKS 7/29/2017 Marshall WV 944 92 10*19673 CHESTNUT HOLDINGS INC 9/18/2017 Marshall WV 836 115 10*19751 THOMAS L ROBINSON 9/14/2017 Marshall WV 944 426 10*19752 PATRICIA ANKROM 9/14/2017 Marshall WV 944 447 10*19752 PATRICIA ANKROM 9/14/2017 Marshall WV 944 447 10*19757 JOSEPH N POWDERLY III 7/24/2017 Marshall WV 945 639 10*19787 JOSEPH N POWDERLY III 7/15/2017 Marshall WV 945 639 10*19788 REX B FISHER AND DEBORAH FISHER 7/15/2017 Marshall WV 945 639 10*19826 THOMAS A POWDERLY 9/12/2017 Marshall WV 945 633 10*19827 CORINNE E VER	10*19572	DOUGLAS R BISHOP	8/22/2017	Marshail	wv	943	12
10*19673 CHESTNUT HOLDINGS INC 9/18/2017 Marshall WV 836 115 10*19751 THOMAS L ROBINSON 9/14/2017 Marshall WV 944 426 10*19752 PATRICIA ANKROM 9/14/2017 Marshall WV 944 447 10*19752 PATRICIA ANKROM 9/14/2017 Marshall WV 944 447 10*19757 JOSEPH N POWDERLY III 7/24/2017 Marshall WV 935 47 10*19787 JOSEPH N POWDERLY III 7/24/2017 Marshall WV 948 295 10*19788 REX B FISHER AND DEBORAH FISHER 7/15/2017 Marshall WV 945 639 10*19825 THOMAS A POWDERLY SR 9/16/2017 Marshall WV 945 633 10*19826 TERRANCE V POWDERLY SR 9/16/2017 Marshall WV 945 633 10*19827 CORINKE E VERNA AND JONATHAN CVERNA SR 9/20/2017 Marshall WV 945 633 10*19820 <							
10*19751 THOMAS L ROBINSON 9/14/2017 Marshall WV 944 426 10*19752 PATRICIA ANKROM 9/14/2017 Marshall WV 944 447 10*19752 PATRICIA ANKROM 9/14/2017 Marshall WV 944 447 10*19752 PATRICIA ANKROM 9/14/2017 Marshall WV 944 447 10*19787 JOSEPH N POWDERLY III 7/24/2017 Marshall WV 935 47 10*19787 JOSEPH N POWDERLY III 7/24/2017 Marshall WV 948 295 10*19788 REX B FISHER AND DEBORAH FISHER 7/15/2017 Marshall WV 945 639 10*19825 THOMAS A POWDERLY 9/12/2017 Marshall WV 945 637 10*19826 TERRANCE V POWDERLY SR 9/21/2017 Marshall WV 945 633 10*19827 CORINNE E VERNA AND JONATHAN C VERNA SR 9/21/2017 Marshall WV 945 633 10*19828 ANNE	10*19642	NOEL A PARKS	7/29/2017	Marshall	wv	944	92
10*19752 PATRICIA ANKROM 9/14/2017 Marshall WW 944 447 10*19752 PATRICIA ANKROM 9/14/2017 Marshall WW 944 447 10*19757 JOSEPH N POWDERLY III 7/24/2017 Marshall WV 935 47 10*19787 JOSEPH N POWDERLY III 7/24/2017 Marshall WV 935 47 10*19788 REX B FISHER AND DEBORAH FISHER 7/15/2017 Marshall WV 948 295 10*19825 THOMAS A POWDERLY 9/12/2017 Marshall WV 945 639 10*19825 THOMAS A POWDERLY SR 9/16/2017 Marshall WV 945 633 10*19827 CORINNE E VERNA AND JONATHAN C VERNA SR 9/21/2017 Marshall WV 945 633 10*19828 ANNE M AND JOHN LEACH 9/20/2017 Marshall WV 945 633 10*19829 MARGARET J WHITFORD AND LANCE W WHITFORD 9/6/2017 Marshall WV 945 631 10*198	10*19673	CHESTNUT HOLDINGS INC	9/18/2017	Marshall	wv	836	115
10*19787 JOSEPH N POWDERLY III 7/24/2017 Marshall WV 935 47 10*19787 JOSEPH N POWDERLY III 7/24/2017 Marshall WV 935 47 10*19788 REX B FISHER AND DEBORAH FISHER 7/15/2017 Marshall WV 948 295 10*19825 THOMAS A POWDERLY 9/12/2017 Marshall WV 945 639 10*19826 TERRANCE V POWDERLY SR 9/16/2017 Marshall WV 945 633 10*19827 CORINNE E VERNA AND JONATHAN C VERNA SR 9/21/2017 Marshall WV 945 633 10*19828 ANNE M AND JOHN LEACH 9/20/2017 Marshall WV 945 633 10*19829 MARGARET J WHITFORD AND LANCE W WHITFORD 9/6/2017 Marshall WV 945 631 10*19840 DAVID POWDERLY AND NANCY A POWDERLY 9/19/2017 Marshall WV 945 643 10*19842 JAMES E ROBINSON AND CAMILLA L ROBINSON 9/21/2017 Marshall WV 945	10*19751	THOMAS L ROBINSON	9/14/2017	Marshall	wv	944	426
10*19788 REX B FISHER AND DEBORAH FISHER 7/15/2017 Marshall WV 948 295 10*19788 REX B FISHER AND DEBORAH FISHER 7/15/2017 Marshall WV 948 295 10*19825 THOMAS A POWDERLY 9/12/2017 Marshall WV 945 639 10*19826 TERRANCE V POWDERLY SR 9/16/2017 Marshall WV 945 637 10*19827 CORINNE E VERNA AND JONATHAN C VERNA SR 9/21/2017 Marshall WV 945 633 10*19828 ANNE M AND JONATHAN C VERNA SR 9/20/2017 Marshall WV 945 633 10*19829 MARGARET J WHITFORD AND LANCE W WHITFORD 9/6/2017 Marshall WV 945 631 10*19830 DAVID POWDERLY AND NANCY A POWDERLY 9/19/2017 Marshall WV 945 629 10*19841 CAROLYN JEAN FERGUSON 9/25/2017 Marshall WV 945 643 10*19842 JAMES E ROBINSON AND CAMILLA L ROBINSON 9/21/2017 Marshall WV 945 643	10*19752	PATRICIA ANKROM	9/14/2017	Marshall	wv	944	447
10*19825 THOMAS A POWDERLY 9/12/2017 Marshall WV 945 639 10*19826 TERRANCE V POWDERLY SR 9/16/2017 Marshall WV 945 637 10*19826 TERRANCE V POWDERLY SR 9/16/2017 Marshall WV 945 637 10*19827 CORINNE E VERNA AND JONATHAN C VERNA SR 9/21/2017 Marshall WV 945 633 10*19828 ANNE M AND JOHN LEACH 9/20/2017 Marshall WV 945 633 10*19829 MARGARET J WHITFORD AND LANCE W WHITFORD 9/6/2017 Marshall WV 945 631 10*19830 DAVID POWDERLY AND NANCY A POWDERLY 9/19/2017 Marshall WV 945 629 10*19841 CAROLYN JEAN FERGUSON 9/25/2017 Marshall WV 945 641 10*19842 JAMES E ROBINSON AND CAMILLA L ROBINSON 9/21/2017 Marshall WV 945 643	10*19787	JOSEPH N POWDERLY III	7/24/2017	Marshall	wv	935	47
10*19826 TERRANCE V POWDERLY SR 9/16/2017 Marshall WV 945 637 10*19827 CORINNE E VERNA AND JONATHAN C VERNA SR 9/21/2017 Marshall WV 945 633 10*19828 ANNE M AND JOHN LEACH 9/20/2017 Marshall WV 945 633 10*19829 MARGARET J WHITFORD AND LANCE W WHITFORD 9/6/2017 Marshall WV 945 631 10*19830 DAVID POWDERLY AND NANCY A POWDERLY 9/19/2017 Marshall WV 945 629 10*19841 CAROLYN JEAN FERGUSON 9/25/2017 Marshall WV 945 641 10*19842 JAMES E ROBINSON AND CAMILLA L ROBINSON 9/21/2017 Marshall WV 945 643	10*19788	REX B FISHER AND DEBORAH FISHER	7/15/2017	Marshall	wv	948	295
10*19827 CORINNE E VERNA AND JONATHAN C VERNA SR 9/21/2017 Marshall WV 945 635 10*19828 ANNE M AND JOHN LEACH 9/20/2017 Marshall WV 945 633 10*19829 MARGARET J WHITFORD AND LANCE W WHITFORD 9/6/2017 Marshall WV 945 631 10*19830 DAVID POWDERLY AND NANCY A POWDERLY 9/19/2017 Marshall WV 945 629 10*19841 CAROLYN JEAN FERGUSON 9/25/2017 Marshall WV 945 641 10*19842 JAMES E ROBINSON AND CAMILLA L ROBINSON 9/21/2017 Marshall WV 945 643				Marshall	wv	945	639
10*19828 ANNE M AND JOHN LEACH 9/20/2017 Marshall WV 945 633 10*19829 MARGARET J WHITFORD AND LANCE W WHITFORD 9/6/2017 Marshall WV 945 631 10*19830 DAVID POWDERLY AND NANCY A POWDERLY 9/19/2017 Marshall WV 945 629 10*19841 CAROLYN JEAN FERGUSON 9/25/2017 Marshall WV 945 641 10*19842 JAMES E ROBINSON AND CAMILLA L ROBINSON 9/21/2017 Marshall WV 945 643							
10*19829 MARGARET J WHITFORD AND LANCE W WHITFORD 9/6/2017 Marshall WV 945 631 10*19830 DAVID POWDERLY AND NANCY A POWDERLY 9/19/2017 Marshall WV 945 629 10*19841 CAROLYN JEAN FERGUSON 9/25/2017 Marshall WV 945 641 10*19842 JAMES E ROBINSON AND CAMILLA L ROBINSON 9/21/2017 Marshall WV 945 643							
10*19830 DAVID POWDERLY AND NANCY A POWDERLY 9/19/2017 Marshall WV 945 629 10*19841 CAROLYN JEAN FERGUSON 9/25/2017 Marshall WV 945 641 10*19842 JAMES E ROBINSON AND CAMILLA L ROBINSON 9/21/2017 Marshall WV 945 643			·				
10*19841 CAROLYN JEAN FERGUSON 9/25/2017 Marshall WV 945 641 10*19842 JAMES E ROBINSON AND CAMILLA L ROBINSON 9/21/2017 Marshall WV 945 643							
10°19842 JAMES E ROBINSON AND CAMILLA L ROBINSON 9/21/2017 Marshall WV 945 643							
ULIZAGAT I JUBIN'N KUBINNUN AND SHEKRIE I KORINSON I D727/2017 I Marchall I MAL I DAE I CAC	10*19843	JOHN S ROBINSON AND SHERRIE J ROBINSON	9/22/2017	Marshail	wv	945	646

BOK 0988 NOF 0326

			BOOK 0 9 8 (3 PAGE C	1327	
10*19851	PATRICK W JENNINGS AND SUSAN PACKER-JENNINGS	8/17/2017	Marshall	WV	946	24
10*19852	JEFFREY A AND SHANNON M JENNINGS	8/24/2017	Marshall	wv	946	22
10*19853	TIMOTHY 8 AND MICHELE P JENNINGS	8/28/2017	Marshall	wv	946	20
10*19854	CHRISTOPHER M JENNINGS	8/24/2017	Marshall	wv	946	18
10*19857	SUSAN H WALKER	9/28/2017	Marshall	wv	946	48
10*19893	WINIFRED G TURNER AND EDDIE G TURNER	10/2/2017	Marshall	wv	948	277
10*19916	RALPH M RICHMOND & WENDY L RICHMOND	9/26/2017	Marshall	wv	948	595
10*19945	JANE A TOLER FOREMAN	10/9/2017	Marshali	wv	949	356
10*19961	HERMAN KING AND KATHERINE KING	10/4/2017	Marshall	wv	947	587
10*19962	JAMES GILLARD AND SUSAN GILLARD	10/5/2017	Marshall	wv	947	575
10*19963	RODGER ELLINGSON AND JOAN ELLINGSON	10/2/2017	Marshall	wv	948	304
10*19975	CHARLES F STEWART	10/2/2017	Marshall	wv	948	270
10*21002	STANLEY EUGENE STOWE	10/19/2017	Marshall	wv	951	215
10*21006	WILLIAM DICKEY	10/17/2017	Marshall	wv	951	625
10*21009	JOY DENEAN GARTMAN	9/28/2017	Marshall	wv	951	595
10*21014	JAMES P MCLAUGHLIN & ALICE W MCLAUGHLIN	9/26/2017	Marshall	wv	946	29
10*21015	ROBERT L MCLAUGHLIN	9/27/2017	Marshail	wv	945	339
10*21017	CATHERINE R KLUG PAUL FOX - POWER OF ATTORNEY	8/28/2017	Marshall	wv	938	299
10*21041	SHERY RITCHEA AND RANDEN D RITCHEA	10/27/2017	Marshall		949	365
10*21042	REBECCA L ASPERY	10/8/2017	Marshall	wv	952	428
10*21043	BRENDA HOYLE	10/25/2017	Marshall	wv	951	598
10*21044	RITA COX	10/25/2017	Marshall	wv	951	600
10*21045	SANDRA J HARMON AND WALTER D HARMON	10/16/2017	Marshall	wv	951	217
10*21046	KELLY R DUNN	10/17/2017	Marshall	wv	951	591
10*21047	RACHAEL D DONAHUE	10/16/2017	Marshall	WV V	951	589
10*21048	MICHAEL P OLSON	10/11/2017	Marshail	wv	951	593
10*21133	MATTHEW V AND CINDY L CONNER	8/30/2017	Marshall	wv	951	602
10*21189	NATALIE GIBBS	8/15/2017	Marshali	wv	941	261
	j l					

RINK O 9 (38 MG0328					
10*21223	EUGENE C GRIEB AND SHIRLEY K GRIEB	11/13/2017	Marshall	wv	961	468
10*21224	RICKEY LYNN CROSS & VICTORIA ROSE CROSS	9/7/2017	Marshall	wv	939	589
10*21253	MARY ANN STURGILL	11/7/2017	Marshall	wv	952	430
10*21267	JAMES E NICHOLAS AND BEVERLY D NICHOLAS	8/24/2017	Marshall	wv	943	513
10*21277	DALE E BERSIFORD	8/25/2017	Marshall	wv	939	259
10*21281	HELEN BERISFORD STEWART	8/31/2017	Marshall	wv	941	241
10*21330	KATHLEEN TOLER CLEMENTS AND DAN CLEMENTS	11/16/2017	Marshall	wv	952	173
10*21414	CHARLES R STOCKTON AND BETTY M HUDSON	12/13/2017	Marshall	wv	959	310
10*21455	MELISSA MILLER GIBSON AND JAMES GIBSON	11/14/2017	Marshall	wv	953	308
10*21460	MAGGY D ASTON AND ROBERT H RICHARDS	11/15/2017	Marshali	wv	954	125
10*21462	MAGGY D ASTON AND ROBERT H RICHARDS	11/15/2017	Marshall	wv	954	128

		··	HINK U.988	Pant U	252	
10 *21463	MOLLY D ASTON & HOWARD PRIOR	11/17/2017	Marshall	wv	954	131
10*21465	MOLLY D ASTON & HOWARD PRIOR	11/17/2017	Marshall	w	954	134
10*21468	JOHN A SWIERKOS	11/20/2017	Marshall	wv	953	317
10*21470	CHRIS STEWART AND MARY D STEWART	9/29/2017	Marshall	wv	TBD	TBD
10*21473	MARY E BISHOP	12/8/2017	Marshall	wv	957	232
10*21475	WOODROW N WARD AND HILDA A WARD	11/8/2017	Marshall	wv	957	124
10*21476	JANICE BERISFORD STEWART	8/31/2017	Marshall	wv	TBD	TBD
10 * 21478	CHILDRENS HOME SOCIETY OF WEST VIRGINIA	1/9/2018	Marshali	w	960	173

NATK 0.988 PAGE 0.329

.

10*21504	PAULETA LINDA CHEATHAM AND CARL WOHLERS	9/28/2017	Marshall	wv	951	142
10*21546	EDWIN C MILLER AND KIMBERLY ANN MILLER	10/14/2017	Marshall	wv	957	257
10*21547	GARY A MILLER AND MARCELLE T MILLER	10/15/2017	Marshall	wv	952	370
10*21548	JEANNE M MILLER	10/15/2017	Marshall	wv	952	386
10*21587	ALYSIA JORDAN & TERRY M JORDAN	10/26/2017	Marshall	wv	твр	TBD
10*21607	SHERLEY R STOWE & KAREN M STOWE	10/24/2017	Marshall	WV	959	474
10*21608	BONNIE LOU POSTLEWAIT	12/11/2017	Marshall	wv	959	313
10*21623	ROBERT R FISHER AND AUDREY L IRVIN	1/12/2018	Marshall	wv	TBD	TBD
10*21638	THE MILDRED Y MILLS TRUST JULY 5TH 2007	9/26/2017	Marshall	wv	954	332
10*21709	THOMAS YOUNG AND JANE CLAIRE YOUNG	1/5/2018	Marshall	wv	959	350

			<u>800K 0 9 8</u>	8 PAGE	<u>p 3 3 1</u>	·
10*21719	ROBERT A MILLER	10/4/2017	Marshall	wv	952	389
10*21769	BETTY HAMILTON	12/26/2017	Marshall	wv	957	419
10*21770	SUSAN WINLAND AND PAUL MICHAEL WINLAND	12/26/2017	Marshall	wv	957	421
10*21776	LINDA HAMILTON	12/26/2017	Marshall	wv	957	417
10*21823	ELLEN RUTH STERLING & JAMES ROGER DAVIS	1/15/2018	Marshali	wv	960	198
10*21835	KENNETH ALLEN AND CARLA JO ALLEN	12/26/2017	Marshall	wv	962	572
10*21903	WILLIAM R VOLTZ AND SHARON VOLTZ	1/23/2018	Marshall	wv	960	182
10*21904	MARY S MAGERS AND WILLIAMS MAGERS	1/15/2018	Marshall	wv	960	158
10*21905	DAVID F VOLTZ AND LINDA VOLTZ	1/11/2018	Marshall	wv	961	444
10*21906	MICHAEL P VOLTZ	1/14/2018	Marshall	wv	960	164
10*21910 10*21917	J THOMAS VOLTZ AND NANCY VOLTZ	1/23/2018	Marshall	WV	960	179
10*21920	ROBERT W RAHM AND BETHANY A RAHM JOHN R MAUPIN	4/10/2014 11/10/2017	Marshall Marshall	wv wv	827 952	142 630
10*21924	BEVERLY A MILLER	11/18/2017	Marshall	wv	953	533
10*21926	VIOLA JANE BREON AND JAMES RONALD BREON	11/18/2017	Marshali	wv	953	360

10*21929 BENNY MILLER	1/8/2018	Marshall	wv	960	177
10*21930 JAMES A GRENOBLE AND MARY JANE GRENOBLE	11/18/2017	Marshall	wv	953	263
10*21934 BERNETTA D BROWN AND DOUGLAS M BROWN	1/17/2018	Marshail	. wv	960	167
10*21936 CHRISTOPHER L PARSONS & LAURA A PARSONS	1/21/2018	Marshall	wv	960	170
10*21937 WHEELING SOCIETY FOR CRIPPLED CHILDREN JAY E PRAGER PRESIDENT	1/18/2018	Marshall	wv	960	33
10*21938 SEAN M GRENOBLE AND CHERYL A GRENOBLE	12/9/2017	Marshall	wv	960	91
					, 1
10*21939 ULA F NELSON 10*21943 THOMAS J STERLING JR AND STEPHANIE ANN	1/19/2018 1/22/2018	Marshall Marshall	wv	960	96

.

HUK 0988 AME0333

.

10*21952	VICTORIA A PAKROVSKY AND STEPHEN W PAKROVSKY	1/10/2018	Marshali	wv	959	478	
10*21953	LORNA MARIE LEW	1/10/2018	Marshall	wv	959	480	
10°21954	CHARLES E BLUE IV AND ALLA RABINOVICH	12/30/2017	Marshall	wv	959	482	
10*21955	DWG OIL & GAS ACQUISITIONS LLC	12/20/2017	Marshall	wv	959	484	
10*22001	GREGORY K GLOVER	11/30/2017	Marshall	w	953	271	
10*22043	CHILDRENS HOME SOCIETY OF WV	12/11/2017	Marshal!	wv	TBD	TBD	
10*22044	MICHAEL A BISHOP	1/16/2018	Marshall	wv	960	421	
10 * 22045	DOUGLAS R BISHOP	1/16/2018	Marshall	wv	961	417	
10*22046	PHYLLIS E HARVEY AND STEVEN E HARVEY	1/23/2018	Marshall	wv	960	398	
10*22051	NOEL A PARKS	1/31/2018	Marshall	wv	960	509	
10*22065	WESLEY R BRYAN II	2/2/2018	Marshall	wv	960	417	
10*22066	WESLEY R BRYAN	2/2/2018	Marshall	_wv	960	419	

BOOK A +	988 <u>ME0334</u>					
10*22132	WILLIAM H WILD AND RUTH N WILD	1/19/2018	Marshali	wv_	959	486
10*22133	LAURENCE MYERS EVANS II AND PENNY EVANS	1/19/2018	Marshall	wv	961	439
10*22134	JACK MICHAEL FOREMAN	1/31/2018	Marshall	wv	961	449
10 * 22156	ROBERTA MURPHY	12/29/2017	Marshall	wv	TBD	TBD
10*22267	MARJORIE B KIDD AND ROBERT C KIDD	1/22/2018	Marshall	wv	959	488
10 [*] 22270	ARTHUR ALVIN ANDERSON	1/31/2018	Marshall	wv	961	437
10*22282	MICHAEL A STERLING AND MEREDITH STERLING	2/8/2018	Marshall	wv	962	230
10*22292	JACQUELYN J JOHNSON AND SAMMY R JOHNSON	1/3/2018	Marshali	*	957	113
10*22293	ROBERT W PARSONS AND LINDA B PARSONS	1/20/2018	Marshall	wv	962	197
10*22295	RACHEL B OSTRANDER	2/27/2014	Marshali	wv	822	210

. .

.

•

			HUUK O 3	88 P	FD33	
10 * 22296	NOAH BAKER AND ALISA BAKER	2/1/2018	Marshall	wv	962	200
10*22302	DONNA K ANDERSON AND LEROY ANDERSON	12/23/2017	Marshall	wv	957	122
10*22309	AARON D LITMAN AND BETTY J LITMAN	1/18/2018	Marshall	wv	963	408
10*22310	THE MOST REVEREND MICHAEL J BRANSFIELD BISHOP ROMAN CATHOLIC DIOCESE	1/2/2018	Marshall	wv	964	520
10*22311	WILLIAM L LITMAN AND VICKIE L LITMAN	1/18/2018	Marshali	wv	963	404
10*22312	RICHARD WOOD AND VICKI WOOD	1/16/2018	Marshail	wv	962	528
10*22319	SHARON G VAN SCYOC	2/27/2014	Marshall	wv	822	204
10*22326	RACHEL SONDA AND SCOTT SONDA	2/22/2018	Marshali	wv	962	532
10*22349	ANITA RAE MILLER	11/17/2016	Marshall	wv	910	152
10*22404	REBECCA S LUKATS AND ELMER M LUKATS	1/23/2018	Marshail	wv	962	566

MIX 0988 MH0336

······		·				
10*22407	BRADLEY MURPHY	2/17/2018	Marshall	wv	962	575
10*22408	REBECCA S TARR	2/9/2018	Marshall	wv	962	578
10*22417	RONALD L PARSONS AND PAULA J PARSONS	2/26/2018	Marshall	wv	963	386
10*22430	DEBORAH VANVRANKEN	2/20/2018	Marshall	wv	964	510
10*22433	TERESA RANDOLPH	2/5/2018	Marshail	wv	964	218
10*22438	JULIE SPRINGWATER	1/30/2018	Marshali	wv	964	231
10*22442	SANDRA J HARMON AND WALTER D HARMON	2/15/2018	Marshall	wv	966	106

		T	- 100K 0 9 8 8	- PAGE O	337	r
10*22449	MARGARET CLICKNER	2/15/2018	Marshall	wv	963	544
10*22451	GERALD L BISHOP III	1/31/2018	Marshall	wv	964	31
10*22492	FAITH MARIE FREESTONE AND ERIC FREESTONE	3/5/2018	Marshail	wv	972	50
10*22500	DEBRA MORRIS	5/23/2013	Marshali	wv	797	617
10*22511	SHERLEY R STOWE & KAREN M STOWE	2/27/2018	Marshall	wv	966	104

BOOK 0 9 8 8 PAGE 0 3 3 8

					·	
10*22512	MARILYN NOEL	3/2/2018	Marshall	wv	964	436
10*22513	DEBÖRAH BLOUGH	3/1/2018	Marshali	wv	954	438
10*22533	HARRY LEROY AND NANCY S PARRIOTT	4/11/2014	Marshail	wv	829	153
10*22534	DEBORAH D AND CALVIN P MERCER	4/11/2014	Marshall	wv	828	639
10*22535	TRUDY B AND DANNY SAMPSON	4/11/2014	Marshall	wv	828	637
10*22536	TIMOTHY SCOTT AND AMY C LEMASTERS					
		4/11/2014	Marshall	wv	829	630
40100707	BRIAN EDWIN LEMASTERS AND BEVERLY J	4/11/2014	Marshall			
10*22537		4/11/2014	Marshall Marshall	wv	829 831	<u>630</u> 44
10*22537 10*22538	BRIAN EDWIN LEMASTERS AND BEVERLY J					
	BRIAN EDWIN LEMASTERS AND BEVERLY J LEMASTERS	4/22/2014	Marshall	wv	831	44
10*22538	BRIAN EDWIN LEMASTERS AND BEVERLY J LEMASTERS RANDY K PARRIOTT LAWRENCE EDWARD MURPHY AND JOAN MARIE	4/22/2014 4/11/2014	Marshall Marshall	wv wv	831 836	44
10*22538 10*22547	BRIAN EDWIN LEMASTERS AND BEVERLY J LEMASTERS RANDY K PARRIOTT LAWRENCE EDWARD MURPHY AND JOAN MARIE MURPHY	4/22/2014 4/11/2014 3/6/2018	Marshall Marshall Marshall	wv wv	831 836 966	44 455 628

		<u></u>	BOOK 0.98	8 PAGEC	339	
10 * 22566	KENNETH A MILLER	2/12/2018	Marshall	wv	964	
10*22583	THE RANDOLPH FAMILY TRUST MARY MARIE SPITLER	3/7/2018	Marshall	wv	965	
10*22584	RANDOLPH TRUSTEE RICHARD P BACHMAN AND JEANETTE M BACHMAN	2/23/2018	Marshall	wv	965	_
10*22604	WILLIAM LEESON	2/19/2018	Marshall	wv	966	
10*22605	MICHAEL R LEESON AND BRENDA R LEESON	2/26/2018	Marshali	wv	966	
10 * 22606	ROBERT B MURPHY AND LINDA MURPHY	3/14/2018	Marshali	wv	966	
10*22612	KATHARINE EVANS COFFEY	3/26/2018	Marshall	wv	966	
10 * 22636	CHANDA WILSON AND DANIEL WILSON	3/29/2018	Marshall	wv	968	
			hte selection	wv	968	┞
10 [*] 22637 10 [*] 22639	HOWARD T CONNER AND NANETTE CONNER EDWIN MARK KNABENSHUE	4/6/2018 4/6/2018	Marshall Marshall	wv	968	Γ
10*22637 10*22639 10*22640	HOWARD T CONNER AND NANETTE CONNER EDWIN MARK KNABENSHUE JESSICA M CREMEANS	4/6/2018 4/6/2018 4/6/2018				F

-

ŧ

10*22645	STANLEY EUGENE STOWE	4/4/2018	Marshall	wv	TBD	TBD	X
10*22665	JAMES R ANDERSON AND MELODY A ANDERSON	10/14/2013	Marshall	wv	812	31	
10*22667	REBEKAH DRAYER ELDRIDGE AND CHRISTOPHER ELDRIDGE	11/4/2014	Marshall	wv	850	157	
10*22744	BRIDGET A POWDERLY	4/6/2018	Marshall	wv	TBD	TBD	X
10*22747	MARY E MUMFORD	4/3/2018	Marshall	wv	TBD	TBD	×
10*22751	WILLIAM N AND VIRGINIA ROUPE	3/27/2018	Marshall	wv	TBD	TBD	×
10*22753	JAMES AND DIANA MIDCAP	7/17/2013	Marshall	wv	803	615	
10*22772	BILLIE J AND APRIL STALEY	4/21/2018	Marshall	WV	TBD	TBD	*
10*22773	CHRISTA DRAYER STALEY AND JOSHUA STALEY	11/20/2014	Marshall	WV	851 .	3	-
10*22777 10*22780	BOYD BUESKING BRENDA FAYE THOMAS PETRACK	11/14/2014 11/4/2014	Marshall Marshall	WV WV	850 850	159 161	
10*22786	GUY YATES	11/4/2014	Marshall	WV	848	206	1
10*22787	GAIL ANN YATES WOOD AND WESLEY J WOOD	11/4/2014	Marshall	wv	848	208	1
10*22788	GENIE SUE THOMAS HOLMES AND JOHN L HOLMES	10/31/2014	Marshall	wv	848	204	1
10*22801	BOYD DAIL YATES JR AND MARLA YATES	11/4/2014	Marshall	wv	848	210	+
10*22801	SHIRLEY YATES HARTSELL AND FREDDIE LEE HARTSELL	11/4/2014	Marshall	wv	848	210	1
10*22810	CLYDE V. & KAREN S REED	4/7/2015	Marshall	wv	864	190	1
10*22858	THOMAS C AND MARY ELLEN DAVIS	4/25/2018	Marshall	wv	TBD	TBD	×
10*22862	VERA VAN LAW TRUST BY ERIC M G	5/1/2018	Marshall	WV	TBD	TBD	*
10*22865	JAMES H CAMPBELL	5/9/2018	Marshall	wv	977	60	

RINK 0988 PAGE 0340

					unto 21	1
10*22866	MARGARET R DONOFRIO	5/8/2018	BOOK O S Marshall	wv	977	57
					TOD	TO
10*22974	PAMELA B TURNER	5/3/2018	Marshall Marshall	wv	TBD TBD	TB TB
10*22980 10*23004	DEBRA L DANIEL KLOVA A MORRIS	5/3/2018 5/17/2018	Marshall	WV	TBD	TB
10 23004	KLOVA A MORNIS	5/11/2010	Marshan			
10*23035	DEAN S CARR	5/2/2018	Marshall	wv	TBD	те
10*23037 10*23040	CHARLES EDWARD FURBEE MARY L WHITTINGTON	4/7/2018 3/29/2018	Marshall Marshall	wv wv	TBD 977	TB 30
10*23109	MARTHA C AND RICHARD D JR HYRE	5/11/2018	Marshall	wv	TBD	TE
10*23116	WEST VIRGINIA DEPARTMENT OF TRANSPORTATION, DIVISION OF HIGHWAYS	5/30/2018	Marshall	wv	TBD	TE
10*23121	ROBERT L BERISFORD	5/3/2018	Marshall	wv	TBD	TE
10*23129	BONNIE S SMITH	5/7/2018	Marshall	wv	TBD	TE
10*23130	HOLLINS N AND AMY J RANDOLPH	5/5/2018	Marshall	WV	TBD	TI
10*47051.089.0	LARRY W DUNLAP AND BARBARA E DUNLAP	11/3/2014	Marshall	wv	864	1
10*47051.105.0	JAMES B JACKSON JR AND MARION L JACKSON	11/6/2014	Marshall	wv	859	4
10*47051.127.1	EDWIN C MILLER AND KIMBERLY ANN MILLER	11/6/2014	Marshall	wv	885	6
10*47051.127.2	JANE S BLANEY	10/26/2015	Marshall	wv	898	54
10*47051.127.3	JOANNE SCHALL FOSTER	10/26/2015	Marshall	WV	895	2
10*47051.127.4	RAYMOND E SCHALL	10/26/2015	Marshall	wv	898	5
10*47051.127.5	FIRST CHRISTIAN CHURCH OF MOUNDSVILLE BY ROGER FRANCIS AND ROBERT ALBERT TRUSTEES	12/2/2015	Marshall	wv	898	6
10*47051.127.6	BARBARA GODWIN AND CHARLES RODNEY GODWIN	12/18/2015	Marshall	wv	902	4
			A. 4	401	873	1
10*47051.162.0	KAREN M WILSON	11/7/2014	Marshall	WV	0/5	1.
10*47051.162.0 10*47051.170.0	KAREN M WILSON JASON J STEED	11/7/2014 11/7/2014	Marshall	wv	865	34

MMK 0 9 8 8 MMF 0 3 4 2

,

+

: ;

10*47051.261.1	WILLIAM HUBBARD	1/5/2015	Marshall	wv	882	536
10*47051.261.2	BONNIE G ZELIC	1/5/2015	Marshail	wv	882	539
10*47051.261.3	JOHN P SMITH JR	1/5/2015	Marshall	wv	882	542
10*47051.261.4	BRADLEY L HUBBARD AND CONNIE L HUBBARD	1/5/2015	Marshall	wv	898	573
10*47051.307.0	JASON J STEED	2/4/2016	Marshall	wv	894	508
10*47051.308.0	KAREN M WILSON	2/4/2016	Marshall	ŴV	894	511
10*47051.331.1	LEEANN M LEMONOVICH	5/12/2016	Marshall	wv	910	136

•

Exhibit "A-2" HG Energy II Appalachia, LLC (Leases and Fee)

.

MM 0988 MGE0343

Lease Number	Original Lessor	Original Lessen TRIENERGY HOLDINGS,	Lease Date	Lease Gross	State	County	Book Number	Page Number	Instrumer Number
TH19175	WILLIAM N. ROUPE ET UX	LIC	08/26/2010	5.23	wv	MARSHALL	711	503	1294408
TH19101	FRANCES E. NIEMAN	AB RESOURCES LLC	07/15/2009	66.92	WV_	MARSHALL	685	288	1274227
TH19101	FRANCES E. NIEMAN	AB RESOURCES LLC	07/15/2009	66.92	wv	MARSHALL	685	288	1274227
Q083734000	JAMES A WADE SR	TRIENERGY HOLDINGS LLC	05/20/2010	8.38	wv	MARSHALL	707	371	1291389
Q083831000	JAMES K PERSINGER ET UX CLAYTON LEE PERSINGER	TRIENERGY HOLDINGS LLC	07/27/2010	16,3788	wv	MARSHALL	711	359	
Q083689000	ET UX	TRIENERGY HOLDINGS LLC	08/31/2010	1.54	wv	MARSHALL	714	97	1295326
Q083716000	KEVIN W WALLACE	TRIENERGY HOLDINGS LLC	09/02/2010	0,323	wv	MARSHALL	715	193	1295959
Q083704000	ANNE C KLEM	TRIENERGY HOLDINGS LLC	10/12/2010	14	wv	MARSHALL	719	352	1297992
Q083671000	JESUS BUSTAMANTE ET	TRIENERGY HOLDINGS LLC	11/09/2010	0.99	wv	MARSHALL	734	263	1305627
Q083768092	GEORGE A KNUTH ET UX	NOBLE ENERGY INC	07/12/2013	2.743	wv	MARSHALL	803	345	1348496
Q080154001	KENNETH EUGENE WHITE ET UX	NOBLE ENERGY INC	11/05/2013	0,359	wv	MARSHALL	815	533	1355092
Q081124001	JAMES REDMAN LEGG II ET AL	NOBLE ENERGY INC	11/05/2013	72.141	wv	MARSHALL	816	548	1355936
0081123001	JEFFREY L LEGG	NOBLE ENERGY INC	11/05/2013	20.5	wv	MARSHALL	816	530	1355925
Q088945000	LETHA I RUCKMAN	TRIENERGY HOLDINGS LLC	11/29/2011	0.612	wv	MARSHALL	765	219	1323191
Q088946000	LETHA I RUCKMAN	TRIENERGY HOLDINGS LLC	11/29/2011	0.612	wv	MARSHALL	765	219	1323191
Q092606000	OF MARSHALL	NOBLE ENERGY INC	06/09/2015	0.8594	wv	MARSHALL	896	501	1407102
Q083860000	MARY D RUCKMAN	TRIENERGY HOLDINGS LLC	12/01/2011	0.135	wv	MARSHALL	765	224	1323193
Q083860000	MARY D RUCKMAN	TRIENERGY HOLDINGS LLC	12/01/2011	0.135	wv	MARSHALL	765	224	1323193
CVX866629	FRANCES E NIEMAN ET AL	AB RESOURCES LLC	07/15/2009	23.355	wv	MARSHALL	685	283	1274225
CVX866958	ANITA L SLOUGH ET AL	CHEVRON U.S.A., INC.	12/13/2009	320,491	WV	MARSHALL	696	7	1282651
CVX866959	PAUL SCHEIBELHOOD ET	CHEVRON U.S.A., INC.	12/13/2009	320.491	wv	MARSHALL	695	629	1282635
CVX868463	FRANCIS D. BARR ET UX	TRIENERGY HOLDINGS, LLC	03/04/2011	0.57	wv	MARSHALL	737	252	1307508
CVX858468	DEBORAH S. MIDCAP	TRIENERGY HOLDINGS, LLC	03/04/2011	0.9381	wv	MARSHALL	737	260	1307514
CVX868399	KEITH D. DANIELS ET UX	TRIENERGY HOLDINGS, LLC	03/24/2011	1.53	wv	MARSHALL	735	216	130624:
CVX868337	RALPH DUNLAP	TRIENERGY HOLDINGS, LLC	03/25/2011	15	wv	MARSHALL	737	433	1307736
CVX868688	THOMAS E. MIDCAP ET UX	TRIENERGY HOLDINGS, LLC	04/01/2011	0.751	wv	MARSHALL	738	482	130813
CVX935969	TIMOTHY HUFF ET UX	CHEVRON U.S.A., INC.	10/06/2014	317.467	wv	MARSHALL	864	47	137982
CVX936054	MARY JO CRONIN	CHEVRON U.S.A., INC.	10/15/2014	317.467	WV	MARSHALL	864	_43	1379820
CVX936058	RICHARD XURPIL ET UX CLARA MAE CLIFTON	CHEVRON U.S.A., INC. CHEVRON U.S.A., INC.	10/15/2014 10/18/2014	317.467 317.467	wv wv	MARSHALL MARSHALL	<u>863</u> 853	594 426	137977
CVX936061 CVX935273	PAUL PARSONS ET UX	CHEVRON U.S.A., INC.	10/18/2014	317,467	WV	MARSHALL	853	430	137481
CVX935276	SHARON LYN RUSSELL	CHEVRON U.S.A., INC.	10/22/2014	317,467	wv	MARSHALL	853	422	137481
CVX936062	GEORGE EDWARDS ET UX	CHEVRON U.S.A., INC.	10/22/2014	317.467	wv	MARSHALL	853	418	1374812
CVX935271	CHARLES W. MILLER	CHEVRON U.S.A., INC.	10/29/2014	317.467	wv	MARSHALL	853	59	137451
CVX936113 CVX936112	JUDITH MAY CONNER DONNA FAE KYLE	CHEVRON U.S.A., INC. CHEVRON U.S.A., INC.	11/07/2014 11/07/2014	317,467 317,467	wv wv	MARSHALL	853 853	445 449	1374823 1374824
CVX947093	RICHARD J. GATTS MARY WITTEN HART	CHEVRON USA INC	11/02/2016	98.819	wv	MARSHALL	899	479	141178
Q074011009	EHLERS	NOBLE ENERGY INC	02/14/2013	113.6	wv	MARSHALL	789	552	1339871
Q074011010	CATHY HART PRICE	NOBLE ENERGY INC	02/14/2013	113.6	wv	MARSHALL	789	534	1339858
Q074011011 Q074011002	DONALD R HART JR DOROTHY ANN NEAL	NOBLE ENERGY INC NOBLE ENERGY INC	02/14/2013	<u>113.6</u> 231.35	wv wv	MARSHALL	789	<u>554</u> 547	1339872
Q074011002	DOROTHY ANN NEAL	NOBLE ENERGY INC	02/14/2013 02/14/2013	231.35	WV	MARSHALL	789	547	1339868
Q074011003	JOSEPH MOORE NEAL	NOBLE ENERGY INC	02/14/2013	231.35	wv	MARSHALL	789	545	1339867
Q074011003	JOSEPH MOORE NEAL	NOBLE ENERGY INC	02/14/2013	231.35	wv	MARSHALL	789	545	133986
Q074011004 Q074011004	MARGERY J WITTEN MARGERY J WITTEN	NOBLE ENERGY INC NOBLE ENERGY INC	02/14/2013 02/14/2013	231.35 231.35	WV WV	MARSHALL MARSHALL	<u>789</u> 789	543 543	1339860
Q074011004 Q074011005	ANN ALEXANDER	NOBLE ENERGY INC	02/14/2013	231,35	WV WV	MARSHALL	789	543	133986
Q074011005	ANN ALEXANDER	NOBLE ENERGY INC	02/14/2013	231.35	wv	MARSHALL	789	541	133986
Q074011005	FRANCES GALE NEAL	NOBLE ENERGY INC	02/14/2013	231.35	wv	MARSHALL	789	536	133986
Q074011006	FRANCES GALE NEAL SUSAN WITTEN NEAL	NOBLE ENERGY INC	02/14/2013	231.35	wv	MARSHALL	789	536	133986 1342848
Q074011007	MEYERS ET AL SUSAN WITTEN NEAL	NOBLE ENERGY INC	02/14/2013	231.35	wv	MARSHALL	794/789	352/538	1339863 1342848
Q074011007 Q074011008	JANE WITTEN VOTH	NOBLE ENERGY INC NOBLE ENERGY INC	02/14/2013	231.35	wv wv	MARSHALL MARSHALL	794/789 789	352/538 559	133986
Q074011008	JANE WITTEN VOTH	NOBLE ENERGY INC	02/14/2013	231.35	wv	MARSHALL	789	559	1339874
Q075237000 Q074647000	MALISSA A MASON EDWIN C MILLER ET UX	NOBLE ENERGY INC NOBLE ENERGY INC	12/26/2012 03/11/2013	2.846 180.31	WV WV	MARSHALL MARSHALL	787 792	59 606	1337288 1341694
	WEST VIRGINIA DEPARTMENT OF								
Q075763000 Q075434005	TRANSPORTATION ELIZABETH J STEWART	NOBLE ENERGY INC NOBLE ENERGY INC	03/13/2013 03/20/2013	1.48 10.88	wv wv	MARSHALL MARSHALL	797 796	642 132	1345054 1344250
		NOBLE ENERGY INC		10.88	wv	MARSHALL	795	188	1343574
Q075434001 Q075434002	JAMES E ROBINSON ET UX THOMAS L ROBINSON	NOBLE ENERGY INC	03/22/2013 03/22/2013	10.88	wv	MARSHALL	795 795	190	134357
0075434002	PATRICIA A ANKROM	NOBLE ENERGY INC	03/22/2013	10.88	wv	MARSHALL	795	184	1343572
Q075434004 Q074927000	JOHN S ROBINSON ET UX	NOBLE ENERGY INC NOBLE ENERGY INC	03/22/201304/09/2013	10.88 1.089	wv wv	MARSHALL MARSHALL	795 794	185 497	1343573 1343233
							70.7	420	174404
0075001000	LIONEL L PERSINGER ET UX JOHN JOSEPH GOUDY	NOBLE ENERGY INC NOBLE ENERGY INC	05/15/2013 05/28/2013	1.37	WV WV	MARSHALL MARSHALL	797	430 341	1344812 1348494
Q076643000									

100K0988 MGE0344

Exhibit "A-2" HG Energy II Appalachia, LLC (Leases and Fee)

եւ	(1

0076960000	EDWARD DAVID KNUTH	NOBLE ENERGY INC	ne in a bana	1 605	1107	MADEMALI	803	598	134877
Q076869000 Q076644000	ET AL JAMES B MIDCAP ET UX	NOBLE ENERGY INC	06/10/2013	0.852	wv	MARSHALL	803	336	134849
Q076469000	JUNE MORRIS	NOBLE ENERGY INC	06/12/2013 06/27/2013	2.06	wv	MARSHALL	802	275	134790
Q077348000	JAMES & MIDCAP ET UX	NOBLE ENERGY INC	07/09/2013	0.1	wv	MARSHALL	806	358	135077
Q077350000	ROBERT SHIELDS ET AL	NOBLE ENERGY INC	07/16/2013	0.3	wv	MARSHALL	806	355	135076
Q076872002	DAVID E RIEL	NOBLE ENERGY INC	07/17/2013	9.188	wv	MARSHALL	806	362	135077
	RAYMOND E CONNER SR				<u> </u>				
0076767001	ET UX	NOBLE ENERGY INC	07/17/2013	1.277	wv	MARSHALL	803	631	134879
0076872003	AUCE E DUNLAP	NOBLE ENERGY INC	68/01/2013	9.188	wv	MARSHALL	805	587	135043
		inter citality are							
Q076872004	LARRY W DUNLAP ET UX	NOBLE ENERGY INC	08/01/2013	9.188	wv	MARSHALL	805	582	135043
Q076872001	WILLIAM R DUNLAP	NOBLE ENERGY INC	08/04/2013	9.188	wv	MARSHALL	805	636	134879
Q078626001	LUCILLE E WINGROVE	NOBLE ENERGY INC	08/08/2013	12,485	wv	MARSHALL	810	80	135255
Q077358001	JON DAVID FROMHART	NOBLE ENERGY INC	08/15/2013	2	wv	MARSHALL	805	580	135043
Q077357000	LINDA J SIMMONS	NOBLE ENERGY INC	08/16/2013	0.732	wv	MARSHALL	805	575	135043
40.1100.000	SAMUELL CANTERBURY								
Q078778000	ETUX	NOBLE ENERGY INC	08/16/2013	0.65	wv	MARSHALL	810	68	135254
	MILLARD BONNETTE JR ET								
Q078775000	UX	NOBLE ENERGY INC	08/22/2013	3.192	wv	MARSHALL	810	70	135254
	LINDA DIANE BROWN ET								
Q076872005	VIR	NOBLE ENERGY INC	08/27/2013	9.188	wv	MARSHALL	816	192	135547
	PATRICIA ANN BELCH ET				t				
Q076872006	VIR	NOBLE ENERGY INC	08/27/2013	9.188	wv	MARSHALL	816	306	135565
Q077562000	ELIZABETH ANNE MOORE	NOBLE ENERGY INC	08/28/2013	35,265	w	MARSHALL	806	302	135073
Q077913000	RICK A KOSKY	NOBLE ENERGY INC	09/03/2013	0.5	wv	MARSHALL	806	353	135075
	ROBERT SIDNEY								
Q078779000	ANDERSON ET UX	NOBLE ENERGY INC	09/04/2013	0.991	wv	MARSHALL	810	74	135255
Q079184000	GLORIA JEAN WHITE ET AL	NOBLE ENERGY INC	09/18/2013	0.525	wv	MARSHALL	808	392	135167
Q078651000	JUNE M MORRIS	NOBLE ENERGY INC	09/19/2013	0.115	wv	MARSHALL	808	388	135162
Q079517000	EARL B SUTER JR ET UX	NOBLE ENERGY INC	09/26/2013	0.085	wv	MARSHALL	809	640	135245
	MILLARD JUNIOR								
Q079757000	BONNETTE ET UX	NOBLE ENERGY INC	10/01/2013	2.321	wv	MARSHALL	813	181	135356
Q079588001	PATRICIA Y DARRAH	NOBLE ENERGY INC	10/09/2013	1.617	WV	MARSHALL	813	183	13535
	<u> </u>				1				
Q079588002	STANLEY DARRAH ET UX	NOBLE ENERGY INC	10/09/2013	1.617	wv	MARSHALL	816	283	13556
Q079588003	RICHARD DARRAH	NOBLE ENERGY INC	10/09/2013	1.617	wv	MARSHALL	816	302	13556
Q080156001	DARLA JACKSON ET VIR	NOBLE ENERGY INC	10/14/2013	1.679	WV	MARSHALL	815	531	135509
Q080156002	LISA SCHULTZ ET VIR	NOBLE ENERGY INC	10/14/2013	1.579	wv	MARSHALL	816	166	135543
Q079588006	BERNADINE MORGAN	NOBLE ENERGY INC	10/16/2013	1.617	WV	MARSHALL	816	265	135563
4,,,,,,,,,,,,,,,,,,,,,,,,,,,,,,,,,,,,,,	DANEIL D ROBINSON ET	110000 010101 110							
Q079725000	UX	NOBLE ENERGY INC	10/18/2013	0.925	wv	MARSHALL	812	38	135310
Q079518000	JOHN H LONG ET LIX	NOBLE ENERGY INC	10/18/2013	0.815	WV	MARSKALL	809	636	135249
0079510000	DAWNTHOMPSON	NODEC LITEROT INC	10/10/2010	0.040		APROTOCO			
Q079516000	TENANT ET VIR	NOBLE ENERGY INC	10/22/2013	0.3091	wv	MARSHALL	809	632	13524
0079588005	DAVID A TAKACH ET UX	NOBLE ENERGY INC	10/24/2013	1.617	wv	MARSHALL	816	304	13556
0079300003	DONNA SIDIROPOLIS ET	10000, 010101 110			<u> </u>				
Q079588004	VIR	NOBLE ENERGY INC	10/24/2013	1.1617	wv	MARSHALL	816	546	13559
0081116000	SHELVA G SMITH ET UX	NOBLE ENERGY INC	11/07/2013	1.441	WV	MARSHALL	816	275	13556
Q095265001	FORREST O MILLER	NOBLE ENERGY INC	11/11/2013	49.95	wv	MARSHALL	815	529	13550
Q078626006	BARBARA F DANIELS	NOBLE ENERGY INC	11/15/2013	3.545	wv	MARSHALL	813	246	13536
Q078626007	JEFFREY BROOKS	NOBLE ENERGY INC	11/15/2013	3.545	wv	MARSHALL	813	540	13539
Q078626008	ELAINE WILLIS	NOBLE ENERGY INC	11/15/2013	3.545	WV	MARSHALL	813	542	13539
Q081130000	CLARA B YOHO	NOBLE ENERGY INC	12/04/2013	0.32	WV	MARSHALL	820	514	135774
0002200000						(10.0.2.0.0			- · · · ·
Q081144000	HOWARD N WAYNE ET UX	NOBLE ENERGY INC	12/04/2013	0.31	wv	MARSHALL	816	532	13559
Q081139001	WILLEY K NICE	NOBLE ENERGY INC	12/11/2013	0.474	WV	MARSHALL	816	297	13556
0001100001	DELBERT K MYERS JR ET	Hope Biener Are			<u> </u>				
Q090332006	UX	NOBLE ENERGY INC	12/12/2013	21.49	wv	MARSHALL	821	34	13577
Q081864001									
7091004001				37 317		MARSHALL		349	13569
0001004000	CATHERINE R KLUG	NOBLE ENERGY INC	12/12/2013	32.317	WV	MARSHALL	819 819	349 347	
Q081864002	CATHERINE R KLUG DEBRA L RICHEY ET VIR			32.317 32.317	wv wv	MARSHALL MARSHALL	819	349 347	
	CATHERINE R KLUG DEBRA L RICHEY ET VIR TAMMY L MITCHELL ET	NOBLE ENERGY INC NOBLE ENERGY INC	12/12/2013 12/13/2013	32.317	wv	MARSHALL	819	347	135690
Q081033000	CATHERINE R KLUG DEBRA L RICHEY ET VIR TAMMY L MITCHELL ET VIR	NOBLE ENERGY INC NOBLE ENERGY INC NOBLE ENERGY INC	12/12/2013 12/13/2013 12/17/2013	32.317 35.7	wv wv	MARSHALL MARSHALL	819 816	<u>347</u> 176	13569 13554
Q081033000 Q078626019	CATHERINE R KLUG DEBRA L RICHEY ET VIR TAMMY L MITCHELL ET VIR FRANCES O HALL	NOBLE ENERGY INC NOBLE ENERGY INC NOBLE ENERGY INC NOBLE ENERGY INC	12/12/2013 12/13/2013 12/17/2013 12/18/2013	32.317 35,7 3.94	wv wv wv	MARSHALL MARSHALL MARSHALL	819 816 825	347	13569 13554 13586
Q081033000 Q078626019 Q097976002	CATHERINE R KLUG DEBRA L RICHEY ET VIR TAMMY L MITCHELL ET VIR FRANCES O HALL ROBERT M WHITE ET UX	NOBLE ENERGY INC NOBLE ENERGY INC NOBLE ENERGY INC NOBLE ENERGY INC NOBLE ENERGY INC	12/12/2013 12/13/2013 12/17/2013 12/18/2013 12/19/2013	32.317 35,7 3.94 7.23	wv wv wv	MARSHALL MARSHALL MARSHALL MARSHALL	819 816 825 821	347 176 258 30	13569 13554 13586 13577
Q081033000 Q078626019	CATHERINE R KLUG DEBRA L RICHEY ET VIR TAMMY L MITCHELL ET VIR FRANCES O HALL ROBERT M WHITE ET UX CHARLES G STEIN ET UX	NOBLE ENERGY INC NOBLE ENERGY INC NOBLE ENERGY INC NOBLE ENERGY INC	12/12/2013 12/13/2013 12/17/2013 12/18/2013	32.317 35,7 3.94	wv wv wv	MARSHALL MARSHALL MARSHALL	819 816 825	347 176 258	13569 13554 13586 13577
Q081033000 Q078626019 Q097976002 Q097976003	CATHERINE R KLUG DEBRA L RICHEY ET VIR TAMMY L MITCHELL ET VIR FRANCES O HALL ROBERT M WHITE ET UX CHARLES G STEIN ET UX PATRICIA LOUISE CROW ET	NOBLE ENERGY INC NOBLE ENERGY INC NOBLE ENERGY INC NOBLE ENERGY INC NOBLE ENERGY INC NOBLE ENERGY INC	12/12/2013 12/13/2013 12/17/2013 12/18/2013 12/19/2013 12/19/2013	32.317 35.7 3.94 7.23 0.35	wv wv wv wv wv	MARSHALL MARSHALL MARSHALL MARSHALL MARSHALL	819 816 825 821 821	347 176 258 30	13569 13554 13585 13577 13577
Q081033000 Q078626019 Q097976002	CATHERINE R KLUG DEBRA L RICHEY EY VIR TAMMY L MITCHELL ET VIR FRANCES O HALL ROBERT M WHITE ET UX CHARLES G STEIN ET UX PATRICAL OUISE CROW ET VIR	NOBLE ENERGY INC NOBLE ENERGY INC NOBLE ENERGY INC NOBLE ENERGY INC NOBLE ENERGY INC	12/12/2013 12/13/2013 12/17/2013 12/18/2013 12/19/2013	32.317 35,7 3.94 7.23	wv wv wv	MARSHALL MARSHALL MARSHALL MARSHALL	819 816 825 821	347 176 258 30 28	135694 135544 13586 135775 135775
Q081033000 Q078626019 Q097976002 Q097976003 Q081864003	CATHERINE R KLUG DEBRA L RICHEY EF VIR YAMMY L MITCHELL EF VIR ROBERT M WHITE EF UX CHARLES G STEIN EF UX PATRICIA LOUISE CROW EF VIR MARIUYN ULBRICH	NOBLE ENERGY INC NOBLE ENERGY INC NOBLE ENERGY INC NOBLE ENERGY INC NOBLE ENERGY INC NOBLE ENERGY INC NOBLE ENERGY INC	12/12/2013 12/13/2013 12/17/2013 12/18/2013 12/19/2013 12/19/2013 12/19/2013	32.317 35.7 3.94 7.23 0.35 32.317	wv wv wv wv wv	MARSHALL MARSHALL MARSHALL MARSHALL MARSHALL MARSHALL	819 816 825 821 821 821 819	347 176 258 30 28 351	13569(13554/ 13586) 13577/ 13577/ 135697
Q081033000 Q078626019 Q097976002 Q097976003	CATHERINE R KLUG DEBRA L RICHEY EF VIR YAMMY L MITCHELL EF VIR FRANCES O HALL ROBERT M WHITE ET UX CHARLES STEIN FT UX PATRICIA LOUISE CROW ET VIR MARITY ULBRICH CHALMERS ET VIR	NOBLE ENERGY INC NOBLE ENERGY INC NOBLE ENERGY INC NOBLE ENERGY INC NOBLE ENERGY INC NOBLE ENERGY INC	12/12/2013 12/13/2013 12/17/2013 12/18/2013 12/19/2013 12/19/2013	32.317 35.7 3.94 7.23 0.35	wv wv wv wv wv	MARSHALL MARSHALL MARSHALL MARSHALL MARSHALL	819 816 825 821 821	347 176 258 30 28	13569 13554 13586 13577 13577 13577
Q081033000 Q078626019 Q097976002 Q097976003 Q081864003 Q078626010	CATHERINE R KLUG DEBRA L RICHEY ET VIR TAMMY L MITCHELL ET VIR ROBERT M WHITE ET UX CHARLES G STEIN ET UX PATRICIA LOUISE CROW ET VIR MARILYN ULBRICH JENSCHKE BLYE ULBRICH JENSCHKE	NOBLE ENERGY INC NOBLE ENERGY INC	12/12/2013 12/13/2013 12/17/2013 12/18/2013 12/19/2013 12/19/2013 12/20/2013 12/20/2013	32.317 35,7 3.94 7.23 0.35 32.317 16.545	wv wv wv wv wv wv	MARSHALL MARSHALL MARSHALL MARSHALL MARSHALL MARSHALL	819 816 825 821 821 819 819 820	347 176 258 30 28 351 506	13569 13554 13586 13577 13577 13569 13577
Q081033000 Q078626019 Q097976002 Q097976003 Q081864003 Q078626010 Q078626011	CATHERINE R KLUG DEBRA L RICHEY EF VIR TAMMY L MITCHELL EF VIR ROBERT M WHITE EF UX CAARLES G STEIN EF UX PATRICIA LOUISE CROW EF VIR MARIILYN ULBRICH CHALMERS EF VIR BLYE ULBRICH JENSCHKE EF VIR	NOBLE ENERGY INC NOBLE ENERGY INC	12/12/2013 12/13/2013 12/17/2013 12/19/2013 12/19/2013 12/20/2013 12/31/2013 12/31/2013	32.317 35,7 3.94 7.23 0.35 32.317 16.545 16.545	wv wv wv wv wv	MARSHALL MARSHALL MARSHALL MARSHALL MARSHALL MARSHALL MARSHALL	819 816 825 821 821 819 820 819	347 176 258 30 28 351 506 305	13569 13554 13586 13577 13577 13569 13577 13569
Q081033000 Q078626019 Q097976002 Q097976003 Q081864003 Q078626010 Q078626011 Q078626011 Q078626013	CATHERINE R KLUG DEBRALRICHEY EY VIR YAMMY L MITCHELL EF VIR FRANCES O HALL ROBERT M WHITE ET UX CHARLES G STEIN ET UX PATRICIA LOUISE CROW ET VIR MARITW ULBRICH CHALMERS ET VIR BLYE ULBRICH JENSCHKE ET VIR BRYCE E ULBRICH ET UX	NOBLE ENERGY INC NOBLE ENERGY INC	12/12/2013 12/13/2013 12/13/2013 12/18/2013 12/19/2013 12/19/2013 12/20/2013 12/31/2013 12/31/2013 12/31/2013	32.317 35.7 3.94 7.23 0.35 32.317 16.545 16.545 16.545	wv wv wv wv wv wv	MARSHALL MARSHALL MARSHALL MARSHALL MARSHALL MARSHALL MARSHALL MARSHALL	819 816 825 821 821 819 820 819 820 819 825	347 176 258 30 28 351 506 305 298	13569 13554 13586 13577 13569 13569 13577 13569 13569
Q081033000 Q078626019 Q097976002 Q097976003 Q081864003 Q078626010 Q078626011	CATHERINE R KLUG DEBRA L RICHEY EF VIR TAMMY L MITCHELL EF VIR ROBERT M WHITE EF UX CAARLES G STEIN EF UX PATRICIA LOUISE CROW EF VIR MARIILYN ULBRICH CHALMERS EF VIR BLYE ULBRICH JENSCHKE EF VIR	NOBLE ENERGY INC NOBLE ENERGY INC	12/12/2013 12/13/2013 12/17/2013 12/19/2013 12/19/2013 12/20/2013 12/31/2013 12/31/2013	32.317 35,7 3.94 7.23 0.35 32.317 16.545 16.545	wv wv wv wv wv	MARSHALL MARSHALL MARSHALL MARSHALL MARSHALL MARSHALL MARSHALL	819 816 825 821 821 819 820 819	347 176 258 30 28 351 506 305	13569 13554 13586 13577 13569 13569 13577 13569 13569
Q081033000 Q078626019 Q097976002 Q097976003 Q081864003 Q078626010 Q078626011 Q078626023 Q078626023 Q07862609	CATHERINE R KLUG DEBRA L RICHEY EF VIR YAMMY L MITCHELL EF VIR ROBERT M WHITE EF UX PATRICA LOUISE CROW EF VIR MARIUN ULBRICH CHALMERS EF VIR BLYE ULBRICH JENSCHKE EF VIR BRYCE E ULBRICH JENSCHKE	NOBLE ENERGY INC NOBLE ENERGY INC	12/12/2013 12/13/2013 12/13/2013 12/13/2013 12/19/2013 12/19/2013 12/20/2013 12/31/2013 12/31/2013 12/31/2013 12/31/2013	32.317 35.7 3.94 7.23 0.35 32.317 16.545 16.545 16.545 16.545	WV WV WV WV WV WV WV	MARSHALL MARSHALL MARSHALL MARSHALL MARSHALL MARSHALL MARSHALL MARSHALL MARSHALL	819 816 825 821 819 820 819 825 819	347 176 258 30 28 351 506 305 298 309	13569 13554 13586 13577 13569 13569
Q081033000 Q0786226019 Q09796002 Q097976003 Q087976003 Q087864003 Q078626010 Q078626011 Q078626023 Q07862609 Q07862609 Q078626013	CATHERINE R KLUG DEBRA L RICHEY ET VIR TAMMYL IMTCHELL ET VIR FRANCES O HALL ROBERT M WHITE ET UX CHARLES G STEIN ET UX PATRICIA LOUISE CROW ET VIR MARIUTN ULBRICH CHALMES ET VIR BLYE ULBRICH JENSCHKE ET VIR BLYE ULBRICH T UX H JAY ULBRICH ROBERT LEE SMITH ET UX	NOBLE ENERGY INC NOBLE ENERGY INC	12/12/2013 12/13/2013 12/13/2013 12/19/2013 12/19/2013 12/19/2013 12/20/2013 12/31/2013 12/31/2013 12/31/2013 12/31/2013	32.317 35.7 3.94 7.23 0.35 32.317 16.545 16.545 16.545 16.545 16.545	WV WV WV WV WV WV WV WV	MARSHALL MARSHALL MARSHALL MARSHALL MARSHALL MARSHALL MARSHALL MARSHALL MARSHALL MARSHALL	819 816 825 821 821 819 820 819 820 819 825	347 176 258 30 28 351 506 305 298	13569 13554 13856 13577 13577 13577 13569 13569 13569 13569 13569
Q081033000 Q078626019 Q097976002 Q097976003 Q081864003 Q078626010 Q078626011 Q078626023 Q078626023 Q07862609	CATHERINE R KLUG DEBRA L RICHEY EF VIR YAMMY L MITCHELL EF VIR ROBERT M WHITE EF UX PATRICA LOUISE CROW EF VIR MARIUN ULBRICH CHALMERS EF VIR BLYE ULBRICH JENSCHKE EF VIR BRYCE E ULBRICH JENSCHKE	NOBLE ENERGY INC NOBLE ENERGY INC	12/12/2013 12/13/2013 12/13/2013 12/13/2013 12/19/2013 12/19/2013 12/20/2013 12/31/2013 12/31/2013 12/31/2013 12/31/2013	32.317 35.7 3.94 7.23 0.35 32.317 16.545 16.545 16.545 16.545	WV WV WV WV WV WV WV	MARSHALL MARSHALL MARSHALL MARSHALL MARSHALL MARSHALL MARSHALL MARSHALL MARSHALL	819 816 825 821 821 819 820 819 825 819 819	347 176 258 30 28 351 506 305 288 309 303	13569 13554 13856 13577 13577 13577 13569 13569 13569 13569 13569
Q081033000 Q078625019 Q097976003 Q097976003 Q081864003 Q078625010 Q078626011 Q078626023 Q078626013 Q078626013 Q078626012	CATHERINE R KLUG DEBRA L RICHEY EF VIR TAMMY L MITCHELL EF VIR ROBERT M WHITE EF UX PATRICS O HALL CHARLES G STEIN EF UX PATRICIA LOUISE CROW EF VIR MARILYN ULBRICH CHALMERS EF VIR BLYE ULBRICH JENSCHKE EF VIR BHYCE E ULBRICH JENSCHKE E TVIR BHYCE E ULBRICH JENSCHKE TVIR BHYCE E ULBRICH JENSCHKE ULBRICH JENSCHKE TUSTIN SMITH	NOBLE ENERGY INC NOBLE ENERGY INC	12/12/2013 12/13/2013 12/13/2013 12/13/2013 12/19/2013 12/19/2013 12/20/2013 12/31/2013 12/31/2013 12/31/2013 12/31/2013 12/31/2013 12/31/2013	32.317 35.7 3.94 7.23 0.35 32.317 16.545 16.545 16.545 16.545 16.545	WV WV WV WV WV WV WV WV WV WV	MARSHALL MARSHALL MARSHALL MARSHALL MARSHALL MARSHALL MARSHALL MARSHALL MARSHALL MARSHALL	819 815 825 821 821 819 820 819 825 819 819 819	347 176 258 30 28 351 506 305 288 309 303	13569 13554 13886 13577 13577 13569 13569 13569 13569 13569
Q081033000 Q078626019 Q097976002 Q097976003 Q097976003 Q081864003 Q078626010 Q078626011 Q078626012 Q078626013 Q078626013 Q078626013 Q078626013 Q078626013 Q078626036	CATHERINE R KLUG DEBRA L RICHEY ET VIR TAMMY L MITCHELL ET VIR FRANCES O HALL ROBERT M WHITE ET UX CHARLES G STEIN ET UX PATRICIA LOUISE CROW ET VIR MARILYN ULBRICH CHALMERS ET VIR BLYZ EULBRICH JENSCHKE ET VIR BLYZ EULBRICH TUX H JAY ULBRICH ROBERT LEE SMITH ET UX JUSTIN SMITH MARTHA FRANCES ULCAK	NOBLE ENERGY INC NOBLE ENERGY INC	12/12/2013 12/13/2013 12/13/2013 12/19/2013 12/19/2013 12/19/2013 12/20/2013 12/31/2013 12/31/2013 12/31/2013 12/31/2013 12/31/2013 12/31/2013 03/02/2014	32.317 35.7 3.94 7.23 0.35 32.317 16.545 16.545 16.545 16.545 16.545 16.545	WV WV WV WV WV WV WV WV WV WV WV	MARSHALL MARSHALL MARSHALL MARSHALL MARSHALL MARSHALL MARSHALL MARSHALL MARSHALL MARSHALL MARSHALL MARSHALL	819 816 825 821 821 819 820 819 825 819 819 819 819 832	347 176 258 30 28 351 506 305 288 309 303 307	13569 13554 13886 13577 13577 13577 13569 13569 13569 13569 13569 13569
Q081033000 Q0786256119 Q097976002 Q097976003 Q078626010 Q078626011 Q078626012 Q078626013 Q078626013 Q078626013 Q078626013 Q078626013 Q078626013 Q078626013 Q078626013 Q078626036 Q078626036 Q078626036	CATHERINE R KLUG DEBRA L RICHEY ET VIR TAMMY L MITCHELL ET VIR FRANCES O HALL ROBERT W WHITE ET UX OLARLES G STEIN ET UX PATRICA LOUISE CROW ET VIR MARILYN ULBRICH EL VUR BLYC LUBRICH JENSCHKL ET VIR BRYCE E ULBRICH LENSCH ET UX H JAY ULBRICH ROBERT LEE SMITH ET UX JUSTIN SMITH MARTHA FRANCES ULCAK JOHN D ALBAUGH	NOBLE ENERGY INC NOBLE ENERGY INC	12/12/2013 12/13/2013 12/13/2013 12/13/2013 12/19/2013 12/19/2013 12/20/2013 12/31/2013 12/31/2013 12/31/2013 12/31/2013 12/31/2013 12/31/2013 12/31/2013 01/02/2014 01/09/2014	32.317 35,7 3.94 7.23 0.35 32.317 16.545 16.545 16.545 16.545 16.545 16.545 16.545 16.545 16.545 16.545	WV WV WV WV WV WV WV WV WV WV WV WV	MARSHALL MARSHALL MARSHALL MARSHALL MARSHALL MARSHALL MARSHALL MARSHALL MARSHALL MARSHALL MARSHALL MARSHALL	819 816 825 821 819 820 819 825 819 819 819 819 832 832	347 176 258 30 28 351 506 305 298 309 303 307 588	13569 13554 13856 13577 13577 13569 13569 13569 13569 13569 13569 13569 13569
Q081033000 Q078626019 Q097976002 Q097976003 Q097976003 Q081864003 Q078626010 Q078626011 Q078626012 Q078626013 Q078626013 Q078626013 Q078626013 Q078626013 Q078626036	CATHERINE R KLUG DEBRA L RICHEY EF VIR TAMMY L MITCHELL EF VIR ROBERT M WHITE EF UX PATRICS O HALL CHARLES O STEIN EF UX PATRICIA LOUISE CROW EF VIR MARILYN ULBRICH CHALMERS EF VIR BLYE ULBRICH JENSCHKE EF VIR BHYCE E ULBRICH JENSCHKE ET VIR BHYCE E ULBRICH JENSCHKE TOBERT LEE SMITH EF UX JUSTIN SMITH MARTHA FRANCES ULCAK JOHN D ALBAUGH MARYL PARRIOTT	NOBLE ENERGY INC NOBLE ENERGY INC	12/12/2013 12/13/2013 12/13/2013 12/19/2013 12/19/2013 12/19/2013 12/20/2013 12/31/2013 12/31/2013 12/31/2013 12/31/2013 12/31/2013 12/31/2013 03/02/2014	32.317 35.7 3.94 7.23 0.35 32.317 16.545 16.545 16.545 16.545 16.545 16.545	WV WV WV WV WV WV WV WV WV WV WV	MARSHALL MARSHALL MARSHALL MARSHALL MARSHALL MARSHALL MARSHALL MARSHALL MARSHALL MARSHALL MARSHALL MARSHALL	819 816 825 821 821 819 820 819 825 819 819 819 819 832	347 176 258 30 28 351 506 305 298 309 303 307 588 347	13569 13554 13856 13577 13577 13569 13569 13569 13569 13569 13569 13569 13569
Q081033000 Q078625019 Q097976002 Q097976003 Q097976003 Q078626010 Q078626011 Q078626012 Q078626013 Q078626012 Q07862603	CATHERINE R KLUG DEBRA L RICHEY ET VIR TAMMY L MITCHELL ET VIR FRANCES O HALL ROBERT M WHITE ET UX CHARLES G STEIN ET UX PATRICIA LOUISE CROW ET VIR MARILYN ULBRICH JENSCHKE ET VIR BRYCE EUBRICH JENSCHKE ET VIR BRYCE EUBRICH JENSCHKE ET VIR BRYCE EUBRICH JENSCHKE DISTIN SMITH MART HA FRANCES ULCAK JOHN D ALBAUCH MARY L PARRIOTT	NOBLE ENERGY INC NOBLE ENERGY INC	12/12/2013 12/13/2013 12/13/2013 12/19/2013 12/19/2013 12/19/2013 12/20/2013 12/20/2013 12/31/2013 12/31/2013 12/31/2013 12/31/2013 12/31/2013 01/02/2014 01/02/2014	32.317 35.7 3.94 7.23 0.35 32.317 16.545 16.545 16.545 16.545 16.545 16.545 16.545 16.545 16.545 16.545 6 3.545 16.545 16.545 6	WV WV WV WV WV WV WV WV WV WV WV WV WV W	MARSHALL MARSHALL MARSHALL MARSHALL MARSHALL MARSHALL MARSHALL MARSHALL MARSHALL MARSHALL MARSHALL MARSHALL MARSHALL	819 816 825 821 819 820 819 825 819 819 819 819 832 832	347 176 258 30 28 351 506 305 298 309 303 307 588 347	13569 13554 13554 13586 13577 13577 13569 13569 13569 13569 13569 13569 13569 13569 13569 13569
Q081033000 Q0786256119 Q097976002 Q097976003 Q078626010 Q078626011 Q078626012 Q078626013 Q078626013 Q078626013 Q078626013 Q078626013 Q078626013 Q078626013 Q078626013 Q078626036 Q078626036 Q078626036	CATHERINE R KLUG DEBRA L RICHEY ET VIR TAMMY L MITCHELL ET VIR FRANCES O HALL ROBERT W WHITE ET UX CHARLES G STEIN ET UX PATRICA LOUISE CROW ET VIR MARIUN ULBRICH CHALMERS ET VIR BLYE LUBRICH JENSCHKE ET VIR BRYCE E ULBRICH ET UX H JAY ULBRICH ROBERT LEE SMITH ET UX JOHN D ALBAUGH MARTHA FRANCES ULCAK JOHN D ALBAUGH MARY LEROY PARHOTT HARY LEROY PARHOTT ET UX	NOBLE ENERGY INC NOBLE ENERGY INC	12/12/2013 12/13/2013 12/13/2013 12/13/2013 12/19/2013 12/19/2013 12/20/2013 12/31/2013 12/31/2013 12/31/2013 12/31/2013 12/31/2013 12/31/2013 12/31/2013 01/02/2014 01/09/2014	32.317 35,7 3.94 7.23 0.35 32.317 16.545 16.545 16.545 16.545 16.545 16.545 16.545 16.545 16.545	WV WV WV WV WV WV WV WV WV WV WV WV	MARSHALL MARSHALL MARSHALL MARSHALL MARSHALL MARSHALL MARSHALL MARSHALL MARSHALL MARSHALL MARSHALL MARSHALL	819 816 825 821 821 821 820 819 820 819 825 819 819 819 819 819 825 827	347 176 258 30 28 351 506 305 288 309 303 307 588 347 164	13569 13554 13554 13586 13577 13577 13569 13569 13569 13569 13569 13569 13569 13569 13569 13569
Q081033000 Q078626019 Q097976003 Q097976003 Q078626010 Q078626011 Q078626012 Q078626013 Q078626013 Q078626013 Q078626014 Q078626012 Q078626036 Q078626036 Q078626021 Q078626021 Q078626021 Q078626021 Q078626021	CATHERINE R KLUG DEBRA L RICHEY ET VIR TAMMYL INTICHELL ET VIR FRANCES O HALL ROBERT M WHITE ET UX CHARLES G STEIN ET UX PATRICIA LOUISE CROW ET VIR MARILYN ULBRICH CHALMERS ET VIR BLYE ULBRICH JENSCHKE ET VIR BLYE ULBRICH JENSCHKE ET VIR BLYE ULBRICH T UX H JAY ULBRICH NOBERT LEE SMITH ET UX JUSTIN SMITH MARTHA FRANCES ULCAK JOHN D ALBAUEH MARY JEROY PARNOTT HARRY LEROY PARNOTT ET UX	NOBLE ENERGY INC NOBLE ENERGY INC	12/12/2013 12/13/2013 12/13/2013 12/19/2013 12/19/2013 12/19/2013 12/20/2013 12/31/2013 12/31/2013 12/31/2013 12/31/2013 12/31/2013 12/31/2013 01/02/2014 01/14/2014	32.317 35,7 3.94 7.23 0.35 32.317 16.545 16.545 16.545 16.545 16.545 16.545 16.545 16.545 16.545 16.545 6 6 6	WV WV WV WV WV WV WV WV WV WV WV WV WV W	MARSHALL MARSHALL MARSHALL MARSHALL MARSHALL MARSHALL MARSHALL MARSHALL MARSHALL MARSHALL MARSHALL MARSHALL MARSHALL	819 816 825 821 821 821 820 819 820 819 825 819 819 819 819 819 825 827	347 176 258 30 28 351 506 305 288 309 303 307 588 347 164	13569 13554 13586 13577 13577 13569 13569 13569 13569 13569 13569 13569 13569 13569 13569
Q081033000 Q078625019 Q097976002 Q097976003 Q097976003 Q078625010 Q078626011 Q078626012 Q078626013 Q078626012 Q078626035 Q078626036 Q078626012 Q078626036 Q078626031 Q078626031 Q078626034 Q078626034 Q078626034 Q078626034 Q078626031 Q078626031 Q078626031 Q078626031 Q078626031 Q078626031 Q078626031	CATHERINE R KLUG DERRA L RICHEY ET VIR TAMMY L MITCHELL ET VIR ROBERT M WHITE ET UX CHARLES G STEIN ET UX PATRICIA LOUISE CROW ET VIR MARILYN ULBRICH CHALMERS ET VIR BIYZ ULBRICH JENSCHKE ET VIR BIYZ ELBRICH JENSCHKE ET VIR BIYZ ELBRICH JENSCHKE ULBRICH ET UX H JAY ULBRICH ET UX JUSTIN SMITH MARTHA FRANCES ULCAK JOHN D ALBAUGH MARY L PARNOTT HARRY LENGY PARRIGTT HARRY LENGY PARRIGTT ET UX SOUTHEASTERN GUIDE DOGS INC	NOBLE ENERGY INC NOBLE ENERGY INC	12/12/2013 12/13/2013 12/13/2013 12/19/2013 12/19/2013 12/19/2013 12/19/2013 12/19/2013 12/31/2013 12/31/2013 12/31/2013 12/31/2013 12/31/2013 12/31/2013 01/02/2014 01/14/2014 01/14/2014	32.317 35,7 3.94 7.23 0.35 32.317 16.545 16.545 16.545 16.545 16.545 16.545 16.545 16.545 16.545 16.545 16.545 16.545 16.545 16.545 16.545 16.545 16.545 16.545 16.545 16.545 16.545 16.545 16.545 16.545 16.545 16.545 16.545 16.545 16.545 16.545 16.545 16.545 16.545 16.545 16.545 16.545 16.545 16.545 16.545 16.545 16.545 16.545 16.545 16.545 16.545 16.545 16.545 16.545 16.545 16.545 16.545 16.545 16.545 16.545 16.545 16.545 16.545 16.545 16.545 16.545 16.545 16.545 16.545 16.545 16.545 16.545 16.545 16.545 16.545 16.545 16.545 16.545 16.545 16.545 16.545 16.545 16.545 16.545 16.545 16.545 16.545 16.545 16.545 16.545 16.545 16.545 16.545 16.545 16.545 16.545 16.545 16.545 16.545 16.545 16.545 16.545 16.545 16.545 16.545 16.545 16.545 16.545 16.545 16.545 16.545 16.545 16.545 16.545 16.545 16.545 16.545 16.545 16.545 16.545 16.545 16.545 16.545 16.545 16.545 16.545 16.545 16.545 16.545 16.545 16.545 16.545 16.545 16.545 16.545 16.545 16.545 16.545 16.545 16.545 16.545 16.545 16.545 16.545 16.545 16.545 16.545 16.545 16.545 16.545 16.545 16.545 16.545 16.545 16.545 16.545 16.545 16.545 16.545 16.545 16.545 16.545 16.545 16.545 16.545 16.545 16.545 16.545 16.545 16.545 16.545 16.545 16.545 16.545 16.545 16.545 16.545 16.545 16.545 16.545 16.545 16.545 16.545 16.545 16.545 16.545 16.545 16.545 16.545 16.545 16.545 16.545 16.545 16.545 16.545 16.545 16.545 16.545 16.545 16.545 16.545 16.545 16.545 16.545 16.545 16.545 16.545 16.545 16.545 16.545 16.545 16.545 16.545 16.545 16.545 16.545 16.545 16.545 16.545 16.545 16.545 16.545 16.545 16.545 16.545 16.545 16.545 16.545 16.545 16.545 16.545 16.545 16.545 16.545 16.545 16.545 16.545 16.545 16.545 16.545 16.545 16.545 16.545 16.545 16.545 16.545 16.545 16.545 16.545 16.545 16.545 16.545 16.545 16.545 16.545 16.545 16.545		MARSHALL MARSHALL MARSHALL MARSHALL MARSHALL MARSHALL MARSHALL MARSHALL MARSHALL MARSHALL MARSHALL MARSHALL MARSHALL MARSHALL MARSHALL MARSHALL	819 815 825 821 819 820 819 820 819 825 819 819 832 832 827 827 827 827	347 176 258 30 28 351 506 305 298 309 303 307 588 309 303 307 588 309 303 307	13569 13554 13886 13577 13577 13569 13569 13569 13569 13569 13569 13569 13569 13569 13569 13569 13559 13559 13597 13597
Q081033000 Q078626019 Q097976003 Q097976003 Q081864003 Q078626010 Q078626011 Q078626012 Q078626013 Q078626012 Q078626012 Q078626012 Q078626012 Q078626012 Q078626014 Q078626014 Q078626017 Q078626017 Q078626017 Q078626017 Q078626017 Q078626018	CATHERINE R KLUG DEBRA L RICHEY ET VIR TAMMY L MITCHELL ET VIR FRANCES O HALL ROBERT W WHITE ET UX CHARLES G STEIN ET UX PATRICA LOUISE CROW ET VIR MARIUN ULBRICH CHALMERS ET VIR BLYE LUBRICH JENSCHKE ET VIR BRYCE E ULBRICH JENSCHKE ET VIR BRYCE E ULBRICH JENSCHKE JOHN D ALBAUCH MARTHA FRANCES ULCAK JOHN D ALBAUCH MARTY LEROY PARRIOTT ET UX SOUTHEASTERN GUIDE DOGS INC	NOBLE ENERGY INC NOBLE ENERGY INC	12/12/2013 12/13/2013 12/13/2013 12/13/2013 12/19/2013 12/19/2013 12/31/2013 12/31/2013 12/31/2013 12/31/2013 12/31/2013 12/31/2013 12/31/2013 01/02/2014 01/14/2014 01/13/2014	32.317 35.7 3.94 7.23 0.35 32.317 16.545 16.545 16.545 16.545 16.545 16.545 16.545 16.545 16.545 16.545 16.545 16.545 16.545 16.545 16.545 16.545 16.545 16.545 16.545 16.545 16.545 16.545 16.545 16.545 16.545 16.545 16.545 16.545 16.545 16.545 16.545 16.545 16.545 16.545 16.545 16.545 16.545 16.545 16.545 16.545 16.545 16.545 16.545 16.545 16.545 16.545 16.545 16.545 16.545 16.545 16.545 16.545 16.545 16.545 16.545 16.545 16.545 16.545 16.545 16.545 16.545 16.545 16.545 16.545 16.545 16.545 16.545 16.545 16.545 16.545 16.545 16.545 16.545 16.545 16.545 16.545 16.545 16.545 16.545 16.545 16.545 16.545 16.545 16.545 16.545 16.545 16.545 16.545 16.545 16.545 16.545 16.545 16.545 16.545 16.545 16.545 16.545 16.545 16.545 16.545 16.545 16.545 16.545 16.545 16.545 16.545 16.545 16.545 16.545 16.545 16.545 16.545 16.545 16.545 16.545 16.545 16.545 16.545 16.545 16.545 16.545 16.545 16.545 16.545 16.545 16.545 16.545 16.545 16.545 16.545 16.545 16.545 16.545 16.545 16.545 16.545 16.545 16.545 16.545 16.545 16.545 16.545 16.545 16.545 16.545 16.545 16.545 16.545 16.545 16.545 16.545 16.545 16.545 16.545 16.545 16.545 16.545 16.545 16.545 16.545 16.545 16.545 16.545 16.545 16.545 16.545 16.545 16.545 16.545 16.545 16.545 16.545 16.545 16.545 16.545 16.545 16.545 16.545 16.545 16.545 16.545 16.545 16.545 16.545 16.545 16.545 16.545 16.545 16.545 16.545 16.545 16.545 16.545 16.545 16.545 16.545 16.545 16.545 16.545 16.545 16.545 16.545 16.545 16.545 16.545 16.545 16.545 16.545 16.545 16.545 16.545 16.545 16.545 16.545 16.545 16.545 16.545 16.545 16.545 16.545 16.545 16.545 16.545 16.545 16.545 16.545 16.545 16.545 16.545 16.545 16.545 16.545 16.545 16.545 16.545 16.545 16.545 16.545 16.545 16.545 16.545 16.545 16.545 16.545 16.545 16.545 16.545 16.545 16.545 16.545 16.545 16.545 16.545 16.545 16.545 16.545 16.545 16.545 16.545 16.545 16.545 16.545 16.545 16.545 16.545 16.545 16.545 16.545 16.545 16.545 16.545 16.545 16.545 16.545 16.545 16.545 16.545 16.545 16.545 16.545 16.545 16.545 16.545 16.545 16.545 16.545 16.545 16.	WV WV WV WV WV WV WV WV WV WV WV WV WV W	MARSHALL MARSHALL MARSHALL MARSHALL MARSHALL MARSHALL MARSHALL MARSHALL MARSHALL MARSHALL MARSHALL MARSHALL MARSHALL MARSHALL MARSHALL MARSHALL	819 816 825 821 819 820 819 820 819 825 819 825 827 828 827 828 827 820 825	347 176 258 30 28 351 506 305 298 309 303 307 508 309 303 307 508 516 516 277	13569 13554 13586 13577 13577 13569 13569 13569 13569 13569 13569 13569 13569 13595 13597 13595
Q081033000 Q078625019 Q097976002 Q097976003 Q097976003 Q078625010 Q078626011 Q078626012 Q078626013 Q078626012 Q078626035 Q078626036 Q078626012 Q078626036 Q078626031 Q078626031 Q078626034 Q078626034 Q078626034 Q078626034 Q078626031 Q078626031 Q078626031 Q078626031 Q078626031 Q078626031 Q078626031	CATHERINE R KLUG DEBRA L RICHEY ET VIR TAMMYL INTICHELL ET VIR FRANCES O HALL ROBERT M WHITE ET UX CHARLES G STEIN ET UX PATRICIA LOUISE CROW ET VIR MARILYN ULBRICH CHALMES ET VIR BLYE ULBRICH JENSCHKE ET VIR BLYE ULBRICH JENSCHKE ET VIR BLYE ULBRICH JENSCHKE DATE STYNR H JAY ULBRICH NOBERT LEE SMITH ET UX JUSTIN SMITH MARTHA FRANCES ULCAK JOHN D ALBAUEH MARY LEROY PARHOTT ET UX SOUTHEASTERN GUIDE DOGS INC KUMBERLY D LAKE	NOBLE ENERGY INC NOBLE ENERGY INC	12/12/2013 12/13/2013 12/13/2013 12/19/2013 12/19/2013 12/19/2013 12/19/2013 12/31/2013 12/31/2013 12/31/2013 12/31/2013 12/31/2013 12/31/2013 01/02/2014 01/14/2014 01/14/2014 01/12/2014	32.317 35,7 3.94 7.23 0.35 32.317 16.545 16.545 16.545 16.545 16.545 16.545 16.545 16.545 16.545 16.545 16.545 16.545 16.545 16.545 16.545 16.545 16.545 16.545 16.545 16.545 16.545 16.545 16.545 16.545 16.545 16.545 16.545 16.545 16.545 16.545 16.545 16.545 16.545 16.545 16.545 16.545 16.545 16.545 16.545 16.545 16.545 16.545 16.545 16.545 16.545 16.545 16.545 16.545 16.545 16.545 16.545 16.545 16.545 16.545 16.545 16.545 16.545 16.545 16.545 16.545 16.545 16.545 16.545 16.545 16.545 16.545 16.545 16.545 16.545 16.545 16.545 16.545 16.545 16.545 16.545 16.545 16.545 16.545 16.545 16.545 16.545 16.545 16.545 16.545 16.545 16.545 16.545 16.545 16.545 16.545 16.545 16.545 16.545 16.545 16.545 16.545 16.545 16.545 16.545 16.545 16.545 16.545 16.545 16.545 16.545 16.545 16.545 16.545 16.545 16.545 16.545 16.545 16.545 16.545 16.545 16.545 16.545 16.545 16.545 16.545 16.545 16.545 16.545 16.545 16.545 16.545 16.545 16.545 16.545 16.545 16.545 16.545 16.545 16.545 16.545 16.545 16.545 16.545 16.545 16.545 16.545 16.545 16.545 16.545 16.545 16.545 16.545 16.545 16.545 16.545 16.545 16.545 16.545 16.545 16.545 16.545 16.545 16.545 16.545 16.545 16.545 16.545 16.545 16.545 16.545 16.545 16.545 16.545 16.545 16.545 16.545 16.545 16.545 16.545 16.545 16.545 16.545 16.545 16.545 16.545 16.545 16.545 16.545 16.545 16.545 16.545 16.545 16.545 16.545 16.545 16.545 16.545 16.545 16.545 16.545 16.545 16.545 16.545 16.545 16.545 16.545 16.545 16.545 16.545 16.545 16.545 16.545 16.545 16.545 16.545 16.545 16.545 16.545 16.545 16.545 16.545 16.545 16.545 16.545 16.545 16.545 16.545 16.545 16.545 16.545 16.545 16.545 16.545 16.545 16.545 16.545 16.545 16.545 16.545 16.545 16.545 16.545 16.545 16.545 16.545 16.545 16.545 16.545 16.545 16.545 16.545 16.545 16.545 16.545 16.545 16.545		MARSHALL MARSHALL MARSHALL MARSHALL MARSHALL MARSHALL MARSHALL MARSHALL MARSHALL MARSHALL MARSHALL MARSHALL MARSHALL MARSHALL MARSHALL MARSHALL	819 816 825 821 819 820 819 820 819 819 819 819 819 832 825 827 825 827 820 820	347 176 258 30 28 351 506 305 288 309 309 309 309 309 309 309 303 307 588 307 588 547 164 506	13569 13554 13586 13577 13577 13569 13569 13569 13569 13569 13569 13569 13569 13595 13597 13595
Q081033000 Q07786256119 Q097976002 Q097976003 Q097976003 Q078625010 Q078626011 Q078626012 Q078626013 Q078626012 Q078626013 Q078626036 Q078626012 Q078626012 Q078626013 Q078626014 Q078626017 Q078626018 Q078626012	CATHERINE R KLUG DEBRA L RICHEY ET VIR TAMMY L MITCHELL ET VIR ROBERT M WHITE ET UX CHARLES G STEIN ET UX PATRICA LOUISE CROW ET VIR MARILYN ULBRICH IENSCHKE ET VIR BRYCE E ULBRICH JENSCHKE ET VIR BRYCE E ULBRICH JENSCHKE ET VIR BRYCE E ULBRICH ET UX H JAY ULBRICH ET UX JUSTIN SMITH MARTHA FRANCES ULCAK JOHN D ALBAUGH MARY L PARNOTT HARRY LEROY PARRIGTT HARRY LEROY PARRIGTT ET UX SOUTHEASTERN GUIDE DOGS INC KIMBERLY D LAKE COURTNEY D HALL	NOBLE ENERGY INC NOBLE ENERGY INC	12/12/2013 12/13/2013 12/13/2013 12/19/2013 12/19/2013 12/19/2013 12/29/2013 12/31/2013 12/31/2013 12/31/2013 12/31/2013 12/31/2013 12/31/2013 03/02/2014 03/02/2014 03/17/2014 03/17/2014 03/17/2014	32.317 35,7 3.94 7.23 0.35 32.317 16.545 16.545 16.545 16.545 16.545 16.545 16.545 16.545 16.545 16.545 16.545 16.545 16.545 16.545 16.545 16.545 16.545 16.545 16.545 16.545 16.545 16.545 16.545 16.545 16.545 16.545 16.545 16.545 16.545 16.545 16.545 16.545 16.545 16.545 16.545 16.545 16.545 16.545 16.545 16.545 16.545 16.545 16.545 16.545 16.545 16.545 16.545 16.545 16.545 16.545 16.545 16.545 16.545 16.545 16.545 16.545 16.545 16.545 16.545 16.545 16.545 16.545 16.545 16.545 16.545 16.545 16.545 16.545 16.545 16.545 16.545 16.545 16.545 16.545 16.545 16.545 16.545 16.545 16.545 16.545 16.545 16.545 16.545 16.545 16.545 16.545 16.545 16.545 16.545 16.545 16.545 16.545 16.545 16.545 16.545 16.545 16.545 16.545 16.545 16.545 16.545 16.545 16.545 16.545 16.545 16.545 16.545 16.545 16.545 16.545 16.545 16.545 16.545 16.545 16.545 16.545 16.545 16.545 16.545 16.545 16.545 16.545 16.545 16.545 16.545 16.545 16.545 16.545 16.545 16.545 16.545 16.545 16.545 16.545 16.545 16.545 16.545 16.545 16.545 16.545 16.545 16.545 16.545 16.545 16.545 16.545 16.545 16.545 16.545 16.545 16.545 16.545 16.545 16.545 16.545 16.545 16.545 16.545 16.545 16.545 16.545 16.545 16.545 16.545 16.545 16.545 16.545 16.545 16.545 16.545 16.545 16.545 16.545 16.545 16.545 16.545 16.545 16.545 16.545 16.545 16.545 16.545 16.545 16.545 16.545 16.545 16.545 16.545 16.545 16.545 16.545 16.545 16.545 16.545 16.545 16.545 16.545 16.545 16.545 16.545 16.545 16.545 16.545 16.545 16.545 16.545 16.545 16.545 16.545 16.545 16.545 16.545 16.545 16.545 16.545 16.545 16.545 16.545 16.545 16.545 16.545 16.545 16.545 16.545 16.545 16.545 16.545 16.545 16.545 16.545 16.545 16.545 16.545 16.545 16.545 16.545 16.545 16.545 16.545 16.545 16.545 16.545 16.545 16.545 16.545 16.545 16.545 16.545 16.545 16.545 16.545		MARSHALL MARSHALL MARSHALL MARSHALL MARSHALL MARSHALL MARSHALL MARSHALL MARSHALL MARSHALL MARSHALL MARSHALL MARSHALL MARSHALL MARSHALL MARSHALL MARSHALL MARSHALL MARSHALL MARSHALL	819 816 825 821 819 820 819 820 819 825 819 819 819 819 819 819 819 825 827 820 825 827 820 825 820 825 820 825 820 820 820	347 176 258 30 28 351 506 305 298 309 309 309 303 307 588 347 164 508 516 272 147	13569 13554 13554 13586 13577 13569 13569 13569 13569 13569 13569 13569 13569 13569 13569 13569 13569 13569 13577 13577
Q081033000 Q078626019 Q097976003 Q097976003 Q081864003 Q078626010 Q078626011 Q078626012 Q078626013 Q078626012 Q078626012 Q078626012 Q078626012 Q078626012 Q078626014 Q078626014 Q078626017 Q078626017 Q078626017 Q078626017 Q078626017 Q078626018	CATHERINE R KLUG DEBRA L RICHEY ET VIR TAMMYL INTICHELL ET VIR FRANCES O HALL ROBERT M WHITE ET UX CHARLES G STEIN ET UX PATRICIA LOUISE CROW ET VIR MARILYN ULBRICH CHALMES ET VIR BLYE ULBRICH JENSCHKE ET VIR BLYE ULBRICH JENSCHKE ET VIR BLYE ULBRICH JENSCHKE DATE STYNR H JAY ULBRICH NOBERT LEE SMITH ET UX JUSTIN SMITH MARTHA FRANCES ULCAK JOHN D ALBAUEH MARY LEROY PARHOTT ET UX SOUTHEASTERN GUIDE DOGS INC KUMBERLY D LAKE	NOBLE ENERGY INC NOBLE ENERGY INC	12/12/2013 12/13/2013 12/13/2013 12/13/2013 12/19/2013 12/19/2013 12/31/2013 12/31/2013 12/31/2013 12/31/2013 12/31/2013 12/31/2013 12/31/2013 01/02/2014 01/14/2014 01/13/2014	32.317 35.7 3.94 7.23 0.35 32.317 16.545 16.545 16.545 16.545 16.545 16.545 16.545 16.545 16.545 16.545 16.545 16.545 16.545 16.545 16.545 16.545 16.545 16.545 16.545 16.545 16.545 16.545 16.545 16.545 16.545 16.545 16.545 16.545 16.545 16.545 16.545 16.545 16.545 16.545 16.545 16.545 16.545 16.545 16.545 16.545 16.545 16.545 16.545 16.545 16.545 16.545 16.545 16.545 16.545 16.545 16.545 16.545 16.545 16.545 16.545 16.545 16.545 16.545 16.545 16.545 16.545 16.545 16.545 16.545 16.545 16.545 16.545 16.545 16.545 16.545 16.545 16.545 16.545 16.545 16.545 16.545 16.545 16.545 16.545 16.545 16.545 16.545 16.545 16.545 16.545 16.545 16.545 16.545 16.545 16.545 16.545 16.545 16.545 16.545 16.545 16.545 16.545 16.545 16.545 16.545 16.545 16.545 16.545 16.545 16.545 16.545 16.545 16.545 16.545 16.545 16.545 16.545 16.545 16.545 16.545 16.545 16.545 16.545 16.545 16.545 16.545 16.545 16.545 16.545 16.545 16.545 16.545 16.545 16.545 16.545 16.545 16.545 16.545 16.545 16.545 16.545 16.545 16.545 16.545 16.545 16.545 16.545 16.545 16.545 16.545 16.545 16.545 16.545 16.545 16.545 16.545 16.545 16.545 16.545 16.545 16.545 16.545 16.545 16.545 16.545 16.545 16.545 16.545 16.545 16.545 16.545 16.545 16.545 16.545 16.545 16.545 16.545 16.545 16.545 16.545 16.545 16.545 16.545 16.545 16.545 16.545 16.545 16.545 16.545 16.545 16.545 16.545 16.545 16.545 16.545 16.545 16.545 16.545 16.545 16.545 16.545 16.545 16.545 16.545 16.545 16.545 16.545 16.545 16.545 16.545 16.545 16.545 16.545 16.545 16.545 16.545 16.545 16.545 16.545 16.545 16.545 16.545 16.545 16.545 16.545 16.545 16.545 16.545 16.545 16.545 16.545 16.545 16.545 16.545 16.545 16.545 16.545 16.545 16.545 16.545 16.545 16.545 16.545 16.545 16.545 16.545 16.545 16.545 16.545 16.545 16.545 16.545 16.545 16.545 16.545 16.545 16.545 16.545 16.545 16.545 16.545 16.545 16.545 16.545 16.545 16.545 16.545 16.545 16.545 16.545 16.545 16.545 16.545 16.545 16.545 16.545 16.545 16.545 16.545 16.545 16.545 16.545 16.545 16.545 16.545 16.545 16.545 16.545 16.545 16.545 16.545 16.545 16.	WV WV WV WV WV WV WV WV WV WV WV WV WV W	MARSHALL MARSHALL MARSHALL MARSHALL MARSHALL MARSHALL MARSHALL MARSHALL MARSHALL MARSHALL MARSHALL MARSHALL MARSHALL MARSHALL MARSHALL MARSHALL	819 816 825 821 819 820 819 820 819 825 819 825 827 828 827 828 827 820 825	347 176 258 30 28 351 506 305 298 309 303 307 508 309 303 307 508 516 516 277	13569 13554 13554 13586 13577 13569 13569 13569 13569 13569 13569 13569 13569 13569 13569 13569 13569 13569 13577 13577
Q081033000 Q0778626019 Q097976002 Q097976003 Q078626010 Q078626011 Q078626011 Q078626012 Q078626013 Q078626013 Q078626012 Q078626013 Q078626014 Q078626015 Q078626021 Q078626021 Q078626018 Q078626018 Q078626018 Q078626018 Q078626018 Q078626025 Q078626018 Q078626018 Q078626018 Q078626019	CATHERINE R KLUG DEBRA L RICHEY ET VIR TAMMY L MITCHELL ET VIR FRANCES O HALL ROBERT M WHITE ET UX CHARLES G STEIN ET UX PATRICIA LOUISE CROW ET VIR MARILYN ULBRICH CHALMES ET VIR BLYZ ULBRICH JENSCHKE ET VIR BLYZ ULBRICH JENSCHKE ET VIR BLYZ ULBRICH JENSCHKE TO JENSCH JENSCHKE ULBRICH JENSCHKE ULBRICH JENSCHKE ULBRICH JENSCHKE ULBRICH JENSCHKE SOTHEASTEN GUIGE SOTHEASTEN GUIGE KIMBERLY D LAKE COURTINE D HALL DEBORAH D MERCER ET VIR	NOBLE ENERGY INC NOBLE ENERGY INC	12/12/2013 12/13/2013 12/13/2013 12/19/2013 12/19/2013 12/19/2013 12/20/2013 12/31/2013 12/31/2013 12/31/2013 12/31/2013 12/31/2013 12/31/2013 12/31/2013 01/02/2014 01/14/2014 01/14/2014 01/17/2014	32.317 35,7 3.94 7.23 0.35 32.817 16.545 16.545 16.545 16.545 16.545 16.545 16.545 16.545 16.545 16.545 16.545 16.545 6 6 15.985 6		MARSHALL MARSHALL MARSHALL MARSHALL MARSHALL MARSHALL MARSHALL MARSHALL MARSHALL MARSHALL MARSHALL MARSHALL MARSHALL MARSHALL MARSHALL MARSHALL MARSHALL MARSHALL	819 815 825 821 819 820 819 820 819 825 819 825 819 819 828 829 820 820 820 820 820 820 820 820 820 820 820 820 820 821	347 176 258 30 28 351 506 305 298 309 303 307 588 309 303 307 588 309 303 307 588 309 303 307 588 309 272 147 147 22	13569 13554 13554 13586 13577 13577 13569 13569 13569 13569 13569 13569 13569 13569 13569 13577 13569 13577
Q081033000 Q07786256119 Q097976002 Q097976003 Q097976003 Q078625010 Q078626011 Q078626012 Q078626013 Q078626012 Q078626013 Q078626036 Q078626012 Q078626012 Q078626013 Q078626014 Q078626017 Q078626018 Q078626012	CATHERINE R KLUG DEBRA L RICHEY ET VIR TAMMY L MITCHELL ET VIR RANCES O HALL ROBERT M WHITE ET UX OLARLES G STEIN ET UX MARILYN ULBRICH CHALMERS ET VIR BRYCE E ULBRICH JENSCHKE ET VIR BRYCE E ULBRICH JENSCHKE ET VIR BRYCE E ULBRICH ET UX H JAY ULBRICH ET UX JUSTIN SMITH MARTHA FRANCES ULCAK JOHN D ALBAUGH MARY L PARNOTT HARY LEROY PARRIGTT HARY LEROY PARRIGTT HARY LEROY PARRIGTT ET UX SOUTHEASTERN GUIDE DOGS INC KIMBERLY D LAKE COURTNEY D HALL DEBORAH D MERCER ET VIR TRUDY B SAMPSON ET VIR	NOBLE ENERGY INC NOBLE ENERGY INC	12/12/2013 12/13/2013 12/13/2013 12/19/2013 12/19/2013 12/19/2013 12/29/2013 12/31/2013 12/31/2013 12/31/2013 12/31/2013 12/31/2013 12/31/2013 03/02/2014 03/02/2014 03/17/2014 03/17/2014 03/17/2014	32.317 35,7 3.94 7.23 0.35 32.317 16.545 16.545 16.545 16.545 16.545 16.545 16.545 16.545 16.545 16.545 16.545 16.545 16.545 16.545 16.545 16.545 16.545 16.545 16.545 16.545 16.545 16.545 16.545 16.545 16.545 16.545 16.545 16.545 16.545 16.545 16.545 16.545 16.545 16.545 16.545 16.545 16.545 16.545 16.545 16.545 16.545 16.545 16.545 16.545 16.545 16.545 16.545 16.545 16.545 16.545 16.545 16.545 16.545 16.545 16.545 16.545 16.545 16.545 16.545 16.545 16.545 16.545 16.545 16.545 16.545 16.545 16.545 16.545 16.545 16.545 16.545 16.545 16.545 16.545 16.545 16.545 16.545 16.545 16.545 16.545 16.545 16.545 16.545 16.545 16.545 16.545 16.545 16.545 16.545 16.545 16.545 16.545 16.545 16.545 16.545 16.545 16.545 16.545 16.545 16.545 16.545 16.545 16.545 16.545 16.545 16.545 16.545 16.545 16.545 16.545 16.545 16.545 16.545 16.545 16.545 16.545 16.545 16.545 16.545 16.545 16.545 16.545 16.545 16.545 16.545 16.545 16.545 16.545 16.545 16.545 16.545 16.545 16.545 16.545 16.545 16.545 16.545 16.545 16.545 16.545 16.545 16.545 16.545 16.545 16.545 16.545 16.545 16.545 16.545 16.545 16.545 16.545 16.545 16.545 16.545 16.545 16.545 16.545 16.545 16.545 16.545 16.545 16.545 16.545 16.545 16.545 16.545 16.545 16.545 16.545 16.545 16.545 16.545 16.545 16.545 16.545 16.545 16.545 16.545 16.545 16.545 16.545 16.545 16.545 16.545 16.545 16.545 16.545 16.545 16.545 16.545 16.545 16.545 16.545 16.545 16.545 16.545 16.545 16.545 16.545 16.545 16.545 16.545 16.545 16.545 16.545 16.545 16.545 16.545 16.545 16.545 16.545 16.545 16.545 16.545 16.545 16.545 16.545 16.545 16.545 16.545 16.545 16.545 16.545 16.545 16.545 16.545 16.545 16.545 16.545 16.545 16.545 16.545 16.545 16.545 16.545 16.545 16.545 16.545 16.545 16.545 16.545 16.545 16.545 16.545 16.545 16.545 16.545 16.545 16.545 16.545		MARSHALL MARSHALL MARSHALL MARSHALL MARSHALL MARSHALL MARSHALL MARSHALL MARSHALL MARSHALL MARSHALL MARSHALL MARSHALL MARSHALL MARSHALL MARSHALL MARSHALL MARSHALL MARSHALL MARSHALL	819 816 825 821 819 820 819 820 819 825 819 819 819 819 819 819 819 825 827 820 825 827 820 825 820 825 820 825 820 820 820	347 176 258 30 28 351 506 305 298 309 309 309 300 307 588 347 164 508 516 272 147	13569 13554 13554 13586 13577 13577 13569 13569 13569 13569 13569 13569 13569 13569 13569 13577 13569 13577
Q081033000 Q078626019 Q097976003 Q097976003 Q081864003 Q078626010 Q078626011 Q078626012 Q078626013 Q078626012 Q078626013 Q078626014 Q078626012 Q078626014 Q078626014 Q078626017 Q078626018 Q078626019 Q078626014 Q078626015 Q078626015 Q078626015	CATHERINE R KLUG DEBRA L RICHEY ET VIR TAMMY L MITCHELL ET VIR FRANCES O HALL ROBERT W WHITE ET UX OLARLES G STEIN ET UX PATRICA LOUISE CROW ET VIR MARIUN ULBRICH CHALMERS ET VIR BLYC LUBRICH JENSCHKE ET VIR BRYCE E ULBRICH JENSCHKE ET VIR BRYCE E ULBRICH JENSCHKE JOHN D ALBAUCH MARTHA FRANCES ULCAK JOHN D ALBAUCH MART LERSWITH ET UX SOUTHEASTERN GUIDE DOGS INC KUMBERLY D LAKE COURTNEY D HALL DEBORAH D MEMASTERS	NOBLE ENERGY INC NOBLE ENERGY INC	12/12/2013 12/13/2013 12/13/2013 12/13/2013 12/19/2013 12/19/2013 12/19/2013 12/31/2013 12/31/2013 12/31/2013 12/31/2013 12/31/2013 12/31/2013 12/31/2013 12/31/2013 01/02/2014 01/14/2014 01/12/2014 01/12/2014 01/30/2014	32.317 35.7 3.94 7.23 0.35 32.317 16.545 16.545 16.545 16.545 16.545 16.545 16.545 16.545 16.545 16.545 16.545 16.545 16.545 16.545 16.545 16.545 16.545 16.545 16.545 16.545 16.545 16.545 16.545 16.545 16.545 16.545 16.545 16.545 16.545 16.545 16.545 16.545 16.545 16.545 16.545 16.545 16.545 16.545 16.545 16.545 16.545 16.545 16.545 16.545 16.545 16.545 16.545 16.545 16.545 16.545 16.545 16.545 16.545 16.545 16.545 16.545 16.545 16.545 16.545 16.545 16.545 16.545 16.545 16.545 16.545 16.545 16.545 16.545 16.545 16.545 16.545 16.545 16.545 16.545 16.545 16.545 16.545 16.545 16.545 16.545 16.545 16.545 16.545 16.545 16.545 16.545 16.545 16.545 16.545 16.545 16.545 16.545 16.545 16.545 16.545 16.545 16.545 16.545 16.545 16.545 16.545 16.545 16.545 16.545 16.545 16.545 16.545 16.545 16.545 16.545 16.545 16.545 16.545 16.545 16.545 16.545 16.545 15.54 15.54 15.54 15.54 15.545 15.54 15.545 15.545 15.545 15.545 15.545 15.545 15.545 15.545 15.545 15.545 15.545 15.545 15.545 15.545 15.545 15.545 15.545 15.545 15.545 15.545 15.545 15.545 15.545 15.545 15.545 15.545 15.545 15.545 15.545 15.545 15.545 15.545 15.545 15.545 15.545 15.545 15.545 15.545 15.545 15.545 15.545 15.545 15.545 15.545 15.545 15.545 15.545 15.545 15.545 15.545 15.545 15.545 15.545 15.545 15.545 15.545 15.545 15.545 15.545 15.545 15.545 15.545 15.545 15.545 15.545 15.545 15.545 15.545 15.545 15.545 15.545 15.545 15.545 15.545 15.545 15.545 15.545 15.545 15.545 15.545 15.545 15.545 15.545 15.545 15.545 15.545 15.545 15.545 15.545 15.545 15.545 15.545 15.545 15.545 15.545 15.545 15.545 15.545 15.545 15.545 15.545 15.545 15.545 15.545 15.545 15.545 15.545 15.545 15.545 15.545 15.545 15.545 15.545 15.545 15.545 15.545 15.545 15.545 15.545 15.545 15.545 15.545 15.545 15.545 15.545 15.545 15.545 15.545 15.545 15.545 15.545 15.545 15.545 15.545 15.545 15.545 15.545 15.545 15.545 15.545 15.545 15.545 15.545 15.545 15.545 15.545 15.545 15.545 15.545 15.545 15.545 15.545 15.545 15.545 15.545 15.545 15.545 15.545 15.545 15.545 15.545 15.545 15.545 15.545 15.545 1	WV WV WV WV WV WV WV WV WV WV WV WV WV W	MARSHALL MARSHALL MARSHALL MARSHALL MARSHALL MARSHALL MARSHALL MARSHALL MARSHALL MARSHALL MARSHALL MARSHALL MARSHALL MARSHALL MARSHALL MARSHALL MARSHALL MARSHALL MARSHALL MARSHALL MARSHALL MARSHALL MARSHALL	819 815 825 821 819 820 819 820 819 820 819 825 819 819 819 825 827 820 825 827 820 825 827 820 825 827 820 821 825 825	347 176 258 30 28 351 506 305 298 309 303 307 307 588 347 164 508 516 277 147 22 260	13569 13554 13554 13586 13577 13577 13569 13569 13569 13569 13569 13569 13569 13569 13595 13595 13595 13597 13595 13577 13586
Q081033000 Q0778626019 Q097976002 Q097976003 Q078626010 Q078626011 Q078626011 Q078626012 Q078626013 Q078626013 Q078626012 Q078626013 Q078626014 Q078626015 Q078626021 Q078626021 Q078626018 Q078626018 Q078626018 Q078626018 Q078626018 Q078626025 Q078626018 Q078626018 Q078626018 Q078626019	CATHERINE R KLUG DEBRA L RICHEY ET VIR TAMMY L MITCHELL ET VIR FRANCES O HALL ROBERT M WHITE ET UX CHARLES G STEIN ET UX PATRICIA LOUISE CROW ET VIR MARILYN ULBRICH CHALMERS ET VIR BLYE ULBRICH JENSCHKE ET VIR BRYCE E ULBRICH FL MARTY LUBRICH NOBERT LEE SMITH ET UX JUSTIN SMITH MARTY HA FRANCES ULCAK JOHN D ALBAUEH MARY L PARRIOTT ET UX SOUTHEASTERN GUIDE DOGS INC KIMBERLY D LAKE COURTINE D HALL DEBORAH D MERCER ET VIR TRUDY B SAMPSON ET VIR BRIAN EDWIN LEMASTERS ET UX	NOBLE ENERGY INC NOBLE ENERGY INC	12/12/2013 12/13/2013 12/13/2013 12/19/2013 12/19/2013 12/19/2013 12/20/2013 12/31/2013 12/31/2013 12/31/2013 12/31/2013 12/31/2013 12/31/2013 12/31/2013 01/02/2014 01/14/2014 01/14/2014 01/17/2014	32.317 35,7 3.94 7.23 0.35 32.817 16.545 16.545 16.545 16.545 16.545 16.545 16.545 16.545 16.545 16.545 16.545 16.545 6 6 15.985 6		MARSHALL MARSHALL MARSHALL MARSHALL MARSHALL MARSHALL MARSHALL MARSHALL MARSHALL MARSHALL MARSHALL MARSHALL MARSHALL MARSHALL MARSHALL MARSHALL MARSHALL MARSHALL	819 815 825 821 819 820 819 820 819 825 819 825 819 819 828 829 820 820 820 820 820 820 820 820 820 820 820 821	347 176 258 30 28 351 506 305 298 309 303 307 588 309 303 307 588 309 303 307 588 309 303 307 588 309 272 147 147 22	13569 13554 13554 13586 13577 13577 13569 13569 13569 13569 13569 13569 13569 13569 13595 13595 13595 13597 13595 13577 13586
Q081033000 Q0778625019 Q097976002 Q097976003 Q097976003 Q078625010 Q078626011 Q078626012 Q078626013 Q078626012 Q078626013 Q078626014 Q078626012 Q078626014 Q078626017 Q078626018 Q078626015 Q078626015 Q078626015 Q078626016	CATHERINE R KLUG DEBRA L RICHEY ET VIR TAMMY L MITCHELL ET VIR FRANCES O HALL ROBERT M WHITE ET UX CHARLES G STEIN ET UX MARILYN ULBRICH CHALMERS ET VIR BYTE ULBRICH JENSCHKE ET VIR BRYCE E ULBRICH JENSCHKE ET VIR BRYCE E ULBRICH FT UX H JAY ULBRICH ET UX JUSTIN SMITH MARTHA FRANCES ULCAK JOHN D ALBAUGH MARY L PARNOTT HARY LEROY PARRIGTT HARY LEROY PARRIGTT HARY LEROY PARRIGTT ET UX SOUTHEASTERN GUIDE DOGS INC KIMBERLY D LAKE COURTNEY D HALL DEBORAH D MERCER ET VIR TRUDY B SAMPSON ET VIR BRIAN EDWIN LEMASTERS ET UX	NOBLE ENERGY INC NOBLE ENERGY INC	12/12/2013 12/13/2013 12/13/2013 12/18/2013 12/19/2013 12/19/2013 12/19/2013 12/20/2013 12/31/2013 12/31/2013 12/31/2013 12/31/2013 12/31/2013 12/31/2013 03/02/2014 03/10/2014 01/30/2014	32.317 35,7 3.94 7.23 0.35 32.317 16.545 16.545 16.545 16.545 16.545 16.545 16.545 16.545 16.545 16.545 16.545 16.545 16.545 16.545 16.545 16.545 16.545 16.545 16.545 16.545 16.545 16.545 16.545 16.545 16.545 16.545 16.545 16.545 16.545 16.545 16.545 16.545 16.545 16.545 16.545 16.545 16.545 16.545 16.545 16.545 16.545 16.545 16.545 16.545 16.545 16.545 16.545 16.545 16.545 16.545 16.545 16.545 16.545 16.545 16.545 16.545 16.545 16.545 16.545 16.545 16.545 16.545 16.545 16.545 16.545 16.545 16.545 16.545 16.545 16.545 16.545 16.545 16.545 16.545 16.545 16.545 16.545 16.545 16.545 16.545 16.545 16.545 16.545 16.545 16.545 16.545 16.545 16.545 16.545 16.545 16.545 16.545 16.545 16.545 16.545 16.545 16.545 16.545 16.545 16.545 16.545 16.545 16.545 16.545 16.545 16.545 16.545 16.545 16.545 16.545 15.985 16.545 15.985 16.545 15.985 16.545 15.985 16.545 15.985 16.545 15.985 16.545 15.985 16.545 15.985 16.545 15.985 16.545 15.985 16.545 15.985 16.545 15.985 16.545 15.985 16.545 15.985 16.545 15.985 16.545 15.985 16.545 15.985 16.545 15.985 16.545 15.985 16.545 15.985 16.545 15.985 16.545 15.985 16.545 15.985 16.545 15.985 16.545 15.985 16.545 15.985 16.545 15.985 16.545 15.985 16.545 15.985 16.545 15.985 16.545 15.985 16.545 16.545 16.545 16.545 16.545 16.545 16.545 16.545 16.545 16.545 16.545 16.545 16.545 16.545 16.545 16.545 16.545 16.545 16.545 16.545 16.545 16.545 16.545 16.545 16.545 16.545 16.545 16.545 16.545 16.545 16.545 16.545 16.545 16.545 16.545 16.545 16.545 16.545 16.545 16.545 16.545 16.545 16.545 16.545 16.545 16.545 16.545 16.545 16.545 16.545 16.545 16.545 16.545 16.545 16.545 16.545 16.545 16.545 16.545 16.545 16.545 16.545 16.545 16.545 16.545 16.545 16.545 16.545 16.545 16.545 16.545 16.545 16.545 16.545 16.545 16.545 16.545 16.545 16.545 16.545	WV WV WV WV WV WV WV WV WV WV WV WV WV W	MARSHALL MARSHALL MARSHALL MARSHALL MARSHALL MARSHALL MARSHALL MARSHALL MARSHALL MARSHALL MARSHALL MARSHALL MARSHALL MARSHALL MARSHALL MARSHALL MARSHALL MARSHALL MARSHALL MARSHALL MARSHALL	819 816 825 821 819 820 819 820 819 825 819 819 819 819 819 825 827 820 825 827 820 825 827 820 825 827 820 825 820 821	347 176 258 30 28 351 506 305 298 309 303 307 588 347 164 508 516 272 147 22 260 24	13569(13569) 13554(13577) 13577) 13577 13577 13569(13569) 13569(13569) 13569(13569) 13569(13569) 13569(13569) 13569(13569) 13569(13569) 13569(13569) 13569(13569) 13569(13569) 13569(13569) 13569(13569) 13569(13569) 13569(13569) 13569(13569) 13569(13569) 13569(13569) 13569(13577) 13569(13577) 13569(13577) 13569(13577) 13569(13577) 13569(13577) 13569(13577) 13569(13577) 13569(13577) 13569(13577) 13569(13577) 13569(13577) 13569(13577) 13569(13577) 13569(13577) 13569(13569(13577) 13569(13577) 13569(13577) 13569(13577) 13569(13577) 13569(13569(13569) 13569(13569(13569) 13569(13569(13569) 13569(13569(13569) 13569(13569(13569) 13569(13569(13569) 13569(13569(13569) 13569(13569(13569) 13569(13569(13569) 13569(13569(13569) 13569(13569(13569) 13569(13569(13569(13569) 13569(13569(13569) 13569(13569(13577) 13559(13577) 13577(13577) 13577(13569(13577) 13577(13569(13577) 13577(13569(13577) 13577(13569(13577) 13569(13577) 13577(13577) 13569(13577) 13569(13577) 13569(13577) 13569(13577) 13577(13569(13577) 13577(13569(13577) 13577(13569(13577) 13577(13569(13577) 13577(13569(13577) 13577(13569(13577) 13577(13569(13577) 13577(13569(13577) 13577(13569(13577) 13577(13569(13577) 13577(13569(13577) 13577(13569(13577) 13577(13569(13577) 13577(13569(13577) 13577(13577) 13577(13577) 13577(13577) 13577(13577) 13577(13577) 13577(13577) 13577(13577) 13577(13577) 13577(13577) 13577(13577) 13577(13577) 13577(13577) 13577(13577) 13577(13577) 13577(13577) 13577(13577) 13577(13577) 13577(13577) 13577(13577) 13577(13577) 13577(13577) 13577(13577) 13577(13577) 13577(13577) 13577(13577) 13577(13577) 13577(13577) 13577(13577) 13577(13577) 13577(13577) 13577(13577) 13577(13577) 13577(13577) 13577(13577) 13577(13577) 13577(13577) 13577(13577) 13577(13577) 13577(13577) 13577(13577) 13577(13577) 13577(13577) 13577(13577) 13577(13577) 13577(13577) 13577(13577) 13577(13577) 13577(13577) 13577(1357
Q081033000 Q078626019 Q097976003 Q097976003 Q081864003 Q078626010 Q078626011 Q078626012 Q078626013 Q078626012 Q078626013 Q078626014 Q078626012 Q078626014 Q078626014 Q078626017 Q078626018 Q078626019 Q078626014 Q078626015 Q078626015 Q078626015	CATHERINE R KLUG DEBRA L RICHEY ET VIR TAMMY L MITCHELL ET VIR FRANCES O HALL ROBERT M WHITE ET UX CHARLES G STEIN ET UX PATRICIA LOUISE CROW ET VIR MARILYN ULBRICH CHALMERS ET VIR BLYE ULBRICH JENSCHKE ET VIR BRYCE E ULBRICH FL MARTY LUBRICH NOBERT LEE SMITH ET UX JUSTIN SMITH MARTY HA FRANCES ULCAK JOHN D ALBAUEH MARY L PARRIOTT ET UX SOUTHEASTERN GUIDE DOGS INC KIMBERLY D LAKE COURTINE D HALL DEBORAH D MERCER ET VIR TRUDY B SAMPSON ET VIR BRIAN EDWIN LEMASTERS ET UX	NOBLE ENERGY INC NOBLE ENERGY INC	12/12/2013 12/13/2013 12/13/2013 12/13/2013 12/19/2013 12/19/2013 12/19/2013 12/31/2013 12/31/2013 12/31/2013 12/31/2013 12/31/2013 12/31/2013 12/31/2013 12/31/2013 01/02/2014 01/14/2014 01/12/2014 01/12/2014 01/30/2014	32.317 35.7 3.94 7.23 0.35 32.317 16.545 16.545 16.545 16.545 16.545 16.545 16.545 16.545 16.545 16.545 16.545 16.545 16.545 16.545 16.545 16.545 16.545 16.545 16.545 16.545 16.545 16.545 16.545 16.545 16.545 16.545 16.545 16.545 16.545 16.545 16.545 16.545 16.545 16.545 16.545 16.545 16.545 16.545 16.545 16.545 16.545 16.545 16.545 16.545 16.545 16.545 16.545 16.545 16.545 16.545 16.545 16.545 16.545 16.545 16.545 16.545 16.545 16.545 16.545 16.545 16.545 16.545 16.545 16.545 16.545 16.545 16.545 16.545 16.545 16.545 16.545 16.545 16.545 16.545 16.545 16.545 16.545 16.545 16.545 16.545 16.545 16.545 16.545 16.545 16.545 16.545 16.545 16.545 16.545 16.545 16.545 16.545 16.545 16.545 16.545 16.545 16.545 16.545 16.545 16.545 16.545 16.545 16.545 16.545 16.545 16.545 16.545 16.545 16.545 16.545 16.545 16.545 16.545 16.545 16.545 16.545 16.545 15.54 15.54 15.54 15.54 15.545 15.54 15.545 15.545 15.545 15.545 15.545 15.545 15.545 15.545 15.545 15.545 15.545 15.545 15.545 15.545 15.545 15.545 15.545 15.545 15.545 15.545 15.545 15.545 15.545 15.545 15.545 15.545 15.545 15.545 15.545 15.545 15.545 15.545 15.545 15.545 15.545 15.545 15.545 15.545 15.545 15.545 15.545 15.545 15.545 15.545 15.545 15.545 15.545 15.545 15.545 15.545 15.545 15.545 15.545 15.545 15.545 15.545 15.545 15.545 15.545 15.545 15.545 15.545 15.545 15.545 15.545 15.545 15.545 15.545 15.545 15.545 15.545 15.545 15.545 15.545 15.545 15.545 15.545 15.545 15.545 15.545 15.545 15.545 15.545 15.545 15.545 15.545 15.545 15.545 15.545 15.545 15.545 15.545 15.545 15.545 15.545 15.545 15.545 15.545 15.545 15.545 15.545 15.545 15.545 15.545 15.545 15.545 15.545 15.545 15.545 15.545 15.545 15.545 15.545 15.545 15.545 15.545 15.545 15.545 15.545 15.545 15.545 15.545 15.545 15.545 15.545 15.545 15.545 15.545 15.545 15.545 15.545 15.545 15.545 15.545 15.545 15.545 15.545 15.545 15.545 15.545 15.545 15.545 15.545 15.545 15.545 15.545 15.545 15.545 15.545 15.545 15.545 15.545 15.545 15.545 15.545 15.545 15.545 15.545 15.545 15.545 15.545 15.545 15.545 15.545 15.545 1	WV WV WV WV WV WV WV WV WV WV WV WV WV W	MARSHALL MARSHALL MARSHALL MARSHALL MARSHALL MARSHALL MARSHALL MARSHALL MARSHALL MARSHALL MARSHALL MARSHALL MARSHALL MARSHALL MARSHALL MARSHALL MARSHALL MARSHALL MARSHALL MARSHALL MARSHALL MARSHALL MARSHALL	819 815 825 821 819 820 819 820 819 820 819 825 819 819 819 825 827 820 825 827 820 825 827 820 825 827 820 821 825 825	347 176 258 30 28 351 506 305 298 309 303 307 307 588 347 164 508 516 277 147 22 260	13569 13554 13554 13557 13577 13569 13569 13569 13569 13569 13569 13569 13569 13569 13569 13569 13559 13577 13569 13577 13569 13569 13569 13569 13569 13569 13569 13569 13569 13569 13569 13569 13569 13569 13569 13569 13569 13569 13569 13569 13569 13569 13569 13569 13569 13569 13569 13569 13569 13569 13569 13569 13569 13569 13569 13569 13569 13569 13569 13569 13569 13569 13569 13569 13569 13569 13569 13569 13569 13569 13569 13569 13569 13569 13569 13569 13569 13569 13569 13569 13569 13569 13569 13569 13569 13569 13569 13569 13569 13569 13569 13569 13569 13569 13569 13569 13569 13569 13569 13569 13569 13569 13569 13569 13569 13569 13569 13569 13569 13569 13569 13569 13577 13559 13577 13577 13569 13577 13577 13569 13577 13569 13577 13569 13577 13569 13577 13569 13577 13569 13577 13569 13577 13569 13577 13569 13577 13569 13577 13569 13577 13569 13577 13569 13577 13569 13577 13569 13577 13569 13577 13569 13577 13569 13577 13569 13577 13577 13569 13577 13577 13577 13577 13577 13577 13577 13577 13577 13577 13577 13577 13577 13577 13577 13577 13577 13577 13577 13577 13577 13577 13577 13577 13577 13577 13577 13577 13577 13577 13577 13577 13577 13577 13577 13577 13577 13577 13577 13577 13577 13577 13577 13577 13577 13577 13577 13577 13577 13577 13577 13577 13577 13577 13577 13577 13577 13577 13577 13577 13577 13577 13577 13577 13577 13577 13577 13577 13577 13577 13577 13577 13577 13577 13577 13577 13577 13577 13577 13577 13577 13577 13577 13577 13577 13577 13577 13577 13577 13577 13577 13577 13577 13577 13577 13577 13577 13577 13577 13577 13577 13577 13577 13577 13577 13577 13577 13577 13577 13577 13577 13577 13577 13577 13577 13577 13577 13577 13577 13577 13577 13577 13577 13577 135777 135777 135777 135777 135777 135777 135777 135777 1

.

Exhibit "A-2" HG Energy II Appalachia, LLC (Leases and Fee)

MMK 0988 MAE 0345

	HARRY LEROY PARRIOTT								
Q081864010	ETUX	NOBLE ENERGY INC	02/04/2014	32.317	wv	MARSHALL	827		1359
Q081864004	TRUDY B SAMPSON ET VIR	NOBLE ENERGY INC	02/04/2014	32.317	wv	MARSHAUL	825	345	1358
Q081864006	DEBORAH D MERCER ET VIR	NOBLE ENERGY INC	02/04/2014	32.317	wv	MARSHALL	825	423	1358
	BRIAN EDWIN LEMASTERS								
Q081864005	ET UX TIMOTHY SCOTT	NOBLE ENERGY INC	02/04/2014	32.317	w	MARSHALL	825	421	1358
0081864011	LEMASTERS ET VIR	NOBLE ENERGY INC	02/04/2014	32.317	wv	MARSHALL	827	158	1359
Q082345001	REGINA D GRAY	NOBLE ENERGY INC	02/12/2014	0.715 32.317	WV WV	MARSHALL	827 829	154 143	1359 1361
Q081854012 Q078626028	PATRICIA PARRIOTT PATRICIA PARRIOTT	NOBLE ENERGY INC NOBLE ENERGY INC	02/14/2014 02/14/2014	6	wv	MARSHALL	828	270	1360
Q078625027	BETTY JANE PARRIOTT	NOBLE ENERGY INC	02/18/2014	5.44	wv	MARSHALL	828	265	1360
Q082463000	DANNY LEE DARRAH ET UX	NOBLE ENERGY INC	02/20/2014	0.738	wv	MARSHALL	827	160	1359
	RAYMOND W WOODS ET								
Q081864013	UX	NOBLE ENERGY INC	02/27/2014	32.317	wv	MARSHALL	829	145	1361
0081864014	RICHARD W WOODS ET UX	NOBLE ENERGY INC	02/27/2014	32.317	wv	MARSHALL	829	125	1361
0078626024	SHRINERS HOSPITALS FOR CHILDREN	NOBLE ENERGY INC	03/04/2014	15.985	wv	MARSHALL	829	141	1361
Q081854007	CAROLE S MYERS ET VIR	NOBLE ENERGY INC	03/04/2014	32.317	wv	MARSHALL	827	93	1359
Q081864008	WILLIAM H WILSON ET UX	NOBLE ENERGY INC	03/05/2014	32.317	wv	MARSHALL	827	91	1359
Q081864015	PENNIES HOWE ET VIR	NOBLE ENERGY INC	03/05/2014	32.317	wv	MARSHALL	829	121	1361
Q081864016	KUGH M WENDELL	NOBLE ENERGY INC	03/05/2014	32.317	WV	MARSHALL	829	119	1361
Q081864030	BETTY JANE PARRIOTT	NOBLE ENERGY INC	03/06/2014	32.317	wv	MARSHALL	829	634	1361
Q078626029	DOGS INC	NOBLE ENERGY INC	03/06/2014	1.5	wv	MARSHALL	828	305	1360
Q081864017	PATRICIA M VARGO	NOBLE ENERGY INC	03/07/2014	32.317	wv	MARSHALL	829	123	1361
Q081864018	WILLIAM D WENDELL ET	NOBLE ENERGY INC	03/07/2014	32.317	wv	MARSHALL	829	115	1361
Q081864021	MAVIS D KIME ET VIR	NOBLE ENERGY INC	03/07/2014	32.317	wv	MARSHALL	828	299	1360
Q078626030 Q081864026	FRANCES O HALL MARTHA L HUMMEL	NOBLE ENERGY INC	03/13/2014 03/14/2014	1.5 32.317	wv wv	MARSHALL MARSHALL	839 829	<u>133</u> 151	1366
Q081864028	ANNA L WILSON	NOBLE ENERGY INC	03/14/2014	32.317	wv	MARSHALL	828	301	1360
0091064030	WALTER C WILSON III ET	NOBLE ENERGY INC	03/14/2014	32.317	wv	MARSHALL	829	111	1361
Q081864020 Q081864046	UX ESTHER 1 ALLEN ET VIR	NOBLE ENERGY INC	03/14/2014 03/14/2014	32.31/ 32.317	WV	MARSHALL	829	469	1365
Q081864034	JOHN A WILSON	NOBLE ENERGY INC	03/14/2014	32.317	wv	MARSHALL	832	283	1362
Q081864019 Q081864023	KATHRYN B NOLTE WONEDA D ROTH	NOBLE ENERGY INC NOBLE ENERGY INC	03/18/2014 03/19/2014	<u>32.317</u> 32.317	<u>wv</u> wv	MARSHALL MARSHALL	829 829	113 107	<u>. 1361</u> 1361
00100020	MARY EILEEN PALMER ET		0.72.72.014	0					
Q081864040	VIR	NOBLE ENERGY INC	03/19/2014	32,317		MARSHALL	832	289	1362
Q081864045	PATRICIA F DANIELS ET VIR	NOBLE ENERGY INC	03/22/2014	32,317	wv	MARSHALL	836	40	1364
Q081864036	ELIZABETH J WEEKLEY	NOBLE ENERGY INC	03/22/2014	32.317	wv	MARSHALL	832	293	1367
Q078626026	BLASE JOSEPH ULCAK JR	NOBLE ENERGY INC	03/25/2014	16.545	wv	MARSHALL	829	127	1361
Q081864024	KIMBERLY F TRAVIS ET VIR	NOBLE ENERGY INC	03/25/2014	32,317	wv	MARSHALL	829	101	1361
Q081864027	H ROBERT PHILLIPS ET UX	NOBLE ENERGY INC	03/25/2014	32.317	wv	MARSHALL	831	62	1361
Q081864025 Q081864041	DAVID W HALL BARBARA L CARNA	NOBLE ENERGY INC NOBLE ENERGY INC	03/26/2014 03/27/2014	32.317 32.317	WV WV	MARSHALL	829	99 454	1361 1363
0001004041	JODI ANN WILSON	NODE ENGIGI INC	03/2//2024	<i>42.31/</i>		- HPRWINCE			
Q081864028	MADDOX ET VIR	NOBLE ENERGY INC	03/31/2014	32.317 32.317	wv wv	MARSHALL	828 833	260 576	1360
Q081864043 Q081864044	MARIORIE J BEAVON JERRY R BEAVON	NOBLE ENERGY INC NOBLE ENERGY INC	04/11/2014 04/11/2014	32.317	WV	MARSHALL	835		1000
Q078526031								606	1364
	JAMES B MIDCAP ET UX	NOBLE ENERGY INC	04/11/2014	0.5	wv	MARSHALL	829	606 165	
0091964031	WENDY JO WARSINSKY ET					_		165	1361
Q081864031		NOBLE ENERGY INC	04/18/2014	32.317	wv	MARSHALL	832	165 236	1361 1367
Q081864031 Q081864032	WENDY JO WARSINSKY ET					_		165	1361 1367
	WENDY JO WARSINSKY ET VIR	NOBLE ENERGY INC	04/18/2014	32.317	wv	MARSHALL	832	165 236	1361 1362 1362
Q081864032 Q081864029	WENDY JO WARSINSKY ET VIR KIP LAYNE WILSON ET UX MARVIN C WILSON ET UX BERTHA LYNN KLUG ET	NOBLE ENERGY INC	04/18/2014 04/18/2014 04/18/2014	32.317 32.317 32.317	wv wv wv	MARSHALL MARSHALL MARSHALL	832 832 832 829	165 236 234 632	1361 1361 1361 1361
Q081864032 Q081864029 Q081864037	WENDY JO WARSINSKY ET VIR KIP LAYNE WILSON ET UX MARVIN C WILSON ET UX BERTHA LYNN KLUG ET VIR	NOBLE ENERGY INC NOBLE ENERGY INC NOBLE ENERGY INC NOBLE ENERGY INC	04/18/2014 04/18/2014 04/18/2014 04/18/2014	32.317 32.317 32.317 32.317 32.317	wv wv wv	MARSHALL MARSHALL MARSHALL MARSHALL	832 832	165 236 234	1365 1365 1365 1365
Q081864032 Q081864029 Q081864037 Q082345002	WENDY JO WARSINSKY ET VIR KIP LAYNE WILSON ET UX MARVIN C WILSON ET UX BERTHA LYNN KLUG ET VIR JOSEPH M GRAY ET AL	NOBLE ENERGY INC NOBLE ENERGY INC NOBLE ENERGY INC NOBLE ENERGY INC NOBLE ENERGY INC	04/18/2014 04/18/2014 04/18/2014 04/18/2014 04/18/2014	32.317 32.317 32.317 32.317 32.317 0.715	wv wv wv	MARSHALL MARSHALL MARSHALL MARSHALL MARSHALL	832 832 829 832 832 829	165 236 234 632 285 16	1361 1362 1365 1365 1365 1365
Q081864032 Q081864029 Q081864037 Q082345002 Q083451000	WENDY JO WARSINSKY ET VIR KIP LAVNE WILSON ET UX BERTHA LYNN KLUG ET VIR JOSEPH M GRAY ET AL HAROLD 5 YOUNG ET UX	NOBLE ENERGY INC NOBLE ENERGY INC NOBLE ENERGY INC NOBLE ENERGY INC NOBLE ENERGY INC NOBLE ENERGY INC	04/18/2014 04/18/2014 04/18/2014 04/18/2014 04/22/2014 04/22/2014	32.317 32.317 32.317 32.317 32.317 0.715 0.32	wv wv wv wv wv	MARSHALL MARSHALL MARSHALL MARSHALL MARSHALL MARSHALL	832 832 829 832 832 829 828	165 236 234 632 285 16 252	136 136 136 136 136 136 136
Q081864032 Q081864029 Q081864037 Q082345002	WENDY JO WARSINSKY ET VIR KIP LAYNE WILSON ET UX MARVIN C WILSON ET UX BERTHA LYNN KLUG ET VIR JOSEPH M GRAY ET AL	NOBLE ENERGY INC NOBLE ENERGY INC NOBLE ENERGY INC NOBLE ENERGY INC NOBLE ENERGY INC	04/18/2014 04/18/2014 04/18/2014 04/18/2014 04/18/2014	32.317 32.317 32.317 32.317 32.317 0.715	wv wv wv	MARSHALL MARSHALL MARSHALL MARSHALL MARSHALL	832 832 829 832 829 829 828 829 828	165 236 234 632 285 16 252 45	1365 1365 1365 1365 1365 1365 1365
Q081864032 Q081864029 Q081864037 Q082345002 Q082345000 Q078626033 Q078626032	WENDY JO WARSINSKY ET VIR KIP LAYNE WILSON ET UX MARVIN C WILSON ET UX BERTHA LYNN KLUG ET VIR JOSEPH M GRAY ET AL HAROLD S YOUNG ET UX LUCILLE E WINGROVE KENNETH MORRIS ET UX	NOBLE ENERGY INC NOBLE ENERGY INC	04/18/2014 04/18/2014 04/18/2014 04/18/2014 04/22/2014 04/22/2014 04/22/2014 04/22/2014	32.317 32.317 32.317 32.317 0.715 0.32 1.5 1.5	wv wv wv wv wv wv wv	MARSHALL MARSHALL MARSHALL MARSHALL MARSHALL MARSHALL MARSHALL	832 832 829 832 829 829 828 829 829 829	165 236 234 632 285 16 252 45 43	1365 1365 1365 1365 1365 1365 1365 1365
Q081864032 Q081864029 Q081864029 Q081864037 Q082345002 Q082345002 Q083451000 Q078626033 Q078626032 Q078626034	WENDY JO WARSINSKY ET VIR KIP LAYNE WILSON ET UX MARVIN C WILSON ET UX BERTHA LYNN KLUG ET JOSEPH M GRAY ET AL JOSEPH M GRAY ET AL HAROLD S YOUNG ET UX LUCILLE E WINGROVE KENNETH MORRIS ET UX JANICE C ROOK ET VIR	NOBLE ENERGY INC NOBLE ENERGY INC	04/18/2014 04/18/2014 04/18/2014 04/18/2014 04/22/2014 04/22/2014 04/22/2014 04/22/2014 04/22/2014	32.317 32.317 32.317 32.317 0.715 0.32 1.5 1.5 1.5	wv wv wv wv wv wv wv wv wv	MARSHALL MARSHALL MARSHALL MARSHALL MARSHALL MARSHALL MARSHALL MARSHALL	832 832 829 832 829 829 828 829 829 829 831	165 236 234 632 285 16 252 45 43 60	1365 1365 1365 1365 1365 1365 1365 1365
Q081864032 Q081864032 Q081864037 Q082345002 Q082345002 Q078626033 Q078626033 Q078626034 Q078626035	WENDY JO WARSINSKY ET VIR KIP LAYNE WILSON ET UX MARVIN C WILSON ET UX BERTHA IYNN KLUG ET VIR JOSEPH M GRAY ET AL HAROLD S YOUNG ET UX LUCILLE E WINGROVE KENNETH MORRIS ET UX JANICE R CROOK ET VIR NANCY L SNYDER JUNE MORAIS	NOBLE ENERGY INC NOBLE ENERGY INC	04/18/2014 04/18/2014 04/18/2014 04/18/2014 04/22/2014 04/22/2014 04/22/2014 04/22/2014 04/22/2014 04/22/2014	32.317 32.317 32.317 32.317 0.713 0.32 1.5 1.5 1.5 1.5 1.5 2	wv wv wv wv wv wv wv wv wv wv wv wv	MARSHALL MARSHALL MARSHALL MARSHALL MARSHALL MARSHALL MARSHALL MARSHALL	832 832 829 832 829 832 829 828 829 829 829 831 829	165 236 234 632 285 16 252 45 43 60 56 56 25	1365 1365 1365 1365 1365 1365 1365 1365
Q081864032 Q081864032 Q081864037 Q082345002 Q082345002 Q078626033 Q078626032 Q078626034 Q078626035 Q077356002	WENDY JO WARSINSKY ET VIR KIP LAYNE WILSON ET UX MARVIN C WILSON ET UX BERTHA LYNN KLUG ET JOSEPH M GRAY ET AL JOSEPH M GRAY ET AL HAROLD S YOUNG ET UX LUCILE E WINGROVE KENNETH MORRIS ET UX JANICE C ROOK ET VIR NANCY L SWYDER JUNE MORRIS FENN A VICKENPAUGH	NOBLE ENERGY INC NOBLE ENERGY INC	04/18/2014 04/18/2014 04/18/2014 04/18/2014 04/22/2014 04/22/2014 04/22/2014 04/22/2014 04/22/2014 04/22/2014 04/22/2014	32.317 32.317 32.317 32.317 0.715 0.32 1.5 1.5 1.5 1.5 1.5 2 100.7	wv wv wv wv wv wv wv wv wv wv wv wv wv w	MARSHALL MARSHALL MARSHALL MARSHALL MARSHALL MARSHALL MARSHALL MARSHALL MARSHALL MARSHALL	832 832 829 832 829 828 829 828 829 831 831 829 831	165 236 234 632 285 16 252 45 43 60 56 26 167	1365 1365 1365 1365 1365 1365 1365 1365
Q081864032 Q081864032 Q081864037 Q082345002 Q082345002 Q078626033 Q078626033 Q078626034 Q078626035	WENDY JO WARSINSKY ET VIR KIP LAYNE WILSON ET UX MARVIN C WILSON ET UX BERTHA IYNN KLUG ET VIR JOSEPH M GRAY ET AL HAROLD S YOUNG ET UX LUCILLE E WINGROVE KENNETH MORRIS ET UX JANICE R CROOK ET VIR NANCY L SNYDER JUNE MORAIS	NOBLE ENERGY INC NOBLE ENERGY INC	04/18/2014 04/18/2014 04/18/2014 04/18/2014 04/22/2014 04/22/2014 04/22/2014 04/22/2014 04/22/2014 04/22/2014	32.317 32.317 32.317 32.317 0.713 0.32 1.5 1.5 1.5 1.5 1.5 2	wv wv wv wv wv wv wv wv wv wv wv wv	MARSHALL MARSHALL MARSHALL MARSHALL MARSHALL MARSHALL MARSHALL MARSHALL	832 832 829 832 829 832 829 828 829 829 829 831 829	165 236 234 632 285 16 252 45 43 60 56 56 25	1365 1365 1365 1365 1365 1365 1365 1365
Q081864032 Q081864032 Q081864037 Q082345002 Q082345002 Q078626033 Q078626032 Q078626034 Q078626035 Q077358002 Q083768029 Q083768001	WENDY JO WARSINSKY ET VIR KIP LAYNE WILSON ET UX MARVIN C WILSON ET UX BERTHA LYNN KLUG ET JOSEPH M GRAY ET AL HAROLD S YOUNG ET UX LUCILE E WINGROVE KENNETH MORRIS ET UX JANICE C ROOK ET VIR NANCY L SNYDER JUNE MORRIS FERN A PICKENPAUGH MARY E VOLTZ ET VIR SANDRA WINSLOW	NOBLE ENERGY INC NOBLE ENERGY INC	04/18/2014 04/18/2014 04/18/2014 04/18/2014 04/28/2014 04/22/2014 04/22/2014 04/22/2014 04/22/2014 04/22/2014 04/22/2014 04/22/2014 04/25/2014	32.317 32.317 32.317 0.715 0.32 1.5 1.5 1.5 1.5 1.5 2 100.7 300.7 100.7	WV WV WV WV WV WV WV WV WV WV WV	MARSHALL MARSHALL MARSHALL MARSHALL MARSHALL MARSHALL MARSHALL MARSHALL MARSHALL MARSHALL MARSHALL MARSHALL	832 832 832 832 829 829 829 829 831 831 831 831 831 841 831	165 236 234 632 285 16 252 45 45 43 60 56 26 26 26 167 82 54	1363 1363 1365 1365 1365 1365 1365 1365
Q081864032 Q081864032 Q081864029 Q081864037 Q082345002 Q082345002 Q078526033 Q078526033 Q078526033 Q077358002 Q083768004 Q083768029	WENDY JO WARSINSKY ET VIR KIP LAYNE WILSON ET UX MARVIN C WILSON ET UX BERTHA IYNN KLUG ET VIR JOSEPH M GRAY ET AL HAROLD S YOUNG ET UX LUCILLE E WINGROVE KENNETH MORRIS ET UX JANICE R CROOK ET VIR NANCY L SNYDER JUNE MORRIS FERN A PICKENPAUGH MARY E VOLTZ ET VIR SANDRA WINSLOW	NOBLE ENERGY INC NOBLE ENERGY INC	04/18/2014 04/18/2014 04/18/2014 04/18/2014 04/22/2014 04/22/2014 04/22/2014 04/22/2014 04/22/2014 04/22/2014 04/22/2014 04/22/2014	32.317 32.317 32.317 32.317 0.715 0.715 1.5 1.5 1.5 1.5 1.5 2 100.7 300.7	wv wv wv wv wv wv wv wv wv wv wv wv wv w	MARSHALL MARSHALL MARSHALL MARSHALL MARSHALL MARSHALL MARSHALL MARSHALL MARSHALL MARSHALL MARSHALL	832 832 829 829 829 829 829 829 829 831 831 831 831 831 831 831 841	165 236 234 632 285 16 252 45 43 60 56 26 26 167 82	1363 1363 1365 1365 1365 1365 1365 1365
Q081864032 Q081864032 Q081864037 Q082345002 Q082345002 Q078626033 Q078626032 Q078626034 Q078626035 Q077358002 Q083768029 Q083768001	WENDY JO WARSINSKY ET VIR KIP LAYNE WILSON ET UX MARVIN C WILSON ET UX BERTHA LYNN KLUG ET VIR JOSEPH M GRAY ET AL HAROLD S YOUNG ET UX LUCILE E WINGROVE KENNETH MORRIS ET UX JANICE CROOK ET VIR NANCY L SNYDER JUNE MORRIS FERN A PICKENPAUGH MARY E VOLTZ ET VIR SANDRA WINSLOW BETTY JUNE CAMPBELL ET VIR	NOBLE ENERGY INC NOBLE ENERGY INC	04/18/2014 04/18/2014 04/18/2014 04/18/2014 04/28/2014 04/22/2014 04/22/2014 04/22/2014 04/22/2014 04/22/2014 04/22/2014 04/22/2014 04/25/2014	32.317 32.317 32.317 0.715 0.32 1.5 1.5 1.5 1.5 1.5 2 100.7 300.7 100.7	WV WV WV WV WV WV WV WV WV WV WV	MARSHALL MARSHALL MARSHALL MARSHALL MARSHALL MARSHALL MARSHALL MARSHALL MARSHALL MARSHALL MARSHALL MARSHALL	832 832 832 832 829 829 829 829 831 831 831 831 831 841 831	165 236 234 632 285 16 252 45 45 43 60 56 26 26 26 167 82 54	1361 1363 1363 1365 1365 1365 1365 1365
Q081864032 Q081864032 Q081864029 Q081864037 Q082345002 Q08376802 Q078626033 Q078626033 Q078626033 Q078626033 Q07862603 Q083768019 Q083768016 Q083768016	WENDY JO WARSINSKY ET VIR KIP LAYNE WILSON ET UX MARVIN C WILSON ET UX BERTHA IYNN KLUG ET VR JOSEPH M GRAY ET AL HAROLD S YOUNG ET UX LUCILLE E WINGROVE KENNETH MORRIS ET UX JANICE A CROOK ET VIR MARY E VOLTZ ET VIR SANDRA WINSLOW BETTY JUNE CAMPBELL ET VIR JUDY ANN MCCHESKEY ET VIR AEP GENERATION	NOBLE ENERGY INC NOBLE ENERGY INC	04/18/2014 04/18/2014 04/18/2014 04/18/2014 04/22/2014 04/22/2014 04/22/2014 04/22/2014 04/22/2014 04/22/2014 04/25/2014 04/25/2014 04/25/2014	32.317 32.317 32.317 0.713 0.713 1.5 1.5 1.5 1.5 2 100.7 100.7 100.7 100.7	WV WV WV WV WV WV WV WV WV WV WV WV	MARSHALL MARSHALL MARSHALL MARSHALL MARSHALL MARSHALL MARSHALL MARSHALL MARSHALL MARSHALL MARSHALL MARSHALL MARSHALL MARSHALL	832 832 829 832 829 829 829 831 831 831 841 831 841 831 841 831 841	165 236 234 632 285 16 252 45 43 60 56 26 167 82 43 60 56 26 56 26 56 26 56 26 56 26 56 26 56 26 56 56 56 56 56 56 56 57 57 56 56 57 57 57 57 57 57 57 57 57 57 57 57 57	1361 1362 1362 1363 1365 1365 1365 1365 1365 1365 1365
Q081864032 Q081864032 Q081864029 Q081864037 Q082345002 Q08345000 Q078626033 Q078626033 Q078626033 Q077856002 Q083768004 Q083768016 Q083768025 Q083768025 Q083768025	WENDY JO WARSINSKY ET VIR KIP LAYNE WILSON ET UX BERTHA LYNN KIUG ET UX JOSEPH M GRAY ET AL JOSEPH M GRAY ET AL HAROLD S YOUNG ET UX LUCILE E WINGROVE LUCILE E WINGROVE JUNE CAROK ET VIR NANCY L SNYDER JUNE MORRIS ET UX SANDRA WINSLOW BETTY JUNE CAMPBELL ET VIR JUDY ANN MCCHESKEY ET VIR AEG GENERATION RESOURCES INC ET AL NORMAN L DERROW ET AL	NOBLE ENERGY INC NOBLE ENERGY INC	04/18/2014 04/18/2014 04/18/2014 04/28/2014 04/22/2014 04/22/2014 04/22/2014 04/22/2014 04/22/2014 04/22/2014 04/22/2014 04/25/2014 04/25/2014 04/25/2014	32.317 32.317 32.317 0.715 1.5 1.5 1.5 1.5 1.5 1.5 1.5 1.5 1.5 1	wv wv wv wv wv wv wv wv wv wv wv wv wv w	MARSHALL MARSHALL MARSHALL MARSHALL MARSHALL MARSHALL MARSHALL MARSHALL MARSHALL MARSHALL MARSHALL MARSHALL MARSHALL MARSHALL	832 832 829 829 829 829 829 831 831 831 831 831 831 831 831 834 834 834 834 834	165 236 234 632 285 16 252 45 43 60 56 26 167 82 54 632 291 157	1361 1362 1362 1363 1363 1363 1363 1363
Q081864032 Q081864032 Q081864029 Q081864029 Q082345002 Q082345002 Q078626033 Q078626033 Q078626033 Q078626034 Q07856002 Q083768001 Q083768016 Q083768025 Q083768025 Q083768025 Q083768015	WENDY JO WARSINSKY ET VIR KIP LAYNE WILSON ET UX MARVIN C WILSON ET UX BERTHA IYNN KLUG ET VIR JOSEPH M GRAY ET AL HAROLD S YOUNG ET UX LUCILLE E WINGROVE KENNETH MORRIS ET UX JANICE A CROOK ET VIR NANCY L SNYDER JUNE MORRIS FERN A PICKEINFAUGH MARY E VOLTZ ET VIR SANDRA WINSLOW BETTY JUNE CAMPBELL ET VIR JUDY ANN MCCHESKEY ET VIR JUDY ANN MCCHESKEY ET VIR AEG GENERATION RESOURCES INC ET AL NORMAN L DERROW ET UX	NOBLE ENERGY INC NOBLE ENERGY INC	04/18/2014 04/18/2014 04/18/2014 04/18/2014 04/22/2014 04/22/2014 04/22/2014 04/22/2014 04/22/2014 04/22/2014 04/22/2014 04/25/2014 04/25/2014 04/25/2014 04/25/2014 04/25/2014	32.317 32.317 32.317 0.713 0.713 1.5 1.5 1.5 1.5 2 100.7 100.7 100.7 100.7 100.7 100.7 100.7 100.7	wv	MARSHALL MARSHALL MARSHALL MARSHALL MARSHALL MARSHALL MARSHALL MARSHALL MARSHALL MARSHALL MARSHALL MARSHALL MARSHALL MARSHALL MARSHALL	832 832 832 829 832 829 828 829 831 831 831 831 831 831 831 834 834 834 834 832 832	165 236 234 632 285 16 252 45 43 45 45 43 60 56 56 26 167 82 54 632 291 157 580	1363 1365 1365 1365 1365 1365 1365 1365
Q081864032 Q081864032 Q081864029 Q081864037 Q082345002 Q08345000 Q078626033 Q078626033 Q078626033 Q077856002 Q083768004 Q083768016 Q083768025 Q083768025 Q083768025	WENDY JO WARSINSKY ET VIR KIP LAYNE WILSON ET UX BERTHA LYNN KIUG ET UX JOSEPH M GRAY ET AL JOSEPH M GRAY ET AL HAROLD S YOUNG ET UX LUCILE E WINGROVE LUCILE E WINGROVE JUNE CAROK ET VIR NANCY L SNYDER JUNE MORRIS ET UX SANDRA WINSLOW BETTY JUNE CAMPBELL ET VIR JUDY ANN MCCHESKEY ET VIR AEG GENERATION RESOURCES INC ET AL NORMAN L DERROW ET AL	NOBLE ENERGY INC NOBLE ENERGY INC	04/18/2014 04/18/2014 04/18/2014 04/28/2014 04/22/2014 04/22/2014 04/22/2014 04/22/2014 04/22/2014 04/22/2014 04/22/2014 04/25/2014 04/25/2014 04/25/2014	32.317 32.317 32.317 0.715 1.5 1.5 1.5 1.5 1.5 1.5 1.5 1.5 1.5 1	wv wv wv wv wv wv wv wv wv wv wv wv wv w	MARSHALL MARSHALL MARSHALL MARSHALL MARSHALL MARSHALL MARSHALL MARSHALL MARSHALL MARSHALL MARSHALL MARSHALL MARSHALL MARSHALL	832 832 829 829 829 829 829 831 831 831 831 831 831 831 831 834 834 834 834 834	165 236 234 632 285 16 252 45 43 60 56 26 167 82 54 632 291 157	1360 1360 1360 1360 1360 1360 1360 1360
Q081864032 Q081864032 Q081864029 Q081864029 Q082345002 Q082345002 Q078626033 Q078626033 Q078626034 Q078626034 Q07865029 Q083768019 Q083768019 Q083768016 Q083768015 Q083768015 Q083768017	WENDY JO WARSINSKY ET VIR KIP LAYNE WILSON ET UX MARVIN C WILSON ET UX BERTHA IYNN KLUG ET VIR JOSEPH M GRAY ET AL HAROLD S YOUNG ET UX LUCILLE E WINGROVE KENNETH MORRIS ET UX JANICE A CROOK ET VIR NANCY L SNYDER JUNE MORRIS FERN A PICKENPAUGH MARY E VOLTZ ET VIR SANDRA WINSLOW BETTY JUNE CAMPBELL ET VIR JUDY ANN MCCHESKEY ET VIR JUDY ANN MCCHESKEY ET LAMOYNE S BAKER MARTHA J JAMISON ET LAMOYNE S BAKER MARTHA J JAMISON ET	NOBLE ENERGY INC NOBLE ENERGY INC	04/18/2014 04/18/2014 04/18/2014 04/18/2014 04/18/2014 04/22/2014 04/22/2014 04/22/2014 04/22/2014 04/22/2014 04/22/2014 04/25/2014 04/25/2014 04/25/2014 04/25/2014 04/25/2014 04/25/2014 04/25/2014	32.317 32.317 32.317 0.715 0.715 1.5 1.5 1.5 1.5 2 100.7 100.7 100.7 100.7 100.7 100.7 100.7 1078.9103 100.7 32.317 100.7	wv wv wv wv wv wv wv wv wv wv wv wv wv w	MARSHALL MARSHALL MARSHALL MARSHALL MARSHALL MARSHALL MARSHALL MARSHALL MARSHALL MARSHALL MARSHALL MARSHALL MARSHALL MARSHALL MARSHALL MARSHALL MARSHALL MARSHALL	832 832 832 829 832 829 828 829 831 831 831 831 831 831 831 831	165 236 234 632 285 16 252 43 60 56 56 56 54 632 291 157 580 291 634	1365 1365 1365 1365 1365 1365 1365 1365
Q081864032 Q081864032 Q081864037 Q082345002 Q08345002 Q078526033 Q078526034 Q078526034 Q078526034 Q07856004 Q083768016 Q083768016 Q083768016 Q083768015 Q083768015 Q083768015 Q083768017 Q083768017	WENDY JO WARSINSKY ET VIR KIP LAYNE WILSON ET UX MARVIN C WILSON ET UX BERTHA LYNN KLUG ET JOSEPH MGRAY ET AL JOSEPH MGRAY ET AL JOSEPH MGRAY ET AL JOSEPH MGRAY ET UX LUCILE E WINGROVE KENNETH MORRIS ET UX JANICE ACROOK ET VIR NANCY LSWYDER JUNE MORRIS FENN A PICKENPAUGH MARY E VOLTZ ET VIR SANDRA WINSLOW BETTY JUNE CAMPBELL ET VIR AEP GENERATION RESOURCES INC ET AL NORMAN L DERROW ET LIX ETTA JWEEKLEY ET VIR LAMOYNE S BAKER MARTRA JAMISON ET VIR	NOBLE ENERGY INC NOBLE ENERGY INC	04/18/2014 04/18/2014 04/18/2014 04/18/2014 04/28/2014 04/22/2014 04/22/2014 04/22/2014 04/22/2014 04/22/2014 04/25/2014 04/25/2014 04/25/2014 04/25/2014 04/25/2014 04/25/2014 04/25/2014 04/25/2014 04/25/2014 04/25/2014 04/25/2014 04/25/2014 04/25/2014 04/25/2014 04/25/2014 04/25/2014 04/25/2014 04/25/2014 04/25/2014 04/25/2014 04/25/2014 04/25/2014 04/25/2014 04/25/2014 04/25/2014 04/25/2014 04/25/2014 04/25/2014 04/25/2014 04/25/2014 04/25/2014 04/25/2014 04/25/2014 04/25/2014 04/25/2014 04/25/2014 04/25/2014 04/25/2014 04/25/2014 04/25/2014 04/25/2014 04/25/2014 04/25/2014 04/25/2014 04/25/2014 04/25/2014 04/25/2014 04/25/2014 04/25/2014 04/25/2014 04/25/2014 04/25/2014 04/25/2014 04/25/2014 04/25/2014 04/25/2014 04/25/2014 04/25/2014 04/25/2014 04/25/2014 04/25/2014 04/25/2014 04/25/2014 04/25/2014 04/25/2014 04/25/2014 04/25/2014 04/25/2014 04/25/2014 04/25/2014 04/25/2014 04/25/2014 04/25/2014 04/25/2014 04/25/2014 04/25/2014 04/25/2014 04/25/2014 04/25/2014 04/25/2014 04/25/2014 04/25/2014 04/25/2014 04/25/2014 04/25/2014 04/25/2014 04/25/2014 04/25/2014 04/25/2014 04/25/2014 04/25/2014 04/25/2014 04/25/2014 04/25/2014 04/25/2014 04/25/2014 04/25/2014 04/25/2014 04/25/2014 04/25/2014 05/05/2014 05/05/2014 05/05/2014	32.317 32.317 32.317 0.715 0.715 0.32 1.5 1.5 1.5 1.5 1.5 1.5 1.5 1.5 1.5 1.5	wv wv	MARSHALL MARSHALL MARSHALL MARSHALL MARSHALL MARSHALL MARSHALL MARSHALL MARSHALL MARSHALL MARSHALL MARSHALL MARSHALL MARSHALL MARSHALL MARSHALL MARSHALL	832 832 832 829 829 829 829 829 831 831 831 831 841 841 834 844 840 829 832 832	165 236 234 632 285 16 252 45 43 60 56 26 167 82 56 26 167 82 291 157 580 291	1365 1365 1365 1365 1365 1365 1365 1365
Q081864032 Q081864032 Q081864029 Q081864029 Q081864029 Q082345002 Q078626033 Q078626033 Q078626034 Q078626034 Q07856002 Q083768001 Q083768016 Q083768016 Q083768015 Q083768015 Q083768017 Q083768017 Q083768017 Q083768019 Q083768019 Q083768017	WENDY JO WARSINSKY ET VIR KIP LAYNE WILSON ET UX MARVIN C WILSON ET UX BERTHA IYNN KLUG ET VIR JOSEPH M GRAY ET AL HAROLD S YOUNG ET UX LUCILLE E WINGROVE KENNETH MORRIS ET UX JANICE R CROOK ET VIR NANCY L SNYDER JUNE MORRIS FERN A PICKENPAUGH MARYE VOLTZ ET VIR SANDRA WINSLOW BETTY JUNE CAMPBELL ET VIR JUDY ANN MCCHESKEY ET VIR JUDY ANN MCCHESKEY ET UR ETTAJ WEEKLEY ET VIR LAMOYNE S BAKER MARTHA J JAMISON ET UX	NOBLE ENERGY INC NOBLE ENERGY INC	04/18/2014 04/18/2014 04/18/2014 04/18/2014 04/18/2014 04/22/2014 04/22/2014 04/22/2014 04/22/2014 04/22/2014 04/22/2014 04/25/2014 04/25/2014 04/25/2014 04/25/2014 04/25/2014 04/25/2014 04/25/2014 04/25/2014 05/05/2014 05/05/2014	32.317 32.317 32.317 0.715 0.715 1.5 1.5 1.5 1.5 2 100.7 100.7 100.7 100.7 100.7 100.7 100.7 100.7 100.7 100.7 100.7 32.317 100.7	WV WV WV WV WV WV WV WV WV WV WV WV WV W	MARSHALL MARSHALL MARSHALL MARSHALL MARSHALL MARSHALL MARSHALL MARSHALL MARSHALL MARSHALL MARSHALL MARSHALL MARSHALL MARSHALL MARSHALL MARSHALL MARSHALL MARSHALL MARSHALL MARSHALL MARSHALL MARSHALL MARSHALL	832 832 832 829 832 829 829 829 831 831 831 831 831 831 831 831	165 236 234 632 285 16 252 43 60 56 56 56 54 632 291 157 380 287	1365 1365 1365 1365 1365 1365 1365 1365
Q081864032 Q081864032 Q081864037 Q082345002 Q08345002 Q078526033 Q078526033 Q078526034 Q078526034 Q07856004 Q083768016 Q083768016 Q083768016 Q083768015 Q083768015 Q083768017 Q083768017 Q083768017 Q083768019 Q083768019 Q083768019 Q083768019 Q083768019 Q083768019 Q083768019 Q083768019 Q083768019 Q083768019 Q083768019	WENDY JO WARSINSKY ET VIR KIP LAYNE WILSON ET UX MARVIN C WILSON ET UX BERTHA LYNN KLUG ET VIR JOSEPH MGRAY ET AL HAROLD S YOUNG ET UX LUCILLE E WINGROVE KENNETH MORRIS ET UX JANICE & CROOK ET VIR NANCY L SWYDER JUNE MORRIS FERN A PICKENPAUGH MARY E VOLTZ ET VIR SANDRA WINSLOW BETTY JUNE CAMPBELL ET VIR AEP GENERATION RESOURCES INC ET AL NORMAN L DERROW ET LAMOYNE S BAKER MARTHA J JAMISON ET VIR DEBORAH L LATHROP KERMIT REED HUBBS ET UX	NOBLE ENERGY INC NOBLE ENERGY INC	04/18/2014 04/18/2014 04/18/2014 04/18/2014 04/28/2014 04/22/2014 04/22/2014 04/22/2014 04/22/2014 04/22/2014 04/22/2014 04/25/2014 04/25/2014 04/25/2014 04/25/2014 04/25/2014 04/25/2014 04/25/2014 04/25/2014 04/25/2014 05/05/2014 05/05/2014 05/05/2014	32.317 32.317 32.317 0.715 0.715 1.5 1.5 1.5 1.5 1.5 1.5 1.5 1.5 1.5 1	WV WV WV WV WV WV WV WV WV WV WV WV WV W	MARSHALL MARSHALL MARSHALL MARSHALL MARSHALL MARSHALL MARSHALL MARSHALL MARSHALL MARSHALL MARSHALL MARSHALL MARSHALL MARSHALL MARSHALL MARSHALL MARSHALL MARSHALL MARSHALL MARSHALL MARSHALL MARSHALL MARSHALL	832 832 832 829 829 829 829 829 831 831 841 831 844 840 829 832 834 840 829 832 834 834 834 835 832 832 834 835 832 833 834 835 832 834 835 832 834 835 832 834 835 835 835 835 835 835 835 835	165 236 234 632 285 16 252 45 43 60 56 26 167 82 291 632 291 634 38 287 163	1365 1365 1365 1365 1365 1365 1365 1365
Q081864032 Q081864032 Q081864029 Q081864029 Q081864029 Q082345002 Q083265033 Q078626033 Q078626033 Q078626034 Q078626034 Q07856002 Q083768001 Q083768016 Q083768016 Q083768015 Q083768015 Q083768017 Q083768017 Q083768017 Q083768019 Q083768019 Q083768019	WENDY JO WARSINSKY ET VIR KIP LAYNE WILSON ET UX MARVIN C WILSON ET UX BERTHA IYNN KLUG ET VIR JOSEPH M GRAY ET AL HAROLD S YOUNG ET UX LUCILLE E WINGROVE KENNETH MORRIS ET UX JANICE R CROOK ET VIR NANCY L SNYDER JUNE MORRIS FERN A PICKENPAUGH MARYE VOLTZ ET VIR SANDRA WINSLOW BETTY JUNE CAMPBELL ET VIR JUDY ANN MCCHESKEY ET VIR JUDY ANN MCCHESKEY ET UR ETTAJ WEEKLEY ET VIR LAMOYNE S BAKER MARTHA J JAMISON ET UX	NOBLE ENERGY INC NOBLE ENERGY INC	04/18/2014 04/18/2014 04/18/2014 04/18/2014 04/18/2014 04/22/2014 04/22/2014 04/22/2014 04/22/2014 04/22/2014 04/22/2014 04/25/2014 04/25/2014 04/25/2014 04/25/2014 04/25/2014 04/25/2014 04/25/2014 04/25/2014 05/05/2014 05/05/2014	32.317 32.317 32.317 0.715 0.715 1.5 1.5 1.5 1.5 2 100.7 100.7 100.7 100.7 100.7 100.7 100.7 100.7 100.7 100.7 100.7 32.317 100.7	WV WV WV WV WV WV WV WV WV WV WV WV WV W	MARSHALL MARSHALL MARSHALL MARSHALL MARSHALL MARSHALL MARSHALL MARSHALL MARSHALL MARSHALL MARSHALL MARSHALL MARSHALL MARSHALL MARSHALL MARSHALL MARSHALL MARSHALL MARSHALL MARSHALL MARSHALL MARSHALL MARSHALL	832 832 832 829 832 829 829 829 831 831 831 831 831 831 831 831	165 236 234 632 285 16 252 43 60 56 56 56 54 632 291 157 380 287	1364 1363 1362 1362 1362 1362 1362 1362 1363 1363 1363 1364 1364 1365 1364 1365 1364 1365 1364 1365 1366 1366 1366 1366 1366 1366 1366 1367 1367 1367 1367 1367 1367 1367 1367 1367 1367 1367 1367 1367 1367 1367 1367 1367 1367 1367 1367 1367 1367 1367 1367 1367 1367 1367 1367 1367 1367 1367 1367 1367 1367 1367 1367 1367 1367 1367 1367 1367 1367 1367 1367 1367 1367 1367 1367 1367 1367 1367 1367 1367 1367 1367 1367 1367 1367 1367 1367 1367 1367 1367 1367 1367 1367 1367 1367 1367 1367 1367 1367 1367 1367 1367 1367 1367 1367 1367 1367 1367 1367 1367 1367 1367 1367 1367 1367 1367 1367 1367 1367 1367 1367 1367 1367 1367 1367 1367 1367 1367 1367 1367 1367 1367 1367 1367 1367 1367 1367 1367 1367 1367 1367 1367 1367 1367 1367 1367 1367 1367 1367 1367 1367 1367 1367 1367 1367 1367 1367 1367 1367 1367 1367 1367 1367 1367 1367 1367 1367 1367 1367 1367 1367 1367 1367 1367 1367 1367 1367 1367 1367 1367 1367 1367 1367 1367 1367 1367 1367 1367 1367 1367 1367 1367 1367 1367 1367 1367 1367 1367 1367 1367 1367 1367 1367 1367 1367 1367 1367 1367 1367 1367 1367 1367 1367 1367 1367 1367 1367 1367 1367 1367 1367 1367 1367 1367 1367 1367 1367 1367 1367 1367 1367 1367 1367 1367 1367 1367 1367 1367 1367 1367 1367 1367 1367 1367 1367 1367 1367 1367 1367 1367 1367 1367 1367 1367 1367 1367 1367 1367 1367 1367 1367 1367 1367 1367 1367 1367 1367 1367 1367 1367 1367 1367 1367 1367 1367 1367 1367 1367 1367 1367 1367 1367 1367 1367 1367 1367 1367 1367 1367 1367 1367 1367 1367 1367 1367 1367 1367 1367 1367 1367 1367 1367 1367 1367 1367 1367 1367 1367 1367 1367 1367 1367 1367 1367 1367 1367 1367 1367 1367 1367 1367 1367 1367 1367 1367 1367 1367 1367 1367 1367 1367 1367 1367 1367 1367 1367 1367 1367 1367 1367 1367 1

Exhibit "A-2" HG Energy II Appalechia, LLC (Leases and Fee)

BOOK 0 9 8 8 PAGE 0 3 4 6

DUDIT LOG DUDIT LOG PACHAGE		ELLIOTT L'THRASHER II ET		r		· ··· ·			,	r—
CRAITSON VID VID VID VID VID	Q083768030		NOBLE ENERGY INC	05/09/2014	100,7	w	MARSHALL	842	510	1368693
GROMPAGE JAMER A EDU. HOLE DERINY K. ON/SPECIAL BIOL WI MARCELL BIOL	A444753885									
GRUZZ BARCHART V. ADDL CENERY K. ADJL CENERY K. ADJL DEAL BAR ALL ADDL DEAL										
CHARLENCE FORM DELEVING CP/A/DEL DOI: VM MARDAUL DADEAL DADEAL <thdadeal< th=""> D</thdadeal<>										
General Constraint Model (Dellar Inc. Style (A) Just (A) WM Mediant Style (A) Just (A) CONTRACES COLL DESITY (C) C/S/C/D14 JUS (A) Style (A)										
Destroads PMULE ADM PAGE DENSITY Split Split </td <td>Q083768005</td> <td>JEAN GAUTHIER</td> <td>NOBLE ENERGY INC</td> <td>05/14/2014</td> <td>100.7</td> <td>wv</td> <td>MARSHALL</td> <td>832</td> <td>228</td> <td>1362581</td>	Q083768005	JEAN GAUTHIER	NOBLE ENERGY INC	05/14/2014	100.7	wv	MARSHALL	832	228	1362581
CREET.ROOT COTAGEDS PORE DESCRIPTION CP/27014 JULY MARCHANNEL RES CP/2 JULYANE CORRESSING VILLA MULLIONEGN CORRESSING CO	_Q081864064	MARY E LAMBERT ET VIR	NOBLE ENERGY INC	05/14/2014	32.317	wv	MARSHALL	851	202	1373171
WILLIAM WILLANS FT PIOL (PREPT IN: PIOL PREPT 2007) PIOL PREPT 2007										
DOBJENCI DUIL DESCRIPCI OP/LODE NO. NO. NO. MARSHALL State State DOBJENCI DUIL MARCINES NO. MARSHALL State Sta	0083768009		NOBLE ENERGY INC	05/15/2014	100.7	wv	MARSHALL	833	472	1363483
ODDISON SUBLEMENT CALLEMENT CALEMENT CALEMENT CA	Q083768012		NOBLE ENERGY INC	05/15/2014	100.7	wv	MARSHALL	833	574	1363591
OBJERSON MARCH MILL PROJE SINCOV POOLE DESIGN INC. POOLE DESIGN I										
Ownlott E HYM OLE S BARKY INC B/2/2/05/L JON WW AMASSINL Bits JM JSSADE 000370000 JUMOLE MULLIANET UX JUMOLE SINKEY INC 07/2/2014 JON 7 WW AMASSINLL B33 JM JSSADE 000370007 WORDMART FUX NORLE DINKY TIC 07/2/2/014 GON 7 WW AMASSINLL B33 SS3 JSSADE 000370007 WORDMART FUX FORE DINKY TIC FORE DINKY TIC <td></td>										
Genzmenze Home Number Trik None Langer Yurk Syl/2/2014 J30.7 YW JANSHUL B37 J35 J15554 Genzmer Y WORDWALL TVIR None Langer Yurk Syl/2/014 Code WW MARSHUL B3 Cole J15554 GENZSCOP Deval Cankery None Langer Yurk Syl/2/2014 Code WW MARSHUL B3 Cole J155501 GENZSCOP DEVAL CANKY NONE LINKERY KK Syl/2/2014 Code WW MARSHUL B3 D31 J135501 GENZSCOP MORAL CERL Syl/2/2014 Code WW MARSHUL B42 J131 J13552 GENZSCOP MORAL CERL Syl/2/2014 GODZ WW MARSHUL B42 G1 J13422 J13422<	0001004033		NOBLE ENENGT INC	05/21/2014	32.31/		MARSHALL	634		1302005
VNA JANUATI (M. ONEL EMPERTIN: Syd2014 Jos Number of the syd2014 Jos Number of the syd2014 Jos Number of the syd2014 Jos Jos <td>Q083768008</td> <td></td> <td>NOBLE ENERGY INC</td> <td>05/22/2014</td> <td>100.7</td> <td>wv</td> <td>MARSHALL</td> <td>833</td> <td>14</td> <td>1363063</td>	Q083768008		NOBLE ENERGY INC	05/22/2014	100.7	wv	MARSHALL	833	14	1363063
VNA JANUATI (M. ONEL EMPERTIN: Syd2014 Jos Number of the syd2014 Jos Number of the syd2014 Jos Number of the syd2014 Jos Jos <td>000000000</td> <td></td> <td></td> <td></td> <td></td> <td></td> <td></td> <td></td> <td></td> <td></td>	000000000									
COMPATION WORLEARING W. Chypathal 1002.7 W. AMASHALL B02. 202.29 1002.00 COMPACTION TICK Schaller W. Schaler W. Schall	4085708024		NUBLE ENERGT INC	05/22/2014	_100.7	ww	MARSHALL	63/	145	1303010
OBSESSOOL DEAM. CARRY I ORGE DESKY VILL BIAN CARRY I COULD DESKY VILL BIAN CARRY I BIAN CARRY I <td>Q083758007</td> <td></td> <td>NOBLE ENERGY INC</td> <td>05/28/2014</td> <td>100.7</td> <td>wv</td> <td>MARSHALL</td> <td>832</td> <td>232</td> <td>1362584</td>	Q083758007		NOBLE ENERGY INC	05/28/2014	100.7	wv	MARSHALL	832	232	1362584
OBSESSOOL MCCOTY.LUNCE DTW. ORALE BIRKYYNC. ORALE DIRKYYNC. ORALE DIRKYNC. ORALE DI										
GREETRICID SELLUT SELLUT, SELUT, SELUT, SELUT, SELLUT, SELLUT, SELUT, SELLUT, SELLUT, SELLUT,										
CORPERCIAL SURLEY GRUER NOLE DIRAY TIC BIN/RD214 LIDA WV MARSHALL BEA 131 1373555 CORD TREDC FLEWY 15C-MALER TYR NOAL DIRAY TICK 60/02/0214 1302.7 WV MARSHALL 440 9 1318320 CORD TREDC CONTREC CONTROL TICK 60/02/0214 0.040 WV MARSHALL 440 9 1318320 CONTREC CONTROL TICK CONTREC CONTROL TICK 60/02/0214 0.040 WV MARSHALL 848 136402 CONTREC CONTROL TICK CONTROL TICK 60/02/0214 0.047 WV MARSHALL 848 136402 CONTREC CONTROL TICK C							÷			
CORP.76025 FORM 5 SCHWER IT WILL ROLE SIRREY IN: GUIS2001 JUNC J WILLAGE ROLE SIRREY IN: GUIS2001 JUNC J WILLAGE ADDLE SIRREY IN: GUIS2002 JUNC J ADDLE SIRREY IN:										
coastractic THACL WILLAMS MODEL ENERGY WIL Desc. V/V MARSHALL 94 338213 00555000 CONING CARDART MODEL ENERGY WIL Desc. 0.44 V/V MARSHALL 843 464 127 135570 00555000 CONING CARDART COLLAR MODEL ENERGY WIL Desc. 0.44 W/V MARSHALL 853 454 1364712 005555000 CONING CARDART COLLAR MODEL ENERGY WIL Desc. 0.47 W/V MARSHALL 854 653 1364212 005555000 FUNDE VERSIONE MODEL ENERGY WIL Desc. Desc. 0.477 W/V MARSHALL 854 652 1364212 005543000 FUNDE VERSIONE MODEL ENERGY WIL OPS/2024 0.277 W/V MARSHALL 854 652 136422 005543000 MODEL ENERGY WIL OPS/2024 0.277 W/V MARSHALL 853 613 1364622 00555000 MOLE ENERGY WIL OPS/2024 0.277 W/V MARSHALL 8										
OBSISSOOD TWAALANAMS MODEL REREVINC Defizional 0.44 WV MARSHALL 834 1354 005515000 CONNECTRUGENT MODEL ENERVINC Defizional 0.40 WV MARSHALL 834 1354 005515000 CONNE GARGENT MODEL MODEL PREVINCE Defizional 0.40 WV MARSHALL 834 1364 005515000 CONNE GARGENT MODEL MODEL PREVINCE Defizional 0.57 WV MARSHALL 834 640 1364521 005515000 CONNE FRANKER ET UN MOREL PREVINCE DEfizional 0.577 WV MARSHALL 834 630 1364521 005455000 CONNER CE UN MODEL PREVINCE Of/02/014 0.577 WV MARSHALL 835 601 1364521 005455000 MOREL PREVINCE Of/02/014 0.577 WV MARSHALL 835 601 1364521 005455000 MOREL PREVINCE Of/02/014 0.277 WV MARSHALL 835 611 1364562										
OBSISTORDI CONNEC CREATE NODE LERENY INC 06/24/2014 0.4.4 VV MARSHALL 88.8 127 1357700 005570001 JONIS ADAR STOLINA NODE LERENY INC 06/25/2014 0.10 VV MARSHALL 88.8 440 136000 005512000 JONIY REMEMBERT INC 06/22/2014 0.377 VV MARSHALL 88.8 440 136902 005512000 JONIY REMEMBERT INC 06/22/2014 0.377 VV MARSHALL 88.8 630 1354222 005512000 JONIY REMEMBERT INC 00/22/2014 0.377 VV MARSHALL 858 630 1354222 005512000 SONIY FIRSHART IN NOLE BERSY INC 07/26/2014 0.377 VV MARSHALL 858 631 1364221 005512000 SONIY FIRSHART IN NOLE BERSY INC 07/26/2014 0.377 VV MARSHALL 858 512 1364021 005512000 NOLE DERSY INC 07/26/2014 0.377 VV MARSHALL 858 512 136422 <td></td>										
OB3752000 JONUS ALMAR STULLA HOULE ENBERTYINC 06/23/2004 Out NOLE NOLE <td></td>										
OBSERZIGO PAULU MARRET NODE ENERGY INC OriZ/2014 0.5.1 WV MARSHALL 88 440 1356000 D055H3000 JUMM FORSM SET TU NODE ENERGY INC 06/24/2014 0.2.77 WV MARSHALL 884 620 1354222 0055H3000 JUMM FORSM SET TU NODE ENERGY INC 06/24/2014 0.2.77 WV MARSHALL 884 630 1354222 0055H3000 SAMER INSELL LICHORN NOLE ENERGY INC 07/50/2014 0.2.77 WV MARSHALL 854 630 1354827 0055H3000 ANTIY WINOL NOLE ENERGY INC 07/50/2014 0.2.77 WV MARSHALL 854 630 1354827 005H3000 ANTIY WINOL NOLE ENERGY INC 07/50/2014 0.2.77 WV MARSHALL 853 631 1354827 005H3000 ANTIY WINOL NOLE ENERGY INC 07/50/2014 0.2.77 WV MARSHALL 853 632 1354827 005H3000 ANTIY WINOL NOLE ENERGY INC 07/20/2014										
0993458005 JOHN PREMINER ET IX NOBLE ENERGY INC 09252/024 0.372 WV MARSHALL 884 523 3354221 028348007 JAMES PREMINER ET IX NOBLE ENERGY INC 09252/024 0.377 WV MARSHALL 885 602 1356422 028348002 GADRIE RUSSELLIDINISON MOBLE ENERGY INC 07/05/024 0.377 WV MARSHALL 885 602 1356422 028348002 GADRIE RUSSELLIDINISON MOBLE ENERGY INC 07/05/024 0.377 WV MARSHALL 885 602 1356422 028348000 RANILA IDINISON MORE ENERGY INC 07/05/024 0.377 WV MARSHALL 884 623 1356422 028438000 NICE EVIRGEN INC 07/02/024 0.477 WV MARSHALL 885 622 1356428 028438000 NICE EVIRGEN INC 07/02/024 0.437 WV MARSHALL 885 522 1356485 028438000 NICE EVIRGEN INC 07/12/0214 0.4377 WV MARSHALL	Q085232000	PAUL W BARRETT	NOBLE ENERGY INC	06/25/2014	0.16		MARSHALL	838	469	1366019
085438007 JAMES FREINBER ET XX NOBLE ENTRY INC 06/20/2014 0.379 VV MARSHALL 834 632 1354222 085438000 EARNE RASSELLJOINSON NOBLE ENTRY INC 07/02/2014 0.379 VV MARSHALL 835 662 1354488 085438000 ROMAU PREMIERS NOBLE ENTRY INC 07/02/2014 0.379 VV MARSHALL 835 622 1354408 0255438000 ROMAU R. MICK TWIN 07/02/2014 0.373 VV MARSHALL 835 622 1354492 0255438000 MICK TWIN NOBLE ENTRY INC 07/02/2014 0.379 VV MARSHALL 835 522 1354492 0255438000 MICK TWIN MOBLE ENTRY INC 07/02/2014 0.48 VV MARSHALL 835 522 1354984 0255438001 MILLAM MICKIAN HOBLE ENTRY INC 07/10/2014 0.379 VV MARSHALL 835 452 1355584 0255438001 MILLAM MICKIAN HOBLE ENTRY INC 07/10/2014 0										
GRS438000 EARNIE RUSSELLIJONISON NOBLE ENERGY INC 07/05/2014 0.375 VV MARSHALL 855 662 13564892 055438000 RONKY TESINGER NOBLE ENERGY INC 07/05/2014 0.377 VV MARSHALL 855 664 13564892 055438000 RONKUT PESINGER NOBLE ENERGY INC 07/02/2014 0.377 VV MARSHALL 855 651 13544802 068138000 KOMLD ENERGY INC 07/02/2014 0.377 VV MARSHALL 885 620 1364672 0691380005 MARC TAYMAR MOBLE ENERGY INC 07/02/2014 0.377 VV MARSHALL 885 621 1365487 0691380005 MARC TAYMAR MOBLE ENERGY INC 07/10/2014 0.477 WV MARSHALL 884 621 1355486 0691380005 MARC TAYMAR MOBLE ENERGY INC 07/10/2014 0.477 WV MARSHALL 885 671 1355498 06913800105 MOBLE ENERGY INC 07/10/2014 0.477 WV<	0085438005	JOHN PERSINGER ET UX	NUBLE ENERGY INC	06/26/2014	0.379	WV.	MARSHALL	834	628	1364221
CORE-199003 BOINT PERSINGER HOULE ENTRY'INC. 07/03/2014 0.379 WV MARSHALL BIS 604 1354522 CORSH39005 KATTW WINDLE NOLE ENTRY'INC. 07/03/2014 0.379 WV MARSHALL BIS 625 1354522 CORSH39005 KATTW WINDLE NOLE ENTRY'INC. 07/03/2014 0.379 WV MARSHALL BIS 621 1354592 CORSH39005 MARMA MUSHAW NOLE ENTRY'INC. 07/02/2014 0.379 WV MARSHALL BIS 652 1354592 CORSH39005 MACE ENTRY INC. 07/02/2014 0.379 WV MARSHALL BIS 652 1355595 CORSH39005 MACE ENTRY INC. 07/13/2014 0.379 WV MARSHALL BIS 652 1355595 CORSH39005 MACE ENTRY INC. 07/13/2014 0.379 WV MARSHALL BIS 652 1355493 CORSH39005 MACE ENTRY INC. 07/13/2014 0.377 WV MARSHALL BIS 1355595 <td>Q085438007</td> <td>JAMES PERSINGER ET UX</td> <td>NOBLE ENERGY INC</td> <td>06/30/2014</td> <td>0,379</td> <td>wv</td> <td>MARSHALL</td> <td>834</td> <td>630</td> <td>1364222</td>	Q085438007	JAMES PERSINGER ET UX	NOBLE ENERGY INC	06/30/2014	0,379	wv	MARSHALL	834	630	1364222
CORE-199003 BOINT PERSINGER HOULE ENTRY'INC. 07/03/2014 0.379 WV MARSHALL BIS 604 1354522 CORSH39005 KATTW WINDLE NOLE ENTRY'INC. 07/03/2014 0.379 WV MARSHALL BIS 625 1354522 CORSH39005 KATTW WINDLE NOLE ENTRY'INC. 07/03/2014 0.379 WV MARSHALL BIS 621 1354592 CORSH39005 MARMA MUSHAW NOLE ENTRY'INC. 07/02/2014 0.379 WV MARSHALL BIS 652 1354592 CORSH39005 MACE ENTRY INC. 07/02/2014 0.379 WV MARSHALL BIS 652 1355595 CORSH39005 MACE ENTRY INC. 07/13/2014 0.379 WV MARSHALL BIS 652 1355595 CORSH39005 MACE ENTRY INC. 07/13/2014 0.379 WV MARSHALL BIS 652 1355493 CORSH39005 MACE ENTRY INC. 07/13/2014 0.377 WV MARSHALL BIS 1355595 <td></td>										
026545003 EATTY WENDEL NOLE ENERGY INC. 07/03/2014 0.379 WV MARSHALL 934 625 1354220 026654007 NUK. KOBLE ENERGY INC. 07/03/2014 0.379 WV MARSHALL 835 612 1354802 026540007 NOLE ENERGY INC. 07/03/2014 0.379 WV MARSHALL 835 626 1354202 0265410005 NOLE ENERGY INC. 07/03/2014 0.379 WV MARSHALL 838 522 1354883 0265410005 NULE AVENUE NOLE ENERGY INC. 07/02/2014 0.479 WV MARSHALL 838 452 1356489 0265410005 NULLAW MCHARCH NOLE ENERGY INC. 07/10/2014 0.437 WV MARSHALL 838 451 1356489 0265410005 NOLE ENERGY INC. 07/10/2014 0.377 WV MARSHALL 838 452 1356489 0265410005 NOLE ENERGY INC. 07/10/2014 0.317 WV MARSHALL 838 451	the second s									
ROMALD ROMEON ET NOBLE ENERGY INC 07/08/2034 0.375 V/V MARSHALL 855 612 1354882 028558000 RUMAN SUSSMANK ORLE ENERGY INC 07/08/2034 0.375 V/V MARSHALL 883 268 1356492 028550005 NINCY RUMANAUMUM MOLE ENERGY INC 07/08/2034 0.375 V/V MARSHALL 883 592 1356886 028550005 NINCY RUMANAUMUM MOLE 000LE ENERGY INC 07/02/2014 0.375 V/V MARSHALL 883 452 1355386 028550005 NINCY RUMANAUMUM MOLE 000LE ENERGY INC 07/02/2014 0.375 V/V MARSHALL 883 451 1355386 028550005 NIDA SICTORY TATEX 000LE ENERGY INC 07/02/2014 0.377 V/V MARSHALL 883 213 1356493 028150002 DEBA AN UTCHER TF NOBLE ENERGY INC 07/02/2014 0.377 V/V MARSHALL 881 471 13576493 028150002 DEBA AN UTCHER TF NOBLE ENERGY INC 07/02/20										
OB3884047 PRANCS GLEW WILSOM ODBLE REREVYINC 07/58/2014 0.237 V/V MARSHALL 893 206 1356492 0265430005 NARY SRUMARIME NOBLE REREVYINC 07/10/2014 0.48 V/V MARSHALL 835 453 1356588 0265130005 NARY SRUMARIMEN NOBLE REREVYINC 07/10/2014 0.379 W/V MARSHALL 836 451 13565584 0265130005 NORM KCH WOOD NOBLE REREVYINC 07/10/2014 0.379 W/V MARSHALL 839 215 1356598 0265130005 NORM KCH WOOD MOBLE REREVYINC 07/10/2014 0.379 W/V MARSHALL 839 215 1366493 0265130005 NORM KCH WOOD MOBLE REREVYINC 07/10/2014 3.317 W/V MARSHALL 839 215 1366493 02631840405 FMMT/I ADAMA SIGT WOOD NOBLE REREVYINC 07/17/2014 3.317 W/V MARSHALL 841 476 1367950 02631840405 FMMT/ICA ALBETYIN NOBLE RERE										
BARABA SUE SHANK NICE ET VIR OBSESSOOG ODEL ENERGY INC. DOBLE DEREGY INC. DOBLE			NOBLE ENERGY INC		0.379		MARSHALL	835		1364892
Opessizeooch NICE ET YIR MOBLE REREVY INC 07/10/2014 0.48 YVV MAASTALLL 835 492 13545800 08513000C MAICY RAIMAANINGH MOBLE REREVY INC 07/10/2014 0.379 VVV MAASTALLL 836 451 1355586 08513800C MADBISON ET VIX MOBLE REREVY INC 07/10/2014 0.379 VVV MAASTALL 839 225 1356598 0265138001 MOBLE ARERVY INC 07/10/2014 0.379 VVV MAASTALL 839 225 1356698 0265138001 MOBLE ARERVY INC 07/10/2014 3.317 VV MAASTALL 839 225 1356498 0261846405 MARY RIST MOBLE REREVY INC 07/10/2014 3.317 VV MARSHALL 641 476 1357964 0261846405 MARICA ALBE RTYIN MOBLE REREVY INC 07/10/2014 3.317 VV MARSHALL 641 472 1357969 0261846405 MURICA ALBE RTYIN MOBLE REREVY INC 07/10/2014 3.317	Q081864047		NOBLE ENERGY INC	07/08/2014	32,317	wv	MARSHALL	839	208	1366471
ODBSISSOOG NAMCY REVUNBALIGH ODBLE DERGY INC 07/10/2014 0.48 WV MARSHALL B35 451 1355589 028513000 ANDERSON FT UK MOBLE MERGY INC 07/10/2014 0.379 WV MARSHALL 895 471 1355594 028513000 NOBLE MERGY INC 07/10/2014 0.379 WV MARSHALL 895 225 1366493 028513000 NOBLE DERGY INC 07/17/2014 3.44 WV MARSHALL 899 225 1366493 028186408 GARY F RST NOBLE DERGY INC 07/17/2014 3.217 WV MARSHALL 893 215 1367693 028186409 MARY F RST NOBLE DERGY INC 07/17/2014 32.317 WV MARSHALL 841 476 1357695 028186409 PATINCA A LIBB FT VIB NOBLE DERGY INC 07/17/2014 32.317 WV MARSHALL 843 452 1367693 0281864050 PATINCA A LIBB FT VIB NOBLE DERGY INC 07/18/2014 32.317 WV	00954290006		NON 5 THEREY INC	07/09/2014	0.370	14.57	MADEMAN	978	503	1264005
WILLAM MICKARE, ANDRESKON FT VIX NOBLE ENERSY INC 07/10/2014 0.379 VV MARSHALL 835 471 1355394 055413001 ANDRESKON FT KU 07/10/2014 0.379 VV MARSHALL 839 125 1356493 05553000 NORA BICH WOOD NOBLE ENERSY INC 07/13/2014 0.48 VV MARSHALL 839 125 1356493 0283549031 WIR NOBLE ENERSY INC 07/12/2014 3.241 VV MARSHALL 839 125 1356493 0281384054 MARY ENST NOBLE ENERSY INC 07/12/2014 32.337 VV MARSHALL 841 474 1377505 0281384053 WILLMAM RIST NOBLE ENERSY INC 07/12/2014 32.337 VV MARSHALL 841 472 1376769 0281384053 WIRLMA RIST NOBLE ENERSY INC 07/12/2014 32.337 VV MARSHALL 843 458 1358587 02813840545 PENNY ID ADANS NOBLE ENERSY INC 07/13/2014 32.337 VV								~~~~		
ROBERT PATTECK OPILE ENERGY INC OP/L0/2014 0.379 VV MABSHALL 859 225 1356489 C08535000 NON RICH WOOD NORLE ENERGY INC 07/13/2014 0.48 VV MABSHALL 859 125 1356493 C078525037 VIR NORLE ENERGY INC 07/12/2014 3.24 VV MABSHALL 859 225 1356493 C078525037 VIR NORLE ENERGY INC 07/12/2014 3.22.317 VV MABSHALL 861 476 1357765 C023556050 PEINY ID ADAMS MOBLE ENERGY INC 07/12/2014 32.317 VV MADSHALL 861 476 1357765 C0235560125 WILLMA MST MOBLE ENERGY INC 07/12/2014 32.317 VV MADSHALL 841 472 1357765 C0235560125 MARINA MIST MOBLE ENERGY INC 07/12/2014 32.317 VV MADSHALL 483 1358485 C025150012 BOBIE SUM WOOD MOBLE ENERGY INC 07/12/2014 32.317 VV										
COBSESSONE TUX NOBLE ENERGY INC 07/J3/2014 0.379 WV MARSHALL 839 225 1386485 COSSISSODE TVR NORA EXTWOOD NOBLE ENERGY INC 07/J3/2014 0.48 WV MARSHALL 839 125 1386485 COTRESCOST VIR NOBLE ENERGY INC 07/J3/2014 32.317 WV MARSHALL 841 476 1357685 COTRESCOST VIR NOBLE ENERGY INC 07/J2/2014 32.317 WV MARSHALL 841 476 1357685 COTRESCOST VIR 07/J2/2014 32.317 WV MARSHALL 841 472 1357695 COTRESCOST WILLIAM RET NOBLE ENERGY INC 07/J2/2014 32.317 WV MARSHALL 843 242 1356493 CORSEGOST WILLIAM RET NOBLE ENERGY INC 07/J2/2014 32.317 WV MARSHALL 843 242 1356493 CORSEGOST NOBLE ENERGY INC 07/J2/2014 32.317 WV MARSHALL 843 242 1356493 204 1356493 <	Q085438009		NOBLE ENERGY INC	07/10/2014	0.379	wv	MARSHALL	836	471	1365394
OpeRational North Elementy Inc. 07/32/2014 0.48 WV MARSHALL 839 136 1356455 COTRESCORD DEBAA ANN INTCRERT NOBLE ENERGY INC. 07/12/2014 32.41 WV MARSHALL 819 1215 1356455 COTRESCORD MARY F RST NOBLE ENERGY INC. 07/12/2014 32.317 WV MARSHALL 841 476 1357785 COTRESCORD MARY F RST NOBLE ENERGY INC. 07/12/2014 32.317 WV MARSHALL 841 476 1357785 CORSISCOLD BOBIE ELW MOOD NOBLE ENERGY INC. 07/12/2014 32.317 WV MARSHALL 842 204 1356465 CORSISCOLD BOBIE ELW MOOD NOBLE ENERGY INC. 07/12/2014 0.48 WV MARSHALL 843 204 1356465 CORSISCOLD ENERGY INC. 07/12/2014 0.48 WV MARSHALL 843 228 1366465 CORSISCOLD ENERGY INC. 07/18/2014 0.48 WV MARSHALL										
DEBA.NMI BUTCHER TT NOBLE ENERGY INC 07/12/2014 3.44 WV MARSHALL 839 215 1366493 CDB1364049 GAMY F RIST NOBLE ENERGY INC 07/12/2014 32.317 WV MARSHALL 841 476 1357863 CDB1364003 MANY E RIST NOBLE ENERGY INC 07/12/2014 32.317 WV MARSHALL 841 476 1357863 CDB1364005 PENWY IO ADAMS NOBLE ENERGY INC 07/12/2014 32.317 WV MARSHALL 841 472 1357863 CDB1364050 PTINCOL ALBER TVIN NOBLE ENERGY INC 07/12/2014 32.317 WV MARSHALL 844 642 1369580 CQ81360105 BOBBE SUE WOOD NOBLE ENERGY INC 07/18/2014 32.317 WV MARSHALL 843 326589 CQ81360105 FENROY INC 07/18/2014 32.317 WV MARSHALL 843 3265897 CQ81360105 NOBLE ENERGY INC 07/18/2014 0.48 WV MARSHALL 843 326589									•	
OptiliseArolis CAMY F. RST NOBLE ENERGY INC. 07/12/2014 32.317 WV MARSHALL 841. 478 1357863 ODDIBGADS PHINY ID ADAMS NOBLE ENERGY INC. 07/12/2014 32.317 WV MARSHALL 841. 476. 1357863 ODBIBGADS PHINY ID ADAMS NOBLE ENERGY INC. 07/12/2014 32.317 WV MARSHALL 841. 476. 1357859 ODBIBGADS PHINY ID ADAMS NOBLE ENERGY INC. 07/12/2014 32.317 WV MARSHALL 841. 476. 1357859 OptilaseLow PATRICLA LIBER TIVIR NOBLE ENERGY INC. 07/12/2014 32.317 WV MARSHALL 841. 472. 1356387 OptilaseAdod PHIN DIA LANDROW FI NOBLE ENERGY INC. 07/12/2014 32.317 WV MARSHALL 843. 238. 1368486 OptilaseAdod NOBLE ENERGY INC. 07/12/2014 32.317 WV MARSHALL 843. 238. 1368486 OptilaseAdod NOBLE ENERGY INC. 07/12/2014 <td< td=""><td></td><td></td><td></td><td></td><td></td><td></td><td></td><td></td><td><u> </u></td><td></td></td<>									<u> </u>	
Opditized/03 MANY F RST NOBLE ENERGY INC 07/17/2014 32.317 WV MARSHALL 841 476 1357960 Opditized/03 FEINNY IO ADMS NOBLE ENERGY INC 07/17/2014 32.317 WV MARSHALL 841 472 1357960 Opditized/03 PATRICA ALIBS EVIN NOBLE ENERGY INC 07/17/2014 32.317 WV MARSHALL 841 472 1357890 Opditized/03 BOBIE SIDE WOOD NOBLE ENERGY INC 07/17/2014 32.317 WV MARSHALL 842 1356469 Obditized/04 ENERGY INC 07/18/2014 0.48 WV MARSHALL 845 453 1356497 Obditized/04 ENERGY INC 07/18/2014 0.48 WV MARSHALL 839 220 1356495 Opditized/04 INSA WOOD NOBLE ENERGY INC 07/18/2014 0.48 WV MARSHALL 839 220 1356495 Opditized/04 MAR WV MARSHALL 839 230 1356495	Q078626037	VIR	NOBLE ENERGY INC	07/17/2014		wv	MARSHALL	839	215	1366493
OCD31564050. PFINY JO ADAMS NOBLE ENERGY INC. 07/17/2014 32.317. VV MARSHALL 941 472 1357960. OD31564051 PUTINICIA A LIBB ET VIR. NOBLE ENERGY INC. 07/17/2014 32.317. VVV MARSHALL 841. 472. 1357890. OD31564051 S101 DALE ANDEKSON FT. ODALE ENERGY INC. 07/17/2014 0.48. WV MARSHALL 841. 472. 1357890. OD31664060 LIX NOBLE ENERGY INC. 07/17/2014 0.48. WV MARSHALL 843. 1358497. OD316164060 LIX NOBLE ENERGY INC. 07/18/2014. 0.379. WV MARSHALL 839. 220. 13564957. OD451500079 JOSEPH WOOD NOBLE ENERGY INC. 07/18/2014. 0.48. WV MARSHALL 839. 220. 13564957. OD45150011 SAM NICH WOOD TUX NOBLE ENERGY INC. 07/18/2014. 0.48. WV MARSHALL 839. 220. 13564957. OD45150011 SAM NICH WOOD TUX NOBLE										
Opsilservisi WILLIAM RIST NOBLE ENERGY INC 07/17/2014 32.317 WV MARSHALL 841 472 1577859 Opsilsefusige PATTICAA LIBB ET VIR NOBLE ENERGY INC 07/17/2014 0.44 WV MARSHALL 859 204 1356469 Opsilsefusige NOBLE ENERGY INC 07/17/2014 0.44 WV MARSHALL 859 204 1356469 Opsilsefusige NUL NOBLE ENERGY INC 07/18/2014 32.317 WV MARSHALL 843 238 1156868 Opsilsefusige ENNET ELAKERY INC 07/18/2014 0.48 WV MARSHALL 839 232 1156457 Opsilsefusige INGRE ENERGY INC 07/18/2014 0.48 WV MARSHALL 839 220 1356456 Opsilsefusige MODE ENERGY INC 07/18/2014 0.48 WV MARSHALL 839 230 1356456 Opsilsefusige MODE ENERGY INC 07/18/2014 0.48 WV MARSHALL 841 222										
OpsilseAdds PATTICIA A LIBB ET VIR. NOBLE ENERGY INC. 07/12/2014 32.317 WV MARSHALL 844 462 1985580 QDB15GD12 ED0BLE SUE WOODD NOBLE ENERGY INC. 07/17/2014 0.48. WV MARSHALL 859 204 1366469 JONIN DALE ANDERSON ET NOBLE ENERGY INC. 07/18/2014 32.317 WV MARSHALL 843 238 1158869 QDB164060 LIX NOBLE ENERGY INC. 07/18/2014 0.48 WV MARSHALL 836 453 11558697 QDB3150009 JOSEPH WOOD NOBLE ENERGY INC. 07/18/2014 0.48 WV MARSHALL 839 220 13564565 QDB3150001 SAM NICH WOOD NOBLE ENERGY INC. 07/25/2014 0.48 WV MARSHALL 839 220 13564565 QDB3150001 SAM NICH WOOD NOBLE ENERGY INC. 07/25/2014 0.48 WV MARSHALL 839 230 13564565 QDB3150011 SAM NICH WOOD NOBLE ENERGY INC. 07/25/2		· · · · · · · · · · · · · · · · · · ·							÷	
JOHN DALE ANDERSON ET NOBLE ENERGY INC 07/18/2014 32.317 WV MARSHALL 843 238 Q081550007 CECL A TRUAX NOBLE ENERGY INC 07/18/2014 0.48 WV MARSHALL 833 135839 Q085150007 ECCL A TRUAX NOBLE ENERGY INC 07/18/2014 0.48 WV MARSHALL 839 222 1356495 Q085150009 JOSEPH WGOD NOBLE ENERGY INC 07/18/2014 0.48 WV MARSHALL 839 202 1356495 Q085150011 SAM NICKI WOOD NOBLE ENERGY INC 07/24/2014 0.48 WV MARSHALL 843 229 1356495 Q085150011 SAM NICKI WOOD NOBLE ENERGY INC 07/25/2014 0.48 WV MARSHALL 843 229 1356495 Q087970009 WILLIAM PUNIAP NOBLE ENERGY INC 07/25/2014 0.486 WV MARSHALL 841 78 135755 Q08797002 VIR NOBLE ENERGY INC 07/25/2014 0.486 WV MARSHALL <td></td>										
QQB1864060 UX NOBLE ENERGY INC 07/18/2014 32.317 WV MARSHALL 843 238 1358867 QQB5150007 CECLA TRUAX NOBLE ENERGY INC 07/18/2014 0.48 WV MARSHALL 835 222 1356497 QQB5150013 NINA WOOD NOBLE ENERGY INC 07/18/2014 0.48 WV MARSHALL 839 220 13564957 QQB5150013 SAM MICQI WOOD FT UX NOBLE ENERGY INC 07/24/2014 0.48 WV MARSHALL 839 220 13564957 QQB1550013 SAM MICQI WOOD FT UX NOBLE ENERGY INC 07/24/2014 0.48 WV MARSHALL 843 229 13564957 QQB1864052 MARY ETINGLER ET VIR NOBLE ENERGY INC 07/25/2014 0.48 WV MARSHALL 843 229 13564957 QQB7370010 VIR NOBLE ENERGY INC 07/25/2014 0.886 WV MARSHALL 841 76 135759 QQB7370011 VIR NOBLE ENERGY INC 07/25/2014	Q085150012		NOBLE ENERGY INC		0.48	wv	MARSHALL	839	204	1366469
CODBSISSOBT CECL A TRUAX NOBLE ENERGY INC 07/18/2014 0.48 WV MARSHALL 836 453 1355387 C005338010 ERNET BLAKE ET UX NOBLE ENERGY INC 07/18/2014 0.379 WV MARSHALL 839 222 1356497 C005350013 NIKA WOOD NOBLE ENERGY INC 07/18/2014 0.48 WV MARSHALL 839 220 1356495 C005350011 SAM MICKI WOOD OT UX NOBLE ENERGY INC 07/25/2014 0.48 WV MARSHALL 843 229 1356495 C0057970009 WILLIAM RUNTY TIR NOBLE ENERGY INC 07/25/2014 0.48 WV MARSHALL 843 229 1356495 C037970009 WILLIAM RUNTY TIR NOBLE ENERGY INC 07/25/2014 0.485 WV MARSHALL 843 1357519 C037970011 VIR NOBLE ENERGY INC 07/25/2014 0.486 WV MARSHALL 841 468 1357519 C037970001 LINDA DIANE ENERGY INC 07/25/2014 0.48	0001051050		MODIE ENCher Inc	07/10/2000	29.04-				330	1300000
COBS-SADLO FEREST ELAGE ET UX NOBLE ENERGY INC 07/19/2014 0.49 WV MARSHALL 839 222 1356497 CDBS150013 NIKA WOOD NOBLE ENERGY INC 07/18/2014 0.48 WV MARSHALL 839 136 1356495 CDBS150015 SAM NICKI WOOD NOBLE ENERGY INC 07/18/2014 0.48 WV MARSHALL 839 136 1356465 CDB5150015 SAM NICKI WOOD NOBLE ENERGY INC 07/125/2014 0.48 WV MARSHALL 843 229 1356465 CDB1540052 MARY E TINGLER ET VIR NOBLE ENERGY INC 07/125/2014 0.865 WV MARSHALL 843 229 1356486 CDB1970011 VIR NOBLE ENERGY INC 07/125/2014 0.885 WV MARSHALL 841 78 1357519 CDB7970012 VIR NOBLE ENERGY INC 07/125/2014 0.886 WV MARSHALL 841 468 1357925 CDB7970012 UNR BROWN ET NOBLE ENERGY INC 07/23/201										
QB\$5150013 NIKA WOQD NOBLE ENERGY INC 07/18/2014 0.48 WV MARSHALL 839 220 1356495 Q0\$5150019 JOSEPH WOOD NOBLE ENERGY INC 07/23/2014 0.48 WV MARSHALL 839 1364465 Q0\$1550011 SAM NICKI WOOD ET UX NOBLE ENERGY INC 07/24/2014 0.48 WV MARSHALL 839 202 13564485 Q0\$1564055 Q0\$7970009 WILLIAM R DUNILAP NOBLE ENERGY INC 07/25/2014 0.885 WV MARSHALL 842 30 1358332 Q0\$7970009 WILLIAM R DUNILAP NOBLE ENERGY INC 07/25/2014 0.885 WV MARSHALL 841 76 135755 Q0\$7970012 VIR NOBLE ENERGY INC 07/25/2014 0.886 WV MARSHALL 841 46 337555 Q0\$7970012 VIR NOBLE ENERGY INC 07/25/2014 0.48 WV MARSHALL 841 360 1357825 Q0\$7970012 DAVID E RIEL NOBLE ENERGY INC 07/32/2014<										
QD85150011 SAM NICXI WQOD ET UX NOBLE ENERGY INC 07/24/2014 0.48 WV MARSHALL 839 202 1366468 Q081864052 MARY ETINGLER ET VIR NOBLE ENERGY INC 07/25/2014 32.317 WV MARSHALL 843 229 1366468 Q081950009 WILLIAM R DUNLAP NOBLE ENERGY INC 07/25/2014 0.885 WV MARSHALL 842 30 1358932 Q087970012 VIR NOBLE ENERGY INC 07/25/2014 0.886 WV MARSHALL 841 78 1357936 Q087970012 VIR NOBLE ENERGY INC 07/25/2014 0.886 WV MARSHALL 841 468 13579367 Q087970012 UIR NOBLE ENERGY INC 07/31/2014 0.48 WV MARSHALL 841 360 1357825 Q087970007 DAVID E RIEL NOBLE ENERGY INC 08/05/2014 0.486 WV MARSHALL 841 360 1357825 Q087970007 DAVID E RIEL NOBLE ENERGY INC 08/05/2014	Q085150013			07/18/2014						1366496
Q081864052 MARY E TINGLER ET VIR NOBLE ENERGY INC 07/25/2014 32.317 WV MARSHALL 843 229 1368865 Q087970009 WILLAM R DUNLAP NOBLE ENERGY INC 07/25/2014 0.885 WV MARSHALL 842 30 1368132 Q087970011 VIR NOBLE ENERGY INC 07/25/2014 0.885 WV MARSHALL 841 78 1367519 Q087970012 VIR NOBLE ENERGY INC 07/25/2014 0.885 WV MARSHALL 841 468 1357956 Q087970012 VIR NOBLE ENERGY INC 07/25/2014 0.885 WV MARSHALL 841 468 1357956 Q085150010 CHARLES JAN WOOD MOBLE ENERGY INC 07/31/2014 0.48 WV MARSHALL 841 360 1357825 Q085150010 DAVID E RIEL NOBLE ENERGY INC 07/31/2014 0.48 WV MARSHALL 842 40 1368137 Q087970012 LARY W DUNLAP ET UX NOBLE ENERGY INC 08/15/2014 <td>Q085150009</td> <td>JOSEPH WOOD</td> <td>NOBLE ENERGY INC</td> <td>07/23/2014</td> <td>0.48</td> <td>wv</td> <td>MARSHALL</td> <td>839</td> <td>198</td> <td>1366466</td>	Q085150009	JOSEPH WOOD	NOBLE ENERGY INC	07/23/2014	0.48	wv	MARSHALL	839	198	1366466
Q081864052 MARY E TINGLER ET VIR NOBLE ENERGY INC 07/25/2014 32.317 WV MARSHALL 843 229 1368865 Q087970009 WILLAM R DUNLAP NOBLE ENERGY INC 07/25/2014 0.885 WV MARSHALL 842 30 1368132 Q087970011 VIR NOBLE ENERGY INC 07/25/2014 0.885 WV MARSHALL 841 78 1367519 Q087970012 VIR NOBLE ENERGY INC 07/25/2014 0.885 WV MARSHALL 841 468 1357956 Q087970012 VIR NOBLE ENERGY INC 07/25/2014 0.885 WV MARSHALL 841 468 1357956 Q085150010 CHARLES JAN WOOD MOBLE ENERGY INC 07/31/2014 0.48 WV MARSHALL 841 360 1357825 Q085150010 DAVID E RIEL NOBLE ENERGY INC 07/31/2014 0.48 WV MARSHALL 842 40 1368137 Q087970012 LARY W DUNLAP ET UX NOBLE ENERGY INC 08/15/2014 <td>0095150014</td> <td>SAM NICH WOOD ET IN</td> <td>NORIE ENERGY INC</td> <td>4 100 100</td> <td>0.40</td> <td>110/</td> <td>MADELIAN</td> <td>930</td> <td>202</td> <td>1366469</td>	0095150014	SAM NICH WOOD ET IN	NORIE ENERGY INC	4 100 100	0.40	110/	MADELIAN	930	202	1366469
Q087970009 WILLIAM R DUNLAP NOBLE ENERGY INC 07/25/2014 D.885 WV MARSHALL 842 30 1358132 Q08797001 VIR NOBLE ENERGY INC 07/25/2014 0.885 WV MARSHALL 841 78 1357519 Q087970012 VIR NOBLE ENERGY INC 07/25/2014 0.885 WV MARSHALL 841 468 1357956 Q087970012 CHARLES JAN WOOD MOBLE ENERGY INC 07/25/2014 0.488 WV MARSHALL 841 468 1357956 Q0857970020 CHARLES JAN WOOD MOBLE ENERGY INC 07/25/2014 0.488 WV MARSHALL 841 468 1357825 Q087970007 DAVID E RIEL NOBLE ENERGY INC 08/05/2014 0.486 WV MARSHALL 842 40 1368137 Q087970010 LARRY W DUNLAP ET UX NOBLE ENERGY INC 08/05/2014 0.886 WV MARSHALL 842 35 1368131 Q087970013 ALICE E DUNLAP NOBLE ENERGY INC 08/12/										
Q087970011 VIR NOBLE ENERGY INC. 07/25/2014 0.886 WV MARSHALL 841 78 1357519 Q087970011 UINDA DIANE BROWN FT NOBLE ENERGY INC. 07/25/2014 0.886 WV MARSHALL 841 468 1357956 Q085150010 CHARLES JAN WOOD NOBLE ENERGY INC. 07/25/2014 0.48 WV MARSHALL 841 468 1357825 Q085150010 CHARLES JAN WOOD NOBLE ENERGY INC. 07/31/2014 0.48 WV MARSHALL 841 360 1357825 Q085150010 DAVID E RIEL NOBLE ENERGY INC. 08/05/2014 0.486 WV MARSHALL 842 40 1368137 Q087970007 DAVID E RIEL NOBLE ENERGY INC. 08/05/2014 0.886 WV MARSHALL 842 36 1368135 Q087970015 ALICE E DUNLAP NOBLE ENERGY INC. 08/12/2014 0.94 WV MARSHALL 842 25 1368130 Q087970015 ALICE E DUNLAP NOBLE ENERGY INC.		WILLIAM R DUNLAP								
LINDA DJANE BROWN ET NOBLE ENERGY INC 07/25/2014 0.885 WV MARSHALL 841 468 1357956 0087970012 CHARLES JAW WOOD NOBLE ENERGY INC 07/20/2014 0.48 WV MARSHALL 841 468 1357956 0085150010 CHARLES JAW WOOD NOBLE ENERGY INC 07/32/2014 0.48 WV MARSHALL 841 360 1357825 0085150017 DAVID E RIEL NOBLE ENERGY INC 08/05/2014 0.486 WV MARSHALL 842 40 13568137 0087970007 DAVID E RIEL NOBLE ENERGY INC 08/05/2014 0.886 WV MARSHALL 842 36 1356932 0087970010 LARRY W DUNLAP ET UX NOBLE ENERGY INC 08/05/2014 0.886 WV MARSHALL 842 3 1369333 0087970013 ALICE E DUNLAP NOBLE ENERGY INC 08/12/2014 0.94 WV MARSHALL 842 5 1356425 0087970013 LARRY W DUNLAP ET UX NOBLE ENERGY INC 08/12/20			Nonis							
Q087970012 VIR NOBLE ENERGY INC 07/25/2014 0.885 WV MARSHALL B41 463 1357956 Q085190010 CHARLES JAN WOOD MOBLE ENERGY INC 07/30/2014 0.48 WV MARSHALL 849 200 1366467 Q085190010 DAVID E NIEL NOBLE ENERGY INC 07/30/2014 0.48 WV MARSHALL 841 360 1357825 Q087970007 DAVID E NIEL NOBLE ENERGY INC 08/05/2014 0.486 WV MARSHALL 842 40 13568135 Q087970008 AUCE E DUNLAP NOBLE ENERGY INC 08/05/2014 0.886 WV MARSHALL 842 32 1368133 Q087970015 LARY W DUNLAP ET UX NOBLE ENERGY INC 08/05/2014 0.94 WV MARSHALL 842 25 1368132 Q087970015 LARY W DUNLAP ET UX NOBLE ENERGY INC 08/12/2014 0.94 WV MARSHALL 841 25 1367826 Q086805002 MARY E AMSETT NOBLE ENERGY INC 08	0087970011		NOBLE ENERGY INC	07/25/2014	0.886	wv	MARSHALL	841	78	1357519
Q085150010 CHARLES JAN WOOD NOBLE ENERGY INC 07/30/2014 D.48 WV MARSHALL B3B 200 1366467 Q085150010 BILL LEANNE WOOD ET UX NOBLE ENERGY INC 07/31/2014 0.48 WV MARSHALL 841 360 1357825 Q085150010 DAVID E RIEL NOBLE ENERGY INC 08/05/2014 0.886 WV MARSHALL 842 40 1368135 Q087970003 AUCE E DUNLAP NOBLE ENERGY INC 08/05/2014 0.886 WV MARSHALL 842 36 1368135 Q087970010 LARY W DUNLAP ET UX NOBLE ENERGY INC 08/05/2014 0.886 WV MARSHALL 842 36 1368130 Q087970015 ALICE E DUNLAP NOBLE ENERGY INC 08/05/2014 0.94 WV MARSHALL 842 26 1368130 Q087970015 ALICE E DUNLAP NOBLE ENERGY INC 08/12/2014 0.94 WV MARSHALL 841 25 1368130 Q08690002 MARY E BASETT NOBLE ENERGY INC	Q087970012		NOBLE ENERGY INC.	07/25/2014	0.885	wv	MARSHALL	841	468	1367956
Q085150014 BILL LEANNE WOOD ET UX NOBLE ENERGY INC 07/31/2014 0.48 WV MARSHALL 841 360 1357825 Q085150014 DAVID E RIEL NOBLE ENERGY INC 08/05/2014 0.886 WV MARSHALL 842 40 1368137 Q087970007 DAVID E RIEL NOBLE ENERGY INC 08/05/2014 0.886 WV MARSHALL 842 35 1368137 Q087970008 LARRY W DUNLAP ET UX NOBLE ENERGY INC 08/05/2014 0.886 WV MARSHALL 842 32 1368133 Q087970015 LARRY W DUNLAP ET UX NOBLE ENERGY INC 08/05/2014 0.94 WV MARSHALL 842 5 1368133 Q087970015 ALICE E DUNLAP NOBLE ENERGY INC 08/12/2014 0.94 WV MARSHALL 842 5 1368133 Q087970013 LARRY W DUNLAP ET UX NOBLE ENERGY INC 08/12/2014 0.94 WV MARSHALL 841 25 1367826 Q086805002 MARY E BASETT NOBLE ENERGY IN										
Q087970007 DAVID E RIEL NOBLE ENERGY INC. 08/05/2014 D.886 WV MARSHALL 842 40 1368137 Q087970000 ALICE E DUNLAP NOBLE ENERGY INC. 08/05/2014 0.886 WV MARSHALL 842 35 13681337 Q087970010 LARRY W DUNLAP ET UX NOBLE ENERGY INC. 08/05/2014 0.886 WV MARSHALL 842 32 1368133 Q087970014 DAVID E RIEL NOBLE ENERGY INC. 08/12/2014 0.94 WV MARSHALL 842 32 13681331 Q087970013 ALICE E DUNLAP NOBLE ENERGY INC. 08/12/2014 0.94 WV MARSHALL 842 25 1368130 Q087970013 LARRY W DUNLAP ET UX NOBLE ENERGY INC. 08/12/2014 0.94 WV MARSHALL 841 25 1367826 Q086805002 MARY E BASSETT NOBLE ENERGY INC. 08/12/2014 135 WV MARSHALL 841 362 1367826 Q086805004 BASSETT IR ET UX NOBLE ENERGY INC										
Q087970008 AUCE E DUNLAP NOBLE ENERGY INC 08/05/2014 0.886 WV MARSHALL 842 36 1368135 Q087970008 LARRY W DUNLAP ET UX NOBLE ENERGY INC 08/05/2014 0.886 WV MARSHALL 842 36 1368135 Q087970010 LARRY W DUNLAP ET UX NOBLE ENERGY INC 08/05/2014 0.94 WV MARSHALL 842 5 1368121 Q087970013 LARRY W DUNLAP ET UX NOBLE ENERGY INC 08/12/2014 0.94 WV MARSHALL 842 25 1368121 Q087970013 LARRY W DUNLAP ET UX NOBLE ENERGY INC 08/12/2014 0.94 WV MARSHALL 841 25 1368130 Q087970013 LARRY W DUNLAP ET UX NOBLE ENERGY INC 08/12/2014 0.94 WV MARSHALL 841 25 1367863 Q086805002 MARY E BASETT NOBLE ENERGY INC 08/14/2014 135 WV MARSHALL 841 362 1367826 Q086805001 VIR NOBLE ENERGY INC <td></td>										
Q087970010 LARRY W DUNLAP ET UX NOBLE ENERGY INC D8/05/2014 0.886 WV MARSHALL 842 32 1368133 Q087970014 DAVID E RIEL NOBLE ENERGY INC D8/12/2014 0.94 WV MARSHALL 842 5 1368133 Q087970015 ALICE E DUNLAP NOBLE ENERGY INC D8/12/2014 0.94 WV MARSHALL 842 25 1368130 Q087970015 ALICE E DUNLAP NOBLE ENERGY INC D8/12/2014 0.94 WV MARSHALL 842 25 1368130 Q087970015 LARRY W DUNLAP ET UX NOBLE ENERGY INC D8/12/2014 0.94 WV MARSHALL 841 25 1367826 Q086805002 MARY E BASETT NOBLE ENERGY INC D8/14/2014 135 WV MARSHALL 841 362 1367826 Q086805002 BASETT IN ET UX NOBLE ENERGY INC D8/14/2014 135 WV MARSHALL 841 362 1367826 Q086805011 VIR NOBLE ENERGY INC D8/14										
D087970014 DAVID E RIEL NOBLE ENERGY INC D8/12/2014 0.94 WV MARSHALL 842 5 1368121 Q087970015 ALICE E DUNIAP NOBLE ENERGY INC D8/12/2014 0.94 WV MARSHALL 842 5 1368121 Q087970015 ALICE E DUNIAP NOBLE ENERGY INC D8/12/2014 0.94 WV MARSHALL 842 25 1368130 Q087970013 LARRY W DUNIAP ET UX NOBLE ENERGY INC D8/12/2014 0.94 WV MARSHALL 841 25 1367863 Q086805002 MARY E BASSETT NOBLE ENERGY INC D8/14/2014 135 WV MARSHALL 841 362 1367826 Q086805004 BASSETT JR ET UX NOBLE ENERGY INC D8/14/2014 135 WV MARSHALL 842 1 1368139 g086805011 VIR NOBLE ENERGY INC D8/14/2014 135 WV MARSHALL 842 34 1369134 Q087970016 VIR NOBLE ENERGY INC D8/15/2014 <										
Q087970015 ALICE E DUNLAP NOBLE ENERGY INC D8/12/2014 0.94 WV MARSHALL 842 26 1368130 Q087970015 LARRY W DUNLAP ET UX NOBLE ENERGY INC 08/12/2014 0.94 WV MARSHALL 841 25 1368130 Q087970013 LARRY W DUNLAP ET UX NOBLE ENERGY INC 08/12/2014 0.94 WV MARSHALL 841 25 1367463 Q086805002 MARY E BASESTT NOBLE ENERGY INC 08/14/2014 135 WV MARSHALL 841 362 1367826 Q086805002 MARY E BASESTT NOBLE ENERGY INC 08/14/2014 135 WV MARSHALL 841 362 1367826 Q086805001 BASETI IN ET UX NOBLE ENERGY INC 08/14/2014 135 WV MARSHALL 842 34 1368134 Q086805011 VIR NOBLE ENERGY INC 08/15/2014 0.94 WV MARSHALL 841 470 1367958 Q087970015 VIR NOBLE ENERGY INC 08/15/2014 <td></td>										
Q087970013 LARRY W DUNLAP ET UX NOBLE ENERGY INC 08/12/2014 0.94 WV MARSHALL 841 25 1367463 Q086805002 MARY E BASSETT NOBLE ENERGY INC 08/14/2014 135 WV MARSHALL 841 362 1367463 Q086805002 MARY E BASSETT NOBLE ENERGY INC 08/14/2014 135 WV MARSHALL 841 362 1367826 Q086805002 BASSETT JR ET UX NOBLE ENERGY INC 08/14/2014 135 WV MARSHALL 842 1 1368119 Q086805011 VIR NOBLE ENERGY INC 08/14/2014 135 WV MARSHALL 842 34 1368134 Q087970015 VIR NOBLE ENERGY INC 08/14/2014 135 WV MARSHALL 841 470 1367958 Q087970016 VIR NOBLE ENERGY INC 08/15/2014 0.94 WV MARSHALL 841 464 1367952 Q087970017 VIR NOBLE ENERGY INC 08/15/2014 0.94										
Q086805002 MARY E BASETT NOBLE ENERGY INC 08/14/2014 135 WV MARSHALL 841 362 1367826 C086805002 CHARLES HOWARD 08/14/2014 135 WV MARSHALL 841 362 1367826 C086805004 BASEST IN ET UX NOBLE ENERGY INC 08/14/2014 135 WV MARSHALL 842 1 1368119 C086805011 VIR NOBLE ENERGY INC 08/14/2014 135 WV MARSHALL 842 34 1368134 LINNA DURE BROWN ET NOBLE ENERGY INC 08/15/2014 0.94 WV MARSHALL 841 470 1367958 Q087970015 VIR NOBLE ENERGY INC 08/15/2014 0.94 WV MARSHALL 841 454 1367952 Q087970015 VIR NOBLE ENERGY INC 08/15/2014 0.94 WV MARSHALL 841 454 1367952 Q087970018 WILLIAM R DUNLAP NOBLE ENERGY INC 08/15/2014 0.94 WV MARSHALL	400/3/0015	ALLE E DUNLAP	NUDLE ENERGY INC	00/12/2014	U.34		MARSHALL	042	- 40	1200120
Q086805002 MARY E BASETT NOBLE ENERGY INC 08/14/2014 135 WV MARSHALL 841 362 1367826 C086805002 CHARLES HOWARD 08/14/2014 135 WV MARSHALL 841 362 1367826 C086805004 BASEST IN ET UX NOBLE ENERGY INC 08/14/2014 135 WV MARSHALL 842 1 1368119 C086805011 VIR NOBLE ENERGY INC 08/14/2014 135 WV MARSHALL 842 34 1368134 LINNA DURE BROWN ET NOBLE ENERGY INC 08/15/2014 0.94 WV MARSHALL 841 470 1367958 Q087970015 VIR NOBLE ENERGY INC 08/15/2014 0.94 WV MARSHALL 841 454 1367952 Q087970015 VIR NOBLE ENERGY INC 08/15/2014 0.94 WV MARSHALL 841 454 1367952 Q087970018 WILLIAM R DUNLAP NOBLE ENERGY INC 08/15/2014 0.94 WV MARSHALL	Q087970013	LARRY W DUNLAP ET UX	NOBLE ENERGY INC	08/12/2014	0.94	wv	MARSHALL	841	25	1357463
Q086805004 BASSETT JR ET UX NOBLE ENERGY INC 08/14/2014 135 WV MARSHALL 842 1 1368119 BARBARA KAY EWING ET Op86805011 VIR NOBLE ENERGY INC 08/14/2014 135 WV MARSHALL 842 1 1368119 Q08505011 VIR NOBLE ENERGY INC 08/14/2014 135 WV MARSHALL 842 34 1368134 Q087970016 VIR NOBLE ENERGY INC 08/15/2014 0.94 WV MARSHALL 841 470 1367958 Q087970017 VIR NOBLE ENERGY INC 08/15/2014 0.94 WV MARSHALL 841 464 1367952 Q087970017 VIR NOBLE ENERGY INC 08/15/2014 0.94 WV MARSHALL 843 214 1371478 Q087970018 WILLIAM R DUNIAP NOBLE ENERGY INC 08/15/2014 0.94 WV MARSHALL 848 214 1371478 Q085150019 UX NOBLE ENERGY INC 08/15/2014 0.48 <t< td=""><td></td><td>MARY E BASSETT</td><td></td><td></td><td></td><td></td><td></td><td></td><td></td><td></td></t<>		MARY E BASSETT								
BARBARA KAY EWING ET URB DIALE RENEY NOBLE ENERGY INC DB/14/2D14 135 WV MARSHALL B42 34 1368134 LINNA DUAR BRÖWN FT O087970015 UINA BLOK ET VIR NOBLE ENERGY INC DB/15/2014 D.54 WV MARSHALL B41 470 1367958 Q087970015 VIR NOBLE ENERGY INC D8/15/2014 D.94 WV MARSHALL B41 470 1367952 Q087970017 VIR NOBLE ENERGY INC 08/15/2014 D.94 WV MARSHALL B41 464 1367952 Q087970018 WILLIAM R DUNIAP NOBLE ENERGY INC 08/15/2014 0.94 WV MARSHALL B48 214 1371478 Q085150019 UX NOBLE ENERGY INC 08/15/2014 0.48 WV MARSHALL 844 464 1369582										
QD86805011 VIR NDBLE ENERGY INC. D8/14/2D14 135 WV MARSHALL B42 34 1369134 LINDA DIANE BROWN ET VIR NOBLE ENERGY INC. D8/15/2D14 D.94 WV MARSHALL B41 470 1367958 PATRICIA ANN BELCH ET VIR NOBLE ENERGY INC. D8/15/2D14 D.94 WV MARSHALL B41 454 1367958 Q087970017 VIR NOBLE ENERGY INC. 08/15/2D14 0.94 WV MARSHALL 841 454 1367952 Q087970017 VIR NOBLE ENERGY INC. 08/15/2D14 0.94 WV MARSHALL 848 214 371478 THOMAS BETH WOOD ET THOMAS BETH WOOD ET UN NOBLE ENERGY INC. D8/15/2D14 0.48 WV MARSHALL 844 464 1369582	Q086805004		NOBLE ENERGY INC	08/14/2014	135	wv	MARSHALL	842	1	1368119
LINDA DIANE BROWN ET D00/15/2014 D.94 WV MARSHALL 841 470 1367958 0087970016 VIR NOBLE ENERGY INC 08/15/2014 0.94 WV MARSHALL 841 464 1367952 0087970017 VIR NOBLE ENERGY INC 08/15/2014 0.94 WV MARSHALL 841 464 1367952 0087970018 WILLIAM R DUNLAP NOBLE ENERGY INC 08/15/2014 0.94 WV MARSHALL 848 214 1371478 0085150019 UX NOBLE ENERGY INC 08/15/2014 0.48 WV MARSHALL 844 464 1369582	0086805011		NOBLE ENERGY INC	08/14/2014	135	wv	MARSHALL	842	34	1368134
PATRICIA ANN BELCH ET Q087970017 NOBLE ENERGY INC 08/15/2014 0.94 WV MARSHALL 841. 464 1367952 Q087970018 WILLIAM R DUNLAP NOBLE ENERGY INC 08/15/2014 0.94 WV MARSHALL 848 214 1367952 THOMAS BETH WOOD ET Q085150019 UX NOBLE ENERGY INC 08/15/2014 0.48 WV MARSHALL 844 464 1369582										
Q087970017 VIR NOBLE ENERGY INC 08/15/2014 0.94 WV MARSHALL 841 464 1367952 Q087970018 WILLIAM R DUNLAP NOBLE ENERGY INC 08/15/2014 0.94 WV MARSHALL 848 214 1377478 THOMAS BETH WOOD ET INOBLE ENERGY INC 08/15/2014 0.94 WV MARSHALL 848 244 1379478 Q085150019 UX NOBLE ENERGY INC 08/15/2014 0.48 WV MARSHALL 844 464 1369582	Q087970016		NOBLE ENERGY INC	08/15/2014	0.94	wv	MARSHALL	841	470	1367958
OD8797001B WILLIAM R DUNLAP NOBLE ENERGY INC 08/15/2014 0.94 WV MARSHALL 848 214 1371478 THOMAS BETH WOOD ET THOMAS BETH WOOD ET 08/15/2014 0.48 WV MARSHALL 844 464 1369582	000000000		NODIF	no fee bases			A CONTRACTOR OF THE OWNER OWNER OF THE OWNER OWNER OF THE OWNER			4357050
THOMAS BETH WOOD ET NOBLE ENERGY INC D8/15/2014 D.48 WV MARSHALL 844 464 1369582										
0085150019 UX NOBLE ENERGY INC 08/15/2014 0.48 WV MARSHALL 844 464 1369582			HOUL, ENENGI ING				ertrariet.		<u> </u>	
Q086805001 ROGER B ROSE ET UX NOBLE ENERGY INC 08/19/2014 135 WV MARSHALL 941 358 1357824		UX								
	Q086805001	ROGER B ROSE ET UX	NOBLE ENERGY INC	08/19/2014	135	wv	MARSHALL	841	358	1357824

Exhibit "A-2" HG Energy il Appalachia, LLC (Leases and Fee)

30K0988 NAE0347

Q086805003									
0086805003	RUTH ANN WALLACE ET		00 H 0 H 01 4					764	1967017
	VIR	NOBLE ENERGY INC	08/19/2014	135	wv	MARSHALL	841	364	1367827
Q086805006	ROBERT B THOMAS ET UX	NOBLE ENERGY INC	08/19/2014	135	wv	MARSHALL	842	28	1368131
Q086805010	JEAN CTHOMAS	NOBLE ENERGY INC	08/20/2014	135	w٧	MARSHALL	841	449	1367942
C086805005	RUTH E BASSETT MEADOWS ET VIR	NOBLE ENERGY INC	08/20/2014	135	wv	MARSHALL	842	38	1368136
	ELIZABETH A	NODLE ERENGT INC							
Q086805007	STRAUSBAUGH ET VIR	NOBLE ENERGY INC	08/20/2014	135	wv	MARSHALL	841	370	1367833
	JANET BLANKENSHIP ET								
Q086805009	VIR	NOBLE ENERGY INC	08/20/2014	135	WV	MARSHALL	841 844	368 131	1367830 1369335
Q083768031 Q081864053	JACK M FOREMAN JESSE A WILSON	NOBLE ENERGY INC NOBLE ENERGY INC	08/21/2014 08/23/2014	100.7 32.317	wv wv	MARSHALL MARSHALL	842	47	1368140
Q081864055	TROY T WILSON	NOBLE ENERGY INC	08/23/2014	32.317	WV	MARSHALL	842	51	1368144
Q081854056	ELLA J MCCARDLE ET VIR	NOBLE ENERGY INC	08/23/2014	32.317	WV	MARSHALL	842	55	1368146
0081864057	KIMBERLY S PIERSON ET	NOR FINERCY INC	08/23/2014	32.317	wv	MARSHALL	842	53	1368120
Q081864059	VIR BLAINE M SCHON ET UX	NOBLE ENERGY INC NOBLE ENERGY INC	08/25/2014	32.317	wv	MARSHALL	843	236	1368866
Q085150015	RONALD L NESTOR	NOBLE ENERGY INC	08/29/2014	0.48	WV	MARSHALL	842	347	1368586
Q085150016	KAREN L RIDENOUR ET UX	NOBLE ENERGY INC	08/29/2014	0.48	wv	MARSHALL	842	349	1368587
Q086805008	CYNTHIA P HOPKINS REVOCABLE TRUST UTA	NOBLE ENERGY INC	09/03/2014	135	wv	MARSHALL	841	366	1357828
Q081864054	APRIL D HOGAN ET VIR	NOBLE ENERGY INC	09/03/2014	32.317	wv	MARSHALL	842	49	1368143
Q085150017	CRYSTAL KOSKY ET VIR	NOBLE ENERGY INC	09/05/2014	0.48	WV	MARSHALL	842	351	1358588
Q087970006	LARRY W DUNLAP ET UX	NOBLE ENERGY INC	09/08/2014	1.826	WV	MARSHALL	845	17	1370410
	WEST VIRGINIA DEPARTMENT OF								
Q088417001	TRANSPORTATION	NOBLE ENERGY INC	09/09/2014	23.53	wv	MARSHALL	845	332	1370109
Q087970001	DAVID E RIEL	NOBLE ENERGY INC	09/09/2014	1.826	WV	MARSHALL	842	514	1368695
Q087970003	ALICE E DUNLAP	NOBLE ENERGY INC	09/09/2014	1.826	wv	MARSHALL	842	496	1368686
	PEGGIANN E MOSHER ET	NOBIE ENGLAN INC.	00/10/2014	24.6	wv	MARSHALL	842	508	1368692
Q074648004 Q074648002	VIR LOIS J LAND ET VIR	NOBLE ENERGY INC NOBLE ENERGY INC	09/10/2014	24.6	WV	MARSHALL	842	500	1368688
Q074548003	JAMES N OLIVER	NOBLE ENERGY INC	09/10/2014	24.6	wv	MARSHALL	842	502	1368689
Q074648005	JOHN E OLIVER ET UX	NOBLE ENERGY INC	09/10/2014	24.6	WV	MARSHALL	842	498	1368687
Q085150018	TERRY GRAY	NOBLE ENERGY INC	09/11/2014	0.48	WV_	MARSHALL	842	361	1368594
	PATRICIA ANN BELCH ET	NOBLE ENERGY INC	09/12/2014	1.826	wv	MARSHALL	842	504	1368690
Q087970002 Q087970004	VIR WILLIAM R DUNLAP	NOBLE ENERGY INC	09/12/2014	1.825	wv	MARSHALL	844	530	1369702
	LINDA DIANE BROWN ET								
Q087970005	VIR	NOBLE ENERGY INC	09/12/2014	1.826	wv	MARSHALL	844	522	1369698
Q083758034	JULIE SPRINGWATER	NOBLE ENERGY INC	09/17/2014	100.7	wv	MARSHALL	850	491	1372583
Q083768036	JACK M FOREMAN	NOBLE ENERGY INC	09/18/2014	100.7	wv	MARSHALL	850	503	1372589
Q083768039	MARY ELIZABETH VOLTZ ET VIR	NOBLE ENERGY INC	09/24/2014	100.7	wv	MARSHALL	850	648	1372811
Q083768033	REVA J KARD ET VIR	NOBLE ENERGY INC	09/24/2014	100.7	wv	MARSHALL	844	526	1369700
Q081864062	DINA A YOUTZ ET VIR	NOBLE ENERGY INC	09/27/2014	32.317	WV	MARSHALL	850	497	1372586
Q081864061	C RICHARD WILSON	NOBLE ENERGY INC	10/07/2014	32.317	wv	MARSHALL	850	493	1372584 1377698
Q083768043	ROY JOSEPH LEACH	NOBLE ENERGY INC	10/10/2014	100.7	wv	MARSHALL	859	487	13//096
Q074648006	CRISTI LANAGHAN ET VIR	NOBLE ENERGY INC	10/14/2014	24.6	wv	MARSHALL	846	327	1370567
Q074548007	JANET MILLER ET VIR	NOBLE ENERGY INC	10/14/2014	24.6	wv	MARSHALL	846	325	1370566
Q074548008	JOAN KIDD ET VIR	NOBLE ENERGY INC	10/14/2014	24.6	WV	MARSHALL	846	329	1370570
		NONCOURDER	10/14/2014	34.6	wv	MARSHALL	846	323	1370565
Q074648009	KENNETH E OLIVER ET UX LAWRENCE K OLIVER II ET	NOBLE ENERGY INC	10/14/2014	24.6	WV	MARSHALL	040	363	13/0305
Q074648011	UX	NOBLE ENERGY INC	10/14/2014	24.6	wv	MARSHALL	849	645	1372129
Q083768032	DOUGLAS E MILLER	NOBLE ENERGY INC	10/16/2014	100.7	WV	MARSHALL	844	520	1369697
Q083768035	JULIE SPRINGWATER	NOBLE ENERGY INC	11/07/2014	100.7	<u>wv</u>	MARSHALL	850	499	1372587
Q083768041	JACK M FOREMAN	NOBLE ENERGY INC	11/08/2014 11/19/2014	100.7 32.317	WV WV	MARSHALL	854 851	178 204	1375607 1373172
Q081864063	SUSAN J BURK ET VIR	NUDLE CALKOT INC	1413/2014	116.35	+- " "	1 146-191 BACT			
Q074648013	NICHOLAS A OLIVER ET UX	NOBLE ENERGY INC	11/20/2014	24.6	wv	MARSHALL	850	153	1372250
Q074648015	DEVIN J OLIVER	NOBLE ENERGY INC	11/20/2014	24.6	WV	MARSHALL	851	426	1373450
Q074648010	CHAD LOLIVER	NOBLE ENERGY INC	11/20/2014	24.6	WV	MARSHALL	849	649 155	1372132
Q074648012	JARED K KIDD	NOBLE ENERGY INC NOBLE ENERGY INC	11/25/2014 11/25/2014	24.6 24.6	wv wv	MARSHALL	<u>850</u> 851	424	1372251 1373449
Q074648014	JARCO K KIDO	MUDLE ENERGY INC	1.1/2.3/2014	£4.0	<u>+ ~~ ~</u>	Transfibill			
Q090332001	WILLIAM E MILLER ET UX	NOBLE ENERGY INC	12/09/2014	35,45	wv	MARSHALL	858	256	1376988
Q083768040	SCOTT C HARRIS ET UX	NOBLE ENERGY INC	12/12/2014	100.7	WV	MARSHALL	851	394	1373422
Q083768037	ANITA M MASON	NOBLE ENERGY INC	12/18/2014	100.7	wv	MARSHALL	851	5	1372816
0004360400	BONNIE IS CONFERN	NODI S ENERGY INC	12/10/2014	100.7		MARSHALL	850	646	1372810
Q083768038	BONNIE H GRISELL ET VIR	NOBLE ENERGY INC	12/18/2014	100,7	- wv	MARSHALL	000		
Q091220005	GEORGE EARNEST HENRY	NOBLE ENERGY INC	01/09/2015	1.269	wv	MARSHALL	863	214	1379364
	JODI ANN WILSON-								1
Q081864065	MADDOX ET VIR	NOBLE ENERGY INC	01/09/2015	32,317	WV_	MARSHALL	863	223 347	1379368 1374048
Q089614000 Q091220004	JUNE M MORRIS GEORGE E HENRY	NOBLE ENERGY INC NOBLE ENERGY INC	01/20/2015 01/20/2015	0.322	WV WV	MARSHALL	852	211	1379363
	CONNIE S HENRY	NOBLE ENERGY INC	01/22/2015	1.269	wv	MARSHALL	863	217	1379365
Q091220002	LIONEL E HENRY JR	NOBLE ENERGY INC	01/23/2015	1.269	WV	MARSHALL	853	220	1379366
		NOBLE ENERGY INC	01/23/2015	1.269	wv	MARSHALL	863	208	1379362
Q091220002 Q091220001 Q091220003	PAULA ANN HENRY		01/23/2015	1.269	wv wv	MARSHALL	865	250	1380536 1376990
Q091220002 Q091220001 Q091220003 Q091220006	BONNIE L WOOD	NOBLE ENERGY INC				1 MANUSCHART			
Q091220002 Q091220001 Q091220003 Q091220006 Q090307000	BONNIE L WOOD DAVID A BEYSER ET UX	NOBLE ENERGY INC NOBLE ENERGY INC	01/28/2015	0.2		MARSHALL	858	252	1376986
Q091220002 Q091220001 Q091220003 Q091220006	BONNIE L WOOD	NOBLE ENERGY INC		0.2	wv wv	MARSHALL MARSHALL			
Q091220002 Q091220001 Q091220003 Q091220006 Q090307000 Q090625000	BONNIE L WOOD DAVID A BEYSER ET UX CRYSTAL B DARRAH	NOBLE ENERGY INC NOBLE ENERGY INC NOBLE ENERGY INC NOBLE ENERGY INC	01/28/2015 02/03/2015 02/03/2015	1.726 0.85	wv wv	MARSHAUL	858 853	252 314	1376986 1374598
Q091220002 Q091220001 Q091220003 Q051220006 Q050307000 Q050525000 Q050525000 Q050050000 Q050050000	BONNIE L WOOD DAVID A BEYSER ET UX CRYSTAL B DARRAH STEVEN LLOYD ET UX JOSHUA DAVID HARTLEY	NOBLE ENERGY INC NOBLE ENERGY INC NOBLE ENERGY INC NOBLE ENERGY INC NOBLE ENERGY INC	01/28/2015 02/03/2015 02/03/2015 02/05/2015	1.726 0.85 0.886	wv wv wv	MARSHAU, MARSHAU	858 853 853	252 314 318	1376986 1374598 1374602
Q091220002 Q091220001 Q091220003 Q091220006 Q091220006 Q09120006 Q090080000 Q090080000	BONNIE L WOOD DAVID A BEYSER ET UX CRYSTAL B DARRAH STEVEN LLOYD ET UX	NOBLE ENERGY INC NOBLE ENERGY INC NOBLE ENERGY INC NOBLE ENERGY INC	01/28/2015 02/03/2015 02/03/2015	1.726 0.85	wv wv	MARSHAUL	858 853	252 314	1376986 1374598
Q091220002 Q09122003 Q09122003 Q09122003 Q09122006 Q090357000 Q090625000 Q090625000 Q090080000 Q087970019 Q091280000	BONNIE L WOOD DAVID A BEYSER ET UX CRYSTAL B DARRAH STEVEN LLOYD ET UX JOSHUA DAVID HARTLEY BARBARA ANDERSON	NOBLE ENERGY INC NOBLE ENERGY INC NOBLE ENERGY INC NOBLE ENERGY INC NOBLE ENERGY INC NOBLE ENERGY INC	01/28/2015 02/03/2015 02/03/2015 02/05/2015 02/05/2015	1.726 0.85 0.886 0.48	wv wv wv	MARSHALL MARSHALL MARSHALL	858 853 853 860	252 314 318 498	1376986 1374598 1374602 1378209
Q091220002 Q091220001 Q091220006 Q091220006 Q090625000 Q090625000 Q090625000 Q091280000 Q091280000 Q091280000	BONNIE LWOOD DAVID A BEYSER ET UX CRYSTAL B DARRAH STEVEN LLOYD ET UX JOSHUA DAVID HARTLEY BARBARA ANDERSON MARTHA FRANCES ULCAK	NOBLE ENERGY INC NOBLE ENERGY INC NOBLE ENERGY INC NOBLE ENERGY INC NOBLE ENERGY INC NOBLE ENERGY INC NOBLE ENERGY INC	01/28/2015 02/03/2015 02/03/2015 02/05/2015	1.726 0.85 0.886	wv wv wv	MARSHAU, MARSHAU	858 853 853	252 314 318	1376986 1374598 1374602
Q091220002 Q09122003 Q09122003 Q09122003 Q09122006 Q090357000 Q090625000 Q090625000 Q090080000 Q087970019 Q091280000	BONNIE L WOOD DAVID A BEYSER ET UX CRYSTAL B DARRAH STEVEN LLOYD ET UX JOSHUA DAVID HARTLEY BARBARA ANDERSON	NOBLE ENERGY INC NOBLE ENERGY INC NOBLE ENERGY INC NOBLE ENERGY INC NOBLE ENERGY INC NOBLE ENERGY INC	01/28/2015 02/03/2015 02/03/2015 02/05/2015 02/05/2015 02/05/2015	1.726 0.85 0.886 0.48 1.68	wv wv wv wv	MARSHALL MARSHALL MARSHALL MARSHALL	858 853 853 860 858 858	252 314 318 498 315 317	1376986 1374598 1374602 1378209 1377177 1377182
Q091220002 Q091220001 Q091220006 Q091220006 Q090625000 Q090625000 Q090625000 Q091280000 Q091280000 Q091280000	BONNIE LWOOD DAVID A BEYSER ET UX CRYSTAL B DARRAH STEVEN LLOYD ET UX JOSHUA DAVID HARTLEY BARBARA ANDERSON MARTHA FRANCES ULCAK	NOBLE ENERGY INC NOBLE ENERGY INC NOBLE ENERGY INC NOBLE ENERGY INC NOBLE ENERGY INC NOBLE ENERGY INC NOBLE ENERGY INC	01/28/2015 02/03/2015 02/03/2015 02/05/2015 02/05/2015 02/05/2015	1.726 0.85 0.886 0.48 1.68	wv wv wv wv	MARSHALL MARSHALL MARSHALL MARSHALL	858 853 853 860 858	252 314 318 498 315	1376986 1374598 1374602 1378209 1377177

Exhibit "A-2" HG Energy II Appalachia, LLC (Leases and Fee)

100K0988 PAE0348

	SOUTHWESTERN GUIDE								
0090391002	DOGS INC	NOBLE ENERGY INC	02/10/2015	1.68	WV	MARSHALL	858 857	265 595	1376994
Q090391005	COURTNEY D HALL	NOBLE ENERGY INC	02/10/2015	1.68	wv	MARSHALL	85/	-580	13/8369
Q085150021	DONNA S DIMARCO ET VIR	NOBLE ENERGY INC	02/12/2015	0.48	wv	MARSHALL	859	502	1377708
Q085150020	ANNA LEE HAKR	NOBLE ENERGY INC	02/12/2015	0.48	WV	MARSHALL	859	498	1377706
Q085150022	CLARENCE BURGE ET UX	NOBLE ENERGY INC	02/12/2015	0.48		MARSHALL	860	504	1378212
000000000		NOBLE ENERGY INC	02/14/2015	100.7	wv	MARSHALL	860	535	1378222
Q083768044	LESLIE ANN BLYTHE ET VIR	NUBLE ENERGY INC.	04/14/2015	100.7	WY.	MANSHALL	- 000	335	
Q083768049	MCWHORTER ET AL	NOBLE ENERGY INC	02/14/2015	100.7	wv	MARSHALL	860	529	1378220
Q091091000	RICHARD HYER ET UX	NOBLE ENERGY INC	02/18/2015	2.28	wv	MARSHALL	859	500	1377707
C090391001	H JAY ULBRICH	NOBLE ENERGY INC	02/19/2015	1.68	wv	MARSHALL	858	258	1376989
	MARILYN ULBRICH		an lea mart	4.50				254	1376987
Q090391006	CHALMERS ET VIR BLYE ULBRICH JENSCHKE	NOBLE ENERGY INC	02/19/2015	1.68	wv	MARSHALL	858		13/090/
0090391010	ETVIR	NOBLE ENERGY INC	02/19/2015	1.68	wv	MARSHALL	858	323	1377188
Q090391013	BRYCE E ULBRICH ET UX	NOBLE ENERGY INC	02/19/2015	1,68	wv	MARSHALL	860	501	1378211
0090391012	ROBERT LEE SMITH ET UX	NOBLE ENERGY INC	02/19/2015	1.68	wv	MARSHALL	859	504	1377709
Q090391009	JUSTIN SMITH	NOBLE ENERGY INC	02/19/2015	1.68	wv	MARSHALL	858	321	13//10/
Q083768042	VIR	NOBLE ENERGY INC	02/26/2015	100.7	wv	MARSHALL	860	523	1378218
Q090332003	PATTY BERISFORD ET VIR	NOBLE ENERGY INC	02/27/2015	70.45	wv	MARSHALL	860	555	1378228
	LORETTA JEAN RIGGLE ET								
0090332002	VIR ROBERT RANDOLPH	NOBLE ENERGY INC	02/27/2015	70.45	wv	MARSHALL	860	538	1378223
Q090332007	WOODBURN ET UX	NOBLE ENERGY INC	02/27/2015	70.45	wv	MARSHALL	860	568	1378234
Q083768050	LEROY MILLER	NOBLE ENERGY INC	03/04/2015	100.7	WV	MARSHALL	860	532	1378221
Q083768047	REBECCA L CULLEN ET VIR	NOBLE ENERGY INC	03/07/2015	100.7	_wv	MARSHALL	860	558	1378229
0003260040	FRANCES E RUTLEDGE ET	NORI E CHERON INC	03/07/2015	100.7	wv	MARSHALL	860	513	1378215
Q083768048 Q083768052	STEVEN POND ET UX	NOBLE ENERGY INC NOBLE ENERGY INC	03/07/2015 03/08/2015	100.7	wv	MARSHALL	860	513	1378236
				1			l		
Q083768046	GREGORY S MILLER ET UX	NOBLE ENERGY INC	03/12/2015	100.7	wv	MARSHALL	850	<u>5</u> 17	1378216
					1				
Q083758055	HEATHER D MALO ET VIR TIMOTHY HOWARD	NOBLE ENERGY INC	03/12/2015	100.7	wv	MARSHALL	866	336	1380976
Q083758054	MANCHEGO	NOBLE ENERGY INC	03/12/2015	100.7	wv	MARSHALL	873	104	1386326
0,03100004	MURIELANNE MILLER ET					THE REAL PROPERTY OF			
Q083758094	VIR	NOBLE ENERGY INC	03/14/2015	168	wv	MARSHALL	860	541	1378224
	MURIELANNE MILLER ET								
Q083768045	VIR	NOBLE ENERGY INC	03/14/2015	100.7	WV	MARSHALL	860	545	1378225
Q083768053 Q091288001	IAN KIPP HAGEMANN PATRICIA Y DARRAH	NOBLE ENERGY INC NOBLE ENERGY INC	03/16/2015 03/17/2015	100.7	wv wv	MARSHALL MARSHALL	860	520 549	1378217 1378226
(091200001	PATRICIA DARMAN	NOBLE ENERGY INC	03/11/2013	3.001		manande			10/0220
Q091288004	STANLEY DARRAH ET UX	NOBLE ENERGY INC	03/17/2015	3.081	wv	MARSHALL	860	571	1378235
Q091288006	RICHARD DARRAH	NOBLE ENERGY INC	03/17/2015	3.081	w	MARSHALL	850	562	1378231
Q083768084	CLARK D CHASE ET UX	NOBLE ENERGY INC	03/19/2015	100.7	WV .	MARSHALL	878	357	1390931
Q091953000 Q091288002	PATRICIA Y DARRAH DAVID A TAKACH ET UX	NOBLE ENERGY INC	03/23/2015 03/24/2015	2.37	wv_	MARSHALL MARSHALL	860	552	<u>1378227</u> 1378213
093208002	DONNA L SIDIROPOLIS ET	NODE LITENST INC	05/24/2015	5.001		APROVACE.			
Q091288005	VIR	NOBLE ENERGY INC	03/24/2015	3.081	wv	MARSHALL	860	510	1378214
			1						
Q083768093	DAVID LEE EVANS JR ET UX	NOBLE ENERGY INC	03/25/2015	168	wv	MARSHALL	864	180	1379920
Q083768051	DAVID LEE EVANS JR ET UX	NOBLE ENERGY INC	03/25/2015	100.7	wv	MARSHALL	864	187	1379923
Q091288003	RICHARD MORGAN	NOBLE ENERGY INC	03/31/2015	3.081	wv	MARSHALL	860	565	1378232
	JOSEPH H JACKSON JR ET								
Q091664000	UX	NOBLE ENERGY INC	04/04/2015	0.5	wv	MARSHALL	860	526	1378219
Q076872007	TRACY M KESTERSON	NOBLE ENERGY INC	04/10/2015	2,198	WV	MARSHALL	860	579 577	1378238 1378237
Q091524003 Q091524001	TRACY M KESTERSON DEBRA HARTLEY ET VIR	NOBLE ENERGY INC NOBLE ENERGY INC	04/10/2015 04/14/2015	2	wv	MARSHALL	860 862	251	1378237
	MATTHEW V CONNER ET			[<u>-</u>	<u> </u>		-		
0091524002	UX	NOBLE ENERGY INC	04/14/2015	2	w	MARSHALL	862	253	1378749
	ANGELA CRAWFORD ET			- I	1				1070-104
0091524004	VIR IMALEE LLOYD ET VIR	NOBLE ENERGY INC	04/14/2015	2	wv	MARSHALL MARSHALL	862 862	255 257	1378750 1378751
Q091524005	MELISSA MILLER GIBSON	NOBLE ENERGY INC		<u> </u>		THE REAL PROPERTY OF		<u> </u>	
Q083768054	ET VIR	NOBLE ENERGY INC	04/22/2015	100.7	wv	MARSHALL	869	100	1382833
	WOODLAND HILL CHURCH				1		<u> </u>		
Q091576000	OF GOD	NOBLE ENERGY INC	04/25/2015	0.38	wv_	MARSHALL	864	183	1379921
Q091633000	ROBERT W RIGGENBACH JR ET UX	NOBLE ENERGY INC	04/27/2015	14.222	wv	MARSHALL	864	185	1379922
4031033000	RAYMOND K MILLER ET			Andle	<u> ""</u> −			<u> </u>	
0092567000	UX	NOBLE ENERGY INC	05/05/2015	1.722	wv	MARSHALL	866	340	1380977
			[
Q091960000	WEST VIRGINIA DIVISION OF NATURAL RESOURCES	NOBLE ENERGY INC	05/07/2015	134.14	wv	MARSHALL	865	558	1380535
Q091960000 Q083768098	RODNEY F PETERSON	NOBLE ENERGY INC	05/07/2015	134.14	wv	MARSHALL	870	330	1384207
Q083768056	RODNEY F PETERSON	NOBLE ENERGY INC	05/11/2015	100.7	wv	MARSHALL	866	342	1380978
Q083768062	HAROLD B CROW ET UX	NOBLE ENERGY INC	05/19/2015	100.7	ŴV	MARSHALL	869	102	1382834
0000700070	BICHADD C MINISTER	NODI F CHERCY INC	DEMOCRAT	100-	wv	MARSHALL	869	58	1382832
Q083768059 Q083768063	RICHARD S MULLEN ET UX BRIAN K CROW	NOBLE ENERGY INC	05/19/2015 05/21/2015	100.7		MARSHALL MARSHALL	869	98 104	1382832
Q092215000	DAVID D DANIELS ET UX	NOBLE ENERGY INC	05/22/2015	1.369	WV_	MARSHALL	869	354	1383138
Q083768060	JAMES B CROW ET UX	NOBLE ENERGY INC	05/22/2015	100.7	WV	MARSHALL	869	108	1382837
Q083768061	GREGORY S CROW	NOBLE ENERGY INC	05/22/2015	100.7	wv	MARSHALL	869	106	1382835
Q083768065	DAVID C MULLEN ET UX	NOBLE ENERGY INC	05/25/2015	1.00.7	wv.	MARSHALL	869	358	1383142
Q083768057	PRISCILLA ANN MILLER HADEN	NOBLE ENERGY INC	05/27/2015	100.7	wv	MARSHALL	873	545	1387040
	SHRINERS HOSPITALS FOR	HOUSE LITENCE INC.			† <u>"'</u>		1	<u> </u>	
Q090391014	CHILDREN	NOBLE ENERGY INC	05/27/2015	1.68	wv	MARSHALL	878	352	1390928
Q083768058	DANIEL D HOBBS ET UX	NOBLE ENERGY INC	05/29/2015	100.7	wv	MARSHALL	873	543	1387038
0000000	KATH CT-1 LIGAT - LIGAT	NODI E CHICAGO CHICA	of homes			MARSHALL	869	356	1383141
Q083768065 Q083768070	KATHLEEN HOBBS YOUNG	NOBLE ENERGY INC NOBLE ENERGY INC	05/30/2015 06/15/2015	100.7	wv wv	MARSHALL	869	355	1383141 1386336
	FOR STRUCTURE FOR THE			1 ·····	<u> </u>			<u> </u>	
Q083768071	BARBARA L VOGLER ET VIR	NOBLE ENERGY INC	06/15/2015	100.7	wv	MARSHALL	873	112	1386334
000/1									

Exhibit "A-2" KG Energy II Appalachia, LLC (Leases and Fee)

100K0988 PAGE0349

Q083768095	KATHLEEN A SULLIVAN ET VIR	NOBLE ENERGY INC	06/16/2015	168	wv	MARSHALL	870	364	1384
0083768096	FRANCIS F FISCHER ET UX	NOBLE ENERGY INC	06/16/2015	168	wv	MARSHALL	870	366	1384
Q083768097	DENNIS FISCHER ET UX	NOBLE ENERGY INC	06/16/2015	168	wv	MARSHALL	870	358	1384
Q083768103	NORA C POWDERLY	NOBLE ENERGY INC	06/16/2015	168	wv	MARSHALL	873	83	1386
Q093178000	CATHERINE P RINE	NOBLE ENERGY INC	06/16/2015	0.13	wv	MARSHALL	871	490	1384
0083768057	DENNIS FISCHER ET UX	NOBLE ENERGY INC	06/16/2015	100.7	wv	MARSHALL	871	360	1384
	KATHLEEN A SULLIVAN ET	HOULE ENERGY MC	00/10/2013		- •••	MARSHALL	<u> </u>	300	1. 1304
Q083768068	VIR	NOBLE ENERGY INC	06/16/2015	100.7	wv	MARSHALL	870	362	1384
Q083768069	FRANCIS F FISCHER ET UX	NOBLE ENERGY INC	06/16/2015	100.7		1410001411	074		
Q083768076	NORA C POWDERLY	NOBLE ENERGY INC	06/16/2015 06/16/2015	100.7	WV.	MARSHALL	871 873		1384 1386
	ANTHONY T POWDERLY ET		1 00/10/2025		- "' -	WOULDIVILL			- 2001
Q083768109	UX	NOBLE ENERGY INC	06/20/2015	168	wv	MARSHALL	878	358	1390
0083768080	ANTHONY T POWDERLY ET	NOBLE ENERGY INC	05/20/2015	100.7	14.07	MADEMALL	070	263	1390
Q083768104	EUGENIA A KERR	NOBLE ENERGY INC	06/20/2015	100.7	WV	MARSHALL	878	363	
			06/24/2015	158	WV		873	120	1386
Q083768105	MARY F WEILAND	NOBLE ENERGY INC	06/24/2015	168	wv	MARSHALL	873	126	1386
Q083758073	EUGENIA A KERR	NOBLE ENERGY INC	06/24/2015	100.7	WV	MARSHALL	873	118	1386
Q083758078	MARY F WEILAND	NOBLE ENERGY INC	05/24/2015	100.7	WV	MARSHALL	873	124	1386
0083768100	KARRIET C HERMAN ET	NOBLE ENERGY INC	06/29/2015	158	wv	MARSHALL	873	122	1386
	HARRIET C HERMAN ET				1		1		
Q083758072	VIR EDWARD P POWDERLY ET	NOBLE ENERGY INC	06/29/2015	100.7	wv	MARSHALL	873	116	1386
Q083758102	UX	NOBLE ENERGY INC	06/30/2015	168	wv	MARSHALL	873	85	1386
0000300000	EDWARD P POWDERLY ET						[1
Q083768075	UX JANE H BARNSTEINER ET	NOBLE ENERGY INC	06/30/2015	100,7	wv	MARSHALL	873	91	1386
0083768106	UX	NOBLE ENERGY INC	07/06/2015	168	wv	MARSHALL	873	132	1386
0083768074	JANE H BARNSTEINER ET UX	NOBLE ENERGY INC	07/06/2015	100.7	wv	MARSHALL	873	93	1386
4003700074	NORMAN GALE JOHNSON	HOULE ENERGY INC	0//00/2015			WARSHALL	0/3	33	
Q095637000	ET UX	NOBLE ENERGY INC	07/07/2015	1.255	wv	MARSHALL	878	370	1390
	GRANDVIEW-DOOLIN]	[
0095122000	PUBLIC SCHOOL SERVICE DISTRICT	NOBLE ENERGY INC	07/08/2015	0.23	wv	MARSHALL	873	107	1386
Q083768099	EILEEN T POWDERLY	NOBLE ENERGY INC							
0083768077	EILEEN T POWDERLY	NOBLE ENERGY INC	07/10/2015 07/10/2015	108.7	wv wv	MARSHALL MARSHALL	873	81 87	1386
Q083768101		NOBLE ENERGY INC			-		873	8/	1385
Q083768101	JAMES E HERMAN JAMES E HERMAN	NOBLE ENERGY INC	07/18/2015 07/18/2015	168	wv wv	MARSHALL MARSHALL	873	128	1386
-c3/90/3	ACTIVITY E CENTRAL	HANNEL ENERGY INL	01/10/2013	100.7	- ww	mananALL	8/3		1386
0091524006	WILLIAM R LEVASSEUR JR	NOBLE ENERGY INC	07/22/2015	2	wv	MARSHALL	873	101	1386
0083768108	JAMES T SCHOLL	NOBLE ENERGY INC	07/24/2015	168	WV	MARSHALL	878	365	1390
Q083768110	SHARON LSCHOLL	NOBLE ENERGY INC	07/24/2015	168	WV	MARSHALL	878	36	1390
Q083768081	SHARON LISCHOLL	NOBLE ENERGY INC	07/24/2015	100.7	WV.	MARSHALL	878	379	1390
Q083768082	JAMES T SCHOLL	NOBLE ENERGY INC	07/24/2015	100.7	W٧	MARSHALL	878	376	1390
Q083768107	ANNE GALBALLY ET VIR	NOBLE ENERGY INC	07/28/2015	168	wv	MARSHALL	878	373	1390
Q083768083	ANNE GALBALLY ET VIR	NOBLE ENERGY INC	07/28/2015	100.7	wv	MARSHALL	878	354	1390
Q091524007	TOM KROL ET UX	NOBLE ENERGY INC	07/30/2015	2	wv	MARSHALL	873	98	1386
Q083768114	MARY S SCHOLL	NOBLE ENERGY INC	07/31/2015	168	wv	MARSHALL	890	572	1401
0000000000									
Q083768116	SUSANNE S QUARTERMAN	NOBLE ENERGY INC	07/31/2015	168	- wv	MARSHALL	890	606	1401
Q091524008	ET VIR	NOBLE ENERGY INC	07/31/2015	2	wv	MARSHALL	873	95	1386
Q083768088	MARY S SCHOLL	NOBLE ENERGY INC	07/31/2015	100.7	wv	MARSHALL	890	569	1401
Q083758090	SUSANNE S QUARTERMAN	NOBLE ENERGY INC	07/31/2015	100.7	wv	MARSHALL	890	560	1401
0003769115	BRIAN P POWDERLY ET UX	NOBLE ENERGY INC.	00040015	167					
Q083768115	BRIANT FOWSERLTET OA	NOBLE ENERGY INC	08/24/2015	168	wv	MARSHALL	890	566	1401
Q083768089	BRIAN P POWDERLY ET UX	NOBLE ENERGY INC	08/24/2015	100.7	wv	MARSHALL	890	563	1401
Q083768111	BRIDGET A POWDERLY	NOBLE ENERGY INC	09/03/2015	168	wv	MARSHALL	881	26	1392
Q083768085	BRIDGET A POWDERLY	NOBLE ENERGY INC	09/03/2015	100.7	WV	MARSHAU.	881	29	1392
Q083768112	NORA K POWDERLY	NOBLE ENERGY INC	09/08/2015	168	ŴV	MARSHALL	881	32	1392
Q083768086	NORA K POWDERLY	NOBLE ENERGY INC	09/08/2015	100.7	WV	MARSHALL	881	23	1392
Q096159000	MARTHA F POWELL	NOBLE ENERGY INC	09/28/2015	1.435	WV	MARSHALL	881	21	1392
0097423000	ROBERT L HENRY JR ET AL	NOBLE ENERGY INC	10/04/2015	0.906	wv	MARSHALL	890	, 613	1401
Q083768113	KEVIN M POWDERLY	NOBLE ENERGY INC	10/08/2015	168	_ WV	MARSHALL	890	515	1401
Q083768087	KEVIN M POWDERLY	NOBLE ENERGY INC	10/08/2015	100.7	wv	MARSHALL	890	518	1401
Q097976006	VICTORIA A PAKROVSKY	NOBLE ENERGY INC	10/31/2015	11 6345	4.87	MADELLALI	800	599	1401
0000/5/5000	ET VIR	NUDLE ENERGY INC	10/31/2012	11.4215	wv	MARSHALL	890	299	1401
Q097975005	MARJORIE B KIDD ET VIR	NOBLE ENERGY INC	11/05/2015	11.4215	wv	MARSHALL	890	596	1401
Q097976001	SARA B ANDERSON ET VIR	NOBLE ENERGY INC	11/17/2015	11.4215	wv	MARSHALL	890	310	1401
Q097976004	LORNA MARIE LEW	NOBLE ENERGY INC	12/08/2015	11.4215	wv	MARSHALL	890	602	1401
Q097976007	CHARLES EDWIN BLUE IV	NOBLE ENERGY INC	02/12/2016	11.4215	wv	MARSHALL	890	316	1401
Q074648001	WILLIAM N ROUPE ET UX	NOBLE ENERGY INC	02/21/2013	71.051	wv	MARSHALL	792	603	1341
Q074648001	WILLIAM N ROUPE ET UX	NOBLE ENERGY INC	02/21/2013	71.051	wv	MARSHALL	792	603	1341
	JUNE MORRIS	NOBLE ENERGY INC	08/01/2013	12.485	wv	MARSHALL	808	301	1351
Q078626003	JUNE MORRIS	NOBLE ENERGY INC	08/01/2013	12.485	wv	MARSHALL	808	301	1351
Q078626003 Q078626003	NANCY L SNYDER	NOBLE ENERGY INC	08/14/2013	14.485	wv wv	MARSHALL MARSHALL	808	309	1351 1351
Q078626003 Q078626003 Q078626004			08/14/2013	14.485	ww/	MARGHALL	808	309	1351
Q078626003 Q078626003	NANCY L SNYDER	NOBLE ENERGY INC					000	303	1351
Q078626003 Q078626003 Q078626004		NOBLE ENERGY INC	08/16/2013	14.485	wv_	MARSHALL	808	- 305	
Q078626003 Q078626003 Q078626004 Q078626004 Q078626002	NANCY L SNYDER KENNETH R MORRIS ET UX	NOBLE ENERGY INC							1251
Q078626003 Q078626003 Q078626004 Q078626004	NANCY L SNYDER	NOBLE ENERGY INC	08/16/2013	14.485	wv	MARSHALL	808 808 808	303 305	
Q078626003 Q078626003 Q078626004 Q078626004 Q078626002 Q078626002 Q078626002 Q078626002	NANCY L SNYDER KENNETH R MORRIS ET UX KENNETH R MORRIS ET UX JANICE R CROOK ET VIR	NOBLE ENERGY INC NOBLE ENERGY INC NOBLE ENERGY INC	08/16/2013 08/20/2013	14.485 14.485	wv wv	MARSHALL MARSHALL	808 808	303 305	1351
Q078626003 Q078626004 Q078626004 Q078626004 Q078626002 Q078626002 Q078626002 Q078626005 Q078626005	NANCY L SNYDER KENNETH R MORRIS ET UX KENNETH R MORRIS ET UX JANICE R CROOK ET VIR JANICE R CROOK ET VIR	NOBLE ENERGY INC NOBLE ENERGY INC NOBLE ENERGY INC NOBLE ENERGY INC	08/16/2013 08/20/2013 08/20/2013	14.485 14.485 14.485	wv wv wv	MARSHALL MARSHALL MARSHALL	808 808 808	303 305 305	1351 1351
Q078626003 Q078626003 Q078626004 Q078626004 Q078626002 Q078626002 Q078626002 Q078626002	NANCY L SNYDER KENNETH R MORRIS ET UX KENNETH R MORRIS ET UX JANICE R CROOK ET VIR JANICE R CROOK ET VIR WANDA MAE BLAKE	NOBLE ENERGY INC NOBLE ENERGY INC NOBLE ENERGY INC	08/16/2013 08/20/2013	14.485 14.485	wv wv	MARSHALL MARSHALL	808 808	303 305	1351 1351
Q078626003 Q078626004 Q078626004 Q078626004 Q078626002 Q078626002 Q078626002 Q078626005 Q078626005	NANCY L SNYDER KENNETH R MORRIS ET UX KENNETH R MORRIS ET UX JANICE R CROOK ET VIR JANICE R CROOK ET VIR	NOBLE ENERGY INC NOBLE ENERGY INC NOBLE ENERGY INC NOBLE ENERGY INC	08/16/2013 08/20/2013 08/20/2013	14.485 14.485 14.485	wv wv wv	MARSHALL MARSHALL MARSHALL	808 808 808	303 305 305	1351 1351 1351 1351 1374

Exhibit "A-2" HG Energy II Appelachia, LLC (Leases and Fee)

100K0988 PME0350

0088417003	JOAN JANE PARSONS ET				T				r
	VIR	NOBLE ENERGY INC	02/03/2015	26.062	WV	MARSHALL	859	506	1377710
Q088417004	IDA L CAMPBELL	NOBLE ENERGY INC	02/03/2015	26.062	WV	MARSHALL	859	496	1377704
	HARRIET C VENTURA ET								
Q083768091	VIR	NOBLE ENERGY INC	02/18/2016	268.7	wv	MARSHALL	894	541	1403682
	HARRIET C VENTURA ET								1100002
Q083768091	VIR	NOBLE ENERGY INC	02/18/2016	268.7	wv	MARSHALL	894	541	1403682
	CSX TRANSPORTATION								2403002
Q095360000	INC	NOBLE ENERGY INC	08/05/2015	28.574	wv	MARSHALL	879	251	1391401
	GENEVA A BASSETT				1		0.2		2002
CVX918645	SANCHEZ	CHEVRON U.S.A., INC	06/20/2012	133.601	ww	MARSHALL	814	399	1354110
	GENEVA BASSETT					in a de la dec	42.7		1354110
CVX920045	SANCHEZ	CHEVRON U.S.A., INC	10/26/2013	1.399	wv	MARSHALL	813	593	1353969
CVX947094	LOIS ZWOLENSKY-SFX	CHEVRON U.S.A., INC	11/02/2016	98,819	wv	MARSHALL	899	476	1411786
CVX946510	NICOLE GATTS-SFX	CHEVRON U.S.A., INC	11/02/2016	98.819	wv	MARSHALL	899	470	1411784
					1				
CVX936053	LLOYD C. ARNOLD ET UX	CHEVRON U.S.A., INC.	10/14/2014	317,467	wv	MARSHALL	864	39	1379825
CVX936589	LLOYD C. ARNOLD	CHEVRON U.S.A., INC.	11/13/2014	6.74	wv	MARSHALL	863	511	1379748
						(1971)-TIPUL		341	13/3/48
CVX936591	CHARLES W. MILLER ET UX	CHEVRON U.S.A., INC.	11/19/2014	6.74	wv	MARSHALL	861	595	1378411
CVX939752	LLOYD C ARNOLD ET UX	CHEVRON U.S.A., INC.	02/13/2015	18.854	WV	MARSHALL	915	582	1422075

				Mineral Fee	i		1		
Fee Number	Original Grantor	Original Grantee	Effective Date	Gross Acres	State	County	Book	Page	inst. No.
		CONSOLIDATION COAL			1				1
0097217000	MILLER, ADAM & MARY	COMPANY	01/05/1956	3.59	wv	MARSHALL	311	333	
	LOUCKS, CHARLES H;	1							
	KEISTER, FENTON O, JR, ET						[{	
624061	AL	COMPANY	08/17/1950	2817.784	WV	MARSHALL	273	326	
		CONSOLIDATION COAL					ļ		
624074	GATTS, ALICE	COMPANY	01/09/1952	76.28	WV	_ MARSHALL	282	394	
	GATTS, LLOYD Q & MARY	CONSOLIDATION COAL							
624083	WOLFE	COMPANY	01/01/1953	132,2	wv	MARSHALL	290	94	
	COX, HANNAH O & J	CONSOLIDATION COAL							
524081	FRANK	COMPANY	01/01/1953	36,96	wv	MARSHALL	290	110	
	GATTS, ELIZABETH R J &	CONSOLIDATION COAL							
624080	HARLEY	COMPANY	01/01/1953	21.67	WV ·	MARSHALL	290	97	
	WOLFE, BLAINE & VIVIAN	CONSOLIDATION COAL							
Q097216000	ETAL	COMPANY	01/24/1956	1.775	WV	MARSHALL	312	100	
		CONSOLIDATION COAL							
624150	RINE, G W & BESSIE J	COMPANY	04/09/1956	98.01	WV	MARSHALL	313	200	
		CONSOLIDATION COAL							
624145	MILLER, LESTER ET AL	COMPANY	01/07/1957	82.68	WV	MARSHALL	319	326	
		CONSOLIDATION COAL							
624146	CHIO POWER COMPANY	COMPANY	04/30/1957	93.89	wv	MARSHALL	321	319	
	1								
	HOWE, NEVA J; LANDERS,	CONSOLIDATION COAL							
624302	LENA M & RICHARD O	COMPANY	01/30/1958	248.21	WV	MARSHALL	328	275	
	WOLFF, DELBERT & HELEN	CONSOLIDATION COAL							
624160	ET AL	COMPANY	03/27/1967	136.587	wv	MARSHALL	390	167	
	FRANK, ALICE LEONA &	CONSOLIDATION COAL							
624169	BEN	COMPANY	01/21/1972	38,48	WV	MARSHALL	425	232	
	EDWARD DOUGLAS GUIRE								
041111		CNX LAND RESOURCES INC	09/19/2007	248.6	wv	MARSHALL	663	91	121423
	COLUMBIAN CHEMICALS							• .	
041112		CNX LAND RESOURCES INC	12/07/2009	704.035	WV	MARSHALL	691	363	1278968
-	JOE PAUL WELLMAN ET								
Q090236002	UX	NOBLE ENERGY INC	08/05/2014	2	wv	MARSHALL	842	516	136869
	TROMAS DANIEL BLUE ET								
0099899000	UX	NOBLE ENERGY INC	04/17/2016	11.4215	WV	MARSHALL	898	584	1410657

Marshall County Jan Pest, Clerk Instrument 1443137 07/19/2018 © 02:57:34 PM AGREEMENT Book 988 © Page 286 Pages Recorded 65 Recording Cost \$ 77.00

. . ____

STATE OF WEST VIRGINIA, MARSHALL COUNTY, SCT.:

I, JAN PEST, Clerk of the County Commission of said County, do hereby certify that the annexed writing, bearir
date on the 15t day of Qully, 2018, was presented for and by me, admitted to record in my office upon
date on the 15^{1} day of 11^{1} , 20^{18} , was presented for and by me, admitted to record in my office upon the above certificate as to the parties therein named this 10^{16} day of 9^{11} , 20^{18} at 2.57 o'clock 16 M TESTE: $_{10}$ $_{10}$ $_{10}$ $_{10}$ $_{10}$ $_{10}$ $_{10}$ $_{10}$ $_{10}$ $_{10}$ $_{10}$ $_{10}$ $_{10}$ $_{10}$ $_{10}$ $_{10}$ $_{10}$ $_{10}$ $_{10}$ $_{10}$ $_{10}$ $_{10}$ $_{10}$ $_{10}$ $_{10}$ $_{10}$ $_{10}$ $_{10}$ $_{10}$ $_{10}$ $_{10}$ $_{10}$ $_{10}$ $_{10}$ $_{10}$ $_{10}$ $_{10}$ $_{10}$ $_{10}$ $_{10}$ $_{10}$ $_{10}$ $_{10}$ $_{10}$ $_{10}$ $_{10}$ $_{10}$ $_{10}$ $_{10}$ $_{10}$ $_{10}$ $_{10}$ $_{10}$ $_{10}$ $_{10}$ $_{10}$ $_{10}$ $_{10}$ $_{10}$ $_{10}$ $_{10}$ $_{10}$ $_{10}$ $_{10}$ $_{10}$ $_{10}$ $_{10}$ $_{10}$ $_{10}$ $_{10}$ $_{10}$ $_{10}$ $_{10}$ $_{10}$ $_{10}$ $_{10}$ $_{10}$ $_{10}$ $_{10}$ $_{10}$ $_{10}$ $_{10}$ $_{10}$ $_{10}$ $_{10}$ $_{10}$ $_{10}$ $_{10}$ $_{10}$ $_{10}$ $_{10}$ $_{10}$ $_{10}$ $_{10}$ $_{10}$ $_{10}$ $_{10}$ $_{10}$ $_{10}$ $_{10}$ $_{10}$ $_{10}$ $_{10}$ $_{10}$ $_{10}$ $_{10}$ $_{10}$ $_{10}$ $_{10}$ $_{10}$ $_{10}$ $_{10}$ $_{10}$ $_{10}$ $_{10}$ $_{10}$ $_{10}$ $_{10}$ $_{10}$ $_{10}$ $_{10}$ $_{10}$ $_{10}$ $_{10}$ $_{10}$ $_{10}$ $_{10}$ $_{10}$ $_{10}$ $_{10}$ $_{10}$ $_{10}$ $_{10}$ $_{10}$ $_{10}$ $_{10}$ $_{10}$ $_{10}$ $_{10}$ $_{10}$ $_{10}$ $_{10}$ $_{10}$ $_{10}$ $_{10}$ $_{10}$ $_{10}$ $_{10}$ $_{10}$ $_{10}$ $_{10}$ $_{10}$ $_{10}$ $_{10}$ $_{10}$ $_{10}$ $_{10}$ $_{10}$ $_{10}$ $_{10}$ $_{10}$ $_{10}$ $_{10}$ $_{10}$ $_{10}$ $_{10}$ $_{10}$ $_{10}$ $_{10}$ $_{10}$ $_{10}$ $_{10}$ $_{10}$ $_{10}$ $_{10}$ $_{10}$ $_{10}$ $_{10}$ $_{10}$ $_{10}$ $_{10}$ $_{10}$ $_{10}$ $_{10}$ $_{10}$ $_{10}$ $_{10}$ $_{10}$ $_{10}$ $_{10}$ $_{10}$ $_{10}$ $_{10}$ $_{10}$ $_{10}$ $_{10}$ $_{10}$ $_{10}$ $_{10}$ $_{10}$ $_{10}$ $_{10}$ $_{10}$ $_{10}$ $_{10}$ $_{10}$ $_{10}$ $_{10}$ $_{10}$ $_{10}$ $_{10}$ $_{10}$ $_{10}$ $_{10}$ $_{10}$ $_{10}$ $_{10}$ $_{10}$ $_{10}$ $_{10}$ $_{10}$ $_{10}$ $_{10}$ $_{10}$ $_{10}$
TESTE: Chan Pust Clerk

的账 0042 段底0109

4705102115

STATE OF WEST VIRGINIA § COUNTY OF MARSHALL §

÷...

ASHLEY FAVINGER

4600 J BARRY COURT STE 310 CANONSBURG PA 15317-5854

AMERICAN PETROLEUM PARTNERS OPERATING LLC.

ASSIGNMENT AND CONVEYANCE

÷

ante de la composición Composición de la comp

THIS ASSIGNMENT AND CONVEYANCE (the "Assignment") is made and entered into this 18th day of May, 2018, and made effective December 12, 2017 (the "Effective Date"), by and between AMERICAN PETROLEUM PARTNERS OPERATING, LLC, (hereinafter "Assignor") and TH EXPLORATION, LLC (hereinafter "Assigner") pursuant to the terms of that certain Acreage Trade Agreement between the Assignor and the Assignee dated December 12, 2017 (the "Acreage Trade Agreement"). Capitalized terms used but not defined herein and defined in the Acreage Trade Agreement shall have the meanings given to such terms in the Acreage Trade Agreement.

WITNESSETH:

WHEREAS, Assignor desires to assign, set over, and transfer to Assignee all of Assignor's right, title; and interest in and to those certain Oil and Gas Leases situated in Marshall County, West Virginia, as described in Exhibit "A"; attached hereto and made a part hereof (hereinafter the "Leases"); and

WHEREAS, Assignor desires to assign, set over, and transfer to Assignee all of Assignor's right; title, and interest in and to the Leases as described below.

NOW, THEREFORE, for good and valuable consideration, the receipt and sufficiency of which are hereby acknowledged, and subject to the limited warranties, restrictions and conditions hereinafter mentioned, the parties hereto, intending to be legally bound, do covenant and agree as follows:

1. <u>Assignment</u> Assignor does hereby grant, bargain, sell, convey, deliver, assign, set over and transfer, as of the Effective Date, to Assignee, its respective successors and assigns, forever, all of Assignor's right, title and interest in and to the Leases, and the lands covered thereby, together with all rights incident thereto and appurtenances thereon.

TO HAVE AND TO HOLD such right, title and interest in and to the Leases unto Assignee or its designee, and their respective successors and assigns, forever, in accordance with the provisions of this Assignment.

2. <u>Special Warranty</u>. Assignor represents and warrants that Assignor has not conveyed or otherwise encumbered (other than Permitted Encumbrances) its interest in the

WY-AGIR-0000

Marshall County Jan Pest, Clerk Instrument 1440660 05/25/2018 @ 02:36:09 PM ASSIGNMENTS Book 42 @ Page 109 Pages Recorded 9 Recording Cost \$ 15.00

RECEIVED Office of Oil and Gas

AUG 1 4/2018

WHEN RECORDED RETURN TO: THE Exploration 11, LLC 1320 South University Drive; Suite, 500 Fort World, Tests 76107 Attu: David Kalish

Jan Fest MARSHALL County 01:22:38 PM Instrument No 1407489 Date Recorded 04/27/2016 Document Type ABN Pages Recorded 77 Book Page 35-9 Recording Fes \$77.00 Additional \$13.00

Execution Version

ASSIGNMENT AND BILL OF SALE

. . . .

§

STATE OF WV

KNOW ALL MEN BY THESE PRESENTS.

COUNTY OF MARSHALL

THIS ASSIGNMENT AND BILL OF SALE (this "Assignment"), dated April 7, 2015, but effective as of 7:00 a.M. Houston time on January 1, 2016 (the "Effective Time"), is between Gastar Exploration Inc. a Delaware corporation, whose address is 1331 Lamar Street, Suife 650 Houston, Texas 77010 ("Assignor"), and TH Exploration II, LLC, a Texas limited liability company, whose address is 1320 South University Drive, Suife 500, Fort Worth, Texas 76107 ("Assignee"). Assignor and Assignee are each, individually, referred to herein as a "Party" and collectively, as the "Partles".

Capitalized terms used but not defined herein shall have the respective meanings set forth in that certain Purchase and Sale Agreement (the "*Purchase Agreement*"), dated as of February 19, 2016, by and between Assignor and Assignee (as successor-in-interest).

Section 1. <u>Assignment</u>. The conveyance and assignment herein shall be deemed effective as of the Effective Time.

For Ten Dollars (\$10,00) and other good and valuable consideration (the receipt and sufficiency of which are hereby acknowledged). Assigner does hereby forfever (RANT, BARGAIN, SEIL, CONVEY, ASSIGN, TRANSFER, SET OVER AND DELLVER unto Assignee, all of Assigner's right, title and interest in and to the following interests and properties (such right, title and interest described in *subsections (a)* through (k) of this Section 1, less and except the Excluded Assets, collectively, the "Conveyed Interests"):

(a) all (ji), gas and/or mineral leases of Assignor, together with any and all other right, title and interest of Assignor in and to the leasehold estates oreated thereby, including subleases, royalties, oveniding royalties, net profits interest; carried interests or similar rights or interests in such leases, and together with all rights, privileges, benefits and powers conferred upon Assignor, with respect to the use and occupation of the lands covered thereby that may be necessary, convenient or incidental to the possession and enjoyment of such leases, located in Marshall, Wetzel, Doddnidge, Harrison, Lewis, Marion, and Monorgalia Counties, West Virginia and Greene, Burler, Fayette, Somenset, and Clearfield Counties, Pennsylvania, including those desoribed on Exhibit A.—Part 1 attached hereto (subject to any reservations, limitations of depth title and interests as so limited, the "*Leases*");

(b) all rights and interests in, under or derived from all unitization agreements in effect with respect to any of the Leases and the units created thereby, including those described

US-4080690

RECEIVED Office of Oil and Gas

AUG 1 4'2018



August 13, 2018

WV Department of Environmental Protection Office of Oil & Gas 601 57th Street, SE Charleston, WV 25304 Attention: Laura Adkins

RE: Wooford 3HM

Subject: State Route 2 and County Route 27 Road Crossing Letter

Dear Laura:

Tug Hill Operating, LLC (THO) hereby submits this letter as confirmation that THO has obtained the right to drill, extract and produce the minerals under State Route 2 and County Route 27 in the area reflected on the Woodford 3HM well plat. THO has conducted a full title search in the relevant Court House to confirm its ownership under said County Routes and is not currently aware of any recorded document that would suggest an ownership other than THO.

If your office has any questions or concerns regarding the contents of this letter, please do not hesitate to contact me directly at 304-376-0111, or by email at amiller@tug-hillop.com.

Sincerely,

any tuller

Amy Miller Permit Specialist – Appalachia Region Cell 304-376-0111 Email: amiller@tug-hillop.com

> RECEIVED Office of Oil and Gas

AUG 1 4 2018

STATE OF WEST VIRGINIA DEPARTMENT OF ENVIRONMENTAL PROTECTION, OFFICE OF OIL AND GAS <u>NOTICE CERTIFICATION</u>

Date of Notice Certification: 08/13/2018

API No. 47- 051	-
Operator's Well No	Woodford 3HM
Well Pad Name: W	loodford

Notice has been given:

Pursuant to the provisions in West Virginia Code § 22-6A, the Operator has provided the required parties with the Notice Forms listed below for the tract of land as follows:

State:	West Virginia	UTM NAD 83	Easting:	516,092.10
County:	Marshall	UTMINAD 65	Northing:	4,406,029.34
District:	Franklin	Public Road Ac	cess:	Burch Ridge Road (County Route 26)
Quadrangle:	Powhatan Point 7.5'	Generally used t	farm name:	CNX RCPC, LLC
Watershed:	French Creek - Ohio River (HUC 10)			

Pursuant to West Virginia Code § 22-6A-7(b), every permit application filed under this section shall be on a form as may be prescribed by the secretary, shall be verified and shall contain the following information: (14) A certification from the operator that (i) it has provided the owners of the surface described in subdivisions (1), (2) and (4), subsection (b), section ten of this article, the information required by subsections (b) and (c), section sixteen of this article; (ii) that the requirement was deemed satisfied as a result of giving the surface owner notice of entry to survey pursuant to subsection (a), section ten of this article six-a; or (iii) the notice requirements of subsection (b), section sixteen of this article were waived in writing by the surface owner; and Pursuant to West Virginia Code § 22-6A-11(b), the applicant shall tender proof of and certify to the secretary that the notice requirements of section ten of the applicant.

Pursuant to West Virginia Code § 22-6A, the Operator has attached proof to this Notice Certification that the Operator has properly served the required parties with the following: *PLEASE CHECK ALL THAT APPLY	OOG OFFICE USE ONLY
I. NOTICE OF SEISMIC ACTIVITY or INOTICE NOT REQUIRED BECAUSE NO SEISMIC ACTIVITY WAS CONDUCTED	RECEIVED/ NOT REQUIRED
■ 2. NOTICE OF ENTRY FOR PLAT SURVEY or □ NO PLAT SURVEY WAS CONDUCTED	RECEIVED
□ 3. NOTICE OF INTENT TO DRILL or ■ NOTICE NOT REQUIRED BECAUSE NOTICE OF ENTRY FOR PLAT SURVEY WAS CONDUCTED or	RECEIVED/ NOT REQUIRED
U WRITTEN WAIVER BY SURFACE OWNER (PLEASE ATTACH)	
4. NOTICE OF PLANNED OPERATION	RECEIVED
■ 5. PUBLIC NOTICE	RECEIVED
■ 6. NOTICE OF APPLICATION	RECEIVED

Required Attachments:

The Operator shall attach to this Notice Certification Form all Notice Forms and Certifications of Notice that have been provided to the required parties and/or any associated written waivers. For the Public Notice, the operator shall attach a copy of the Class II Legal Advertisement with publication date verification or the associated Affidavit of Publication. The attached Notice Forms and Certifications of Notice shall serve as proof that the required parties have been noticed as required under West Virginia Code § 22-6A. Pursuant to West Virginia Code § 22-6A-11(b), the Certification of Notice to the person may be made by affidavit of Figure and Certification of the return receipt card or other postal receipt for certified mailing.

AUG 1 4 2018

WW-6AC (1/12)

Certification of Notice is hereby given:

THEREFORE, I Amy L. Miller

, have read and understand the notice requirements within West Virginia Code § 22-6A. I certify that as required under West Virginia Code § 22-6A, I have served the attached copies of the Notice Forms, identified above, to the required parties through personal service, by registered mail or by any method of delivery that requires a receipt or signature confirmation. I certify under penalty of law that I have personally examined and am familiar with the information submitted in this Notice Certification and all attachments, and that based on my inquiry of those individuals immediately responsible for obtaining the information, I believe that the information is true, accurate and complete. I am aware that there are significant penalties for submitting false information, including the possibility of fine and imprisonment.

Well Operator:	Tug Hill Operating, LLC		Address:	380 Southpointe Boulevard, Plaza II, Suite 200	
By:	Amy L. Miller any Sulle	-		Canonsburg, PA 15317	
Its:	Permitting Specialist		Facsimile:	724-338-2030	
Telephone:	724-749-8388		Email:	amiller@tug-hillop.com	
CE	NOTARY SEAL MMONWEALTH OF PENNSYLVANIA NOTARIAL SEAL MAUREEN A STEAD Notary Public CIL TWP, WASHINGTON COUNTY Commission Expires Jan 28, 2019	7 4	cribed and swo Commission Ex	orn before me this <u>13</u> day of <u>AVG. 2018</u> <u>A STUDD</u> Notary Publ xpires <u>V28</u> 19	-: ic

Oil and Gas Privacy Notice:

The Office of Oil and Gas processes your personal information, such as name, address and telephone number, as part of our regulatory duties. Your personal information may be disclosed to other State agencies or third parties in the normal course of business or as needed to comply with statutory or regulatory requirements, including Freedom of Information Act requests. Our office will appropriately secure your personal information. If you have any questions about our use or your personal information, please contact DEP's Chief Privacy Officer at depprivacyofficer@wv.gov.

RECEIVED Office of Oil and Gas

AUG 1 4 2018

WW-6A (9-13) API NO. 47-051 OPERATOR WELL NO. Woodford 3HM Well Pad Name: Woodford

STATE OF WEST VIRGINIA DEPARTMENT OF ENVIRONMENTAL PROTECTION, OFFICE OF OIL AND GAS <u>NOTICE OF APPLICATION</u>

Notice Time Requirement: notice shall be provided no later than the filing date of permit application.

Date of Notice: 8/9/2018 Date Permit Application Filed: 8/10/2018

\checkmark	PERMIT FOR ANY	CERTIFICATE OF APPROVAL FOR THE
	WELL WORK	CONSTRUCTION OF AN IMPOUNDMENT OR PIT

Delivery method pursuant to West Virginia Code § 22-6A-10(b)

PERSONAL	REGISTERED	METHOD OF DELIVERY THAT REQUIRES A
SERVICE	MAIL	RECEIPT OR SIGNATURE CONFIRMATION

Pursuant to W. Va. Code § 22-6A-10(b) no later than the filing date of the application, the applicant for a permit for any well work or for a certificate of approval for the construction of an impoundment or pit as required by this article shall deliver, by personal service or by registered mail or by any method of delivery that requires a receipt or signature confirmation, copies of the application, the erosion and sediment control plan required by section seven of this article, and the well plat to each of the following persons: (1) The owners of record of the surface of the tract on which the well is or is proposed to be located; (2) The owners of record of the surface tract or tracts overlying the oil and gas leasehold being developed by the proposed well work, if the surface tract is to be used for roads or other land disturbance as described in the erosion and sediment control plan submitted pursuant to subsection (c), section seven of this article; (3) The coal owner, operator or lessee, in the event the tract of land on which the well proposed to be drilled is located [sic] is known to be underlain by one or more coal seams; (4) The owners of record of the surface tract or tracts overlying the oil and gas leasehold being developed by the proposed well work, if the surface tract is to be used for the placement, construction, enlargement, alteration, repair, removal or abandonment of any impoundment or pit as described in section nine of this article; (5) Any surface owner or water purveyor who is known to the applicant to have a water well, spring or water supply source located within one thousand five hundred feet of the center of the well pad which is used to provide water for consumption by humans or domestic animals; and (6) The operator of any natural gas storage field within which the proposed well work activity is to take place. (c)(1) If more than three tenants in common or other co-owners of interests described in subsection (b) of this section hold interests in the lands, the applicant may serve the documents required upon the person described in the records of the sheriff required to be maintained pursuant to section eight, article one, chapter eleven-a of this code. (2) Notwithstanding any provision of this article to the contrary, notice to a lien holder is not notice to a landowner, unless the lien holder is the landowner. W. Va. Code R. § 35-8-5.7.a requires, in part, that the operator shall also provide the Well Site Safety Plan ("WSSP") to the surface owner and any water purveyor or surface owner subject to notice and water testing as provided in section 15 of this rule.

Application Notice WSSP Notice E&S Plan Notice Well Plat Notice is hereby provided to:

☑ SURFACE OWNER(s)	COAL OWNER OR LESSEE
Name: CNX Land Resources, LLC Attn: Casey Saunders	Name: Murray Energy Corporation
Address: 1000 Consol Energy Drive	Address: 46226 National Park Road W
Canosnburg, PA 15318 (Well Pad)	St. Clairsville, OH 43950 (*See attached list)
Name: Woodland Hill Church of God c/o Margirene W. Keefe, Trustee	COAL OPERATOR
Address: 8669 Kossuth Amanda Road	Name:
Spencerville, OH 45887 (Access Road)	Address:
SURFACE OWNER(s) (Road and/or Other Disturbance)	
Name: Linda E. Hamilton (Access Road) * See attached list	SURFACE OWNER OF WATER WELL
Address: 651 Farmall Lane	AND/OR WATER PURVEYOR(s)
Proctor, WV 26055 (*See attached list)	Name: *See attached list
Name:	Address:
Address:	
	□ OPERATOR OF ANY NATURAL GAS STORAGE FIELD
□ SURFACE OWNER(s) (Impoundments or Pits)	Name:Office of Out
Name:	Address:
Address:	*Please attach additional forms if necessary AUG 1 4 2018
	*Please attach additional forms if necessary
	Enviro Department

API NO. 47-051 OPERATOR WELL NO. Woodford 3HM Well Pad Name: Woodford

Notice is hereby given:

Pursuant to West Virginia Code § 22-6A-10(b), notice is hereby given that the undersigned well operator has applied for a permit for well work or for a certificate of approval for the construction of an impoundment or pit.

This Notice Shall Include:

Pursuant to W. Va. Code § 22-6A-10(b), this notice shall include: (1) copies of the application; (2) the erosion and sediment control plan required by section seven of this article; and (3) the well plat.

Pursuant to W. Va. Code § 22-6A-10(f), this notice shall include: (1) a statement of the time limits for filing written comments; (2) who may file written comments; (3) the name and address of the secretary for the purpose of filing the comments and obtaining additional information; and (4) a statement that the persons may request, at the time of submitting written comments, notice of the permit decision and a list of persons qualified to test water.

Pursuant to W. Va. Code R. § 35-8-5.7.a, the operator shall provide the Well Site Safety Plan to the surface owner and any water purveyor or surface owner subject to notice and water testing as provided in section 15 of this rule.

Pursuant to W. Va. Code R. § 35-8-15.2.c, this notice shall: (1) contain a statement of the surface owner's and water purveyor's right to request sampling and analysis; (2) advise the surface owner and water purveyor of the rebuttable presumption for contamination or deprivation of a fresh water source or supply; advise the surface owner and water purveyor that refusal to allow the operator to conduct a pre-drilling water well test constitutes a method to rebut the presumption of liability; (3) advise the surface owner and water purveyor of his or her independent right to sample and analyze any water supply at his or her own expense; advise the surface owner and water purveyor whether or not the operator will utilize an independent laboratory to analyze any sample; and (4) advise the surface owner and or water purveyor that he or she can obtain from the Chief a list of water testing laboratories in the subject area capable of and qualified to test water supplies in accordance with standard acceptable methods.

Additional information related to horizontal drilling may be obtained from the Secretary, at the WV Department of Environ RECEIVED. Protection headquarters, located at 601 57th Street, SE, Charleston, WV 25304 (304-926-0450) or by visiting www.deffice.of.//ijand Gas and-gas/pages/default.aspx. AUG 1 4 2018

Well Location Restrictions

Pursuant to W. Va. Code § 22-6A-12, Wells may not be drilled within two hundred fifty feet measured horizontally from entered for human and fo water well or developed spring used for human or domestic animal consumption. The center of well pads may not be located within six hundred twenty-five feet of an occupied dwelling structure, or a building two thousand five hundred square feet or larger used to house or shelter dairy cattle or poultry husbandry. This limitation is applicable to those wells, developed springs, dwellings or agricultural buildings that existed on the date a notice to the surface owner of planned entry for surveying or staking as provided in section ten of this article or a notice of intent to drill a horizontal well as provided in subsection (b), section sixteen of this article was provided, whichever occurs first, and to any dwelling under construction prior to that date. This limitation may be waived by written consent of the surface owner transmitted to the department and recorded in the real property records maintained by the clerk of the county commission for the county in which such property is located. Furthermore, the well operator may be granted a variance by the secretary from these distance restrictions upon submission of a plan which identifies the sufficient measures, facilities or practices to be employed during well site construction, drilling and operations. The variance, if granted, shall include terms and conditions the department requires to ensure the safety and protection of affected persons and property. The terms and conditions may include insurance, bonding and indemnification, as well as technical requirements. (b) No well pad may be prepared or well drilled within one hundred feet measured horizontally from any perennial stream, natural or artificial lake, pond or reservoir, or a wetland, or within three hundred feet of a naturally reproducing trout stream. No well pad may be located within one thousand feet of a surface or ground water intake of a public water supply. The distance from the public water supply as identified by the department shall be measured as follows: (1) For a surface water intake on a lake or reservoir, the distance shall be measured from the boundary of the lake or reservoir. (2) For a surface water intake on a flowing stream, the distance shall be measured from a semicircular radius extending upstream of the surface water intake. (3) For a groundwater source, the distance shall be measured from the wellhead or spring. The department may, in its discretion, waive these distance restrictions upon submission of a plan identifying sufficient measures, facilities or practices to be employed during well site construction, drilling and operations to protect the waters of the state. A waiver, if granted, shall impose any permit conditions as the secretary considers necessary. (c) Notwithstanding the foregoing provisions of this section, nothing contained in this section prevents an operator from conducting the activities permitted or authorized by a Clean Water Act Section 404 permit or other approval from the United States Army Corps of Engineers within any waters of the state or within the restricted areas referenced in this section. (d) The well location restrictions set forth in this section shall not apply to any well on a multiple well pad if at least one of the wells was permitted prior to the effective date of this article. (e) The secretary shall, by December 31, 2012, report to the Legislature on the noise, light, dust and volatile organic compounds generated by the drilling of horizontal wells as they relate to the well location restrictions regarding occupied dwelling structures pursuant to this section. Upon a finding, if any, by the secretary that the well location restrictions regarding occupied dwelling structures are inadequate or otherwise require alteration to address the items

WW-6A (8-13) API NO. 47-051 OPERATOR WELL NO. Woodford 3HM Well Pad Name: Woodford

examined in the study required by this subsection, the secretary shall have the authority to propose for promulgation legislative rules establishing guidelines and procedures regarding reasonable levels of noise, light, dust and volatile organic compounds relating to drilling horizontal wells, including reasonable means of mitigating such factors, if necessary.

Water Well Testing:

Pursuant to West Virginia Code § 22-6A-10(d), notification shall be made, with respect to surface landowners identified in subsection (b) or water purveyors identified in subdivision (5), subsection (b) of this section, of the opportunity for testing their water well. The operator shall provide an analysis to such surface landowner or water purveyor at their request.

Water Testing Laboratories:

Pursuant to West Virginia Code § 22-6A-10(i), persons entitled to notice pursuant to subsection (b) of this section may contact the department to ascertain the names and locations of water testing laboratories in the subject area capable and qualified to test water supplies in accordance with standard accepted methods. In compiling that list of names the department shall consult with the state Bureau for Public Health and local health departments. A surface owner and water purveyor has an independent right to sample and analyze any water supply at his or her own expense. The laboratory utilized by the operator shall be approved by the agency as being certified and capable of performing sample analyses in accordance with this section.

Rebuttable Presumption for Contamination or Deprivation of a Fresh Water Source or Supply:

W. Va. Code § 22-6A-18 requires that (b) unless rebutted by one of the defenses established in subsection (c) of this section, in any action for contamination or deprivation of a fresh water source or supply within one thousand five hundred feet of the center of the well pad for horizontal well, there is a rebuttable presumption that the drilling and the oil or gas well or either was the proximate cause of the contamination or deprivation of the fresh water source or supply. (c) In order to rebut the presumption of liability established in subsection (b) of this section, the operator must prove by a preponderance of the evidence one of the following defenses: (1) The pollution existed prior to the drilling or alteration activity as determined by a predrilling or prealteration water well test. (2) The landowner or water purveyor refused to allow the operator access to the property to conduct a predrilling or prealteration water well test. (3) The water supply is not within one thousand five hundred feet of the well. (4) The pollution occurred more than six months after completion of drilling or alteration activities. (5) The pollution occurred as the result of some cause other than the drilling or alteration activity. (d) Any operator electing to preserve its defenses under subdivision (1), subsection (c) of this section shall retain the services of an independent certified laboratory to conduct the predrilling or prealteration water well test. A copy of the results of the test shall be submitted to the department and the surface owner or water purveyor in a manner prescribed by the secretary. (e) Any operator shall replace the water supply of an owner of interest in real property who obtains all or part of that owner's supply of water for domestic, agricultural, industrial or other legitimate use from an underground or surface source with a comparable water supply where the secretary determines that the water supply has been affected by contamination, diminution or interruption proximately caused by the oil or gas operation, unless waived in writing by that owner. (f) The secretary may order the operator conducting the oil or gas operation to: (1) Provide an emergency drinking water supply within twenty-four hours; (2) Provide temporary water supply within seventy-two hours; (3) Within thirty days begin activities to establish a permanent water supply or submit a proposal to the secretary outlining the measures and timetables to be used in establishing a permanent supply. The total time in providing a permanent water supply may not exceed two years. If the operator demonstrates that providing a permanent replacement water supply cannot be completed within two years, the secretary may extend the time frame on case-by-case basis; and (4) Pay all reasonable costs incurred by the real property owner in securing a water supply. (g) A person as described in subsection (b) of this section aggrieved under the provisions of subsections (b), (e) or (f) of this section may seek relief in court... (i) Notwithstanding the denial of the operator of responsibility for the damage to the real property owner's water supply or the status of any appeal on determination of liability for the damage to the real property owner's water supply, the operator may not discontinue providing the required water service until authorized to do so by the secretary or a court of competent jurisdiction.

Written Comment:

Pursuant to West Virginia Code § 22-6A-11(a), all persons described in subsection (b), section ten of this article may file written comments with the secretary as to the location or construction of the applicant's proposed well work within thirty days after the application is filed with the secretary. All persons described in West Virginia Code § 22-6A-10(b) may file written comments as to the RECEIVED location or construction of the applicant's proposed well work to the Secretary at:

Chief, Office of Oil and Gas Department of Environmental Protection 601 57th St. SE Charleston, WV 25304 (304) 926-0450

AUG 1 4 2018

WV Department of Environmental Protection

Such persons may request, at the time of submitting written comments, notice of the permit decision and a list of persons qualified to test water. NOTE: YOU ARE NOT REQUIRED TO FILE ANY COMMENT.

WW-6A (8-13) API NO. 47- 051 OPERATOR WELL NO. Woodford 3HM Well Pad Name: Woodford

Time Limits and Methods for Filing Comments.

The law requires these materials to be served on or before the date the operator files its Application. You have **THIRTY (30) DAYS** after the filing date to file your comments. Comments must be filed in person or received in the mail by the Chief's office by the time stated above. You may call the Chief's office to be sure of the date. Check with your postmaster to ensure adequate delivery time or to arrange special expedited handling. If you have been contacted by the well operator and you have signed a "voluntary statement of no objection" to the planned work described in these materials, then the permit may be issued at any time.

Pursuant to West Virginia Code § 22-6A-11(c)(2), Any objections of the affected coal operators and coal seam owners and lessees shall be addressed through the processes and procedures that exist under sections fifteen, seventeen and forty, article six of this chapter, as applicable and as incorporated into this article by section five of this article. The written comments filed by the parties entitled to notice under subdivisions (1), (2), (4), (5) and (6), subsection (b), section ten of this article shall be considered by the secretary in the permit issuance process, but the parties are not entitled to participate in the processes and proceedings that exist under sections fifteen, seventeen or forty, article six of this chapter, as applicable and as incorporated into this article by section five of this article.

Comment Requirements

Your comments must be in writing and include your name, address and telephone number, the well operator's name and well number and the approximate location of the proposed well site including district and county from the application. You may add other documents, such as sketches, maps or photographs to support your comments.

Disclaimer: All comments received will be placed on our web site http://www.dep.wv.gov/oil-and-gas/Horizontal-

<u>Permits/Pages/default.aspx</u> and the applicant will automatically be forwarded an email notice that such comments have been submitted. The applicant will be expected to provide a response to comments submitted by any surface owner, water purveyor or natural gas storage operator noticed within the application.

Permit Denial or Condition

The Chief has the power to deny or condition a well work permit. Pursuant to West Virginia Code § 22-6A-8(d), the permit may not be issued or be conditioned, including conditions with respect to the location of the well and access roads prior to issuance if the director determines that:

- (1) The proposed well work will constitute a hazard to the safety of persons;
- (2) The plan for soil erosion and sediment control is not adequate or effective;
- (3) Damage would occur to publicly owned lands or resources; or
- (4) The proposed well work fails to protect fresh water sources or supplies.

A permit may also be denied under West Virginia Code § 22-6A-7(k), the secretary shall deny the issuance of a permit if the secretary determines that the applicant has committed a substantial violation of a previously issued permit for a horizontal well, including the applicable erosion and sediment control plan associated with the previously issued permit, or a substantial violation of one or more of the rules promulgated under this article, and in each instance has failed to abate or seek review of the violation within the time prescribed by the secretary pursuant to the provisions of subdivisions (1) and (2), subsection (a), section five of this article and the rules promulgated hereunder, which time may not be unreasonable.

Pursuant to West Virginia Code § 22-6A-10(g), any person entitled to submit written comments to the secretary pursuant to subsection (a), section eleven of this article, shall also be entitled to receive from the secretary a copy of the permit as issued or a copy of the order modifying or denying the permit if the person requests receipt of them as a part of the written comments submitted concerning the permit application. Such persons may request, at the time of submitting written comments, notice of the permit decision and a list of persons qualified to test water.

RECEIVED Office of Oil and Gas

AUG 1 4'2018

WW-6A (8-13) 4705102115 API NO. 47-051

OPERATOR WELL NO. Woodford 3HM Well Pad Name: Woodford

Notice is hereby given by:

Telephone: 724-749-8388		
Email: amiller@tug-hillop.com	anythele	

Address: 380 Southpointe Boulevard, Plaza II, Suite 200 Canonsburg, PA 15317 Facsimile: 724-338-2030

Oil and Gas Privacy Notice:

The Office of Oil and Gas processes your personal information, such as name, address and telephone number, as part of our regulatory duties. Your personal information may be disclosed to other State agencies or third parties in the normal course of business or as needed to comply with statutory or regulatory requirements, including Freedom of Information Act requests. Our office will appropriately secure your personal information. If you have any questions about our use or your personal information, please contact DEP's Chief Privacy Officer at <u>depprivacyofficer@wv.gov</u>.

r	COMMONWEALTH OF PENNSYLVANIA
- 1	NOTARIAL SEAL MAUREEN A STEAD
1	Notary Public
1	CECIL TWP, WASHINGTON COUNTY
	My Commission Expires Jan 28, 2019

Subscribed and sworn before me this	day of AVC	1. 2018
Maureen A Stead		Notary Public
My Commission Expires	1/28/19	

RECEIVED Office of Oil and Gas

AUG 1 4'2018

WW-6A Additional Parties to Notice Information

Well: Woodford 3HM

Surface Owners (Access Road)

Edward L. Gibson (Life)	Susan Winland and Paul M. Winland
Gary E. Gibson (Remainder)	18 Happy Trails Lane
1200 Burch Ridge Road	Moundsville, WV 26041
Proctor, WV 26055	
Betty J. Hamilton	Robert W. Jr. and Wendy L. Riggenbach
622 Farmall Lane	1048 Burch Ridge Road
Proctor, WV 26055	Proctor, WV 26055
Robert W. and Sharon Riggenbach	Raymond K. and Michele A. Miller
228 Farmall Lane	554 Farmall Lane
Proctor, WV 26055	Proctor, WV 26055
Anita Rae Miller – Life Estate	Raymond K. Miller (Remainder)
400 Filbert Avenue	554 Farmall Lane
Moundsville, WV 26041	Proctor, WV 26055
Gregg A. Miller (Remainder)	Gerald L. Miller (Remainder)
304 W. Brentwood Avenue	95 Bills Lane
Moundsville, WV 26041	Moundsville, WV 26041

RECEIVED Office of Oil and Gas

AUG 1 4'2018

WW-6A

Supplement Pg. 1A

Tug Hill Operating, LLC 380 Southpointe BLVD, Suite 200 Canonsburg, PA 15317

WATER WELL REPORT

Well:WOODFORD 3HMDistrict:FranklinCounty:MarshallState:WV

There appears to be Seventeen (17) possible water sources within 2,000 feet of the above referenced well location.

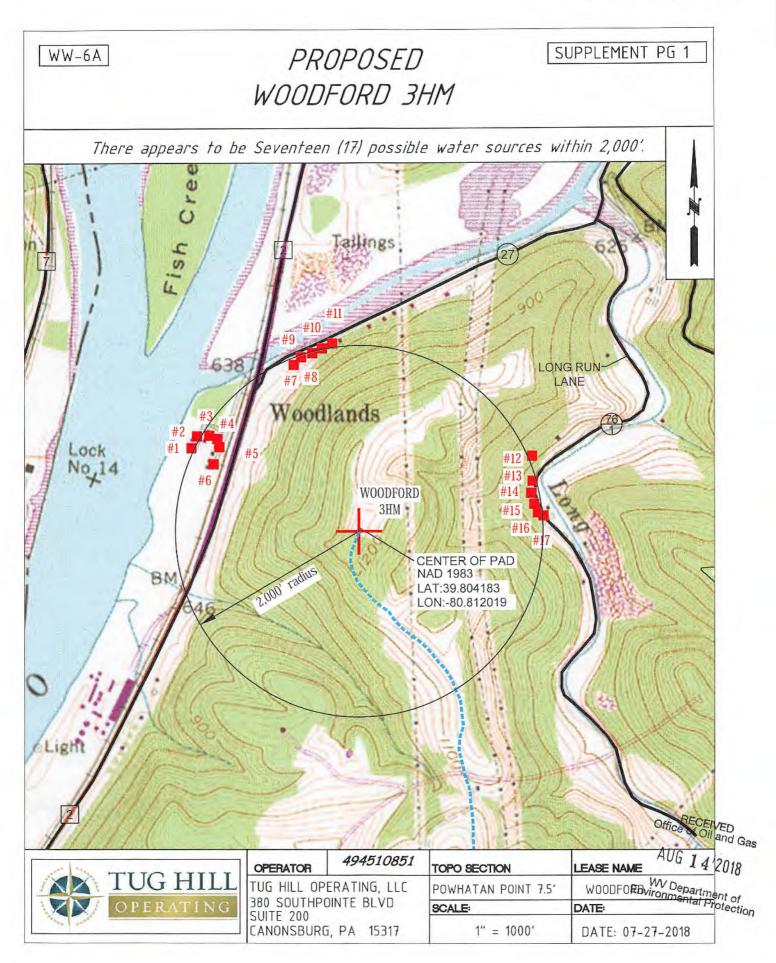
Topo Spot # 1 TM 7A Par. 26 Albert Joseph White Est. c/o Orpha Ross 304-845-4130 201 Tomlinson Ave. Moundsville, WV 26041	Topo Spot # 2 TM 7A Par, 27 Paul W. Barrett 304-312-1975 101 Washington Lands Rd. (Apt. E6) Moundsville, WV 26041	Topo Spot # 3 TM 7A Par. 21 David A. Beyser 304-845-4347 76 Rolling Acres Moundsville, WV 26041
Topo Spot # 4 TM 7A Par. 20 Betty Sexton 208-888-1776 41 Dixie Ln Wellsburg, WV 26070	Topo Spot # 5 TM 7A Par. 19 Shelia R. Rutan 304-905-4379 411 Magnolia Ave. Moundsville, WV 26041	Topo Spot # 6 TM 7A Par. 17 Carol Martin & Harry Yoho 843-384-3277 8724 Proctor Creek Rd. Proctor, WV 26055
Topo Spot # 7 TM 7A Par. 2 CNX RCPC, LLC 724-485-4000 1000 Consol Energy Dr. Canonsburg, PA 15317	Topo Spot # 8 TM 7A Par. 1 Lucille Meyers 139 Graysville Rd. Proctor, WV 26055	Topo Spot # 9 TM 7B Par. 25 Cindy D. Aliff 304-771-1088 34 Steelton St. New Martinsville, WV 26155
Topo Spot # 10 TM 7B Par. 26 Cindy D. Aliff 304-771-1088 34 Steelton St. New Martinsville, WV 26155	Topo Spot # 11 TM 7B Par. 29 Patricia A. Johnson 304-376-1338 171 Graysville Rd. Proctor, WV 26055	Topo Spot # 12 TM 7 Par. 42.1 Holly Rice

AUG 1 4 2018

Par. 44 al B. Darrah 80-6747 ong Run Lane or, WV 26055	TM 7 Par. 42.2 Steven & Rhonda Lloyd 304-843-0171 743 Long-Run Ln. Proctor, WV 26055
80-6747 ong Run Lane	304-843-0171 743 Long-Run Ln.
ong Run Lane	743 Long-Run Ln.
-	
or, WV 26055	Proctor, WV 26055
Spot # 17	
Par. 42	
M. Kesterson	
30-7356	
ong Run Ln	
3	330-7356 Long Run Ln or, WV

RECEIVED Office of Oil and Gas

AUG 1 4 2018



Operator Vel Qio 5 wood for OH2 1 1 5

STATE OF WEST VIRGINIA DEPARTMENT OF ENVIRONMENTAL PROTECTION, OFFICE OF OIL AND GAS NOTICE OF ENTRY FOR PLAT SURVEY

Notice Time Requirement: Notice shall be provided at least SEVEN (7) days but no more than FORTY-FIVE (45) days prior to entry

Date of Notice: 6/11/2018 Date of Planned Entry: 6/18/2018

Delivery method pursuant to West Virginia Code § 22-6A-10a

PERSONAL SERVICE REGISTERED MAIL METHOD OF DELIVERY THAT REQUIRES A RECEIPT OR SIGNATURE CONFIRMATION

Pursuant to West Virginia Code § 22-6A-10(a), Prior to filing a permit application, the operator shall provide notice of planned entry on to the surface tract to conduct any plat surveys required pursuant to this article. Such notice shall be provided at least seven days but no more than forty-five days prior to such entry to: (1) The surface owner of such tract; (2) to any owner or lessee of coal seams beneath such tract that has filed a declaration pursuant to section thirty-six, article six, chapter twenty-two of this code; and (3) any owner of minerals underlying such tract in the county tax records. The notice shall include a statement that copies of the state Erosion and Sediment Control Manual and the statutes and rules related to oil and gas exploration and production may be obtained from the Secretary, which statement shall include contact information, including the address for a web page on the Secretary's web site, to enable the surface owner to obtain copies from the secretary.

Notice is hereby provided to:

■ SURFACE OWNER(s)

 Name:
 CNX Land Resources, LLC Attn: Casey Saunders

 Address:
 1000 Consol Energy Drive

 Canosnburg, PA 15318 (Well Pad)

 Name:
 Woodland Hill Church of God c/o Margirene W. Keefe, Trustee

 Address:
 8669 Kossuth Amanda Road

 Spencerville, OH 45887 (Access Road)

 Name:
 Linda E. Hamilton (Access Road)

 Address:
 651 Farmall Lane

 Proctor, WV 26055 ("See attached list)

COAL OWNER OR LESSEE

Name: Murray Energy Corporation				
Address:	46226 National Park Road W			
St. Clairsville,	OH 43950 (*See attached list)			

MINERAL OWNER(s)

Address:	526	0 Dupo	nt Road	
Parkersburg.	WV	26101	(*See attached list)	

Notice is hereby given:

Pursuant to West Virginia Code § 22-6A-10(a), notice is hereby given that the undersigned well operator is planning entry to conduct a plat survey on the tract of land as follows:

State:	West Virginia	Approx. Latitude & Longitude:	39.80419523 ; -80.81200643
County:	Marshall	Public Road Access:	Burch Ridge Road - County Route 29
District:	Franklin	Watershed:	Fish Creek - Ohio River (HUC 10)
Quadrangle:	Powhatan Point	Generally used farm name:	

Copies of the state Erosion and Sediment Control Manual and the statutes and rules related to oil and gas exploration and production may be obtained from the Secretary, at the WV Department of Environmental Protection headquarters, located at 601 57th Street, SE, Charleston, WV 25304 (304-926-0450). Copies of such documents or additional information related to horizontal drilling may be obtained from the Secretary by visiting <u>www.dep.wv.gov/oil-and-gas/pages/default.aspx</u>.

Notice is here Well Operator:	by given by: Tug Hill Operating, LLC	Address:	380 Southpointe Boulevard, Plaza II, Suite 200	Office of Oil and Gas
Telephone:	724-749-8388		Canonsburg, PA 15317	AUG 1 4'2018
Email:	amiller@tug-hillop.com	Facsimile:	724-338-2030	Environmental Protection
				Protection

Oil and Gas Privacy Notice:

The Office of Oil and Gas processes your personal information, such as name, address and telephone number, as part of our regulatory duties. Your personal information may be disclosed to other State agencies or third parties in the normal course of business or as needed to comply with statutory or regulatory requirements, including Freedom of Information Act requests. Our office will appropriately secure your personal information. If you have any questions about our use or your personal information, please contact DEP's Chief Privacy Officer at <u>depprivacyofficer@wv.gov</u>.

WW-6A3 Additional Parties to Notice Information

Well: Woodford 3HM

Edward L. Gibson (Life)	Susan Winland and Paul M. Winland
Gary E. Gibson (Remainder)	18 Happy Trails Lane
1200 Burch Ridge Road	Moundsville, WV 26041
Proctor, WV 26055	
Betty J. Hamilton	Robert W. Jr. and Wendy L. Riggenbach
622 Farmali Lane	1048 Burch Ridge Road
Proctor, WV 26055	Proctor, WV 26055
Robert W. and Sharon Riggenbach	Raymond K. and Michele A. Miller
228 Farmall Lane	554 Farmail Lane
Proctor, WV 26055	Proctor, WV 26055
Anita Rae Miller – Life Estate	Raymond K. Miller (Remainder)
400 Filbert Avenue	554 Farmall Lane
Moundsville, WV 26041	Proctor, WV 26055
Gregg A. Miller (Remainder)	Gerald L. Miller (Remainder)
304 W. Brentwood Avenue	95 Bills Lane
Moundsville, WV 26041	Moundsville, WV 26041

Surface Owners (Access Road)

Mineral Owners (Well Pad)

CNX Land Resources, LLC Attn: Casey Saunders 1000 Consol Energy Drive Canonsburg, PA 15318

Coal Owners (Well Pad)

CNX Land Resources, LLC Attn: Casey Saunders 1000 Consol Energy Drive Canonsburg, PA 15318

RECEIVED Office of Oil and Gas

AUG 1 4'2018

STATE OF WEST VIRGINIA DEPARTMENT OF ENVIRONMENTAL PROTECTION, OFFICE OF OIL AND GAS <u>NOTICE OF PLANNED OPERATION</u>

Notice Time Requirement: notice shall be provided no later than the filing date of permit application.Date of Notice:08/10/2018Date Permit Application Filed:08/13/2018

Delivery method pursuant to West Virginia Code § 22-6A-16(c)

CERTIFIED MAIL	HAND
RETURN RECEIPT REOUESTED	DELIVERY

Pursuant to W. Va. Code § 22-6A-16(c), no later than the date for filing the permit application, an operator shall, by certified mail return receipt requested or hand delivery, give the surface owner whose land will be used for the drilling of a horizontal well notice of the planned operation. The notice required by this subsection shall include: (1) A copy of this code section; (2) The information required to be provided by subsection (b), section ten of this article to a surface owner whose land will be used in conjunction with the drilling of a horizontal well; and (3) A proposed surface use and compensation agreement containing an offer of compensation for damages to the surface affected by oil and gas operations to the extent the damages are compensable under article six-b of this chapter. (d) The notices required by this section shall be given to the surface owner at the address listed in the records of the sheriff at the time of notice.

Notice is hereby provided to the SURFACE OWNER(s)

(at the address listed in the records of the sheriff at the time of notice):

Name: CNX Land Resources, LLC Attn: Casey Saunders	Name: Woodland Hill Church of God c/o Margirene W. Keefe, Trustee
Address: 1000 Consol Energy Drive	Address: 8669 Kossuth Amanda Road
Canonsburg, PA 15317 (Well Pad)	Spencerville, OH (Access Road) * See Attached List

Notice is hereby given:

Pursuant to West Virginia Code § 22-6A-16(c), notice is hereby given that the undersigned well operator has developed a planned operation on the surface owner's land for the purpose of drilling a horizontal well on the tract of land as follows:

State:	West Virginia UTM NAD 83	Easting:	516,092.10		
County:	Marshall	UTM NAD 83	Northing:	4,406,029.34	
District:	Franklin	Public Road Ace	cess:	Burch Ridge Road (County Route 29)	
Ouadrangle:	Powhatan Point 7.5'	Generally used farm name:		CNX RCPC, LLC	
Watershed:	French Creek - Ohio River (HUC 10)				

This Notice Shall Include:

Pursuant to West Virginia Code § 22-6A-16(c), this notice shall include: (1)A copy of this code section; (2) The information required to be provided by W. Va. Code § 22-6A-10(b) to a surface owner whose land will be used in conjunction with the drilling of a horizontal well; and (3) A proposed surface use and compensation agreement containing an offer of compensation for damages to the surface affected by oil and gas operations to the extent the damages are compensable under article six-b of this chapter. Additional information related to horizontal drilling may be obtained from the Secretary, at the WV Department of Environmental Protection headquarters, located at 601 57th Street, SE, Charleston, WV 25304 (304-926-0450) or by visiting www.dep.wv.gov/oil-and-gas/pages/default.aspx.

Well Operator:	Tug Hill Operating, LLC	Address:	380 Southpointe Boulevard, Plaza II, Suite 200	
Telephone:	724-749-8388		Canonsburg, PA 15317	
Email:	amiller@tug-hillop.cm	Facsimile:	724-749-8388	

Oil and Gas Privacy Notice:

The Office of Oil and Gas processes your personal information, such as name, address and telephone number, as part of our regulatory duties. Your personal information may be disclosed to other State agencies or third parties in the normal course of business or as needed to comply with statutory or regulatory requirements, including Freedom of Information Act requests. Our office will appropriately secure your personal information. If you have any questions about our use or your personal information erection of the privacy officer at deprivacy officer@wv.gov.

AUG 1 4 2018

:

WW-6A5 Additional Parties to Notice Information

Well: Woodford 1HM, Woodford 2HM, Woodford 3HM and Woodford 4HM

Susan Winland and Paul M. Winland
18 Happy Trails Lane
Moundsville, WV 26041
Robert W. Jr. and Wendy L. Riggenbach
1048 Burch Ridge Road
Proctor, WV 26055
Raymond K. and Michele A. Miller
554 Farmall Lane
Proctor, WV 26055
Raymond K. Miller (Remainder)
554 Farmall Lane
Proctor, WV 26055
Gerald L. Miller (Remainder)
95 Bills Lane
Moundsville, WV 26041

Surface Owners (Access Road)

RECEIVED Office of Oil and Gas

AUG 14'2018



WEST VIRGINIA DEPARTMENT OF TRANSPORTATION Division of Highways

1900 Kanawha Boulevard East • Building Five • Room 110 Charleston, West Virginia 25305-0430 • (304) 558-3505

June 19, 2018

Thomas J. Smith, P. E. Secretary of Transportation/ Commissioner of Highways

Jill M. Newman Deputy Commissioner

James A. Martin, Chief Office of Oil and Gas Department of Environmental Protection 601 57th Street, SE Charleston, WV 25304

Subject: DOH Permits for the Woodford Well Pad, Marshall County

Woodford 3HM

Dear Mr. Martin,

This well site will be accessed from Permit #06-2018-0460 issued to Tug Hill Operating for access to the State Road for a well site located off of Marshall County Route 29 SLS.

The operator has signed a DISTRICT WIDE OIL AND GAS ROAD MAINTENANCE BONDING AGREEMENT and provided the required Bond. This operator is currently in compliance with the DOH OIL AND GAS POLICY dated January 3, 2012.

Very Truly Yours,

Dan K. Clayton

Gary K. Clayton, P.E. Regional Maintenance Engineer Central Office O&G Coordinator

RECEIVED Office of Oil and Gas

AUG 1 4'2018

WV Department of Environmental Protection

Cc: Jonathan White Tug Hill Operating CH, OM, D-6 File



PLANNED ADDITIVES TO BE USED IN FRACTURING OR STIMULATION

Well No. Woodford 3HI	М		
PRODUCT NAME:	CHEMICAL DESCRIPTION:	PRODUCT USE:	HAZARDOUS COMPONENT:
GBW-20C	Hemicellulase Breaker	Breaker - Water	None
ALPHA 1427		Biocide	Glutaraldehyde – CAS#000111-30-8 Quatemary ammonium chloride CAS# 007173-51-5 Alky dimethyl benzyl ammonium Chloride (C12-16) – CAS#068424-85-1 Ethanol – CAS# 000064-17-5 Water – CAS# 007732-18-5
FRAC SAND	Silica Sand (various Mesh sizes)	Proppant	Crystalline silica (quartz) CAS# 14808-60-7
S-8C, Sand	Silica Sand (100 mesh)	Sand	Silica – CAS# 14808-60-7
GW-3LDF		Gellant - Water	Petroleum Distillate Blend – Proprietary, (Not Associated with Diesel Fuel) Guar gum – CAS# 009000-30-0
FRW-18		Friction Reducer	Hydrotreated light distillate CAS# 064742-47-8
Scaletrol		Scale Inhibitor	Ethylene glycol – CAS# 000107-21-1 Diethylene glycol – CAS# 000111-46-6

RECEIVED Office of Oil and Gas

AUG 1 4'2018

