

west virginia department of environmental protection

Office of Oil and Gas 601 57th Street, S.E. Charleston, WV 25304 (304) 926-0450 fax: (304) 926-0452

Austin Caperton, Cabinet Secretary www.dep.wv.gov

Thursday, November 19, 2020 PERMIT MODIFICATION APPROVAL Horizontal 6A / New Drill

TUG HILL OPERATING, LLC 380 SOUTHPOINTE BOULEVARD, PLAZA II SUITE 200 CANONSBURG, PA 15317

Re: Permit Modification Approval for GOUDY 1S-8HM 47-051-02228-00-00

Extend Lateral 5421'

TUG HILL OPERATING, LLC

The Office of Oil and Gas has reviewed the attached permit modification for the above referenced permit. The attached modification has been approved and well work may begin. Please be reminded that the oil and gas inspector is to be notified twenty-four (24) hours before permitted well work is commenced.

If there are any questions, please feel free to contact me at (304) 926-0450.

James A. Martin Chief

Operator's Well Number:
Farm Name:GOUDY 1S-8HM
TH EXPLORATION III, LLCU.S. WELL NUMBER:
Horizontal 6A47-051-02228-00-00
New DrillDate Modification Issued:11/19/2020

Promoting a healthy environment.

Modification

WW-6B (04/15) API NO. 47-051 - 02228 MDD OPERATOR WELL NO. Goudy 1S-8HM Well Pad Name: Goudy

STATE OF WEST VIRGINIA DEPARTMENT OF ENVIRONMENTAL PROTECTION, OFFICE OF OIL AND GAS WELL WORK PERMIT APPLICATION

1) Well Operator: Tug Hill Ope	erating, LLC	494510851	Marshall	Franklin	New Martinsville
		Operator ID	County	District	Quadrangle
2) Operator's Well Number: Gou	udy 1S-8HM	Well P	ad Name: Gou	idy	
3) Farm Name/Surface Owner: 7	TH Exploration	III, LLC Public Re	oad Access: W	ells Hill Road	d (County Route 2/2)
4) Elevation, current ground:	1242'	Elevation, propose	d post-construc	tion: 1239.	4'
5) Well Type (a) Gas X	Oil	Un	derground Stor	age	
Other					
(b)If Gas Shall	the first	Deep			
	zontal X		AN	9/2/2020	
6) Existing Pad: Yes or No Yes			_ `		
7) Proposed Target Formation(s),					-f
Marcellus is the target formation a	a Turner and	9 - 6437 Inickness (ated pressure	or approx. 3800 psi
8) Proposed Total Vertical Depth					
9) Formation at Total Vertical De	epth: Ononda	ga			
10) Proposed Total Measured Dep	pth: 17,926'				
11) Proposed Horizontal Leg Len	igth: 10,970.	70'			
12) Approximate Fresh Water Str	ata Depths:	70', 863'			
13) Method to Determine Fresh V	Vater Depths:	Use shallow offset wells to determine de	epest freshwater. Or determine usi	ng prodrill tests, testing while	drilling or petrophysical evaluation of resistivity.
14) Approximate Saltwater Depth					
15) Approximate Coal Seam Dep	ths: Sewickly	Coal - 762' and I	Pittsburgh Coa	I - 857'	
16) Approximate Depth to Possib	le Void (coal r	nine, karst, other):	None anticipa	ated	
17) Does Proposed well location of directly overlying or adjacent to a			N	o X cii	Fron Removal
(a) If Yes, provide Mine Info:	Name:			N	OV 06 2000
A A A A A A A A A A A A A A A A A A A	Depth:			W	1 T
	Seam:			- Facilitation	
	Owner:				

API NO. 47-<u>051</u> - <u>02228</u> <u>M 6</u> OPERATOR WELL NO. <u>Goudy 1S-8HM</u> Well Pad Name: <u>Goudy</u>

WW-6B (04/15)

18)

CASING AND TUBING PROGRAM

ТҮРЕ	Size (in)	<u>New</u> <u>or</u> <u>Used</u>	Grade	<u>Weight per ft.</u> <u>(lb/ft)</u>	<u>FOOTAGE: For</u> <u>Drilling (ft)</u>	INTERVALS: Left in Well (ft)	<u>CEMENT:</u> <u>Fill-up</u> (Cu. Ft.)/CTS
Conductor	30"	NEW	BW	BW	120'	120'	259FT^3(CTS)
Fresh Water	13 3/8"	NEW	H40	48#	970'	970'	1024ft^3(CTS)
Coal	13 3/8"	NEW	H40	48#	970'	970'	1024ft^3(CTS)
Intermediate	9 5/8"	NEW	J55	36#	2,654'	2,654'	879ft^3(CTS)
Production	5 1/2"	NEW	P110	20#	17,926'	17,926'	4570ft^3(CTS)
Tubing	2 3/8"	NEW	N80	4.7#		6,482'	
Liners		1.71					-

AN 9/2/2020

ТҮРЕ	Size (in)	<u>Wellbore</u> <u>Diameter (in)</u>	<u>Wall</u> <u>Thickness</u> <u>(in)</u>	<u>Burst Pressure</u> (psi)	Anticipated Max. Internal Pressure (psi)	<u>Cement</u> <u>Type</u>	<u>Cement</u> <u>Yield</u> (cu. ft./k)
Conductor	30"	36"	1.0	2,333	1,866	CLASS A	1.2
Fresh Water	13 3/8"	17 1/2"	.33	1,730	1,384	SEE #24	1.2
Coal	13 3/8"	17 1/2"	.33	1,730	1,384	SEE#24	1.2
Intermediate	9 5/8"	12 1/4"	.352	3,520	2,816	SEE#24	1.19
Production	5 1/2"	8 7/8_8 3/4	.361	12,640	9,000	SEE#24	1.17/1.19
Tubing	2 3/8"		.19	11,200	8,960		
Liners	1.1.1.1.				1		

PACKERS

RECEIVED Strict of Official Day

		NOV 0.6-2020
Kind:	N/A	WV Centrologenter
Sizes:	N/A	have been a set of the set of
Depths Set:	N/A	

WW-6B (10/14) API NO. 47- 051 - 02228 MON OPERATOR WELL NO. Goudy 1S-8HM Well Pad Name: Goudy

M 9/2/2020

19) Describe proposed well work, including the drilling and plugging back of any pilot hole:

Drill through the Marcellus and TD Pilot Hole 100' into the Onondaga. Log vertical section and run a solid cement plug back to proposed KOP. Drill curve and lateral per proposed well plan, run and cement production casing. Perform CBL from 60 deg to surface, make cleanout run, and stimulate.

20) Describe fracturing/stimulating methods in detail, including anticipated max pressure and max rate:

Well to be completed with approximately 13,867,500 lb. proppant and 214,402 bbl of water. Max rate = 80 bpm; max psi = 9,000#.

21) Total Area to be disturbed, including roads, stockpile area, pits, etc., (acres): 11.56 acres

22) Area to be disturbed for well pad only, less access road (acres): 5.81 acres

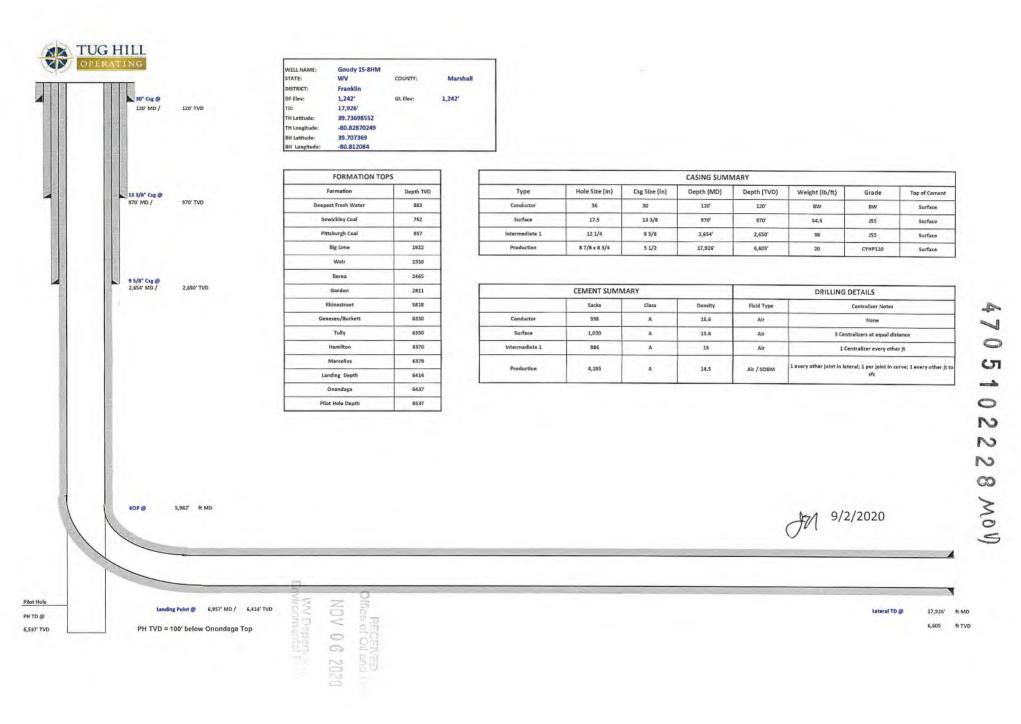
23) Describe centralizer placement for each casing string:

Will run 3 centralizers on surface casing at equal distance. Intermediate will have 1 centralizer every other joint. Production casing will have one centralizer every other joint in lateral, one centralizer every joint through curve, one centralizer every other joint to surface.

24) Describe all cement additives associated with each cement type:	RECEIVED Office of Oil and Gas
*See Attachment	NOV 06 2020
	M ⁿ / Depertment of Environmental Protection

25) Proposed borehole conditioning procedures:

Will circulate a minimum of 3 hours at TD, short trip to curve, circulate bottoms up, check for flow, POOH





Tug Hill Operating, LLC Casing and Cement Program

Goudy 1S-8HM

	Casing							
	String	Grade	Bit Size	Depth (Measured)	Cement Fill Up			
Conductor	30"	BW	36"	120'	CTS			
Surface	13 3/8"	J55	17 1/2"	970'	CTS			
Intermediate	9 5/8"	J55	12 1/4"	2,654'	CTS			
Production	5 1/2"	CYHP110	8 7/8 x 8 3/4	17,926'	CTS			

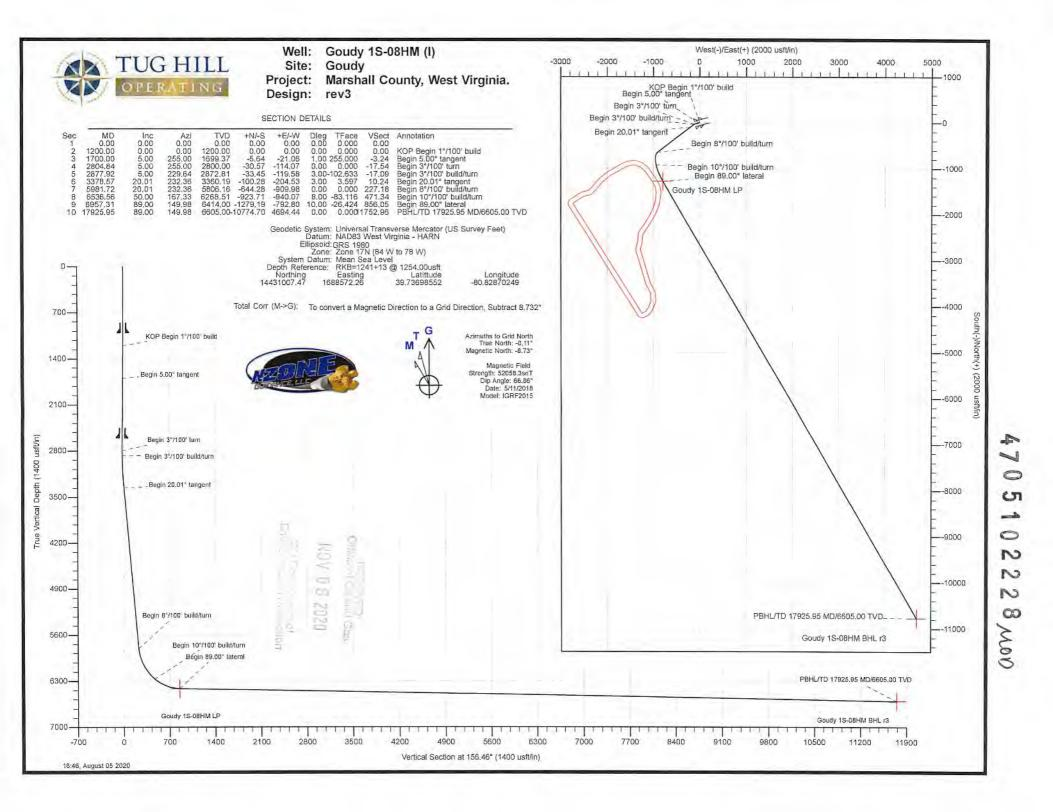
Cement

Conductor:	Premium NE-1 + 2% bwoc CaC12 + 46.5% Fresh Water – Conductor Cement mixed at 15.6 ppg, Y=1.2
Surface:	Premium NE-1 + 2% bwoc CaC12 + 46.5% Fresh Water – Surface Cement mixed at 15.6 ppg, Y=1.2
Intermediate:	Premium NE-1 + 1% bwoc CaC12 + 46.5% Fresh Water – Intermediate Cement mixed at 15.6 ppg, Y=1.19
Kick Off Plug:	Class H Cement + 1% CD-32 + .7% Sodium Metasilicate + .1% R-3 + .75 gal/100sk FP-13L - KOP Plug
Production:	50:50 Poz: Premium NE-1 + .1% bwoc ASA-301 + 60lb/sk ASCA-1 + .35% bwoc BA-10A + .25% bwoc MPA-170, 44 lb sack + .5% bwoc R-3 + .75 gals/100sk FP-13L – Production Cement mixed at 15.2ppg, Y = 1.19

RECEIVED Office of Oil and Gas

NOV 0 6 2020

WV Department of Environmental Protection



AN	TUG HILL
NN	OPERATING

Planning Report - Geographic

Database: Company: Project: Site: Well: Wellbore: Design:	DB_Aug1919_v14 Tug Hill Operating LLC Marshall County, West Virginia. Goudy Goudy 1S-08HM (I) Original Hole rev3			TVD Reference: F MD Reference: F North Reference: G			Well Goudy 1S-08HM (I) RKB=1241+13 @ 1254.00usft RKB=1241+13 @ 1254.00usft Grid Minimum Curvature		
Project	Marshall County	, West Virgini	a.	- 4 	-1				
Map System: Geo Datum: Map Zone:	Universal Transve NAD83 West Virg Zone 17N (84 W 1	inia - HARN	(US Survey Feet)	System Datum:		M	/lean Sea Level		
Site	Goudy	Mar.					1.11-		
Site Position: From: Position Uncertainty:	Lat/Long	0.00 usft	Northing: Easting: Slot Radius:	14,430,942.4 1,688,559.7 13-		Latitude: Longitude: Grid Conve	rgence:		39.73680688 80.82874732 0.109 °
Well	Goudy 1S-08HM	1 (1)	1200 C		012			and and a second se	Silinoniimiini II N
Well Position Position Uncertainty	+N/-S +E/-W	0.00 usft 0.00 usft 0.00 usft	Northing: Easting: Wellhead Elev	1,688	1,007.47 3,572.25	usft Lo	atitude: ongitude: round Level:		39.73698552 80.82870249 1,241.00 usf
Wellbore	Original Hole	112	- II-	a community of a second se	0			Anat - 41	
Magnetics	Model Nam	e	Sample Date	Declination (°)		1000	Angle (°)	Field Strength (nT)	
	IGRF	2015	5/11/2018	-8	3.623		66.859	52,058.29004	4157
Design	rev3	-002		and the second second					
Audit Notes: Version:			Phase:	PLAN	Tie	On Depth:	0.00		
Vertical Section:		(u	rom (TVD) sft) .00	+N/-S (usft) 0.00	(u:	/-W sft) 00	Direction (°) 156.46	4	
Plan Survey Tool Pro Depth From (usft)	Depth To	Date 8/5/20 urvey (Wellbo		Tool Name		Remarks			
1 0.00	17,925.87 re	ev3 (Original H	lole)	MWD MWD - Standard					

Office of Oil and Gas

NOV 0 6 2020

M/ Crishtment of Environment Protection



Planning Report - Geographic

Database: Company: Project: Site: Well: Wellbore:	DB_Aug1919_v14 Tug Hill Operating LLC Marshall County, West Virginia. Goudy Goudy 1S-08HM (I) Original Hole	Local Co-ordinate Reference: TVD Reference: MD Reference: North Reference: Survey Calculation Method:	Well Goudy 1S-08HM (I) RKB=1241+13 @ 1254.00usft RKB=1241+13 @ 1254.00usft Grid Minimum Curvature
Design:	rev3		

Plan Sections

Measured Depth (usft)	Inclination (°)	Azimuth (°)	Vertical Depth (usft)	+N/-S (usft)	+E/-W (usft)	Dogleg Rate (°/100usft)	Build Rate (°/100usft)	Turn Rate (°/100usft)	TFO (°)	Target
0.00	0.00	0.00	0.00	0.00	0.00	0.00	0.00	0.00	0.000	ada an
1,200.00	0.00	0.00	1,200.00	0.00	0.00	0.00	0.00	0.00	0.000	
1,700.00	5.00	255.00	1,699.37	-5.64	-21.06	1.00	1.00	0.00	255.000	
2,804.84	5.00	255.00	2,800.00	-30.57	-114.07	0.00	0.00	0.00	0.000	
2,877.92	5.00	229.64	2,872.81	-33.45	-119.58	3.00	0.00	-34.70	-102.633	
3,378.57	20.01	232.36	3,360.19	-100.28	-204.53	3.00	3.00	0.54	3.597	
5,981.72	20.01	232.36	5,806.16	-644.28	-909.98	0.00	0.00	0.00	0.000	
6,536.56	50.00	167.33	6,268.51	-923.71	-940.07	8.00	5.40	-11.72	-83.115	
6,957.31	89.00	149.98	6,414.00	-1,279.19	-792.80	10.00	9.27	-4.12	-26.424	
17.925.95	89.00	149.98	6,605,00	-10,774.70	4,694.44	0.00	0.00	0.00	0.000	Goudy 1S-08HM BH

RECEIVED Office of Cil and Cas

NOV 0 6 2020

Environmental Protocolari

4/ V 3 IVEE 5 \sim 1

4705102228 MM



Planning Report - Geographic

Database: Local Co-ordinate Reference: DB_Aug1919_v14 Company: Tug Hill Operating LLC **TVD Reference:** Project: Marshall County, West Virginia. MD Reference: Goudy North Reference: Goudy 1S-08HM (I) Survey Calculation Method: Wellbore: Original Hole Design: rev3

Well Goudy 1S-08HM (I) RKB=1241+13 @ 1254.00usft RKB=1241+13 @ 1254.00usft Grid Minimum Curvature NOV 08 7090

Planned Survey

Site:

Well:

easured Depth (usft)	Inclination (°)	Azimuth (°)	Vertical Depth (usft)	+N/-S (usft)	+E/-W (usft)	Map Northing (usft)	Map Easting (usft)	Latitude	Longitude
0.00	0.00	0,00	0.00	0.00	0.00	14,431,007.47	1,688,572.25	39,73698552	-80.82870
100.00	0.00	0.00	100.00	0.00	0.00	14,431,007.47	1,688,572.25	39,73698552	-80,82870
200.00	0.00	0.00	200.00	0.00	0.00	14,431,007.47	1,688,572,25	39,73698552	-80.82870
300.00	0.00	0.00	300.00	0.00	0.00	14,431,007.47	1,688,572.25	39,73698552	-80.8287
400,00	0.00	0.00	400.00	0.00	0.00	14,431,007.47	1,688,572,25	39,73698552	-80.8287
500.00	0.00	0.00	500.00	0.00	0.00	14,431,007.47	1,688,572.25	39.73698552	-80.8287
600.00	0.00	0.00	600.00	0.00	0.00	14,431,007.47	1,688,572.25	39.73698552	-80.8287
700.00	0.00	0.00	700.00	0.00	0.00	14,431,007.47	1,688,572.25	39.73698552	-80.8287
800.00	0.00	0.00	800.00	0.00	0.00	14,431,007.47	1,688,572.25	39.73698552	-80.8287
900.00	0.00	0.00	900.00	0.00	0.00	14,431,007.47	1,688,572.25	39.73698552	-80.8287
1,000.00	0.00	0.00	1,000.00	0.00	0.00	14,431,007.47	1,688,572.25	39.73698552	-80.8287
1,100.00	0.00	0.00	1,100.00	0.00	0.00	14,431,007.47	1,688,572,25	39.73698552	-80.8287
1,200.00	0.00	0.00	1,200.00	0.00	0.00	14,431,007.47	1,688,572.25	39.73698552	-80.8287
	jin 1º/100' bui		()======			14139 1481 210	(144+(+)		
1,300.00	1.00	255.00	1,299,99	-0.23	-0.84	14,431,007.25	1,688,571.41	39.73698491	-80.8287
1,400.00	2.00	255.00	1,399.96	-0.90	-3.37	14,431,006.57	1,688,568.88	39.73698306	-80.8287
1,500.00	3.00	255.00	1,499.86	-2.03	-7.58	14,431,005.44	1,688,564.67	39.73697998	-80.8287
1,600.00	4.00	255.00	1,599.67	-3.61	-13,48	14,431,003.86	1,688,558.77	39.73697567	-80.8287
1,700.00	5.00	255.00	1,699.37	-5.64	-21.06	14,431,001.83	1,688,551.19	39.73697013	-80.8287
and a state of the second	00° tangent					e de rederente	ICHAILING NOT		
1,800.00	5.00	255.00	1,798.98	-7.90	-29.48	14,430,999.57	1,688,542.77	39.73696398	-80.8288
1,900.00	5.00	255.00	1,898.60	-10.15	-37,90	14,430,997.32	1,688,534,36	39.73695783	-80.8288
2,000.00	5.00	255.00	1,998.22	-12.41	-46.32	14,430,995.06	1,688,525.94	39.73695168	-80.8288
2,100.00	5.00	255.00	2,097.84	-14.67	-54.73	14,430,992.81	1,688,517.52	39,73694553	-80,8288
2,200.00	5.00	255.00	2,197,46	-16.92	-63.15	14,430,990.55	1,688,509.10	39.73693938	-80.8289
2,300.00	5.00	255.00	2,297.08	-19.18	-71.57	14,430,988.30	1,688,500.68	39,73693323	-80.8289
2,400.00	5.00	255.00	2,396,70	-21.43	-79,99	14,430,986.04	1,688,492.26	39,73692708	-80.8289
2,500.00	5.00	255.00	2,496.32	-23.69	-88.41	14,430,983.78	1,688,483.84	39.73692093	-80.8290
2,599.99	5.00	255.00	2,595.94	-25.94	-96.83	14,430,981.53	1,688,475.43	39.73691478	-80.8290
2,699,99	5.00	255.00	2,695.56	-28.20	-105.25	14,430,979.27	1,688,467.01	39,73690863	-80,8290
2,799.99	5.00	255.00	2,795.17	-30.46	-113,66	14,430,977.02	1,688,458.59	39.73690248	-80,8291
2,804.84	5.00	255.00	2,800.00	-30.57	-114.07	14,430,976.91	1,688,458.18	39.73690218	-80.8291
Conception of the local of	/100' turn	200.00	2,000.00	-00.07	-114201	, il inseler ere i	10001100.10		
2,877.92	5.00	229.64	2,872.81	-33.45	-119,58	14,430,974.02	1,688,452.68	39.73689428	-80.8291
	/100' build/tur		-			A MILLING COM	Area and a second		
2,899.99	5.66	230.06	2,894.79	-34.77	-121.14	14,430,972.70	1,688,451.11	39.73689066	-80.8291
2,999.99	8.66	231.17	2,994.00	-42.66	-130,79	14,430,964.81	1,688,441,46	39.73686904	-80.8291
3,099.99	11.66	231.70	3,092.42	-53.65	-144.58	14,430,953.83	1,688,427.67	39.73683895	-80.8292
3,199.99	14.66	232.03	3,189.79	-67.69	-162.49	14,430,939.78	1,688,409.76	39,73680047	-80.8292
3,299,99	17.66	232.24	3,285.82	-84.77	-184.46	14,430,922,71	1,688,387,80	39.73675369	-80.8293
3.378.57	20.01	232.36	3,360.19	-100.28	-204.53	14,430,907.20	1,688,367.73	39,73671120	-80.8294
Begin 20	.01° tangent								
3,399.99	20.01	232.36	3,380.32	-104.75	-210.33	14,430,902.72	1,688,361.92	39.73669894	-80.8294
3,499.99	20.01	232.36	3,474.28	-125.65	-237.43	14,430,881.82	1,688,334.82	39.73664169	-80.8295
3,599.99	20.01	232.36	3,568.24	-146.55	-264.53	14,430,860.92	1,688,307.72	39.73658444	-80.8296
3,699.99	20.01	232,36	3,662.20	-167.45	-291.63	14,430,840.03	1,688,280.62	39.73652719	-80.8297
3,799.99	20.01	232.36	3,756.17	-188.34	-318.73	14,430,819.13	1,688,253.52	39.73646994	-80.8298
3,899.99	20.01	232.36	3,850.13	-209.24	-345.83	14,430,798.23	1,688,226.42	39.73641269	-80.8299
3,999.99	20.01	232.36	3,944.09	-230.14	-372.93	14,430,777.33	1,688,199.32	39.73635544	-80.8300
4,099.99	20.01	232.36	4,038.05	-251.04	-400.03	14,430,756.44	1,688,172.22	39,73629818	-80.8301
4,199.99	20.01	232.36	4,132.01	-271.94	-427,13	14,430,735.54	1,688,145.12	39.73624093	-80.8302
4,299.99	20.01	232,36	4,225.98	-292.83	-454.23	14,430,714.64	1,688,118.02	39,73618368	-80.8303
4,399.99	20.01	232.36	4,319.94	-313.73	-481.33	14,430,693.74	1,688,090.92	39.73612643	-80.8304
4,499.99	20.01	232.36	4,413.90	-334.63	-508.43	14,430,672.84	1,688,063.82	39,73606918	-80.8305

8/5/2020 4:49:13PM

COMPASS 5000.14 Build 85

-- A E + A 2 2 2 8 MOD



Planning Report - Geographic 4705102228 M00

 Database:
 DB_Aug1919_v14

 Company:
 Tug Hill Operating LLC

 Project:
 Marshall County, West Virginia.

 Site:
 Goudy

 Well:
 Goudy 1S-08HM (I)

 Wellbore:
 Original Hole

 Design:
 rev3

Local Co-ordinate Reference: TVD Reference: MD Reference: North Reference: Survey Calculation Method: Well Goudy 1S-08HM (I) RKB=1241+13 @ 1254.00usft RKB=1241+13 @ 1254.00usft Grid Minimum Curvature

leasured			Vertical			Map	Мар		
Depth (usft)	Inclination (°)	Azimuth	Depth (usft)	+N/-S (usft)	+E/-W (usft)	Northing (usft)	Easting (usft)	Latitude	Longitude
4,599.99	20.01	232.36	4,507.86	-355,53	-535.53	14,430,651.95	1,688,036.72	39,73601193	-80,83060
4,699,99	20.01	232,36	4,601.82	-376.42	-562.63	14,430,631.05	1,688,009.62	39.73595468	-80,83070
4,799.99	20.01	232,36	4,695.79	-397.32	-589,73	14,430,610.15	1,687,982.52	39.73589743	-80.83080
4,899.99	20.01	232.36	4,789.75	-418.22	-616.83	14,430,589.25	1,687,955.42	39.73584018	-80.83089
4,999,99	20.01	232.36	4,883.71	-439.12	-643.93	14,430,568.36,	1,687,928,32	39.73578293	-80.83099
5,099.99	20.01	232.36	4,977.67	-460.02	-671.03	14,430,547,46	1,687,901.22	39.73572567	-80.83109
5,199.99	20.01	232.36	5,071.63	-480.91	-698.13	14,430,526.56	1,687,874.12	39.73566842	-80.83118
5,299.99	20.01	232.36	5,165.59	-501.81	-725.23	14,430,505.66	1,687,847.02	39.73561117	-80.8312
5,399.99	20.01	232.36	5,259.56	-522.71	-752.33	14,430,484.76	1,687,819.92	39.73555392	-80.8313
2 - 1 - 1 - 1 - 1 - 1 - 1 - 1 - 1 - 1 -	20.01	232.36	5,353.52	-543.61	-779.43	14,430,463.87	1.687,792.82	39,73549667	-80.83147
5,499.99					-806.53		1,687,765.72	39.73543942	-80.8315
5,599.99	20.01	232.36	5,447.48	-564.50		14,430,442.97			-80.83167
5,699.99	20.01	232.36	5,541.44	-585.40	-833,63	14,430,422.07	1,687,738,62	39.73538216	-80.83176
5,799.99	20.01	232.36	5,635,40	-606.30	-860.73	14,430,401.17	1,687,711.52	39.73532491	
5,899.99	20.01	232.36	5,729.37	-627.20	-887.83	14,430,380.28	1,687,684.42	39.73526766	-80.8318
5,981.72	20.01	232.36	5,806.16	-644,28	-909.98	14,430,363.20	1,687,662.27	39.73522087	-80.83194
	/100' build/tur								
5,999.99	20.24	228.17	5,823.32	-648.29	-914.81	14,430,359.18	1,687,657.44	39.73520986	-80.8319
6,099.99	23.06	207.74	5,916.39	-677.21	-936.85	14,430,330.26	1,687,635.40	39.73513056	-80.8320
6,199.99	27,87	192.77	6,006.74	-717.40	-951.16	14,430,290.07	1,687,621.10	39,73502025	-80.8320
6,299.99	33.83	182.31	6,092.61	-768.09	-957.45	14,430,239.38	1,687,614.80	39.73488108	-80.8321
6,399,99	40.42	174.78	6,172.34	-828.29	-955.62	14,430,179.18	1,687,616.63	39.73471575	-80.83210
6,499.99	47.39	169.09	6,244.37	-896.82	-945.69	14,430,110.65	1,687,626.56	39,73452748	-80,8320
6,536.56	50,00	167.33	6,268.51	-923.71	-940.07	14,430,083,76	1,687,632.18	39.73445361	-80,8320
	°/100' build/tu		index and						
6,599,99	55.73	163.92	6,306.79	-972.65	-927.47	14,430,034.83	1,687,644.78	39.73431915	-80.8320
6,699,99	64.93	159.38	6,356.26	-1,054.95	-900.01	14,429,952.53	1,687,672.25	39,73409299	-80.8319
6,799.99	74.24	155,49	6,391.12	-1,141.34	-864.01	14,429,866.13	1,687,708.25	39.73385555	-80.83178
6,899.99	83.61	151.94	6,410.31	-1,229.20	-820.56	14,429,778,28	1,687,751,69	39,73361404	-80,8316
6,957.31	89.00	149.98	6,414.00	-1,279.19	-792.80	14,429,728.29	1,687,779.45	39.73347661	-80.8315
		140,00	0,414.00	1,210.10	102.00	11,120,120,20			
	.00° lateral	4 40 00			774 45	44 400 004 04	1 007 000 00	39.73337504	-80.8314
6,999.99	89.00	149.98	6,414.74	-1,316.13	-771.45	14,429,691.34	1,687,800.80		-80.8312
7,099.99	89.00	149.98	6,416.48	-1,402.70	-721.42	14,429,604.77	1,687,850.83	39.73313703	
7,199.99	89,00	149.98	6,418.23	-1,489.27	-671.40	14,429,518.20	1,687,900.86	39.73289903	-80.83110
7,299.99	89.00	149.98	6,419.97	-1,575.84	-621.37	14,429,431.63	1,687,950.88	39.73266102	-80.8309
7,399.99	89.00	149.98	6,421.71	-1,662.41	-571.34	14,429,345.07	1,688,000.91	39.73242302	-80,8307
7,499.99	89.00	149.98	6,423.45	-1,748.98	-521.32	14,429,258.50	1,688,050.93	39.73218501	-80.8305
7,599.98	89.00	149.98	6,425.19	-1,835.55	-471.29	14,429,171.93	1,688,100.96	39.73194701	-80.8303
7,699.98	89.00	149.98	6,426.93	-1,922.12	-421.27	14,429,085.36	1,688,150.99	39,73170900	-80,8302
7,799.98	89.00	149.98	6,428,67	-2,008.69	-371.24	14,428,998.79	1,688,201.01	39.73147099	-80.8300
7,899.98	89.00	149.98	6,430.41	-2,095.26	-321.21	14,428,912.22	1,688,251.04	39.73123298	-80,8298
7,999.98	89.00	149.98	6,432.16	-2,181.83	-271.19	14,428,825.65	1,688,301.07	39.73099498	-80.8296
8,099.98	89.00	149.98	6,433.90	-2,268.39	-221.16	14,428,739.08	1,688,351.09	39.73075697	-80,8295
8,199.98	89.00	149.98	6,435.64	-2,354.96	-171.13	14,428,652.51	1,688,401,12	39.73051896	-80.8293
8,299.98	89.00	149.98	6,437.38	-2,441.53	-121.11	14,428,565.94	1,688,451.15	39.73028095	-80.8291
8,399.98	89.00	149.98	6,439.12	-2,528.10	-71.08	14,428,479.37	1,688,501.17	39.73004294	-80.8289
8,499.98	89.00	149.98	6,440.86	-2,614.67	-21.05	14,428,392.80	1,688,551.20	39.72980494	-80.8287
8,599.98	89.00	149.98	6,442.60	-2,701.24	28.97	14,428,306.23	1,688,601.23	39.72956693	-80.8286
8,699.98	89.00	149.98	6,444.35	-2,787.81	79.00	14,428,219.66	1,688,651.25	39.72932892	-80.8284
8,799.98	89.00	149.98	6,446.09	-2,874.38	129.03	14,428,133.09	1,688,701.28	39.72909091	-80.8282
8,899.98	89.00	149.98	6,447.83	-2,960.95	179.05	14,428,046.52	1,688,751,31	39.72885290	-80.8280
8,999.98	89.00	149.98	6,449.57	-3,047.52	229.08	14,427,959.95	1,688,801.33	39.72861489	-80.8279
9,099.98	89.00	149.98	6,451.31	-3,134.09	279.11	14,427,873.38	1,688,851.36	39.72837688	-80.8277
9,199.98	89,00	149.98	6,453.05	-3,220.66	329.13	14,427,786.81	1,688,901.39	39.72813887	-80.8275
9,299.98	89.00	149.98	6,454.79	-3,307.23	379,16	14,427,700.24	1,688,951.41	39.72790085	-80.8273



DB_Aug1919_v14

Goudy 1S-08HM (I)

Original Hole

Goudy

rev3

Tug Hill Operating LLC

Marshall County, West Virginia.

Database:

Company:

Project:

Wellbore:

Design:

Site:

Well:

4705102228 MOD Planning Report - Geographic

Local Co-ordinate Reference: TVD Reference: MD Reference: North Reference: Survey Calculation Method: Well Goudy 1S-08HM (I) RKB=1241+13 @ 1254.00usft RKB=1241+13 @ 1254.00usft Grid Minimum Curvature

ned Survey								F7	
Measured Depth	Inclination	Azimuth	Vertical Depth	+N/-S	+E/-W	Map Northing	Map Easting		
(usft)	(°)	(*)	(usft)	(usft)	(usft)	(usft)	(usft)	Latitude	Longitude
9,399.98	89.00	149.98	6,456.53	-3,393.80	429.19	14,427,613.68	1,689,001.44	39.72766284	-80.827199
9,499.98	89.00	149,98	6,458.28	-3,480.37	479,21	14,427,527,11	1,689,051,46	39,72742483	-80.82702
9,599.98	89.00	149.98	6,460.02	-3,566.94	529.24	14,427,440.54	1,689,101.49	39.72718682	-80.82684
9,699.98	89.00	149.98	6,461.76	-3,653.51	579,26	14,427,353.97	1,689,151.52	39,72694881	-80,82666
9,799.98	89.00	149.98	6,463.50	-3,740.08	629,29	14,427,267.40	1,689,201.54	39.72671080	-80.82648
9,899.98	89.00	149.98	6,465.24	-3,826.65	679.32	14,427,180.83	1,689,251,57	39,72647278	-80,82631
9,999.98	89.00	149.98	6,466.98	-3,913.22	729.34	14,427,094.26	1,689,301.60	39.72623477	-80.82613
10,099.98	89.00	149.98	6,468.72	-3,999.78	779.37	14,427,007.69	1,689,351.62	39.72599676	-80.82595
10,199.98	89.00	149.98	6,470.47	-4,086.35	829.40	14,426,921.12	1,689,401.65	39.72575874	-80.82578
10,299.98	89.00	149.98	6,472.21	-4,172.92	879.42	14,426,834.55	1,689,451.68	39.72552073	-80,82560
10,399.98	89.00	149.98	6,473.95	-4,259.49	929,45	14,426,747.98	1,689,501,70	39.72528271	-80.82542
10,499.98	89.00	149.98	6,475.69	-4,346.06	979.48	14,426,661.41	1,689,551,73	39.72504470	-80.82524
10,599.98	89.00	149.98	6,477.43	-4,432.63	1,029.50	14,426,574.84	1,689,601.76	39.72480669	-80.82507
10,699.98	89.00	149.98	6,479.17	-4,519.20	1,079.53	14,426,488.27	1,689,651.78	39.72456867	-80.82489
10,799.98	89.00	149.98	6,480.91	-4,605.77	1,129.56	14,426,401,70	1,689,701,81	39.72433065	-80.82471
	89.00	149.98	6,482.65	-4,692.34	1,179.58	14,426,315.13	1,689,751.84	39.72409264	-80.82453
10,899.98						Contraction and the second second		39.72385462	-80.82436
10,999.98	89.00	149.98	6,484.40	-4,778.91	1,229.61	14,426,228.56	1,689,801.86		-80.82418
11,099,98	89.00	149.98	6,486.14	-4,865.48	1,279.64	14,426,141.99	1,689,851.89	39.72361661	-80.82400
11,199.98	89.00	149.98	6,487.88	-4,952.05	1,329.66	14,426,055.42	1,689,901.92	39,72337859	-80.82382
11,299,98	89.00	149.98	6,489.62	-5,038.62	1,379,69	14,425,968.85	1,689,951,94	39.72314057	
11,399.98	89.00	149.98	6,491.36	-5,125.19	1,429.72	14,425,882.29	1,690,001.97	39,72290256	-80.82365
11,499.98	89,00	149.98	6,493.10	-5,211.76	1,479.74	14,425,795.72	1,690,051.99	39.72266454	-80.82347
11,599.98	89.00	149.98	6,494.84	-5,298.33	1,529.77	14,425,709.15	1,690,102.02	39.72242652	-80,82329
11,699.98	89.00	149.98	6,496.59	-5,384.90	1,579.79	14,425,622.58	1,690,152,05	39,72218850	-80.82312
11,799.98	89.00	149.98	6,498.33	-5,471.47	1,629.82	14,425,536.01	1,690,202.07	39.72195049	-80.82294
11,899.98	89.00	149.98	6,500.07	-5,558.04	1,679.85	14,425,449.44	1,690,252.10	39.72171247	-80.82276
11,999.98	89.00	149.98	6,501.81	-5,644.61	1,729.87	14,425,362.87	1,690,302.13	39.72147445	-80.82258
12,099.98	89.00	149.98	6,503.55	-5,731.17	1,779.90	14,425,276.30	1,690,352.15	39.72123643	-80.8224
12,199.98	89,00	149.98	6,505.29	-5,817.74	1,829.93	14,425,189.73	1,690,402.18	39.72099841	-80.82223
12,299.98	89,00	149.98	6,507.03	-5,904.31	1,879.95	14,425,103.16	1,690,452.21	39.72076039	-80.82205
12,399,98	89.00	149.98	6,508.77	-5,990.88	1,929.98	14,425,016.59	1,690,502,23	39.72052237	-80.82187
12,499.98	89.00	149.98	6,510,52	-6,077.45	1,980.01	14,424,930.02	1,690,552.26	39.72028435	-80.82170
12,599.98	89.00	149.98	6,512.26	-6,164.02	2,030.03	14,424,843.45	1,690,602.29	39.72004633	-80,82152
12,699.97	89.00	149.98	6,514.00	-6,250.59	2,080.06	14,424,756.88	1,690,652,31	39,71980831	-80,82134
12,799.97	89.00	149.98	6,515.74	-6,337.16	2,130.09	14,424,670.31	1,690,702.34	39,71957029	-80.82117
12,899.97	89.00	149.98	6,517.48	-6,423.73	2,180.11	14,424,583,74	1,690,752.37	39.71933227	-80.82099
12,999.97	89.00	149.98	6,519.22	-6,510.30	2,230.14	14,424,497.17	1,690,802.39	39.71909425	-80.8208
13,099.97	89.00	149.98	6,520.96	-6,596.87	2,280.17	14,424,410.60	1,690,852.42	39.71885623	-80.82063
13,199.97	89.00	149.98	6,522.71	-6,683.44	2,330.19	14,424,324.03	1,690,902,45	39.71861820	-80.82046
13,299.97	89.00	149.98	6,524.45	-6,770.01	2,380.22	14,424,237.46	1,690,952.47	39.71838018	-80.82028
13,399.97	89,00	149.98	6,526.19	-6,856.58	2,430.25	14,424,150.90	1,691,002.50	39.71814216	-80.82010
13,499.97	89.00	149.98	6,527.93	-6,943.15	2,480.27	14,424,064.33	1,691,052.52	39.71790414	-80.81992
13,599.97	89.00	149.98	6,529.67	-7,029.72	2,530.30	14,423,977.76	1,691,102.55	39.71766611	-80.81975
13,699.97	89.00	149.98	6,531.41	-7,116.29	2,580.32	14,423,891.19	1,691,152.58	39.71742809	-80.81957
		149.98	6,533.15	-7,202.86	2,630.35	14,423,804.62	1,691,202.60	39.71719007	-80.81939
13,799.97	89.00		100 March 100 Ma		2,680.38	14,423,718.05	1,691,252.63	39.71695204	-80.81922
13,899.97	89.00	149.98	6,534.89	-7,289.43			1,691,302.66	39.71671402	-80.81904
13,999.97	89.00	149.98	6,536.64	-7,376.00	2,730.40	14,423,631,48			-80.81886
14,099.97	89.00	149.98	6,538.38	-7,462.56	2,780.43	14,423,544.91	1,691,352.68	39,71647599	
14,199.97	89.00	149.98	6,540.12	-7,549.13	2,830.46	14,423,458.34	1,691,402.71	39.71623797	-80.81868
14,299.97	89.00	149.98	6,541.86	-7,635.70	2,880.48	14,423,371.77	1,691,452.74	39.71599995	-80.8185
14,399.97	89.00	149.98	6,543.60	-7,722.27	2,930.51	14,423,285.20	1,691,502.76	39.71576192	-80.81833
14,499.97	89,00	149.98	6,545.34	-7,808.84	2,980.54	14,423,198.63	1,691,552.79	39.71552389	-80.81815
14,599.97	89.00	149.98	6,547.08	-7,895.41	3,030.56	14,423,112.06	1,691,602.82	39.71528587	-80.81797
14,699.97	89.00	149.98	6,548.83	-7,981.98	3,080.59	14,423,025,49	1,691,652.84	39.71504784	-80.81780

TUG HILL

Planned Survey

4705102228 MOD

Planning Report - Geographic

Database: DB Aug1919 v14 Local Co-ordinate Reference: Well Goudy 1S-08HM (I) Tug Hill Operating LLC Company: TVD Reference RKB=1241+13 @ 1254.00usft Project: Marshall County, West Virginia. MD Reference: RKB=1241+13 @ 1254,00usft Site: Goudy North Reference: Grid Well: Goudy 1S-08HM (I) Survey Calculation Method: Minimum Curvature Wellbore: **Original Hole** Design: rev3

Measured Vertical Map Мар Depth Easting Depth Inclination +N/-S +F/-W Northing Azimuth (usft) (usft) (usft) (usft) (°) (°) (usft) (usft) Latitude Longitude 89.00 6 552 31 14,422,852,35 1,691,752.90 -80 81744754 14 899 97 149 98 -8.155.12 3.180.64 39 71457179 14,999.97 89 00 149.98 6,554.05 -8,241.69 3 230.67 14,422,765.78 1,691,802.92 39,71433376 -80.81727027 15,099.97 89.00 149.98 6.555.79 -8,328.26 3,280,70 14,422,679.21 1,691,852.95 39.71409574 -80.81709300 15,199,97 89.00 149.98 6,557.53 -8,414.83 3,330.72 14,422,592.64 1,691,902.98 39.71385771 -80.81691574 15,299.97 89.00 149.98 6.559.27 -8.501.40 3.380.75 14,422,506.07 1,691,953.00 39.71361968 -80.81673848 6.561.01 -8,587.97 1.692.003.03 39.71338165 -80.81656121 15,399,97 89.00 149.98 3,430,78 14 422 419 51 6.562.76 -8,674.54 3,480.80 14,422,332.94 1,692,053.05 39.71314362 -80.81638395 15,499.97 89.00 149.98 6 564 50 39,71290559 -80.81620669 89 00 -8 761 11 3 530 83 14,422,246.37 1,692,103.08 15,599,97 149.98 -80.81602943 15,699,97 89.00 149.98 6.566.24 -8.847.68 3.580.85 14,422,159,80 1.692.153.11 39.71266757 15,799,97 89.00 149.98 6 567 98 -8 934 25 3 630 88 14 422 073.23 1.692 203.13 39,71242954 -80.81585218 89.00 149.98 6.569.72 -9,020.82 3.680.91 14,421,986.66 1,692,253.16 39.71219151 -80.81567492 15,899.97 89.00 149.98 6,571.46 -9,107.39 3,730.93 14,421,900.09 1,692,303.19 39.71195348 -80.81549767 15,999.97 39.71171545 -80.81532041 89.00 6 573.20 -9.193.95 3,780.96 14,421,813,52 1.692.353.21 16 099 97 149.98 16.199.97 89.00 149.98 6,574.95 -9.280.52 3,830.99 14,421,726.95 1,692,403.24 39.71147742 -80.81514316 -80.81496591 -9.367.09 3.881.01 39,71123939 16,299,97 89.00 149,98 6 576 69 14,421,640.38 1.692.453.27 39.71100136 -80.81478866 16,399.97 89.00 149.98 6,578.43 -9,453.66 3,931.04 14,421,553.81 1,692,503.29 39 71076333 -80 81461141 16,499.97 89.00 149.98 6.580.17 -9.540.23 3.981.07 14,421,467.24 1,692,553.32 -80.81443416 16.599.97 89.00 149,98 6,581.91 -9,626.80 4,031.09 14,421,380.67 1,692,603.35 39,71052529 -80.81425692 16,699.97 89.00 149,98 6.583.65 -9,713.37 4,081.12 14,421.294.10 1,692,653.37 39 71028726 6,585.39 -9,799.94 4,131.15 14,421,207.53 1,692,703,40 39.71004923 -80.81407967 89.00 149.98 16,799,97 89.00 6,587.13 -9,886.51 4,181.17 14,421,120.96 1,692,753.43 39 70981120 -80,81390243 16.899.97 149.98 14,421,034.39 39.70957317 -80.81372519 89.00 149.98 6.588.88 -9.973.08 4.231.20 1,692,803,45 16,999,97 39.70933513 -80.81354795 17,099.97 89.00 149.98 6.590,62 -10.059.65 4.281.23 14,420,947.82 1,692,853.48 39,70909710 -80.81337071 1,692,903.51 17,199,97 89.00 149.98 6.592.36 -10.146.224.331.25 14,420,861,25 -80.81319347 89.00 149.98 6,594.10 -10,232.79 4,381.28 14,420,774.68 1,692,953.53 39.70885907 17.299.97 -80.81301623 17,399.97 89.00 149.98 6,595.84 -10,319.36 4,431.31 14,420,688.12 1,693,003.56 39.70862103 17,499.97 6,597.58 4,481.33 14,420,601.55 1,693,053.58 39.70838300 -80.81283899 89.00 149.98 -10.405.9389.00 6,599.32 -10,492.50 4,531.36 14,420,514.98 1,693,103.61 39.70814496 -80.81266176 17.599.97 149.98 39.70790693 -80.81248452 4 581.38 14 420 428.41 1.693.153.64 17,699.96 89 00 149.98 6 601.06 -10 579.07 14,420,341.84 1,693,203.66 39.70766890 -80.81230729 17,799.96 89.00 149.98 6.602.81 -10,665.64 4.631.41 4.681.44 39.70743086 -80.81213006 -10,752.21 17,899.96 89.00 149.98 6,604,55 14,420,255,27 1.693.253.69 39.70736900 -80.81208400 89.00 149,98 6.605.00 -10,774.70 4,694,44 14,420,232,77 1,693,266,69 17.925.95

PBHL/TD 17925.95 MD/6605.00 TVD **Design Targets** Target Name +E/-W hit/miss target **Dip Angle** Dip Dir. TVD +N/-S Northing Easting - Shape (usft) (usft) (usft) (usft) (usft) (°) (°) Latitude Longitude 39.73347708 -80.83153085 6,414.00 -1.279.02-792.71 14 429 728 45 1 687 779 54 Goudy 1S-08HM LP 0.00 0.01 - plan misses target center by 0.16usft at 6957.21usft MD (6414.00 TVD, -1279.10 N, -792.85 E) - Point 4,694.44 14,420,232.77 1,693,266.69 39.70736900 -80.81208400 Goudy 1S-08HM BHL r3 0.00 0.01 6,605.00 -10,774.70 - plan hits target center - Point

NOV 0 a ECZO

English



Planning Report - Geographic

Database:	DB_Aug1919_v14	Local Co-ordinate Reference:	Well Goudy 1S-08HM (I)
Company:	Tug Hill Operating LLC	TVD Reference:	RKB=1241+13 @ 1254.00usft
Project:	Marshall County, West Virginia.	MD Reference:	RKB=1241+13 @ 1254.00usft
Site:	Goudy	North Reference:	Grid
Well:	Goudy 1S-08HM (I)	Survey Calculation Method:	Minimum Curvature
Wellbore:	Original Hole	and the same water and the second	
Design:	rev3		

Casing Points

Measured Depth (usft)	Vertical Depth (usft)		Name	Casing Diameter ('')	Hole Diameter ('')
1,000.00	1,000.00	13 3/8" Casing		13-3/8	17
2,604.07	2,600.00	9 5/8" Casing		9-5/8	12-1/4

Measured	Vertical	Local Coor	dinates		
Depth (usft)	Depth (usft)	+N/-S (usft)	+E/-W (usft)	Comment	
1,200.00	1,200.00	0.00	0.00	KOP Begin 1°/100' build	
1,700.00	1,699.37	-5.64	-21.06	Begin 5.00° tangent	
2,804.84	2,800.00	-30.57	-114.07	Begin 3°/100' turn	
2,877.92	2,872.81	-33.45	-119.58	Begin 3°/100' build/turn	
3,378.57	3,360.19	-100.28	-204.53	Begin 20.01° tangent	
5,981.72	5,806.16	-644.28	-909.98	Begin 8°/100' build/turn	
6,536.56	6,268.51	-923.71	-940.07	Begin 10°/100' build/turn	
6,957.31	6,414.00	-1,279.19	-792.80	Begin 89.00° lateral	
17,925,95	6,605.00	-10,774.70	4,694.44	PBHL/TD 17925.95 MD/6605.00 TVD	

RECEIVED Office of Oil and Gas

NOV 0 6 2020

WV Department of Environmental Protection



9/2/2020

Well Site Safety Plan Tug Hill Operating, LLC

Well Name:Goudy 1S-8HM

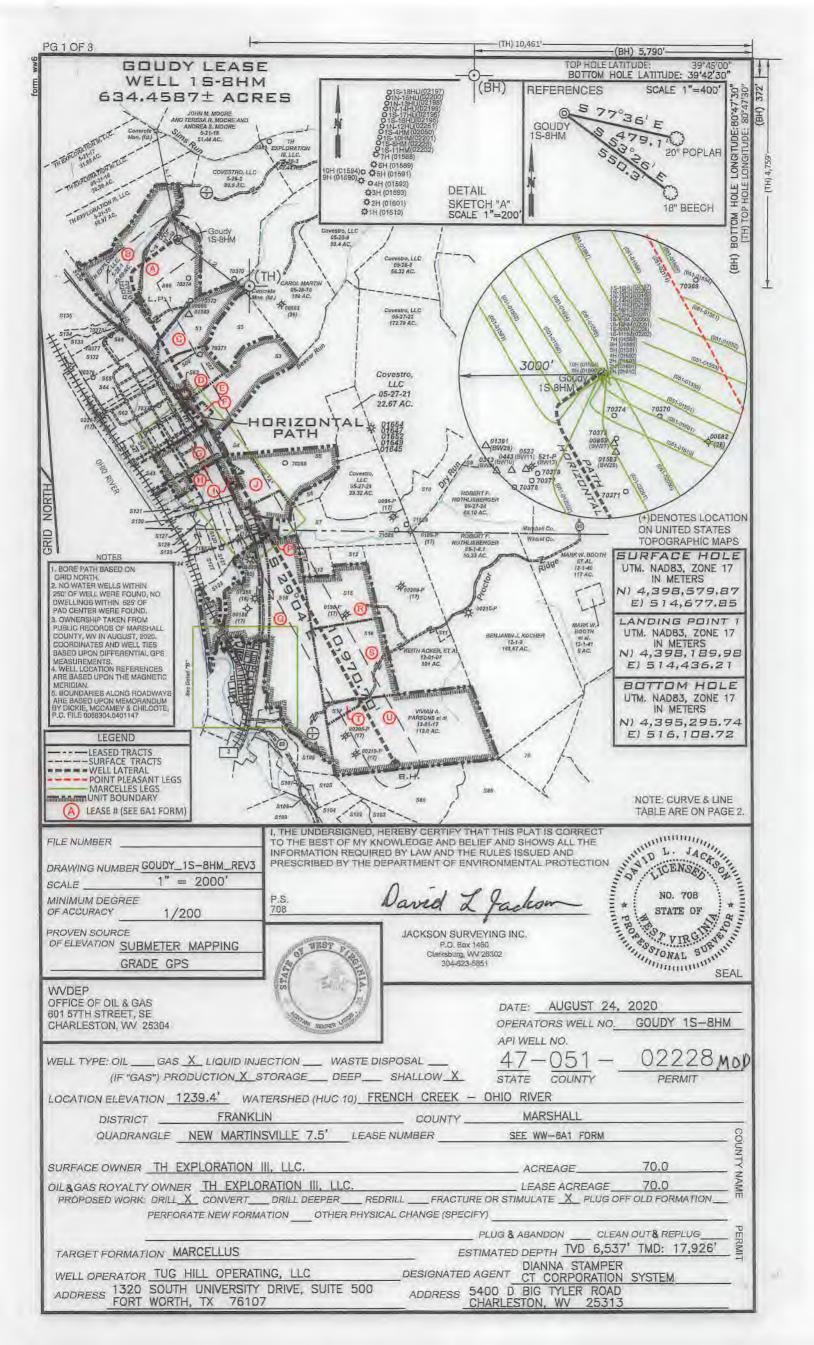
Pad Location: Goudy Pad

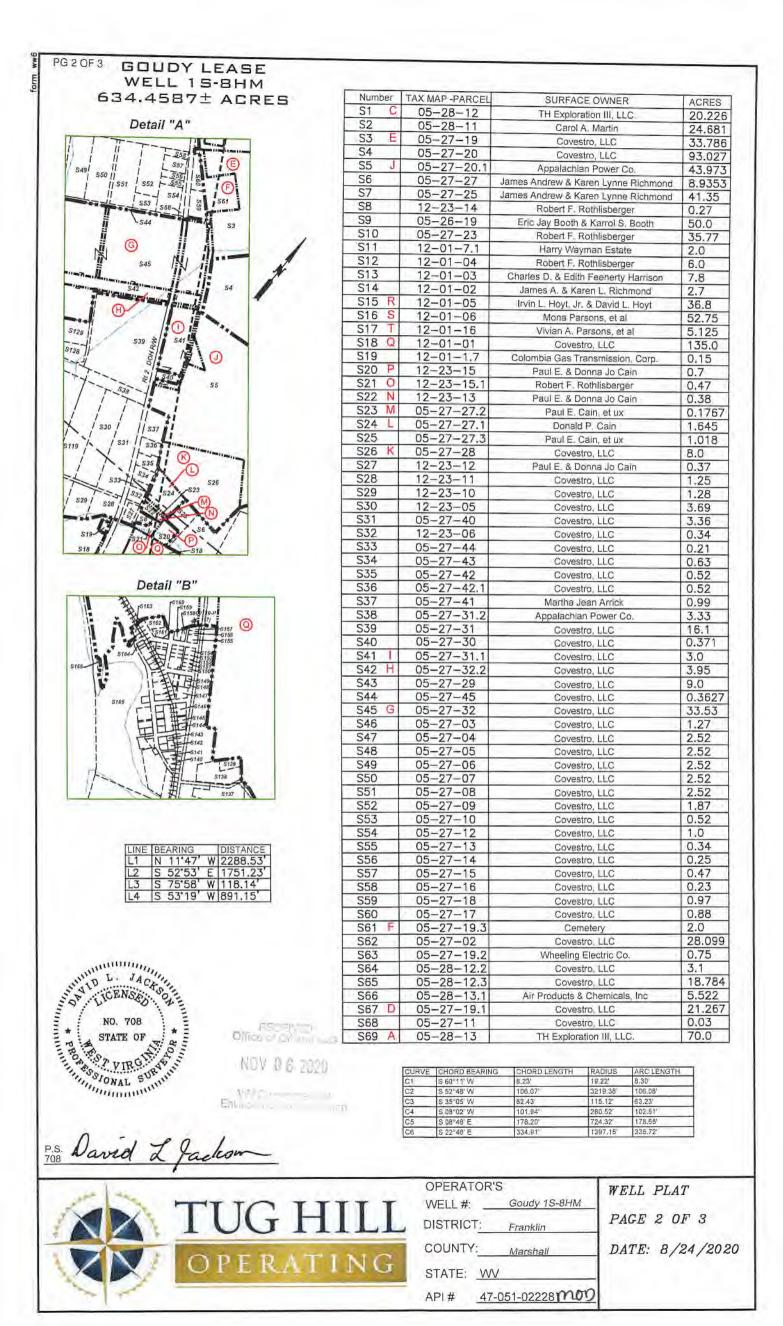
Marshall County, West Virginia UTM (meters), NAD83, Zone 17:

> Northing: 4,398,579.87 Easting: 514,677.85

RECEIVED Office of Oil and Gas September 2020

WV Department of Environmental Production





PG 3 OF 3 GOUDY LEASE WELL 15-8HM 634.4587± ACRES

WWE

Number	TAX MAP -PARCEL	SURFACE OWNER	ACRES	Number	TAX MAP -PARCEL	SURFACE OWNER	ACRES
S70	12-01-19	Steven J. & Susan L. Hafer	36.5	S109	12-01-22	W.D. & R.A. Glover	18.84
S71	12-01-31	Sleven Jack & Susan Louise Hafer	20.0	S110	12-01-23.2	Sharon Maye McKinney	0.782
S72	12-01-20	Charles E. Frohnapfel, Trustee of the	126.0	S111	12-01-23	Danny E. & Jill L. McKinney	1.55
10.00		Charles E. Frohnapfel Living Trust Dated		S112	12-01-23.1	W.E & R.A. Glover	34.17
		October 3, 2017		S113	12-01-25.1	Timothy Q. & Ronda K. Bohrer	1.2
S73	12-02-01	Nelson M. & Mary D. Miller	49.0	S114	12-01-24	Mitzilou Cecil, Trustee of the Tiger	0.85
S74	12-01-34.1	Herbert Parsons & Virginia Yoho Roy	2.0		3.4.7.4.4	Cecil Irrevocable	0.00
S75	12-01-34	John D. Amnah	38.0	S115	12-06-02	Brock T. Conner	23.83
S76	12-02-07	John D. Amnah	44.5	S116	12-06-49	Kirkland Enterprises, LLC.	10.32
S77	12-06-52	John D. Amnah	6.46	S117	12-06-51	Steven & Susan Hafer	0.599
S78	12-01-33	James & Charlene Lemley	1.06	S118	12-06-48	Ronald E. & Susan L. McCov	0.36
S79	12-01-29	Baxter Farm, LLC	2.0	S119L	05-27-39	Covestro, LLC	3.74
S80	12-06-26.3	Richard L. & Donna L, Erlewine	20.96	S120	12-23-04	Pittsburgh Plate Glass Corp.	2.41
S81	12-06-26	Larry K. Keene	6.69	S121	12-23-09	Covestro, LLC	3.95
S82	12-06-24	Mark D. Baxter	84.92	S122	12-23-09		
S83	12-06-06	Baxter Farm, LLC	88.8	S122		Dora N. Moore Hrs., Et al	6.95
S84	12-01-32	Baxter Farm, LLC	78.74	S123	12-01-1.5	United States of America	7.14
S85	12-01-28	Steven J. & Susan L. Hafer	88.39		12-23-02	Covestro, LLC	1.27
S86	12-01-18	Travis Darrell Blake & Angela Dawn Mitchell		S125	12-23-03	Covestro, LLC	4.67
S87	12-01-18 12-6A-11.2		48.4	S126	12-27-38	Covestro, LLC	2.72
S88		Robert L. & Mary Ellen Stillwagoner	0.38	S127	12-27-37	Covestro, LLC	3.20
S89	12-06-18.1	Janice Haudenschilt	1.15	S128	12-27-35	Covestro, LLC	1.79
	12-06-18	Shelia Diane Gore	0.34	S129	12-27-34	Covestro, LLC	1.91
S90	12-6A-11.1	Robert L. & Mary Ellen Stillwagoner	0.66	S130	12-27-36	Covestro, LLC	1.58
S91	12-6A-11	Robert L. & Mary Ellen Stillwagoner	2.38	S131	12-27-33	Covestro, LLC	1.95
S92	12-6A-10	Jay Edward & Kathleen S. Smith	3.35	S132	05-28-13.2	Covestro, LLC	11.02
S93	12-6A-09	Joyce Kay Morris (L/E), Robert D. Jr. &	3.52	5133	05-28-1.1	Covestro, LLC	5.2217
		Marsha J. Morris		S134	05-28-1.4	Covestro, LLC	11.69
S94	12-6A-08	Candis Darlene Clark	3.43	S135	05-28-1.2	Covestro, LLC	21.62
S95	12-6A-07	Janice Capobianco	8.47	S136	05-21-3.1	Eagle Natruim, LLC	98.61
S96	12-6A-06	Ronald E. & Susan L. McCoy	2.09	S137	12-01-1.2	West Virginia Dept. of Transportation	0.27
S97	12-6A-03	Ronald E. & Susan L. McCoy	3.47	S138	12-22-59	June M. Morris, Hrs.	2.00
S98	12-6A-02	Ronald E. & Susan L. McCoy	3.49	S139	12-22-60	Franklin W. & Barabara J. Cogar	0.5
S99	12-6A-01	Ronald E. & Susan L. McCoy	6.51	S140	12-22-09	M.B. Investment	0.20
S100	12-06-05	Steven & Susan Louis Hafer	8.93	S141	12-22-10	M.B. Investment	0.24
S101	12-06-04	Steven & Susan Hafer	6.2	S142	12-22-12	Jack Ray & Linda S. Blake	0.16
S102	12-01-27	Steven J. & Susan Hafer	83.69	S143	12-22-13	Dewayne E. & Patricia A. Yost	0.07
S103	12-01-26	Roland S. Fitzsimmons & William	13.83	S144	12-22-28	June M. Morris, Hrs	0.12
	I CALLER OF CALL	Joseph Blake		S145	12-22-29	Jack R. & Linda S. Blake	0.50
S104	12-01-25	Jack R. & Linda S. Blake	17.42	S146	12-22-30	Jack R. & Linda S. Blake	0.24
S105	12-01-15.3	Daniel L. & Vickie L Williams	7.0	S147	12-22-32		0.27
S106	12-01-1.1	W.V. D.O.H	10.59	5148	12-22-32	Ren Realty, LLC.	0.08
S107	12-01-15.2	Michael Goddard	1.09	S140	12-22-33	Ren Realty, LLC.	
S108	12-01-15.1	Marshall & Tara Cecil (L/C), Roy Yoho	1.46	S149 S150		Ren Realty, LLC.	0.08
3100	12-01-15.1	meranal a rara cecii (L/G), noy rono	1.40		12-22-51	Eric R. & Debra S. Sims	0.10
				S151	12-22-52	Eric R. & Debra S. Sims	0.10
				S152	12-22-53	Eric R. & Debra S. Sims	0.10
				S153	12-22-54	Eric R. & Debra S. Sims	0.10
				S154	12-22-55	Eric R. & Debra S. Sims	0.19
				S155	12-22-56	Michael L. & Joyce D. Durig	0.22
				S156	12-22-57	Michael L. & Joyce D. Durig	0.11
				S157	12-22-58	Michael L. & Joyce D. Durig	0.15
				S158	12-22-50	Michael L. & Joyce D. Durig	0.17
				S159	12-22-49	Daniel J. Stillwagoner	0.13
				S160	12-22-62	Virginia Bohrer, et al	0.05
				S161	12-22-62.1	John R. & Toni Wright	0.314
				S162	12-22-44	John R. & Toni Wright	0.52
				S162 S163	12-22-44 12-01-1.9	John R. & Toni Wright Grandview Doolin Public Service District	0.52
				S163	12-01-1.9	Grandview Doolin Public Service District	0.13

NO. 708 * NO. 708 * STATE OF *

Difference Cos

NOV 0 5 2020

Works in real of 2-1

David L Jackson P.S 708

7 OPERATING

OPERATOR'S WELL #: Goudy 1S-8HM DISTRICT: Franklin COUNTY: Marshall STATE: WV 47-051-02228 MOL API#

WELL PLAT PAGE 3 OF 3

DATE: 8/24/2020

12-01-1.8 Grandview Doolin Public Service District

4705102228 MOV

WW-6A1 (5/13) Operator's Well No. Goudy 1S-8HM

INFORMATION SUPPLIED UNDER WEST VIRGINIA CODE Chapter 22, Article 6A, Section 5(a)(5) IN LIEU OF FILING LEASE(S) AND OTHER CONTINUING CONTRACT(S)

Under the oath required to make the verification on page 1 of this Notice and Application, I depose and say that I am the person who signed the Notice and Application for the Applicant, and that –

- (1) the tract of land is the same tract described in this Application, partly or wholly depicted in the accompanying plat, and described in the Construction and Reclamation Plan;
- (2) the parties and recordation data (if recorded) for lease(s) or other continuing contract(s) by which the Applicant claims the right to extract, produce or market the oil or gas are as follows:

Lease Name or Number	Grantor, Lessor, etc.	Grantee, Lessee, etc.	Royalty	Book/Page
	**	an attached pages		

*See attached pages

*Co-tenancy utilization – At least 7 mineral owners in tract. At least 75% of the royalty owners have executed a lease on the tract. The interests of the remaining co-tenants were acquired pursuant to the Co-tenancy Modernization and Majority Protection Act.

Acknowledgement of Possible Permitting/Approval In Addition to the Office of Oil and Gas

The permit applicant for the proposed well work addressed in this application hereby acknowledges the possibility of the need for permits and/or approvals from local, state, or federal entities in addition to the DEP, Office of Oil and Gas, including but not limited to the following:

- WV Division of Water and Waste Management
- WV Division of Natural Resources WV Division of Highways
- U.S. Army Corps of Engineers
- U.S. Fish and Wildlife Service
- County Floodplain Coordinator

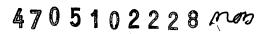
The applicant further acknowledges that any Office of Oil and Gas permit in no way overrides, replaces, or nullifies the need for other permits/approvals that may be necessary and further affirms that all needed permits/approvals should be acquired from the appropriate authority before the affected activity is initiated.

Tug Hill Operating, LLC	
Amy L. Morris UNU Allourus	Ξ
Permitting Specialist - Appalachia Region	
	Amy L. Morris UNU/SUUTU

Page 1 of _____

of Gas

NOV 0.6 2020



)

Operator's Well No. <u>Goudy S - 8HM</u>

(<u> </u>				Combra Lanca Etc.	Revelter	Deed R	ook/Paga	Assignment	Assignment	Assignment	Assignment	J								
Lease ID	TMP	Tags	Grantor, Lessor, Etc.	Grantee, Lessee, Etc.	- Koyaity	Deed B	T T	Assignment	Assignment	Assignment	Assignment					Gastar Exploration	Merger of Gastar			1
																USA Inc to Atinum	Exploration Inc and	Gastar Exploration Inc	Atinum Marcellus I	
]														Marcellus I LLC:	Gastar Exploration	to TH Exploration II	LLC To TH Exploration	
		I .▼		GASTAR EXPLORATION USA INC	1/8+	725	123	N/A	24/332	USA Inc: 21/41	LLC: 36/9	II, LLC: 43/563								
10*14300	5-28-13	<u>A</u>	PPG INDUSTRIES INC	GASTAR EXPLORATION USA INC	1/07	125	123	N/A								Gastar Exploration	Merger of Gastar			1
		1				1					1					USA Inc to Atinum	Exploration Inc and	Gastar Exploration Inc	Atinum Marcellus I	
		1 1	•													Marcellus LLC:	Gastar Exploration	to TH Exploration II	LLC To TH Exploration	J 🗸 \cdots
				CASTAR EVELOPATION LISA INC.	1/8+	725	123	N/A	24/332	USA Inc: 21/41	LLC: 36/9	II, LLC: 43/563								
10*14300	5-28-1	8	PPG INDUSTRIES INC	GASTAR EXPLORATION USA INC	1/8+	/25	123	N/A								Gastar Exploration	Merger of Gastar			
																USA Inc to Atinum	Exploration Inc and	Gastar Exploration Inc	Atinum Marcellus I	17
		1 1														Marcellus I LLC:	Gastar Exploration	to TH Exploration II	LLC To TH Exploration	1./
				GASTAR EXPLORATION USA INC	1/8+	725	123	N/A	24/332	USA Inc: 21/41	LLC: 36/9	II, LLC: 43/563	v							
10*14300	5-28-12	C C	PPG INDUSTRIES INC	GASTAR EXPLORATION USA INC	1/0+	/25	125	N/A								Gastar Exploration	Merger of Gastar			
																USA Inc to Atinum	Exploration Inc and	Gastar Exploration Inc	Atinum Marcellus I	
																Marcellus I LLC:	Gastar Exploration	to TH Exploration II	LLC To TH Exploration	1
				GASTAR EXPLORATION USA INC	1/8+	775	314	N/A	28/499	USA Inc: 21/41	LLC: 36/9	II, LLC: 43/563	*							
10*14658	5-28-12	c	THOMAS WILLIAM ABERSOLD	GASTAR EXPLORATION USA INC	1/07	113	514	N/A			<u> </u>		- 4.			Gastar Exploration	Merger of Gastar			
																USA Inc to Atinum	Exploration Inc and	Gastar Exploration Inc	Atinum Marcellus I	
																Marcellus I LLC:	Gastar Exploration	to TH Exploration II	LLC To TH Exploration	1 /
				GASTAR EXPLORATION USA INC	1/8+	781	609	N/A	28/499	USA Inc: 21/41	LLC: 36/9	II, LLC: 43/563	l v							
10*14659	5-28-12	c	JUDITH LEE ABERSOLD	GASTAR EXPLORATION USA INC	1/8+	/01	003		19/5		+					Gastar Exploration	Merger of Gastar			
																USA Inc to Atinum	Exploration Inc and	Gastar Exploration Inc	Atinum Marcellus I	
1		1				1										Marcellus I LLC:	Gastar Exploration	to TH Exploration II	LLC To TH Exploration	1.1
							450	N/A	26/639	USA Inc: 21/41	LLC: 36/9	II, LLC: 43/563	V V							
10*14493	5-27-19.1	D 🖣	BETTY JEAN NEELY	GASTAR EXPLORATION USA INC	1/8+	748	468	N/A	N/A	N/A	N/A					Gastar Exploration	Merger of Gastar			1
1 1																USA Inc to Atinum	Exploration Inc and	Gastar Exploration Inc	Atinum Marcellus I	
																Marcellus I LLC:	Gastar Exploration	to TH Exploration II	LLC To TH Exploration	
										N/A	N/A	N/A	N/A	N/A	N/A	26/639	USA Inc: 21/41	LLC: 36/9	II, LLC: 43/563	1 ~
10*14494	5-27-19.1	D	MARY LOU WILSON	GASTAR EXPLORATION USA INC	1/8+	748	471	<u>N/A</u>	N/A	N/A	N/A	<u>N/A</u>				Gastar Exploration	Merger of Gastar			1
																USA Inc to Atinum	Exploration Inc and	Gastar Exploration Inc	Atinum Marcellus I	
								1								Marcellus I LLC:	Gastar Exploration	to TH Exploration II	LLC To TH Exploration	1/
											N/A	N/A	N/A	N/A	N/A	26/639	USA Inc: 21/41	LLC: 36/9	II, LLC: 43/563	
10*14495	5-27-19.1	D	PATRICIA HARTMAN	GASTAR EXPLORATION USA INC	1/8+	752	197	N/A	N/A	N/A	N/A	IN/A	N/A		N/A	Gastar Exploration	Merger of Gastar			1
																USA Inc to Atinum	Exploration Inc and	Gastar Exploration Inc	Atinum Marcellus I	1
																Marcellus I LLC:	Gastar Exploration	to TH Exploration II	LLC To TH Exploration	11
												N/A	N/A	N/A	N/A	26/639	USA Inc: 21/41	LLC: 36/9	II, LLC: 43/563	
10*14496	5-27-19.1	D	STEPHANIE L HALL	GASTAR EXPLORATION USA INC	1/8+	752	215	N/A	N/A	N/A	N/A	N/A	N/A			Gastar Exploration	Merger of Gastar			1
									1 1							USA Inc to Atinum	Exploration Inc and	Gastar Exploration Inc	Atinum Marcellus I	
						1										Marcellus i LLC:	Gastar Exploration	to TH Exploration II	LLC To TH Exploration	
												N/A	N/A	N/A	N/A	26/639	USA Inc: 21/41	LLC: 36/9	II, LLC: 43/563	11
10*14497	5-27-19.1	D	CAROL DEEN GARDNER	GASTAR EXPLORATION USA INC	1/8+	752	212	N/A	N/A	<u>N/A</u>	N/A	N/A	N/A	N/A	17/6	Gastar Exploration	Merger of Gastar			1
																USA Inc to Atinum	Exploration Inc and	Gastar Exploration Inc	Atinum Marcellus I	
! 1																Marcellus I LLC:	Gastar Exploration	to TH Exploration II	LLC To TH Exploration	
										N/A	N/A	N/A	N/A	N/A	N/A	26/639	USA Inc: 21/41	LLC: 36/9	II, LLC: 43/563	ľ
10*14498	5-27-19.1	D	BAYER MATERIALSCIENCE LLC	GASTAR EXPLORATION USA INC	1/8+	757	340	N/A	N/A	N/A	N/A	N/A	N/A	11/0		Gastar Exploration	Merger of Gastar		1	1
						1										USA Inc to Atinum	Exploration Inc and	Gastar Exploration Inc	Atinum Marcellus I	
		1				1										Marcellus I LLC:	Gastar Exploration	to TH Exploration II	LLC To TH Exploration	17
					1		1			N/A	N/A	N/A	N/A	N/A	N/A	26/639	USA Inc: 21/41	LLC: 36/9	II, LLC: 43/563	ľ
10*14493	5-27-19	E	BETTY JEAN NEELY	GASTAR EXPLORATION USA INC	1/8+	748	468	N/A	N/A	N/A		IN/A	1.170	- 19/2		Gastar Exploration	Merger of Gastar			1
																USA Inc to Atinum	Exploration Inc and	Gastar Exploration Inc	Atinum Marcellus I	
			1			1	1									Marcellus I LLC:	Gastar Exploration	to TH Exploration II	LLC To TH Exploration	17
1 I			1									N/A	N/A	N/A	N/A	26/639	USA Inc: 21/41	LLC: 36/9	II, LLC: 43/563	ľ
10*14494	5-27-19	E	MARY LOU WILSON	GASTAR EXPLORATION USA INC	1/8+	748	471	N/A	N/A	N/A	N/A	N/A	IN/A	IN/A	N/A	Gastar Exploration	Merger of Gastar		1	1
] [USA Inc to Atinum	Exploration Inc and	Gastar Exploration Inc	Atinum Marcellus I	1
1							1	1			1					Marcellus I LLC:	Gastar Exploration	to TH Exploration II	LLC To TH Exploration	17
								l					N/A	N/A	N/A	26/639	USA Inc: 21/41	LLC: 36/9	II, LLC: 43/563	ľ
10*14495	5-27-19	E	PATRICIA HARTMAN	GASTAR EXPLORATION USA INC	1/8+	752	197	N/A	N/A	N/A	N/A	N/A	N/A	IV/A	N/A	Gastar Exploration	Merger of Gastar			1
						1	1	1				1	1				Exploration Inc and	Gastar Exploration Inc	Atinum Marcellus I	1.
			1			1	1									USA Inc to Atinum			LLC To TH Exploration	1/
1 1							1									Marcellus I LLC:	Gastar Exploration USA Inc: 21/41	11C: 36/9	II, LLC: 43/563	r
10*14496	5-27-19	E	STEPHANIE L HALL	GASTAR EXPLORATION USA INC	1/8+	752	215	N/A	26/639			n, ccc. 45/505	1							
																Gastar Exploration	Merger of Gastar	Gastar Exploration Inc	Atinum Marcallur I	1
		1	1		1	1	1		1		1	1	1	1		USA Inc to Atinum	Exploration Inc and	Gastar Exploration inc		K
		1												1 1		A	Caston Fundant's	to TU Euplacetic - "	LLC To TH Evaloration	
						752	212	N/A	Marcellus I LLC: 26/639	Gastar Exploration	to TH Exploration II LLC: 36/9	LLC To TH Exploration II, LLC: 43/563								

Office of Oil and Cas NOV 0.6 2020 WV Department of Environmental Proceed

WW-6A1 Supplement

4705102228moo

Operator's Well No. Goudy S - 8HM

1.16		1		Constant Language Fire	Davaltu	Daad	ook/Page	Assignment	Assignment	Assignment	Assignment								
ase ID	TMP	Tags	s Grantor, Lessor, Etc.	Grantee, Lessee, Etc.	Royalty	Deed b	ook/ Page	Assignment	Assignment	Assignment						Gastar Exploration USA Inc to Atinum Marcellus LLC:	Merger of Gastar Exploration Inc and Gastar Exploration	Gastar Exploration Inc to TH Exploration II	Atinum Marcellus I LLC To TH Exploration
*14498	5-27-19	E	BAYER MATERIALSCIENCE LLC	GASTAR EXPLORATION USA INC	1/8+	757	340	N/A	26/639	USA Inc: 21/41	LLC: 36/9	II, LLC: 43/563							
22926	5-27-19	-		TH EXPLORATION LLC	1/8+	976	27	N/A	N/A	N/A	N/A								
22926	3-21-19	*	COVESTIGATE	In the control tice	1/01	574					0					Gastar Exploration USA Inc to Atinum Marcellus I LLC:	Merger of Gastar Exploration Inc and Gastar Exploration	Gastar Exploration In to TH Exploration II 11C: 36/9	Atinum Marcellus I LLC To TH Exploration
14493	5-27-19.3	1 1	BETTY JEAN NEELY	GASTAR EXPLORATION USA INC	1/8+	748	468	N/A	26/639	USA Inc: 21/41	LLC: 36/9	II, LUG: 43/203							
*14494	5-27-19.3			GASTAR EXPLORATION USA INC	1/8+	748	471	N/A	Gastar Exploration USA Inc to Atlnum Marcellus I LLC: 26/639	Merger of Gastar Exploration Inc and Gastar Exploration USA Inc: 21/41	Gastar Exploration In to TH Exploration II LLC: 36/9	Atinum Marcellus I LLC To TH Exploration II, LLC: 43/563							
				GASTAR EXPLORATION USA INC	1/8+	752	197	N/A	Gastar Exploration USA Inc to Alinum Marcellus I LLC: 25/639	Merger of Gastar Exploration Inc and Gastar Exploration USA Inc: 21/41	Gastar Exploration In to TH Exploration II LLC: 36/9	Atinum Marcellus I LLC To TH Exploration II, LLC: 43/563							
*14495 *14495	5-27-19.3		PATRICIA HARTMAN STEPHANIE L BATES	GASTAR EXPLORATION USA INC	1/8+	752	215	N/A	N/A	N/A	N/A	N/A	N/A_	N/A	N/A	Gastar Exploration USA Inc to Atinum Marcellus I ILC: 26/639 Gastar Exploration	Merger of Gastar Exploration Inc and Gastar Exploration USA Inc: 21/41 Merger of Gastar	Gastar Exploration In- to TH Exploration If [LC: 36/9	Atinum Marcellus I LLC To TH Exploration II, ILC: 43/563
*14497	5-27-19.3	F	CAROL DEEN GARDNER	GASTAR EXPLORATION USA INC	1/8+	752	212	N/A.	N/A	USA Inc to Atinum Marcellus I LLC: 26/639	Exploration Inc and Gastar Exploration USA Inc: 21/41	Gastar Exploration In to TH Exploration II LLC: 36/9 N/A	Atinum Marcellus I LLC To TH Exploration II, LLC: 43/563 N/A						
*25473	5-27-19.3			TH EXPLORATION LLC	1/8+	1033	115	N/A	N/A N/A	N/A	N/A								
25494	5-27-19.3			TH EXPLORATION LLC	1/8+	1033	113	N/A	N/A N/A	N/A	N/A								
25558	5-27-19.3		MARLENE RECTOR AND EUGENE RECTOR	TH EXPLORATION LLC	1/8+	1033	304	N/A	N/A N/A	N/A N/A	N/A N/A	N/A							
25655	5-27-19.3			TH EXPLORATION LLC	1/8+	1033	306	N/A		N/A N/A	N/A	N/A							
25715	5-27-19.3	F	ANNA JONES AND ALAN JONES	TH EXPLORATION LLC	1/8+	1035	163	N/A		N/A	N/A								
26457	5-27-19.3	F	SHARON COLVIN AND JIMMY LEE COLVIN	TH EXPLORATION LLC	1/8+	1035	3	N/A	N/A N/A	N/A	N/A								
26508	5-27-19.3	F	CECELIA EDWARDS	TH EXPLORATION LLC	1/8+	1057	335	N/A	N/A N/A	N/A N/A	N/A N/A	N/A	N/A						
26582	5-27-19.3		LINDA E HILL AND JOHN 5 HILL	TH EXPLORATION LLC	1/8+	1038	532	N/A		N/A	N/A	N/A	N/A						
26583	5-27-19.3	F	CRAIG DOUGLAS ERLEWINE AND DOREEN E ERLEWINE	TH EXPLORATION LLC	1/8+	1038	538	N/A	N/A	N/A	N/A	N/A	N/A	N/A N/A	N/A N/A	N/A	N/A	N/A	N/A
26584	5-27-19.3	F	RICHARD LEE ERLEWINE AND DONNA L ERLEWINE	TH EXPLORATION LLC	1/84	1038	524	N/A	N/A	N/A	N/A	N/A	N/A		N/A N/A	N/A	N/A	N/A	N/A
26585	5-27-19.3	F	KELLY R ROOT	TH EXPLORATION LLC	1/8÷	1038	528	N/A	N/A	N/A	N/A	N/A	N/A N/A	N/A N/A	N/A	N/A	N/A	N/A	N/A
26825	5-27-19.3	F	ROBERT C EVANS *	TH EXPLORATION LLC	1/8+	1040	579	N/A	N/A	N/A	N/A	N/A		N/A N/A	N/A	N/A	N/A	N/A	N/A
26826	5-27-19.3	F	WILLIAM R MOORE *	TH EXPLORATION LLC	1/8+	1040	535	N/A	N/A.	N/A	N/A.	N/A	N/A N/A	N/A	N/A	N/A	N/A	N/A	N/A
26827	5-27-19,3	F	ALBERT L MOORE *	TH EXPLORATION LLC	1/8+	1040	553	N/A	N/A	N/A	N/A	N/A N/A	N/A	N/A	N/A	N/A	N/A	N/A	N/A
26828	5-27-19.3		and the second sec	TH EXPLORATION LLC	1/8+	1040	547	N/A	N/A	N/A	N/A N/A	N/A N/A	N/A	N/A	N/A	N/A	N/A	N/A	N/A
26829	5-27-19,3			TH EXPLORATION LLC	1/8+	1040	529	N/A	N/A N/A	N/A N/A	N/A N/A	N/A	N/A	N/A	N/A	N/A	N/A	N/A	N/A
26911	5-27-19.3		RACHAEL I MOORE *	TH EXPLORATION LLC	1/8+	1040	541	N/A	N/A N/A	N/A	N/A	N/A	N/A						
22926	5-27-32		COVESTRO LLC	TH EXPLORATION LLC	1/8+	976	27	N/A N/A	N/A	N/A	N/A	N/A							
22926	5-27-32.2		COVESTRO LLC	TH EXPLORATION LLC	1/8+	976	27		N/A N/A	N/A	N/A	N/A	N/A						
22926	5-27-31.1	1		TH EXPLORATION LLC	1/8+	976	27	N/A.			N/A	N/A.	N/A	N/A	N/A	Gastar Exploration USA Inc to Atinum Marcellus I LLC: 26/639	Merger of Gastar Exploration Inc and Gastar Exploration USA Inc: 21/41	Gastar Exploration In to TH Exploration II LLC: 36/9	c Atinum Marcellus I LLC To TH Exploration II, LLC: 43/563
•14493	5-27-20.1	1	BETTY JEAN NEELY	GASTAR EXPLORATION USA INC	1/8*	748	468	N/A	Gastar Exploration USA Inc to Atinum Marcellus I LLC: 26/639	Merger of Gastar Exploration Inc and Gastar Exploration USA Inc: 71/41	Gastar Exploration In to TH Exploration II LLC: 36/9	c Atinum Marcellus I LLC To TH Exploration II, LLC: 43/563							
0*14494	5-27-20.1	1		GASTAR EXPLORATION USA INC	1/8+	748	471	N/A	N/A N/A	N/A	N/A N/A	N/A	N/A	N/A	N/A	Gastar Exploration USA Inc to Atinum Marcellus I LLC: 26/639	Merger of Gastar Exploration Inc and Gastar Exploration USA Inc: 21/41		c Atinum Marcellus I ILC To TH Exploration II, LLC: 43/563
*14495	5-27-20,1			GASTAR EXPLORATION USA INC	1/8+	752	215	N/A N/A	N/A N/A	N/A	N/A	N/A	N/A	N/A	N/A	Gastar Exploration USA Inc to Atinum Marcellus I LLC: 26/639	Merger of Gastar Exploration Inc and Gastar Exploration USA Inc: 21/41	Gastar Exploration In to TH Exploration II LLC: 36/9	c Atinum Marcellus I LLC To TH Exploration II, LLC: 43/563
0*14495 0*14497	5-27-20.1		STEPHANIE E HALL	GASTAR EXPLORATION USA INC	1/8+	752	213	N/A	Gastar Exploration USA Inc to Atinum Marcelius I LLC: 26/639	Merger of Gastar Exploration Inc and Gastar Exploration USA Inc: 21/41	Gastar Exploration Ir to TH Exploration II LLC: 36/9	and the second se							

4705102228 Mor

												~//	••••						
Lease ID	TMP	Tage	Grantor, Lessor, Etc.	Grantee, Lessee, Etc.	Royalty		eed Book/Pa	ge Assignment	Assignment	Assignment	Assignment	Assignment	Assignment	Assignment	Assignment	Assignment	Assignment	Assignment	Assignment
Lease ID	1000	Taga														Gastar Exploration	Merger of Gastar		
										1						USA Inc to Atinum	Exploration Inc and	Gastar Exploration Inc	Atinum Marcellus I
										1						Marcellus I LLC:	Gastar Exploration	to TH Exploration II	LLC To TH Exploratio
											N1/A	N/A	N/A	N/A	N/A	26/639	USA Inc: 21/41	LLC: 36/9	II, LLC: 43/563
10*14499	5-27-20.1	J	UNION CARBIDE CORPORATION	GASTAR EXPLORATION USA INC	C 1/8+	· 8	315 2	1 N/A	N/A	N/A	N/A	N/A	N/A				Merger of Gastar		
																Gastar Exploration		Gastar Exploration Inc	Atinum Marcellus I
																USA Inc to Atinum	Exploration Inc and		
																Marcellus I LLC:	Gastar Exploration	to TH Exploration II	LLC To TH Exploratio
10*14493	5-27-28		BETTY JEAN NEELY	GASTAR EXPLORATION USA INC	c 1/8+	. 7	748 4	8 N/A	N/A	N/A	N/A	N/A	N/A	N/A	N/A	26/639	USA Inc: 21/41	LLC: 36/9	II, LLC: 43/563
10 14455	52/20														1	Gastar Exploration	Merger of Gastar		
																USA Inc to Atinum	Exploration Inc and	Gastar Exploration Inc	Atinum Marcellus I
																Marcellus I LLC:	Gastar Exploration	to TH Exploration II	LLC To TH Exploratio
							.				N/A	N/A	N/A	N/A	N/A	26/639	USA Inc: 21/41	LLC: 36/9	II, LLC: 43/563
10*14494	5-27-28	к	MARY LOU WILSON	GASTAR EXPLORATION USA INC	C 1/8+	· /	748 4	1 N/A	N/A	N/A	IN/A	N/A				Gastar Exploration	Merger of Gastar		
				1														Gastar Exploration Inc	Atinum Marcellus I
							1							1		USA Inc to Atinum	Exploration Inc and		
																Marcellus I LLC:	Gastar Exploration	to TH Exploration II	LLC To TH Exploratio
10*14495	5-27-28	ĸ	PATRICIA HARTMAN	GASTAR EXPLORATION USA INC	C 1/8+	- 7	752 1	97 N/A	N/A	N/A	N/A	N/A	N/A	N/A	N/A	26/639	USA Inc: 21/41	LLC: 36/9	II, LLC: 43/563
10 14455	5-27-20	<u>n</u>														Gastar Exploration	Merger of Gastar		
							1									USA Inc to Atinum	Exploration Inc and	Gastar Exploration Inc	Atinum Marcellus I
						1										Marcellus I LLC:	Gastar Exploration	to TH Exploration II	LLC To TH Exploratio
												N1/A	N/A	N/A	N/A	26/639	USA Inc: 21/41	LLC: 36/9	II, LLC: 43/563
10*14496	5-27-28	к	STEPHANIE L HALL	GASTAR EXPLORATION USA INC	C 1/8+	- 7	752 2	15 N/A	N/A	N/A	N/A	N/A	N/A	IN/A	N/A				1, 220. 10,000
																Gastar Exploration	Merger of Gastar		Animum Advantilius 1
1	1	1							1	1	1					USA Inc to Atinum	Exploration Inc and	Gastar Exploration Inc	Atinum Marcellus I
		1		1					1	1	1					Marcellus I LLC:	Gastar Exploration	to TH Exploration II	LLC To TH Exploratio
10*14497	5-27-28	1 .	CAROL DEEN GARDNER	GASTAR EXPLORATION USA INC	c 1/8+		752 2	IZ N/A	N/A	N/A	N/A	N/A	N/A	N/A	N/A	26/639	USA Inc: 21/41	LLC: 36/9	II, LLC: 43/563
				TH EXPLORATION LLC	1/8+			7 N/A	N/A	N/A	N/A	N/A	N/A	N/A	N/A	N/A	N/A	N/A	N/A
10*22926	5-27-28		COVESTRO LLC						N/A	N/A	N/A	N/A	N/A	N/A	N/A	N/A	N/A	N/A	N/A
10*18446	5-27-27.1		DONALD P CAIN	TH EXPLORATION LLC	1/8+						N/A	N/A	N/A N/A	N/A	N/A	N/A	N/A	N/A	N/A
10*18445	5-27-27.2		PAUL E CAIN AND DONNA JO CAIN	TH EXPLORATION LLC	1/8+			3 N/A	N/A	N/A					N/A	N/A	N/A	N/A	N/A
10*18438	12-23-13	N	PAUL E CAIN AND DONNA JO CAIN	TH EXPLORATION LLC	1/8+			91 N/A	N/A	N/A	N/A	N/A	N/A	N/A				N/A N/A	N/A N/A
10*23506	12-23-15.1	1 0/	ROBERT F ROTHLISBERGER	TH EXPLORATION LLC	/ 1/8+	+ 2	10A 8	05 N/A	N/A	N/A	N/A	N/A	N/A	N/A	N/A	N/A	N/A		
10*18438	12-23-15		PAUL E CAIN AND DONNA JO CAIN	TH EXPLORATION LLC	1/8+	+ 1	90A 1	91 N/A	N/A	N/A	N/A	N/A	N/A	N/A	N/A	N/A	N/A	N/A	N/A
									Murvin Oil Co, Conor	4						1			
									O&G Corp, &	-	Cobham Gas				Participation				
											Industries & Belmont				Agreement - B&R		B&R Holdings Inc and		EQT Production
							1		American Ridge O&G	. P. Int. Academic		Tel Course Of Clas	B&R Construction Inc	P&P Construction Inc.	Holdings and ICO	ICO Marcellus LUC to	Blue Group Operating	Stone Energy Corp to	Company to TH
1								Clay Resources Ir		Applied Mechanics	Energy Inc to Tri-						Inc to Stone Energy	EQT Production	Exploration LLC:
		1						to Murvin Oil	Mechanics Corp:	Corp to Cobham Gas			to Stone Energy Corp:		Marcellus LLC:	Stone Energy Corp:		Company: 183A/305	
10*31402	12-1-1	Q	VIRGINIA R BOHRER	CLAY RESOURCES INC	1/8+	- 6	58A 3	28 Company: 71A/4	04 74A/426	Industries: 74A/676	80/639	83A/483	110A/41	118A/685	127A/670	179A/844	Corp: 179A/848	Company. 165A/305	250/051
									Murvin Oil Co, Conor	8									
						1	1		O&G Corp, &		Cobham Gas				Participation				
				1					American Ridge O&G		Industries & Belmont			1	Agreement - B&R		B&R Holdings Inc and		EQT Production
								d				Tri-County O&G Inc	B&R Construction Inc	B&R Construction Inc		ICO Marcellus I LLC to	Blue Group Operating	Stone Energy Corp to	Company to TH
								Clay Resources In		Applied Mechanics	Energy Inc to Tri-		to Stone Energy Corp:		Marcellus I LLC:	Stone Energy Corp:		EQT Production	Exploration LLC:
		1 /		1				to Murvin Oil	Mechanics Corp:	Corp to Cobham Gas					1	179A/844	Corp: 179A/848	Company: 183A/305	
10*31404	12-1-1	q /	JACK LANG MASON AND JEAN M MASON	CLAY RESOURCES INC	1/8+	+ 6	58A 3	30 Company: 71A/4	104 74A/426	Industries: 74A/676	80/639	83A/483	110A/41	118A/685	127A/670	1/3//044	Colp. 1757/048	Company, 105/9505	25014052
									Murvin Oil Co, Conor	d									
									O&G Corp, &		Cobham Gas				Participation				
									American Ridge O&G		Industries & Belmont				Agreement - B&R		B&R Holdings Inc and		EQT Production
								Clay Pacourcar In	ce Inc to Applied	Applied Mechanics	Energy Inc to Tri-	Tri-County O&G Inc	B&R Construction Inc	B&R Construction Inc	Holdings and ICO	ICO Marcellus I LLC to	Blue Group Operating	Stone Energy Corp to	Company to TH
							1		Mechanics Corp:	Corp to Cobham Gas		to B&R Construction:			Marcellus I LLC:	Stone Energy Corp:	Inc to Stone Energy	EQT Production	Exploration LLC:
		1						to Murvin Oil				83A/483	110A/41	118A/685	127A/670	179A/844	Corp: 179A/848	Company: 183A/305	250A/651
10*31403	12-1-1	Q	HELEN MASON BAGGS AND ROBERT B BAGGS	CLAY RESOURCES INC	1/8+	F 6	58A 3	Company: 71A/4	104 /4A/426	Industries: 74A/676	80/639	034/403	1104/41	110//005	1111/0/0	Gastar Exploration	Merger of Gastar		
													1	1					
																		Castas Fundamentian Inc	Atinum Marcallur I
																USA Inc to Atinum	Exploration Inc and	Gastar Exploration Inc	Atinum Marcellus I
10*15075			BARBARA P MAZER AS TRSTEE OF THE BARBARA MAZER TRST													USA Inc to Atinum Marcellus I LLC:	Exploration Inc and Gastar Exploration	to TH Exploration II	LLC To TH Exploratio
	12-1-5		BARBARA P MAZER AS TRSTEE OF THE BARBARA MAZER TRST UNDER AGMT DTD APR 17 2013	GASTAR EXPLORATION USA INC		. 1	29A 6	93 N/A	N/A	N/A	N/A	N/A	N/A	N/A	N/A	USA Inc to Atinum	Exploration Inc and Gastar Exploration USA Inc: 13/270		
1 1	12-1-5	R/	BARBARA P MAZER AS TRSTEE OF THE BARBARA MAZER TRST UNDER AGMT DTD APR 17 2013	GASTAR EXPLORATION USA INC		+ 1	.29A 6	93 N/A	N/A	N/A	N/A	N/A	N/A	N/A	N/A	USA Inc to Atinum Marcellus I LLC: 135A/284	Exploration Inc and Gastar Exploration	to TH Exploration II	LLC To TH Exploratio
	12-1-5	_R /		GASTAR EXPLORATION USA INC		• 1	.29A 6	93 N/A	N/A	N/A	N/A	N/A	N/A	N/A	N/A	USA Inc to Atinum Marcellus I LLC:	Exploration Inc and Gastar Exploration USA Inc: 13/270	to TH Exploration II	LLC To TH Exploration II, LLC: 43/563
	12-1-5	R /		GASTAR EXPLORATION USA IN		<u> </u>	.29A 6	93 N/A	N/A	N/A	N/A	N/A	N/A	N/A	N/A	USA Inc to Atinum Marcellus I LLC: 135A/284 Gastar Exploration USA Inc to Atinum	Exploration Inc and Gastar Exploration USA Inc: 13/270 Merger of Gastar Exploration Inc and	to TH Exploration II LLC: 173A/431 Gastar Exploration Inc	LLC To TH Exploratio II, LLC: 43/563 Atinum Marcellus I
		,	UNDER AGMT DTD APR 17 2013		IC 1/8+											USA Inc to Atinum Marcellus I LLC: 135A/284 Gastar Exploration USA Inc to Atinum Marcellus I LLC:	Exploration Inc and Gastar Exploration USA Inc: 13/270 Merger of Gastar Exploration Inc and Gastar Exploration	to TH Exploration II LLC: 173A/431 Gastar Exploration Inc to TH Exploration II	LLC To TH Exploration 11, LLC: 43/563 Atinum Marcellus I LLC To TH Exploration
10*15076	12-1-5 12-1-5	,		GASTAR EXPLORATION USA INC	IC 1/8+			33 N/A 79 N/A	N/A	N/A N/A	N/A N/A	N/A N/A	N/A	N/A	N/A	USA Inc to Atinum Marcellus I LLC: 135A/284 Gastar Exploration USA Inc to Atinum Marcellus I LLC: 135A/284	Exploration Inc and Gastar Exploration USA Inc: 13/270 Merger of Gastar Exploration Inc and Gastar Exploration USA Inc: 13/270	to TH Exploration II LLC: 173A/431 Gastar Exploration Inc	LLC To TH Exploratio II, LLC: 43/563 Atinum Marcellus I
10*15076		,	UNDER AGMT DTD APR 17 2013		IC 1/8+											USA Inc to Atinum Marcellus I LLC: 135A/284 Gastar Exploration USA Inc to Atinum Marcellus I LLC: 135A/284 Gastar Exploration	Exploration Inc and Gastar Exploration USA Inc: 13/270 Merger of Gastar Exploration Inc and Gastar Exploration USA Inc: 13/270 Merger of Gastar	to TH Exploration II LLC: 173A/431 Gastar Exploration Inc to TH Exploration II LLC: 173A/431	LLC To TH Exploratic II, LLC: 43/563 Atinum Marcellus I LLC To TH Exploratic II, LLC: 43/563
10*15076		,	UNDER AGMT DTD APR 17 2013		IC 1/8+											USA Inc to Atinum Marcellus I LLC: 135A/284 Gastar Exploration USA Inc to Atinum Marcellus I LLC: 135A/284 Gastar Exploration USA Inc to Atinum	Exploration Inc and Gastar Exploration USA Inc: 13/270 Merger of Gastar Exploration Inc and Gastar Exploration USA Inc: 13/270 Merger of Gastar Exploration Inc and	to TH Exploration II LLC: 173A/431 Gastar Exploration Inc to TH Exploration II LLC: 173A/431 Gastar Exploration Inc	LLC To TH Exploratic II, LLC: 43/563 Atinum Marcellus I LLC To TH Exploratic II, LLC: 43/563 Atinum Marcellus I
10*15076		,	UNDER AGMT DTD APR 17 2013		IC 1/8+											USA Inc to Atinum Marcellus I LLC: 135A/284 Gastar Exploration USA Inc to Atinum Marcellus I LLC: 135A/284 Gastar Exploration USA Inc to Atinum Marcellus I LLC:	Exploration Inc and Gastar Exploration USA Inc: 13/270 Merger of Gastar Exploration Inc and Gastar Exploration USA Inc: 13/270 Merger of Gastar Exploration Inc and Gastar Exploration	to TH Exploration II LLC: 173A/431 Gastar Exploration Inc to TH Exploration II LLC: 173A/431 Gastar Exploration Inc to TH Exploration II	LLC To TH Exploratic II, LLC: 43/563 Atinum Marcellus I ILC To TH Exploratic II, LLC: 43/563 Atinum Marcellus I LLC To TH Exploratic
	12-1-5	_R)	UNDER AGMT DTD APR 17 2013	GASTAR EXPLORATION USA INC	IC 1/8+	<u> </u>	<u>130A 9</u>	79 N/A	N/A	N/A	N/A					USA Inc to Atinum Marcellus I LLC: 135A/284 Gastar Exploration USA Inc to Atinum Marcellus I LLC: 135A/284 Gastar Exploration USA Inc to Atinum	Exploration Inc and Gastar Exploration USA Inc: 13/270 Merger of Gastar Exploration Inc and Gastar Exploration USA Inc: 13/270 Merger of Gastar Exploration Inc and	to TH Exploration II LLC: 173A/431 Gastar Exploration Inc to TH Exploration II LLC: 173A/431 Gastar Exploration Inc	LLC To TH Exploratic II, LLC: 43/563 Atinum Marcellus I LLC To TH Exploratic II, LLC: 43/563 Atinum Marcellus I
10*15079	12-1-5 12-1-5	R J	UNDER AGMT DTD APR 17 2013 EDWARD PENNINGTON JAMES K. HALL	GASTAR EXPLORATION USA INC	IC 1/8+	+ 1	<u>130A 9</u> 132A 7	79 N/A 04 N/A	N/A N/A	N/A N/A	N/A N/A	N/A N/A	N/A	N/A N/A	N/A N/A	USA Inc to Atinum Marcellus I LLC: 135A/284 Gastar Exploration USA Inc to Atinum Marcellus I LLC: 135A/284 Gastar Exploration USA Inc to Atinum Marcellus I LLC:	Exploration Inc and Gastar Exploration USA Inc: 13/270 Merger of Gastar Exploration Inc and Gastar Exploration USA Inc: 13/270 Merger of Gastar Exploration Inc and Gastar Exploration	to TH Exploration II LLC: 173A/431 Gastar Exploration Inc to TH Exploration II LLC: 173A/431 Gastar Exploration Inc to TH Exploration II	LLC To TH Exploratic II, LLC: 43/563 Atinum Marcellus I ILC To TH Exploratic II, LLC: 43/563 Atinum Marcellus I LLC To TH Exploratic
10*15079 10*18122	12-1-5 12-1-5 12-1-5	R J	UNDER AGMT DTD APR 17 2013 EDWARD PENNINGTON JAMES K. HALL ANNE L HALL AND RICHARD S WURST	GASTAR EXPLORATION USA INC GASTAR EXPLORATION USA INC TH EXPLORATION U.C	IC 1/8+	+ 1 + 1	130A 9 132A 7 187A 6	79 N/A 04 N/A 25 N/A	N/A N/A N/A	N/A N/A N/A	N/A N/A N/A	N/A N/A N/A	N/A N/A N/A	N/A N/A N/A	N/A N/A N/A	USA Inc to Atinum Marcellus ILLC: 135A/284 Gastar Exploration USA Inc to Atinum Marcellus ILLC: 135A/284 Gastar Exploration USA Inc to Atinum Marcellus ILLC: 135A/284 N/A	Exploration Inc and Gastar Exploration USA Inc: 13/270 Merger of Gastar Exploration Inc and Gastar Exploration USA Inc: 13/270 Merger of Gastar Exploration Inc and Gastar Exploration USA Inc: 13/270 N/A	to TH Exploration II LLC: 173A/431 Gastar Exploration Inc to TH Exploration II LLC: 173A/431 Gastar Exploration Inc to TH Exploration II LLC: 173A/431 N/A	LLC To TH Exploratic II, LLC: 43/563 Attinum Marcellus I LLC To TH Exploratic II, LLC: 43/563 Attinum Marcellus I LLC To TH Exploratic II, LLC: 43/563 N/A
10*15079	12-1-5 12-1-5	R J	UNDER AGMT DTD APR 17 2013 EDWARD PENNINGTON JAMES K. HALL	GASTAR EXPLORATION USA INC GASTAR EXPLORATION USA INC TH EXPLORATION LLC	IC 1/8+	+ 1 + 1 + 1	130A 9 132A 7 187A 6 188A 7	79 N/A 24 N/A 26 N/A 31 N/A	N/A N/A N/A N/A	N/A N/A N/A N/A	N/A N/A N/A N/A	N/A N/A N/A N/A	N/A N/A N/A N/A	N/A N/A N/A N/A	N/A N/A N/A N/A	USA Inc to Atinum Marcellus I LLC: 135A/284 Gastar Exploration USA Inc to Atinum Marcellus I LLC: 135A/284 Gastar Exploration USA Inc to Atinum Marcellus I LLC: 135A/284 N/A	Exploration Inc and Gastar Exploration USA Inc: 13/270 Merger of Gastar Exploration Inc and Gastar Exploration USA Inc: 13/270 Merger of Gastar Exploration Inc and Gastar Exploration USA Inc: 13/270 N/A	to TH Exploration II LLC: 173A/431 Gastar Exploration In to TH Exploration II LLC: 173A/431 LLC: 173A/431 N/A N/A	LLC To TH Exploratic II, LLC: 43/563 Atinum Marcellus I LLC To TH Exploratic II, LLC: 43/563 Atinum Marcellus I LLC To TH Exploratic II, LLC: 43/563 N/A N/A
10*15079 10*18122	12-1-5 12-1-5 12-1-5	R R R R	UNDER AGMT DTD APR 17 2013 EDWARD PENNINGTON JAMES K. HALL ANNE L HALL AND RICHARD S WURST	GASTAR EXPLORATION USA INC GASTAR EXPLORATION USA INC TH EXPLORATION LLC	IC 1/8+	+ 1 + 1 + 1	130A 9 132A 7 187A 6 188A 7	79 N/A 04 N/A 25 N/A	N/A N/A N/A	N/A N/A N/A N/A	N/A N/A N/A N/A	N/A N/A N/A N/A	N/A N/A N/A N/A	N/A N/A N/A N/A	N/A N/A N/A N/A N/A	USA Inc to Atinum Marcellus I LLC: 135A/284 Gastar Exploration USA Inc to Atinum Marcellus I LLC: 135A/284 Gastar Exploration USA Inc to Atinum Marcellus I LLC: 135A/284 N/A N/A	Exploration Inc and Gastar Exploration USA Inc: 13/270 Merger of Gastar Exploration Inc and Gastar Exploration USA Inc: 13/270 Merger of Gastar Exploration Inc and Gastar Exploration USA Inc: 13/270 N/A N/A N/A	to TH Exploration II LLC: 173A/431 Gastar Exploration Inc to TH Exploration II LLC: 173A/431 Gastar Exploration Inc to TH Exploration II LLC: 173A/431 N/A N/A N/A	LLC To TH Exploratic II, LLC: 43/563 Atinum Marcellus I LLC To TH Exploratic II, LLC: 43/563 Atinum Marcellus I LLC To TH Exploratic II, LLC: 43/563 N/A N/A N/A
10*15079 10*18122 10*18175 10*18177	12-1-5 12-1-5 12-1-5 12-1-5 12-1-5	R R R R R	UNDER AGMT DTD APR 17 2013 EDWARD PENNINGTON JAMES K. HALL ANNE L HALL AND RICHARD S WURST STONE HILL MINERALS HOLDINGS LLC STONE HILL MINERALS HOLDINGS LLC	GASTAR EXPLORATION USA INC GASTAR EXPLORATION USA INC TH EXPLORATION LLC TH EXPLORATION LLC TH EXPLORATION LLC	IC 1/8+	+ 1 + 1 + 1 + 1	130A 9 132A 7 187A 6 188A 7 188A 7	79 N/A 24 N/A 26 N/A 31 N/A	N/A N/A N/A N/A	N/A N/A N/A N/A	N/A N/A N/A N/A	N/A N/A N/A N/A	N/A N/A N/A N/A	N/A N/A N/A N/A N/A	N/A N/A N/A N/A N/A	USA Inc to Atinum Marcellus I LLC: 135A/284 Gastar Exploration USA Inc to Atinum Marcellus I LLC: 135A/284 Gastar Exploration USA Inc to Atinum Marcellus I LLC: 135A/284 N/A N/A N/A N/A	Exploration Inc and Gastar Exploration USA Inc: 13/270 Merger of Gastar Exploration Inc and Gastar Exploration USA Inc: 13/270 Merger of Gastar Exploration Inc and Gastar Exploration USA Inc: 13/270 N/A N/A N/A N/A	to TH Exploration II LLC: 173A/431 Gastar Exploration Inc to TH Exploration II LLC: 173A/431 Gastar Exploration II LLC: 173A/431 N/A N/A N/A N/A	LLC To TH Exploratic II, LLC: 43/563 Atinum Marcellus I LLC To TH Exploratic II, LLC: 43/563 Atinum Marcellus I LLC To TH Exploratic II, LLC: 43/563 N/A N/A N/A N/A
10*15079 10*18122 10*18175 10*18177 10*18233	12-1-5 12-1-5 12-1-5 12-1-5 12-1-5 12-1-5	R R R R R	UNDER AGMT DTD APR 17 2013 EDWARD PENNINGTON JAMES K. HALL ANNE L HALL AND RICHARD S WURST STONE HILL MINERALS HOLDINGS LLC STONE HILL MINERALS HOLDINGS LLC SUSAN G HALL	GASTAR EXPLORATION USA INC GASTAR EXPLORATION USA INC TH EXPLORATION LLC TH EXPLORATION LLC TH EXPLORATION LLC	IC 1/8+	+ 1 + 1 + 1 + 1 + 1 + 1	130A 9 132A 7 187A 6 188A 7 188A 7 188A 4	79 N/A 24 N/A 25 N/A 21 N/A 23 N/A 29 N/A	N/A N/A N/A N/A N/A	N/A N/A N/A N/A N/A	N/A N/A N/A N/A	N/A N/A N/A N/A	N/A N/A N/A N/A	N/A N/A N/A N/A	N/A N/A N/A N/A N/A N/A	USA Inc to Atinum Marcellus I LLC: 135A/284 Gastar Exploration USA Inc to Atinum Marcellus I LLC: 135A/284 Gastar Exploration USA Inc to Atinum Marcellus I LLC: 135A/284 N/A N/A N/A N/A N/A	Exploration Inc and Gastar Exploration USA Inc: 13/270 Merger of Gastar Exploration Inc and Gastar Exploration USA Inc: 13/270 Merger of Gastar Exploration Inc and Gastar Exploration USA Inc: 13/270 N/A N/A N/A N/A N/A	to TH Exploration II LLC: 173A/431 Gastar Exploration Inc to TH Exploration II LLC: 173A/431 N/A N/A N/A N/A N/A N/A N/A N/A	LLC To TH Exploratic II, LLC: 43/563 Atinum Marcellus I LLC To TH Exploratic II, LLC: 43/563 Atinum Marcellus I LLC To TH Exploratic II, LLC: 43/563 N/A N/A N/A N/A N/A
10*15079 10*18122 10*18175 10*18177 10*18233 10*18286	12-1-5 12-1-5 12-1-5 12-1-5 12-1-5 12-1-5 12-1-5	R R R R R R R R R	UNDER AGMT DTD APR 17 2013 EDWARD PENNINGTON JAMES K. HALL ANNE L HALL AND RICHARD S WURST STONE HILL MINERALS HOLDINGS LLC STONE HILL MINERALS HOLDINGS LLC SUSAN G HALL EUZABETH H HALL	GASTAR EXPLORATION USA INC GASTAR EXPLORATION USA INC TH EXPLORATION LLC TH EXPLORATION LLC TH EXPLORATION LLC TH EXPLORATION LLC	IC 1/8+	+ 1 + 1 + 1 + 1 + 1 + 1 + 1	130A 9 132A 7 187A 6 188A 7 188A 7 188A 4 188A 4	79 N/A 26 N/A 21 N/A 29 N/A 29 N/A 31 N/A	N/A N/A N/A N/A N/A N/A	N/A N/A N/A N/A N/A N/A N/A	N/A N/A N/A N/A N/A N/A	N/A N/A N/A N/A N/A N/A	N/A N/A N/A N/A N/A N/A	N/A N/A N/A N/A N/A N/A	N/A N/A N/A N/A N/A N/A	USA Inc to Atinum Marcellus I LLC: 135A/284 Gastar Exploration USA Inc to Atinum Marcellus I LLC: 135A/284 Gastar Exploration USA Inc to Atinum Marcellus I LLC: 135A/284 N/A N/A N/A N/A N/A	Exploration Inc and Gastar Exploration USA Inc: 13/270 Merger of Gastar Exploration Inc and Gastar Exploration USA Inc: 13/270 Merger of Gastar Exploration Inc and Gastar Exploration USA Inc: 13/270 N/A N/A N/A N/A	to TH Exploration II LLC: 173A/431 Gastar Exploration Inc to TH Exploration II LLC: 173A/431 Gastar Exploration II LLC: 173A/431 N/A N/A N/A N/A	LLC To TH Exploratic II, LLC: 43/563 Atinum Marcellus I LLC To TH Exploratic II, LLC: 43/563 Atinum Marcellus I LLC To TH Exploratic II, LLC: 43/563 N/A N/A N/A N/A
10*15079 10*18122 10*18175 10*18177 10*18233 10*18286 10*18376	12-1-5 12-1-5 12-1-5 12-1-5 12-1-5 12-1-5 12-1-5 12-1-5 12-1-6	R R R R R R R S V	UNDER AGMT DTD APR 17 2013 EDWARD PENNINGTON JAMES K. HALL ANNEL HALL AND RICHARD S WURST STONE HILL MINERALS HOLDINGS LLC STONE HILL MINERALS HOLDINGS LLC SUSAN G HALL ELIZABETH H HALL VICTORIA K MCCLINTOCK	GASTAR EXPLORATION USA INC GASTAR EXPLORATION USA INC TH EXPLORATION ULC TH EXPLORATION ULC TH EXPLORATION ULC TH EXPLORATION ULC TH EXPLORATION ULC	IC 1/8+	+ 1 + 1 + 1 + 1 + 1 + 1 + 1 + 1 + 1	130A 9 132A 7 187A 6 188A 7 188A 7 188A 4 188A 4 188A 4 188A 4	79 N/A 26 N/A 21 N/A 33 N/A 29 N/A 31 N/A 32 N/A	N/A N/A N/A N/A N/A N/A N/A	N/A N/A N/A N/A N/A N/A N/A N/A	N/A N/A N/A N/A N/A N/A N/A	N/A N/A N/A N/A N/A N/A N/A	N/A N/A N/A N/A N/A N/A N/A	N/A N/A N/A N/A N/A N/A N/A N/A	N/A N/A N/A N/A N/A N/A N/A N/A	USA Inc to Atinum Marcellus I LLC: 135A/284 Gastar Exploration USA Inc to Atinum Marcellus I LLC: 135A/284 Gastar Exploration USA Inc to Atinum Marcellus I LLC: 135A/284 N/A N/A N/A N/A N/A N/A	Exploration Inc and Gastar Exploration USA Inc: 13/270 Merger of Gastar Exploration Inc and Gastar Exploration USA Inc: 13/270 Merger of Gastar Exploration Inc and Gastar Exploration USA Inc: 13/270 N/A N/A N/A N/A N/A N/A	to TH Exploration II LLC: 173A/431 Gastar Exploration Inc to TH Exploration In LLC: 173A/431 Gastar Exploration In LLC: 173A/431 N/A N/A N/A N/A N/A N/A N/A N/A	LLC To TH Exploratic II, LLC: 43/563 Atinum Marcellus I LLC To TH Exploratic II, LLC: 43/563 Atinum Marcellus I LLC To TH Exploratic II, LLC: 43/563 N/A N/A N/A N/A N/A N/A N/A
10*15079 10*18122 10*18175 10*18177 10*18233 10*18286 10*18376	12-1-5 12-1-5 12-1-5 12-1-5 12-1-5 12-1-5 12-1-5 12-1-5 12-1-6	R R R R R R R S V	UNDER AGMT DTD APR 17 2013 EDWARD PENNINGTON JAMES K. HALL ANNEL HALL AND RICHARD S WURST STONE HILL MINERALS HOLDINGS LLC STONE HILL MINERALS HOLDINGS LLC SUSAN G HALL ELIZABETH H HALL VICTORIA K MCCLINTOCK	GASTAR EXPLORATION USA INC GASTAR EXPLORATION USA INC TH EXPLORATION LLC TH EXPLORATION LLC TH EXPLORATION LLC TH EXPLORATION LLC	IC 1/8+	+ 1 + 1 + 1 + 1 + 1 + 1 + 1 + 1 + 1	130A 9 132A 7 187A 6 188A 7 188A 7 188A 4 188A 4 188A 4 188A 4	79 N/A 26 N/A 21 N/A 33 N/A 29 N/A 31 N/A 32 N/A	N/A N/A N/A N/A N/A N/A	N/A N/A N/A N/A N/A N/A N/A	N/A N/A N/A N/A N/A N/A	N/A N/A N/A N/A N/A N/A	N/A N/A N/A N/A N/A N/A	N/A N/A N/A N/A N/A N/A	N/A N/A N/A N/A N/A N/A	USA Inc to Atinum Marcellus I LLC: 135A/284 Gastar Exploration USA Inc to Atinum Marcellus I LLC: 135A/284 Gastar Exploration USA Inc to Atinum Marcellus I LLC: 135A/284 N/A N/A N/A N/A N/A	Exploration Inc and Gastar Exploration USA Inc: 13/270 Merger of Gastar Exploration Inc and Gastar Exploration USA Inc: 13/270 Merger of Gastar Exploration Inc and Gastar Exploration USA Inc: 13/270 N/A N/A N/A N/A N/A N/A N/A N/A N/A N/A	to TH Exploration II LLC: 173A/431 Gastar Exploration Inc to TH Exploration II LLC: 173A/431 Gastar Exploration II LLC: 173A/431 N/A N/A N/A N/A N/A N/A N/A N/A	LLC To TH Exploratic II, LLC: 43/563 Atinum Marcellus I LLC To TH Exploratic II, LLC: 43/563 Atinum Marcellus I LLC To TH Exploratic II, LLC: 43/563 N/A N/A N/A N/A N/A
10*15079 10*18122 10*18175 10*18177 10*18233 10*18286 10*18376	12-1-5 12-1-5 12-1-5 12-1-5 12-1-5 12-1-5 12-1-5 12-1-5 12-1-6	R R R R R R R S V	UNDER AGMT DTD APR 17 2013 EDWARD PENNINGTON JAMES K. HALL ANNE L HALL AND RICHARD S WURST STONE HILL MINERALS HOLDINGS LLC STONE HILL MINERALS HOLDINGS LLC SUSAN G HALL EUZABETH H HALL	GASTAR EXPLORATION USA INC GASTAR EXPLORATION USA INC TH EXPLORATION ULC TH EXPLORATION ULC TH EXPLORATION ULC TH EXPLORATION ULC TH EXPLORATION ULC	IC 1/8+	+ 1 + 1 + 1 + 1 + 1 + 1 + 1 + 1 + 1	130A 9 132A 7 187A 6 188A 7 188A 7 188A 4 188A 4 188A 4 188A 4	79 N/A 26 N/A 21 N/A 33 N/A 29 N/A 31 N/A 32 N/A	N/A N/A N/A N/A N/A N/A N/A	N/A N/A N/A N/A N/A N/A N/A N/A	N/A N/A N/A N/A N/A N/A N/A	N/A N/A N/A N/A N/A N/A N/A	N/A N/A N/A N/A N/A N/A N/A	N/A N/A N/A N/A N/A N/A N/A N/A	N/A N/A N/A N/A N/A N/A N/A N/A	USA Inc to Atinum Marcellus I LLC: 135A/284 Gastar Exploration USA Inc to Atinum Marcellus I LLC: 135A/284 Gastar Exploration USA Inc to Atinum Marcellus I LLC: 135A/284 N/A N/A N/A N/A N/A N/A	Exploration Inc and Gastar Exploration USA Inc: 13/270 Merger of Gastar Exploration Inc and Gastar Exploration USA Inc: 13/270 Merger of Gastar Exploration Inc and Gastar Exploration USA Inc: 13/270 N/A N/A N/A N/A N/A N/A N/A N/A N/A N/A	to TH Exploration II LLC: 173A/431 Gastar Exploration Inc to TH Exploration II LLC: 173A/431 Gastar Exploration II LLC: 173A/431 N/A N/A N/A N/A N/A N/A N/A N/A	LLC To TH Exploratic II, LLC: 43/563 Atinum Marcellus I LLC To TH Exploratic II, LLC: 43/563 Atinum Marcellus I LLC To TH Exploratic II, LLC: 43/563 N/A N/A N/A N/A N/A N/A N/A
10*15079 10*18122 10*18175 10*18177 10*18233 10*18286	12-1-5 12-1-5 12-1-5 12-1-5 12-1-5 12-1-5 12-1-5 12-1-5 12-1-6	R R R R R R R S V	UNDER AGMT DTD APR 17 2013 EDWARD PENNINGTON JAMES K. HALL ANNEL HALL AND RICHARD S WURST STONE HILL MINERALS HOLDINGS LLC STONE HILL MINERALS HOLDINGS LLC SUSAN G HALL ELIZABETH H HALL VICTORIA K MCCLINTOCK	GASTAR EXPLORATION USA INC GASTAR EXPLORATION USA INC TH EXPLORATION ULC TH EXPLORATION ULC TH EXPLORATION ULC TH EXPLORATION ULC TH EXPLORATION ULC	IC 1/8+	+ 1 + 1 + 1 + 1 + 1 + 1 + 1 + 1 + 1	130A 9 132A 7 187A 6 188A 7 188A 7 188A 4 188A 4 188A 4 188A 4	79 N/A 26 N/A 21 N/A 33 N/A 29 N/A 31 N/A 32 N/A	N/A N/A N/A N/A N/A N/A N/A	N/A N/A N/A N/A N/A N/A N/A N/A	N/A N/A N/A N/A N/A N/A N/A	N/A N/A N/A N/A N/A N/A N/A	N/A N/A N/A N/A N/A N/A N/A	N/A N/A N/A N/A N/A N/A N/A N/A	N/A N/A N/A N/A N/A N/A N/A N/A	USA Inc to Atinum Marcellus I LLC: 135A/284 Gastar Exploration USA Inc to Atinum Marcellus I LLC: 135A/284 Gastar Exploration USA Inc to Atinum Marcellus I LLC: 135A/284 N/A N/A N/A N/A N/A N/A	Exploration Inc and Gastar Exploration USA Inc: 13/270 Merger of Gastar Exploration Inc and Gastar Exploration USA Inc: 13/270 Merger of Gastar Exploration Inc and Gastar Exploration USA Inc: 13/270 N/A N/A N/A N/A N/A N/A N/A N/A N/A N/A	to TH Exploration II LLC: 173A/431 Gastar Exploration Inc to TH Exploration II LLC: 173A/431 Gastar Exploration II LLC: 173A/431 N/A N/A N/A N/A N/A N/A N/A N/A	LLC To TH Exploratic II, LLC: 43/563 Atinum Marcellus I LLC To TH Exploratic II, LLC: 43/563 Atinum Marcellus I LLC To TH Exploratic II, LLC: 43/563 N/A N/A N/A N/A N/A N/A N/A
10*15079 10*18122 10*18175 10*18177 10*18233 10*18286 10*18376	12-1-5 12-1-5 12-1-5 12-1-5 12-1-5 12-1-5 12-1-5 12-1-5 12-1-6	R R R R R R R S V	UNDER AGMT DTD APR 17 2013 EDWARD PENNINGTON JAMES K. HALL ANNEL HALL AND RICHARD S WURST STONE HILL MINERALS HOLDINGS LLC STONE HILL MINERALS HOLDINGS LLC SUSAN G HALL ELIZABETH H HALL VICTORIA K MCCLINTOCK	GASTAR EXPLORATION USA INC GASTAR EXPLORATION USA INC TH EXPLORATION ULC TH EXPLORATION ULC TH EXPLORATION ULC TH EXPLORATION ULC TH EXPLORATION ULC	IC 1/8+	+ 1 + 1 + 1 + 1 + 1 + 1 + 1 + 1 + 1	130A 9 132A 7 187A 6 188A 7 188A 7 188A 4 188A 4 188A 4 188A 4	79 N/A 26 N/A 21 N/A 33 N/A 29 N/A 31 N/A 32 N/A	N/A N/A N/A N/A N/A N/A N/A	N/A N/A N/A N/A N/A N/A N/A N/A	N/A N/A N/A N/A N/A N/A N/A	N/A N/A N/A N/A N/A N/A N/A	N/A N/A N/A N/A N/A N/A N/A	N/A N/A N/A N/A N/A N/A N/A N/A	N/A N/A N/A N/A N/A N/A N/A N/A	USA Inc to Atinum Marcellus I LLC: 135A/284 Gastar Exploration USA Inc to Atinum Marcellus I LLC: 135A/284 Gastar Exploration USA Inc to Atinum Marcellus I LLC: 135A/284 N/A N/A N/A N/A N/A N/A	Exploration Inc and Gastar Exploration USA Inc: 13/270 Merger of Gastar Exploration Inc and Gastar Exploration USA Inc: 13/270 Merger of Gastar Exploration Inc and Gastar Exploration USA Inc: 13/270 N/A N/A N/A N/A N/A N/A N/A N/A N/A N/A	to TH Exploration II LLC: 173A/431 Gastar Exploration Inc to TH Exploration II LLC: 173A/431 Gastar Exploration II LLC: 173A/431 N/A N/A N/A N/A N/A N/A N/A N/A	LLC To TH Exploratic II, LLC: 43/563 Atinum Marcellus I LLC To TH Exploratic II, LLC: 43/563 Atinum Marcellus I LLC To TH Exploratic II, LLC: 43/563 N/A N/A N/A N/A N/A N/A N/A
10*15079 10*18122 10*18175 10*18177 10*18233 10*18286 10*18376	12-1-5 12-1-5 12-1-5 12-1-5 12-1-5 12-1-5 12-1-5 12-1-5 12-1-6	R R R R R R R S V	UNDER AGMT DTD APR 17 2013 EDWARD PENNINGTON JAMES K. HALL ANNEL HALL AND RICHARD S WURST STONE HILL MINERALS HOLDINGS LLC STONE HILL MINERALS HOLDINGS LLC SUSAN G HALL ELIZABETH H HALL VICTORIA K MCCLINTOCK	GASTAR EXPLORATION USA INC GASTAR EXPLORATION USA INC TH EXPLORATION ULC TH EXPLORATION ULC TH EXPLORATION ULC TH EXPLORATION ULC TH EXPLORATION ULC	IC 1/8+	+ 1 + 1 + 1 + 1 + 1 + 1 + 1 + 1 + 1	130A 9 132A 7 187A 6 188A 7 188A 7 188A 4 188A 4 188A 4 188A 4	79 N/A 26 N/A 21 N/A 33 N/A 29 N/A 31 N/A 32 N/A	N/A N/A N/A N/A N/A N/A N/A	N/A N/A N/A N/A N/A N/A N/A N/A	N/A N/A N/A N/A N/A N/A N/A	N/A N/A N/A N/A N/A N/A N/A	N/A N/A N/A N/A N/A N/A N/A	N/A N/A N/A N/A N/A N/A N/A N/A	N/A N/A N/A N/A N/A N/A N/A N/A	USA Inc to Atinum Marcellus I LLC: 135A/284 Gastar Exploration USA Inc to Atinum Marcellus I LLC: 135A/284 Gastar Exploration USA Inc to Atinum Marcellus I LLC: 135A/284 N/A N/A N/A N/A N/A N/A	Exploration Inc and Gastar Exploration USA Inc: 13/270 Merger of Gastar Exploration Inc and Gastar Exploration USA Inc: 13/270 Merger of Gastar Exploration Inc and Gastar Exploration USA Inc: 13/270 N/A N/A N/A N/A N/A N/A N/A N/A N/A N/A	to TH Exploration II LLC: 173A/431 Gastar Exploration Inc to TH Exploration In LLC: 173A/431 Gastar Exploration In LLC: 173A/431 N/A N/A N/A N/A N/A N/A N/A N/A	LLC To TH Exploratic II, LLC: 43/563 Atinum Marcellus I LLC To TH Exploratic II, LLC: 43/563 Atinum Marcellus I LLC To TH Exploratic II, LLC: 43/563 N/A N/A N/A N/A N/A N/A N/A
10*15079 10*18122 10*18175 10*18177 10*18233 10*18286 10*18376	12-1-5 12-1-5 12-1-5 12-1-5 12-1-5 12-1-5 12-1-5 12-1-5 12-1-6	R R R R R R R S V	UNDER AGMT DTD APR 17 2013 EDWARD PENNINGTON JAMES K. HALL ANNEL HALL AND RICHARD S WURST STONE HILL MINERALS HOLDINGS LLC STONE HILL MINERALS HOLDINGS LLC SUSAN G HALL ELIZABETH H HALL VICTORIA K MCCLINTOCK	GASTAR EXPLORATION USA INC GASTAR EXPLORATION USA INC TH EXPLORATION ULC TH EXPLORATION ULC TH EXPLORATION ULC TH EXPLORATION ULC TH EXPLORATION ULC	IC 1/8+	+ 1 + 1 + 1 + 1 + 1 + 1 + 1 + 1 + 1	130A 9 132A 7 187A 6 188A 7 188A 7 188A 4 188A 4 188A 4 188A 4	79 N/A 26 N/A 21 N/A 33 N/A 29 N/A 31 N/A 32 N/A	N/A N/A N/A N/A N/A N/A N/A	N/A N/A N/A N/A N/A N/A N/A N/A	N/A N/A N/A N/A N/A N/A N/A	N/A N/A N/A N/A N/A N/A N/A	N/A N/A N/A N/A N/A N/A N/A	N/A N/A N/A N/A N/A N/A N/A N/A	N/A N/A N/A N/A N/A N/A N/A N/A	USA Inc to Atinum Marcellus I LLC: 135A/284 Gastar Exploration USA Inc to Atinum Marcellus I LLC: 135A/284 Gastar Exploration USA Inc to Atinum Marcellus I LLC: 135A/284 N/A N/A N/A N/A N/A N/A	Exploration Inc and Gastar Exploration USA Inc: 13/270 Merger of Gastar Exploration Inc and Gastar Exploration USA Inc: 13/270 Merger of Gastar Exploration Inc and Gastar Exploration USA Inc: 13/270 N/A N/A N/A N/A N/A N/A N/A N/A N/A N/A	to TH Exploration II LLC: 173A/431 Gastar Exploration Inc to TH Exploration In LLC: 173A/431 LLC: 173A/431 N/A N/A N/A N/A N/A N/A N/A N/A	LLC To TH Exploratic II, LLC: 43/563 Atinum Marcellus I LLC To TH Exploratic II, LLC: 43/563 Atinum Marcellus I LLC To TH Exploratic II, LLC: 43/563 N/A N/A N/A N/A N/A N/A N/A
10*15079 10*18122 10*18175 10*18177 10*18233 10*18286 10*18376	12-1-5 12-1-5 12-1-5 12-1-5 12-1-5 12-1-5 12-1-5 12-1-5 12-1-6	R R R R R R R S V	UNDER AGMT DTD APR 17 2013 EDWARD PENNINGTON JAMES K. HALL ANNEL HALL AND RICHARD S WURST STONE HILL MINERALS HOLDINGS LLC STONE HILL MINERALS HOLDINGS LLC SUSAN G HALL ELIZABETH H HALL VICTORIA K MCCLINTOCK	GASTAR EXPLORATION USA INC GASTAR EXPLORATION USA INC TH EXPLORATION ULC TH EXPLORATION ULC TH EXPLORATION ULC TH EXPLORATION ULC TH EXPLORATION ULC	IC 1/8+	+ 1 + 1 + 1 + 1 + 1 + 1 + 1 + 1 + 1	130A 9 132A 7 187A 6 188A 7 188A 7 188A 4 188A 4 188A 4 188A 4	79 N/A 26 N/A 21 N/A 33 N/A 29 N/A 31 N/A 32 N/A	N/A N/A N/A N/A N/A N/A N/A	N/A N/A N/A N/A N/A N/A N/A N/A	N/A N/A N/A N/A N/A N/A N/A	N/A N/A N/A N/A N/A N/A N/A	N/A N/A N/A N/A N/A N/A N/A	N/A N/A N/A N/A N/A N/A N/A N/A	N/A N/A N/A N/A N/A N/A N/A N/A	USA Inc to Atinum Marcellus I LLC: 135A/284 Gastar Exploration USA Inc to Atinum Marcellus I LLC: 135A/284 Gastar Exploration USA Inc to Atinum Marcellus I LLC: 135A/284 N/A N/A N/A N/A N/A N/A	Exploration Inc and Gastar Exploration USA Inc: 13/270 Merger of Gastar Exploration Inc and Gastar Exploration USA Inc: 13/270 Merger of Gastar Exploration Inc and Gastar Exploration USA Inc: 13/270 N/A N/A N/A N/A N/A N/A N/A N/A N/A N/A	to TH Exploration II LLC: 173A/431 Gastar Exploration Inc to TH Exploration In LLC: 173A/431 LLC: 173A/431 N/A N/A N/A N/A N/A N/A N/A N/A	LLC To TH Exploratic II, LLC: 43/563 Atinum Marcellus I LLC To TH Exploratic II, LLC: 43/563 Atinum Marcellus I LLC To TH Exploratic II, LLC: 43/563 N/A N/A N/A N/A N/A N/A N/A
10*15079 10*18122 10*18175 10*18177 10*18233 10*18286 10*18376	12-1-5 12-1-5 12-1-5 12-1-5 12-1-5 12-1-5 12-1-5 12-1-5 12-1-6	R R R R R R R S V	UNDER AGMT DTD APR 17 2013 EDWARD PENNINGTON JAMES K. HALL ANNEL HALL AND RICHARD S WURST STONE HILL MINERALS HOLDINGS LLC STONE HILL MINERALS HOLDINGS LLC SUSAN G HALL ELIZABETH H HALL VICTORIA K MCCLINTOCK	GASTAR EXPLORATION USA INC GASTAR EXPLORATION USA INC TH EXPLORATION ULC TH EXPLORATION ULC TH EXPLORATION ULC TH EXPLORATION ULC TH EXPLORATION ULC	IC 1/8+	+ 1 + 1 + 1 + 1 + 1 + 1 + 1 + 1 + 1	130A 9 132A 7 187A 6 188A 7 188A 7 188A 4 188A 4 188A 4 188A 4	79 N/A 26 N/A 21 N/A 33 N/A 29 N/A 31 N/A 32 N/A	N/A N/A N/A N/A N/A N/A N/A	N/A N/A N/A N/A N/A N/A N/A N/A	N/A N/A N/A N/A N/A N/A N/A	N/A N/A N/A N/A N/A N/A N/A	N/A N/A N/A N/A N/A N/A N/A	N/A N/A N/A N/A N/A N/A N/A N/A	N/A N/A N/A N/A N/A N/A N/A N/A	USA Inc to Atinum Marcellus I LLC: 135A/284 Gastar Exploration USA Inc to Atinum Marcellus I LLC: 135A/284 Gastar Exploration USA Inc to Atinum Marcellus I LLC: 135A/284 N/A N/A N/A N/A N/A N/A	Exploration Inc and Gastar Exploration USA Inc: 13/270 Merger of Gastar Exploration Inc and Gastar Exploration USA Inc: 13/270 Merger of Gastar Exploration Inc and Gastar Exploration USA Inc: 13/270 N/A N/A N/A N/A N/A N/A N/A N/A N/A N/A	to TH Exploration II LLC: 173A/431 Gastar Exploration II LLC: 173A/431 LLC: 173A/431 LLC: 173A/431 LLC: 173A/431 N/A N/A N/A N/A N/A N/A N/A N/A	LLC To TH Exploratic II, LLC: 43/563 Atinum Marcellus I LLC To TH Exploratic II, LLC: 43/563 Atinum Marcellus I LLC To TH Exploratic II, LLC: 43/563 N/A N/A N/A N/A N/A N/A N/A
10*15079 10*18122 10*18175 10*18177 10*18233 10*18286 10*18376	12-1-5 12-1-5 12-1-5 12-1-5 12-1-5 12-1-5 12-1-5 12-1-5 12-1-6	R R R R R R R S V	UNDER AGMT DTD APR 17 2013 EDWARD PENNINGTON JAMES K. HALL ANNEL HALL AND RICHARD S WURST STONE HILL MINERALS HOLDINGS LLC STONE HILL MINERALS HOLDINGS LLC SUSAN G HALL ELIZABETH H HALL VICTORIA K MCCLINTOCK	GASTAR EXPLORATION USA INC GASTAR EXPLORATION USA INC TH EXPLORATION ULC TH EXPLORATION ULC TH EXPLORATION ULC TH EXPLORATION ULC TH EXPLORATION ULC	IC 1/8+	+ 1 + 1 + 1 + 1 + 1 + 1 + 1 + 1 + 1	130A 9 132A 7 187A 6 188A 7 188A 7 188A 4 188A 4 188A 4 188A 4	79 N/A 26 N/A 21 N/A 33 N/A 29 N/A 31 N/A 32 N/A	N/A N/A N/A N/A N/A N/A N/A	N/A N/A N/A N/A N/A N/A N/A N/A	N/A N/A N/A N/A N/A N/A N/A	N/A N/A N/A N/A N/A N/A N/A	N/A N/A N/A N/A N/A N/A N/A	N/A N/A N/A N/A N/A N/A N/A N/A	N/A N/A N/A N/A N/A N/A N/A N/A	USA Inc to Atinum Marcellus I LLC: 135A/284 Gastar Exploration USA Inc to Atinum Marcellus I LLC: 135A/284 Gastar Exploration USA Inc to Atinum Marcellus I LLC: 135A/284 N/A N/A N/A N/A N/A N/A	Exploration Inc and Gastar Exploration USA Inc: 13/270 Merger of Gastar Exploration Inc and Gastar Exploration USA Inc: 13/270 Merger of Gastar Exploration Inc and Gastar Exploration USA Inc: 13/270 N/A N/A N/A N/A N/A N/A N/A N/A N/A N/A	to TH Exploration II LLC: 173A/431 Gastar Exploration II LLC: 173A/431 LLC: 173A/431 LLC: 173A/431 LLC: 173A/431 N/A N/A N/A N/A N/A N/A N/A N/A	LLC To TH Exploratic II, LLC: 43/563 Atinum Marcellus I LLC To TH Exploratic II, LLC: 43/563 Atinum Marcellus I LLC To TH Exploratic II, LLC: 43/563 N/A N/A N/A N/A N/A N/A N/A
10*15079 10*18122 10*18175 10*18177 10*18233 10*18286 10*18376	12-1-5 12-1-5 12-1-5 12-1-5 12-1-5 12-1-5 12-1-5 12-1-5 12-1-6	R R R R R R R S V	UNDER AGMT DTD APR 17 2013 EDWARD PENNINGTON JAMES K. HALL ANNEL HALL AND RICHARD S WURST STONE HILL MINERALS HOLDINGS LLC STONE HILL MINERALS HOLDINGS LLC SUSAN G HALL ELIZABETH H HALL VICTORIA K MCCLINTOCK	GASTAR EXPLORATION USA INC GASTAR EXPLORATION USA INC TH EXPLORATION ULC TH EXPLORATION ULC TH EXPLORATION ULC TH EXPLORATION ULC TH EXPLORATION ULC	IC 1/8+	+ 1 + 1 + 1 + 1 + 1 + 1 + 1 + 1 + 1	130A 9 132A 7 187A 6 188A 7 188A 7 188A 4 188A 4 188A 4 188A 4	79 N/A 26 N/A 21 N/A 33 N/A 29 N/A 31 N/A 32 N/A	N/A N/A N/A N/A N/A N/A N/A	N/A N/A N/A N/A N/A N/A N/A N/A	N/A N/A N/A N/A N/A N/A N/A	N/A N/A N/A N/A N/A N/A N/A	N/A N/A N/A N/A N/A N/A N/A	N/A N/A N/A N/A N/A N/A N/A N/A	N/A N/A N/A N/A N/A N/A N/A N/A	USA Inc to Atinum Marcellus I LLC: 135A/284 Gastar Exploration USA Inc to Atinum Marcellus I LLC: 135A/284 Gastar Exploration USA Inc to Atinum Marcellus I LLC: 135A/284 N/A N/A N/A N/A N/A N/A	Exploration Inc and Gastar Exploration USA Inc: 13/270 Merger of Gastar Exploration Inc and Gastar Exploration USA Inc: 13/270 Merger of Gastar Exploration Inc and Gastar Exploration USA Inc: 13/270 N/A N/A N/A N/A N/A N/A N/A N/A N/A N/A	to TH Exploration II LLC: 173A/431 Gastar Exploration II LLC: 173A/431 LLC: 173A/431 LLC: 173A/431 LLC: 173A/431 N/A N/A N/A N/A N/A N/A N/A N/A	LLC To TH Exploratic II, LLC: 43/563 Atinum Marcellus I LLC To TH Exploratic II, LLC: 43/563 Atinum Marcellus I LLC To TH Exploratic II, LLC: 43/563 N/A N/A N/A N/A N/A N/A
10*15079 10*18122 10*18175 10*18177 10*18233 10*18286 10*18376	12-1-5 12-1-5 12-1-5 12-1-5 12-1-5 12-1-5 12-1-5 12-1-5 12-1-6	R R R R R R R S V	UNDER AGMT DTD APR 17 2013 EDWARD PENNINGTON JAMES K. HALL ANNEL HALL AND RICHARD S WURST STONE HILL MINERALS HOLDINGS LLC STONE HILL MINERALS HOLDINGS LLC SUSAN G HALL ELIZABETH H HALL VICTORIA K MCCLINTOCK	GASTAR EXPLORATION USA INC GASTAR EXPLORATION USA INC TH EXPLORATION ULC TH EXPLORATION ULC TH EXPLORATION ULC TH EXPLORATION ULC TH EXPLORATION ULC	IC 1/8+	+ 1 + 1 + 1 + 1 + 1 + 1 + 1 + 1 + 1	130A 9 132A 7 187A 6 188A 7 188A 7 188A 4 188A 4 188A 4 188A 4	79 N/A 26 N/A 21 N/A 33 N/A 29 N/A 31 N/A 32 N/A	N/A N/A N/A N/A N/A N/A N/A	N/A N/A N/A N/A N/A N/A N/A N/A	N/A N/A N/A N/A N/A N/A N/A	N/A N/A N/A N/A N/A N/A N/A	N/A N/A N/A N/A N/A N/A N/A	N/A N/A N/A N/A N/A N/A N/A N/A	N/A N/A N/A N/A N/A N/A N/A N/A	USA Inc to Atinum Marcellus I LLC: 135A/284 Gastar Exploration USA Inc to Atinum Marcellus I LLC: 135A/284 Gastar Exploration USA Inc to Atinum Marcellus I LLC: 135A/284 N/A N/A N/A N/A N/A N/A	Exploration Inc and Gastar Exploration USA Inc: 13/270 Merger of Gastar Exploration Inc and Gastar Exploration USA Inc: 13/270 Merger of Gastar Exploration Inc and Gastar Exploration USA Inc: 13/270 N/A N/A N/A N/A N/A N/A N/A N/A N/A N/A	to TH Exploration II LLC: 173A/431 Gastar Exploration II LLC: 173A/431 LLC: 173A/431 LLC: 173A/431 LLC: 173A/431 N/A N/A N/A N/A N/A N/A N/A N/A	LLC To TH Exploratic II, LLC: 43/563 Atinum Marcellus I LLC To TH Exploratic II, LLC: 43/563 Atinum Marcellus I LLC To TH Exploratic II, LLC: 43/563 N/A N/A N/A N/A N/A N/A
10*15079 10*18122 10*18175 10*18177 10*18233 10*18286 10*18376	12-1-5 12-1-5 12-1-5 12-1-5 12-1-5 12-1-5 12-1-5 12-1-5 12-1-6	R R R R R R R S V	UNDER AGMT DTD APR 17 2013 EDWARD PENNINGTON JAMES K. HALL ANNEL HALL AND RICHARD S WURST STONE HILL MINERALS HOLDINGS LLC STONE HILL MINERALS HOLDINGS LLC SUSAN G HALL ELIZABETH H HALL VICTORIA K MCCLINTOCK	GASTAR EXPLORATION USA INC GASTAR EXPLORATION USA INC TH EXPLORATION ULC TH EXPLORATION ULC TH EXPLORATION ULC TH EXPLORATION ULC TH EXPLORATION ULC	IC 1/8+	+ 1 + 1 + 1 + 1 + 1 + 1 + 1 + 1 + 1	130A 9 132A 7 187A 6 188A 7 188A 7 188A 4 188A 4 188A 4 188A 4	79 N/A 26 N/A 21 N/A 33 N/A 29 N/A 31 N/A 32 N/A	N/A N/A N/A N/A N/A N/A N/A	N/A N/A N/A N/A N/A N/A N/A N/A	N/A N/A N/A N/A N/A N/A N/A	N/A N/A N/A N/A N/A N/A N/A	N/A N/A N/A N/A N/A N/A N/A	N/A N/A N/A N/A N/A N/A N/A N/A	N/A N/A N/A N/A N/A N/A N/A N/A	USA Inc to Atinum Marcellus I LLC: 135A/284 Gastar Exploration USA Inc to Atinum Marcellus I LLC: 135A/284 Gastar Exploration USA Inc to Atinum Marcellus I LLC: 135A/284 N/A N/A N/A N/A N/A N/A	Exploration Inc and Gastar Exploration USA Inc: 13/270 Merger of Gastar Exploration Inc and Gastar Exploration USA Inc: 13/270 Merger of Gastar Exploration Inc and Gastar Exploration USA Inc: 13/270 N/A N/A N/A N/A N/A N/A N/A N/A N/A N/A	to TH Exploration II LLC: 173A/431 Gastar Exploration II LLC: 173A/431 LLC: 173A/431 LLC: 173A/431 LLC: 173A/431 N/A N/A N/A N/A N/A N/A N/A N/A	LLC To TH Exploratic II, LLC: 43/563 Atinum Marcellus I LLC To TH Exploratic II, LLC: 43/563 Atinum Marcellus I LLC To TH Exploratic II, LLC: 43/563 N/A N/A N/A N/A N/A N/A
10*15079 10*18122 10*18175 10*18177 10*18233 10*18286 10*18376	12-1-5 12-1-5 12-1-5 12-1-5 12-1-5 12-1-5 12-1-5 12-1-5 12-1-6	R R R R R R R S V	UNDER AGMT DTD APR 17 2013 EDWARD PENNINGTON JAMES K. HALL ANNEL HALL AND RICHARD S WURST STONE HILL MINERALS HOLDINGS LLC STONE HILL MINERALS HOLDINGS LLC SUSAN G HALL ELIZABETH H HALL VICTORIA K MCCLINTOCK	GASTAR EXPLORATION USA INC GASTAR EXPLORATION USA INC TH EXPLORATION ULC TH EXPLORATION ULC TH EXPLORATION ULC TH EXPLORATION ULC TH EXPLORATION ULC	IC 1/8+	+ 1 + 1 + 1 + 1 + 1 + 1 + 1 + 1 + 1	130A 9 132A 7 187A 6 188A 7 188A 7 188A 4 188A 4 188A 4 188A 4	79 N/A 26 N/A 21 N/A 33 N/A 29 N/A 31 N/A 32 N/A	N/A N/A N/A N/A N/A N/A N/A	N/A N/A N/A N/A N/A N/A N/A N/A	N/A N/A N/A N/A N/A N/A N/A	N/A N/A N/A N/A N/A N/A N/A	N/A N/A N/A N/A N/A N/A N/A	N/A N/A N/A N/A N/A N/A N/A N/A	N/A N/A N/A N/A N/A N/A N/A N/A	USA Inc to Atinum Marcellus I LLC: 135A/284 Gastar Exploration USA Inc to Atinum Marcellus I LLC: 135A/284 Gastar Exploration USA Inc to Atinum Marcellus I LLC: 135A/284 N/A N/A N/A N/A N/A N/A	Exploration Inc and Gastar Exploration USA Inc: 13/270 Merger of Gastar Exploration Inc and Gastar Exploration USA Inc: 13/270 Merger of Gastar Exploration Inc and Gastar Exploration USA Inc: 13/270 N/A N/A N/A N/A N/A N/A N/A N/A N/A N/A	to TH Exploration II LLC: 173A/431 Gastar Exploration II LLC: 173A/431 LLC: 173A/431 LLC: 173A/431 LLC: 173A/431 N/A N/A N/A N/A N/A N/A N/A N/A	LLC To TH Exploratic II, LLC: 43/563 Atinum Marcellus I LLC To TH Exploratic II, LLC: 43/563 Atinum Marcellus I LLC To TH Exploratic II, LLC: 43/563 N/A N/A N/A N/A N/A N/A
10*15079 10*18122 10*18175 10*18177 10*18233 10*18286 10*18376	12-1-5 12-1-5 12-1-5 12-1-5 12-1-5 12-1-5 12-1-5 12-1-5 12-1-6	R R R R R R R S V	UNDER AGMT DTD APR 17 2013 EDWARD PENNINGTON JAMES K. HALL ANNEL HALL AND RICHARD S WURST STONE HILL MINERALS HOLDINGS LLC STONE HILL MINERALS HOLDINGS LLC SUSAN G HALL ELIZABETH H HALL VICTORIA K MCCLINTOCK	GASTAR EXPLORATION USA INC GASTAR EXPLORATION USA INC TH EXPLORATION ULC TH EXPLORATION ULC TH EXPLORATION ULC TH EXPLORATION ULC TH EXPLORATION ULC	IC 1/8+	+ 1 + 1 + 1 + 1 + 1 + 1 + 1 + 1 + 1	130A 9 132A 7 187A 6 188A 7 188A 7 188A 4 188A 4 188A 4 188A 4	79 N/A 26 N/A 21 N/A 33 N/A 29 N/A 31 N/A 32 N/A	N/A N/A N/A N/A N/A N/A N/A	N/A N/A N/A N/A N/A N/A N/A N/A	N/A N/A N/A N/A N/A N/A N/A	N/A N/A N/A N/A N/A N/A N/A	N/A N/A N/A N/A N/A N/A N/A	N/A N/A N/A N/A N/A N/A N/A N/A	N/A N/A N/A N/A N/A N/A N/A N/A	USA Inc to Atinum Marcellus I LLC: 135A/284 Gastar Exploration USA Inc to Atinum Marcellus I LLC: 135A/284 Gastar Exploration USA Inc to Atinum Marcellus I LLC: 135A/284 N/A N/A N/A N/A N/A N/A	Exploration Inc and Gastar Exploration USA Inc: 13/270 Merger of Gastar Exploration Inc and Gastar Exploration USA Inc: 13/270 Merger of Gastar Exploration Inc and Gastar Exploration USA Inc: 13/270 N/A N/A N/A N/A N/A N/A N/A N/A N/A N/A	to TH Exploration II LLC: 173A/431 Gastar Exploration Inc to TH Exploration II LLC: 173A/431 Gastar Exploration II LLC: 173A/431 ILC:	LLC To TH Exploratic II, LLC: 43/563 Atinum Marcellus I LLC To TH Exploratic II, LLC: 43/563 Atinum Marcellus I LLC To TH Exploratic II, LLC: 43/563 N/A N/A N/A N/A N/A N/A
10*15079 10*18122 10*18175 10*18177 10*18233 10*18286 10*18376	12-1-5 12-1-5 12-1-5 12-1-5 12-1-5 12-1-5 12-1-5 12-1-5 12-1-6	R R R R R R R S V	UNDER AGMT DTD APR 17 2013 EDWARD PENNINGTON JAMES K. HALL ANNEL HALL AND RICHARD S WURST STONE HILL MINERALS HOLDINGS LLC STONE HILL MINERALS HOLDINGS LLC SUSAN G HALL ELIZABETH H HALL VICTORIA K MCCLINTOCK	GASTAR EXPLORATION USA INC GASTAR EXPLORATION USA INC TH EXPLORATION ULC TH EXPLORATION ULC TH EXPLORATION ULC TH EXPLORATION ULC TH EXPLORATION ULC	IC 1/8+	+ 1 + 1 + 1 + 1 + 1 + 1 + 1 + 1 + 1	130A 9 132A 7 187A 6 188A 7 188A 7 188A 4 188A 4 188A 4 188A 4	79 N/A 26 N/A 21 N/A 33 N/A 29 N/A 31 N/A 32 N/A	N/A N/A N/A N/A N/A N/A N/A	N/A N/A N/A N/A N/A N/A N/A N/A	N/A N/A N/A N/A N/A N/A N/A	N/A N/A N/A N/A N/A N/A N/A	N/A N/A N/A N/A N/A N/A N/A	N/A N/A N/A N/A N/A N/A N/A N/A	N/A N/A N/A N/A N/A N/A N/A N/A	USA Inc to Atinum Marcellus I LLC: 135A/284 Gastar Exploration USA Inc to Atinum Marcellus I LLC: 135A/284 Gastar Exploration USA Inc to Atinum Marcellus I LLC: 135A/284 N/A N/A N/A N/A N/A N/A	Exploration Inc and Gastar Exploration USA Inc: 13/270 Merger of Gastar Exploration Inc and Gastar Exploration USA Inc: 13/270 Merger of Gastar Exploration Inc and Gastar Exploration USA Inc: 13/270 N/A N/A N/A N/A N/A N/A N/A N/A N/A N/A	to TH Exploration II LLC: 173A/431 Gastar Exploration II LLC: 173A/431 LLC: 173A/431 LLC: 173A/431 LLC: 173A/431 N/A N/A N/A N/A N/A N/A N/A N/A	LLC To TH Exploratic II, LLC: 43/563 Atinum Marcellus I LLC To TH Exploratic II, LLC: 43/563 Atinum Marcellus I LLC To TH Exploratic II, LLC: 43/563 N/A N/A N/A N/A N/A N/A

4705102228000

		-	and the second sec	Grantee, Lessee, Etc.	Royalty	[Doed I	ook/Page	Assignment	Assignment	Assignment	Assignment	Assignment	Assignment	Assignment	Assignment	Assignment	Assignment	Assignment	Assignment
ease ID	TMP	Tags			1/8+	189A	495	N/A	N/A	N/A	N/A	N/A	N/A	N/A	N/A	N/A	N/A	N/A	N/A
0*18378	12-1-5	5	CARL J GILBERT SR AND LAURA A GILBERT	TH EXPLORATION LLC	1/8+	103/A	518	N/A	N/A	N/A	N/A	N/A	N/A	N/A	N/A	N/A	N/A	N/A	N/A
10*18817	12-1-6	S	JUDITH R WHITE AND FRANKIE D WHITE	TH EXPLORATION LLC	-10-		279	N/A N/A	N/A	N/A	N/A	N/A	N/A	N/A	N/A	N/A	N/A	N/A	N/A
10*19582	12-1-6	5	NEIL D PATTERSON JR & THERESA PATTERSON	TH EXPLORATION LLC	1/8+	195A	2/9	N/A	n/a	10/5	10/18	1001							Section 2. Section 1.
10*19998	12-1-6	5	MALISSA D PATTERSON AS AIF FOR CLARK ELWOOD PATTERSON	TH EXPLORATION LLC	1/8+	196A	577	N/A	N/A	N/A	N/A	N/A	N/A	N/A	N/A	N/A	N/A	N/A	N/A
				BRC WORKING INTEREST COMP				N/A	N/A	N/A	BRC Working Interes Company LLC to Chesapeake Appalachia LLC: 103A/470	t Chesapeake Appalachia LLC to Statoil USA Onshore Properties Inc: 120A/109	Chesapeake Appalachia LLC to SWN Production Company: 157A/540	Statoil USA Onshore Properties Inc to SWI Exchange Titleholder LLC: 158A/801		SWN Production Company LIC to Antero Exchange Properties LLC: 177A/533	Statoil USA Onshore Properties Inc to Antero Exchange Properties LLC: 177A/738	Antero Exchange Properties LLC mergeo with and into Antero Resources Corporation: 13/311	Corporation to TH Exploration LLC:
10*24538	12-1-6	5	BRC MINERALS, LP	LLC	1/8+	103A	320	1.47.1		N/A	N/A	N/A	N/A	N/A	N/A	N/A	N/A	N/A	N/A
10*23818	12-1-16	T.	JOHN M PARSONS & ANTOINETTE L COSTANTINO	TH EXPLORATION LLC	1/8+	214A	345	N/A	N/A	N/A	N/A	N/A	N/A	N/A	N/A	N/A	N/A	N/A	N/A
10*23819	12-1-15	T.	JAMES H PARSONS JR	TH EXPLORATION LLC	1/8+	214A	348	N/A	N/A		N/A	N/A	N/A	N/A	N/A	N/A	N/A	N/A	N/A
10*24089	12-1-16	T	VIVIAN A PARSONS	TH EXPLORATION LLC	1/8+		365	N/A	N/A	N/A	N/A N/A	N/A	N/A	N/A	N/A	N/A	N/A	N/A	N/A
10*24306	12-1-16	T	ROY C PARSONS	TH EXPLORATION LLC	1/8+		368	N/A	N/A	N/A			N/A	N/A	N/A	N/A	N/A	N/A	N/A
10*22580	12-1-17	U	JAMES H PARSONS JR	TH EXPLORATION LLC	/ 1/8+	209A	265	N/A	N/A	N/A	N/A	N/A	N/A	N/A	ny n		14/2		
10*23524	12-1-17	U	HAMMETT LAND & MINERALS LLC SAMUEL C HAMMETT MANAGING MEMBER	TH EXPLORATION LLC	1/8+	210A	807	N/A	N/A	N/A	N/A	N/A	N/A	N/A	N/A	N/A	N/A	N/A	N/A
10*23525	12-1-17		HAMMETT LAND & MINERALS LLC SAMUEL C HAMMETT	TH EXPLORATION LLC	/ 1/8+	210A	809	N/A	N/A	N/A	N/A	N/A	N/A	N/A	N/A	N/A	N/A	N/A	N/A
10*23906	12-1-17	U	JOHN M PARSONS & ANTOINETTE L COSTANTINO	TH EXPLORATION LLC	1 1/8+	-	675	N/A	N/A	N/A	N/A	N/A	N/A	N/A	N/A	N/A	N/A	N/A	N/A
	- Delegae pers	0	VIVIAN & PARSONS & ANTOINETTE E COSTANTINO	TH EXPLORATION LLC	1 1/8+	_	371	N/A	N/A	N/A	N/A	N/A	N/A	N/A	N/A	N/A	N/A	N/A	N/A
10*24090	12-1-17	0		TH EXPLORATION LLC	1 1/8+	_	480	N/A	N/A	N/A	N/A	N/A	N/A	N/A	N/A	N/A	N/A	N/A	N/A
10*24317	12-1-17	U	ROY C PARSONS		1 1/8+		455	N/A	N/A	N/A	N/A	N/A	N/A	N/A	N/A	N/A	N/A	N/A	N/A
10*25450	12-1-17	0	MURIEL A MILLER	TH EXPLORATION LLC	1/8+		434	N/A	N/A	N/A	N/A	N/A	N/A	N/A	N/A	N/A	N/A	N/A	N/A
10*25644	12-1-17	U	JOHN P SNYDER			-	549	N/A	N/A	N/A	N/A	N/A	N/A	N/A	N/A	N/A	N/A	N/A	N/A
10*25612	12-1-17	U	DOROTHY J HAAS	TH EXPLORATION LLC nancy utilization At least 7 mine	1/8+	224A	343	n/A	in the second se			to use a contrad pure	ant to the Costenancy	Modernization and Ma	iority Protection Act.				and the second se

WN Dopart ment of Environmented Protect

office of Gill and Car

DPS LAND SERVICES CORP 6000 TOWN CENTER BOULEVARD, SUITE 145 CANONSBURG PA 15317-5841

§

MOKOQ43 PADEO563

STATE OF WEST VIRGINIA

COUNTIES OF MARSHALL AND WETZEL §

ASSIGNMENT AND CONVEYANCE

THIS ASSIGNMENT AND CONVEYANCE (the "<u>Assignment</u>") is made and entered into this 30th day of April, 2019 (the "<u>Effective Date</u>"), by and between Atinum Marcellus I, LLC (hereinafter "<u>Assignor</u>") and TH Exploration II, LLC, (hereinafter "<u>Assignee</u>" and, together with Assignor, the "<u>Parties</u>"). Capitalized terms used but not defined herein shall have the meanings commonly given to such terms in the industry.

WITNESSETH:

WHEREAS, Assignor desires to assign, set over, and transfer to Assigne all of Assignor's right, title, and interest in and to one hundred feet (100 ft.) above the formation commonly referred to as the Marcellus Shale formation down to one hundred feet (100 ft.) below the same, in those certain Oil and Gas Leases, or the portions of those certain Oil and Gas Leases, situated in Marshall and Wetzel Counties, West Virginia, as described in Exhibit "A-1" and limited and described in Exhibit "A-2", attached hereto and made a part hereof. It being the Parties intention to assign all of Assignor's interest in each unit as described in Exhibit "A-1", including any changes, revisions, or amendments to the same, now or at any time in the future. (hereinafter the "Leases"); and

WHEREAS, Assignor desires to assign, set over, and transfer to Assignee all of Assignor's right, title, and interest in and to the Leases as described below.

NOW, THEREFORE, for good and valuable consideration, the receipt and sufficiency of which are hereby acknowledged, and subject to the limited warranties, restrictions and conditions hereinafter mentioned, the parties hereto, intending to be legally bound, do covenant and agree as follows:

1. <u>Assignment</u>. Assignor does hereby grant, bargain, sell, convey, deliver, assign, set over and transfer, as of the Effective Date, to Assignee, its respective successors and assigns, forever, all of Assignor's right, title, and interest in and to one hundred feet (100 ft.) above the formation commonly referred to as the Marcellus Shale formation down to one hundred feet (100 ft.) below the same, in the Leases, and the lands covered thereby, together with all rights incident thereto and appurtenances thereon. It being the Parties intention to assign all of Assignor's interest in each unit as described in Exhibit "A-1", including any changes, revisions, or amendments to the same, now or at any time in the future.

TO HAVE AND TO HOLD such right, title and interest in and to the Leases unto Assignee or its designee, and their respective successors and assigns, forever, in accordance with the provisions of this Assignment.

2. <u>Special Warranty</u>. Assignor represents and warrants that Assignor has not conveyed or otherwise encumbered (other than permits or easements, rights of way, surface leases and other rights with respect to surface operations that do not materially interfere with, impair or prohibit the operation of the affected Leases, hereinafter "<u>Permitted Encumbrances</u>") its interest in the Leases since the time that Assignor obtained its interests in the Leases. Assignor does covenant, promise and agree, to and with the

RECHIVED Office of Oil and

NOV 06 2020

WV Department Environmental ProDPS LAND SERVICES-AMANDA 6000 TOWN CENTER BLVD STE 145 CANONSBURG PA 15317-5841

Execution Version

ASSIGNMENT AND BILL OF SALE

This ASSIGNMENT AND BILL OF SALE (this "Assignment") dated as of October 2020 (the "Execution Date"), is made by and between EQT PRODUCTION COMPANY, a Pennsylvania corporation, with an address at 625 Liberty Avenue, Suite 1700, Pittsburgh, Pennsylvania 15222 ("EQT"), and TH EXPLORATION, LLC, a Texas limited liability company, with an address at 1320 S. University Drive, Suite 500, Fort Worth, Texas 76107 ("TH") pursuant to the terms of that certain Acreage Trade Agreement by and among EQT, TH and TH Exploration II, LLC, dated July 8, 2020 (the "Agreement"). EQT and TH may be referred to herein together as the "Parties", and each individually as a "Party".

RECITALS

WHEREAS, EQT desires to transfer, convey and assign to TH certain of EQT's oil and gas leasehold interests located in Wetzel County, West Virginia set forth on <u>Exhibit A</u> attached hereto and incorporated herein ("EQT Leases") in accordance with this Assignment and the Agreement; and

WHEREAS, TH desires to receive from EQT, all of EQT's right, title and interest in and to the EQT Leases in accordance with this Assignment and the Agreement.

NOW, THEREFORE, for and in consideration of the mutual promises contained herein and in the Agreement, the benefits to be derived by each Party hereunder and under the Agreement, and other good and valuable consideration, the receipt and sufficiency of which are hereby acknowledged, the Parties hereby agree as follows:

ARTICLE I DEFINED TERMS

1.1 Definitions. Capitalized terms used herein and not otherwise defined throughout this Assignment shall have the meanings given such terms in the Agreement.

ARTICLE II ASSIGNMENT OF ASSETS

2.1 Assignment. Subject to the terms and conditions of this Assignment and the Agreement, EQT does hereby assign, convey and transfer to TH all of the right, title and interest of EQT in and to the following (collectively for purposes of this Assignment, the "EQT Assets"):

(a) The EQT Leases and appurtenances thereto (including rights of access and to install facilities), and all Hydrocarbons within, produced from, derived from, or sold from the EQT Leases (and all proceeds related thereto), on and after the Valuation Date; and

(b) Copies of deeds, files and all other ownership information directly related to the acquisition, operations and maintenance of the EQT Leases, lease files for the EQT Leases and all other information directly related to the acquisition, operations, and maintenance of the EQT Leases, and all related ownership, encumbrance or contract records including all abstracts, runsheets, certified title opinions, take-off sheets, surface use agreements, royalty and rental

> RECENTED Office of Gillar

NOV 06 2810

WV Depression Environmentation

05102228	MOV)					<u>BIT A</u>				
				-	EQT I	leases				
T I	D	AGREEMENT NAME	LESSEE	EFFECTIVE DATE	BK - PG	INST. NO.	COUNTY	DISTRICT	GROSS ACRES	APN
	BD	Virginia R. Bohrer, widow	Clay Resources, Inc	6/7/1985	68A- 328		Wetzel	Proctor	155.0000	12-1-1
T	BD	Jack Lang Mason and Jean M. Mason, husband and wife	Clay Resources, Inc	6/7/1985	68A- 330		Wetzel	Proctor	155.0000	12-1-1
TI	BD	Helen Mason Baggs and Robert B. Baggs, wife and husband	Clay Resources, Inc	6/7/1985	68A- 326		Wetzel	Proctor	155.0000	12-1-1

ar ar Tran RECEIVED Office of CE NOV 06 2020 VAV Dopern Environmental

Hetzel County Carol & Hausht, Clerk Instrument 233416 10/20/2020 @ 11:22:24 AM OIL AND GAS Book 250A @ Page 651 Pages Recorded 9 Recording Cust \$ 15.00

EXHIBIT A TO ASSIGNMENT AND BILL OF SALE

4705102228 MM

dps 6000 Town Center Blvd Ste 145 Canonsburg pa 15317-5870

Wetzel County Carol S Hausht, Clerk Instrument 260482 12/11/2018 @ 01:23:35 PM LEASEOIL AND GAS Book 218A @ Page 7 55 Pages Recorded 6 Recording Cost \$ 12.00

PARTIAL ASSIGNMENT AND CONVEYANCE OF OIL AND GAS LEASEOIL AND GAS

STATE OF WEST VIRGINIA

COUNTY OF WETZEL

1.

2.

3.

This Partial Assignment and Conveyance of Oil and Gas Leases (this "Assignment"), dated effective as of December 7, 2018 at 7:00 a.m. Central Time (the "Effective Time"), is made by Antero Resources Corporation, a Delaware corporation, whose address is 1615 Wynkoop Street, Denver, CO 80202 ("Assignor"), to TH Exploration, LLC, a Texas limited liability company, whose address is 1320 S. University Drive, Suite 500, Fort Worth, TX 76107 ("Assignee"). Assignor and Assignee are sometimes referred to herein together as the "Parties" and individually as a "Party."

§

WHEREAS, Assignor owns an undivided working interest in the Leases (as defined below).

WHEREAS, Assignor desires to assign to Assignee, and Assignee desires to accept such assignment of, the Leasehold Rights (as defined below), as more particularly described in this Assignment.

NOW, THEREFORE, for and in consideration of Ten Dollars (\$10.00) and other valuable consideration, the receipt and sufficiency of which is hereby acknowledged:

Assignor does hereby GRANT, BARGAIN, TRANSFER, ASSIGN and CONVEY to Assignee 100% of Assignor's right, title and interest in and to the oil and gas leases described in more detail on <u>Exhibit A</u>, less and except those certain portions, if any, retained by Assignor's collective right, title and interest in and to the Leases', and 100% of Assignor's collective right, title and interest in and to the Leases less an except those portions, if any, retained by Assignor, the "Leasehold Rights").

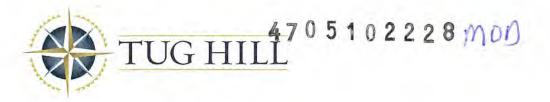
This Assignment is further made subject to the following:

- Assignment Subject to Trade Agreement. This Assignment is made in accordance with and is subject to the terms, covenants and conditions contained in that certain Trade Agreement, dated October 12, 2018 by and between Assignor and Assignee (as the same may be amended from time to time, the "Trade Agreement"). In the event of a conflict between the provisions of the Trade Agreement"). In the event of a conflict between the provisions of the Trade Agreement and this Assignment, the provisions of the Trade Agreement shall control. The execution and delivery of this Assignment by Assigner, and the execution and acceptance of this Assignment by Assignee, shall not operate to release or impair any surviving rights or obligations of Assignor or Assignee under the Trade Agreement. Capitalized terms used but not otherwise defined in this Assignment shall have the respective meanings given to such terms in the Trade Agreement.
- Assumption of Liabilities. Subject to the terms of the Trade Agreement, effective as of the Effective Time, Assignee hereby acknowledges, assumes, and agrees to assume, pay, perform, fulfill and discharge the Tug Hill Assumed Liabilities.
- Special Warranty of Title. Assignor (a) hereby warrants, and shall defend, title to the Leasehold Rights unto Assignee and its successors in interest against every person whomsoever lawfully claiming, or to claim the same or any part thereof by, through or under Assignor or its Affiliates, but not otherwise, subject to the Permitted Encumbrances and (b) hereby subrogates Assignee to all covenants and warranties of title by third persons (other than Assignor and its Affiliates) heretofore given or made to Assignor or its predecessors in title or Affiliates in respect of any of the Leasehold Rights.

RECTACED Office of rail and Gas

NOV 06 2020

WV Decomment of Environment - Litrotection



November 5, 2020

Check # 045457 9/3/2020 \$5,000.00

MS LAURA ADKINS WV DEP OFFICE OF OIL & GAS 601 57TH STREET SE CHARLESTON, WV 25304-2345

VIA USPS

RE: Goudy 1S-8HM API #47-051-02228 (H6A Permit Modification) Franklin District, Marshall County, WV EXPEDITED REVIEW REQUESTED

Dear Laura:

Tug Hill Operating, LLC is submitting a permit modification for its permitted well, Goudy 1S-8HM, to add 5,421' to the lateral length. Therefore, enclosed please find the following:

- Check Fee of \$5,000 for expedited review
- Modified WW-6B with changes highlighted in yellow
- Updated well plat
- Updated WW-6A1 information
- Updated Water Management Plan
- Updated Site Safety Plan (The only information that has changed is the contact information for the Inspector Supervisor on the contact list at the end of the plan).

If you have any questions or need any additional information, please do not hesitate to call me on (304) 376-0111. Thank you for attention to this matter, it is greatly appreciated.

Sincerely,

Office of Gill and Gree

WU D---

NOV 0 6 2020

AMY L. MORRIS PERMIT SPECIALIST-APPALACHIA REGION TUG HILL OPERATING, LLC

Enclosures