

west virginia department of environmental protection

Office of Oil and Gas 601 57th Street, S.E. Charleston, WV 25304 (304) 926-0450 fax: (304) 926-0452

Austin Caperton, Cabinet Secretary www.dep.wv.gov

Wednesday, August 26, 2020 WELL WORK PERMIT Horizontal 6A / New Drill

TUG HILL OPERATING, LLC 380 SOUTHPOINTE BLVD

CANONSBURG, PA 15317

Re: Permit approval for HEAVEN HILL 3N-16HU 47-051-02307-00-00

This well work permit is evidence of permission granted to perform the specified well work at the location described on the attached pages and located on the attached plat, subject to the provisions of Chapter 22 of the West Virginia Code of 1931, as amended, and all rules and regulations promulgated thereunder, and to any additional specific conditions and provisions outlined in the pages attached hereto. Notification shall be given by the operator to the Oil and Gas Inspector at least 24 hours prior to the construction of roads, locations, and/or pits for any permitted work. In addition, the well operator shall notify the same inspector 24 hours before any actual well work is commenced and prior to running and cementing casing. Spills or emergency discharges must be promptly reported by the operator to 1-800-642-3074 and to the Oil and Gas Inspector.

Please be advised that form WR-35, Well Operators Report of Well Work is to be submitted to this office within 90 days of completion of permitted well work, as should form WR-34 Discharge Monitoring Report within 30 days of discharge of pits, if applicable. Failure to abide by all statutory and regulatory provisions governing all duties and operations hereunder may result in suspension or revocation of this permit and, in addition, may result in civil and/or criminal penalties being imposed upon the operators.

Per 35 CSR 4-5.2.g this permit will expire in two (2) years from the issue date unless permitted well work is commenced. If there are any questions, please feel free to contact me at (304) 926-0450.

> James A. Martin Chief

Operator's Well Number: HEAVEN HILL 3N-16HU Farm Name: RICKY L. WHITLATCH

U.S. WELL NUMBER: 47-051-02307-00-00

Horizontal 6A New Drill

Date Issued: 8/26/2020

API Number:

4705102307

PERMIT CONDITIONS

West Virginia Code § 22-6A-8(d) allows the Office of Oil and Gas to place specific conditions upon this permit. Permit conditions have the same effect as law. Failure to adhere to the specified permit conditions may result in enforcement action.

CONDITIONS

- 1. This proposed activity may require permit coverage from the United States Army Corps of Engineers (USACE). Through this permit, you are hereby being advised to consult with USACE regarding this proposed activity.
- 2. If the operator encounters an unanticipated void, or an anticipated void at an unanticipated depth, the operator shall notify the inspector within 24 hours. Modifications to the casing program may be necessary to comply with W. Va. Code § 22-6A-5a (12), which requires drilling to a minimum depth of thirty feet below the bottom of the void, and installing a minimum of twenty (20) feet of casing. Under no circumstance should the operator drill more than one hundred (100) feet below the bottom of the void or install less than twenty (20) feet of casing below the bottom of the void.
- 3. When compacting fills, each lift before compaction shall not be more than 12 inches in height, and the moisture content of the fill material shall be within limits as determined by the Standard Proctor Density test of the actual soils used in specific engineered fill, ASTM D698, Standard Test Method for Laboratory Compaction Characteristics of Soil Using Standard Effort, to achieve 95 % compaction of the optimum density. Each lift shall be tested for compaction, with a minimum of two tests per lift per acre of fill. All test results shall be maintained on site and available for review.
- 4. Operator shall install signage per § 22-6A-8g (6) (B) at all source water locations included in their approved water management plan within 24 hours of water management plan activation.
- 5. Oil and gas water supply wells will be registered with the Office of Oil and Gas and all such wells will be constructed and plugged in accordance with the standards of the Bureau for Public Health set forth in its Legislative rule entitled Water Well Regulations, 64 C.S.R. 19. Operator is to contact the Bureau of Public Health regarding permit requirements. In lieu of plugging, the operator may transfer the well to the surface owner upon agreement of the parties. All drinking water wells within fifteen hundred feet of the water supply well shall be flow tested by the operator upon request of the drinking well owner prior to operating the water supply well.
- 6. Pursuant to the requirements pertaining to the sampling of domestic water supply wells/springs the operator shall, no later than thirty (30) days after receipt of analytical data provide a written copy to the Chief and any of the users who may have requested such analyses.
- 7. 24 hours prior to the initiation of the completion process the operator shall notify the Chief or his designee.
- 8. During the completion process the operator shall monitor annular pressures and report any anomaly noticed to the chief or his designee immediately.
- 9. If any explosion or other accident causing loss of life or serious personal injury occurs in or about a well or well work on a well, the well operator or its contractor shall give notice, stating the particulars of the explosion or accident, to the oil and gas inspector and the Chief, within 24 hours of said accident.
- 10. During the casing and cementing process, in the event cement does not return to the surface, the oil and gas inspector shall be notified within 24 hours.

API Number: 470 5102307

PERMIT CONDITIONS

11. The operator shall provide to the Office of Oil and Gas the dates of each of the following within 30 days of their occurrence: completion of construction of the well pad, commencement of drilling, cessation of drilling, completion of any other permitted well work, and completion of the well. Such notice shall be provided by sending an email to DEPOOGNotify@wv.gov.



west virginia department of environmental protection

Oil and Gas Conservation Commission 601 57th Street SE, Charleston, WV 25304 304-414-1239

Randall M. Albert, Chairman dep.wv.gov

July 20, 2020

Department of Environmental Protection Office of Oil and Gas Charleston, WV 25304

RE: Application for Deep Well Permit – API #47-051-02307

COMPANY: Tug Hill Operating, LLC

FARM: Ricky L. Whitlatch

Heaven Hill 3N-16HU

COUNTY:

Marshall

DISTRICT: Meade

QUAD: Glen Easton

The deep well review of the application for the above company is **Approved to drill to Point Pleasant for completion.**

The applicant has complied with the provision of Chapter 22C-9, of the Code of West Virginia, nineteen hundred and thirty-one (1931), as amended, Oil and Gas Conservation Commission as follows:

- 1. Comments to Notice of Deviation filed? Yes; withdrawn April 22, 2020
- Provided a certified copy of duly acknowledged and recorded consent and easement form from all surface owners? Yes
- 3. Provided a tabulation of all deep wells within one mile of the proposed location, including the API number of all deep wells: **yes
- 4. Provided a plat showing that the productive interval of the well meets the requirements of the Rules of the Commission W. Va. C.S.R. § 39-1-4.2.

Sincerely,

Susan Rose

Administrator

^{**}Heaven Hill 2-8HU 47-051-01912; Heaven Hill 2W-12HU 47-051-01952; Heaven Hill 2W-13HU 47-051-01957; Heaven Hill 3N-10HU 47-051-02016; Heaven Hill 3-6HU 47-051-01968; Heaven Hill 3-7HU 47-051-01969; Heaven Hill 3-8HU 47-051-01967; Heaven Hill 2-6HU 47-051-01910; Heaven Hill 2-7HU 47-051-01911; Keith Stem N-16HU 47-051-02242; Ten High 1N-11HU 47-051-01960; Ten High 1N-12HU 47-051-01961; Ten High 1N-13HU 47-051-01965; Ten High 1N-20HU 47-051-02021; Ten High 1S-14HU 47-051-01966; Ten High 1S-15HU 47-051-02028; Ten High 1S-17HU 47-051-02033; Heaven Hill 3N-15HU 47-051-023306

WW-6B (04/15) 47.0,5,102307

OPERATOR WELL NO. Heaven Hill 3N-16HU
Well Pad Name: Heaven Hill 3

STATE OF WEST VIRGINIA DEPARTMENT OF ENVIRONMENTAL PROTECTION, OFFICE OF OIL AND GAS WELL WORK PERMIT APPLICATION

1) Well Operator: Tug Hill Ope	erating, LLC	494510851	Marshall	Meade	Glen Easton 7.5'
		Operator ID	County	District	Quadrangle
2) Operator's Well Number: He	aven Hill 3N-1	6HU Well Pac	d Name: Heav	en Hill 3	
3) Farm Name/Surface Owner:	Ricky L. Whitla	atch Public Roa	d Access: Ye	ater Lane C	CR 21/11
4) Elevation, current ground:	1326' J	Elevation, proposed	post-construct	ion: 1326'	
5) Well Type (a) Gas X	Oil _	Unde	erground Stora	.ge	
Other		* ***			
(b)If Gas Sha	llow	Deep	<u>x</u>		
Hor	izontal X		AN		
6) Existing Pad: Yes or No Yes	3		_		
7) Proposed Target Formation(s)		•	•		
Point Pleasant is the target formation	on at a depth of 11,	651' - 11,785' thickness	of 134' and antici	pated pressure	e of approx. 7500 psi
8) Proposed Total Vertical Deptl	h: 11,701'				
9) Formation at Total Vertical D	epth: Point Pl	easant			
10) Proposed Total Measured De	epth: 19,738'				
11) Proposed Horizontal Leg Le	ngth: 7,180.2	2			
12) Approximate Fresh Water St	trata Depths:	70', 1038'			
13) Method to Determine Fresh	Water Depths:	Offset well reports or no	oticeable flow at th	e flowline or w	hen need to start soaping
14) Approximate Saltwater Dept	hs: 2,167'				
15) Approximate Coal Seam Dep	pths: Sewickly	Coal - 946' and Pi	ttsburgh Coal	- 1031'	
16) Approximate Depth to Possi	ble Void (coal r	mine, karst, other):	None anticipa	ited	
17) Does Proposed well location directly overlying or adjacent to		V	No)	
(a) If Yes, provide Mine Info:	Name: Mai	rshall County Coal	Co. / Marshal	Il County M	ine
-	Depth: 103	31' TVD and 308' st	ubsea level		
	Seam: Pitts	sburgh #8			
	Owner: Mur	rray Energy / Cons	olidated Coal	Co.	

WW-6B (04/15)

API NO. 47-051

OPERATOR WELL NO. Heaven Hill 3N-16HU

Well Pad Name: Heaven Hill 3

18)

CASING AND TUBING PROGRAM

ТҮРЕ	Size (in)	New or Used	<u>Grade</u>	Weight per ft. (lb/ft)	FOOTAGE: For Drilling (ft)	INTERVALS: Left in Well (ft)	CEMENT: Fill-up (Cu. Ft.)/CTS
Conductor	30"	NEW	BW	BW	120'	120'	259FT^3(CTS)
Fresh Water	20"	NEW	J55	106.5#	1,130'	1,130'	1809ft^3(CTS)
Coal	13 3/8"	NEW	J55	54.5#	2,850'	2,850'	2015ft^3(CTS)
Intermediate	9 5/8"	NEW	J55	47#	10,990'	10,990'	3583ft^3(CTS)
Production	5 1/2"	NEW	P110	23#	19,738'	19,738'	4708ft^3(CTS)
Tubing	2 7/8"	NEW	P110	6.5#		11,614'	
Liners							



3/25/2020

ТҮРЕ	Size (in)	Wellbore Diameter (in)	<u>Wall</u> <u>Thickness</u> <u>(in)</u>	Burst Pressure (psi)	Anticipated Max. Internal Pressure (psi)	Cement Type	<u>Cement</u> <u>Yield</u> (cu. ft./k)
Conductor	30"	36"	1.0	2,333	1,866	CLASS A	1.2
Fresh Water	20"	26"	.5	2,410	1,928	SEE #24	1.2
Coal	13 3/8"	17 1/2"	.38	2,740	2,192	SEE#24	1.2
Intermediate	9 5/8"	12 1/4"	.472	9,440	7,552	SEE#24	1.99
Production	5 1/2"	8 1/2"	.415	16,510	10,864	SEE#24	1.18
Tubing	2 3/8"			14,530	11,480		
Liners							

RECEIVED
Office of Oil and Gas

MAR 3 0 2020

PACKERS

			WV Department of vironmental Protection
Kind:	N/A	in the state of th	Wildlimental Protection
Sizes:	N/A		
Depths Set:	N/A		

WW-6B (10/14) API No. 7, 0, 5 1 0 2 3 0 7

OPERATOR WELL NO. Heaven Hill 3N-16HU
Well Pad Name: Heaven Hill 3

3/25/2020

19) Describe proposed well work, including the drilling and plugging back of any pilot
--

Drill curve and lateral per proposed well plan, run and cement production casing. Perform CBL from 60 deg to surface, make cleanout run, and stimulate.

20) Describe fracturing/stimulating methods in detail, including anticipated max pressure and max rate:

Well to be completed with approximately 17,947,500 lb proppant and 277,481 bbl of water. Max rate = 80 bpm; max psi = 12,000#.

- 21) Total Area to be disturbed, including roads, stockpile area, pits, etc., (acres): 18.43
- 22) Area to be disturbed for well pad only, less access road (acres): 7.15
- 23) Describe centralizer placement for each casing string:

Will run 3 centralizers on surface casing at equal distance. Intermediates will have 1 centralizer every third joint. Production casing will have one centralizer every third joint in lateral, one centralizer every joint through curve, one centralizer every third joint to surface.

24) Describe all cement additives associated with each cement type:

RECEIVED
Office of Oil and Gas

*See Attachment

MAR 3 0 2020

WV Department of Environmental Protection

25) Proposed borehole conditioning procedures:

Will circulate a minimum of 3 hours at TD, short trip to curve, circulate bottoms up, check for flow, POOH

*Note: Attach additional sheets as needed.

1 every other joint in lateral; 1 per joint in curve; 1 every other jt to sfc

Air / SOBM

14.5 15

3 Centralizers at equal distance 1 Centralizer every other jt 1 Centralizer every other jt

Ą Air Air Air

15.6 15.6

P110

23

19,738

DRILLING DETAILS

Surface Surface Surface

8W 155 155 HP110

106.5 54.5 47 BW

1,130° 2,848° 10,577° 120.

1,130° 2,850° 10,990°

120,

CASING SUMMARY

١	

19,738' ft MD 11,576 ft TVD

Lateral TD @

725/2020

m
~
1
4

			Heaven Will 3M, 16UIL	111111111111111111111111111111111111111				
120'MD/ 11	120° TVD	WELL NAME: STATE. DSTRECT: OF Elev. TD: TH Langthude: BH Langthude: BH Langthude:	Meaven frill inva- Meave 1,326' 19,738' 39,806671 -80,693391 -80,70217502	GL Elev:	Marshall 1,326'			
			FORMATION TOPS	15				
20" Csg @		4	Formation	Depth TVD		Type	Hole Size (in)	Csg Size (
1,130' MD / 1,	1,130' TVD	Deepe	Deepest Fresh Water	1,038		Conductor	36	30
		Sev	Sewickley Coal	946,	_	Surface	26	20
		Pitt	Pittsburgh Coal	1,031		Intermediate 1	171/2	13 3/8
			Big Lime	2,166'		Intermediate 2	12 1/4	9 2/8
			Berea	2,790'		Production	8 1/2	5 1/2
			Tully	6,723'	J			
			Marcellus	6,830			CEMENT SUMMARY	ARY
13 3/8" Csg @ 2,850' MD / 2,	2,848° TVD	0	Onondaga	6,882'			Sacks	Class
			Selina	7,599		Conductor	338	4
			Lackport	8,659'		Surface	1,953	A
			Utica	11,442'		Intermediate 1	2,182	4
		Pol	Point Pleasant	11,651'		Intermediate 2	2,974	A
		Lan	Landing Depth	11,701				
			Trenton	11,785		Production	4,129	4
		Pil	Pilot Hole TD					

RECEIVED Office of Oil and Gas

MAR 3 0 2020

WV Department of Environmental Protection

11,114' ft MD

MOP @

95/8" Csg @ 10,990' MD / 10,577' TVD

Landing Point @ 12,559' MD / 11,701' TVD







Tug Hill Operating, LLC Casing and Cement Program

Heaven Hill 3N-16HU

		(Casing		
	String	Grade	Bit Size	Depth (Measured)	Cement Fill Up
Conductor	30"	BW	36"	120'	CTS
Surface	20"	J55	26"	1,130'	CTS
Intermediate 1	13 3/8"	J55	17 1/2"	2,850'	CTS
Intermediate 2	9 5/8"	HP110	12 1/4"	10,990'	CTS
Production	5 1/2"	P110	8 1/2"	19.738'	CTS

Cement

Surface:	Premium NE-1 + 2% bwoc CaC12 + 46.5% Fresh Water - Surface Cement mixed at 15.6 ppg, Y=1	2
----------	--	---

Intermediate 1: Premium NE-1 + 1% bwoc CaC12 + 46.5% Fresh Water – Intermediate Cement mixed at 15.6 ppg, Y=1.2

Intermediate 2: Premium NE-1 + 1% bwoc CaC12 + 46.5% Fresh Water – Intermediate Cement mixed at 15.6 ppg, Y=1.99

Production:

50:50 Poz: Premium NE-1 + .1% bwoc ASA-301 + 60lb/sk ASCA-1 + .35% bwoc BA-10A + .25% bwoc MPA-170, 44 lb sack + .5% bwoc R-3 + .75 gals/100sk FP-13L - Production Cement mixed at 15.2ppg, Y = 1.18

RECEIVED
Office of Oil and Gas

MAR 3 0 2020

Area of Review

Sources of information to Support 35CSR8 - 5.11: 9.3 et seq.

Description of process to identify potential pathways for well communication during hydraulic fracturing activities.

Data Sources Reviewed:

- 1. IHS Well Data service: Public nationwide data service that pulls directly from State agency Oil and Gas databases
- 2. Farm Maps
- 3. Topo Maps: Recent and older (contact WVGES)
- 4. Check with DPS

Contacted Devin Ducoeur 724-705-0444, <u>dducoeur@dpslandservices.com</u> DPS GIS (09/12/2019) to have him make maps of the wellbores with his information. DPS utilizes WVGES maps for their mapping seems it as the best publicly available. See attached map he provided.

Request maps for:

- 1. Wellbore with IHS All Wells Layer
- 2. Map with Farm lines overlain and any well spots identified on Farm Maps
- 3. More recent (1970s vintage) topos and older topos

Discussion with Phil Dinterman WVGES GIS Department (7/15/2016)

- WVGES has plotted every well spot they have access to and are aware of with that contains a
 coordinate. 30000, 70000, and 90000 series wells are available via the WVGES online map. Some
 locations aren't great due to vintage and manipulation of maps through time
- 30000 series any well drilled prior to 1929 APIs were not assigned to original wells
- 70000 series Well spots pulled from old Farm line maps that the WVGES has access to
- 90000 series Any sources that the WVGES has access that shows a well spot but has no additional supporting information. DEP does not have 90000 series on their maps.
- There can be duplication between wells in the 3 series
- Phil indicated that other Operators are providing a screenshot of the WVGES map with their planned well and using that for permits



Permit well - Heaven Hill 3N-16HU

Wells within 500' Buffer
Note: Well spots depicted on Area of Review map (page 3) are derived from State held coordinates. The spots may differ from those depicted on the Well Plat because the Plat

4705101935 Tug Hill 6876' TVD planned 6876' TVD planned 6876' TVD planned 6876' TVD planned 6878' TVD planned 6876' TVD planned 11829' TVD planned 11829' TVD planned 11829' TVD planned 6876' TVD	None None None	None None None	No, Marcellus well. Proper casing and cement should prevent migration of fluids from new wellbore to existing wellbore No, Marcellus well. Proper casing and cement should prevent migration of fluids from new wellbore to existing wellbore No, Marcellus well. Proper casing and cement should prevent migration of fluids from new wellbore to existing wellbore No, Marcellus well. Proper casing and cement should prevent migration of fluids from new wellbore to existing wellbore No, Marcellus well. Proper casing and cement should prevent migration of fluids from new wellbore to existing wellbore No, Marcellus well. Proper casing and cement should prevent migration of fluids from new	Drilled not completed Drilled not completed Drilled not completed Drilled not completed
4705101947 Tug Hill planned 6878' TVD 4705101948 Tug Hill planned 6876' TVD 4705101962 Tug Hill 6876' TVD 4705101963 Tug Hill 11829' TVD 4705101967 Tug Hill 11829' TVD 4705101968 Tug Hill planned 4705101969 Tug Hill 11829' TVD 4705101969 Tug Hill 6876' TVD 6876' TVD	None	None None	should prevent migration of fluids from new wellbore to existing wellbore No, Marcellus well. Proper casing and cement should prevent migration of fluids from new wellbore to existing wellbore No, Marcellus well. Proper casing and cement should prevent migration of fluids from new wellbore to existing wellbore No, Marcellus well. Proper casing and cement should prevent migration of fluids from new wellbore to existing wellbore	Drilled not completed
4705101948 Tug Hill planned 6876' TVD 4705101962 Tug Hill 6876' TVD 4705101963 Tug Hill 11829' TVD 4705101967 Tug Hill 11829' TVD 4705101968 Tug Hill 11829' TVD planned 4705101969 Tug Hill 11829' TVD planned 6876' TVD	None	None	should prevent migration of fluids from new wellbore to existing wellbore No, Marcellus well. Proper casing and cement should prevent migration of fluids from new wellbore to existing wellbore No, Marcellus well. Proper casing and cement should prevent migration of fluids from new	
4705101962 Tug Hill planned 6876' TVD 4705101963 Tug Hill planned 11829' TVD planned 4705101967 Tug Hill planned 11829' TVD planned 4705101968 Tug Hill planned 11829' TVD planned 6876' TVD			should prevent migration of fluids from new wellbore to existing wellbore No, Marcellus well. Proper casing and cement should prevent migration of fluids from new	Drilled not completed
4705101963 Tug Hill planned 11829' TVD 4705101967 Tug Hill planned 11829' TVD 4705101968 Tug Hill planned 4705101969 Tug Hill planned 6876' TVD	None	None	should prevent migration of fluids from new	
4705101967 Tug Hill planned 11829' TVD 4705101968 Tug Hill planned 11829' TVD 4705101969 Tug Hill planned 6876' TVD			wellbore to existing wellbore	Drilled not completed
4705101968 Tug Hill planned 11829' TVD 4705101969 Tug Hill planned 6876' TVD	None	None	Yes, Point Pleasant well. Proper casing and cement should prevent migration of fluids from new wellbore to existing wellbore	Drilled not completed
4705101969 Tug Hill planned 6876' TVD	None	None	Yes, Point Pleasant well. Proper casing and cement should prevent migration of fluids from new wellbore to existing wellbore	Drilled not completed
	None	None	Yes, Point Pleasant well. Proper casing and cement should prevent migration of fluids from new wellbore to existing wellbore	Drilled not completed
4705102015 Tug Hill planned	None	None	No, Marcellus well. Proper casing and cement should prevent migration of fluids from new- wellbore to existing wellbore	Drilled not completed
11898' TVD 4705102016 Tug Hill planned	None	None	Yes, Point Pleasant well. Proper casing and cement should prevent migration of fluids from new wellbore to existing wellbore	Drilled not completed
4705170645 Unknown Unknown		Unknown	Uknown but unlikely. The well likely represents an old shallow well that is too shallow to be effected by fracturing in the planned Point Pleasant well.	State records are incomplete

RECEIVED
Office of Oil and Gas

AN 1 4 2020

Well: County = \$1 Permit = 001935 Location Information View Map (1997) The Country April 1997 COUNTY APRIL TAXON COUNTY APRIL TAXON COUNTY TAXON TAXON COUNTY APRIL TAXON COUNTY APR Owner information

DAT CAPPER STATE OF STATE CONNER PELL, NAME OF NAME THAN I STATE FROM MARCHAL COME CONNECTION FROM THE CHILD THAN CONNECTION OF THE CONNECTION OF THE CONNECTION OF THE CONNECTION OF THE CONNECTION OF T Concretion information:
(2P) CHEST PRIOR TO SEE SEV DATON FREE DESPET FOR EXCEPT INFORMAL CLASS FAMIL CLASS TAVE BY CMILLIAND THE TWO THE NEW FIG ROS O, REF S, APT O, REF O, APT INSTRUCTIONS
(2P) SERVICE SE There is no Production Gas data for this well There is no Production NGL data for this well. If some operators may have recorded NGL under Oil There is no Strangraphy data for this wall There A no Plugging data for this wall.

There and Sames sata for this well.

WV Sectoron & Starton Survey. Well: County = 51 Permit = 01847 Location information View Med.

APT COUNTY PERMIT PAR CONTROL DURING IS GUAD IS LAT DO LON DO LINE DYNN
EXCEPTION NAMES 1241 19409 Our Sales Campat 25 Start AC 601161 50000 1 4400000.5 Bartons Holes Location Information:

GET | EF FLAS | UTSE | UTSE | CALCO CAT OB |

LTCS:07:447 | As 5 | CASS | 131:57 | 4-20:272 | -10:5727 | 35.77420 | Current information and united strength of the comment well and comment well and comment with the comment well and comment well and comment well and comment with the comment with the comment with the comment with the comment will be comment with the comment will be comment with the comment with the comment will be comment with t Consider information:

WITH THE PROPERTY BLEV CARDS
FIRST CONTRACTOR BLEV CARDS
FIRST There is no Proputtion Clas data for this well Their is no Production MGL data for this well ." Some operators may have reported NGL under Ox There is no Production Water data for this well There is no Stratigraphy data for this wall There is no Plugging data for this well There is no Sample stata for this well

LOCABON INTOVINSION - VIEW NEW TAX INSTRUCT GUAD IN GUAD IN LAT OF LONGO DINNE UTAM CONTROL FRANCE TAX INSTRUCT GUAD IN GUAD IN LAT OF LONGO DINNE UTAM CONTROL FOR THE CONTROL DINNESS AND CONTROL DINNESS AN Borom Hore Location Information.
API EFFICAS UTILE UTILE LONDO LATED
AND COLUMN 1 24 THE LOND OF SIZE AND LOTTER SIZE AND LOTTE AND LOTTER SIZE AND LOTTER SIZ Owner internation
Service of Supple Status Business Owner Well, Now Colonia State Clark, Now Merical Own Coppanion and Owner of Supple States Owner of Supple St Competion information

APP CHAPTER OF THE DESCRIPTION OF THE DESCRIPTION CERESTRAL CLASS FIRE CASE THE RG CASE MIND THE THE NEXT TO GET QUEST QUEST OF THE CHAPTER OF THE THE CASE THE RG CASE MIND THE THE RECORD THE THE CASE THE CASE THE RG CASE MIND THE THE RECORD THE THE CASE THE RG CASE MIND THE THE RECORD THE THE RECORD THE R There is no Pay data for this well There is no Production Oil data for this see! "Fearle operators may have reported NGL under Oil There is no Production ruck, data for this well = some operators may have recorded NGs, Un There is no Production Water data for this well There is no Wireline (E-Log) data for this well There is no Surrow data for this well

Well: County = 51 Permit = 01562

Bottom Hole Location Information:

API EP FLAG UNION UNION LONGED LATERS

ATTE DIRECT 1 AS PROCESS 200274 442200 1 -0007452 32 THOS

Constribution

(BY SP_D) 19494 18401 184942 CONSTRIBUTION OF UNIT DATE CONTRIBUTION MINERAL CONTRIBUTION CONTRIBUTION FROM THE 23Y PER

EXPLICATION OF SECURITIES SOCIAL PROPERTY OF CONTRIBUTION OF SECURITIES SOCIAL PROPERTY OF SECURIT

Completion information:

CAST STATE OF THE S

There is no Fay pass for this wer

There is no Production Oil data for this well. If some operators may have reported NGL under Oil

There is no Production Water data for the well

There is no Witaling (E Lon) data for this well

There is no Sample data for this we

Well: County = 51 Permit = 01962

Location information. View Vot. Santa Country Section 1.00 Location by Section 1.00 Location Section 1.00 Location Location Location 1.00 Location Location 1.00 Location

Bodom Hose Cocanon Information: INF EP FOAD UTUE UTWN LOW OD LAT DO MODERNING TO A POSSESS ACCUSED ACCUSED

Canal information

DEF CANAL THE SHARE OF THE CONTROL OF THE CANAL WELL CAN CANAL CAN CANAL CAN CANAL CAN CANAL CAN CANAL CANA

Competen information:

APT Displit study balls: relia depress the depress the depress that which calls then can be not the services and quart over over the control of the services and quart over over the control of the services.

There is no Production Gas data for this well

There is no -recursion desicate for this well. "I forms obtained in a raive reported NGL under OI.

There is no Production NGL bass for this well." " some operators may have reported NGL under OI.

There is no Production NGL bass for this well." " some operators may have reported NGL under OI.

There is no Strukerashy data for this well

There is no Plugging data for this well

RECEIVED Office of Oil and Gas



WV Depenment of Environmental Protection PAGESOFE

```
W. Garleries & Scotomo Sunan
                                                                                                                                                                                                                                                                                                                                                                                                                                                                                                                                                                                                                                                                                                                                                                                                                       Well: County = 51 Permit = 01967
           LOCATION INTOMISSION VICE MED TO THE TOTAL OF THE LOW CO. UTHE UTHER TOTAL OF THE LOW CO. UTHER 
           Bottom Hole Location Information:

(AM EP FLAG UNIX UTAN LONGO LAT CO-
ATTRICTOR AN PRODUCT 227721 44445617 40 575102 22787811
           Construction of the Constr
       Concession internation:

One of the property of the property of the experity of the experity of the property o
           There is no Production Gas data for this well
               There is no Production NSU data for this well. ** same prevalors may have resorted NGs sincer Os
               There is no Stratigraphy data for this well
               There is no Plugging data for this well
       There is no Sample data for the Well
                                                                                                                                                                                                                                                                                                                                                                                                                                                                                                                                                                                                                                                                                                                                                                                                                       Well: County = 51 Permit = 01968
       Location information. View Mac.

[AVI] COUNTY PERSON TAX EXTRECT GUARD TO GUARD IN LAST DO LON BO UTING UTING

[ATTORISM Nature (ART Macros Control of Con
       Roman Have Location Information:
ONE OF FLAG OTHE UTAN LONGOD LATED ATTOMICS 5 AS Process $2007.5 $445855 $2,553.56 $6.555.50 $2.553.60 $1.5555.50
       Owner information:

DAY OF STATUS SHARES SHARES SHARES WELL MASS CO HOLD LEASE LEASE HAVE REMOVED ON CHARACT AT COMPLETE MASS OF PROPERTY FOR THE STATE PARTY FOR THE 
       There is no Production Gas data for this well
           There is no Production NGL data for this wall 1th some operators may have recorded NGL under Oil
       There is no Strationacity data for this well
           There is no Physing data for this we
       There is no Sample data for this well
                                                                                                                                                                                                                                                                                                                                                                                                                                                                                                                                                                                                                                                                                                                                                                                                           Well: County = 51 Permit = 01969
   LOCATION INTERMEDIAL THREE TRANSPORTER CHART IN COURS OF LOT NO UTBER UTBER.

COURTY PERSON TAX DETERMIT CHART IN COURS OF LOT NO UTBER UTBER.

CONTRACT LOCATION TO AN ONE CASE CONTRACT OF LOT NO UTBER.

CONTRACT CONTRA
       Bottom Hole Location Information.

DAN EP FLAS UTINE LITTURE LOW DO LATER TOOLS 1 AS PROPER ST. MODEL ST. 
   Outnoted individual to the control of the control o
   Competion information:

DEF OF PRINC OF SEAS SHOWN THE CEDESTER CHESTER SHOW CLASS THE NO CHEFFINE THE NOTIFIC AND TO KEE QUEST QUEST QUEST OF THE CHEFFINE THE NOTIFIC AND THE CHEFFINE THE CHEFFINE THE CHEFFINE THE CHEFF
       There is no Pay para for this wen
           There is no Production Cli data for this well. ™ some boardors may have recorded fu@s under Cal
       There is no Promittion Water data for this well
       There is no Wireline (F-Loc) pain for too well
   There is no Sample take for the wai
       Williams & Comments of
                                                                                                                                                                                                                                                                                                                                                                                                                                                                                                                                                                                                                                                                                                                                                                                                                       Well: County = 51 Permit = 02015
           Location information: Vision Man District BUAD IS GUAD IS UNITED FOR DIS UNITED THE UTIES UNITED THE UTIES OF FAMILY DISTRICT STATES OF FAMILY DISTRICT STATES OF THE UTIES OF FAMILY DISTRICT STATES OF THE UTIES OF THE FAMILY DISTRICT STATES OF THE UTIES OF THE FAMILY DISTRICT STATES OF THE UTIES OF THE 
       Bottom Hole Location Information

API SP FLAG UTAE UTAM LON DO LAT DO LATCOMING TO A PROMISE FLAGUE I MOTORIO ACTIONO ALENTAL
       Owner industration

CHAPTOR BURNER TRANS BURNER CONSER WELLINGS COUNTS LEAVE LEAVE HAD REMEMBED ON CHEMICAL COMPLETION PROP FOR FIRST THREET, THE
CHEMICAL CONTROL OF THE C
       Competent information:
ONE OF ENGLISH STATEM PRINCIPLES PRINCIPLES
           There is no Production Gas data for this west
               There is no Production Cli data for this well. " some operators may have reported NGL under C
           There is no Production NGL ceta for this well. In some operators may have reported NGL under Ci-
           The wis no Production Water data for this well
       There is no witerns (E-Log) cars for this well
       There is no Sample data for this was
                                                                                                                                                                                                                                                                                                                                                                                                                                                                                                                                                                                                                                                                                                                                                                                                                       Well: County = 51 Permit = 02016
       Location information: View Vice Parties Out 19 Guard 19 CAT 20 LONG DO UNION OTHER DESIGNATION OF THE OTHER CONTROL TO VIEW OTHER CO
   Bottom Hore Location Information:

DAY BY FACKS Office Union Louise LATED (STEELINGS) IN PLANE SERVICE AND THE RESERVE SERVICES S
   Cancer information:
INST. CAPP OF MAPPER STATUS MAPPER COMPARE WHILL HAVE COMMUNICATE LEAVE NAME WASHINGTON OPERATOR AT COMPLETON PROPERTY FROM THE TATLE OF THE PERSON OF
```

RECEIVED
Office of Oil and Gas

Concertion extension

AN __CHECOT SPECIAL SELECTION SELECTION DESCRIPTION OF SELECTION SELECTION OF SELECTION

There is no Pay state for this well

There is no Production Water gata for his set There is no Strategroup gata for this wee There is no Waterine (E-Log) gata for this wee There is no Pluggling data for this well There is no Sample data for this well.

There is no Production Cilidata for this well ** some operators may have reported NGL under Oil



WV Department of Environmental Protection PAGE 4 OF 5

Well: County = 81 Permit = 70845

Location information. View Mag.

Street Total Tota

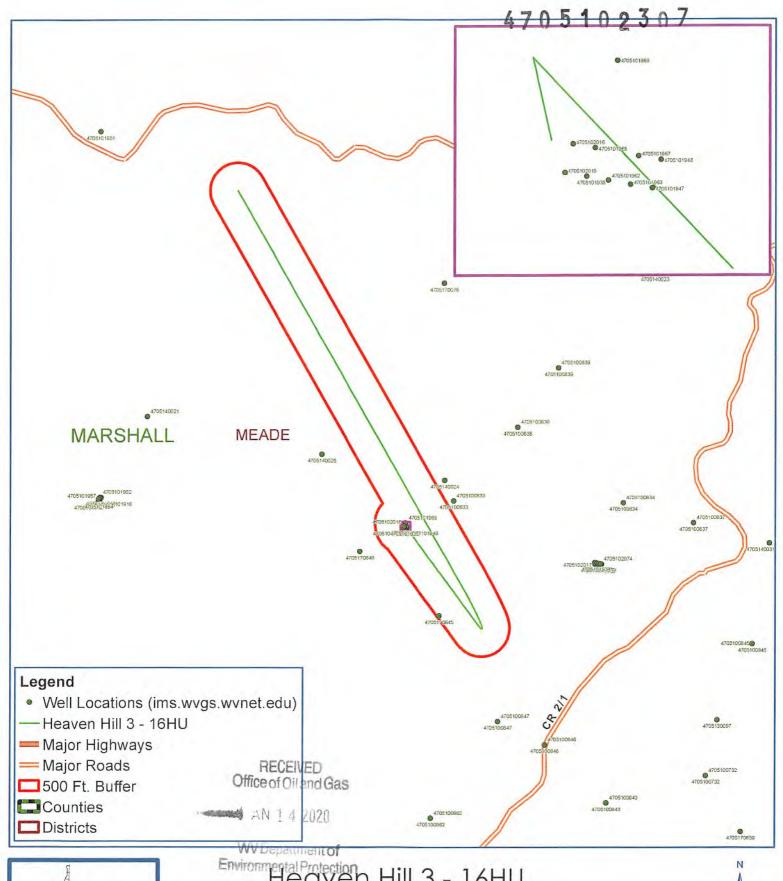
There is no Straligraphy data for this well.
There is no Wireline (E-Log) data for this well.
There is no Plugging data for this well.
There is no Sample data for this well.

4705102307

PAGE 5 OF 6

RECEIVED Office of Oil and Gas

N 1 4 2020





Heaven Hill 3 - 16HU

Meade District

Marshall County, WV

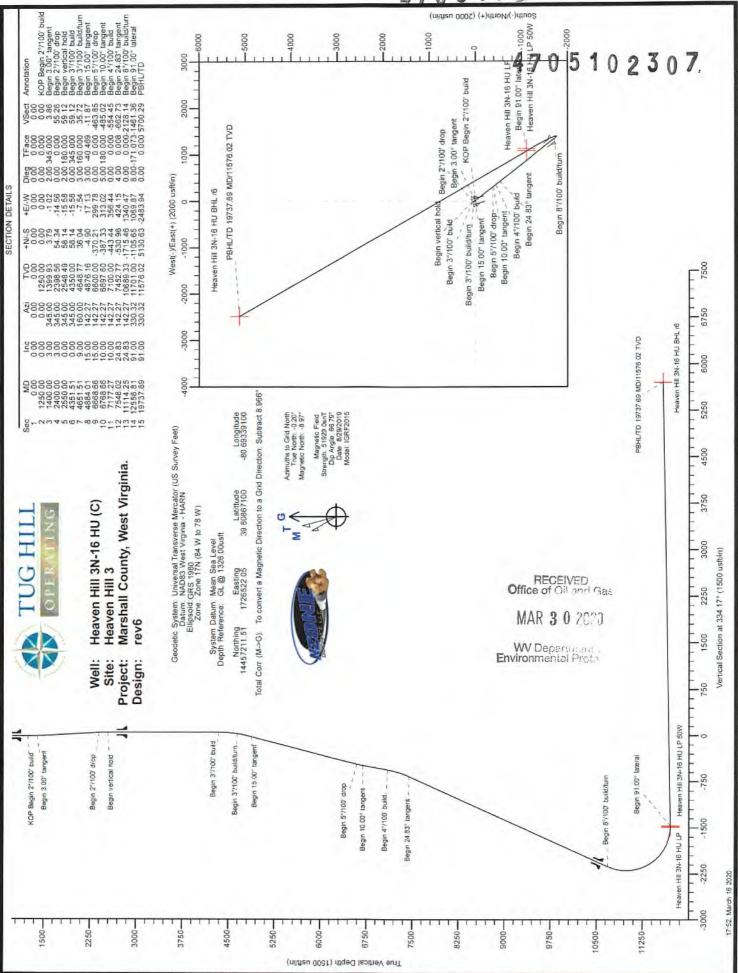
0 625 1,250 2,500 Feet

Notes: All locations are approximate and are for visualization purposes only.





2307 Heaven Hill 3N-15 HH LP 50W -3000 -2000 -1000 5 3 Heaven Hill 3N-16 HU LF Begin 91.00° lated 2 0 0 KOP Begin 2"/100" build Begin 3.00° tangent Begin 2"/100" drop Begin 8°/100' build/turn Begin 4"/100" build Begin 24 83° Begin vertical ho Begin 57/100' drop-Begin 10.00° tangent Begin 15.00" tangent Begin 3"/100" build Begin 3°/100' build/furn 7500 6750 Heaven Hill 3N-16 HU BHL r6 PBHL/TD 19737.69 MD/11576.02 TVD 6000 5250 4500 3000 Vertical Section at 334.17° (1500 usft/in) Office of Oil and Gas MAR 3 0 2020 1500 WV Department Environmental Prote 750 0 Begin 91.00° lateral -750





Planning Report - Geographic

4705102307

Database: Company: Project:

DB_Aug1919_v14 Tug Hill Operating LLC Marshall County, West Virginia.

Heaven Hill 3 Site:

Well:

Heaven Hill 3N-16 HU (C)

Original Hole Wellbore: rev6 Design:

Local Co-ordinate Reference:

TVD Reference: MD Reference: North Reference:

Survey Calculation Method:

Well Heaven Hill 3N-16 HU (C)

GL @ 1326.00usft GL @ 1326.00usft

Grid

Minimum Curvature

Project

Marshall County, West Virginia.

Map System: Geo Datum:

Map Zone:

Site

Well **Well Position** Universal Transverse Mercator (US Survey Feet)

NAD83 West Virginia - HARN Zone 17N (84 W to 78 W)

System Datum:

Mean Sea Level

Heaven Hill 3

Site Position: From:

Lat/Long

+N/-S

+E/-W

Northing: Easting: Slot Radius: 14,457,178,77 usft 1,726,571.98 usft

Latitude: Longitude: 13-3/16 " Grid Convergence:

39.80858060 -80.69321360

0.196

Position Uncertainty:

0.00 usft

Heaven Hill 3N-16 HU (C) 0.00 usft

0.00 usft

Northing: Easting:

14,457,211.51 usft 1.726.522.05 usft

Latitude: Longitude:

39.80867100 -80.69339100

Position Uncertainty

0.00 usft

Wellhead Elevation:

Ground Level:

1,326.00 usft

Wellbore

Original Hole

Magnetics **Model Name** Sample Date **IGRF2015** 8/29/2019

Declination (°) -8.770 Dip Angle (°) 66.787 Field Strength (nT)

51,928.96514748

Design

Audit Notes:

Version: Phase:

rev6

PLAN

Tie On Depth:

0.00

Vertical Section:

Depth From (TVD) (usft) 0.00

+N/-S (usft) 0.00

+E/-W (usft) 0.00

Direction (°) 334.17

Plan Survey Tool Program

0.00

Depth From

(usft)

Depth To (usft)

Survey (Wellbore)

19,737.69 rev6 (Original Hole)

Date 3/16/2020

Tool Name

Remarks

MWD MWD - Standard

Office of Oil and Gas

MAR 3 0 2020



TUG HILL

Database: DB Aug1919 v14 Tug Hill Operating LLC Company:

Marshall County, West Virginia. Project: Heaven Hill 3 Site:

Heaven Hill 3N-16 HU (C) Well:

Wellbore: Original Hole rov6

Local Co-ordinate Reference:

TVD Reference: MD Reference: North Reference:

Survey Calculation Method:

Well Heaven Hill 3N-16 HU (C)

GL @ 1326.00usft GL @ 1326.00usft

Grid

Minimum Curvature

Plan Sections										
Measured Depth (usft)	Inclination (°)	Azimuth	Vertical Depth (usft)	+N/-S (usft)	+E/-W (usft)	Dogleg Rate (°/100usft)	Build Rate (°/100usft)	Turn Rate (°/100usft)	TFO (°)	Target
0.00	0.00	0.00	0.00	0.00	0.00	0.00	0.00	0.00	0.000	
1,250.00	0.00	0.00	1,250.00	0.00	0.00	0.00	0.00	0.00	0.000	
1,400.00	3.00	345.00	1,399.93	3.79	-1.02	2.00	2.00	0.00	345.000	
2,400.00	3.00	345.00	2,398.56	54.34	-14.56	0.00	0.00	0.00	0.000	
2,550.00	0.00	345.00	2,548.49	58.14	-15.58	2.00	-2.00	0.00	180.000	
4,351.51	0.00	345.00	4,350.00	58.14	-15.58	0.00	0.00	0.00	345.000	
4,651.51	9.00	160.00	4,648.77	36.04	-7.54	3.00	3.00	0.00	160.000	
4,884.01	15.00	142.27	4,876.16	-4.90	17.13	3.00	2.58	-7.63	-40.469	
6,668.66	15.00	142.27	6,600.00	-370.21	299.78	0.00	0.00	0.00	0.000	
6,768.66	10.00	142.27	6,697.60	-387.33	313.02	5.00	-5.00	0.00	180.000	
7,177.27	10.00	142.27	7,100.00	443.44	356.44	0.00	0.00	0.00	0.000	
7,548.02	24.83	142.27	7,452.77	-530.96	424.15	4.00	4.00	0.00	0.008	
11,114.25	24.83	142.27	10,689.33	-1,715.46	1,340.47	0.00	0.00	0.00	0.000	
12,558.81	91.00	330.32	11,701.00	-1,105.65	1,069.87	8.00	4.58	-11.90	-171.073	Heaven Hill 3N-16 Hill
19,737.69	91.00	330.32	11,576.02	5,130.63	-2,483.94	0.00	0.00	0.00	0.000	Heaven Hill 3N-16 Hi

RECEIVED Office of Oil and Gas

MAR 3 0 2020



Database: Company: Project:

Site:

DB_Aug1919_v14 Tug Hill Operating LLC Marshall County, West Virginia.

Heaven Hill 3

Well: Heaven Hill 3N-16 HU (C)

Wellbore: Origina
Design: rev6

Original Hole

Local Co-ordinate Reference:

TVD Reference:
MD Reference:
North Reference:

Survey Calculation Method:

Well Heaven Hill 3N-16 HU (C)

GL @ 1326.00usft GL @ 1326.00usft

Grid Minimum Curvature RECEIVED Office of Oil and Gas

MAR 3 0 2020

Manager			Vertical			Мар	Мар		
Measured Depth	Inclination	Azimuth	Depth	+N/-S	+E/-W	Northing	Easting	1000	Towns of the
(usft)	(")	(°)	(usft)	(usft)	(usft)	(usft)	(usft)	Latitude	Longitude
0.00	0.00	0,00	0.00	0.00	0.00	14,457,211,51	1,726,522.05	39.80867100	-80.69339
100.00	0.00	0.00	100.00	0.00	0.00	14,457,211.51	1,726,522.05	39.80867100	-80.69339
120.00	0.00	0.00	120.00	0.00	0.00	14,457,211.51	1,726,522.05	39.80867100	-80.69339
200.00	0.00	0.00	200.00	0.00	0.00	14.457,211.51	1,726,522.05	39.80867100	-80.69339
300.00	0.00	0.00	300.00	0.00	0.00	14,457,211.51	1,726,522,05	39.80867100	-80.69339
400.00	0.00	0.00	400.00	0.00	0.00	14,457,211,51	1,726,522.05	39,80867100	-80.69339
500.00	0.00	0.00	500.00	0.00	0.00	14,457,211.51	1,726,522.05	39.80867100	-80,69339
600.00	0.00	0.00	600.00	0.00	0.00	14,457,211.51	1,726,522.05	39.80867100	-80.69339
700.00	0.00	0.00	700.00	0.00	0.00	14,457,211.51	1,726,522.05	39.80867100	-80.69339
800.00	0.00	0.00	800,00	0.00	0.00	14,457,211.51	1,726,522.05	39.80867100	-80.69339
900.00	0.00	0.00	900,00	0.00	0.00	14,457,211.51	1,726,522,05	39.80867100	-80.69339
1,000.00	0.00	0.00	1,000.00	0.00	0.00	14,457,211.51	1,726,522.05	39.80867100	-80.69339
1,100.00	0.00	0.00	1,100.00	0.00	0.00	14,457,211.51	1,726,522.05	39.80867100	-80,69339
1,130.00	0.00	0.00	1,130.00	0.00	0.00	14,457,211.51	1,726,522.05	39.80867100	-80.69339
1,200.00	0.00	0.00	1,200.00	0.00	0.00	14.457,211.51	1,726,522.05	39.80867100	-80.69339
1,250.00	0.00	0.00	1,250.00	0.00	0.00	14,457,211.51	1,726,522.05	39,80867100	-80.69339
KOP Beg	in 2°/100' bui	ld							
1,300.00	1.00	345.00	1,300.00	0.42	-0.11	14,457,211.93	1,726,521.94	39.80867216	-80.69339
1,400.00	3.00	345.00	1,399.93	3.79	-1.02	14,457,215.31	1,726,521.03	39.80868143	-80.69339
Begin 3.	00° tangent								
1,500.00	3.00	345.00	1,499.79	8.85	-2.37	14,457,220,36	1,726,519.68	39.80869532	-80.69339
1,600.00	3.00	345.00	1,599.66	13.90	-3.73	14,457,225.42	1,726,518.33	39.80870922	-80.69340
1,700.00	3.00	345.00	1,699.52	18.96	-5.08	14,457,230.47	1,726,516.97	39.80872311	-80,69340
1,800.00	3.00	345.00	1,799.38	24.01	-6.43	14,457,235.53	1,726,515.62	39.80873701	-80.69341
1,900.00	3.00	345.00	1,899.25	29.07	-7.79	14,457,240.58	1,726,514.26	39.80875090	-80.69341
2,000.00	3.00	345.00	1,999.11	34.12	-9.14	14,457,245.64	1,726,512.91	39.80876480	-80.69342
2,100.00	3.00	345.00	2,098.97	39.18	-10.50	14,457,250.69	1,726,511.55	39.80877870	-80.69342
2,200.00	3,00	345.00	2,198.84	44.23	-11.85	14,457,255.75	1.726,510.20	39.80879259	-80.69343
2,300.00	3.00	345.00	2,298.70	49.29	-13.21	14,457,260.80	1,726,508.84	39.80880649	-80.69343
2,400.00	3.00	345.00	2,398.56	54.34	-14.56	14,457,265.86	1,726,507.49	39.80882038	-80.69344
	/100' drop	5-10.00	2,000.00	.04.04	-14.00	14,457,205.00	1,120,001.43	55,00002055	-50.05544
2,500.00	1.00	345.00	2,498.50	57.72	-15.46	14,457,269.23	1,726,506.59	39,80882965	-80.69344
2,550.00	0.00	0.00	2,498.50	58.14	-15.46		1,726,506.59	39.80883081	-80.69344
100		0.00	2,546.49	50.14	-15.50	14,457,269.65	1,720,500.47	39.00003001	-00.09344
the second second second	rtical hold	245.00	0.500.10	50.41	15.55		3		22 2221
2,600.00	0.00	345.00	2,598.49	58.14	-15.58	14,457,269.65	1,726,506.47	39.80883081	-80.69344
2,700.00	0.00	345.00	2,698.49	58.14	-15.58	14,457,269.65	1,726,506.47	39.80883081	-80.69344
2,800.00	0.00	345.00	2,798.49	58.14	-15.58	14,457,269.65	1,726,506.47	39.80883081	-80.69344
2,851.51	0.00	345.00	2,850.00	58.14	-15.58	14,457,269.65	1,726,506.47	39.80883081	-80.69344
2,900.00	0.00	345.00	2,898.49	58.14	-15.58	14,457,269.65	1,726,506.47	39,80883081	-80,69344
3,000.00	0.00	345.00	2,998.49	58.14	-15.58	14,457,269.65	1,726,506.47	39,80883081	-80,69344
3,100.00	0.00	345,00	3,098.49	58.14	-15.58	14,457,269.65	1,726,506.47	39.80883081	-80.69344
3,200.00	0.00	345.00	3,198.49	58.14	-15,58	14,457,269.65	1.726,506.47	39.80883081	-80.69344
3,300.00	0.00	345.00	3,298.49	58.14	-15.58	14,457,269,65	1,726,506.47	39,80883081	-80,69344
3,400.00	0.00	345.00	3,398.49	58.14	-15.58	14,457,269.65	1,726,506.47	39.80883081	-80,69344
3,500.00	0.00	345.00	3,498,49	58.14	-15.58	14,457,269.65	1,726,506.47	39.80883081	-80,69344
3,600.00	0.00	345.00	3,598.49	58.14	-15.58	14,457,269.65	1,726,506.47	39.80883081	-80.69344
3,700.00	0.00	345.00	3,698.49	58.14	-15.58	14,457,269,65	1,726,506,47	39.80883081	-80.69344
3,800.00	0.00	345.00	3,798.49	58.14	-15.58	14,457,269.65	1,726,506.47	39.80883081	-80.69344
3,900.00	0.00	345.00	3,898,49	58.14	-15.58	14,457,269.65	1,726,506,47	39.80883081	-80.69344
4,000.00	0.00	345.00	3,998.49	58.14	-15.58	14,457,269.65	1,726,506.47	39.80883081	-80.69344
4,100.00	0.00	345.00	4,098.49	58.14	-15.58	14,457,269.65	1,726,506.47	39.80883081	-80.69344
4,200.00	0.00	345.00	4,198.49	58.14	-15.58	14,457,269.65	1,726,506.47	39.80883081	80.69344



Planning Report - Geographic

Database: Company: Project:

DB_Aug1919_v14 Tug Hill Operating LLC Marshall County, West Virginia.

Site: Heaven Hill 3

Heaven Hill 3N-16 HU (C) Well:

Original Hole Wellbore:

Local Co-ordinate Reference:

TVD Reference: MD Reference: North Reference:

Survey Calculation Method:

Well Heaven Hill 3N-16 HU (C)

GL @ 1326.00usft GL @ 1326.00usft

Grid

Minimum Curvature

Office of Oil and Gas

MAR 3 0 2020

of ction

sign;	rev6	nai mole						E	WV Departm nvironmental P
anned Survey									- Timental P
Measured Depth	Inclination	Azimuth	Vertical Depth	+N/-S	+E/-W	Map Northing	Map Easting	1-04-1	
(usft)	(°)	(°)	(usft)	(usft)	(usft)	(usft)	(usft)	Latitude	Longitude
4,351.51	0.00	345.00	4,350.00	58.14	-15.58	14,457,269.65	1,726,506.47	39.80883081	-80.69344
	1/100' build							05.30000000	120,000,00
4,400.00		160.00	4,398.49	57.56	-15.37	14,457,269.07	1,726,506.68	39.80882922	-80,69344
4,500.00		160.00	4,498.34	52.72	-13.60	14,457,264.23	1,726,508.45	39.80881590	-80,69343
4,600.00		160.00	4,597.79	42.97	-10.06	14,457,254.48	1,726,511.99	39.80878910	-80.69342
4,651.51	9.00	160.00	4,648.77	36.04	-7,54	14,457,247.55	1,726,514.52	39.80877005	-80.6934
	/100' build/tui								1 R00 4 5 4 4
4,700.00		154.64	4,696.58	28.62	-4.41	14,457,240.13	1,726,517.64	39.80874963	-80,69340
4,800.00		146.76	4,794.60	11.44	5.40	14,457,222,95	1,726,527.45	39.80870237	-80,6933
4,884.01	15.00	142,27	4,876.16	-4.89	17,13	14,457,206.62	1,726,539.18	39.80865740	-80.69333
Begin 1	5.00° tangent								
4,900.00		142.27	4,891.60	-8.17	19.66	14,457,203.35	1,726,541.71	39.80864839	-80.6933
5,000.00		142.27	4,988.20	-28.64	35.50	14,457,182.88	1,726,557.55	39.80859202	-80,6932
5,100.00		142.27	5,084.79	-49.11	51.34	14,457,162.41	1,726,573.39	39.80853566	-80.6932
5,200.00	15.00	142,27	5,181.38	-69.58	67.17	14,457,141.93	1,726,589.22	39.80847929	-80.6931
5,300.00	15.00	142.27	5,277.97	-90.05	83.01	14,457,121.46	1,726,605.06	39.80842293	-80.69309
5,400.00	15.00	142,27	5,374.57	-110.52	98.85	14,457,100,99	1,726,620.90	39,80836656	-80,6930
5,500.00	15.00	142.27	5,471.16	-130.99	114.69	14,457,080.52	1,726,636,74	39.80831020	-80,69298
5,600.00	15.00	142.27	5,567.75	-151.46	130.53	14,457,060.05	1,726,652.58	39.80825383	-80.69292
5,700.00	15.00	142.27	5,664.34	-171.93	146.36	14,457,039.58	1,726,668,42	39.80819747	-80.6928
5,800.00	15.00	142.27	5,760.94	-192.40	162.20	14,457,019.11	1,726,684.25	39.80814110	-80.6928
5,900.00	15.00	142.27	5,857.53	-212.87	178.04	14,456,998.64	1,726,700.09	39.80808474	-80.6927
6,000.00	15.00	142.27	5,954.12	-233.34	193.88	14,456,978.17	1,726,715.93	39.80802837	-80,6927
6,100.00	15.00	142.27	6,050.72	-253.81	209.72	14,456,957.70	1,726,731.77	39.80797201	-80.6926
6,200.00	15.00	142.27	6,147.31	-274.28	225.56	14,456,937.23	1,726,747.61	39.80791564	-80,6925
6,300,00	15.00	142.27	6,243.90	-294.75	241.39	14,456,916.76	1.726,763.44	39.80785928	-80.6925
6,400.00	15.00	142.27	6,340.49	-315.22	257.23	14,456,896.29	1,726,779,28	39,80780291	-80,6924
6,500.00	15,00	142.27	6,437.09	-335.69	273.07	14,456,875.82	1,726,795.12	39.80774654	-80.69242
6,600.00	15.00	142.27	6,533.68	-356.16	288,91	14,456,855.35	1,726,810.96	39,80769018	-80.6923
6,668.66	15.00	142.27	6,600.00	-370.21	299.78	14,456,841.30	1,726,821.83	39.80765148	-80.6923
Begin 5	/100' drop								
6,700.00		142.27	6,630.38	-376.30	304.49	14,456,835.21	1,726,826.54	39.80763472	-80,6923
6,768.66	10.00	142.27	6,697.60	-387.33	313.02	14,456,824.19	1.726,835.07	39.80760436	-80.6922
Begin 10	0.00° tangent								
6,800.00		142.27	6,728.46	-391.63	316.35	14,456,819,88	1,726,838.40	39.80759251	-80.69226
6,900.00		142.27	6,826.94	-405.36	326.98	14,456,806.15	1,726,849.03	39.80755469	-80.69223
7,000.00		142.27	6,925.42	-419.10	337.61	14,456,792.41	1,726,859.66	39.80751687	-80.69219
7.100.00		142.27	7,023.90	-432.83	348.23	14,456,778.68	1,726,870.28	39.80747905	-80,6921
7,177.27	10.00	142.27	7,100.00	-443.44	356.44	14,456,768.07	1,726,878.49	39.80744983	-80.69212
Begin 4°	/100' build								
7,200.00		142.27	7,122.35	-446.71	358.97	14,456,764.81	1,726,881.02	39.80744085	-80.69211
7,300.00	14.91	142.27	7,219.80	-464.37	372.64	14,456,747.14	1,726,894.69	39.80739221	-80.69206
7,400.00	18.91	142.27	7,315.46	-487.37	390.43	14,456,724.14	1,726,912.48	39.80732887	-80.69200
7,500.00	22.91	142.27	7,408.86	-515.60	412.26	14,456,695.92	1,726,934.31	39,80725116	-80.69192
7,548.02		142.27	7,452.77	-530.96	424.15	14,456,680.55	1.726,946.20	39.80720884	-80.69188
	1.83° tangent								
7,600.00		142.27	7,499,94	-548.23	437.51	14,456,663.28	1,726,959.56	39.80716130	-80.69183
7,700.00		142.27	7,590.70	-581.44	463.20	14,456,630.07	1.726,985.25	39.80706985	-80.69174
7,800.00		142.27	7,681.45	-614.66	488.90	14,456,596.86	1.727,010.95	39.80697839	-80,69165
7,900.00		142.27	7,772.21	-647.87	514.59	14,456,563.64	1,727,036.64	39.80688693	-80.69156
8,000.00		142.27	7,862.97	-681.09	540.28	14,456,530.43	1,727,062.34	39.80679547	-80.69147
8,100.00		142.27	7,953.72	-714.30	565.98	14,456,497.21	1,727,088.03	39.80670402	-80.69138
8,200.00		142.27	8,044.48	-747.51	591.67	14,456,464.00	1,727,113.72	39.80661256	-80.69129

24.83

142.27

8,135.23

-780.73

617.37

14,456,430.78

1,727,139.42

-80.69120226

39.80652110

Database: D Company: T Project: N

Site:

DB_Aug1919_v14
Tug Hill Operating LLC
Marshall County, West Virginia.

Heaven Hill 3

Well: Heaven Hill 3N-16 HU (C)

Wellbore: Original Hole
Design: rev6

Local Co-ordinate Reference:

TVD Reference: MD Reference: North Reference:

Survey Calculation Method:

Well Heaven Hill 3N-16 HU (C)

GL @ 1326,00usft GL @ 1326,00usft

Grid Minimum Curvature Office of Oil and Gas

MAR 3 0 2020

Measured			Vertical			Map	Map		
Depth (usft)	Inclination (")	Azimuth	Depth (usft)	+N/-S (usft)	+E/-W (usft)	Northing (usft)	Easting (usft)	Latitude	Longitude
8,400.00	24.83	142.27	8,225.99	-813.94	643.06	14,456,397.57	1,727,165.11	39,80642964	-80.69111
8,500.00	24.83	142.27	8,316.75	-847.16	668.76	14,456,364.36	1,727,190.81	39.80633818	-80.69102
8,600.00	24.83	142.27	8,407.50	-880.37	694.45	14,456,331.14	1,727,216.50	39.80624673	-80.69092
8,700.00	24.83	142.27	8,498.26	-913.59	720.15	14,456,297.93	1,727,242.20	39.80615527	-80.69083
8,800.00	24.83	142.27	8,589.01	-946.80	745.84	14,456,264.71	1,727,267.89	39.80606381	-80.69074
8,900.00	24.83	142.27	8,679.77	-980.01	771.53	14,456,231,50	1,727,293.59	39,80597235	-80.69065
9,000.00	24.83	142.27	8,770.52	-1.013.23	797.23	14,456,198.28	1,727,319.28	39.80588089	-80.69056
9,100.00	24.83	142.27	8,861.28	-1,046.44	822.92	14,456,165.07	1,727,344.97	39.80578943	-80.69047
9,200,00	24.83	142.27	8,952.04	-1,079.66	848.62	14,456,131.86	1,727,370.67	39.80569798	-80.69038
9,300.00	24.83	142.27	9,042.79	-1.112.87	874.31	14,456,098.64	1.727,396.36	39.80560652	-80.69029
9,400.00	24.83	142.27	9,133.55	-1,146.09	900.01	14,456,065.43	1,727,422.06	39,80551506	-80.69020
9,500.00	24.83	142.27	9,224.30	-1,179.30	925.70	14,456,032.21	1,727,447.75	39.80542360	-80.69010
9,600.00	24.83	142.27	9,315.06	-1,212.51	951.40	14,455,999.00	1.727,473.45	39.80533214	-80,69001
9,700.00	24.83	142.27	9,405.81	-1,245.73	977.09	14,455,965.78	1,727,499.14	39.80524068	-80.68992
			145 445		1.002.78		1,727,524.83	39.80514922	-80.68983
9,800.00	24.83	142.27	9,496.57	-1,278.94	Market State of the State of th	14,455,932.57			-80.68974
9,900.00	24.83	142.27	9,587.33	-1,312.16	1,028.48	14,455,899.36	1,727,550.53	39,80505776	
10,000.00	24.83	142.27	9,678.08	-1,345.37	1,054.17	14,455,866.14	1.727,576.22	39.80496630	-80.68965
10,100.00	24.83	142.27	9,768.84	-1,378.59	1,079.87	14,455,832.93	1.727,601.92	39.80487485	-80.68956
10,200.00	24.83	142.27	9,859.59	-1,411.80	1,105,56	14,455,799.71	1,727,627.61	39.80478339	-80.68947
10,300.00	24.83	142.27	9,950.35	-1,445.01	1,131.26	14,455,766.50	1,727,653.31	39.80469193	-80.68938
10,400.00	24,83	142.27	10,041.11	-1,478,23	1,156.95	14,455,733.28	1.727,679.00	39.80460047	-80.68928
10,500.00	24.83	142.27	10,131.86	-1,511.44	1,182.64	14,455,700.07	1,727,704.70	39,80450901	-80,68919
10,600.00	24.83	142.27	10,222.62	-1,544.66	1,208.34	14,455,666.86	1,727,730.39	39,80441755	-80.68910
10,700.00	24.83	142,27	10,313.37	-1,577,87	1,234.03	14,455,633.64	1,727,756.08	39.80432609	-80,6890
10,800,00	24,83	142.27	10,404.13	-1,611.09	1,259.73	14,455,600.43	1,727,781.78	39,80423463	-80.68892
10,900.00	24.83	142.27	10,494.88	-1,644.30	1,285.42	14,455,567.21	1,727,807.47	39.80414317	-80,68883
10,991.58	24.83	142.27	10,578.00	-1,674.72	1,308.95	14,455,536.79	1,727,831.00	39.80405941	-80.68875
11,000.00	24.83	142.27	10,585.64	-1,677.51	1,311.12	14,455,534.00	1,727,833.17	39,80405171	-80.68874
11,100.00	24.83	142.27	10,676.40	-1,710.73	1,336.81	14,455,500.78	1.727,858.86	39.80396025	-80.68865
11,114,25	24.83	142.27	10,689.33	-1,715.46	1,340.47	14,455,496.05	1,727,862.52	39,80394722	-80.68863
Begin 8°	/100' build/tur	n							
11,200.00	18.08	138.85	10,769.09	-1,739.75	1,360.27	14,455,471.76	1,727,882.32	39.80388032	-80.68856
11,300.00	10.39	129.53	10,865.96	-1,757.21	1,377.47	14,455,454.31	1,727,899.52	39.80383222	80,68850
11,400.00	4.11	84.94	10,965.17	-1,762.64	1,388.01	14.455,448.87	1,727,910.06	39.80381720	-80.68847
11,500.00	7.32	0.96	11,064.80	-1,755.95	1,391,69	14,455,455.57	1,727,913.74	39.80383554	-80.68845
11,600.00	14.77	344.73	11,162.90	-1,737.26	1,388.43	14,455,474.26	1,727,910,48	39.80388690	-80.68846
11,700.00	22.59	339.42	11,257.57	-1,706.93	1,378.31	14,455,504.58	1,727,900.36	39.80397028	-80.68850
11,800.00	30.50	336.75	11,346.96	-1,665.56	1,361.51	14,455,545,95	1,727,883.56	39.80408404	-80.68856
11,900.00	38.45	335.11	11,429.33	-1,613.96	1,338.37	14,455,597.55	1.727,860.42	39.80422598	-80.68864
12,000.00	46.41	333.95	11,503.08	-1,553.12	1,309.33	14,455,658.39	1,727,831.38	39.80439334	-80.68874
12,100.00	54.38	333.07	11,566.78	-1,484.23	1,274.96	14,455,727.28	1.727,797.01	39.80458284	-80.68886
12,200.00	62.36	332.35	11,619.18	-1,408.64	1,235.93	14,455,802.87	1,727,757.98	39.80479082	-80.68900
12,300.00	70.34	331.72	11,659.26	-1,327.81	1,193.00	14,455,883.71	1,727,715.05	39.80501322	-80.68915
12,400.00	78.32	331.16	11,686.25	-1,243.31	1,147.00	14,455,968.20	1,727,669.05	39.80524571	-80,6893
12,500.00	86.30	330.63	11,699.62	-1,156.79	1,098.84	A CONTRACT OF THE PARTY OF THE		39.80548376	-80.68949
12,558.81	91.00	330.32	11,701.00			14,456,054,72	1,727,620.89		
1		330.32	11,701.00	-1,105.65	1,069.87	14,456,105.86	1,727,591.92	39.80562449	-80.68959
	.00° lateral	200.00	44 900 00			00.122.200.00		24 11451110	g22/4.24 vo
12,600.00	91.00	330.32	11,700.28	-1,069,87	1,049.48	14,456,141.65	1,727,571.53	39.80572295	-80,68966
12,700.00	91.00	330.32	11,698.54	-983.00	999.98	14,456,228.51	1,727,522,03	39,80596199	-80.68984
12,800.00	91.00	330.32	11,696.80	-896.13	950.47	14,456,315.38	1,727,472.53	39.80620102	-80.69001
12,900.00	91.00	330.32	11,695.06	-809.26	900.97	14,456,402.25	1,727,423.02	39.80644006	-80.69019
13,000.00	91.00	330.32	11,693.32	-722.39	851.47	14,456,489.12	1,727,373.52	39.80667910	-80.69036
13,100.00	91.00	330.32	11,691.58	-635.52	801.96	14,456,575.99	1,727,324.01	39,80691813	-80,69054
13,200.00	91.00	330,32	11,689.84	-548.65	752.46	14,456,662.86	1,727,274.51	39.80715717	-80.6907



Planning Report - Geographic

Database; Company: Project:

Site:

DB_Aug1919_v14
Tug Hill Operating LLC
Marshall County, West Virginia.

Heaven Hill 3

Well: Heaven Hill 3N-16 HU (C)
Wellbore: Original Hole

Wellbore: Origin Design: rev6 Local Co-ordinate Reference:

TVD Reference: MD Reference: North Reference:

Survey Calculation Method:

Well Heaven Hill 3N-16 HU (C)

GL @ 1326.00usft GL @ 1326.00usft

Grid

Minimum Curvature

RECEIVED Office of Oil and Gas

MAR 3 0 2020

nned Survey								Env		
Measured Depth (usft)	Inclination (*)	Azimuth	Vertical Depth (usft)	+N/-S (usft)	+E/-W (usft)	Map Northing (usft)	Map Easting (usft)	Latitude	Longitude	
13,300.00	91.00	330.32	11,688.10	-461.78	702.96	14,456,749.73	1,727,225.01	39.80739620	-80.690893	
13,400.00	91.00	330.32	11,686.36	-374.91	653.45	14,456,836.60	1,727,175.50	39.80763524	-80,691068	
13,500.00	91.00	330.32	11,684.61	-288.04	603.95	14,456,923.47	1,727,126.00	39.80787427	-80.691243	
13,600.00	91.00	330.32	11,682.87	-201.17	554.44	14,457,010.34	1,727,076.50	39.80811331	-80.69141	
13,700.00	91.00	330.32	11,681.13	-114.30	504.94	14,457,097.21	1,727,026.99	39.80835234	-80.69159	
13,800.00	91.00	330.32	11,679.39	-27.43	455.44	14,457,184.08	1,726,977.49	39,80859138	-80.69176	
13,900.00	91.00	330.32	11,677.65	59.44	405.93	14,457,270.95	1,726,927.98	39.80883041	-80.69194	
14,000.00	91.00	330.32	11,675.91	146.31	356.43	14,457,357.82	1.726,878.48	39.80906944	-80,69212	
14,100.00	91.00	330.32	11,674.17	233.18	306.93	14,457,444.69	1,726,828.98	39.80930848	-80,69229	
14,200.00	91.00	330.32	11,672.43	320.05	257.42	14,457,531.56	1,726,779.47	39,80954751	-80,69247	
14,300.00	91.00	330.32	11,670.69	406.92	207.92	14,457,618.43	1,726,729,97	39.80978654	-80,69264	
14,400.00	91.00	330.32	11,668.95	493.79	158.42	14,457,705.30	1,726,680.47	39.81002557	-80,69282	
14,500.00	91.00	330.32	11,667.21	580.66	108.91	14,457,792.17	1,726,630,96	39.81026461	-80,69299	
14,600,00	91.00	330.32	11,665.46	667.53	59.41	14,457,879.04	1,726,581.46	39.81050364	-80,69317	
14,700.00	91.00	330.32	11,663.72	754.40	9.90	14,457,965.91	1,726,531.96	39.81074267	-80.69334	
14,800.00	91.00	330.32	11,661.98	841.27	-39.60	14,458,052.78	1,726,482.45	39.81098170	-80,69352	
14,900.00	91.00	330.32	11,660.24	928.14	-89.10	14,458,139.65	1,726,432.95	39.81122073	-80.69369	
15,000.00	91.00	330.32	11,658.50	1,015.01	-138.61	14,458,226.52	1,726,383,44	39.81145976	-80.69387	
15,100.00	91.00	330.32	11,656.76	1,101.88	-188.11	14,458,313.39	1,726,333.94	39.81169879	80.69404	
15,200.00	91.00	330.32	11,655.02	1,188.75	-237.61	14,458,400.26	1,726,284.44	39.81193782	-80.69422	
15,300.00	91,00	330.32	11,653.28	1,275.62	-287,12	14,458,487.13	1,726,234.93	39.81217685	-80.69439	
15,400.00	91.00	330.32	11,651.54	1,362.49	-336.62	14,458,574.00	1,726,185.43	39.81241588	-80.69457	
15,500.00	91.00	330.32	11,649.80	1,449.36	-386.12	14,458,660.87	1,726,135.93	39.81265491	-80,69474	
15,600.00	91.00	330,32	11,648.06	1,536,23	-435,63	14,458,747.74	1,726,086.42	39.81289394	-80.69492	
15,700.00	91.00	330.32	11,646.32	1,623.10	-485,13	14,458,834.61	1,726,036.92	39.81313297	-80.69509	
15,800.00	91.00	330.32	11,644.57	1,709.97	-534.64	14,458,921,48	1,725,987.42	39.81337200	-80.69527	
15,900.00	91.00	330.32	11,642.83	1,796.84	-584.14	14,459,008.35	1,725,937.91	39.81361103	-80.69544	
16,000.00	91.00	330.32	11,641.09	1,883.70	-633.64	14,459,095.22	1,725,888.41	39,81385006	-80.69562	
16,100.00	91.00	330.32	11,639.35	1,970.57	-683.15	14,459,182.09	1,725,838.90	39.81408908	-80.69579	
16,200.00	91.00	330.32	11,637.61	2,057.44	-732,65	14,459,268.96	1,725,789.40	39.81432811	-80.69597	
16,300.00	91.00	330.32	11,635.87	2,144.31	-782.15	14,459,355.83	1,725,739.90	39.81456714	-80.69615	
16,400.00	91.00	330.32	11,634.13	2,231.18	-831,66	14,459,442.70	1,725,690.39	39,81480617	-80.69632	
16,500.00	91.00	330.32	11,632.39	2,318.05	-881.16	14,459,529.57	1,725,640.89	39.81504519	-80.69650	
16,600.00	91.00	330.32	11,630.65	2,404.92	-930.66	14,459,616.44	1,725,591.39	39.81528422	-80.69667	
16,700.00	91.00	330,32	11,628.91	2,491.79	-980.17	14,459,703.31	1,725,541.88	39,81552324	-80.69685	
16,800.00	91.00	330.32	11,627_17	2,578.66	-1,029.67	14,459,790.18	1,725,492.38	39,81576227	-80,69702	
16,900.00	91.00	330.32	11,625.42	2,665.53	-1,079.18	14,459,877.05	1,725,442.88	39.81600130	-80.69720	
17,000.00	91.00	330.32	11,623.68	2,752.40	-1,128.68	14,459,963.92	1,725,393.37	39.81624032	-80,69737	
17,100.00	91.00	330.32	11,621.94	2,839.27	-1,178.18	14,460,050.79	1,725,343.87	39.81647935	-80,69755	
17,200.00	91.00	330.32	11,620.20	2,926.14	-1,227.69	14,460,137.65	1,725,294.36	39.81671837	-80,69772	
17,300.00	91.00	330.32	11,618.46	3,013.01	-1,277.19	14,460,224.52	1,725,244.86	39.81695740	-80.69790	
17,400.00	91.00	330.32	11,616.72	3,099.88	-1,326.69	14,460,311.39	1,725,195.36	39.81719642	-80,69807	
17,500.00	91,00	330,32	11,614.98	3,186.75	-1,376.20	14,460,398.26	1,725,145.85	39.81743544	-80,69825	
17,600.00	91.00	330.32	11,613.24	3,273.62	-1,425.70	14,460,485.13	1,725,096.35	39.81767447	-80,69842	
17,700.00	91.00	330.32	11,611.50	3,360.49	-1,475.20	14,460,572,00	1,725,046.85	39.81791349	-80.69860	
17,800.00	91.00	330.32	11,609.76	3,447.36	-1,524.71	14,460,658.87	1,724,997.34	39,81815251	-80,69877	
17,900.00	91.00	330,32	11,608.02	3,534.23	-1,574.21	14,460,745.74	1,724,947.84	39.81839154	-80,69895	
18,000.00	91.00	330.32	11,606.27	3,621.10	-1,623.72	14,460,832,61	1,724,898,34	39.81863056	-80.69912	
18,100.00	91.00	330.32	11,604.53	3,707.97	-1,673.22	14,460,919,48	1,724,848,83	39.81886958	-80.69930	
18,200.00	91.00	330,32	11,602.79	3,794.84	-1,722.72	14,461,006.35	1,724,799.33	39.81910860	-80.69947	
18,300.00	91.00	330.32	11,601.05	3,881.71	-1,772.23	14.461,093.22	1,724,749.82	39.81934763	-80,69965	
18,400.00	91.00	330.32	11,599.31	3,968.58	-1,821.73	14,461,180.09	1,724,700.32	39.81958665	-80.69983	
18,500.00	91.00	330.32	11,597.57	4,055.45	-1,871.23	14,461,266.96	1,724,650.82	39.81982567	80.70000	
18,600.00	91.00	330.32	11,595.83	4,142.32	-1,920.74	14,461,353.83	1.724,601.31	39.82006469	-80.70018	
18,700.00	91.00	330.32	11,594.09	4,229,19	-1,970.24	14,461,440,70	1,724,551.81	39.82030371	-80.70035	



Planning Report - Geographic

Database: Company: Project: DB_Aug1919_v14 Tug Hill Operating LLC

Project: Marshall County, West Virginia.
Site: Heaven Hill 3

Well: Heaven Hill 3N-16 HU (C)

Wellbore: Original Hole
Design: rev6

Local Co-ordinate Reference:

TVD Reference: MD Reference: North Reference:

Survey Calculation Method:

Well Heaven Hill 3N-16 HU (C)

GL @ 1326.00usft GL @ 1326.00usft

Grid

Minimum Curvature

Office of Oil and Gas

MAR 3 0 2020

p.	VV Department of
Envi	ronmental Protection
	Protection

Measured Depth (usft)	Inclination (°)	Azimuth	Vertical Depth (usft)	+N/-S (usft)	+E/-W (usft)	Map Northing (usft)	Map Easting (usft)	Latitude	Longitude
18,800.00	91.00	330,32	11,592.35	4,316.06	-2,019.75	14,461,527.57	1,724,502.31	39.82054273	-80.70053150
18,900.00	91.00	330.32	11,590.61	4,402.93	-2,069.25	14,461,614.44	1,724,452.80	39.82078175	-80.7007067
19,000.00	91.00	330.32	11,588.87	4,489.80	-2,118.75	14,461,701.31	1,724,403.30	39.82102077	-80.7008820
19,100.00	91.00	330.32	11,587.12	4,576.67	-2,168.26	14,461,788.18	1,724,353.79	39.82125979	-80.7010573
19,200.00	91.00	330.32	11,585.38	4,663.54	-2,217.76	14,461,875.05	1,724,304.29	39.82149881	-80.7012325
19,300.00	91.00	330.32	11,583.64	4,750.41	-2,267.26	14,461,961.92	1,724,254.79	39.82173783	-80.7014078
19,400.00	91.00	330.32	11,581.90	4,837.28	-2,316.77	14,462,048.79	1,724,205.28	39.82197685	-80.7015831
19,500.00	91.00	330.32	11,580.16	4,924.15	-2,366.27	14,462,135.66	1,724,155.78	39.82221587	-80.7017584
19,600.00	91.00	330.32	11,578.42	5,011.02	-2,415.77	14,462,222.53	1,724,106.28	39.82245489	-80,7019336
19,700.00	91.00	330.32	11,576.68	5,097.89	-2,465.28	14,462,309.40	1,724,056.77	39.82269390	-80.7021089
19,737.69	91.00	330.32	11,576.02	5,130.63	-2,483.94	14,462,342.14	1,724,038.11	39.82278399	-80.7021750

Design Targets									
Target Name - hit/miss target - Shape	Dip Angle	Dip Dir.	TVD (usft)	+N/-S (usft)	+E/-W (usft)	Northing (usft)	Easting (usft)	Latitude	Longitude
Heaven Hill 3N-16 HU B - plan misses target of - Point	0.00 center by 0.02		11,576,00 37.69usft MD	5,130.63 (11576.02 TV	-2,483.93 D, 5130.63 N	14,462,342.14 , -2483.94 E)	1,724,038.12	39.82278400	-80.70217500
Heaven Hill 3N-16 HU L - plan misses target o - Point	0.00 center by 43.4		11,701.00 534.17usft Mi	-1,105.65 D (11701.01 T	1,119.88 VD, -1127.07	14,456,105.86 N, 1082.05 E)	1,727,641.93	39.80562400	-80.68941700
Heaven Hill 3N-16 HU L - plan hits target cen - Point	0.00 ter	0.00	11,701.00	-1,105.65	1,069.87	14,456,105.86	1,727,591.93	39.80562448	-80.68959504

Measured Depth (usft)	Vertical Depth (usft)	Name	Casing Diameter (")	Hole Diameter (")
120.00	120.00		24	27
1,130.00	1,130.00		13-3/8	17-1/2
2,851,51	2,850.00		9-5/8	12-1/4
10,991.58	10,578,00		7-5/8	8-1/2



Planning Report - Geographic

Database: DB_Aug1919_v14
Company: Tug Hill Operating LLC
Project: Marshall County, West Virginia.

Site: Heaven Hill 3

Well: Heaven Hill 3N-16 HU (C)

Wellbore: Original Hole
Design: rev6

Local Co-ordinate Reference:

TVD Reference: MD Reference: North Reference:

Survey Calculation Method:

Well Heaven Hill 3N-16 HU (C)

GL @ 1326.00usft GL @ 1326.00usft

Grid

Minimum Curvature

Plan Annota	ations					
	Measured	Vertical	Local Coor	dinates		RECEIVED
	Depth (usft)	Depth (usft)	+N/-S (usft)	+E/-W (usft)	Comment	Office of Oil and Gas
	1,250,00	1,250.00	0.00	0.00	KOP Begin 2°/100' build	MAR 3 0 2020
	1,400.00	1,399.93	3.79	-1.02	Begin 3.00° tangent	2 2020
	2,400.00	2,398.56	54.34	-14.56	Begin 2°/100' drop	WAY Don
	2,550.00	2,548.49	58.14	-15.58	Begin vertical hold	WV Department or Environmental Protection
	4,351.51	4,350.00	58.14	-15.58	Begin 3°/100' build	- Protection
	4,651.51	4,648.77	36.04	-7.54	Begin 3°/100' build/turn	
	4,884.01	4,876.16	-4.89	17.13	Begin 15.00° tangent	
	6,668.66	6,600.00	-370.21	299.78	Begin 5°/100' drop	
	6,768,66	6,697.60	-387.33	313.02	Begin 10.00° tangent	
	7,177.27	7,100.00	-443.44	356.44	Begin 4°/100' build	
	7,548.02	7,452.77	-530.96	424.15	Begin 24.83° tangent	
	11,114.25	10,689.33	-1,715.46	1,340.47	Begin 8°/100' build/turn	
	12,558.81	11,701.00	-1,105,65	1,069.87	Begin 91.00° lateral	
	19,737.69	11,576.02	5,130.63	-2.483.94	PBHL/TD 19737.69 MD/11576.02 TVD	



Office of Oil and Gas

MAR 3 0 2020

Well Site Safety Plan Tug Hill Operating, LLC

WV Department or Environmental Protection

Well Name: Heaven Hill 3N-16HU

Pad Location: Heaven Hill 3

Wetzel County, West Virginia

UTM (meters), NAD83, Zone 17:

Northing: 4,406,566.88

Easting: 526,244.97

M

September 2019

WW-9 (4/16)

API Number 47 -	051	
Operator's	Well	No. Heaven Hill 3N-16HU

STATE OF WEST VIRGINIA DEPARTMENT OF ENVIRONMENTAL PROTECTION OFFICE OF OIL AND GAS

FLUIDS/ CUTTINGS DISPOSAL & RECLAMATION PLAN

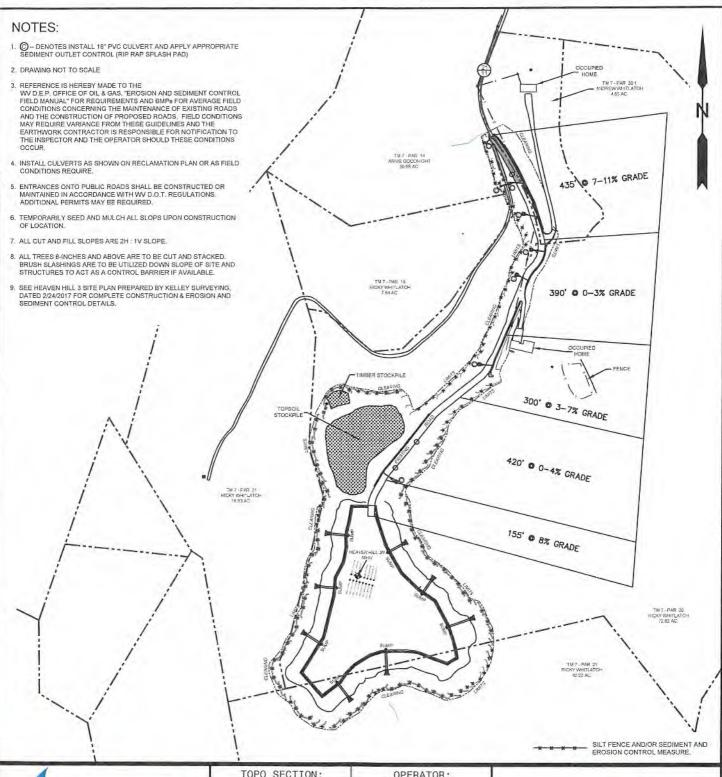
Operator Name Tug Hill Operating, LLC	OP Code 494510851
Watershed (HUC 10) Fish Creek	Quadrangle Glen Easton 7.5'
Do you anticipate using more than 5,000 bbls of water	to complete the proposed well work? Yes V No
Will a pit be used? Yes No	
If so, please describe anticipated pit waste:	AST Tanks with proper containment will be used for staging fresh water for frac and flow back water
Will a synthetic liner be used in the pit? Yes	No If so, what ml.? AST Tanks will be used with proper contain
Proposed Disposal Method For Treated Pit W	'astes:
Land Application	
	IC Permit Number_ UIC 2459, UIC 965, UIC 359, UIC 2D0732540, UIC 2D0732523)
Reuse (at API Number Off Site Disposal (Supply f	form WW-9 for disposal location)
Other (Explain_	onn www y tot disposal focution)
Will closed loop system be used? If so, describe: Yes	s - For Vertical and Horizontal Drilling
Drilling medium anticipated for this well (vertical and	horizontal)? Air, freshwater, oil based, etc. Air for vertical / Oil for Horizontal
-If oil based, what type? Synthetic, petroleum	a, etc. Synthetic Oil Base
Additives to be used in drilling medium? Barite for wel	ight
Drill cuttings disposal method? Leave in pit. landfill,	removed offsite, etc. All drill cuttings to be disposed of in a Landfill
-If left in pit and plan to solidify what mediun	
	zei County Sanitary Landfil (SWF-1021 / WW0109185) and Westmoreland Sanitary Landfill, LLC (SAN1405 / PA DEP EC#1386426)
-Landini of offsite name/perint number:	
	Oil and Gas of any load of drill cuttings or associated waste rejected at any provided within 24 hours of rejection and the permittee shall also disclose
on August 1, 2005, by the Office of Oil and Gas of the provisions of the permit are enforceable by law. Viol law or regulation can lead to enforcement action. I certify under penalty of law that I have perapplication form and all attachments thereto and the	The sand conditions of the GENERAL WATER POLLUTION PERMIT issued West Virginia Department of Environmental Protection. I understand that the lations of any term or condition of the general permit and/or other applicable ersonally examined and am familiar with the information submitted on this lat, based on my inquiry of those individuals immediately responsible for ation is true, accurate, and complete. I am aware that there are significant the possibility of fine or imprisonment.
Company Official Signature	RECEIVED Office of Oil and Gas
Company Official (Typed Name) Jim Pancake	1AN 1 / 2090
Company Official Title Vice President, Geoscience	JAN 1 4 ZUZU
	WV Department of
S. 1. 7. 1. 1. 2. 1. 1. 2.	Environmental Protection
Subscribed and sworn before me this 16 d	Advance A Stead - Notary Public Washington County
My commission expires	My Commission Expires Jan 28, 2023 Commission Number 1259926

		Prevegetation p	Η 0.0
		0.5	
40.00.00	/acre or to correct to pH	6.5	
Fertilizer type 10-20-20			
Fertilizer amount 500	lbs	s/acre	
Mulch 2.5	Tons/a	cre	
	Seed	Mixtures	
Temporary		Perm	anent
Seed Type lbs.	/acre	Seed Type	lbs/acre
Annual Ryegrass	40	Orchard Grass	12
Spring Oats	96	Ladino	3
		White Clover	2
Plan Approved by:	luloha		
Comments:			
			RECEIVED
_{Title:} Oil and Gas Inspecto	or	Date: 11/9/19	Office of Oil and Ga

WW-9

PROPOSED HEAVEN HILL 3N - 16HU

SUPPLEMENT PG. 1





www.slssurveys.com

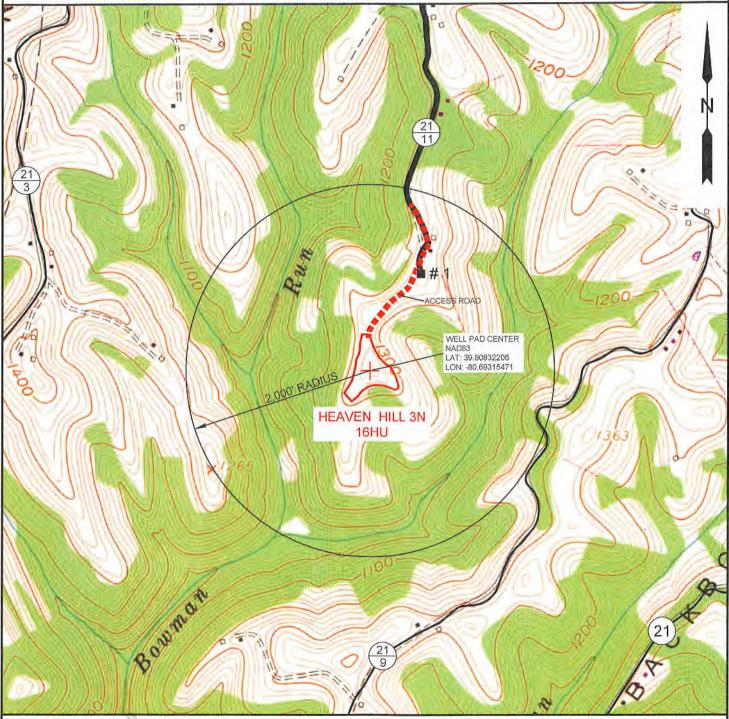
TOPO SE	CIION:	PREPARED FOR: TUG HILL OPERATING, LLC			
GLEN EAS	STON 7.5'				
COUNTY	DISTRICT	380 SOUTHPOIN	TE BLVD		
MARSHALL	MEADE	SUITE 200 CANONSBURG, PA 15317			
DRAWN BY	JOB NO.	DATE	SCALE		
K.G.M.	8654	06/21/2019	NONE		



WW-6A

PROPOSED HEAVEN HILL 3N - 16HU

SUPPLEMENT PG. 1B



NOTE: THERE APPEARS TO BE ONE (1) POSSIBLE WATER SOURCE WITHIN TWO THOUSAND FEET (2,000').



	TOPO S	ECTION:	OPERATOR: PREPARED FOR: TUG HILL OPERATING, LLC				
	GLEN EAS	STON 7.5'					
	COUNTY	DISTRICT	380 SOUTHPOI	NTE BLVD			
	MARSHALL MEADE		SUITE 200 CANONSBURG, PA 15317				
	DRAWN BY	JOB NO.	DATE	SCALE			
4	K.G.M. 8654		06/21/2019	1" - 1000'			



TAG

B

D

E

HEAVEN HILL 3N LEASE UTICA UNIT - 686.21 AC±

WELL 16HU

TUG HILL OPERATING

SURFACE OWNER

RICKY L. WHITLATCH

RICKY L. WHITLATCH

LAWRENCE & SHIRLEY CONKLE ESTS

LAWRENCE & SHIRLEY CONKLE ESTS

LARRY J. WHETZEL, ET UX

(S.P.C. NORTH ZONE) (UTM(M) ZONE 17 NORTH) NAD'83 S.P.C.(FT) NAD'83 GEO. NAD'83 UTM (M)

NAD'83 S.P.C.(FT)

NAD'83 UTM (M)

NAD'83 S.P.C.(FT)

NAD'83 GEO.

NAD'83 GEO.

T.H

NAD'83 UTM (M)

N. 478,885.94 LAT-(N) 39.808671 N. 4,406,566.88

E. 1,633,252.74 LONG-(W) 80.693391 E. 526,244.97

E. 525,487.9

LANDING POINT N. 477,762.2

LAT-(N) 39.805624 N. 4,406,229.9 **BOTTOM HOLE**

N. 4.408.130.7

E. 1,634,304.3 LONG-(W) 80,689595 E. 526,571.1

E. 1,630,854.1 N. 484,059.1 LAT-(N) 39.822784 LONG-(W) 80.702175

NOTES ON SURVEY

1. NO WATER WELLS WERE FOUND WITHIN 250' OF PROPOSED GAS WELL. NO AGRICULTURAL BUILDINGS > 2500 SQ. FT. OR DWELLINGS WERE FOUND WITHIN

PROPOSED GAS WELL. NO AGRICULTURAL BUILDINGS 2500 SQ. FT. OR DWELLINGS WERE FOUND WITHIN 625' OF THE CENTER OF PROPOSED WELL PAD. 2. WELL SPOT CIRCLE & TOPO MARK SCALE IS 1"=2000'

3. PROPOSED LATERAL OR TOP HOLE OF HEAVEN HILL 3N-16HU (47-051-02307)

IS WITHIN 3000' OF THE TOP HOLES OR LATERALS OF EXISTING WELLS

HEAVEN HILL 3-6HU (47-051-01969), HEAVEN HILL 3-7HU (47-051-01969), TEN HIGH 1N-11HU (47-051-01960), TEN HIGH 1N-12HU (47-051-01961), TEN HIGH 1N-13HU (47-051-01961), TEN HIGH 1N-20HU (47-051-01961), TEN HIGH 1N-13HU (47-051-01961), TEN HIGH 1S-14HU (47-051-01965), TEN HIGH 1S-14HU (47-051-02021), TEN HIGH 1S-15HU (47-051-02021), TEN HIGH 1S-15HU (47-051-02023), HEAVEN HILL 3N-10HU (47-051-02033), HEAVEN HILL 3N-10HU (47-051-02016) & PROPOSED HEAVEN HILL 3N-15HU (47-051-02016) TEN HIGH 1S-10HU TEN HIGH 1S-17HU TEN HILL 3N-10HU

PROPOSED HEAVEN HILL 3N-15HU (47-051-02306)

REFERENCES

HEAVEN HILL 3N 16HU R POST (K) POST

(B)

BRENDA J. WHETZEL WILLIAM F. & JULIA A. KERNS G 9-11-6.2 46.47 BRENDA J. WHETZEL H KEVIN E. MCGILTON KEVIN E. MCGILTON KEVIN E. MCGILTON 9-7-19 23.00 9-7-20 13.39 CONSOL MINING COMPANY LLC 9-7-2 116.12 RICKY L. WHITLATCH 16' X 32P M NOT ASSE 0 RICKY L. WHITLATCH NOT ASSD 2.75 MICHAEL PINE, ET UX 107.40 Q KEVIN E. MCGILTON 8.00 RICKY L. WHITLATCH RICKY L. WHITLATCH R 9-7-31 16.53 9-7-15 ARNIE GOODNIGHT, ET UX 39.55 9-7-4 U HELEN ROBERTSON PAYNE 78.95 CHARLES R. JR. & ANNA MARIE HAGEDORN 203.074 CHARLES R. JR. & ANNA MARIE HAGEDORN ARNIE GOODNIGHT, ET UX W 9-7-3. 9-7-5 62.18 TERRI L. & HARIKLIA SAMPSON 111.71 HELEN ROBERTSON PAYNE 9-5-3 CONSOLIDATION COAL COMPANY AA 9-5-4.1 22,775 ELMER L. ASTON

B.H:

PARCEL

9-7-30

9-7-21

9-7-22

9-7-24

9-7-23

9-11-7

ACRES

72.82

42.22

12.00

139.79 36.00

82.858



ha Boulevard, East | Charleston, WV 25301 | 304.346.3952 254 East Beckley Bypass | Beckley, WV 25801 | 304.255.5296

I THE UNDERSIGNED, HEREBY CERTIFY THAT THIS PLAT IS CORRECT TO THE BEST OF M KNOWLEDGE AND BELIEF AND SHOWS ALL THE INFORMATION REQUIRED BY LAW AND THE REGULATIONS ISSUED AND PRESCRIBED BY THE DIVISION OF ENVIRONMENTAL PROTECTION.

P.S 849

No. 849
** STATE OF **

STONAL SORTH

(+) DENOTES LOCATION OF WELL ON UNITED STATES TOPOGRAPHIC MAPS. JUNE 20 DATE

, 20 _ REVISED 10/23/19, 03/25/20, 07/08/20

HEAVEN HILL 3N-16HU OPERATORS WELL NO.

API WELL NO

STATE COUNTY PERMIT

MINIMUM DEGREE OF ACCURACY

HORIZONTAL & VERTICAL

CONTROL DETERMINED BY

1/2500

FILE NO.

SCALE

8654P16HUR4.dwg

HEAVEN HILL 3N-16HU REV6 1" = 2000'

DGPS (SURVEY GRADE TIE TO CORS NETWORK)

STATE OF WEST VIRGINIA DIVISION OF ENVIRONMENTAL PROTECTION OFFICE OF OIL AND GAS



WELL TYPE: OIL	LIQUID GAS X INJECTION	WASTE DISPOSAL	IF "GAS" PRODUCTION	X STORAGE	DEEP_X_ SHALLOW	
LOCATION: ELEVATION	GROUND = 1,336.70' PROPOSED = 1,326.35'	WATERSHED_	LOWER BOWMAN	RUN OF FISH CREEK	(HUC 10)	
DISTRICT _	MEADE	COUNTY_	MARSHALL	QUADRANGLE	GLEN EASTON 7.5'	
SURFACE OWNER _	RICKY L. WHITLATCH			ACREAGE _	72.82±	
ROYALTY OWNER -	RICKY L. WHITLATCH, E	TAL - SEE ADDITIO	NAL SHEETS	ACREAGE _	72.82±	
PROPOSED WORK				LEASENO	SEE ADDITIONAL SHEETS	-

DRILL

FORMATION_

_ DRILL DEEPER _ CONVERT ____

PERFORATE NEW FORMATION ___

REDRILL _____ FRACTURE OR STIMULATE __ X

PLUG OFF OLD

PLUG AND ABANDON _ _ CLEAN OUT AND REPLUG_ OTHER TARGET FORMATION _ POINT PLEASANT TVD: 11,701' / TMD: 19,738' ESTIMATED DEPTH_

WELL OPERATOR TUG HILL OPERATING, LLC

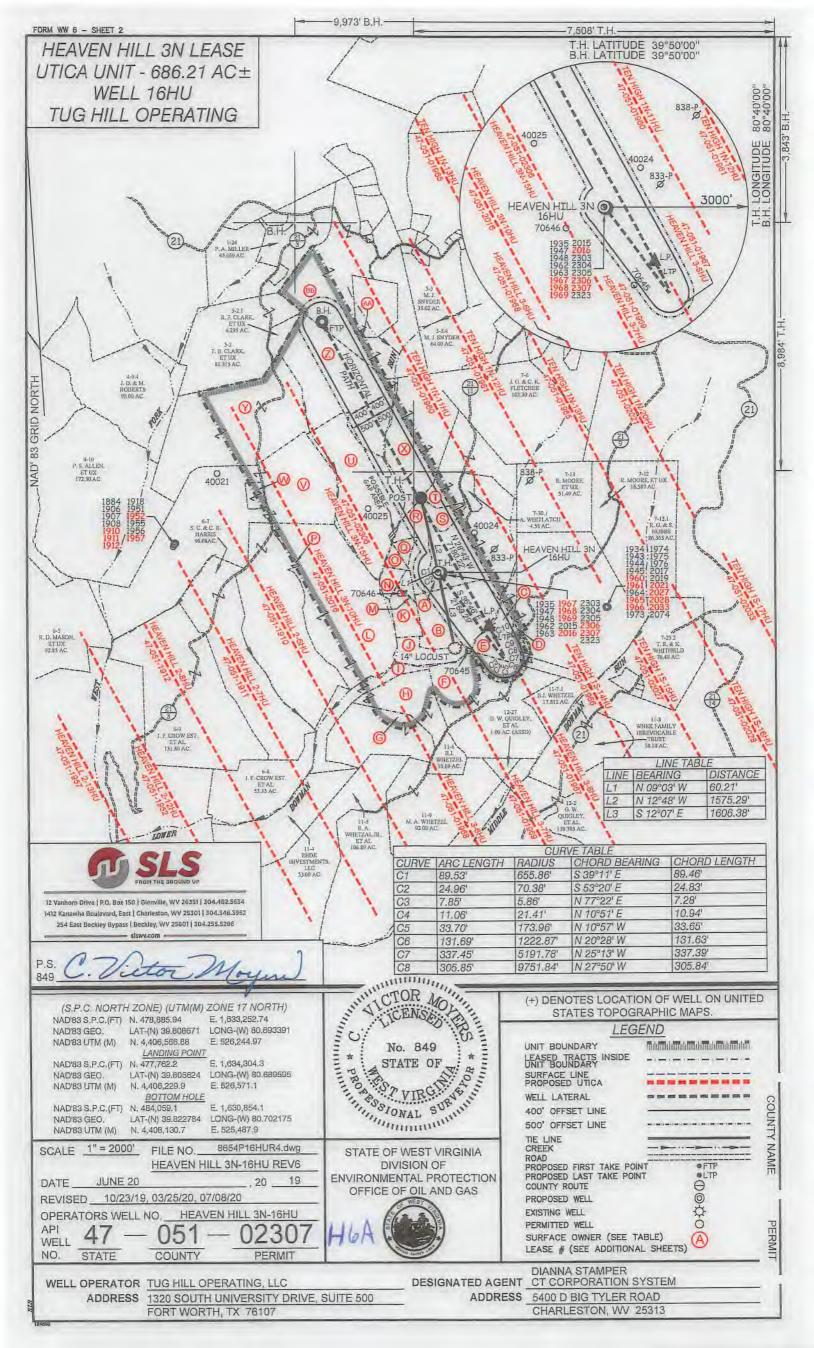
PHYSICAL CHANGE IN WELL (SPECIFY)

ADDRESS 1320 SOUTH UNIVERSITY DRIVE, SUITE 500 FORT WORTH, TX 76107

DESIGNATED AGENT

DIANNA STAMPER CT CORPORATION SYSTEM

ADDRESS 5400 D BIG TYLER ROAD CHARLESTON, WV 25313



HEAVEN HILL 3N LEASE UTICA UNIT - 686.21 AC± WELL 16HU TUG HILL OPERATING



12 Vanhorn Dylve | P.O. Box (50 | Ginoville, WV 26351 | 304,462,5634 idiZ Kanawha Boulevard, East | Chorleston; WV 25301 | 304,346,3952 254 East Beckley Bypass | Beckley, WV 25801 | 304,255,5295

slawv.com

No.	Lease Name or No.	Tog	Parcel 19-7-30	Grontor, Lessor, Etc.	Dend Bor 780	ok/Page 226
2	10*15557	B	9-7-21	RICKY L WHITLATCH ET AL	780	226
3	10*18514 10*15486	C .	9-7-22	JOHN R BERRY RICHARD NEAL NORRIS AND CARDI NORRIS	933 905	430
5	10*15487 10*15489	0	9-7-22	WILDAM C RUTAN DDNALD T.SNODGRASS AND LITA F SNODGRASS	905	475 189
7	10*15492	C	9-7-22	HEATHER WHORION STILLION AND CHRISTOPHER STILLION	905 834	473 456
5	10*15609 10*15610	0	9-7-22	MICHELE R WILHELM SARAHSYLVENS	834	432
10	10*15611	C	9-7-22	ROBERT S ZEHNDER. VERA SHIRLENE & ARTHUR WORKMAN.	817	437 361
12	10*15613	C	9-7-22	THOMAS LSTEVENS	836 837	290 130
13	10*15614 10*15615	C	9-7-22 9-7-72	DAVID FAINE PAUL WAYNERINE	837	133
16	10*15616	C	9-7-22	PHILLIP CRINE GLADYS M RINE	836 836	332
37 38	10*15518 10*15619	C	9-7-22	CHARLEY A RINE SHAHON M REYNOLDS	835 840	22 322
19	10*15620	E	9-7-22	GLADYS RUCKMAN	E40	339
20	10*15621	E	9-7-22	KATHERINE A STALIVAKER JAY LERGY RINE	840 840	351
21	10*15623 10*15624	C	9-7-22	SUSAN JANE WHILEER RONALD A ZEHNDER	847 847	473 213
24	10*15625	E	5-7-22	LAWRENCE W STIRLING	852	384
25 26	10*15626 10*15627	C C	9-7-22 9-7-22	ROGERT I SEAVER FAULA R SEAVER	854 853	483
27	10*15628 10*15629	C	9-7-72	JENNIFER SEAVER	853 860	272 85
28 29	10*15630	C.	9-7-21	JANE I HELPEN	836	347
30	10*15631	C	9-7-22	DAVID HEINZEROTH MARIAN DUDNES	836 835	219 38
32	10*15633	E C	9-7-22	ROSER W GATTS JAMES W DAYTON	835 847	35 567
33	10*15634	č	9-7-72	ELIEN I BETONAZZI	847	496
35	10*15636 10*15637	0	9-7-22	JOSEPH ASTON JII BY HIS ATTORNEY-IN-FACT MELVIN I. ASTON DONALD ASTON	848 848	280
37.	10*15638	C	9-7-22	PALLU ASTON A/K/A JACK ASTON TIELLA M BURKEY A/K/A MAXINE ASTON	848 848	277 435
38	10*15639 10*15640	E	9-7-72 9-7-22	EMMA, IANE DAVIS AYK/A EMA ASTON	848	271
41	10*15641 10*13647	E C	9-7-77 9-7-72	HENRY WASTON KENNETH L DAYTON	847 852	138
42	10*15643	·t	9-7-72	NORMAN GJOHNSON	848	363
43	10*15644 10*15645	C	9-7-22 9-7-22	RDHALD SEN LAUGHTON KAREN & OLDFIELD	852 854	360
45	10*15646	1.0	5-7-22	JUDITH A CIRONE	84S 861	428
45	10*15647 10*15648	E	9-7-22 9-7-22	MARTIN CRAWFORD	1963	547
48	10*15549 10*19690	C	9-7-22	MARY JANE DANIEL MARY GLADYS KUHN BY ATTORNEY IN FACT CONNIE LYONS	858	28 89
50	10*19651	C	9-7-22	THOMAS GASTON	860	83
51 52	10*15652 10*19653	C	9-7-22 9-7-22	ISAAC R ASTON A/K/A IKE ASTON EMILY M HENCEROTH	865 862	574
53 54	10*15654 10*15655	0	9-7-22	SFORGE E HENNIGER ANNA EMERSON A/K/A ANNIE ASTON	863 664	603
55	10*15656	C	9-7-11	PATTY L MYERS	867	100
56. 57	10*15657 10*15658	5	9-7-22	MARY MARGARET ASION GLEN MATTHEW LAUGHTON	873	324
58	10*15747	c	9-7-22	WILLIAM H BAKER	905	499
59 60	10*15650 10*15660	C	9-7-23	WILLIAM E DAYTON BY HIS AIF DOUGLAS PAUL HENCEROTH BY HIS AIF	H71 971	190
61	10*15673 10*15679	£	9-7-22 9-7-22	DIANE BASTON CARA BONAR FREESE AND GEORGE H FREESE	905	595
E	10*15680	C	3-7-22	ROSEKTA JANE CLAYTON	909	485
65	10*15688 10*15689	C	9-7-22	JOSH GARY AND CHRISTINA M. GARY JOHN LEROY BAKER AND CYNTHIA A BAKER	905	-487 -a91
E/	10*15690 10*15778	C	9-7-22	HOBERT WHORTON AND LINDSAY WHORTON MARY LOU KITTELBERGER, AND FREDERICK W KITTELBERGER	905	485
68	10*15729	1	9-7-22	DONNA KAY ALLEN AND ROGER ALLEN	905	493
70	10°15749 10°15749	C	9-7-22	CAROLYN LLI FLIREY AND MARTIN I FLIREY DIANA SMITH KNIGHT	905	493
71	10*16019 10*16295	C	9-7-22	HOGER E GALLAGHER AND CONTEM GALLAGHER DONALD H SNYDER JR AND KAREN 5 SNYDER	909	183
73	10*16029	C	9-7-22	MARTHA ASHWORTH KNIGRT	905	50
74	10*16049 10*16050	C	9-7-22	DANNY SHAWN KERNS AND AMY LYNN KERNS WILLIAM L GALLAGHER	905	518
76	10/16114	6	9-7-22	80BERT SANDFORD BLACK AND JOAN BLACK	905	510
77	10*16177	5	9-7-22 9-7-22	JOSEPHINE SKOWN	905	530
75 80	10°16179 10°16287	0	9-7-22 9-7-22	DANA BERRY COPELAND CHARLINE M ENGLE AND KEYIN I ENGLE	905	537
81	10*16384	c	9-7-22	DANIELLE HONAR DISTER AND LOUIS MICHAEL OSTER	905	501
82 83	10*16389 10*16423	C	9-7-22 9-7-22	CHARLES BERRY GAIL L VAUGHN AND LARRY VAUGHN	905	506
84 85	10*16426 10*16571	C	9-7-22	RENEL BUTAN GRACE LAURA HONAR	905	538
86	10*16571	6	9-7-22	EDWIN M KNAUENSHUE ADMINISTRATOR OF THE ESTATE OF SARAH I KNAHENSHUE,	907	400
87	10*16440	Ċ	9-7-22	DECEASED MELANIE C WILKINS AND ROBERT WILKINS	927	463
88	10*16501	c	9-7-22 9-7-22	LLOYD DOYLE MOORE AND GWENDOLYN K MOORE	907	393
90	10*16513 10*16546	5	9-7-22	LOWELL D AND JANICE L'KNIGHT WALTER G RINE AND CHERYL A RINE	927	456
91.	10*16553 10*16558	c	9-7-22 9-7-22	MARK EDWARD AND KARRIE A GOODMAN. PAUL BONAR KNIGHT AND SUZANNE L HOPKINS-KNIGHT.	909	81 460
91	10*16585	C	9-7-22	DALE BRIAN GOODMAN	909	506
94 95	10*16719	C	9-7-22 9-7-22	HOWARD 3 CONNER AND NAMETIC CONNER	907	40X
96 97	10*16826 10*16844	5	9-7-22 9-7-22	ROBERTA ANN AND DAVID'S GIBB HOLLY A LONGFELLOW	919	237
38	10*16845	C	3-7-77	TRACY LAND KEITH W BARNBY	927	457
100	10*19321 10*16896	6	9-7-22 9-7-22	PAUL A RINE AND DEBRA A RINE MARTHA J SLACK	931	235
101 102	10*17296 10*17365	C	9-7-22	DANIEL W HEINZEROTH AND KATHLEEN E HEINZEROTH MYSTI JOANNE GOODMAN	914	575
103	10*17370	5	9-7-22	KELLY JUNE GOODMAN	927	-870
104	10*17497 10*17584	6	9-7-22 9-7-22	SUZANNA DODUNG AND MICHAEL BOOUNG WILLIAM THOMAS BONAR AND MONICA BONAR	927 927	46
106 107	10*17625 10*18256	C	9-7-22 3-7-22	CHARLES E BROWN	079	524
101	10*18415	C	9-7-72	JEFFREY STEPHEN GOODMAN CHAD LOWGFELLOW	932	575
100	10*19522 10*19391	C	9-7-22 9-7-22	MARTIN REED BROWN AND DOLORES BROWN JEFF BERRY AND AMY BERRY	935	340
111	10*19406	C	9-7-22	WILLIAM KENT BROWN AND KAYLEEN BROWN	939	285
113	10*19568 10*47051.295.10	c	9-7-22 9-7-22	DERNIE TWIGG, GENERAL RECEIVER DEENAJ PALOMO	946	470
114	10*47051,255.11 10*47051,295.12	C	9-7-72 9-7-22	REGINA D FIGUERDA AND DAVID FIGUERDA EARLD WELLMAN	905	435
416	10*47051.29513	E	9-7-22	THE DOLLYEE WOOD REVOCABLE TRUST BY NICHOLAS CHARLES WOOD AS TRUSTEE	905 504	641
227 188	10*47051.295.3	E C	9-7-22 9-7-22	HAZEL ARIZONA MODRE REVNOLOS LLOYD D MODRE	904	637 456
119	10*47051.295,5	£ -	9-7-22	DALE RANDORE	904	635
120	10*47051,255.6 10*47051,295.7	C	9-7-22 9-7-22	JEANNE V MELCHIORI	904 904	462
122	10*47051.295.9	1	9-7-22	JAMES EHIMELIICK JR AND KAREN HIMELRICK	904	465
126	10*15668	c	9-7-22	ROY A CONKLESS AND LOSIL A CONKLE	100	311
1425	10*19664	C	9-7-72	THERESA ANNE HUGHES BRENDA I WHETZEL	861	635
119 120 121 122 123	10*47051.295,5 10*47051,295,6 10*47055.295,7 10*47051,295,9 10*15662	C C C	9-7-22 9-7-22 9-7-22 9-7-22 9-7-22	DAJE ZAMORE MARY HERITANT JEANNE V MICHORI JAMES FILMELIUCK RAND KAYEN HIMSERICK LARRY HE LONGER LARRY HE LONGER	904 904 904 863 863	
5	10*15666	IC	9-7-22	BHENDA I WHETZEL		

No.	Lyave flame or Nov	Tag.	Partel	Grantos, Tessur, etc Epolimuel	Deed Suc	
128	10*15139 30*16140	C C	4-7-22 9-7-71	HUBERT DEAN KUHN AND ANDREA BUHN ANDY PAUL KUHN & JACKIE KUHN	905 905	524 526
130	10718141	C D	9-7-22	HOWARD L KUHN AND MARY L KUHN DANNY SHAWN KERNS AND AMY LYNN KERNS	905 905	528 518
131	10*16501	b	9-7-24	LLOYD COYLE MOCHE AND GWENDOLYN K MOORE	907	192
133	10*1653 10*1685	D	9.7-24	MARK EDWARD AND KARRIE & GOODMAN DALE BRIAN GOODMAN	909	505
135	10*16820 10*17365	0	9-7-24	ROBERTA ANN AND DAVIDS GIVE MYSTLIOANNE GODOMAN	919	797 468
137	10,1330	D	19-7-74	XELLY JUNE GODDINAN	927	470
138	10*18256	D	9-7-74	DETNA J PALOMO	905	470
141	10*47051.295.14 10*47051.295.12	D D	9-7-24 9-7-24	HEGINA D FIGUERDA AND DAVID FIGUERDA EARL D WELLMAN	905	432
142	10*47051,295.13	D	9-7-24	THE DOLLNE'F WOOD REVOCABLE THUST BY HICHOLAS CHARLES WOOD AS TRUSTEE	904	641
143	10*47051,295.3 10*47051,295.4	D	9-7-24	HAZEL ARIZONA MODRE REVNOLDS. LLOYD D MOORE	904	632 459
145	10*47051.295.5	0	9-7-24	DALE R MOORE MARY I SUREHART	904 904	635
147	10*47051.295.6 10*47051.295.7	p	9-7-24	JEANNE V MELCHIDRI	904	462
148	10*47051.295.9	D	9-7-24 9-7-24	IAMES E HIMELRICK JRAND KAREN HIMELRICK LARRY LEE CONKIE	904	465 554
150	10*15663	D	3-7-24	ROY A CONKLESK AND LORIE A CONKLE THERESA ANNE HUGHES	861	311
152	10*15664 10*15666	D	9-7-24	BRENDA J WHETYEL	863	635
153	10*16138	0	9-7-24	LARBY W KUHN AND VICKIEB KUMN, HUSBAND AND YAFE HUBERT DEAN XUHN AND ANDREA KUHN	905	522 524
155	10*16140	D	9-7-24	ANDY PAUL KIHN & JACKIE KLRIN HOWARD L KIRIN AND MARY L KIRIN	905	526 528
155	10*16141 10*47051.255,22	D E	9-7-24 6-7-23	BEVERLY J HOPSON	913	581
158	10*47051.256.1 10*15746	E	9-7-73	BRUCE D SCHURR	881 971	478
160	10*16247		9-7-23	CARDI RISGLE PARSLEY AND JAMES DENNIS PARSLEY	925 904	327 678
161	10*47051.256.24 10*47051.256.16	E	9-7-23 9-7-73	CATHERINE BONAR PETTIT BILLIE CHARLOTTE B HUMMELL	905	45
163	10*47051.256.15 10*17506	E	9-7-23	CHARLOTTE J BONAR YORD CHASKIA FHARRIS AND JAMES JA NARRIS	904	455 239
165	10*17507	1	9-7-23	DEZRAY METCALF	919 919	235
166	10*17415 10*16115	E E	9-7-23 9-7-23	DRLON PITSENBARGIR. EARL WHARRIS	925	329
168	10*47051,256,10	E	9-7-23 9-7-23	GRACE LAURA SONAR HUSH B BUZZARD	906 903	35 43
170	10147051,256 21	E	9-7-23	JACK L MASON AND JEAN M MASON	904	626
171	10*47051.256.20 10*47051.255.11	E F	9-7-23 9-7-23	JEFFREY THOMAS PYLES AND TERESA & PYLES JOHN L MASON	907	218 37
173	10*47051.356.18 10*47051.256.7	E E	9-7-23 9-7-23	JOHN WILLIAM BONAR AND SHIRLEY BONAR MARILYN SUE BLIMER	913	522 29
175	10*47051.256.17	E	9-7-23	MAXINE G JOHNSON	904	457
177	10*47051.256.8	E	9-7-23	MICHAEL DAVID FYLES AND CYNTHIA A PYLES PAMELA ANN MASON	907 905	207 31
178	10*47051.256.23 10*47051.256.12	E	9-7-21 9-7-21	AGBERT LBONAR STEVEN A BOHRER	913	556 39
190	10*16021	E	9-7-73	TOMMY BONAR AND TANYA'S BONAR	925	375
181	10*47051.256.9	E	9-7-21	WANDA MASON SUNSHINE WILLIAM W CRAIG AND GLENDA E CRAIG	905	4).
183	10*15746	F	9-11-7 9-11-7	BRUCE D SCHURII TOMMY BONAR AND TANYA S BONAR	921 925	478 325
185	10*16115	F	9-11-7	EARL W HARRIS	925	329
186	10*16171	F	9-11-7	I SAIAH BENNETT CAROL IUGGLE PARSIEY AND JAMES DENNIS PARSIEY	933	105 327
199	10*17415 10*17506	F	9-11-7 9-11-7	DILLON FITSENBARGER CHASRIA T NARRIS AND JAMES MHARRIS	919	241
190	10*17507	F	9-11-7	DEZRAY METCALE	919	235
191	10*47051.256.10 10*47051.256.11	F	9-11-7 9-11-7	IDHN I MASDN	905	35
193	10*47051.256.12 10*47051.756.13	F	9-11-7 9-11-7	STEVEN A BOHRER WILLIAM W CRAIG AND GLENDA L CRAIG	905 905	39 41
195	10447051.256.14	F	9-11-7	HUGH R BUZZAFO	905	43
196	10°47051.256.15 10°47051.256.16	F	9-11-7 9-11-7	ROY E AND CHARLOTTE / BONAR YORD CHARLOTTE B HUMYELL	905	455
198	10*47051.256.17	F	9-11-7 9-11-7	MAXINE G JOHNSON JOHN WILLIAM BONAR AND SHIRLEY BONAR	904	457 522
200	10147051,256.15	F	9-11-7	MICHAEL DAVID FYLES AND CYNTHIA A PYLES	907	707
202	10°47051,256,20 10°47051,256,21	F	9-11-7	JEFFREY THOMAS PYLES AND TERESA A PYLES JACK I MASON AND JEAN MMASON	907	209 626
203 204	10*47051.256.22 10*47051.256.23	F	9-11-7 9-11-7	BEVERLY HOPSON ROBERT LEONAR	913	561 566
205	10*47051.256.24	F	9-11-7	CATHERINE BONAR PETTIT DILLIE	904	528
206	10°47051.256.7 10°47051.256.8	F	9-11-7 9-11-7	MARELYN SUE BUNNET PAMELA ANN MASON	905	31
200	10*47051,256.9 10*47051,256.1	F	9-11-7 9-11-7	WANDA MASON SUNSHINE BHENDA I WHETZEL	905 Bitt	33 145
210	10*47051,256.7	6	9-11-6.2	CAROL JEAN ANDERSON	879	199
211	10*47051.256.3	G	9-11-6.2 9-11-6.2	GLEN A BONAR	881 781	148
213	10*15665 10*15675	G	941/62	EMMA ANDERSON	BGL	506
215	10*15671	6	9-11-6,2 9-11-6,2	GARY M BONAR AND ELLEN I, BOMAR. JUDALENE K COLLUMS	861	577
216	10°15672 10°47051,256,5	G	9-11-6.2 5-11-6.2	NADM HUPP JERKY W ZIEN AND KATRLEEN E ZIEN.	916 882	304 530
218	10*15560 10*15669	G	9-11-5.2 9-11-6.1	WILLIAM F KEIUS ET UK EMMA ANDERSON	677 861	561 586
220	10*15672	н	9-11-5.1	HAIJH IMCIAM	915	301
221	10°15670 10°15671	H	9-11-5.1 5-11-6.1	GARY M BONAR AND ELLEN L BONAR JUDALENE K COLUMS	851 851	571
223	10*47051.256.4 10*47051.256.5	H	5-11-5-1 5-11-6-1	GLEN A BONAR	881 882	151
225	10*47051.256.3	.11	9-11-5.1	HERRY W ZIEN AND KATHLEEN & ZIEN. BRENDA SOVRHOUSE	881	148
226	10*47051.256.1 10*47051.256.7	14	9-11-6.1 9-11-6.1	BRENDA I WHETZEL CAROL JEAN ANDERSON	881 879	145 299
228	10*15667 10*16412	T	9-7-19 9-7-20	KEVIN E MCSILTON ET UK ELIZABETH ANN BLAZER AND PAUL RELAZER	850 905	351 452
230	10,19411	1	9-7-20	PONALD HEDGE IR	905	454
232	10*15698 10*16852	J.	9-7-20 9-7-70	ROBERT A EDGE AND SHERRIE N EDGE KEVIN R DURBIN AND KRISTA A DERBIN	900 929	362
234	10*15720 10*16020	1	9-7-20 9-7-20	XAREN E GREATHOUSE AND FLOVO GREATHOUSE SHARON HINERAAN MAY & DANIEL G MAY	905	45N 464
235	10*15721	1	9-7-20	TINA LEDGE MONTI AND THOMAS MONTI	905	456
235	10*17622	:10	\$ 7-20	DAVID E HINERMAN IS AN INCARCERATED PER BY & THRU COURT APPTO GUARQUAN AS LITEM DAVID WIRTE ESQ	929	314
237	10*16053 10*16028	1	9-7-20	GARY D HINERMAN AND JUDY ANN HINERMAN	905	466
239	10*16051	1	9-7-20 9-7-20	PICSEMARY PARKINS AND STEPHEN PARKINS DOWNA JEAN SHIDER AND DAVID SHIDER	905 905	460
240	10*15667	I	9-7-20	KEVIN E MCGILTON ET LIX BRENDA HENERMAN WILLIAMSON AND BRIAN K WILLIAMSON	850 906	351 468
242	10*15667	K	9-7-18	KEVIN E MCGILTON ET UX	850	351
243	10*15720 10*15721	K	9-7-18 9-7-18	KAREN L GREATHOUSE AND FLOYD GREATHOUSE THAL LEDGE MONTHAND THOMAS MONTH	905 906	458 456
245 245	10*16020 10*16028	K.	9-7-18 9-7-18	SHARON HIHERMAN MAY & DANIEL G MAY ROSEMARY PARKINS AND STEPHEN PARKINS	905 905	464 460
247	10*16051	K	9-7-18	DONNA JEAN SNIDER AND DAVID SNIDER	905	A62
248 249	10*16053 10*16289	ĸ	9-7-18 9-7-18	GARY D HINERMAN AND JUDY ANN HINERMAN BRENDA HINERMAN WILLIAMSON AND BRIAN K WILLIAMSON	909	466 458
	10*16413	8.	9-7-18	ELIZAGETH ANN BLAZER AND PAUE R BLAZER RONALD MEDGELR	905	4572 454
250	10216411					
250 251 252	10*15413 10*16852	K	9-7-18 9-7-18	KEVIN R DURBUN AND KRISTA A DURBUN DAVID E HINERMAN IN AN INCARCENATED PURBY & THRU COURT APPRID SUARDIAN	929	312

FILE NO. 8654P16HUR4.dwg HEAVEN HILL 3N-16HU REV6

JUNE 20

REVISED 10/23/19, 03/25/20, 07/08/20 OPERATORS WELL NO.

HEAVEN HILL 3N-16HU

WELL STATE

COUNTY



STATE OF WEST VIRGINIA DIVISION OF ENVIRONMENTAL PROTECTION OFFICE OF OIL AND GAS



WELL OPERATOR TUG HILL OPERATING, LLC

ADDRESS 1320 SOUTH UNIVERSITY DRIVE, SUITE 500 FORT WORTH, TX 76107

DESIGNATED AGENT _CT CORPORATION SYSTEM

ADDRESS 5400 D BIG TYLER ROAD CHARLESTON, WV 25313

HEAVEN HILL 3N LEASE UTICA UNIT - 686.21 AC± WELL 16HU TUG HILL OPERATING



12 Vanhorn Drive | P.O. Box 150 | Glenville, WV 26351 | 304.462.5634 1412 Kanawha Boulevard, East | Charleston, WV 25301 | 304.346.3952 254 East Beckley Bypass | Beckley, WV 25801 | 304.255,5296

- slswv.com -

254	Lease Name of No. 10*16471	Tug	Parcel 9-7-2	Grentor, Lessor, etcContinued CNX GAS COMPANY LLC	Deed Bo	ok/Page 155
254	10*15557	м	9-7-Unassessed	RICKY L WHITLATER ET AL	780	226
256	10*15698	N	9-7-17	ROBERT A EDGE AND SHERRIE N EDGE	900	363
257	10°15720	N	9-7-17	KAREN L GREATHOUSE AND FLOYD GREATHOUSE	905 905	458
258 259	10*15721 10*16020	N N	9-7-17 9-7-17	TINA LEDGE MONTI AND THOMAS MONTI SHARON HINERMAN MAY & DANIEL G MAY	905	456
260	10*16028	N	9-7-17	ROSEMARY PARKINS AND STEPHEN PARKINS	905	460
261	10*16051 10*16053	N	9-7-17	DONNA JEAN SNIDER AND DAVID SNIDER. GARY D HINERMAN AND JUDY ANN HINERMAN	905	466
263	10*16289	N	9-7-17	BRENDA HINERMAN WILLIAMSON AND BRIAN K WILLIAMSON	905	468
264 265	10*16412 10*16413	N	9-7-17	ELIZABETH ANN BLAZER AND PAUL R BLAZER RONALD H EDGE JR	905 905	452 454
266	10*16852	N	9-7-17	KEVIN R DURBIN AND KRISTA A DURBIN	929	312
267	10*17622	N	9-7-17	DAVID E HINERMAN JR AN INCARCERATED PER BY & THRU COURT APPTD GUARDIAN AS LITEM DAVID WHITE ESQ.	929	314
268	10*15667	N	9-7-17	KEVIN E MCGILTON ET UX	850	351
269	10*15557	0	9-7-Unassessed Parcei	RICKY L WHITLATCH ET AL	780	226
270	10*15665	р	9-7-1	MICHAEL J RINE ET UX	668	147
271	10*15667 10*15557	R	9-7-16	KEVIN E MCGILTON ET UX RICKY L WHITLATCH ET AL	850 780	351
273	10*15557	5	9-7-15	RICKY L WHITLATCH ET AL	780	226
274		U	9-7-14	GOODNIGHT ARNIE ET UX PAYNE HELEN R	777	38
276	10*15521	٧	9-7-3	VENANGO 21ST CENTURY ENERGY INC	888	618
278	10*47051.073.1	V	9-7-3	PATRIOT RESTORATIONS LLC IRIENERGY HOLDINGS, LLC	908 878	330
279	10*47051.073.3	٧	9-7-3	CHARLES R HAGEDORN JR	816	423
290 281	10*15608 10*16927	W	9-7-3 9-7-3.1	VENANGO 21ST CENTURY ENERGY INC. ELMA L HAGEDORN	722 697	120
282	10*16923	W	9-7-3.1	CHARLES R HAGEDORN IR ET UX	689	177
283 284	10*47051.073.1 10*47051.073.2	W	9-7-3.1	VENANGO 21ST CENTURY ENERGY INC PATRIOT RESTORATIONS LLC	888 908	541
285	10*47051.073.3	W	9-7-3.1	TRIENERGY HOLDINGS, LLC	878	330
286 287	10°15608	X	9-7-3.1	CHARLES R HAGEDORN JR GOODNIGHT ARNIE ET UX	777	423 59
288		Y	9-5-1	SAMPSON TERRY LET LIX	852	35
289		2	9-5-3 9-5-3	WAYT LAWRENCE ALLEN - SFX KIDD BEATRICE ANN - SFX	687 687	23.
291		AA	9-5-4.1	GORBY IVAN F - SFX	695	52
292		AA.	9-5-4.1	GONTA ADA HAZEL - SFX RAJU PATSY JO - SFX	695	18.
294		AA	9-5-4.1	SCHIEFER STEPHANIE LET VIR - SFX	885	32
296		AA	9-5-4.1	GORBY JOHN E - SFX DAKAN JOSEPH D - SFX	695 695	52
297		AA	9-5-4.1	STORCH JEAN A AIF JOHN HERMAN STORCH - SFX	877 604	21
298		AA	9-5-4.1 9-5-4.1	GAST KAREN S - SFX LEADBETTER ROBERT A ET UX - SFX	694 885	32
300	10*15481	BB	9-5-4	DEAN P RIGBY AND SUSAN RIGBY	908	19
301	10*15482 10*15686	BB	9-5-4	SUSAN NELSON JOHN OMER BOLTZ	908	16
303	10*15750	BB	9-5-4	SANDRAK TRULL	908	22
304	10*16058 10*16118	BB	9-5-4	MATTIE RUTH JACKSON PRESCOTT RUBY RIDDLE JACKSON	908	23
306	10*16383	88	9-5-4	ROBERT STEPHEN DRIGGERS	908	22
307	10*16414 10*16416	88	9-5-4	MARY ELIZABETH DRIGGERS CYNTHIA HUDSON	908	20
309	10*16424	BB	9-5-4	ROBERT J RIGBY	908	24
310	10*16448 10*16478	BB	9-5-4	RALPH LAND JUANITA L CRIM MARION LAND EMILY CAMPBELL	908	58
312	10*16514	88	9-5-4	ALEX R CAMPBELL & JOYCE A CAMPBELL	908	24
313	10*16515 10*16516	88	9-5-4	ANNA MARIE JACKSON WILSON ANDREW JACKSON	908	25
315	10*16545 10*16662	88	9-5-4	ROBERT G FOUNDS AND ELLEN FOUNDS RICHARD THOMAS MIMS & VICKIE J MIMS	908	26
317	10*16666	88	9-5-4	MICHAEL P PYLE	908	25
318	10*16667 10*16668	88	9-5-4	CHARLES FAND GAIL ANN PYLE JACK I AND MERRILEE ANN PYLE	908	26
320	10*16669	BS	9-5-4	JOHN 5 AND PATRICIA'S DADO	908	26
321	10*16686 10*16688	BB	9-5-4	CHERYLE M TRACEY SHERRYL PYLE BAIR	927	49
323	10*16689	BB	9-5-4	JOHN C FOUNDS	927	47
324	10*16690 10*16720	BB BB	9-5-4	RICARDO ORTIZ DONNA EJAINE BRASKETT	921	15
326	10*16738	88	9-5-4	CHARLES A RINE AND RUTH K RINE	908	27
327	10*16747 10*16787	BB	9-5-4	WILLIAM DALE BRASKETT HERBERT BRIAN AND DONNA DRU CAMPBELL	921	96
329	10*16798	BB	9-5-4	PATRICK A RANKIN AND ROBIN A RANKIN	921	36
330	10*16800 10*16802	88	9-5-4	JAMES KENNETH JACKSON AND JULIE JACKSON CHRISTOPHER AND TAMMY RICHARDSON	921	49
332	10*16804	BB	9-5-4	WILLIAM N AND SHERRY D TAYLOR	921	51
333	10*16827 10*16806	88	9-5-4 9-5-4	DWIGHT D & MELODY G ANDERSON VIRGINIA WHITMAN TRUST DTD 7-25-1984 JON WHITMAN TRUSTEE	912 921	52
335	10*16807	88	9-5-4	DAVID TULLER AND SUSAN STORTS TULLER	921	51
336 337	10*16808 10*16815	5B 8B	9-5-4 9-5-4	MICHAEL LORTIZ HAROLD W PYLE	921 921	34
338	10*16819	BB	9-5-4	TERESA ORTIZ BIGGS	921	14
339 340	10*16821 10*16836	BB	9-5-4 9-5-4	SHEILA BRASKETT WEICHEY RICK A AND LENORE A STORTS	921 921	50
341	10*16837	88	9-5-4	TERRY LAND THELMA A POFF ROBERT G FUNARI	927	47
342	10*16838 10*16839	88	9-5-4 9-5-4	JAMES B FOUNDS AND LYNN M MOWERY	921	7
344 345	10*16863 10*16868	88	9-5-4 9-5-4	TINA MOORE MICHAEL W STORTS AND JESSICA M STORTS	921 921	33
346	10*16879	BB	9-5-4	MARK E AND LESLEY A STORTS	921	50
347 348	10*16880 10*16902	88	9-5-4 9-5-4	BEVERLY ANN STORTS MARY BARCAW DUKE	921 921	49
349	10*16962	88	9-5-4	DENNIS P AND BARBARA EZELL FLORY	921	71
350	10*16976 10*16977	BB	9-5-4	LESTER G AND CONSTANCE B NICKOLSON JEREMY COCHENOUR	921 921	34
352	10*16987	88	9-5-4	LAURIE EZELL PERRY	921	35
353 354	10*16989	BB	9-5-4 9-5-4	BRITTANY RICHARDSON MARYELLEN FOUNDS AND LAUREN FOUNDS	916 921	73
355	10*16996	BB	9-5-4	THOMAS RANKIN	917	7
356 357	10*17130 10*17155	88	9-5-4	CINDY L BARGER JESSE LEON JR AND TERESA GAIL EZELLE	921 921	13
358	10*17156	68	9-5-4	HENRI NELL JACKSON KENT BARNES	921	13
359	10*17157 10*17198	BB	9-5-4 9-5-4	THOMAS G AND DIANE W BAYLESS	921 921	36
361	10*17705	88	9-5-4	SANDRA JEAN WILSON	921	52
362 363	10*17208 10*17274	96 86	9-5-4 9-5-4	PATRICK S GALLAGHER AND JOYCE ANN FOUNDS DAVID H WILSON	921 921	47
364	10*17275	88	9-5-4	JOHN R REEVES AND MONA G REEVES	921	37
365 366	10*17276 10*17278	88	9-5-4 9-5-4	BERTHA EZELL WYATT MICHAEL L EZELLE	921 921	52
367	10*17339	88	9-5-4	JOSEPH W FOUNDS	921	7
368 369	10*17577 10*17416	BB	9-5-4	MILTON HOWARD EZELLE JR AND ELIZABETH A EZELLE ANDREW M ORTIZ	921 921	34
370	10*17438	88	9-5-4	DENNIS M WILSON	921	47
371	10*17440 10*17441	BB BB	9-5-4 9-5-4	KENDRA WALISA RALPH J WILSON	927 921	48
373	10*17442	88	9-5-4	SHANE ALLEN AND MENDY JEAN ALLEN	921	13
375	10*17443 10*17444	88	9-5-4	MICHELLE MORROW-BACK KELLY FOUNDS CAMPBELL	921 921	33
376	10*17449	88	9-5-4	PINILIS I BLAKE	921	15 48
377	10*17482	118	9/5/4	TERESA EZELLE RALYA AND DAVID L RALYA	927	1

No. IL	ease Name or No.	Tag	Parcel	Grantor, Lessor, etc Continued	Deed Bo	ok/Page
379	10*17484	BB.	9-5-4	NELDA S JACKSON	921	330
380	10*17485	88	9-5-4	MARGIE ANN JACKSON ROBBINS GRAHAM	921	91
381	10*17526	BB	9.5-4	JEFFREY L REEVES AND JODY L REEVES	971	370
382	10*17527	BB	9-5-4	JAMES MICHAEL EZELL AND LUCILLE D EZELL	921	311
383	10*17538	88	9-5-4	CHERYL RANKIN-KING	952	160
384	10*17552	86	9-5-4	JOHN BEVACQUA AND PATRICIA A BEVACQUA	921	144
385	10*17554	98	9-5-4	MICHAELT RANKIN	921	361
386	10*17561	BB	9.5-4	ROGER L TYRELL AND KATHRYN L TYRELL	921	519
187	10*17564	88	9-5-4	JAMES RONALD NICKOLSON AND TRACEY E NICKOLSON	921	340
338	10*17565	88	9-5-4	JESSE ALLEN JACKSON AND EUZABETH D JACKSON	921	327
389	10*17566	86	9-5-4	NATHAN P ERDOSSY AND BARBARA T ERDOSSY	921	108
390	10*17588	88	9-5-4	JAMES M JACKSON	921	325
391	10*17589	80	9-5-4	MARY CHRISTINE MCKENNA	921	332
392	10*17744	88	9.5-4	SAM PRESLEY EZELL	921	116
393	10*17744	88	9-5-4	SAM PRESIEY EZELL	921	116
394	10*19524	BB	9-5-4	THE ESTATE OF AGNES IRENE EZELL CLARK BY DAVID M EDWARDS, EXECUTOR	942	633
395	10*19692	BB	9-5-4	KENDRA WALISA	924	484
396	10*19693	BB	9-5-4	MARIO R FUNARI AIF ROBERT G FUNARI	936	143
397	10*19695	68	9-5-4	VIRGINIA P FOUNDS KASSERMAN ET	944	333
398	10*19939	BB	9-5-4	ROBERT / MILLS & SHERRA SUE MILLS	949	212
399	1D*21274	98	9-5-4	GEORGE M GONTA JR	939	247
400	10*21275	BB	9-5-4	JANICE M GONTA GAVALIK	939	251
-	10*47051.223.15	86	9-5-4	LARRY D TAUNT AND NANCY L TAUNT	908	14
	10*47051.223.20	BB	9-5-4	BARBARA A BUZZARD	908	24
-	10*47051.223.21	BS	9-5-4	GARY T WARD AND SHARON D WARD	908	19
-	10*47051.223.24	BB	9-5-4	JO DEEK DAVIS	908	136
405	10*47051,223,25	88	9-5-4	JOANNE WELCH	908	14
406	10*47051,223.26	BB	9-5-4	WENDY L SMARKEL	908	69
-	10+47051,223,27	BB	9-5-4	TIMI J HOBBS	908	27
-	10*47051,223.30	88	9-5-4	LAURIE DRIGGERS MANDERSON	908	16
100	10*47051.223.33	88	9-5-4	NANCY CIAFFAGLIONE HOUSLEY	908	18
-	10*47051,223,35	88	9-5-4	DEBRA L CIAFFAGUONE	908	193
411	10*47051.223.6	BR	9-5-4	JOSHUA RINE AND REBECCA RINE	907	63
412	10*17983	BB	9-5-4	HOLLY SUE CUTHBERT	925	386
413	10*18021	BB	9-5-4	CHRISTOPHER A HANIFAN AND JACKIE F HANIFAN	927	26
414	10*18022	88	9-5-4	DALE P WARD AND CYNTHIA I WARD	927	26

FILE NO. 8654P16HUR4.dwg HEAVEN HILL 3N-16HU REV6

JUNE 20

REVISED 10/23/19, 03/25/20, 07/08/20

OPERATORS WELL NO.

HEAVEN HILL 3N-16HU

WELL NO. STATE

API

COUNTY

PERMIT



STATE OF WEST VIRGINIA DIVISION OF ENVIRONMENTAL PROTECTION OFFICE OF OIL AND GAS



WELL OPERATOR TUG HILL OPERATING, LLC

ADDRESS 1320 SOUTH UNIVERSITY DRIVE, SUITE 500

FORT WORTH, TX 76107

DESIGNATED AGENT

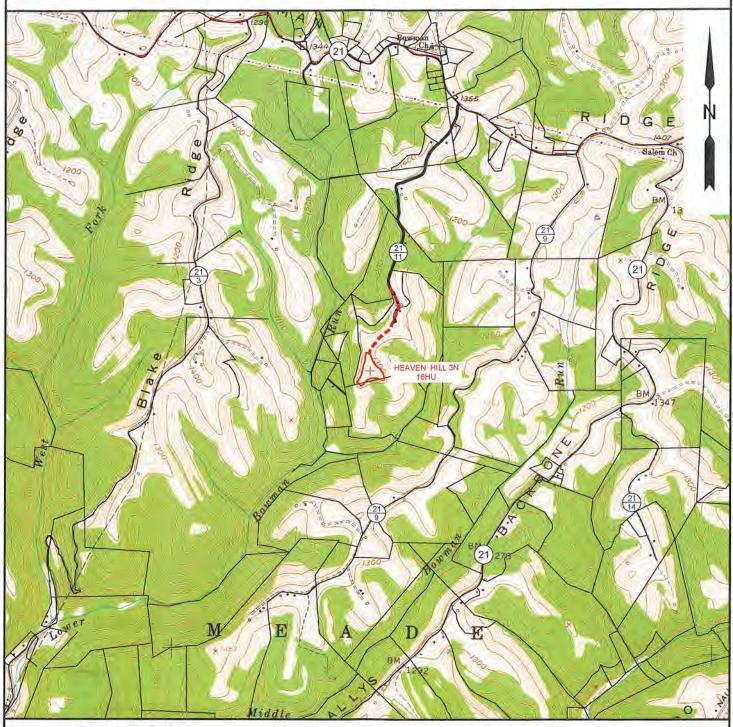
DIANNA STAMPER CT CORPORATION SYSTEM

ADDRESS 5400 D BIG TYLER ROAD CHARLESTON, WV 25313

WW-9

PROPOSED HEAVEN HILL 3N - 16HU

SUPPLEMENT PG. 2



NOTE: CLOSEST WATER PURVEYOR CITY OF CAMERON - FRANK WALKER RESERVOIR CAMDEN, WV LAT: 39.829865 LON: -80.573724

LOCATED: N 77°44'18" E AT 34,474.56' FROM THE CENTER OF HEAVEN HILL 3N WELL PAD LOCATION.



1	TOPO SI	ECTION:	OPERATOR:			
	GLEN EAS	STON 7.5'	PREPARED FOR: TUG HILL OPERATING, LLC 380 SOUTHPOINTE BLVD			
	COUNTY	DISTRICT				
	MARSHALL	MEADE	SUITE 200 CANONSBURG	, PA 15317		
4	DRAWN BY	JOB NO.	DATE	SCALE		
4	KGM	8654	06/21/2019	1" - 2000'		



WW-6A1 (5/13)

Heaven	Hill	3N-16HU
	Heaven	Heaven Hill

INFORMATION SUPPLIED UNDER WEST VIRGINIA CODE Chapter 22, Article 6A, Section 5(a)(5) IN LIEU OF FILING LEASE(S) AND OTHER CONTINUING CONTRACT(S)

Under the oath required to make the verification on page 1 of this Notice and Application, I depose and say that I am the person who signed the Notice and Application for the Applicant, and that —

- (1) the tract of land is the same tract described in this Application, partly or wholly depicted in the accompanying plat, and described in the Construction and Reclamation Plan;
- (2) the parties and recordation data (if recorded) for lease(s) or other continuing contract(s) by which the Applicant claims the right to extract, produce or market the oil or gas are as follows:

Lease Name or Number

Grantor, Lessor, etc.

Grantee, Lessee, etc.

Royalty

Book/Page

*See attached pages

*Co-tenancy utilization — At least 7 mineral owners in tract. At least 75% of the royalty owners have executed a lease on the tract. The interests of the remaining co-tenants were acquired pursuant to the Co-tenancy Modernization and Majority Protection Act.

Acknowledgement of Possible Permitting/Approval In Addition to the Office of Oil and Gas

The permit applicant for the proposed well work addressed in this application hereby acknowledges the possibility of the need for permits and/or approvals from local, state, or federal entities in addition to the DEP, Office of Oil and Gas, including but not limited to the following:

- WV Division of Water and Waste Management
- WV Division of Natural Resources WV Division of Highways
- U.S. Army Corps of Engineers
- U.S. Fish and Wildlife Service
- County Floodplain Coordinator

The applicant further acknowledges that any Office of Oil and Gas permit in no way overrides, replaces, or nullifies the need for other permits/approvals that may be necessary and further affirms that all needed permits/approvals should be acquired from the appropriate authority before the affected activity is initiated.

Well Operator: Tug Hill Operating, LLC

By:

Amy L. Miller Anul Shill

Its:

Permitting Specialist - Appalachia Region

WW-6A1
(5/13)

Operator's	Well No.	Heaven Hill 3N-16HU	

INFORMATION SUPPLIED UNDER WEST VIRGINIA CODE Chapter 22, Article 6A, Section 5(a)(5) IN LIEU OF FILING LEASE(S) AND OTHER CONTINUING CONTRACT(S)

Under the oath required to make the verification on page 1 of this Notice and Application, I depose and say that I am the person who signed the Notice and Application for the Applicant, and that –

- (1) the tract of land is the same tract described in this Application, partly or wholly depicted in the accompanying plat, and described in the Construction and Reclamation Plan;
- (2) the parties and recordation data (if recorded) for lease(s) or other continuing contract(s) by which the Applicant claims the right to extract, produce or market the oil or gas are as follows:

Lease Name or				
Number	Grantor, Lessor, etc.	Grantee, Lessee, etc.	Royalty	Book/Page

*See attached pages

Acknowledgement of Possible Permitting/Approval In Addition to the Office of Oil and Gas

The permit applicant for the proposed well work addressed in this application hereby acknowledges the possibility of the need for permits and/or approvals from local, state, or federal entities in addition to the DEP, Office of Oil and Gas, including but not limited to the following:

- WV Division of Water and Waste Management
- WV Division of Natural Resources WV Division of Highways
- U.S. Army Corps of Engineers
- U.S. Fish and Wildlife Service
- County Floodplain Coordinator

The applicant further acknowledges that any Office of Oil and Gas permit in no way overrides, replaces, or nullifies the need for other permits/approvals that may be necessary and further affirms that all needed permits/approvals should be acquired from the appropriate authority before the affected activity is initiated.

RECEIVED Office of Oil and Gas	Well Operator:	Tug Hill Operating, LLC
	By:	Amy L. Miller
	Its:	Permitting Specialist - Appalachia Region
mand in a cons		

-N 1 4 2020

Common C	RECEIVED	-										
Pariel Telegrament Teleg	Exploration LLC: 36/148	N/A	N/A	N/A	384	852	1/8+	CHEVRON USA INC	LAWRENCE W STIRLING	 9-7-22	10*15625	
The control of the control lesson file Common l	Exploration LLC: 36/148	N/A	N/A	N/A	213	847	1/8+	CHEVRON USA INC	RONALD A ZEHNDER	9-7-22	10*15624	
Design D	Exploration LLC: 36/148	N/A	N/A	N/A	473	847	1/8+		SUSAN JANE WHEELER	9-7-22	10*15623	
	Exploration LLC: 36/148 Chevron HSA Inc. to Tug Hill	N/A	N/A	N/A	351	840	1/8+		JAY LEROY RINE	9-7-22	10*15622	
ACCORDINATION: Table Table Gamator, Lessor, Rec. Royalty Deed Bood/Prage Acalgament Acal	Exploration LLC: 36/148 Chaves 118A has to Tue Hill	N/A	N/A	N/A	325	840	1/8+	CHEVRON USA INC	KATHERINE A STALNAKER	9-7-22	10*15621	
NAM-6A1 Supplement Tag	Exploration LLC: 36/148	N/A	N/A	N/A	319	840	1/8+		GLADYS RUCKMAN	9-7-22	10*15620	
NWA-6A1 Supplement NWA-6A1	Exploration LLC: 36/148	N/A	N/A	N/A	322	840	1/8+	CHEVRON USA INC	SHARON M REYNOLDS	 9-7-22	10*15619	
NWA-6A1 Supplement NWA-6A1	Exploration LLC: 36/148	N/A	N/A	N/A	22	835	1/8+		CHARLES A RINE	9-7-22	10*15618	
NW-6A1 Supplement NW-6A1 Supplement NW-6A1 Supplement Name of Chebron Usa Inc. Royalty Deed Book/Page Assignment Assignment <th colsp<="" td=""><td>Exploration LLC: 36/148</td><td>N/A</td><td>N/A</td><td>N/A</td><td>329</td><td>836</td><td>1/8+</td><td>CHEVRON USA INC</td><td>GLADYS M RINE</td><td>9-7-22</td><td>10*15617</td></th>	<td>Exploration LLC: 36/148</td> <td>N/A</td> <td>N/A</td> <td>N/A</td> <td>329</td> <td>836</td> <td>1/8+</td> <td>CHEVRON USA INC</td> <td>GLADYS M RINE</td> <td>9-7-22</td> <td>10*15617</td>	Exploration LLC: 36/148	N/A	N/A	N/A	329	836	1/8+	CHEVRON USA INC	GLADYS M RINE	9-7-22	10*15617
NW-6A1 Supplement NW-6	Exploration LLC: 36/148	N/A	N/A	N/A	332	836	1/8+	CHEVRON USA INC	PHILLIP C RINE	9-7-22	10*15616	
NAM-6A1 Supplement NAM-6A	Exploration LLC: 36/148	N/A	N/A	N/A	133	837	1/8+	CHEVRON USA INC	PAUL WAYNE RINE	9-7-22	10*15615	
Tag	Chevron USA Inc to Tug Hill Exploration LLC: 36/148	N/A	N/A	N/A	130	837	1/8+		DAVID F RINE	9-7-22	10*15614	
NAME	Chevron USA Inc to Tug Hill Exploration LLC: 36/148	N/A	N/A	N/A	290	836	1/8+	CHEVRON USA INC	THOMAS L STEVENS	9-7-22	10*15613	
NAM-6A1 Supplement Name	Chevron USA Inc to Tug Hill Exploration LLC: 36/148	N/A	N/A	N/A	361	837	1/8+		VERA SHIRLENE & ARTHUR WORKMAN	9-7-22	10*15612	
NW-6A1 Supplement ***********************************	Chevron USA Inc to Tug Hill Exploration LLC: 36/148	N/A	N/A	N/A	437	834	1/8+	CHEVRON USA INC	ROBERT S ZEHNDER	9-7-22	10*15611	
NWW-6A1 Supplement	Chevron USA Inc to Tug Hill Exploration LLC: 36/148	N/A	N/A	N/A	432	834	1/8+	CHEVRON USA INC	SARAH STEVENS	 9-7-22	10*15610	
N/W-6A1 Supplement Lease ID Parcel Tag Grantor, Lessor, Etc. Grantee, Lessee, Etc. Royalty Deed Book/Page Assignment As 10*15557 9-7-30 A RICKY L WHITLATCH ET AL CHEVRON USA INC 1/8+ 780 226 N/A 10*15557 9-7-21 B RICKY L WHITLATCH ET AL CHEVRON USA INC 1/8+ 780 226 N/A 10*15486 9-7-22 C RICHARD NEAL NORRIS AND CAROL NORRIS TH EXPLORATION LLC 1/8+ 905 430 N/A 10*15489 9-7-22 C WILLIAM C RUTAN TH EXPLORATION LLC 1/8+ 905 475 N/A 10*15492 9-7-22 C DONALD T SNODGRASS AND LILA F SNODGRASS TH EXPLORATION LLC 1/8+ 905 473 N/A	Chevron USA Inc to Tug Hill Exploration LLC: 36/148	N/A	N/A	N/A	456	834	1/8+		MICHELLE R WILHELM	9-7-22	10*15609	
A/W-6A1 Supplement Assignment Assignment <th< td=""><td>N/A</td><td>N/A</td><td>N/A</td><td>N/A</td><td>473</td><td>905</td><td>1/8+</td><td>TH EXPLORATION LLC</td><td>HEATHER WHORTON STILLION AND CHRISTOPHER STILLION</td><td>9-7-22</td><td>10*15492</td></th<>	N/A	N/A	N/A	N/A	473	905	1/8+	TH EXPLORATION LLC	HEATHER WHORTON STILLION AND CHRISTOPHER STILLION	9-7-22	10*15492	
N/W-6A1 Supplement Lease ID Parcel Tag Grantor, Lessor, Etc. Grantee, Lessee, Etc. Royalty Deed Book/Page Assignment As 10*15557 9-7-30 A RICKY L WHITLATCH ET AL CHEVRON USA INC 1/8+ 780 226 N/A 10*15557 9-7-21 B RICKY L WHITLATCH ET AL CHEVRON USA INC 1/8+ 780 226 N/A 10*15486 9-7-22 C RICHARD NEAL NORRIS AND CAROL NORRIS TH EXPLORATION LLC 1/8+ 905 430 N/A 10*15487 9-7-22 C WILLIAM C RUTAN TH EXPLORATION LLC 1/8+ 905 475 N/A	N/A	N/A	N/A	N/A	189	915	1/8+	TH EXPLORATION LLC	DONALD T SNODGRASS AND LILA F SNODGRASS	9-7-22	10*15489	
AWW-6A1 Supplement Lease ID Parcel Tag Grantor, Lessor, Etc. Grantee, Lessee, Etc. Royalty Deed Book/Page Assignment As 10*15557 9-7-30 A RICKY L WHITLATCH ET AL CHEVRON USA INC 1/8+ 780 226 N/A 10*15557 9-7-21 B RICKY L WHITLATCH ET AL CHEVRON USA INC 1/8+ 780 226 N/A 10*15557 9-7-21 B RICKY L WHITLATCH ET AL CHEVRON USA INC 1/8+ 780 226 N/A 10*15557 9-7-21 C RICHARD NEAL NORRIS AND CAROL NORRIS TH EXPLORATION LLC 1/8+ 905 430 N/A	N/A	N/A	N/A	N/A	475	905	1/8+	TH EXPLORATION LLC	WILLIAM C RUTAN	9-7-22	10*15487	
Assignment Lease ID Parcel Tag Grantor, Lessor, Etc. Grantee, Lessee, Etc. Royalty Deed Book/Page Assignment As 10*15557 9-7-30 A RICKY L WHITLATCH ET AL CHEVRON USA INC 1/8+ 780 226 N/A	Exploration LLC: 36/148 N/A	N/A	N/A	N/A	226 430	780 905	1/8+	TH EXPLORATION LLC	RICHARD NEAL NORRIS AND CAROL NORRIS	9-7-21	10*15557	
NW-6A1 Supplement Lease ID Parcel Tag Grantor, Lessor, Etc. Grantee, Lessee, Etc. Royalty Deed Book/Page Assignment Assi	Chevron USA Inc to Tug Hill	. 3	. 3	. 3	032	/00	1/07	CHEVRON OSA INC	RICKY LWHITAICH EI AL	9-7-30	10*15557	
WW-6A1 Supplement Lease ID Parcel Tag Grantor, Lessor, Etc. Grantee, Lessee, Etc. Royalty Deed Book/Page Assignment As	Chevron USA Inc to Tug Hill	N/6	N/A	N/A	326	780	1/81	CHEVBON LICA INC	PICKY WHIT ATOLET A	3		
VW-6A1 Supplement	Assignment	Assignment	Assignment	Assignment	k/Page	Deed Boo	Royalty	Grantee, Lessee, Etc.	Grantor, Lessor, Etc.	Parcel	Lease ID	
	<u>aven Hill 3N - 16H</u>	's Well No. <u>He</u>	Operator							pplemei	VW-6A1 Su	

Office of Oil and Gas

7

Operator's Well No. Heaven Hill 3N - 16HU

10*15646	10*15645	10*15644	10*15643	TO TOOT	10*15642	10*15641		10*15640	10*15639		10*15638	10*15637	10*15636	10*15635		10*15634	TO. T2032	10*1500	10*15632	10*15631		10*15630	10*15629	TO TOCO	10*15628	10*15627	10*15626		Lease ID
9-7-22	9-7-22	9-7-22	9-7-22		9-7-22	9-1-22	0 4 3	9-7-22	9-7-22		9-7-22	9-7-22	9-7-22	9-7-22		9-7-22	3-1-22	0 7 22	9-7-22	9-7-22		9-7-22	9-7-22	0 / 1	9-7-22	9-7-22	9-7-22		Parcel
С	C	С	C	1	<u> </u>	(,	C	C		C	n	C	0		Ω	(7	С	C		О	C	,	2	C	0		Tag
JUDITH A CIRONE	KAREN K OLDFIELD	RONALD BEN LAUGHTON	NORMAN G JOHNSON		KENNETH L DAYTON	DENNI W ACION	HENDY W ASTON	EMMA JANE DAVIS A/K/A EMA ASTON	DELLA M BURKEY A/K/A MAXINE ASTON		PAUL J ASTON A/K/A JACK ASTON	DONALD ASTON	JOSEPH ASTON JR BY HIS ATTORNEY-IN-FACT MELVIN J. ASTON	ELLEN L BETTINAZZI		JAMES W DAYTON	NOCELY BY COLLEGE	ROGER W GATTS	MARIAN D JONES	DAVID HEINZEROTH		JANE L HELFER	DANIELLRINE		JENNIEER SEAVER	PAULA R SEAVER	ROBERT J SEAVER		Grantor, Lessor, Etc.
CHEVRON USA INC	CHEVRON USA INC	CHEVRON USA INC	CHEVRON USA INC		CHEVRON USA INC		CHEVRON USA INC	CHEVRON USA INC	CHEVRON USA INC		CHEVRON USA INC	CHEVRON USA INC	CHEVRON USA INC	CHEVRON OSA INC	CHEVIDONI LICA INIC	CHEVRON USA INC		CHEVRON USA INC	CHEVRON USA INC	CHEARON OOM INC	CHEVBONI LICA INIC	CHEVRON USA INC	CHEVRON USA INC		CHEVRON USA INC	CHEVRON USA INC	CHEVRON USA INC		Grantee, Lessee, Etc.
1/8+	1/8+	1/8+	1/8+		1/8+		1/8+	1/8+	1/8+		1/8+	1/8+	1/8+	1/01	1/01	1/8+		1/8+	1/8+	1/01	1/0.	1/8+	1/8+		1/8+	1/8+	1/8+	· i	Royalty
848	854	852	848		852	;	847	848	848		848	848	848	04/	8/17	847		835	835	030	920	836	860		853	853	854	}	Deed Book/Page
428	111	360	363		366		138	271	435		277	274	280	450	106	567		35	38	27.2	210	342	86		272	483	//	1	ok/Page
N/A	N/A	N/A	N/A		N/A		N/A	N/A	N/A		N/A	N/A	N/A	14/2	N/A	N/A		N/A	N/A	N	N/A	N/A	N/A		N/A	N/A	N/A	:	Assignment
N/A	N/A	N/A	N/A		N/A		N/A	N/A	N/A		N/A	N/A	N/A	N/A	N/A	N/A		N/A	N/A	3	2	N/A	N/A		N/A	N/A	N/A		Assignment
N/A	N/A	N/A	N/A		N/A		N/A	N/A	N/A		N/A	N/A	N/A	14/2	N/A	N/A		N/A	N/A	N	N/A	N/A	N/A		N/A	N/A	N/A		Assignment
Exploration LLC: 36/148	Exploration LLC: 36/148 Chevron USA inc. to Tug Hill	Exploration LLC: 36/148	Exploration LLC: 36/148 Chevron USA Inc. to Tug Hill	Chevron USA Inc to Tug Hill	Exploration LLC: 36/148	Chevron USA Inc to Tug Hill	Chevron USA Inc to Tug Hill Exploration LLC: 36/148	Exploration LLC: 36/148	Exploration LLC: 36/148	Chevron USA Inc to Tug Hill	Chevron USA Inc to Tug Hill Exploration LLC: 36/148	Exploration LLC: 36/148	Exploration LLC: 36/148	Chevron LISA Inc. to Tilg Hill	Chevron USA Inc to Tug Hill	Exploration LLC: 36/148	Chevron USA Inc to Tug Hill	Chevron USA Inc to Tug Hill Exploration LLC: 36/148	Exploration LLC: 36/148	Chevron USA Inc to Tug Hill	Chevron USA Inc to Tug Hill	Exploration LLC: 36/148	Exploration LLC: 36/148	Chevron USA Inc to Tug Hill	Chevron USA Inc to Tug Hill Exploration LLC: 36/148	Exploration LLC: 36/148	Chevron USA Inc to Tug Hill	Chevron USA Inc to Tug Hill	Assignment

RECEIVED
Office of Oil and Gas

Operator's Well No. Heaven Hill 3N - 16HU

						2/0:	ווו באו בסומתווסוז בבס	NOBENT WITCH ON AND LINDSKI WITCHTON	-	3-1-22	TO TOOSO
N/A	N/A	N/A	N/A	489	905	1/8+	TH EXPLORATION LIC	BOREST WHOSTON AND HINDSAY WHOSTON	7	0 7 77	10*15600
N/A	N/A	N/A	N/A	491	905	1/8+	TH EXPLORATION LLC	IOHN I EROY BAKER AND CYNTHIA A BAKER		9-7-22	10*15689
N/A	N/A	N/A	N/A	487	905	1/8+	TH EXPLORATION LLC	JOSH GARY AND CHRISTINA M GARY	<u></u>	9-7-22	10*15688
N/A	N/A	N/A	N/A	485	905	1/8+	TH EXPLORATION LLC	ROBERTA JANE CLAYTON	<u>-</u>	9-7-22	10*15680
N/A	N/A	N/A	N/A	481	905	1/8+	TH EXPLORATION LLC	CARA BONAR FREESE AND GEORGE H FREESE	0	9-7-22	10*15679
Exploration LLC: 36/148	N/A	N/A	N/A	595	864	1/8+	CHEVRON USA INC	DIANE B ASTON	C	9-7-22	10*15673
Chevron LISA Inc. to Tilg Hill	N/A	N/A	N/A	635	863	1/8+	CHEVRON USA INC	BRENDA J WHETZEL	0	9-7-22	10*15666
Chevron USA Inc. to Tug Hill											
Exploration LLC: 36/148	N/A	N/A	N/A	343	863	1/8+	CHEVRON USA INC	TERESA A HUGHES	n	9-7-22	10*15664
Chevron USA Inc to Tug Hill						1,0		יים כי כי פוארב מיים ביים ביים ביים ביים ביים ביים ביי	,	27-1-6	TO 1000
Exploration LLC: 36/148	N/A	N/A	N/A	311	863	1/8+	CHEVRON LISA INC	ROV A CONKLE SE AND LORIE A CONKLE	٠ -	9_7_77	10*1553
Chevron USA Inc to Tug Hill			1477		000	7/01	CHEVRON OSA INC	LARRI LEE CONNE	-	9-7-22	700CT OT
Chevron USA Inc to Tug Hill Exploration LLC: 36/148	N/A	N/A	N/A	354	863	1/8+	CHEVRON LICA INC	I ABBY EE CONIX C	·	0 7 22	10*1560
Exploration LLC: 36/148	N/A	N/A	N/A	193	871	1/8+	CHEVRON USA INC	DOUGLAS PAUL HENCEROTH BY HIS AIF	C	9-7-22	10*15660
Chevron USA Inc to Tug Hill											
Exploration LLC: 36/148	N/A	N/A	N/A	190	871	1/8+	CHEVRON USA INC	WILLIAM E DAYTON BY HIS AIF	<u> </u>	9-7-22	10*15659
Chevron USA Inc to Tug Hill								# Manual 1 1 1 2 1 1 1 1 1 1 1 1 1 1 1 1 1 1 1	١,		10000
Exploration LLC: 36/148	N/A	N/A	N/A	324	873	1/8+	CHEVRON USA INC	GIEN MATTHEW I AUGHTON	n	9-7-22	10*15658
Chevron USA Inc to Tug Hill				-		1,0	CHEVICON CONTINC	WANT WANGARE! ACTOM	-	3-1-22	TO TOO?
Exploration LLC: 36/148	N/A	N/A	N/A	283	868	1/8+	CHEVRON LIKA INC	MARY MARGARET ACTON	n	0 7 73	10*10007
Chevron USA Inc to Tug Hill					9	7/01	CHEAVON OBY INC	PALITEMENS	·	9-7-22	OCOCT. OT
Exploration LLC: 36/148	N/A	N/A	N/A	100	867	1/8+	CHEVBONI LISA INIC	DATTY - MYEDS)	2	40*4
Chevron USA Inc to Tug Hill						1/0:	CHENNON	ANNA EMENSON A/N/A ANNIE ASTON		3-1-22	TO TOOOD
Exploration LLC: 36/148	N/A	N/A	N/A	603 —	864	1/8+	CHEVRON LISA INC	ANNA EMERCON A/V/A ANNIE ACTON		0.7.22	10*1555
Chevron USA Inc to Tug Hill						1, 9	000	GLONGE ETTENNIGEN	,	2-1-22	#C0CT
Exploration LLC: 36/148	N/A	N/A	N/A	612	863	1/8+	CHEVRON LISA INC	GEORGE E HENNIGER	<u> </u>	9-7-22	10*15654
Chevron USA Inc to Tug Hill						1/0	CITERIO	LANCENCENCIN	,	2-1-22	TO TOOO
Exploration LLC: 36/148	N/A	N/A	N/A	574	862	1/8+	CHEVRON LISA INC	EMILY M HENCEBOTH	,	0_7_22	10*1555
Chevron USA Inc to Tug Hill				100	000	1,0	CHENKON CON INC	ISAAC NASION A/N/A INC ASION		3-1-22	7C0CT . 0T
Exploration LLC: 36/148	N/A	N/A	N/A	136	886	1/8+	CHEVBONI LISA INIC	ISANO BINSTONI NIVINI NE NSTONI	n	0 4	40* 40° 40° 40° 40° 40° 40° 40° 40° 40° 40°
Chevron USA Inc to Tue Hill	147.5	TAY TO	14/22	8	000	T/8+	CHEVRON USA INC	THOMAS G ASION	<u></u>	9-7-22	10*15651
Exploration LLC: 36/148	N/A	N/A	N / /	8	860)		
Chargon HSA Inc. to True Hill	14/2	N/A	N/A	89	860	1/8+	CHEVRON USA INC	MARY GLADYS KUHN BY ATTORNEY IN FACT CONNIE LYONS	0	9-7-22	10*15650
Chevron USA Inc. to Lug Hill	2			3	}	· i					
Exploration LLC: 36/148	N/A	N/A	N/A	28	858	1/8+	CHEVRON USA INC	MARY JANE DANIEL	С	9-7-22	10*15649
Chevron USA Inc to Tug Hill											- 1
Exploration LLC: 36/148	N/A	N/A	N/A	542	863	1/8+	CHEVRON USA INC	MARTHA CRAWFORD	<u>ი</u>	9-7-22	10*15648
Chevron USA Inc to Tug Hill									,		
Exploration LLC: 36/148	N/A	N/A	N/A	589	861	1/8+	CHEVRON USA INC	KENNETH WENDELL OLDFIELD	Ω	9-7-22	10*15647
Chevron USA Inc to Tug Hill	C	G	7336	N/ rage	Deed book rage	NOYalty	Grantee, Lessee, Etc.	Grantor, Lessor, etc.	lag	Parcel	Co Lease ID
Assignment	Assignment	Assignment	Accionment	t/Dama	Doed Ros	Davielty	ו ווייים וויים ווייים וויים ווייים ווייים ווייים ווייים וויים ווייים וויים ווייים וויים ווייים ווייי		-	,	

RECEIVED
Office of Oil and Gas

:AN 1 4 2020 WV Department of Environmental Protection

Lease ID	Parcel	Tag	Grantor, Lessor, Etc.	Grantee, Lessee, Etc.	Royalty	Deed Book/Page	ok/Page	Assignment	Assignment	Assignment	Assignment
	0 7 77	,	NAORY I OLI KITTEI DEBGEB AND EBEDEBICK IVI KITTEI BERGER	TH FXPI ORATION LLC	1/8+	905	483	N/A	N/A	N/A	N/A
10*15729	9-7-22	0	DONNA KAY ALLEN AND ROGER ALLEN	TH EXPLORATION LLC	1/8+	905	493	N/A	N/A	N/A	N/A
10*15747	9-7-22	0	WILLIAM H BAKER	TH EXPLORATION LLC	1/8+	905	499	N/A	N/A	N/A	N/N
10*15748	9-7-22	0	CAROLYN LEE FUREY AND MARTIN J FUREY	TH EXPLORATION LLC	1/8+	905	495	N/A	N/A	N/A	A/N
10*15749	9-7-22	C	DIANA SMITH KNIGHT	TH EXPLORATION LLC	1/8+	905	497	N/A	N/A	N/A	N/A
10*16019	9-7-22	C	ROGER E GALLAGHER AND CONIE M GALLAGHER	TH EXPLORATION LLC	1/8+	905	503	N/A	N/A	N/A	N/A
10*16029	9-7-22	0	MARTHA ASHWORTH KNIGHT	TH EXPLORATION LLC	1/8+	905	505	N/A	N/A	N/A	N/A
10*16049	9-7-22	С	DANNY SHAWN KERNS AND AMY LYNN KERNS	TH EXPLORATION LLC	1/8+	209	518	N/A	N/A	N/A	N/A
10*16050	9-7-22	0	WILLIAM L GALLAGHER	TH EXPLORATION LLC	1/8+	202	510	N/A	N/A	N/A	N/A
10*16114	9-7-22		ROBERT SANDFORD BLACK AND JOAN BLACK	TH EXPLORATION LLC	1/8+	905	520	N/A	N/A	N/A	N/A
10*16138	9-7-22		LARRY W KUHN AND VICKIE B KUHN, HUSBAND AND WIFE	TH EXPLORATION LLC	1/8+	905	522	N/A	N/A	N/A	N/A
10*16139	9-7-22	0	HUBERT DEAN KUHN AND ANDREA KUHN	TH EXPLORATION LLC	1/8+	905	524	N/A	N/A	N/A	N/A
10*16140	9-7-22	0	ANDY PAUL KUHN	TH EXPLORATION LLC	1/8+	905	526	N/A	N/A	N/A	N/A
10*16141	9-7-22	C	HOWARD L KUHN AND MARY L KUHN	TH EXPLORATION LLC	1/8+	905	528	N/A	N/A	N/A	N/A
10*16177	9-7-22	С	JOSEPHINE BROWN	TH EXPLORATION LLC	1/8+	905	530	N/A	N/A	N/A	N/A
10*16179	9-7-22	С	DANA BERRY COPELAND	TH EXPLORATION LLC	1/8+	905	532	N/A	N/A	N/A	N/A
10*16287	9-7-22	0	CHARLINE M ENGLE AND KEVIN E ENGLE	TH EXPLORATION LLC	1/8+	905	534	N/A	N/A	N/A	N/A
10*16384	9-7-22		CHARLES BERRY	TH EXPLORATION LLC	1/8+	905	508	N/A	N/A	N/A	N/A
10*16473	9-7-22		GAIL L VAUGHN AND LARRY VAUGHN	TH EXPLORATION LLC	1/8+	905	536	N/A	N/A	N/A	N/N
10*16426	9-7-22		RENE J RUTAN	TH EXPLORATION LLC	1/8+	905	538	N/A	N/A	N/A	N/A
10*16440	9-7-22	0	MELANIE C WILKINS AND ROBERT WILKINS	TH EXPLORATION LLC	1/8+	927	462	N/A	N/A	N/A	N/A
10*16513	9-7-22	С	LOWELL D AND JANICE L KNIGHT	TH EXPLORATION LLC	1/8+	927	458	N/A	N/A	N/A	N/A
10*16546	9-7-22	C	WALTER C RINE AND CHERYL A RINE	TH EXPLORATION LLC	1/8+	927	456	N/A	N/A	N/A	N/A
10*16558	9-7-22	0	PAUL BONAR KNIGHT AND SUZANNE L HOPKINS-KNIGHT	TH EXPLORATION LLC	1/8+	92/	460	N/A	N/A	N/A	N/A
10*16820	9-7-22	0	ROBERTA ANN GIBB AND DAVID'S GIBB	TH EXPLORATION LLC	1/8+	927	454	N/A	N/A	N/A	N/A
10*16844	9-7-22		TRACY I AND KEITH W BARNRY	TH EXPLORATION LLC	1/8+	927	452	N/A	N/A	N/A	N/A
10*16896	9-7-22		MARTHA J BLACK	TH EXPLORATION LLC	1/8+	927	450	N/A	N/A	N/A	N/A
10*17365	9-7-22	0	MYSTI JOANNE GOODMAN	TH EXPLORATION LLC	1/8+	927	468	N/A	N/A	N/A	N/A
10*17370	9-7-22	0	KELLY JUNE GOODMAN	TH EXPLORATION LLC	1/8+	927	470	N/A	N/A	N/A	N/A
10*17497	9-7-22	0	SUZANNA DOOLING AND MICHAEL DOOLING	TH EXPLORATION LLC	1/8+	927	464	N/A	N/A	N/A	N/A
10*17584	9-7-22	0	WILLIAM THOMAS BONAR AND MONICA BONAR	TH EXPLORATION LLC	1/8+	927	466	N/A	N/A	N/A	N/A
10*17625	9-7-22	С	CHARLES E BROWN	TH EXPLORATION LLC	1/8+	929	624	N/A	N/A	N/A	N/A
10*18256	9-7-22	C	JEFFREY STEPHEN GOODMAN	TH EXPLORATION LLC	1/8+	929	1	N/A	N/A	N/A	N/A
10*18415	9-7-22	C	CHAD LONGFELLOW	TH EXPLORATION LLC	1/8+	932	575	N/A	N/A	N/A	N/A
10*18514	9-7-22	0	JOHN R BERRY	TH EXPLORATION LLC	1/8+	933	569	N/A	N/A	N/A	N/A
10*18522	9-7-22	С	MARTIN REED BROWN AND DOLORES BROWN	TH EXPLORATION LLC	1/8+	933	558	N/A	N/A	N/A	N/A
10*19391	9-7-22	С	JEFF BERRY AND AMY BERRY	TH EXPLORATION LLC	1/8+	940	340	N/A	N/A	N/A	N/A
10*19406	9-7-22	С	WILLIAM KENT BROWN AND KAYLEEN BROWN	TH EXPLORATION LLC	1/8+	939	289	N/A	N/A	N/A	N/A
			AKBONI DADTICT TENADI E	「! ・ 「くっ!) っ ^ †! う N ! ! う	1/0	000	- ၁	N/A	N/A	2>	Z/2

Operator's Well No. <u>Heaven Hill 3N - 16HU</u>

RECEIVED
Office of Oil and Gas

Operator's Well No. <u>Heaven Hill 3N - 16HU</u>

	_	N/A	N/A	457	904	1/8+	TH EXPLORATION LLC		2	101
N/A	N1/A	N1 / A	.4		,,,,	1/0.	III EXTECUTOR FEC	T CHARLOTTE & HOWINGEL	9-11-/	10*4/051.256.16
N/A	N/A	N/A	N/A	45	506	1/8+	TH EXPLORATION LIC		9-11-/	10.4/021.226.12
N/A	N/A	N/A	N/A	455	904	1/8+	TH EXPLORATION LLC		0117	10*47051.256.15
N/A	N/A	N/A	N/A	43	905	1/8+	TH EXPLORATION LLC		9-11-7	10*47051 256 14
N/A	N/A	N/A	N/A	41	905	1/8+	TH EXPLORATION LLC	F WILLIAM W CRAIG	9-11-7	10*47051.256.13
N/A	N/A	N/A	N/A	39	905	1/8+	TH EXPLORATION LLC	F STEVEN A BOHRER	9-11-7	10*47051.256.12
N/A	N/A	N/A	N/A	37	905	1/8+	TH EXPLORATION LLC	F JOHN L MASON	9-11-7	10*47051.256.11
N/A	N/A	N/A	N/A	35	905	1/8+	TH EXPLORATION LLC	F GRACE LAURA BONAR	9-11-7	10*47051.256.10
N/A	N/A	N/A	N/A	33	905	1/8+	TH EXPLORATION LLC	F WANDA MASON SUNSHINE	9-11-7	10*47051.256.9
N/A	N/A	N/A	N/A	31	905	1/8+	TH EXPLORATION LLC	F PAMELA ANN MASON	9-11-7	10*47051.256.8
N/A	N/A	N/A	N/A	29	905	1/8+	TH EXPLORATION LLC	F MARILYN SUE BUMER	9-11-7	10*47051.256.7
N/A	N/A	N/A	N/A	145	881	1/8+	TH EXPLORATION LLC	F BRENDA J WHETZEL	9-11-7	10*47051.256.1
N/A	N/A	N/A	N/A	235	919	1/8+	TH EXPLORATION LLC	F DEZRAY METCALF	9-11-7	10*17507
N/A	N/A	N/A	N/A	239	919	1/8+	TH EXPLORATION LLC	F CHASKIA F HARRIS AND JAMES M HARRIS	9-11-7	10*17506
N/A	N/A	N/A	N/A	241	919	1/8+	TH EXPLORATION LLC	F DILLON PITSENBARGER	9-11-7	10*17415
N/A	N/A	N/A	N/A	327	925	1/8+	TH EXPLORATION LLC	F CAROL RIGGLE PARSLEY AND JAMES DENNIS PARSLEY	9-11-7	10*16247
N/A	N/A	N/A	N/A	105	933	1/8+	TH EXPLORATION LLC	F ISAIAH BENNETT	9-11-7	10*16121
N/A	N/A	N/A	N/A	329	925	1/8+	TH EXPLORATION LLC	F EARL W HARRIS	9-11-7	10*16115
N/A	N/A	N/A	N/A	325	925	1/8+	TH EXPLORATION LLC	F TOMMY BONAR AND TANYA S BONAR	9-11-7	10*16021
N/A	N/A	N/A	N/A	478	921	1/8+	TH EXPLORATION LLC		9-11-7	10*15746
N/A	N/A	N/A	N/A	628	904	1/8+	TH EXPLORATION LLC		9-7-23	10*47051.256.24
N/A	N/A	N/A	N/A	556	913	1/8+	TH EXPLORATION LLC		9-7-23	10*47051.256.23
N/A	N/A	N/A	N/A	581	913	1/8+	TH EXPLORATION LLC		9-7-23	10*47051.256.22
N/A	N/A	N/A	N/A	626	904	1/8+	TH EXPLORATION LLC		9-7-23	10*47051.256.21
N/A	N/A	N/A	N/A	209	907	1/8+	TH EXPLORATION LLC		9-7-23	10*47051.256.20
N/A	N/A	N/A	N/A	207	907	1/8+	TH EXPLORATION LLC	E MICHAEL DAVID PYLES AND CYNTHIA A PYLES	9-7-23	10*47051.256.19
N/A	N/A	N/A	N/A	522	913	1/8+	TH EXPLORATION LLC		9-7-23	10*47051.256.18
N/A	N/A	N/A	N/A	457	904	1/8+	TH EXPLORATION LLC		9-7-23	10*47051.256.17
N/A	N/A	N/A	N/A	45	905	1/8+	TH EXPLORATION LLC	E CHARLOTTE B HUMMELL	9-7-23	10*47051.256.16
N/A	N/A	N/A	N/A	455	904	1/8+	TH EXPLORATION LLC		9-7-23	10*47051.256.15
N/A	N/A	N/A	N/A	43	905	1/8+	TH EXPLORATION LLC		9-7-23	10*47051.256.14
N/A	N/A	N/A	N/A	41	905	1/8+	TH EXPLORATION LLC	E WILLIAM W CRAIG	9-7-23	10*47051.256.13
N/A	N/A	N/A	N/A	39	905	1/8+	TH EXPLORATION LLC		9-7-23	10*47051.256.12
N/A	N/A	N/A	N/A	37	905	1/8+	TH EXPLORATION LLC		9-7-23	10*47051.256.11
N/A	N/A	N/A	N/A	35	905	1/8+	TH EXPLORATION LLC		9-7-23	10*47051.256.10
N/A	N/A	N/A	N/A	33	905	1/8+	TH EXPLORATION LLC		9-7-23	. 10*47051.256.9
N/A	N/A	N/A	N/A	31	905	1/8+	TH EXPLORATION LLC		9-7-23	40*47051.256.8
N/A	N/A	N/A	N/A	29	905	1/8+	TH EXPLORATION LLC		9-7-23	10*47051.256.7
N/A	N/A	N/A	N/A	145	881	1/8+	TH EXPLORATION LLC		9-7-23	10*47051.256.1
N/A	N/A	N/A	N/A	235	919	1/8+	TH EXPLORATION LLC		9-7-23	7 (mg 10*17507
N/A	N/A	N/A	N/A	239	919	1/8+	TH EXPLORATION LLC		9-7-23	10*17506
N/A	N/A	N/A	N/A	241	919 241	1/8+	TH EXPLORATION LLC		9-7-23	10*17415
N/A	N/A	N/A	N/A	327	925	1/8+	TH EXPLORATION LLC	\perp		10*16247
Assignment	Assignment	Assignment	Assignment	ok/Page	Deed Bo	Royalty	Grantee, Lessee, Etc.	Tag Grantor, Lessor, Etc.	Parcel	े lease ID

RECEIVED
Office of Oil and Gas

WV Department of Environmental Protection

ئد

WW-6A1 Supplement

Operator's Well No. Heaven Hill 3N - 16HU

RECEIVED									3-7-	02001.01
N/A	N/A	N/A	N/A	464	905	1/8+	TH EXPLORATION LLC	-	0.7.	10*16020
N/A	N/A	N/A	N/A	456	905	1/8+	TH EXPLORATION LLC	_	9-7-	10*15721
N/A	N/A	N/A	N/A	458	905	1/8+	TH EXPLORATION LLC	_	9-7-	10*15720
Exploration LLC: 36/148		N/A	N/A	351	850	1/8+	CHEVRON USA INC	9-7-20 J KEVIN E MCGILTON AND TERESA E MCGILTON	9-7-	10*15667
Exploration LLC: 36/148 Chevron LISA Inc to Tijg Hill	N/A	N/A	N/A	351	850	1/8+	CHEVRON USA INC	9-7-19 I KEVIN E MCGILTON AND TERESA E MCGILTON	9-7-	10*15667
Chevron USA Inc to Tug Hill									_	
N/A	N/A	N/A	N/A	530	882	1/8+	TH EXPLORATION LLC	I	+	10*47051.256.5
N/A	N/A	N/A	N/A	151	881	1/8+	TH EXPLORATION LLC	ェ	+	10*47051.256.4
N/A	N/A	N/A	N/A	148	881	1/8+	TH EXPLORATION LLC	エ	+	10*47051.256.3
N/A	N/A	N/A	N/A	299	879	1/8+	TH EXPLORATION LLC	Ξ	\dashv	10*47051.256.2
N/A	N/A	N/A	N/A	145	881	1/8+	TH EXPLORATION LLC	I	\dashv	10*47051.256.1
Exploration LLC: 36/148		N/A	N/A	604	861	1/8+	CHEVRON USA INC	9-11-6.1 H NAOMI HUPP	9-11-	10*15672
Charge HEA Insta Time Hill		14/0	14/27	7/1	100	1/07	CHEVRON O.S.A. INC.	9-11-6.1 H JUDALENE K COLLUMS	9-11-	10*15671
Chevron USA Inc to Tug Hill Exploration LLC: 36/148	N/A	N/A	N/A	571	861	1/8+	CHENDON II S V INIC	=		
Exploration LLC: 36/148	N/A	N/A	N/A	577	861	1/8+	CHEVRON U.S.A. INC.	9-11-6.1 H GARY M BONAR AND ELLEN L BONAR	9-11-	10*15670
Chausan IISA Inc to Tug Uill						1		A-TT-0-T LI EINIMIN CALLIEUTINE AMOUNDON	-TT-E	GOOCT OT
Chevron USA Inc to Tug Hill Exploration LLC: 36/148	N/A	N/A	N/A	586	861	1/8+	CHEVRON LLS.A. INC.	С.	_	10*1500
N/A	N/A	N/A	N/A	530	882	1/8+	TH EXPLORATION LLC	G	+	10*47051.256.5
N/A	N/A	N/A	N/A	151	881	1/8+	TH EXPLORATION LLC	G	+	10*47051.256.4
N/A	N/A	N/A	N/A	148	881	1/8+	TH EXPLORATION LLC	G	-	10*47051.256.3
N/A	N/A	N/A	N/A	299	879	1/8+	TH EXPLORATION LLC	G	\dashv	10*47051.256.2
Exploration LLC: 36/148		N/A	N/A	604	861	1/8+	CHEVRON USA INC	9-11-6.2 G NAOMI HUPP	9-11-	10*15672
Chevron USA Inc to Tug Hill								,		1007
Chevron USA Inc to Tug Hill Exploration LLC: 36/148	N/A	N/A	N/A	571	861	1/8+	CHEVRON U.S.A. INC.	11-6 2 G HUDALENE K COLLUMS	9-11-6.2	10*15671
Exploration LLC: 36/148	N/A	N/A	N/A	577	861	1/8+	CHEVRON U.S.A. INC.	9-11-6.2 G GARY M BONAR AND ELLEN L BONAR	9-11-	10*15670
Chevron USA Inc to Tug Hill										
Exploration LLC: 36/148	N/A	N/A	N/A	586	861	1/8+	CHEVRON U.S.A. INC.	11-6.2 G EMMA CATHERINE ANDERSON	9-11-6.2	10*15669
Chevron USA Inc to Tug Hill										10 10000
Exploration LLC: 36/148	30/461	USA Inc: 30/427	Properties Inc: 21/565	561	677	1/8+	CHESAPEAKE APPALACHIA LLC	111-6.2 G WILLIAM F KERNS AND JULIE A KERNS	9-11-6.2	10*15560
Chevron USA Inc to Tug Hill	LLC to Chevron USA Inc:	Properties Inc to Chevron	LLC to Statoil USA Onshore			•				
	Chesapeake Appalachia	Statoil USA Onshore	Chesapeake Appalachia				-			E.
N/A	N/A	N/A	N/A	628	904	1/8+	TH EXPLORATION LLC	TI		1 p *47051.256.24
N/A	N/A	N/A	N/A	556	913	1/8+	TH EXPLORATION LLC	F		10*47051.256.23
N/A	N/A	N/A	N/A	581	913	1/8+	TH EXPLORATION LLC	71	\dashv	10*47051.256.22
N/A	N/A	N/A	N/A	626	904	1/8+	TH EXPLORATION LLC	Ţ	+	10*47051.256.21
N/A	N/A	N/A	N/A	209	907	1/8+	TH EXPLORATION LLC	F	+	10*47051.256.20
N/A	N/A	N/A	N/A	207	907	1/8+	TH EXPLORATION LLC	-	\dashv	10*47051.256.19
N/A	N/A	N/A	N/A	522	913	1/8+	TH EXPLORATION LLC	F	$\frac{1}{1}$	10*47051.256.18
Assignment	Assignment	Assignment	Assignment	Deed Book/Page	Deed Bo	Royalty	Grantee, Lessee, Etc.	arcel Tag Grantor, Lessor, Etc.	Parcel	ি Lease ID

Office of Oil and Gas

Operator's Well No. Heaven Hill 3N - 16HU

1/8+ 905 466 N/A	N/A	N/A	N/A	N/A	312	929	1/8+	TH EXPLORATION LLC	KEVIN R DURBIN AND KRISTA A DURBIN	Z N	9-7-17	10*16852
Grandy Lasoy, REC. Colore	N/A	N/A	N/A	N/A	454	905	1/8+	TH EXPLORATION LLC		i i	9-7-17	10*16413
GORAND, HOST, HOST, AND STEPHEN PARKINS	N/A	N/A	N/A	N/A	452	905	1/8+	TH EXPLORATION LLC			9-7-17	10*16412
GORMAN, LANS STEPHEN PARKINS	N/A	N/A	N/A	N/A	468	905	1/8+	TH EXPLORATION LLC			9-7-17	10*16289
ROSEMAN PARMIS AND STEPHAN PARKINS	N/A	N/A	N/A	N/A	466	905	1/8+	TH EXPLORATION LLC			9-7-17	10*16053
ROSENAM PARINAS NOTEPHEN PARKINS	N/A	N/A	N/A	N/A	462	905	1/8+	TH EXPLORATION LLC			9-7-17	10*16051
ROSEMANY PARKINS CHARMENS CHARMENS CHARMEN, LECK MORINY Debt DOMO/Page ASSIGNMENT	N/A	N/A	N/A	N/A	460	905	1/8+	TH EXPLORATION LLC			9-7-17	10*16028
ROSEMANY PRAKTIKE AND STEPHEN PARKINS	N/A	N/A	N/A	N/A	464	905	1/8+	TH EXPLORATION LLC			9-7-17	10*16020
GRANKA_LESON_FEEL. ASSISTMENT ASSISTME	N/A	N/A	N/A	N/A	456	905	1/8+	TH EXPLORATION LLC			9-7-17	10*15721
ROSIANDA, LESSON, ERC. HORININ HORININAN HORIN	N/A	N/A	N/A	N/A	458	905	1/8+	TH EXPLORATION LLC			9-7-17	10*15720
ROSHAND, KENDER, REC. GRANDE, KENDER CHARLESSEE, ELC. KONJANY DREED BOOK/PRIE CHARLESSEE, ELC.	Exploration LLC: 36/148	N/A	N/A	N/A	351	850	1/8+	CHEVRON USA INC			9-7-17	10*15667
ROSEMAN PARINIS AND STEPHEN PARKINS	Chevron USA Inc to Tug Hill										1401.70	TO TOOO!
GRANDS, LESON, ERC. HOSPITCH	Chevron USA Inc to Tug Hill Exploration LLC: 36/148	N/A	N/A	N/A	226	780	1/8+	CHEVRON USA INC			NOT ASSD	10*15557
Grandor, Jessor, Rec. Rosember Rosembe	N/A	N/A	N/A	N/A	644	961	1/8+	TH EXPLORATION LLC			9-7-2	10*23272
Grantor, Lessor, Etc. Grantor, Etc	N/A	N/A	N/A	N/A	155	905	1/8+	TH EXPLORATION LLC	CNX GAS COMPANY LLC	-	9-7-2	10*16471
Grantor, Lessor, Rtc. Assignment As	N/A	N/A	N/A	N/A	314	929	1/8+	TH EXPLORATION LLC			9-7-18	10*17622
Granto, Lessop, Etc. Hoyatiny Deed Book, Page Assignment Ass	N/A	N/A	N/A	N/A	312	929	1/8+	TH EXPLORATION LLC			9-7-18	10*16852
Grantor, Lessor, Rec. Hopatin Deed Book/Page Assignment Assi	N/A	N/A	N/A	N/A	454	905	1/8+	TH EXPLORATION LLC			9-7-18	10*16413
Grandor, Lessor, Etc. Grandor, Lessor, Etc. Grandor, Lessor, Etc. ROyalty Dubbo dox/Page Assignment Assignme	N/A	N/A	N/A	N/A	452	905	1/8+	TH EXPLORATION LLC			9-7-18	10*16412
Grantor, Lessor, Etc. Hopatry Deed Book/Page Assignment Action	N/A	N/A	N/A	N/A	468	905	1/8+	TH EXPLORATION LLC			9-7-18	10*16289
Grantor, Lessov, Etc. Grantor, Lessov, Etc. Royality Deed Book/Page Assignment Assignment ROSEMARY PARKINS AND STEPHEN PARKINS TH EXPLORATION LLC 1/8+ 905 460 N/A N/A N/A DONNA, JEAN SNIDER AND DAVID SINDER TH EXPLORATION LLC 1/8+ 905 460 N/A N/A N/A GARY D HINERMAN AND JUDY ANN HINERMAN TH EXPLORATION LLC 1/8+ 905 466 N/A N/A N/A N/A BRENDA HINERMAN WILLIAMSON AND BRIAN K WILLIAMSON AND BRIAN K WILLIAMSON AND BRIAN K WILLIAMSON AND BRIAN K WILLIAMSON TH EXPLORATION LLC 1/8+ 905 468 N/A N/A N/A RONALD H EDGE IR TH EXPLORATION LLC 1/8+ 905 452 N/A N/A N/A ROVID E HINERMAN JEAN INCARCEATED PER BY & THRU COURT TH EXPLORATION LLC 1/8+ 905 454 N/A N/A N/A ROVID E HINERMAN JEAN SILTEM DAVID WHITE ESQ TH EXPLORATION LLC 1/8+ 929 312 N/A N/A N/A KEVIN E MCGILTON TH EXPLORATION LLC <td< td=""><td>N/A</td><td>N/A</td><td>N/A</td><td>N/A</td><td>466</td><td>905</td><td>1/8+</td><td>TH EXPLORATION LLC</td><td></td><td></td><td>9-7-18</td><td>10*16053</td></td<>	N/A	N/A	N/A	N/A	466	905	1/8+	TH EXPLORATION LLC			9-7-18	10*16053
Grantor, Lessor, Etc. Grantor, Lessor, Etc. Royalty Deed book Page Assignment Available M/A N/A N/A <td>N/A</td> <td>N/A</td> <td>N/A</td> <td>N/A</td> <td>462</td> <td>905</td> <td>1/8+</td> <td>TH EXPLORATION LLC</td> <td></td> <td></td> <td>9-7-18</td> <td>10*16051</td>	N/A	N/A	N/A	N/A	462	905	1/8+	TH EXPLORATION LLC			9-7-18	10*16051
Grantor, Lessor, Etc. Grantor, Lessor, Etc. Koyality Deod book/Page Assignment Assignment<	N/A	N/A	N/A	N/A	460	905	1/8+	TH EXPLORATION LLC	ď		9-7-18	10*16028
Grantes, Lessor, Etc Grantes, Lessor, Etc Koyality Deed book/Page Assignment Assignment ROSEMARY PARKINS AND STEPHEN PARKINS THE EXPLORATION LLC 1/8+ 905 460 N/A N/A DONINA JEAN SINIDER AND DAVID SHIDER THE EXPLORATION LLC 1/8+ 905 460 N/A N/A N/A GRARY D HINERMAN AND JUDY ANN HINERMAN THE EXPLORATION LLC 1/8+ 905 466 N/A N/A N/A N/A BRENDA HINERMAN WILLIAMISON AND BRIAN K WILLIAMISON AND BRIAN K WILLIAMISON AND BRIAN K WILLIAMISON AND BRIAN K WILLIAMISON THE EXPLORATION LLC 1/8+ 905 468 N/A N/A N/A BRENDA HINERMAN WILLIAMISON AND BRIAN K WILLIAMISON THE EXPLORATION LLC 1/8+ 905 452 N/A N/A N/A BRENDA HINERMAN WILLIAMISON AND BRIAN K W	N/A	N/A	N/A	N/A	464	905	1/8+	TH EXPLORATION LLC			9-7-18	10*16020
Grantor, Lessor, Etc. Grantee, Lessee, Etc. Royalty Deed Book/Page Assignment Assignment ROSEMARY PARKINS AND STEPHEN PARKINS THEXPLORATION LLC 1/8+ 905 460 N/A N/A N/A DONNA JEAN SNIDER AND DAVID SNIDER THEXPLORATION LLC 1/8+ 905 462 N/A N/A N/A BRENDA HINERMAN AND JUDY ANN HINERMAN THEXPLORATION LLC 1/8+ 905 466 N/A N/A N/A BRENDA HINERMAN WILLIAMSON AND BRIAN K WILLIAMSON THEXPLORATION LLC 1/8+ 905 466 N/A N/A N/A ELIZABETH ANN BLAZER AND PAUL R BLAZER THEXPLORATION LLC 1/8+ 905 452 N/A N/A N/A KEVIN R DURBIN AND LINGANC STEPA DURBIN THEXPLORATION LLC 1/8+ 905 452 N/A N/A N/A APPTD GUARDIAN AS LITEM DAVID WHITE ESQ THEXPLORATION LLC 1/8+ 929 312 N/A N/A N/A KEVIN E MCGILTON AND TERESA E MCGILTON CHEVRON USA INC 1/8+ 929 314 N/A	N/A	N/A	N/A	N/A	456	905	1/8+	TH EXPLORATION LLC	1		9-7-18	10*15721
Grantor, Lessor, Etc. Grantes, Lessee, Etc. Royalty Deed Book/Page Assignment Assignment Assignment ROSEMARY PARKINS AND STEPHEN PARKINS THE EXPLORATION LLC 1/8+ 905 460 N/A N/A N/A DONINA JEAN SINIDER AND DAVID STIEPHEN PARKINS THE EXPLORATION LLC 1/8+ 905 462 N/A N/A N/A BRENDA HINERMAN AND JUDY ANN HINERMAN THE EXPLORATION LLC 1/8+ 905 466 N/A N/A N/A BRENDA HINERMAN WILLIAMSON AND BRIAN K WILLIAMSON AND BRIAN K WILLIAMSON THE EXPLORATION LLC 1/8+ 905 468 N/A N/A N/A ELIZABETH ANN BLAZER AND PAUL R BLAZER THE EXPLORATION LLC 1/8+ 905 452 N/A N/A N/A KEVIN R DURBIN AND KRISTA A DURBIN THE EXPLORATION LLC 1/8+ 905 454 N/A N/A N/A DAVID E HINERMAN JER AN INCARCERATED PER BY & THRU COURT THE EXPLORATION LLC 1/8+ 929 312 N/A N/A N/A KEVIN E MCGILTON AND TERESA E MCGILTON CHEVRON USAINC 1/8+ 929 314 N/A N/A N/A	N/A	N/A	N/A	N/A	458	905	1/8+	TH EXPLORATION LLC	KAREN L GREATHOUSE AND FLOYD GREATHOUSE		9-7-18	10*15720
Grantor, Lessor, Etc. Grantee, Lessee, Etc. Royalty Deed book/Page Assignment Assignment ROSEMARY PARKINS AND STEPHEN PARKINS THEXPLORATION LLC 1/8+ 905 460 N/A N/A N/A DONNA JEAN SNIDER AND DAVID SNIDER THEXPLORATION LLC 1/8+ 905 460 N/A N/A N/A BONNA JEAN SNIDER AND DAVID SNIDER THEXPLORATION LLC 1/8+ 905 462 N/A N/A N/A BONNA JEAN SNIDER AND DAVID SNIDER THEXPLORATION LLC 1/8+ 905 462 N/A N/A N/A BRENDA HINERMAN AND JUDY ANN HINERMAN THEXPLORATION LLC 1/8+ 905 468 N/A N/A N/A BRENDA HINERMAN WILLIAMSON THEXPLORATION LLC 1/8+ 905 468 N/A N/A N/A RONALD H EDGE JR THEXPLORATION LLC 1/8+ 905 452 N/A N/A N/A ROWALD H EDGE JR THEXPLORATION LLC 1/8+ 905 454 N/A N/A N/A DAVID E HINERMAN JR AN INCARCERATED PER BY & THRU COURT THEXPLORATION LLC 1/8+ 929 312 N/A N/A N/A DAVID E HINERMAN JR AN INCARCERATED PER BY & THRU COURT THEXPLORATION LLC	Chevron USA Inc to Tug Hill Exploration LLC: 36/148	N/A	N/A	N/A	351	850	1/8+	CHEVRON USA INC	KEVIN E MCGILTON AND TERESA E MCGILTON		9-7-18	10*15667
Grantor, Lessor, Etc. Grantee, Lessee, Etc. Koyalty Deed Book/ Page Assignment Assignment ROSEMARY PARKINS AND STEPHEN PARKINS THEXPLORATION LLC 1/8+ 905 460 N/A N/A N/A DONNA JEAN SNIDER AND DAVID SNIDER THEXPLORATION LLC 1/8+ 905 462 N/A N/A N/A GARY D HINERMAN AND JUDY ANN HINERMAN THEXPLORATION LLC 1/8+ 905 466 N/A N/A N/A BRENDA HINERMAN WILLIAMSON AND BRIAN K WILLIAMSON THEXPLORATION LLC 1/8+ 905 468 N/A N/A N/A RONALD H EDGE JR THEXPLORATION LLC 1/8+ 905 452 N/A N/A N/A KEVIN R DURBIN AND KRISTA A DURBIN THEXPLORATION LLC 1/8+ 905 454 N/A N/A N/A	N/A	N/A	N/A	N/A	314	929	1/8+	TH EXPLORATION LLC	DAVID E HINERMAN JR AN INCARCERATED PER BY & THRU COURT APPTD GUARDIAN AS LITEM DAVID WHITE ESQ	_	9-7-20	10*17622
Grantor, Lessor, Etc. Grantee, Lessee, Etc. Koyalty Deed Book/ Page Assignment Assignment ROSEMARY PARKINS AND STEPHEN PARKINS THEXPLORATION LLC 1/8+ 905 460 N/A N/A N/A BONNA JEAN SNIDER AND DAVID SNIDER THEXPLORATION LLC 1/8+ 905 462 N/A N/A N/A N/A GARY D HINERMAN AND JUDY ANN HINERMAN THEXPLORATION LLC 1/8+ 905 466 N/A N/A N/A N/A BRENDA HINERMAN WILLIAMSON AND BRIAN K WILLIAMSON THEXPLORATION LLC 1/8+ 905 468 N/A N/A N/A N/A BRONALD H EDGE JR THEXPLORATION LLC 1/8+ 905 452 N/A N/A N/A	N/A	N/A	N/A	N/A	312	929	1/8+	TH EXPLORATION LLC	KEVIN R DURBIN AND KRISTA A DURBIN		9-7-20	10*16852
Grantor, Lessor, Etc. Grantee, Lessee, Etc. Koyalty Deed Book/Page Assignment Assign	N/A	N/A	N/A	N/A	454	905	1/8+	TH EXPLORATION LLC	RONALD H EDGE JR	Ī	9-7-20	10*16413
Grantor, Lessor, Etc. Grantee, Lessee, Etc. Koyalty Deed Book/Page Assignment Assign	N/A	N/A	N/A	N/A	452	905	1/8+	TH EXPLORATION LLC	ELIZABETH ANN BLAZER AND PAUL R BLAZER		9-7-20	10*16412
Grantor, Lessor, Etc. Grantee, Lessee, Etc. Koyaity Deed Book/Page Assignment Assign	N/A	N/A	N/A	N/A	468	905	1/8+	TH EXPLORATION LLC	BRENDA HINERMAN WILLIAMSON AND BRIAN K WILLIAMSON		9-7-20	10*16289
Grantor, Lessor, Etc. Grantee, Lessee, Etc. Koyalty Deed Book/Page Assignment Assign	N/A	N/A	N/A	N/A	466	905	1/8+	TH EXPLORATION LLC	GARY D HINERMAN AND JUDY ANN HINERMAN		9-7-20	10*16053
Grantor, Lessor, Etc. Grantee, Lessee, Etc. Koyalty Deed Book/Page Assignment Assignme	N/A	N/A	N/A	N/A	462	905	1/8+	TH EXPLORATION LLC	DONNA JEAN SNIDER AND DAVID SNIDER	1	9-7-20	10*16051
Grantor, Lessor, Etc. Grantee, Lessee, Etc. Koyalty Deed Book/ Page Assignment Assignment Assignment	N/A	N/A	N/A	N/A	460	905	1/8+	TH EXPLORATION LLC		Ė	9-7-20	10*16028
Accimpant Accimpant	Assignment	Assignment	Assignment	Assignment	ok/Page	Deed Bo	Royalty	Grantee, Lessee, Etc.	21		Parcel	Lease ID

RECEIVED Office of Oil and Gas

Operator's Well No. Heaven Hill 3N - 16HU

10*47051.223.13	10*47051.223.12	10*47051.223.11	10*47051.223.10	10*47051.223.9	10*15558	10*47051.073.3	10*47051.073.2	10*47051.073.1	10*16927	10*16923	10*47051.073.3	10*47051.073.2	10*47051.073.1	10*15608	10*15521	10*21593	OCCCT. OT	***************************************	10*15557	10*15557	10*15667	10*15665	10*15557	10*17622	Lease ID
9-7-5	9-7-5	9-7-5	9-7-5	9-7-5	9-7-5	9-7-3.1	9-7-3.1	9-7-3.1	9-7-3.1	9-7-3.1	9-7-3	9-7-3	9-7-3	9-7-3	9-7-3	9-7-4	7-7-14	0714	9-7-15	9-7-31	9-7-16	9-7-1	NOT ASSD.	9-7-17	Parcel
×	×	×	×	×	×	×	×	W	×	8	<	<	<	<	<	c		-1	S	χ.	Q	p	0	z	Tag
JAMES A GORBY	ALICE GORBY MARTIN	ELIZABETH ESTEP	ROBERT E GORBY AND NANCY GORBY	LINDA DELBERT	ARNIE AND BOBBIE B GOODNIGHT	TRIENERGY HOLDINGS, LLC	PATRIOT RESTORATIONS LLC	VENANGO 21ST CENTURY ENERGY INC	ELMA L HAGEDORN	CHARLES R HAGEDORN JR ET UX	TRIENERGY HOLDINGS, LLC	PATRIOT RESTORATIONS LLC	VENANGO 21ST CENTURY ENERGY INC	CHARLES R HAGEDORN JR	VENANGO 21ST CENTURY ENERGY INC	HELEN R. PAYNE	District Control of Co	ABNIE AND BORRIE B GOODNIGHT	RICKY L WHITLATCH ET AL	RICKY L WHITLATCH ET AL	KEVIN E MCGILTON AND TERESA E MCGILTON	MICHAEL J RINE ET UX	RICKY L WHITLATCH ET AL	DAVID E HINERMAN JR AN INCARCERATED PER BY & THRU COURT APPTD GUARDIAN AS LITEM DAVID WHITE ESQ.	Grantor, Lessor, Etc.
TH EXPLORATION LLC	TH EXPLORATION LLC	TH EXPLORATION LLC	TH EXPLORATION LLC	TH EXPLORATION LLC	CHEVRON USA INC	TH EXPLORATION LLC	TH EXPLORATION LLC	TH EXPLORATION LLC	CHESAPEAKE APPALACHIA LLC	CHESAPEAKE APPALACHIA LLC	TH EXPLORATION LLC	TH EXPLORATION LLC	TH EXPLORATION LLC	CHEVRON U.S.A. INC.	TRIENERGY HOLDINGS, LLC	CHEVRON USA INC		CHEVRON USA INC	CHEVRON USA INC	CHEVRON USA INC	CHEVRON USA INC	CENTRAL MICHIGAN EXPLORATION	CHEVRON USA INC	TH EXPLORATION LLC	Grantee, Lessee, Etc.
1/8+	1/8+	1/8+	1/8+	1/8+	1/8+	1/8+	1/8+	1/8+	1/8+	1/8+	1/8+	1/8+	1/8+	1/8+	1/8+	1/8+		1/8+	1/8+	1/8+	1/8+	1/8+	1/8+	1/8+	Royalty
806	908	908	908	908	777	0/0	806	888	697	689	878	908	888	816	722	791		777	780	780	850	668	780	929	Deed Book/Page
42	52	37	47	32	59	220	330	618		177	330	541	618	423	281	38		59	226	226	351	147	226	314	k/Page
N/A	N/A	N/A	N/A	N/A	N/A	N/A	N/A	N/A	Chesapeake Appalachia LLC to Statoil USA Onshore Properties Inc: 23/512	Chesapeake Appalachia LLC to Statoil USA Onsho Properties Inc: 22/506	N/A	N/A	N/A	N/A	N/A	N/A		N/A	N/A	N/A	N/A	N/A	N/A	N/A	Assignment
N/A	N/A	N/A	N/A	N/A	N/A	N/A	N/A	N/A	Statoil USA Properties USA Inc: 30	Chesapeake Appalachia Statoil USA Onshore LLC to Statoil USA Onshore Properties Inc to Chevron Properties Inc: 22/506 USA Inc: 30/427	N/A	N/A	N/A	N/A	TriEnergy Holdings LLC to NPAR LLC: 24/196	N/A		N/A	N/A	N/A	N/A	Central Michigan Exploration LLC to Stone Energy Corporation: 21/288	N/A	N/A	Assignment
N/A	N/A	N/A	N/A	N/A	N/A	3/2	N/A	N/A	Chesapeak LLC to Chev 30/461	Chesapeake Appalachia LLC to Chevron USA Inc: 30/461	N/A	N/A	N/A	N/A	Inc: 756/332	N/A		N/A	N/A	N/A	N/A	Stone Energy Corporation to Chevron USA Inc: 33/276	N/A	N/A	Assignment
N/A	N/A	N/A	N/A	N/A	Exploration LLC: 36/148	Chevron USA Inc to Tue Hill	N/A	N/A	Chevron USA Inc to Tug Hill Exploration LLC: 36/148	Chevron USA Inc to Tug Hill Exploration LLC: 36/148	N/A	N/A	N/A	Chevron USA Inc to Tug Hill Exploration LLC: 36/148	Exploration LLC: 36/148	1	Chevron USA Inc to TH	Chevron USA Inc to Tug Hill Exploration LLC: 36/148	Chevron USA Inc to Tug Hill Exploration LLC: 36/148	Exploration LLC: 36/148	Chevron USA Inc to Tug Hill Exploration LLC: 36/148		Exploration LLC: 36/148	N/A	Assignment

RECEIVED
Office of Oil and Gas

Operator's Well No. Heaven Hill 3N - 16HU

			-					10*16058 9-5-4.1		10*15686 9-5-4.1	10*15599 9-5-4.1	10*15598 9-5-4.1	10*15597 9-5-4.1	10*15596 9-5-4.1	10*15595 9-5-4.1	10*15594 9-5-4.1	10*15482 9-5-4.1	10*21591 9-5-3	10*21588 9-5-3		(T)
	+	1	-								A	1 AA	AA	AA	A	1 AA	1 AA	Z	Z	~	
											A PATSY JO RAJU	ADA HAZEL GONTA	KAREN S GAST	JOHN E GORBY	JOSEPH D DAKAN	IVAN F GORBY		BEATRICE ANN KIDD	LAWRENCE ALLEN WAYT	TERRY LAND HARIKLIA HEIDI SAMPSON	
TH EXPLORATION LLC	CHESAPEAKE APPALACHIA LLC	CHESAPEAKE APPALACHIA LLC	CHESAPEAKE APPALACHIA LLC	CHESAPEAKE APPALACHIA LLC	CHESAPEAKE APPALACHIA LLC	TH EXPLORATION LLC	TH EXPLORATION LLC	CHESAPEAKE APPALACHIA LLC	CHESAPEAKE APPALACHIA LLC	CHEVRON USA INC											
1/8+	1/8+	1/8+	1/8+	1/8+	1/8+	1/8+	1/8+	1/8+	1/8+	1/8+	1/8+	1/8+	1/8+	1/8+	1/8+	1/8+	1/8+	1/8+	1/8+	1/8+	-
908	908	908	908	908	908	908	908	908	908	908	694	695	694	695	695	695	908	687	687	852	
248	245	584	219	213	208	224	233	231	229	160	561	183	534	523	519	527	203	230	233	351	
N/A	N/A	N/A	N/A	N/A	N/A	N/A	Chesapeake Appalachia LLC to Statoil USA Onshore Properties Inc: 22/646	Chesapeake Appalachia LLC to Statoil USA Onshore Properties Inc: 22/646	N/A												
N/A	Chesapeake Appalachia LLC to Chevron USA Inc: 30/461	N/A	N/A	Statoil USA Onshore Properties Inc to Chevron USA Inc: 30/427	Statoil USA Onshore Properties Inc to Chevron USA Inc: 30/427	N/A															
N/A	Chevron USA Inc to Tug Hill Exploration LLC: 36/148	N/A	N/A	Chesapeake Appalachia LLC to Chevron USA Inc: 30/461	Chesapeake Appalachia LLC to Chevron USA Inc: 30/461	N/A	-														
	N/A	Chevron USA Inc to Tug Hill Exploration LLC: 960/409	Chevron USA Inc to Tug Hill Exploration LLC: 960/409	Chevron USA Inc to Tug Hill Exploration LLC: 960/409	Chevron USA Inc to Tug Hill Exploration LLC: 960/409	Chevron USA Inc to Tug Hill Exploration LLC: 960/409	N/A	N/A	Chevron USA Inc to TH Exploration LLC: 42/435	Chevron USA Inc to TH Exploration LLC: 42/435	Exploration LLC: 42/435	100 110 A 1 Time Lill									

Operator's Well No. Heaven Hill 3N - 16HU

						1,0			_	יָרָי	TO: T/T30
N/A	N/A	N/A	N/A	137	921	1/8+	TH EXPLORATION LLC		+	0 0 0 0 0 0 0 0 0 0 0 0 0 0 0 0 0 0 0 0	10*17120
	N/A	N/A	N/A	75	917	1/8+	TH EXPLORATION LLC		-	9-5-4.1	10*16996
N/A	N/A	N/A	N/A	79	921	1/8+	TH EXPLORATION LLC			9-5-4.1	10*16991
N/A	N/A	N/A	N/A	376	921	1/8+	TH EXPLORATION LLC	BRITTANY RICHARDSON		9-5-4.1	10*16989
N/A	N/A	N/A	N/A	355	921	1/8+	TH EXPLORATION LLC			9-5-4.1	10*16987
N/A	N/A	N/A	N/A	102	921	1/8+	TH EXPLORATION LLC			9-5-4.1	10*16977
2	N/A	N/A	N/A	343	921	1/8+	TH EXPLORATION LLC	LESTER G AND CONSTANCE B NICKOLSON		9-5-4.1	10*16976
N/A	N/A	N/A	N/A	70	921	1/8+	TH EXPLORATION LLC			9-5-4.1	10*16962
N/A	N/A	N/A	N/A	105	921	1/8+	TH EXPLORATION LLC			9-5-4.1	10*16902
N/A	N/A	N/A	N/A	498	921	1/8+	TH EXPLORATION LLC			9-5-4.1	10*16880
N/A	N/A	N/A	N/A	501	921	1/8+	TH EXPLORATION LLC			9-5-4.1	10*16879
N/A	N/A	N/A	N/A	504	921	1/8+	TH EXPLORATION LLC			9-5-4.1	10*16868
N/A	N/A	N/A	N/A	334	921	1/8+	TH EXPLORATION LLC			9-5-4.1	10*16863
Z	N/A	N/A	N/A	73	921	1/8+	TH EXPLORATION LLC	JAMES B FOUNDS AND LYNN M MOWERY	\dashv	9-5-4.1	10*16839
N/A	N/A	N/A	N/A	82	821	1/8+	TH EXPLORATION LLC			9-5-4.1	10*16838
N/A	N/A	N/A	N/A	472	927	1/8+	TH EXPLORATION LLC			9-5-4.1	10*16837
N/A	N/A	N/A	N/A	507	921	1/8+	TH EXPLORATION LLC			9-5-4.1	10*16836
N/A	N/A	N/A	N/A	516	921	1/8+	TH EXPLORATION LLC			9-5-4.1	10*16821
N/A	N/A	N/A	N/A	147	921	1/8+	TH EXPLORATION LLC	TERESA ORTIZ BIGGS	4.1 AA	9-5-4.1	10*16819
N/A	N/A	N/A	N/A	357	921	1/8+	TH EXPLORATION LLC	HAROLD W PYLE		9-5-4.1	10*16815
N/A	N/A	N/A	N/A	349	921	1/8+	TH EXPLORATION LLC		_	9-5-4.1	10*16808
N/A	N/A	N/A	N/A	513	921	1/8+	TH EXPLORATION LLC			9-5-4.1	10*16807
N/A	N/A	N/A	N/A	528	921	1/8+	TH EXPLORATION LLC		4.1 AA	9-5-4.1	10*16806
		:									
N/A	N/A	N/A	N/A	510	921	1/8+	TH EXPLORATION LLC		4.1 AA	9-5-4.1	10*16804
N/A	N/A	N/A	N/A	495	921	1/8+	TH EXPLORATION LLC			9-5-4.1	10*16802
N/A	N/A	N/A	N/A	93	921 93	1/8+	TH EXPLORATION LLC			9-5-4.1	10*16800
N/A	N/A	N/A	N/A	364	921	1/8+	TH EXPLORATION LLC			9-5-4.1	10*16798
N/A	N/A	N/A	N/A	451	942	1/8+	TH EXPLORATION LLC			9-5-4.1	10*16787
N/A	N/A	N/A	N/A	96	921	1/8+	TH EXPLORATION LLC		+	9-5-4.1	10*16747
N/A	N/A	N/A	N/A	274	908	1/8+	TH EXPLORATION LLC		\dashv	9-5-4.1	10*16738
N/A	N/A	N/A	N/A	152	921	1/8+	TH EXPLORATION LLC			9-5-4.1	10*16720
N/A	N/A	N/A	N/A	352	921	1/8+	TH EXPLORATION LLC		-	9-5-4.1	10*16690
N/A	N/A	N/A	N/A	481	927	1/8+	TH EXPLORATION LLC		-	9-5-4.1	
N/A	N/A	N/A	N/A	475	927	1/8+	TH EXPLORATION LLC			9-5-4.1	*©*10*16686
N/A	N/A	N/A	N/A	269	908	1/8+	TH EXPLORATION LLC			9-5-4.1	10*16669
N/A	N/A	N/A	N/A	257	908	1/8+	TH EXPLORATION LLC			9-5-4.1	10*16668
N/A	N/A	N/A	N/A	266	908	1/8+	TH EXPLORATION LLC		+	9-5-4.1	10*16667
N/A	N/A	N/A	N/A	255	908	1/8+	TH EXPLORATION LLC		1	9-5-4.1	10*16666
N/A	N/A	N/A	N/A	263	908	1/8+	TH EXPLORATION LLC		+	9-5-4.1	10*16662
N/A	N/A	N/A	N/A	260	908	1/8+	TH EXPLORATION LLC		_	9-5-4.1	10*16545
N/A	N/A	N/A	N/A	253	908	1/8+	TH EXPLORATION LLC	WILSON ANDREW JACKSON	_	9-5-4.1	© 10*16516
N/A	N/A	N/A	N/A	251	908	1/8+	TH EXPLORATION LLC		\dashv	9-5-4.1	10*16515
Assignment	Assignment	Assignment	Assignment	ok/Page	Deed Bo	Royalty	Grantee, Lessee, Etc.	Grantor, Lessor, Etc.	el Tag	Parcel	Lease ID
-											100

Operator's Well No. <u>Heaven Hill 3N - 16HU</u>

	1		1	Т	_	-	-	-	_	-	-1	-	_		_		_	-	-	_	_			_	-	_	_	-	-	-	_		_	_	<i>,</i> 1		/1	3 T	T we	-	\neg	$\overline{}$
10*19695	10*19693	10*19524	10*18022	TO#18021	10*1001	10*17083	10*17744	10*17589	10*17588	10*17566	10*17565	10*17564	10*17561	10*17554	10*17552	10*17538	10*17527	10*17526	10*17485	10*17484	10*17483	10*17482	10*17449	10*17444	10*17443	10*17442	10*17441	10*17440	10*17438	10*17416	10*17377	10*17339	10*17278	10*17276	10*17275	10*17274	10*17205		10*17157	10*17156		S Lease ID
9-5-4 1	9-5-4.1	9-5-4.1	9-5-4.1	9-5-4:1	0 7 4.1	0-5-4 1	9-5-4.1	9-5-4.1	9-5-4.1	9-5-4.1	9-5-4.1	9-5-4.1	9-5-4.1	9-5-4.1	9-5-4.1	9-5-4.1	9-5-4.1	9-5-4.1	9-5-4.1	9-5-4.1	9-5-4.1	9-5-4.1	9-5-4.1	9-5-4.1	9-5-4.1	9-5-4.1	9-5-4.1	9-5-4.1	9-5-4.1	9-5-4.1	9-5-4.1	9-5-4.1	9-5-4.1	9-5-4.1	9-5-4.1	9-5-4.1	9-5-4.1	9-5-4.1	9-5-4.1	9-5-4.1	9-5-4.1	Parcel
ΔΔ	AA	₿	Ą	: }	3	۸۸	A	₽	A	A	Ą	A	A	A	A	₽	⋧	₽	⋧	A	A	A	A	A	A	AA	AA	AA	A	A	A	₽	A	Ą	ξ	Æ	À	ξ	Ą	Ą	AA	1 48
GENERAL RECEIVER OF MARSHALL COLINTY ATTN: BERNIE TWIGG THE EXPLORATION LLC	MARIO R FUNARI	IHE ESIAIE OF AGNES IRENE EZELL CLARK BY DAVID M EDWARDS, EXECUTOR	DALE P WARD AND CYNIHIA J WARD	E F HANIFAN			CARE OF PELL CITY	NCKENNA				NICKOLSON	ND KATHRYN L TYRRELL		PATRICIA A BEVACQUA		EZELL		SON ROBBINS GRAHAM	ON		RALYA AND DAVID L RALYA				D MENDY JEAN ALLEN					EZELLE JR AND ELIZABETH A EZELLE	S			ND MONA G REEVES				JAMES N REEVES JR AND RITA M REEVES	HENRI NELL JACKSON KENT BARNES	JESSE LEON JR AND TERESA GAIL EZELLE	Gidilloi, Lessoi, Etc.
TH EVELOBATION IIC	TH EXPLORATION LLC		IH EXPLORATION LLC	TH EXPLORATION LLC	THEY EORATION LLC	TH EXPLORATION LLC	TH EXPLORATION LLC	TH EXPLORATION LLC	TH EXPLORATION LLC	TH EXPLORATION LLC	TH EXPLORATION LLC	TH EXPLORATION LLC	TH EXPLORATION LLC	TH EXPLORATION LLC	TH EXPLORATION LLC	TH EXPLORATION LLC	TH EXPLORATION LLC	TH EXPLORATION LLC	TH EXPLORATION LLC	TH EXPLORATION LLC	TH EXPLORATION LLC	TH EXPLORATION LLC	TH EXPLORATION LLC	TH EXPLORATION LLC	TH EXPLORATION LLC	TH EXPLORATION LLC	TH EXPLORATION LLC	TH EXPLORATION LLC	TH EXPLORATION LLC	TH EXPLORATION LLC	TH EXPLORATION LLC	TH EXPLORATION LLC	TH EXPLORATION LLC	TH EXPLORATION LLC	G: 01:000) =00000) ==00							
1/81	1/8+	1/8+	1/0+	1/01	1/81	1/8+	1/8+	1/8+	1/8+	1/8+	1/8+	1/8+	1/8+	1/8+	1/8+	1/8+	1/8+	1/8+	1/8+	1/8+	1/8+	1/8+	1/8+	1/8+	1/8+	1/8+	1/8+	1/8+	1/8+	1/8+	1/8+	1/8+	1/8+	1/8+	1/8+	1/8+	1/8+	1/8+	1/8+	1/8+	1/8+	
2	936	942	32/	727	937	925	921	921	921	921	921	921	927	921	921	952	921	921	921	921	921	927	921	921	921	921	921	927	921	921	921	921	921	921	921	921	921	921	921	921	921	
ນ ນ	145	633	104	797	267	380	116	332	325	108	327	340	24	361	144	160	111	370	91	330	359	487	150	99	337	134	522	484	476	346	123	76	121	526	373	474	524	141	367	139	118	
2	N/A	N/A	14/2	N/A	N/A	N/A	N/A	N/A	N/A	N/A	N/A	N/A	N/A	N/A	N/A	N/A	N/A	N/A	N/A	N/A	N/A	N/A	N/A	N/A	N/A	N/A	N/A	N/A	N/A	N/A	N/A	N/A	N/A	N/A	N/A	N/A	N/A	N/A	N/A	N/A	N/A	2.12
N/A	N/A	N/A	W	N/A	N/A	N/A	N/A	N/A	N/A	N/A	N/A	N/A	N/A	N/A	N/A	N/A	N/A	N/A	N/A	N/A	N/A	N/A	N/A	N/A	N/A	N/A	N/A	N/A	N/A	N/A	N/A	N/A	N/A	N/A	N/A	N/A	N/A	N/A	N/A	N/A	N/A	7/14
N/A	N/A	N/A	.,,,,	N/A	N/A	N/A	N/A	N/A	N/A	N/A	N/A	N/A	N/A	N/A	N/A	N/A	N/A	N/A	N/A	N/A	N/A	N/A	N/A	N/A	N/A	N/A	N/A	N/A	N/A	N/A	N/A	N/A	N/A	N/A	N/A	N/A	N/A	N/A	N/A	N/A	N/A	2.5
N/A	N/A	N/A		N/A	N/A	N/A	N/A	N/A	N/A	N/A	N/A	N/A	N/A	N/A	N/A	N/A	N/A	N/A	N/A	N/A	N/A	N/A	N/A	N/A	N/A	N/A	N/A	N/A	N/A	N/A	N/A	N/A	N/A	N/A	N/A	N/A	N/A	N/A	N/A	N/A	N/A	N/A

RECEIVED
Office of Oil and Gas

AN 1 4 2020

WV Department of

Convironmental Protection

Operator's Well No. <u>Heaven Hill 3N - 16HU</u>

								L	-	7,7	TO TOOL
Exploration LLC: 960/409			N/A	183	695	1/8+	CHESAPEAKE APPALACHIA LLC	ADA HAZEL GONTA	B B	q-5- <u>4</u>	10*15598
Chevron USA Inc to Tug Hill		LLC to Chevron USA Inc:									
	Chevron USA Inc to Tug	Chesapeake Appalachia									
Exploration LLC: 960/409	36/148	30/461	N/A	534	694	1/8+	CHESAPEAKE APPALACHIA LLC	KAREN S GAST	BB	9-5-4	10*15597
Chevron USA Inc to Tug Hill	Hill Exploration LLC:	LLC to Chevron USA Inc:									
	Chevron USA Inc to Tug	Chesapeake Appalachia									
										9	10.1000
Exploration LLC: 960/409		30/461	N/A	523	695	1/8+	CHESAPEAKE APPALACHIA LLC	IOHN E GORRY	 B	0 2 7	10*15506
Chevron USA Inc to Tug Hill	Hill Exploration LLC:	LLC to Chevron USA Inc:									
	Chevron USA Inc to Tug	Chesapeake Appalachia									
						1			000	۲	TO TOOSO
Exploration LLC: 960/409			N/A	519	695	1/8+	CHESAPEAKE APPALACHIA LLC	DOSEDH D DAKAN	B B	0	10*15555
Chevron USA Inc to Tug Hill	Chevron USA Inc to Tug Hill Exploration LLC:	Chesapeake Appalachia LLC to Chevron USA Inc:									
	14/11	1475	14/2	327	090	T/07	IH EXPLORATION LCC	IVAN F GURBY	88	9-5-4	10*15594
N/A	N/A	N/A	N/A	537	505	1/01	THE EXPLODATION INC.		3 6	0 0	70±CT 0T
A/N	N/A	N/A	N/A	203	908	1/8+	TH EXPLORATION LLC		- 	9-5-4	10*15/82
N/A	N/A	N/A	N/A	197	908	1/8+	TH EXPLORATION LLC		BB	9-5-4	10*15481
N/A	N/A	N/A	N/A	165	908	1/8+	TH EXPLORATION LLC		A	9-5-4.1	10*47051.223.30
N/A	N/A	N/A	N/A	150	908	1/8+	TH EXPLORATION LLC		Ā	9-5-4.1	10*47051.223.28
N/A	N/A	N/A	N/A	136	908	1/8+	TH EXPLORATION LLC		A	9-5-4.1	10*47051.223.24
N/A	N/A	N/A	N/A	19	908	1/8+	TH EXPLORATION LLC		A	9-5-4.1	10*47051.223.21
N/A	N/A	N/A	N/A	24	908	1/8+	TH EXPLORATION LLC		≵	9-5-4.1	10*47051.223.20
N/A	N/A	N/A	N/A	629	907	1/8+	TH EXPLORATION LLC		A	9-5-4.1	10*47051.223.19
N/A	N/A	N/A	N/A	57	908	1/8+	TH EXPLORATION LLC		A	9-5-4.1	10*47051.223.18
N/A	N/A	N/A	N/A	9	908	1/8+	TH EXPLORATION LLC		A	9-5-4.1	10*47051.223.17
N/A	N/A	N/A	N/A	64	908	1/8+	TH EXPLORATION LLC		₽	9-5-4.1	10*47051.223.16
N/A	N/A	N/A	N/A	14	908	1/8+	TH EXPLORATION LLC		₽	9-5-4.1	10*47051.223.15
N/A	N/A	N/A	N/A	639	907	1/8+	TH EXPLORATION LLC		A	9-5-4.1	10*47051.223.14
N/A	N/A	N/A	N/A	649	907	1/8+	TH EXPLORATION LLC	DAVID M WILSON	A	9-5-4.1	10*47051.223.8
N/A	N/A	N/A	N/A	4	908	1/8+	TH EXPLORATION LLC	JACK R WILSON JR AND JANE A WILSON	Ą	9-5-4.1	10*47051.223.7
N/A	N/A	N/A	N/A	634	907	1/8+	TH EXPLORATION LLC	JOSHUA RINE AND REBECCA RINE	Ą	9-5-4.1	10*47051.223.6
N/A	N/A	N/A	N/A	641	907	1/8+	TH EXPLORATION LLC	HAROLD S BROWN II AND MARIA A BROWN	A	9-5-4.1	10*47051.223.5
N/A	N/A	N/A	N/A	324	885	1/8+	TH EXPLORATION LLC	ROBERT A LEADBETTER AND M REBECCA LEADBETTER	A	9-5-4.1	10*47051.223.3
N/A	N/A	N/A	N/A	321	885	1/8+	TH EXPLORATION LLC	STEPHANIE SCHIEFER AND GEOFFREY SCHIEFER	A	9-5-4.1	10*47051.223.2
N/A	N/A	N/A	N/A	216	877	1/8+	TH EXPLORATION LLC	JEAN ANNE GORBY STORCH AIF JOHN HERMAN STORCH	A	9-5-4.1	10*47051.223.1
N/A	N/A	N/A	N/A	631	1025	1/8+	TH EXPLORATION LLC	STONE HILL MINERALS HOLDINGS LLC	Ą	9-5-4.1	-
N/A	N/A	N/A	N/A	11	1035	1/8+	TH EXPLORATION LLC	MANAGEMENT	₽	9-5-4.1	10*22630
	•							AGENA FOUNDATION INC MORGAN STANLEY WEALTH			4.7
N/A	N/A	N/A	N/A	212	949	1/8+	TH EXPLORATION LLC	ROBERT J MILLS & SHERRA SUE MILLS	A	9-5-4.1	10*19939
N/A	N/A	N/A	N/A	333	944	1/8+		GENERAL RECEIVER OF MARSHALL COUNTY ATTN: BERNIE TWIGG		9-5-4.1	10*19695.1
Assignment	Assignment	Assignment	Assignment	Deed Book/Page	Deed Bo	Royalty	Grantee, Lessee, Etc.	Grantor, Lessor, Etc.	Tag	Parcel	Lease ID
A					֡֜֜֜֜֜֜֜֜֜֜֜֜֜֜֜֜֜֜֜֜֜֜֜֜֜֜֜֜֓֓֓֜֜֜֜֜֜֜֜						

RECEIVED
Office of Oit and Gas

7

WW-6A1 Supplement

Operator's Well No. <u>Heaven Hill 3N - 16HU</u>

N/A	N/A	N/A	516	921	1/8+	TH EXPLORATION LLC		9-5-4	10*16821
N/A	N/A	N/A	147	921	1/8+	TH EXPLORATION LLC	BB TERESA ORTIZ BIGGS	9-5-4	10*16819
N/A	N/A	N/A	357	921	1/8+	TH EXPLORATION LLC		9-5-4	10*16815
N/A	N/A	N/A	349	921	1/8+	TH EXPLORATION LLC		9-5-4	10*16808
N/A	N/A	N/A	513	921	1/8+	TH EXPLORATION LLC		9-5-4	10*16807
N/A	N/A	N/A	528	921	1/8+	TH EXPLORATION LLC	VIRGINIA WHITMAN TRUST DTD 7-25-1984 JON WHITMAN BB TRUSTEE	9-5-4	10*16806
N/A	N/A	N/A	510	921	1/8+	TH EXPLORATION LLC	BB WILLIAM N TAYLOR AND SHERRY D TAYLOR	9-5-4	10*16804
N/A	N/A	N/A	495	921	1/8+	TH EXPLORATION LLC	BB CHRISTOPHER RICHARDSON AND TAMMY RICHARDSON	9-5-4	10*16802
N/A	N/A	N/A	93	921	1/8+	TH EXPLORATION LLC		9-5-4	10*16800
N/A	N/A	N/A	364	921	1/8+	TH EXPLORATION LLC		9-5-4	10*16798
N/A	N/A	N/A	451	942	1/8+	TH EXPLORATION LLC		9-5-4	10*16787
N/A	N/A	N/A	96	921	1/8+	TH EXPLORATION LLC		9-5-4	10*16747
N/A	N/A	N/A	274	908	1/8+	TH EXPLORATION LLC		9-5-4	10*16738
N/A	N/A	N/A	152	921	1/8+	TH EXPLORATION LLC		9-5-4	10*16720
N/A	N/A	N/A	352	921	1/8+	TH EXPLORATION LLC		9-5-4	10*16690
N/A	N/A	N/A	478	927	1/8+	TH EXPLORATION LLC		9-5-4	10*16689
N/A	N/A	N/A	481	927	1/8+	TH EXPLORATION LLC		9-5-4	10*16688
N/A	N/A	N/A	475	927	1/8+	TH EXPLORATION LLC	BB CHERYLE M TRACEY	9-5-4	10*16686
N/A	N/A	N/A	269	908	1/8+	TH EXPLORATION LLC		9-5-4	10*16669
N/A	N/A	N/A	257	908	1/8+	TH EXPLORATION LLC	BB JACK I PYLE AND MERRILEE ANN PYLE	9-5-4	10*16668
N/A	N/A	N/A	266	908	1/8+	TH EXPLORATION LLC		9-5-4	10*16667
N/A	N/A	N/A	255	908	1/8+	TH EXPLORATION LLC		9-5-4	10*16666
N/A	N/A	N/A	263	908	1/8+	TH EXPLORATION LLC		9-5-4	10*16662
N/A	N/A	N/A	260	908	1/8+	TH EXPLORATION LLC		9-5-4	10*16545
N/A	N/A	N/A	253	908	1/8+	TH EXPLORATION LLC		9-5-4	10*16516
N/A	N/A	N/A	251	908	1/8+	TH EXPLORATION LLC		9-5-4	10*16515
N/A	N/A	N/A	248	908	1/8+	TH EXPLORATION LLC		9-5-4	10*16514
N/A	N/A	N/A	245	908	1/8+	TH EXPLORATION LLC		9-5-4	10*16478
N/A	N/A	N/A	584	908	1/8+	TH EXPLORATION LLC		9-5-4	10*16448
N/A	N/A	N/A	241	908	1/8+	TH EXPLORATION LLC		9-5-4	10*16424
N/A	N/A	N/A	219	908	1/8+	TH EXPLORATION LLC		9-5-4	10*16416
N/A	N/A	N/A	213	908	1/8+	TH EXPLORATION LLC		9-5-4	10*16415
N/A	N/A	N/A	208	908	1/8+	TH EXPLORATION LLC		9-5-4	10*16414
N/A	N/A	N/A	224	908	1/8+	TH EXPLORATION LLC		9-5-4	10*16383
N/A	N/A	N/A	233	908	1/8+	TH EXPLORATION LLC		9-5-4	10*16118
N/A	N/A	N/A	231	908	1/8+	TH EXPLORATION LLC		9-5-4	10*16058
N/A	N/A	N/A	229	908	1/8+	TH EXPLORATION LLC		9-5-4	- 1
N/A	N/A	N/A	160	908	1/8+	TH EXPLORATION LLC		9-5-4	10*15686
36/148		N/A	561	694	1/8+	CHESAPEAKE APPALACHIA LLC	BB PATSY JO RAJU	9-5-4	[
Chevron USA Inc to Tug Hill Exploration LLC:	Chesapeake Appalachia LLC to Chevron USA Inc:								· ()
c									

Office of Oil and Gas

N/A	N/A	14/14	2	l		1 1 1 1 1 1 1 1 1 1 1 1 1 1 1 1 1 1 1 1				TO. T/2/0
		N/N	270	921	1/8+	TH EXPLORATION LLC	JEFFREY L REEVES AND JODY L REEVES	BB J	9-5-4	10*17526
	N/A	N/A	91		1/8+	TH EXPLORATION LLC	MARGIE ANN JACKSON ROBBINS GRAHAM	BB 1	9-5-4	10*17485
	N/A	N/A	330		1/8+	TH EXPLORATION LLC	NELDA S JACKSON	88	9-5-4	10*17484
	N/A	N/A	359	921	1/8+	TH EXPLORATION LLC	RICHARD I PYLE	BB F	9-5-4	10*17483
		N/A	487	927 ′	1/8+	TH EXPLORATION LLC	TERESA EZELLE RALYA AND DAVID L RALYA	BB 1	9-5-4	10*17482
		N/A	150		1/8+	TH EXPLORATION LLC	PHYLLIS J BLAKE	BB F	9-5-4	10*17449
N/A N/A		N/A	99		1/8+	TH EXPLORATION LLC	KELLY FOUNDS CAMPBELL	BB ×	9-5-4	10*17444
N/A N/A		N/A	337		1/8+	TH EXPLORATION LLC	MICHELLE MORROW-BACK	BB 1	9-5-4	10*17443
N/A N/A	N/A	N/A	134	ļ.,	1/8+	TH EXPLORATION LLC	SHANE ALLEN AND MENDY JEAN ALLEN	BB S	9-5-4	10*17442
N/A N/A		N/A	522		1/8+	TH EXPLORATION LLC	RALPH J WILSON	BB F	9-5-4	10*17441
N/A N/A		N/A	484	+	1/8+	TH EXPLORATION LLC	KENDRA WALISA	BB	9-5-4	10*17440
N/A N/A		N/A	476	921 4	1/8+	TH EXPLORATION LLC	DENNIS M WILSON	88	9-5-4	10*17438
N/A		N/A	346		1/8+	TH EXPLORATION LLC	ANDREW M ORTIZ	88 /	9-5-4	10*17416
N/A N/A		N/A	123	921	1/8+	TH EXPLORATION LLC	MILTON HOWARD EZELLE JR AND ELIZABETH A EZELLE	BB N	9-5-4	10*17377
		N/A	76		1/8+	TH EXPLORATION LLC	JOSEPH W FOUNDS	BB	9-5-4	10*17339
		N/A	121		1/8+	TH EXPLORATION LLC	MICHAEL L EZELLE	88	9-5-4	10*17278
		N/A	526	-	1/8+	TH EXPLORATION LLC	BERTHA EZELL WYATT	L	9-5-4	10*17276
		N/A	3/3	921	1/8+	TH EXPLORATION LLC	JOHN R REEVES AND MONA G REEVES	L	9-5-4	10*17275
		N/A	4/4	╁	1/8+	TH EXPLORATION LLC	DAVID H WILSON	88	9-5-4	10*17274
		N/A	8	+	1/8+	TH EXPLORATION LLC	PATRICK S GALLAGHER AND JOYCE ANN FOUNDS		9-5-4	10*17208
		N/A	524	_	1/8+	TH EXPLORATION LLC	SANDRA JEAN WILSON		9-5-4	10*17205
		N/A	141	921	1/8+	TH EXPLORATION LLC	THOMAS G AND DIANE W BAYLESS	88	9-5-4	10*17198
		N/A	367	-	1/8+	TH EXPLORATION LLC	JAMES N REEVES JR AND RITA M REEVES	BB	9-5-4	10*17157
N/A N/A	N/A	N/A	139	921	1/8+	TH EXPLORATION LLC	HENRI NELL JACKSON KENT BARNES	BB F	9-5-4	10*17156
		N/A	118		1/8+	TH EXPLORATION LLC	JESSE LEON JR AND TERESA GAIL EZELLE	BB	9-5-4	10*17155
		N/A	137	-	1/8+	TH EXPLORATION LLC	CINDY L BARGER	BB	9-5-4	10*17130
		N/A	75		1/8+	TH EXPLORATION LLC	THOMAS RANKIN	BB 1	9-5-4	10*16996
		N/A	79	-	1/8+	TH EXPLORATION LLC	MARYELLEN FOUNDS AND LAUREN FOUNDS	BB N	9-5-4	10*16991
		N/A	376		1/8+	TH EXPLORATION LLC	BRITTANY RICHARDSON	BB E	9-5-4	10*16989
		N/A	355	921	1/8+	TH EXPLORATION LLC	LAURIE EZELL PERRY	BB L	9-5-4	10*16987
N/A N/A		N/A	102		1/8+	TH EXPLORATION LLC	JEREMY COCHENOUR	BB J	9-5-4	10*16977
N/A N/A		N/A	343	-	1/8+	TH EXPLORATION LLC	LESTER G AND CONSTANCE B NICKOLSON	BB L	9-5-4	10*16976
N/A N/A		N/A	70		1/8+	TH EXPLORATION LLC	DENNIS P FLORY AND BARBARA EZELL FLORY	BB [9-5-4	10*16962
N/A N/A		N/A	105		1/8+	TH EXPLORATION LLC	MARY BARCAW DUKE	BB N	9-5-4	10*16902
N/A N/A		N/A	498		1/8+	TH EXPLORATION LLC	BEVERLY ANN STORTS	BB B	9-5-4	10*16880
N/A N/A		N/A	501		1/8+	TH EXPLORATION LLC	MARK E STORTS AND LESLEY A STORTS	BB N	9-5-4	10*16879
N/A N/A		N/A	504		1/8+	TH EXPLORATION LLC	MICHAEL W STORTS AND JESSICA M STORTS	BB N	9-5-4	10*16868
N/A N/A		N/A	334	921	1/8+	TH EXPLORATION LLC	TINA MOORE	8B T	9-5-4	10*16863
N/A N/A		N/A	73		1/8+	TH EXPLORATION LLC	JAMES B FOUNDS AND LYNN M MOWERY	BB J.	9-5-4	10*16839
N/A N/A		N/A	82		1/8+	TH EXPLORATION LLC	ROBERT G FUNARI	BB R	9-5-4	10*16838
N/A N/A		N/A	472		1/8+	TH EXPLORATION LLC	TERRY L POFF AND THELMA A POFF	BB T	9-5-4	10*16837
N/A N/A		N/A	507		1/8+	TH EXPLORATION LLC	RICK A STORTS AND LENORE A STORTS		9-5-4	10*16836
Assignment Assignment	Assignment Assig	Assignment As	Page	Deed Book/Page	Royalty	Grantee, Lessee, Etc.	Grantor, Lessor, Etc.	Tag	Parcel	Lease ID

N/A	N/A	N/A	N/A	136	908	1/8+	TH EXPLORATION LLC		9-5-4	10*47051.223.24
N/A	N/A	N/A	N/A	79	908	1/8+	TH EXPLORATION LLC		9-5-4	10*47051.223.23
N/A	N/A	N/A	N/A	74	908	1/8+	TH EXPLORATION LLC	ВВ	9-5-4	10*47051.223.22
N/A	N/A	N/A	N/A	19	908	1/8+	TH EXPLORATION LLC	ВВ	9-5-4	10*47051.223.21
N/A	N/A	N/A	N/A	24	908	1/8+	TH EXPLORATION LLC		9-5-4	10*47051.223.20
N/A	N/A	N/A	N/A	629	907	1/8+	TH EXPLORATION LLC		9-5-4	10*47051.223.19
N/A	N/A	N/A	N/A	57	908	1/8+	TH EXPLORATION LLC		9-5-4	10*47051.223.18
N/A	N/A	N/A	N/A	9	908	1/8+	TH EXPLORATION LLC	BB RALPH E HUNTER JR AND CHARLOTTE HUNTER	9-5-4	10*47051.223.17
N/A	N/A	N/A	N/A	64	908	1/8+	TH EXPLORATION LLC		9-5-4	10*47051.223.16
N/A	N/A	N/A	N/A	14	908	1/8+	TH EXPLORATION LLC		9-5-4	10*47051.223.15
N/A	N/A	N/A	N/A	639	907	1/8+	TH EXPLORATION LLC		9-5-4	10*47051.223.14
N/A	N/A	N/A	N/A	649	907	1/8+	TH EXPLORATION LLC		9-5-4	10*47051.223.8
N/A	N/A	N/A	N/A	4	908	1/8+	TH EXPLORATION LLC		9-5-4	10*47051.223.7
N/A	N/A	N/A	N/A	634	907	1/8+	TH EXPLORATION LLC		9-5-4	10*47051.223.6
N/A	N/A	N/A	N/A	641	907	1/8+	TH EXPLORATION LLC		9-5-4	10*47051.223.5
N/A	N/A	N/A	N/A	324	885	1/8+	TH EXPLORATION LLC	BB ROBERT A LEADBETTER AND M REBECCA LEADBETTER	9-5-4	10*47051.223.3
N/A	N/A	N/A	N/A	321	885	1/8+	TH EXPLORATION LLC		9-5-4	10*47051.223.2
N/A	N/A	N/A	N/A	216	877	1/8+	TH EXPLORATION LLC	BB JEAN ANNE GORBY STORCH AIF JOHN HERMAN STORCH	9-5-4	10*47051.223.1
N/A	N/A	N/A	N/A	631	1025	1/8+	TH EXPLORATION LLC	BB STONE HILL MINERALS HOLDINGS LLC	9-5-4	10*25628
N/A	N/A	N/A	N/A	11	1035	1/8+	TH EXPLORATION LLC	BB MANAGEMENT	9-5-4	10*22630
N/A	N/A	N/A	N/A	717	949	1/8+	TH EXPLORATION LLC	BB ROBERT J MILLS & SHERRA SUE MILLS	9-5-4	10*19939
N/A	NI/A	N/A	N/A	2,00	2 1	1,0		L	9-5-4	10*19695.1
N/A	N/A	N/A	N/A	333	944	1/8+	TH EXPLORATION LLC		V 3 0	10*1000E 1
N/A	N/A	N/A	N/A	333	944	1/8+	TH EXPLORATION LLC	BB GENERAL RECEIVER OF MARSHALL COUNTY ATTN: BERNIE TWIGG	9-5-4	10*19695
N/A	N/A	N/A	N/A	145	936	1/8+	TH EXPLORATION LLC	BB MARIO R FUNARI	9-5-4	10*19693
N/A	N/A	N/A	N/A	484	924	1/8+	TH EXPLORATION LLC	BB KENDRA WALISA	9-5-4	10*19692
N/A	N/A	N/A	N/A	633	942	1/8+	↓	BB EXECUTOR	9-5-4	10*19524
N/A	N/A	N/A	N/A	264	927	1/8+	TH EXPLORATION LLC	BB DALE P WARD AND CYNTHIA J WARD	9-5-4	10*18022
N/A	N/A	N/A	N/A	26/	92/	1/8+	TH EXPLORATION LLC		9-5-4	10*18021
N/A	N/A	N/A	N/A	380	925	1/8+	TH EXPLORATION LLC	BB HOLLY SUE CUTHBERT	9-5-4	10*17983
N/A	N/A	N/A	N/A	116	921	1/8+	TH EXPLORATION LLC		9-5-4	10*17744
N/A	N/A	N/A	N/A	332	921	1/8+	TH EXPLORATION LLC	BB MARY CHRISTINE MCKENNA	9-5-4	10*17589
N/A	N/A	N/A	N/A	325	921	1/8+	TH EXPLORATION LLC	BB JAMES M JACKSON	9-5-4	7-10*17588
N/A	N/A	N/A	N/A	108	921	1/8+	TH EXPLORATION LLC		9-5-4	10*17566
N/A	N/A	N/A	N/A	327	921	1/8+	TH EXPLORATION LLC		9-5-4	10*17565
N/A	N/A	N/A	N/A	340	921	1/8+	TH EXPLORATION LLC		9-5-4	10*17564
N/A	N/A	N/A	N/A	24	927	1/8+	TH EXPLORATION LLC		9-5-4	10*17561
N/A	N/A	N/A	N/A	361	921	1/8+	TH EXPLORATION LLC		9-5-4	10*17554
N/A	N/A	N/A	N/A	144	921	1/8+	TH EXPLORATION LLC		9-5-4	10*17552
N/A	N/A	N/A	N/A	160	952	1/8+	TH EXPLORATION LLC		9-5-4	€~ 10*17538

NI 4 2020

7-6	⊱ WW-6A1 Supplement	ppleme	nt							Operator's Well No.	Heav	en Hill 3N - 16HU
<u> </u>	Lease ID	Parcel	Tag	Grantor, Lessor, Etc.	Grantee, Lessee, Etc.	Royalty	Deed Book/Page	ok/Page	Assignment	Assignment	Assignment	Assignment
دم	10*47051.223.25	9-5-4	ВВ	JOANNE WELCH	TH EXPLORATION LLC	1/8+	908	141	N/A	N/A	N/A	N/A
	10*47051.223.26	9-5-4	88	WENDY L SMARKEL	TH EXPLORATION LLC	1/8+	908	69	N/A	N/A	N/A	N/A
78	~ 10*47051.223.27	9-5-4	ВB	TIMI J HOBBS	TH EXPLORATION LLC	1/8+	908	277	N/A	N/A	N/A	N/A
C	10*47051.223.28	9-5-4	ВВ	KAREN S GAST	TH EXPLORATION LLC	1/8+	908	150	N/A	N/A	N/A	N/A
P	10*47051.223.30	9-5-4	BB	LAURIE DRIGGERS MANDERSON	TH EXPLORATION LLC	1/8+	908	165	N/A	N/A	N/A	N/A
-	10*47051.223.33	9-5-4	88	NANCY C HOUSLEY	TH EXPLORATION LLC	1/8+	908	187	N/A	N/A	N/A	N/A
e, '	10*47051.223.34	9-5-4	ВВ	JOHN CIAFFAGLIONE	TH EXPLORATION LLC .	1/8+	908	170	N/A	N/A	N/A	N/A
, á	10*47051.223.35	9-5-4	BB	DEBRA L CIAFFAGLIONE	TH EXPLORATION LLC	1/8+	908	192	N/A	N/A	N/A	N/A

RECEIVED
Office of Oil and Gas

DPG LAND SERVICE 6000 TOWN CENTER BLVD STE 145 CANDNGBURG, PA 15317-5841

BOOK 0 0 3 6 PAGE 0 1 4 8

STATE OF WEST VIRGINIA
COUNTY OF MARSHALL

Jam Pest
MARSHALL County 12:43:01 P8
Instrument No 1404876
Date Recorded 05/20/2016
Document Type ASN
Pages Recorded 20
Book-Page 36-148
Recording Fee \$20.00
Additional \$8.00

ASSIGNMENT AND CONVEYANCE

THIS ASSIGNMENT AND CONVEYANCE (the "Assignment") is made and entered into this 17th day of May, 2016 (the "Effective Date"), by and between CHEVRON U.S.A. INC. (hereinafter "Assignor") and TH EXPLORATION, LLC (hereinafter "Assignee") pursuant to the terms of that certain Acreage Trade Agreement between the Assignor and the Assignee dated May 2, 2016 (the "Acreage Trade Agreement"). Capitalized terms used but not defined herein and defined in the Acreage Trade Agreement shall have the meanings given to such terms in the Acreage Trade Agreement.

WITNESSETH:

WHEREAS, Assignor desires to assign, set over, and transfer to Assignee all of Assignor's right, title, and interest in and to those certain Oil and Gas Leases situated in Marshall County, West Virginia, as described in Exhibit "A", and as depicted in Exhibits "A-1" and "A-2", attached hereto and made a part hereof (hereinafter the "Leases"); and

WHEREAS, Assignor desires to assign, set over, and transfer to Assignee all of Assignor's right, title, and interest in and to the Leases as described below.

NOW, THEREFORE, for good and valuable consideration, the receipt and sufficiency of which are hereby acknowledged, and subject to the limited warranties, restrictions and conditions hereinafter mentioned, the parties hereto, intending to be legally bound, do covenant and agree as follows:

1. Assignment. Assignor does hereby grant, bargain, sell, convey, deliver, assign, set over and transfer, as of the Effective Date, to Assignee, its respective successors and assigns, forever, all of Assignor's right, title and interest in and to the Leases, and the lands covered thereby, together with all rights incident thereto and appurtenances thereon, except that Assignor accepts and reserves from this Assignment the Chevron ORRI previously conveyed to Assignor and as described in that certain Memorandum of Assignment of Oil and Gas Lease Interests dated November 6, 2012 by and between Cornell Holdings Incorporated and Chevron U.S.A. Inc., which is recorded at Book 0028, Page 0239 in the Office of the County Clerk of Marshall County, West Virginia.

TO HAVE AND TO HOLD such right, title and interest in and to the Leases unto Assignee or its designee, and their respective successors and assigns, forever, in accordance with the provisions of this Assignment.

2. Special Warranty. Assignor represents and warrants that Assignor has not conveyed or otherwise encumbered (other than Permitted Encumbrances) its interest in the Conveyed Interests since the time that Assignor obtained its interests in the Leases. Assignor does covenant, promise and agree, to and with the Assignee, its respective successors and assigns, to forever specially warrant and defend the title to the Leases or portions thereof included under this Assignment, unto the Assignee and its respective successors and assigns, against the lawful claims of Assignor, and all persons claiming, or to claim, the same or any part thereof, by, through or under Assignor.

75 min

RECEIVED
Office of Oil and Gas

DZUZ B F



STATE OF WEST VIRGINIA

COUNTY OF MARSHALL

MEMORANDUM OF ASSIGNMENT OF OIL AND GAS LEASES

Se 35

8

This MEMORANDUM OF ASSIGNMENT OF OIL AND GAS LEASES ("Memorandum") dated as of Scale the Tet, Talk (the "Effective Date"), is made by and between Chevron U.S.A. Inc., a Pennsylvania corporation, with an address at 700 Cherrington Parkway, Coraopolis, PA 15108 ("Chevron" or "Assignor") and TH Exploration, LLC, Texas limited liability company, with an address at 1320 S. University Drive, Suite 500, Fort Worth, TX 76107 ("Assignee"). Chevron and Assignee are each referred to herein as a "Party" and collectively as the "Parties." Capitalized terms used but not defined herein shall have the meaning ascribed to those terms in that certain Assignment of Oil and Gas Leases between the Parties dated September 7th, Toly ("Assignment").

- A. Notice is hereby given that the Parties have entered into the Assignment, pursuant to which Chevron assigned to Assignce all of Assignor's right, title, and interest in and to those certain Leases situated in Marshall County, West Virginia, less and except certain identified portions, as described in Exhibit "A", attached hereto and made a part hereof.
- B. Chevron does covenant, promise and agree, to and with the Assignee, its respective successors and assigns, to forever specially warrant and defend the title to the Leases or portions thereof included under the Assignment and this Memorandum, unto the Assignee and its respective successors and assigns, against the lawful claims of Chevron, and all persons claiming, or to claim, the same or any part thereof, by, through or under Chevron.
- C. Preparation of this Memorandum has been a joint effort of the Parties and it must not be construed more severely against any of the Parties than against any other.
- D. This Memorandum is subject to and expressly incorporates the terms of the Assignment. The Assignment will govern to the extent of any conflict between the terms of this Memorandum and the Assignment.
- E. In consideration of the mutual promises set out in this Assignment, and other good and valuable consideration, the receipt and sufficiency of which is hereby acknowledged, the Parties agree to be bound by the terms of this Assignment.

IN WITNESS WHEREOF, this Memorandum is executed this 1th day of September, 2018.

Marshall County
Jan Pest, Clerk
Instrument 1445509
09/11/2018 @ 02:17:18 PM
ASSIGNMENTS
Book 42 @ Page 435
Pages Recorded 7
Recording Cost \$ 13.0

RECEIVED Office of Oil and Gas

4 2020

MEMORANDUM OF AGREE

This Memorandum of Agreement is entered into this A of February. 2018, between TUG HILL OPERATING, LLC (THQ), a Texas limited liability company, whose address is 1320 S. University Blvd., Suite 500, Fort Worth, TX 76107 and CHEVRON U.S.A., INC. (Chevron), a Pennsylvania corporation, whose address is 700 Cherrington Parkway, Coraopolis, PA 15108.

PARTIES AND AGREEMENT REFERENCE: THQ and Chevron entered into a letter agreement ("Letter Agreement") dated February ("Letter Agreement") dated February ("Letter Agreement") Date") outlining pursuit of definitive agreements to allow THQ the right to permit, drill, extract, produce and market oil and gas from those certain oil and gas interests controlled by Chevron in the Meade District of Marshall County, West Virginia, as more fully described in Exhibit A attached hereto, made a part hereof, and incorporated herein by reference.

- 1. **TERM**: The rights granted in the Letter Agreement will terminate upon the earlier of (i) one hundred eighty (180) days from the Commencement Date, (ii) Chevron's revocation of the rights granted in the Letter Agreement, or (iii) the parties entering into the definitive agreement described in the Letter Agreement. Upon termination of the Letter Agreement under subsection (i) or (ii) of the immediately preceding sentence, THQ will record a surrender of this Memorandum and withdraw any related well work permit
- 2. MEMORANDUM FOR RECORDING PURPOSES ONLY: This Memorandum is for recording purposes only and does not supplement or supersede the parties' respective rights set forth in the Letter Agreement or other agreements.

IN WITNESS WHEREOF, the parties have signed their names hereto as of the date first above written.

Tug Hill Operating, LLC

By: Sean Willis

Its: VP, Engineering &

Development Manager - Appalachia

Chevron U.S.A

Attomey-in-Fact

Marshall County Jan Pest, Clerk Instrument 1436705 02/16/2018 @ 02:16:57 PM AGREEMENT Book 960 @ Page 409

Pages Recorded 2

Recording Cost \$

11.00

RECEIVED Office of Oil and Gas

JAN 1 4 2020



January 7, 2020

WV Department of Environmental Protection Office of Oil & Gas 601 57th Street, SE Charleston, WV 25304 Attention: Laura Adkins

RE: Heaven Hill 3N-16HU

Subject: Road Crossing Letter

Dear Laura:

Tug Hill Operating, LLC will not be drilling, extracting or producing any minerals under any WV County or State Routes in the area reflected on the Heaven Hill 3N-16HU well plat.

If your office has any questions or concerns regarding the contents of this letter, please do not hesitate to contact me directly at 304-376-0111, or by email at amiller@tug-hillop.com.

Sincerely,

Amy L. Miller

Permitting Specialist - Appalachia Region

RECEIVED
Office of Oil and Gas

JAN 1 4 2020

WW-6AC (1/12)

STATE OF WEST VIRGINIA DEPARTMENT OF ENVIRONMENTAL PROTECTION, OFFICE OF OIL AND GAS **NOTICE CERTIFICATION**

API No. 47- 051

Date of Notice	ce Certification: 01/07/2020		PI No. 47- <u>-</u>		
			perator's W		
		V	Vell Pad Nar	ne: Heaven	Hill 3
Notice has l	been given:				
	ne provisions in West Virginia Cod	e § 22-6A, the Operator has provid	ded the requi	red parties v	vith the Notice Forms listed
	tract of land as follows:	_	_		
State:	West Virginia			26,244.97	
County:	Marshall		_	406,566.88	Di 04(44)
District:	Meade	Public Road Acces		eater Lane (Co.	
Quadrangle:	Glen Easton 7.5'	Generally used farm	n name: R	icky L. Whitlatch	1
Watershed:	(HUC 10) Fish Creek				
it has provide information reduirements of giving the requirements Virginia Code	the secretary, shall be verified and ed the owners of the surface desc equired by subsections (b) and (c), surface owner notice of entry to of subsection (b), section sixteen e § 22-6A-11(b), the applicant shal have been completed by the applic	ribed in subdivisions (1), (2) and section sixteen of this article; (ii) survey pursuant to subsection (a) of this article were waived in w I tender proof of and certify to the	d (4), subsecting that the requirements, section tendering by the	tion (b), sec irement was of this arti- e surface ov	ction ten of this article, the deemed satisfied as a resul- cle six-a; or (iii) the notice wner; and Pursuant to Wes
that the Ope	West Virginia Code § 22-6A, the Grator has properly served the requience. ECK ALL THAT APPLY		s Notice Cert	ification	OOG OFFICE USE ONLY
□ 1. NO	TICE OF SEISMIC ACTIVITY	or NOTICE NOT REQUIRE SEISMIC ACTIVITY WAS			☐ RECEIVED/ NOT REQUIRED
■ 2. NO	TICE OF ENTRY FOR PLAT SUI	RVEY or D NO PLAT SURVEY	Y WAS CON	DUCTED	☐ RECEIVED
□ 3. NO	TICE OF INTENT TO DRILL o	r NOTICE NOT REQUIRE NOTICE OF ENTRY FOR PL WAS CONDUCTED or			☐ RECEIVED/ NOT REQUIRED
		☐ WRITTEN WAIVER BY (PLEASE ATTACH)	Y SURFACE	OWNER	
■ 4. NO	TICE OF PLANNED OPERATION	N			□ received
■ 5. PUI	BLIC NOTICE				☐ RECEIVED
■ 6. NO	TICE OF APPLICATION				☐ RECEIVED

Required Attachments:

The Operator shall attach to this Notice Certification Form all Notice Forms and Certifications of Notice that have been provided to the required parties and/or any associated written waivers. For the Public Notice, the operator shall attach a copy of the Class II Legal Advertisement with publication date verification or the associated Affidavit of Publication. The attached Notice Forms and Certifications of Notice shall serve as proof that the required parties have been noticed as required under West Virginia Code § 22-6A. Pursuant to West Virginia Code § 22-6A-11(b), the Certification of Notice to the person may be made by affidavit of personal service, the return receipt card or other postal receipt for certified mailing. RECEIVED

Office of Oil and Gas

JAN 1 4 2020

WW-6AC (1/12)

Certification of Notice is hereby given:

THEREFORE, I Amy L. Miller , have read and understand the notice requirements within West Virginia Code § 22-6A. I certify that as required under West Virginia Code § 22-6A, I have served the attached copies of the Notice Forms, identified above, to the required parties through personal service, by registered mail or by any method of delivery that requires a receipt or signature confirmation. I certify under penalty of law that I have personally examined and am familiar with the information submitted in this Notice Certification and all attachments, and that based on my inquiry of those individuals immediately responsible for obtaining the information, I believe that the information is true, accurate and complete. I am aware that there are significant penalties for submitting false information, including the possibility of fine and imprisonment.

Well Operator: Tug Hill Operating, LLC

Tug Hill Operating, LLC Ac

By: Amy L. Miller WWW.
Its: Regulatory Analyst - Appalachia

Telephone: 724-749-8388

Address: 380 Southpointe Blvd, Southepointe Plaza II, Suite 200

Canonsburg, PA 15317

Facsimile: 724-338-2030

Email: amiller@tug-hillop.com

NOTARY SEAL

Commonwealth of Pennsylvania - Notary Seal MAUREEN A STEAD - Notary Public Washington County My Commission Expires Jan 28, 2023 Commission Number 1259926 Subscribed and sworn before me this

lay of Vry Allier

Notary Public

My Commission Expires

Oil and Gas Privacy Notice:

The Office of Oil and Gas processes your personal information, such as name, address and telephone number, as part of our regulatory duties. Your personal information may be disclosed to other State agencies or third parties in the normal course of business or as needed to comply with statutory or regulatory requirements, including Freedom of Information Act requests. Our office will appropriately secure your personal information. If you have any questions about our use or your personal information, please contact DEP's Chief Privacy Officer at deprivacyofficer@wv.gov.

RECEIVED
Office of Oil and Gas

AN 1 4 2020

API NO. 47- 051 - OPERATOR WELL NO. Heaven Hill 3N-16HU

Well Pad Name: Heaven Hill 3

STATE OF WEST VIRGINIA DEPARTMENT OF ENVIRONMENTAL PROTECTION, OFFICE OF OIL AND GAS NOTICE OF APPLICATION

Notice Time Requirement: notice shall be provided no later than the filing date of permit application. Date of Notice: 1/7/2020 Date Permit Application Filed: 1/8/2020 Notice of: PERMIT FOR ANY ☐ CERTIFICATE OF APPROVAL FOR THE WELL WORK CONSTRUCTION OF AN IMPOUNDMENT OR PIT Delivery method pursuant to West Virginia Code § 22-6A-10(b) ✓ REGISTERED ☐ METHOD OF DELIVERY THAT REQUIRES A PERSONAL RECEIPT OR SIGNATURE CONFIRMATION SERVICE MAIL Pursuant to W. Va. Code § 22-6A-10(b) no later than the filing date of the application, the applicant for a permit for any well work or for a certificate of approval for the construction of an impoundment or pit as required by this article shall deliver, by personal service or by registered mail or by any method of delivery that requires a receipt or signature confirmation, copies of the application, the erosion and sediment control plan required by section seven of this article, and the well plat to each of the following persons: (1) The owners of record of the surface of the tract on which the well is or is proposed to be located; (2) The owners of record of the surface tract or tracts overlying the oil and gas leasehold being developed by the proposed well work, if the surface tract is to be used for roads or other land disturbance as described in the erosion and sediment control plan submitted pursuant to subsection (c), section seven of this article; (3) The coal owner, operator or lessee, in the event the tract of land on which the well proposed to be drilled is located [sic] is known to be underlain by one or more coal seams; (4) The owners of record of the surface tract or tracts overlying the oil and gas leasehold being developed by the proposed well work, if the surface tract is to be used for the placement, construction, enlargement, alteration, repair, removal or abandonment of any impoundment or pit as described in section nine of this article; (5) Any surface owner or water purveyor who is known to the applicant to have a water well, spring or water supply source located within one thousand five hundred feet of the center of the well pad which is used to provide water for consumption by humans or domestic animals; and (6) The operator of any natural gas storage field within which the proposed well work activity is to take place. (c)(1) If more than three tenants in common or other co-owners of interests described in subsection (b) of this section hold interests in the lands, the applicant may serve the documents required upon the person described in the records of the sheriff required to be maintained pursuant to section eight, article one, chapter eleven-a of this code. (2) Notwithstanding any provision of this article to the contrary, notice to a lien holder is not notice to a landowner, unless the lien holder is the landowner. W. Va. Code R. § 35-8-5.7.a requires, in part, that the operator shall also provide the Well Site Safety Plan ("WSSP") to the surface owner and any water purveyor or surface owner subject to notice and water testing as provided in section 15 of this rule. ☑ Application Notice ☑ WSSP Notice ☑ E&S Plan Notice ☑ Well Plat Notice is hereby provided to: M COAL OWNER OR LESSEE ☑ SURFACE OWNER(s) Murray Energy Corporation Name: Ricky L. Whitlatch Name: Address: \\$6226 National Road Address: 1044 Yeater Lane Glen Easton, WV 2603\$ St. Clairsville, OH 43950 COAL OPERATOR Name: Address: Name: Same as above coal owner Address: ☑ SURFACE OWNER(s) (Road and/or Other Disturbance) Name: Andrew Whitlatch ☑ SURFACE OWNER OF WATER WELL Address: 942 Yeater Lane AND/OR WATER PURVEYOR(s) Glen Easton, WV 26039 Name: *See supplement page 1A attached Arnie Goodnight, et ux Name: Address: Address: 102 Goodnight Lane Moundsville, WV 26041 ☐ OPERATOR OF ANY NATURAL GAS STORAGE FIELD ☐ SURFACE OWNER(s) (Impoundments or Pits) Name: None Name: None Address: Address: *Please attach additional forms if necessary RECEIVED

JAN 1 4 2020

Office of Oil and Gas

API NO. 47-051 OPERATOR WELL NO. Heaven Hill 3N-16HU
Well Pad Name: Heaven Hill 3

Notice is hereby given:

Pursuant to West Virginia Code § 22-6A-10(b), notice is hereby given that the undersigned well operator has applied for a permit for well work or for a certificate of approval for the construction of an impoundment or pit.

This Notice Shall Include:

Pursuant to W. Va. Code § 22-6A-10(b), this notice shall include: (1) copies of the application; (2) the erosion and sediment control plan required by section seven of this article; and (3) the well plat.

Pursuant to W. Va. Code § 22-6A-10(f), this notice shall include: (1) a statement of the time limits for filing written comments; (2) who may file written comments; (3) the name and address of the secretary for the purpose of filing the comments and obtaining additional information; and (4) a statement that the persons may request, at the time of submitting written comments, notice of the permit decision and a list of persons qualified to test water.

Pursuant to W. Va. Code R. § 35-8-5.7.a, the operator shall provide the Well Site Safety Plan to the surface owner and any water purveyor or surface owner subject to notice and water testing as provided in section 15 of this rule.

Pursuant to W. Va. Code R. § 35-8-15.2.c, this notice shall: (1) contain a statement of the surface owner's and water purveyor's right to request sampling and analysis; (2) advise the surface owner and water purveyor of the rebuttable presumption for contamination or deprivation of a fresh water source or supply; advise the surface owner and water purveyor that refusal to allow the operator to conduct a pre-drilling water well test constitutes a method to rebut the presumption of liability; (3) advise the surface owner and water purveyor of his or her independent right to sample and analyze any water supply at his or her own expense; advise the surface owner and water purveyor whether or not the operator will utilize an independent laboratory to analyze any sample; and (4) advise the surface owner and or water purveyor that he or she can obtain from the Chief a list of water testing laboratories in the subject area capable of and qualified to test water supplies in accordance with standard acceptable methods.

Additional information related to horizontal drilling may be obtained from the Secretary, at the WV Department of Environmental Protection headquarters, located at 601 57th Street, SE, Charleston, WV 25304 (304-926-0450) or by visiting www.dep.wv.gov/oil-and-gas/pages/default.aspx.

Well Location Restrictions

Pursuant to W. Va. Code § 22-6A-12, Wells may not be drilled within two hundred fifty feet measured horizontally from any existing water well or developed spring used for human or domestic animal consumption. The center of well pads may not be located within six hundred twenty-five feet of an occupied dwelling structure, or a building two thousand five hundred square feet or larger used to house or shelter dairy cattle or poultry husbandry. This limitation is applicable to those wells, developed springs, dwellings or agricultural buildings that existed on the date a notice to the surface owner of planned entry for surveying or staking as provided in section ten of this article or a notice of intent to drill a horizontal well as provided in subsection (b), section sixteen of this article was provided, whichever occurs first, and to any dwelling under construction prior to that date. This limitation may be waived by written consent of the surface owner transmitted to the department and recorded in the real property records maintained by the clerk of the county commission for the county in which such property is located. Furthermore, the well operator may be granted a variance by the secretary from these distance restrictions upon submission of a plan which identifies the sufficient measures, facilities or practices to be employed during well site construction, drilling and operations. The variance, if granted, shall include terms and conditions the department requires to ensure the safety and protection of affected persons and property. The terms and conditions may include insurance, bonding and indemnification, as well as technical requirements. (b) No well pad may be prepared or well drilled within one hundred feet measured horizontally from any perennial stream, natural or artificial lake, pond or reservoir, or a wetland, or within three hundred feet of a naturally reproducing trout stream. No well pad may be located within one thousand feet of a surface or ground water intake of a public water supply. The distance from the public water supply as identified by the department shall be measured as follows: (1) For a surface water intake on a lake or reservoir, the distance shall be measured from the boundary of the lake or reservoir. (2) For a surface water intake on a flowing stream, the distance shall be measured from a semicircular radius extending upstream of the surface water intake. (3) For a groundwater source, the distance shall be measured from the wellhead or spring. The department may, in its discretion, waive these distance restrictions upon submission of a plan identifying sufficient measures, facilities or practices to be employed during well site construction, drilling and operations to protect the waters of the state. A waiver, if granted, shall impose any permit conditions as the secretary considers necessary. (c) Notwithstanding the foregoing provisions of this section, nothing contained in this section prevents an operator from conducting the activities permitted or authorized by a Clean Water Act Section 404 permit or other approval from the United States Army Corps of Engineers within any waters of the state or within the restricted areas referenced in this section. (d) The well location restrictions set forth in this section shall not apply to any well on a multiple well pad if at least one of the wells was permitted prior to the effective date of this article. (e) The secretary shall, by December 31, 2012, report to the Legislature on the noise, light, dust and volatile organic compounds generated by the drilling of horizontal wells as they relate to the well location restrictions regarding occupied dwelling structures pursuant to this section. Upon a finding, if any, by the secretary that the well location restrictions regarding occupied dwelling structures are inadequate or otherwise require alteration to address the items

API NO. 47-051

OPERATOR WELL NO. Heaven Hill 3N-16HU Well Pad Name: Heaven Hill 3

examined in the study required by this subsection, the secretary shall have the authority to propose for promulgation legislative rules establishing guidelines and procedures regarding reasonable levels of noise, light, dust and volatile organic compounds relating to drilling horizontal wells, including reasonable means of mitigating such factors, if necessary.

Water Well Testing:

Pursuant to West Virginia Code § 22-6A-10(d), notification shall be made, with respect to surface landowners identified in subsection (b) or water purveyors identified in subdivision (5), subsection (b) of this section, of the opportunity for testing their water well. The operator shall provide an analysis to such surface landowner or water purveyor at their request.

Water Testing Laboratories:

Pursuant to West Virginia Code § 22-6A-10(i), persons entitled to notice pursuant to subsection (b) of this section may contact the department to ascertain the names and locations of water testing laboratories in the subject area capable and qualified to test water supplies in accordance with standard accepted methods. In compiling that list of names the department shall consult with the state Bureau for Public Health and local health departments. A surface owner and water purveyor has an independent right to sample and analyze any water supply at his or her own expense. The laboratory utilized by the operator shall be approved by the agency as being certified and capable of performing sample analyses in accordance with this section.

Rebuttable Presumption for Contamination or Deprivation of a Fresh Water Source or Supply:

W. Va. Code § 22-6A-18 requires that (b) unless rebutted by one of the defenses established in subsection (c) of this section, in any action for contamination or deprivation of a fresh water source or supply within one thousand five hundred feet of the center of the well pad for horizontal well, there is a rebuttable presumption that the drilling and the oil or gas well or either was the proximate cause of the contamination or deprivation of the fresh water source or supply. (c) In order to rebut the presumption of liability established in subsection (b) of this section, the operator must prove by a preponderance of the evidence one of the following defenses: (1) The pollution existed prior to the drilling or alteration activity as determined by a predrilling or prealteration water well test. (2) The landowner or water purveyor refused to allow the operator access to the property to conduct a predrilling or prealteration water well test. (3) The water supply is not within one thousand five hundred feet of the well. (4) The pollution occurred more than six months after completion of drilling or alteration activities. (5) The pollution occurred as the result of some cause other than the drilling or alteration activity. (d) Any operator electing to preserve its defenses under subdivision (1), subsection (c) of this section shall retain the services of an independent certified laboratory to conduct the predrilling or prealteration water well test. A copy of the results of the test shall be submitted to the department and the surface owner or water purveyor in a manner prescribed by the secretary. (e) Any operator shall replace the water supply of an owner of interest in real property who obtains all or part of that owner's supply of water for domestic, agricultural, industrial or other legitimate use from an underground or surface source with a comparable water supply where the secretary determines that the water supply has been affected by contamination, diminution or interruption proximately caused by the oil or gas operation, unless waived in writing by that owner. (f) The secretary may order the operator conducting the oil or gas operation to: (1) Provide an emergency drinking water supply within twenty-four hours; (2) Provide temporary water supply within seventy-two hours; (3) Within thirty days begin activities to establish a permanent water supply or submit a proposal to the secretary outlining the measures and timetables to be used in establishing a permanent supply. The total time in providing a permanent water supply may not exceed two years. If the operator demonstrates that providing a permanent replacement water supply cannot be completed within two years, the secretary may extend the time frame on case-by-case basis; and (4) Pay all reasonable costs incurred by the real property owner in securing a water supply. (g) A person as described in subsection (b) of this section aggrieved under the provisions of subsections (b), (e) or (f) of this section may seek relief in court... (i) Notwithstanding the denial of the operator of responsibility for the damage to the real property owner's water supply or the status of any appeal on determination of liability for the damage to the real property owner's water supply, the operator may not discontinue providing the required water service until authorized to do so by the secretary or a court of competent jurisdiction.

Written Comment:

Pursuant to West Virginia Code § 22-6A-11(a), all persons described in subsection (b), section ten of this article may file written comments with the secretary as to the location or construction of the applicant's proposed well work within thirty days after the application is filed with the secretary. All persons described in West Virginia Code § 22-6A-10(b) may file written comments as to the location or construction of the applicant's proposed well work to the Secretary at:

Chief, Office of Oil and Gas Department of Environmental Protection 601 57th St. SE Charleston, WV 25304 (304) 926-0450

Such persons may request, at the time of submitting written comments, notice of the permit decision and a list of persons qualified to test water. NOTE: YOU ARE NOT REQUIRED TO FILE ANY COMMENT.

API NO. 47- 051 -

OPERATOR WELL NO. Heaven Hill 3N-16HU

Well Pad Name: Heaven Hill 3

Time Limits and Methods for Filing Comments.

The law requires these materials to be served on or before the date the operator files its Application. You have THIRTY (30) DAYS after the filing date to file your comments. Comments must be filed in person or received in the mail by the Chief's office by the time stated above. You may call the Chief's office to be sure of the date. Check with your postmaster to ensure adequate delivery time or to arrange special expedited handling. If you have been contacted by the well operator and you have signed a "voluntary statement of no objection" to the planned work described in these materials, then the permit may be issued at any time.

Pursuant to West Virginia Code § 22-6A-11(c)(2), Any objections of the affected coal operators and coal seam owners and lessees shall be addressed through the processes and procedures that exist under sections fifteen, seventeen and forty, article six of this chapter, as applicable and as incorporated into this article by section five of this article. The written comments filed by the parties entitled to notice under subdivisions (1), (2), (4), (5) and (6), subsection (b), section ten of this article shall be considered by the secretary in the permit issuance process, but the parties are not entitled to participate in the processes and proceedings that exist under sections fifteen, seventeen or forty, article six of this chapter, as applicable and as incorporated into this article by section five of this article.

Comment Requirements

Your comments must be in writing and include your name, address and telephone number, the well operator's name and well number and the approximate location of the proposed well site including district and county from the application. You may add other documents, such as sketches, maps or photographs to support your comments.

Disclaimer: All comments received will be placed on our web site http://www.dep.wv.gov/oil-and-gas/Horizontal-Permits/Pages/default.aspx and the applicant will automatically be forwarded an email notice that such comments have been submitted. The applicant will be expected to provide a response to comments submitted by any surface owner, water purveyor or natural gas storage operator noticed within the application.

Permit Denial or Condition

The Chief has the power to deny or condition a well work permit. Pursuant to West Virginia Code § 22-6A-8(d), the permit may not be issued or be conditioned, including conditions with respect to the location of the well and access roads prior to issuance if the director determines that:

- (1) The proposed well work will constitute a hazard to the safety of persons;
- (2) The plan for soil erosion and sediment control is not adequate or effective;
- (3) Damage would occur to publicly owned lands or resources; or
- (4) The proposed well work fails to protect fresh water sources or supplies.

A permit may also be denied under West Virginia Code § 22-6A-7(k), the secretary shall deny the issuance of a permit if the secretary determines that the applicant has committed a substantial violation of a previously issued permit for a horizontal well, including the applicable erosion and sediment control plan associated with the previously issued permit, or a substantial violation of one or more of the rules promulgated under this article, and in each instance has failed to abate or seek review of the violation within the time prescribed by the secretary pursuant to the provisions of subdivisions (1) and (2), subsection (a), section five of this article and the rules promulgated hereunder, which time may not be unreasonable.

Pursuant to West Virginia Code § 22-6A-10(g), any person entitled to submit written comments to the secretary pursuant to subsection (a), section eleven of this article, shall also be entitled to receive from the secretary a copy of the permit as issued or a copy of the order modifying or denying the permit if the person requests receipt of them as a part of the written comments submitted concerning the permit application. Such persons may request, at the time of submitting written comments, notice of the permit decision and a list of persons qualified to test water.



API NO. 47-051 OPERATOR WELL NO. Heaven Hill 3N-16HU
Well Pad Name: Heaven Hill 3

Address: 380 Southepointe Blvd, Southpointe Plaza II, Suite 200

Notice is hereby given by:

Well Operator: Tug Hill Operating, LLC

Telephone: 724-749-8388

Email: amiller@tug-hillop.com

anystice

whyspine

Oil and Gas Privacy Notice:

The Office of Oil and Gas processes your personal information, such as name, address and telephone number, as part of our regulatory duties. Your personal information may be disclosed to other State agencies or third parties in the normal course of business or as needed to comply with statutory or regulatory requirements, including Freedom of Information Act requests. Our office will appropriately secure your personal information. If you have any questions about our use or your personal information, please contact DEP's Chief Privacy Officer at deprivacyofficer@wv.gov.

COMMONWEALTH OF PENNSYLVANIA

NOTARIAL SEAL
Chester Arthur West IV, Notary Public
Pine Twp., Allegheny County
My Commission Expires Feb. 10, 2020
MEMBER, PENNSYLVANIA ASSOCIATION OF NOTARIES

Subscribed and sworn before mothis 31 day of Dic., 2019.

Notary Public

Canonsburg, PA 15317

Facsimile: 724-338-2030

My Commission Expires 2-1

RECEIVED
Office of Oil and Gas

AN 1 4 2020

Exhibit WW-6A

Supplement Pg. 1A

Tug Hill Operating, LLC 380 Southpointe Blvd, Suite 200 Cannonsburg, PA 15137

Residences within Two-Thousand Feet (2,000')

Well: Heaven Hill 3N – 16HU
District: Meade (Residence #1)

State: WV

There is one (1) residence, no business or commercial sites, no churches, no schools or emergency facilities within two-thousand feet (2,000') of the above referenced well location.

Residence (#1)

TM 7 Pcl. 30

Ricky L. Whitlatch **Phone:** 304-843-1168

Physical Address: 1044 Yeater Ln.

Glen Easton, WV 26039

Tax Address:

Same

RECEIVED Office of Oil and Gas

AN 1 4 2020

WW-6A3 (1/12)

STATE OF WEST VIRGINIA DEPARTMENT OF ENVIRONMENTAL PROTECTION, OFFICE OF OIL AND GAS NOTICE OF ENTRY FOR PLAT SURVEY

	ime Red	quirement: N	otice shall be prov	ided at	least SEVEN (7)	lays but no more tha	an FORTY-FIVE	(45) days	prior to	
entry Date of 1	Notice:	5/13/2019	Date of Plan	nned E	ntry: 5/20/2019					
Delivery	method	l pursuant to	West Virginia C	ode § 2	2-6A-10a					
□ PEI	RSONA	. D F	REGISTERED		METHOD OF D	ELIVERY THAT R	EOUIRES A			
	RVICE		MAIL			NATURE CONFIL				
									2-2-510	
on to the but no m beneath s owner of and Sedi Secretary enable th	surface ore than such trace mineral ment Co y, which he surfac	tract to condu forty-five day to that has filed is underlying s ntrol Manual statement sha e owner to obt	ct any plat surveys is prior to such end a declaration pur uch tract in the count the statutes and the statutes and the include contact than copies from the	s requir try to: (suant to ounty ta ind rules informa	ed pursuant to this 1) The surface own 2) section thirty-six 2) x records. The not 3) related to oil and a 4) tion, including the	lication, the operato article. Such notice her of such tract; (2) article six, chapter ice shall include a st as exploration and p address for a web p	shall be provided to any owner or le twenty-two of this attement that copie production may be	at least sevessee of coaccode; and es of the state obtained f	en days al seam (3) any ate Eros rom the	s s sion
Notice is	hereby	provided to:								
SUF	RFACE	OWNER(s)			■ co	AL OWNER OR LE	ESSEE			
Name: R						Murray Energy Corp.				
Address:				-	The second secon	46226 National Road				
Glen Eastor					St. Clairsvi	le, OH 43950				
Name: A										
Address:					■ MI	NERAL OWNER(s)				
Glen Eastor				_	Name:	Ricky L. Whitlatch				
Name: A					Address	1044 Yeater Lane				
Address:		Inight Lane		-		The state of the s	SUPPLEMENT PAGE**			
_	MOUNUSVI	lle, WV 26041			*please at	ach additional forms if n	ecessary			
Pursuant a plat sur State:	to West	he tract of lan est Virginia		notice is		the undersigned we	Lat: 39.8083194, Long	g: -80.6931660	o condu	ict
County: District:		rshall ade			Watershed:	Access:	Yeater Lane (CO. Rt. HUC-10 Fish Creek	21/11)		
Quadran	_	en Easton 7.5'				sed farm name:	Ricky L. Whitlatch			
Copies of may be of Charlesto obtained Notice if Well Opto Telephon	of the state obtained on, WV from the state of the state	te Erosion and from the Secr 25304 (304-9 e Secretary by by given by: Tug Hill Operating, 724-0749-8388	etary, at the WV I 26-0450). Copies visiting <u>www.der</u>	Departm of such o.wv.go	al and the statutes a tent of Environment documents or addy/oil-and-gas/page	and rules related to ontal Protection head of itional information of the state of t	oil and gas explora quarters, located at related to horizont Soutpointe Plaza II, Suite	and drilling	treet, S may be	E, Office of Ci
Oil and The Offi	Gas Pi	rivacy Notice	e: esses your person	al infor	mation, such as na	:	phone number, as	partsof our	≃ r regula	tory

duties. Your personal information may be disclosed to other State agencies or third parties in the normal course of business or as needed to comply with statutory or regulatory requirements, including Freedom of Information Act requests. Our office will appropriately secure your personal information. If you have any questions about our use or your personal information, please contact

DEP's Chief Privacy Officer at depprivacyofficer@wv.gov.

Operator Well No. Heaven Hill Unit 3N-16HU

WW-6A3 Notice of Entry for Plat Survey Attachment 1 of 1

Mineral Owner(s):

Name: Address: Arnie Goodnight ET UX 102 Goodnight Lane

Moundsville, WV 26041

Bounty Minerals III Acquisitions, LLC 777 Main Street – Suite 850

Ft. Worth, TX 76102

Andrew Whitlatch 982 Yeater Lane

Glen Easton, WV 26039

WW-6A5 (1/12)

STATE OF WEST VIRGINIA DEPARTMENT OF ENVIRONMENTAL PROTECTION, OFFICE OF OIL AND GAS NOTICE OF PLANNED OPERATION

Notice Time Date of Notic	Requirement: notice shall be provided a ce: 01/07/2020 Date Permit A	no later than the filing Application Filed: 01/6	date of permit 08/2020	application.
Delivery met	hod pursuant to West Virginia Code §	22-6A-16(c)		
■ CERTI	FIED MAIL	HAND		
The state of the s	RN RECEIPT REQUESTED	DELIVERY		
return receipt the planned of required to be drilling of a l damages to th (d) The notice of notice. Notice is here (at the address: Name: Ricky Address: 1044 Glen Notice is here	requested or hand delivery, give the surpoperation. The notice required by this seprovided by subsection (b), section tenderizontal well; and (3) A proposed surpoperation of the surface affected by oil and gas operations required by this section shall be given be by provided to the SURFACE OWNER I listed in the records of the sheriff at the L. Whitlatch Yeater Lane Easton, WV 26039	face owner whose land subsection shall inclu of this article to a surfface use and compensons to the extent the dato the surface owner at the compensor of t	A will be used for de: (1) A copy ace owner whose action agreement amages are compate the address list. Andrew Whittatch S: 942 Yeater Lane Glen Easton, WV 2	
operation on	the surface owner's land for the purpose			
State:	West Virginia	— UTM NAD 8	3 Easting:	526,244.97
County:	Marshall		Northing:	4,406,566.88
District:	Meade	Public Road		Yeater Lane (Co. Rt. 21/11)
Quadrangle: Watershed:	Glen Easton 7.5' (HUC 10) Fish Creek	Generally use	ed farm name:	Ricky L. Whitlatch
Pursuant to We to be provide morizontal we surface affect information readquarters, gas/pages/defa	d by W. Va. Code § 22-6A-10(b) to a ll; and (3) A proposed surface use and coded by oil and gas operations to the extendated to horizontal drilling may be obtallocated at 601 57 th Street, SE, Charault.aspx.	surface owner whose ompensation agreement the damages are co- ained from the Secret	land will be unt containing an ompensable und ary, at the WV (304-926-0450)	code section; (2) The information required ised in conjunction with the drilling of a offer of compensation for damages to the er article six-b of this chapter. Additional Department of Environmental Protection or by visiting www.dep.wv.gov/oil-and-damages-new-december-19
Telephone:	724-749-8388		Canonsburg, PA 153	
Email:	amiller@tug-hillop.com	Facsimile:	724-338-2030	##
	Privacy Nation	* *************************************		-

Oil and Gas Privacy Notice:

The Office of Oil and Gas processes your personal information, such as name, address and telephone number, as part of our regulatory duties. Your personal information may be disclosed to other State agencies or third parties in the normal course of business or as needed to comply with statutory or regulatory requirements, including Freedom of Information Act requests. Our office will appropriately secure your personal information. If you have any questions about our use or your personal information, please contact DEP's Chief Privacy Officer at deprivacyofficer@wv.gov.

RECEIVED Office of Oil and Gas

AN 1 4 2020

Operator Well No. Heaven Hill Unit 3N-16HU

WW-6A5 Notice of Entry for Plat Survey Attachment 1 of 1

Notice is hereby provided to the SURFACE OWNER(s):

Name:

Arnie Goodnight, et ux

Address:

102 Goodnight Lane

Moundsville, WV 26041



WEST VIRGINIA DEPARTMENT OF TRANSPORTATION

Division of Highways

1900 Kanawha Boulevard East • Building Five • Room 110 Charleston, West Virginia 25305-0430 • (304) 558-3505

January 7, 2020

Byrd E. White, III Secretary of Transportation/ Commissioner of Highways

Jimmy Wriston, P. E. Deputy Secretary/ Deputy Commissioner

James A. Martin, Chief Office of Oil and Gas Department of Environmental Protection 601 57th Street, SE Charleston, WV 25304

Subject: DOH Permit for the Heaven Hill Unit 3 Pad, Marshal County

Heaven Hill 3N-16HU Well Site

Dear Mr. Martin,

This well site will be accessed from a DOH permit #06-2016-0126 which has been issued to Tug Hill Operating, LLC for access to the State Road for a well site located off Marshall County Route 21/11 SLS.

This operator is in compliance with §22-6A-20 of the WV Code. Operator has signed a STATEWIDE OIL AND GAS ROAD MAINTENANCE BONDING AGREEMENT and provided the required Bond. This operator is currently in compliance with the DOH OIL AND GAS POLICY dated October 1, 2018.

Very Truly Yours,

Gary K. Clayton, P.E.

Regional Operations Engineer

Central Office O&G Coordinator



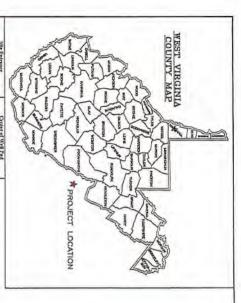
PLANNED ADDITIVES TO BE USED IN FRACTURING OR STIMULATION

Well No. Heaven Hill 3N-16HU

PRODUCT NAME:	CHEMICAL DESCRIPTION:	PRODUCT USE:	HAZARDOUS COMPONENT:
GBW-20C	Hemicellulase Breaker	Breaker - Water	None
ALPHA 1427		Biocide	Glutaraldehyde – CAS#000111-30-8 Quatemary ammonium chloride CAS# 007173-51-5 Alky dimethyl benzyl ammonium Chloride (C12-16) – CAS#068424-85-1 Ethanol – CAS# 000064-17-5 Water – CAS# 007732-18-5
FRAC SAND	Silica Sand (various Mesh sizes)	Proppant	Crystalline silica (quartz) CAS# 14808-60-7
S-8C, Sand	Silica Sand (100 mesh)	Sand	Silica – CAS# 14808-60-7
GW-3LDF		Gellant - Water	Petroleum Distillate Blend – Proprietary, (Not Associated with Diesel Fuel) Guar gum – CAS# 009000-30-0
FRW-18		Friction Reducer	Hydrotreated light distillate CAS# 064742-47-8
Scaletrol		Scale Inhibitor	Ethylene glycol – CAS# 000107-21-1 Diethylene glycol – CAS# 000111-46-6

Office of Oil and Gas
Office of Oil and Gas

NV Department of
Environmental Protection



CCEPTED WVDEP AS-BUIL 500

Site Design Heave

Erosion and Tug M 7

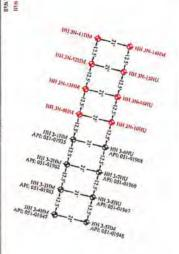
Middle F Longit Latituc

Exhib

3/1/2018

Φ

WYS. WAS E 163317 28
WYS. WAS E 163417
Let. WAD E1. 2643247
UTM 17 WAD E1. 2633247
UTM 17 WAD E2. 263333



Φ

171 7 17 NATE (m) 17 175 50 10 117	0: 4406565,23	Lon, NAD 27: -80 69349693 L	Lst. NAD 27: 39 80857823	Lest NAD \$3:-\$0,09330431	Lat. NAD 83: 39.80865590	WY-N NAD 27 E: 1664713.76 W	WYSN NAD 27 N: 475543-37 W	WY-N NAD 83 E: 1633277.01 W	W.A.W.W. 11 028229 11 C3 CV NV-A.M.	OHS-CHILINALIAN
17 17 17 17	UIM IT NAI	Lon NA	Lat NA	Log. NA	Lat NA	WY-NW	W.V.N.N.	NNAN	WYNN	10.01

THE WALL OF THE PARTY	THE PARTY OF THE P
WY-N NAD 27 E: 160	0
WY-N NAD 27 N: 47	
WY-N NAD 83 E: 16.	N NAD 83 E: 1633272.01
WY-N NAD 83 N: 47	
Hraven Hill 3-2	Heaven IIII J-1HM
UTM 17 NAD 83 (m) E	7 NAD 83 (m) E: 526252-40
UIM 17 NAD 83 (m) N:	7 NAD 83 (m) N: 4406565.23 UTM 17 NAD 83 (m) N:
Log. NAD 27: -80.66	h, NAD 27: -80.69349693
Lat. NAD 27: 39.80	L NAD 27: 39 80857823
Log. NAD 83: 40.65	WYD 23: -20'69330431
Lat. NAD 83: 39.80	L NAD 83: 39.80865590
WY-N NAD 27 E: 16	N NAD 27 E: 1664713.76
WY-N NAD 27 N: 47	N NAD 27 N: 474543-37

	Lon. NAD 27: -80 69347041	69351376
	Lat NAD 27: 39:50851433	0852206
	Lon. NAD 83: -80 69327779	69332114
	Lat. NAD 83: 19.80859200	SD#35573
	WY-NNAD 27 E: 1664720.90	C64703.76
	WY-N NAD 27 N: 478829.60	472822.97
	WY-N NAD 83 E: 1633284.15	103327201
	WV-N NAD 83 N: 478856.74	478859.71
-	Hraven Hill 3-2HM	INH!
-	UTM 17 NAD 83 (m) E: 526236.11	E: 326232.40
5	4406565.23 UTM 17 NAD 83 (m) N: 4406564.39 U	N: 4406565.23
	Log. NAD 27: -80.69343338	69349693
	Lat. NAD 27: 39.80857050	80857823
	Log. NAD 83: 40.69326096	16100060
_	A Street of Balt of the district or reserve	- Andrewa

Lat N	Lat. NAD 83: 19.80839200	-
N.I.W.	W.Y-N.N.AD 27 E: 1664720.90	76
N-V-N	WY-N NAD 27 N: 478829.60	97
W.A.W.	WV-N NAD 83 E: 1633284.15	10
N.Y.W	WY-N NAD 80 N: 478856.74	71
1	Hraven IIII 3-2HM	
UEM 171	52.40 UIM 17 NAD 83 (m) E: 526236.11 UIM 17 1	52.40
ALI WILL	UTM 17 NAD 83 (m) N: 4406364.39	565.23
Lon. Y	Lon. NAD 27: -80.69343338	1.5
Lat.	Lat. NAD 27: 39.80857050	3
Lon.	Log. NAD 83: 40.69326096	2
Lat	Lat. NAD 83: 39.80864817	0
N.V.W	WY-N NAD 27 E: 1664725.90	76
N-T-W	WY-N NAD 27 N: 478840.39	37
W.Y.N	41 WATER 64 13 VR CIVIN Nº A.M.	10.

							_		6	2	
Lon. NAD 27: -80 693 47041	Lat. NAD 27: 39.80851433	Lon NAD 83; -80 69327779	Lat. NAD 83: 39.80839300	W.VN.N.AD 27 E: 1664720.90	W.Y.N. NAD 27 N: 478829.60	WV-N NAD 83 E: 1633284.15	WV-N NAD 83 N: 478856.74	Hraven Hill 3-2HM	UTM 17 NAD 83 (m) E: 526256.11	23 JUN 17 NAD 83 (m) N: 41065/41.39 JUN 17 NAD 8	TOTAL CONTRACTOR CONTRACTOR
Lon NAD 2	Lat NAD 2	Len NAD E	Lat NAD 8	WY-NNAD	GYNN-AM	WWWNADI	WWW.WAD	Heaven	UIM 17 NAD 8	WITH IT NAD &	Tour WATER

Lat NAD	Lat. NAD &3: 39.80860745	2
IVN NA.A.M	WY-N NAD 27 E: 1664696.62	2
WANN'T W	W.YN NAD 27 N; 478823.55	35
WANNY	WY-N NAD 83 E: 1633259.87	87
W.Y.N.N.	WY-N NAD 83 N: 471862.69	3
III	Heaven Hill 3-N-911M	
UTM IT NAD	UTM 17 NAD 83 (m) E: 526254.69	86.05
JAM 17 NAD	UTM 17 NAD 83 (m) N: 4406558.15 J-TM 17 NAD	\$38.99
Lon NAD	Lon. NAD 27: -80.69347041	
Lat NAD	Lat NAD 27: 39.50651433	0
Len NAD	Lon NAD 83: -80 69327779	Z
Lat NAD	Lat. NAD 83: 39.80839300	13
WILNIA	WW-NNAD 27 E: 1664720.90	1.76
YN.Y.Y.W	WY-N NAD 27 N: 478829.60	97
WWW.WW	WV-N NAD 83 E: 1633284.15	107
W.W.W.W	WY-N NAD 83 N: 478856.74	17.71
TANKET.	BOTTO- THE HANGET	

φ

Project Contacts

TM 17 NAD 85 (m) E 256248.69 (UTM 17 NAD 88 (m)) E 556247.27 (UTM 17 NAD 85 (m)) E 356248.69 (UTM 17 NAD 85 (m)) E 556247.27		_		9	WY-W WAD 27 N: 478846 35 WY-W NAD 27 N: 478823 35	_	WY-N NAD 83 N. 478833.09 WY-N NAD 83 N. 478862.69	20.76 0131	-	_	Lat. NAD 27: 39:80852206 Lat. NAD 27: 39:80851433	-	Lat. NAD 83: 39.80839973 Lat. NAD 83: 39.80839200	W	WY-N NAD 27 N: 478822.97 WY-N NAD 27 N: 478820.60	_	9.71 WY.	-		UTM 17 NAD 83 (m) N: 4406565.23 UTM 17 NAD 83 (m) N: 4406564.39	Lon, NAD 27: -80.69149693 Lon, NAD 27: -80.69345358	Lat. NAD 27: 39 80857823 Lat. NAD 27: 39.80857050		Lat. NAD 83: 39.80865590 Lat. NAD 83: 39.80864817	WY-N NAD 27 E: 1664713.76 WY-N NAD 27 E: 1664725.90	WY:N NAD 27 N: 47884J-37 WY:N NAD 27 N: 478840.39	WY-N NAD 83 E: 1633277.01 WY-N NAD 83 E: 1633289.16	W.Y.N NY CA AND SO N: 478820 11 W.Y.N NY	
LTM 17 NAD 83 (m) N: 4406565-92 UTM 17 NAD 83 (m) E: 526241-97	Lat NAD 27: 39:80859369	Len. NAD 83: -\$0.69339101	Lat NAD \$3: 39,80867135	WY-N NAD 27 E 166-869-48	WY-N NAD 27 N: 478849.32	WY-N NAD 83 E: 163325273	WY-N NAD 83 N: 478886.06	01 M 11 MAD NO (m) EL 2/0/20 41	JIM 17 NAD ES (m) N: 4406557-50	Lon NAD 27: -80 69342766	Lat NAD 27: 39.60850660	Len. NAD 83: -80,69323444	Lat NAD 83: 39 80858427	WY.N NAD 27 E: 1664733.04	WV-N NAD 27 N: 478817.02	WW-N NAD 83 E: 1633256-30	WY-N NAD 83 N: 478853,76	Mary IIII Tally	UTM 17 NAD 83 (m) E: 526259.83	17 158 50 HT 18 (m) 83 (m) N: 4105 56 54	Lot. NAD 27:-40 69341023	Lat. NAD 27, 39 80836277	Lon. NAD E3: -80.69321760	Lat NAD 83: 39 80864044	WV-N NAD 27 E: 1654738 04	WY-N NAD 27 N; 478837.41	WY-N NAD 83 E: 163330130	W.Y.N NAD 83 N: 478374.16	Heaven IIII 3-8HU
OLN IN	E	Los	E	WYS	17.1	17.77	W.	11610			E	Lon	5	11.1.	WY.	11.11	WIL		1 KILD	MIN	Len	2	Lon	La	117:	1175	15.1.51	WY:	

t
78
IIII 3N-12IIN
63.51
362,70
88
-
25
-
8
±
£
18

Lat. NAD 27: 39,8083434	38
The County of the County of	100
DIEGO OS - SE OVA	100
Lat NAD 83: 39 808622	51
WV-N NAD 27 E: 166-167	5.18
WY-N NAD 27 N: 478831	101
W.Y.N WAD 83 E: 163323	8.44
WW-N NAD \$3 N: 478868	0.78
IIII 3N-12HM	
UTM 17 NAD 83 (m) E: 526	263.54
UTM 17 NAD 83 (m) N: 406	5362,70
Lon. NAD 27: -80.693600	889
	40
Lon. NAD 83: -80.693407	525
Lat NAD 83: 39,808615	71
577	0.18
WY.N NAD 27 N: 478828	Ŧ

INHIII-NUM	
UTM 17 NAD 83 (m) E: S	262.12
UTM 17 NAD 83 (m) N: 44	5536.46
Lon NAD 27: -\$0.6936	371
9.8	87
Len. NAD \$3: -\$0.6934	109
8	31
WV.N NAD 27 E: 1664	5.18
11.47	4.04
WYW.NAD 83 E: 1633	8.44
3 N: 47	0.78
1111121212121	

DOG BELLINIA	200
Lat. NAD 27: 39:50	0142
Lon NAD 83: -80.65	13436
Lat NAD 83: 39.80	3062
WY-N NAD 27 E: 1664	157.24
WY-N NAD 27 N:4	\$52.30
WY-N NAD 83 E: 16	240.59
W.Y.N NYD 83 N: 43	89.04
HILLACITH	
UTM 17 NAD 83 (m) E: 5	26262.12
6 UTM 17 NAD 83 (m) N:	26556.4
Lon NAD 27: -\$0.6	38371
Lat. NAD 27: 39.80	9287
Len. NAD \$3:-\$0.69	60161
Lat. NAD 83: 39.8086	7654
WV-N NAD 27 E: 16	745.18
WY-N NAD Z7 N: 4	\$14.04
41 12 co (14) 14 14	****



19.81315051 19.80824438 ons (NAD 27)

USGS:

tind WV Rt 2 in
vush for 0.9 mi. Turn
12 Att for 23.6 ft. Turn
12 Att for 23.6 ft. Turn
Follow Co Rt 21 for
12 (Roberts Ridge St
12 (Roberts Ridge St
14 (Roberts Ridge St
15 ft. 2.3 mi.
to Rt 21/11 for 0.9 mi.
f the county road.

φ

Tug IIII Operating, LLC 380 Southpointe Blvd Southpointe Plaza II, Suite 200 Canonaburg, FA 15317

American Geotech, Inc. Kanti Patel 301-340-4277 Off.

Gooff Radler - V.P. Production \$17-632-5200 OFF

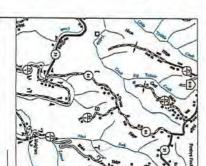
John P. See 304-442-0220 Off. Kraseth Kelly 304338-6935 Off.

OLUSSENS OF ofechnical Engineer

Josathan White - Regulatory Analyst 124-485-2000 Off. 304-689-7676 Cell Tug IIII Operathy



conjunit Continuous Intitutes the place in a licoophin: NO contry licoophin continue: NO contry licoophin continue: NO contry licoophin continue: NO contry licoophin continues			
companies Consumous controlles take place in a fleedplain: XO county fleedplain eventuation: XO		NA	omplefod:
citytites take place in a floodplain: NO ounty floodplain evoduation: NO	0.00	,	
etivites take place in a floodplain: NO	N.	8	county licedylain economistry:
Sociality Continues	,	Ko	n activities take place in a floodplain:
Conditions Conditions	_	L	loodplain Conditions



MISS UTILITY OF WEST VIRGINIA
1-800-245-4848
ment Virginia State tan
section XIV: Chapter 54-0 requires
that you call has besiden 4 days
that you call has besiden 4 days Call before you dig.

IT'S THE LAW

the topographic information thown her terial photography by Blue Mountain 2

dated January 27, 2017

Tug Hill Operating will obtain an Eneroschment Pennit (Form MtM-109) from the WV Department of Transportation, Division of Highways, prior to the commencement of any construction activities

WVDEP Website files show that there are no ctive and/or abandoned gas wells within the AOI

The WV Mines Website was consulted. Current mining activities are within the AOI (underground mining).

e-80.69315471° de District hall County fill Operating diment Control Plans Construction Plan, & 39.80832206° Hill 3 Site

Creek Watershed

A: As-Built

Heaven Hill 3 Site
Emergency Number: 304-845-1920
Meade District, Marshall County, WV
Watershed: Middle Fish Creek Watershed
Tug Hill Contact Number: 1-817-632-3400

UTI

C Shite Plane Coordinate Sylvent with Zent, NAD 83 realized Based on NAV88 tablished By Survey Grade GPS d OPUS Post-Processing

П	7.83	1.41	201	7.15	Sile Totals (Ac)	
	1.64	9.00	0.00	0.89	7-21	Ricky Widatch
Г	0.20	0.00	60.0	0.00	7-31	Hicky Withich
Г	19.0	0.00	60.0	0.00	7.15	Ricky Wittatch
Г	0.14	010	10.0	0,00	7-14	Amie Goodstght
Г	5.53	1.44	1.56	6.26	7-30	Ricky Widatch
Г	0.31	00.0	0.44	0.00	7-30.1	Andrew Wittalch
-	Add. Clearing	Topical Excess	Access Road	Well Pad	TM-Partel	Owner

noi	Additional Informat
18.43	Total Disturbed Area
7.83 A	Additional Cleaning
1.44.2	Topicil / Excus Material
201 /	Access Road Construction
7.15 /	Well Pad Construction
	Disturbed Area

UG HILI

OPERATING

Read Leight New Access Read Construction
13.13.74 New Access Read Construction

(Excess Sped Cap	(Exce	-2.346.87	(Y) =	Total Spott (CY) =	
	18.007.63	15,660.76	53,528 84	51,181.97	
NA	18,000.94		18,000.94	0.00	Slock/rele
7.515.0		\$4,60	6.81	61.41	
10.36%		21.92	1.65	23.57	
10.835	6.69		42.74	36.05	Id Tie
10.75%		587.01	2,892.75	3,479.76	200
WA		14,597.23	32.583.95	47,581.18	
Max Slope	Spoil (CY) Berrow (CY)	Spoil (CY)	Fill(CY)	CHICKL	
	ties	Heaven Hill 3 Site Quantities	en Hill 3 S	Heav	
-	-	1	3 5 1133		
-	-				
	2,049.85		otal Linear Feet of Access Read	Total Line	
	6.01 Ac		folal Wooded Acres Disturbed	Tolal Wo	
		Additional Information	Iditional I	Ac	
	18.43 Ac		otal Disturbed Area	101	













lika ak-kai eendirasion eendaa kii ak-pa salabiikey pol saa reemeeda en eenolli elete eendera se siih de deepa doo is la tereemendadda pa salabiiliya pol is isoloda in ko viiding eenpalasiosi en historiae eed zigereen progens (en pa salabiiliya pola ee doos seepalasiosi to bidiraasiae eed tropetaan progens he die ob pola besteccas die pola eendirasiosi

Des 22-11-7018

SI SI SI DI-DZ EL	2	w-		,		14 0	13 C	11-12 C	9-10 PI	8 To	6-7 E	5 0	4 0	3 Si	2 P1	NI-N3 Si		1 0	Sheet	
Chosion and Seminent Condor Demis	Canton Control Datail	roduction Exhibit	Site Reclamation	andowner Disturbed Area Exhibit	Geotechnical Exhibit	ross Sections - Additional Access Ro	ross Sections - Access Road	Cross Sections - Well Pad	Plan View	oe Key Exhibit	E&S Plan View	verall Plan View	learing Exhibit	Site Soil Map	re-Construction Site Conditions	Site Notes	Schedule of Quantities	Cover Sheet	Description	

Cover Sheet

All Pad construction complies with the fol

'625' from an occupied dwelling or barn greater than 2,500 SF used for pooliny or dairy measured from the center of the pad.

Heaven Hill 3 Site

Meade District Marshall County, WV



_
E
8118
15 5
B
1 5

