

west virginia department of environmental protection

Office of Oil and Gas 601 57th Street, S.E. Charleston, WV 25304 (304) 926-0450 fax: (304) 926-0452

Harold D. Ward, Cabinet Secretary www.dep.wv.gov

Thursday, July 28, 2022 PERMIT MODIFICATION APPROVAL Horizontal 6A / New Drill

TUG HILL OPERATING, LLC 380 SOUTHPOINTE BOULEVARD, PLAZA II SUITE 200 CANONSBURG, PA 15317

Re: Permit Modification Approval for VAN WINKLE N-1HM 47-051-02363-00-00

Extended Lateral Length

TUG HILL OPERATING, LLC

The Office of Oil and Gas has reviewed the attached permit modification for the above referenced permit. The attached modification has been approved and well work may begin. Please be reminded that the oil and gas inspector is to be notified twenty-four (24) hours before permitted well work is commenced.

If there are any questions, please feel free to contact me at (304) 926-0450.

Operator's Well Number: VAN WINKLE N-1HM Farm Name: XCL MIDSTREAM OPERATING, LLC U.S. WELL NUMBER: 47-051-02363-00-00 Horizontal 6A New Drill Date Modification Issued: 7/28/2022

Promoting a healthy environment.

MODIFICATION

API NO. 47-051 - 02363

OPERATOR WELL NO. Van Winkle N-1HM Well Pad Name: Hunter Pethtel

STATE OF WEST VIRGINIA DEPARTMENT OF ENVIRONMENTAL PROTECTION, OFFICE OF OIL AND GAS WELL WORK PERMIT APPLICATION

1) Well Operator: Tug Hill Ope	erating, LLC	494510851	Marshall	Meade	Glen Easton 7.5'
· · · ·		Operator ID	County	District	Quadrangle
2) Operator's Well Number: Var	n Winkle N-1H	M Well P	ad Name: Hur	nter Pethtel	
3) Farm Name/Surface Owner:	TH Exploration	, LLC Public R	oad Access: C	ounty Route	74
4) Elevation, current ground:	753' I	Elevation, propose	ed post-construc	ction: 753'	
5) Well Type (a) Gas X	Oil	Un	derground Stor	age	
Other	11 V	D			
(b)If Gas Shal		Deep	0		
	izontal X				
6) Existing Pad: Yes or No Yes			_	-	
 Proposed Target Formation(s) Marcellus is the target formation at a depth of 6,069' - 6,119'. 			s and Expected	Pressure(s):	
8) Proposed Total Vertical Depth	<mark>1:</mark> 6,219'				
9) Formation at Total Vertical De	epth: Ononda	ga			
10) Proposed Total Measured De	epth: 22,034'				
11) Proposed Horizontal Leg Lei	ngth: 14,157.0	08'			
12) Approximate Fresh Water St	rata Depths:	70; 414'			
13) Method to Determine Fresh	Water Depths:	Based on the depth	of Pittsburgh Coa	ll seam, per W	GES mapping contours
14) Approximate Saltwater Dept					
15) Approximate Coal Seam Dep	oths: Sewickle	y Coal - 313' and	l Pittsburgh Co	oal - 408'	
16) Approximate Depth to Possil	ble Void (coal n	nine, karst, other):	None anticip	ated	
17) Does Proposed well location directly overlying or adjacent to a			X	Io X	
uncerry overrying of adjacent to a	an active mine?		IV		
(a) If Yes, provide Mine Info:	Name:				RECEIVEL
	Depth:			0	ffice of Oil and Car
	Seam:				JUN 27 2022
	Owner:			En	WV Department of vironmental Protection

WW-6B (04/15)

API NO. 47- 051 _ 02363

OPERATOR WELL NO. Van Winkle N-1HM Well Pad Name: Hunter Pethtel

WW-6B (04/15)

18)

CASING AND TUBING PROGRAM

ТҮРЕ	<u>Size</u> (in)	<u>New</u> or Used	Grade	Weight per ft. (lb/ft)	FOOTAGE: For Drilling (ft)	INTERVALS: Left in Well (ft)	<u>CEMENT:</u> <u>Fill-up</u> (Cu. Ft.)/CTS
Conductor	30"	NEW	BW	BW	120'	120'	259ft^3(CTS)
Fresh Water/Coal	13 3/8"	NEW	J55	54.5#	515'	515'	708ft^3(CTS)
Intermediate	9 5/8"	NEW	J55	36#	2,256'	2,256'	732ft^3(CTS)
Production	5 1/2"	NEW	P110	20#	22,034'	22,034'	5,623ft^3(CTS)
Tubing	2 3/8"	NEW	P110	4.7#	1.0	7,406'	1.1
Liners							

MAK 3/28/2022

ТҮРЕ	Size (in)	<u>Wellbore</u> Diameter (in)	<u>Wall</u> <u>Thickness</u> <u>(in)</u>	Burst Pressure (psi)	Anticipated Max. Internal Pressure (psi)	Cement Type	<u>Cement</u> <u>Yield</u> (cu. ft./k)
Conductor	30"	36"	1.0	2,333	1,866	CLASS A	1.2
Fresh Water/ Coal	13 3/8"	17 1/2"	.38	2,740	2,192	SEE #24	1.2
Intermediate	9 5/8"	12 1/4"	.352	3,520	2,816	SEE #24	1.19
Production	5 1/2"	8 7/8"_8 3/4"	.361	12,640	10,112	SEE #24	1.17/1.19
Tubing	2 3/8"		.19	11,200	8,960		
Liners							

PACKERS

Kind:	N/A	
Sizes:	N/A	
Depths Set:	N/A	

WW-6B (10/14)

19) Describe proposed well work, including the drilling and plugging back of any pilot hole:

Drill through the Marcellus and TD Pilot Hole 100' into the Onondaga. Log vertical section and run a solid cement plug back to proposed KOP (6,906'). Drill curve and lateral per proposed well plan, run and cement production casing. Perform CBL from 60 deg to surface, make cleanout run, and stimulate.

20) Describe fracturing/stimulating methods in detail, including anticipated max pressure and max rate:

Well to be completed with approximately 35,400,000 lb proppant and 640,000 bbl of water. Max rate = 80 bpm; max psi = 9,000#.

21) Total Area to be disturbed, including roads, stockpile area, pits, etc., (acres): 16.63 acres

22) Area to be disturbed for well pad only, less access road (acres): 4.87 acres

23) Describe centralizer placement for each casing string:

Will run 3 centralizers on surface casing at equal distance. Intermediate will have 1 centralizer every other joint. Production casing will have one centralizer every other joint in lateral, one centralizer every joint through curve, one centralizer every other joint to surface.

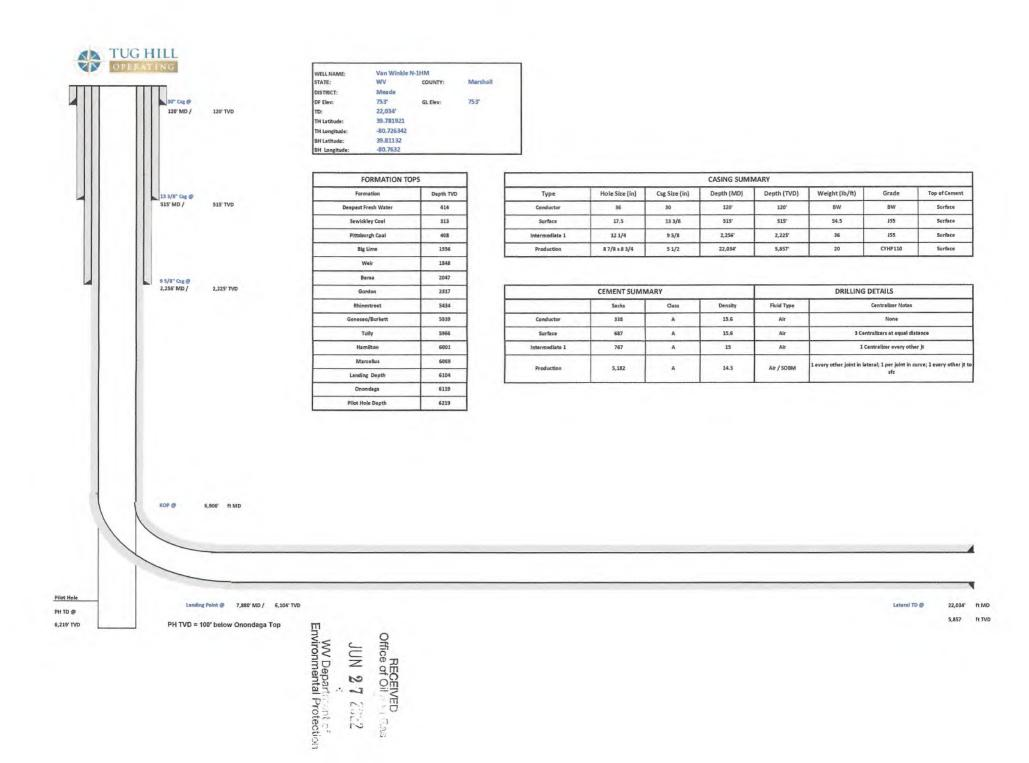
24) Describe all cement additives associated with each cement type:

Sfc - Premium NE-1 + 2% CaCl; Int1 - Premium NE-1 + 1.5% CaCL + Flake; Int2 - Lead: Premium NE-1 + 5% BA-90 + .85% R-3 + 3% KCl + .75 gals/100sk FP-13L + 1% MPA-170 Tail: Premium NE-1 + .1% R-3 + 5% KCl + 1% CD-32 + .4% FL-52 + .2% ASA-301 + .6% Sodium Metasilicate; Kick Plug - Class H Cement + 1% CD-32 + .7% Sodium Metasilicate + .1% R-3 + .75 gal/100sk FP-13L; Prod - Lead: 50:50 (Poz:Class H) + .3% R-3 + .3% MPA-250 + .75 gal/100sk FP-13L Tail: 25:75 (Poz:Class H) + .3% R-3 + .3% MPA-250 + .75 gal/100sk FP-13L Tail: 25:75 (Poz:Class H) + .3% R-3 + .3% MPA-250 + .75 gal/100sk FP-13L Tail: 25:75 (Poz:Class H) + .3% R-3 + .3%

25) Proposed borehole conditioning procedures:

Will circulate a minimum of 3 hours at TD, short trip to curve, circulate bottoms up, check for flow, POOH

*Note: Attach additional sheets as needed.





Tug Hill Operating, LLC Casing and Cement Program

Van Winkle N-1HM

		Casing						
	String	Grade	Bit Size	Depth (Measured)	Cement Fill Up			
Conductor	30"	BW	36"	120'	CTS			
Surface	13 3/8"	J55	17 1/2"	515'	CTS			
Intermediate	9 5/8"	J55	12 1/4"	2,256'	CTS			
Production	5 1/2"	CYHP110	8 7/8 x 8 3/4	22,034'	CTS			

Cement

Conductor:	Premium NE-1 + 2% bwoc CaC12 + 46.5% Fresh Water – Conductor Cement mixed at 15.6 ppg, Y=1.2
Surface:	Premium NE-1 + 2% bwoc CaC12 + 46.5% Fresh Water – Surface Cement mixed at 15.6 ppg, Y=1.2
Intermediate:	Premium NE-1 + 1% bwoc CaC12 + 46.5% Fresh Water – Intermediate Cement mixed at 15.6 ppg, Y=1.19
Kick Off Plug:	Class H Cement + 1% CD-32 + .7% Sodium Metasilicate + .1% R-3 + .75 gal/100sk FP-13L - KOP Plug
Production:	50:50 Poz: Premium NE-1 + .1% bwoc ASA-301 + 60lb/sk ASCA-1 + .35% bwoc BA-10A + .25% bwoc MPA-170, 44 lb sack + .5% bwoc R-3 + .75 gals/100sk FP-13L – Production Cement mixed at 15.2ppg, Y = 1.19

RECEIVED Office of Oil and Guo.

JUN 27 2022

WV Department ct Environmental Protection



Well Site Safety Plan Part A – Site Specific Data and Figures

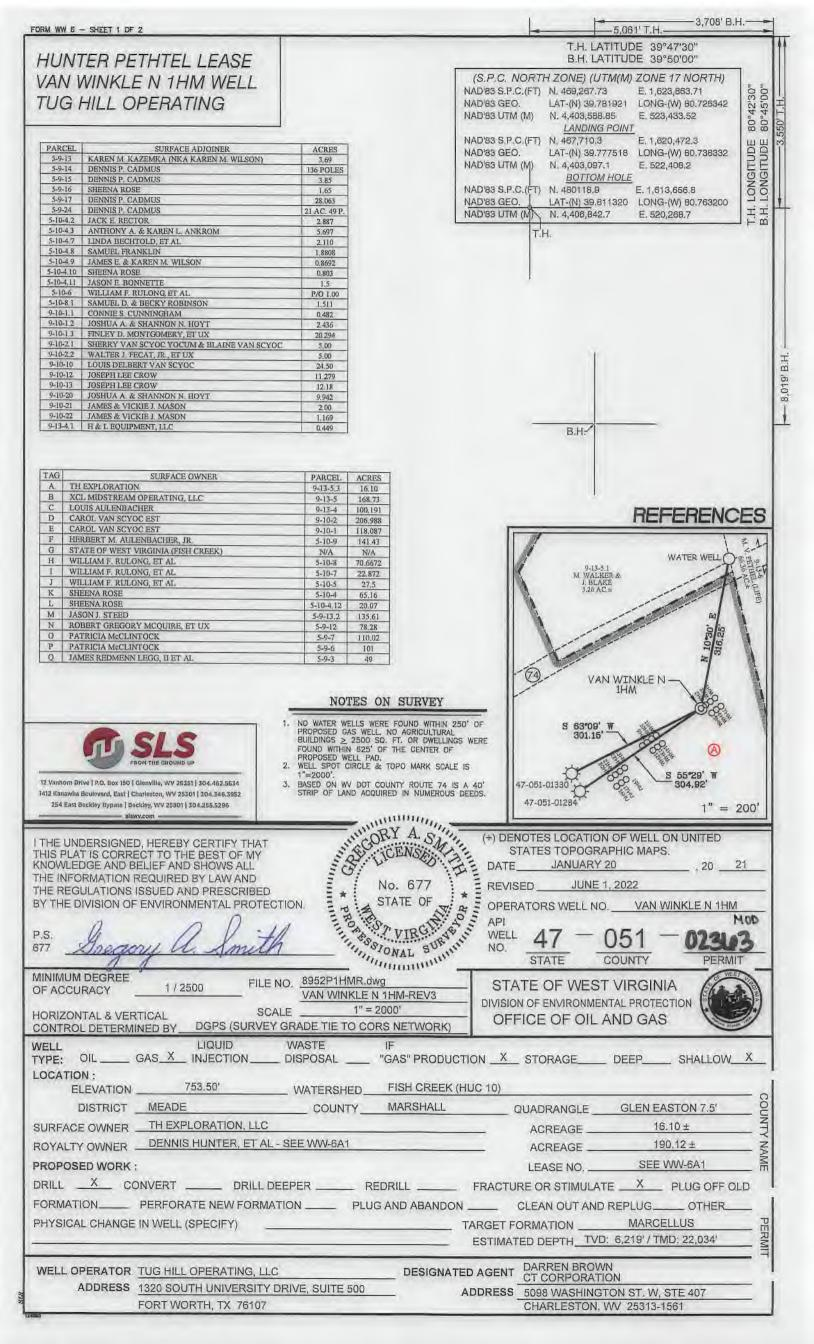
Well Name: Van Winkle N-1HM Pad Name: Hunter Pethtel Pad Houm J & 1391 2020 **County: Marshall**

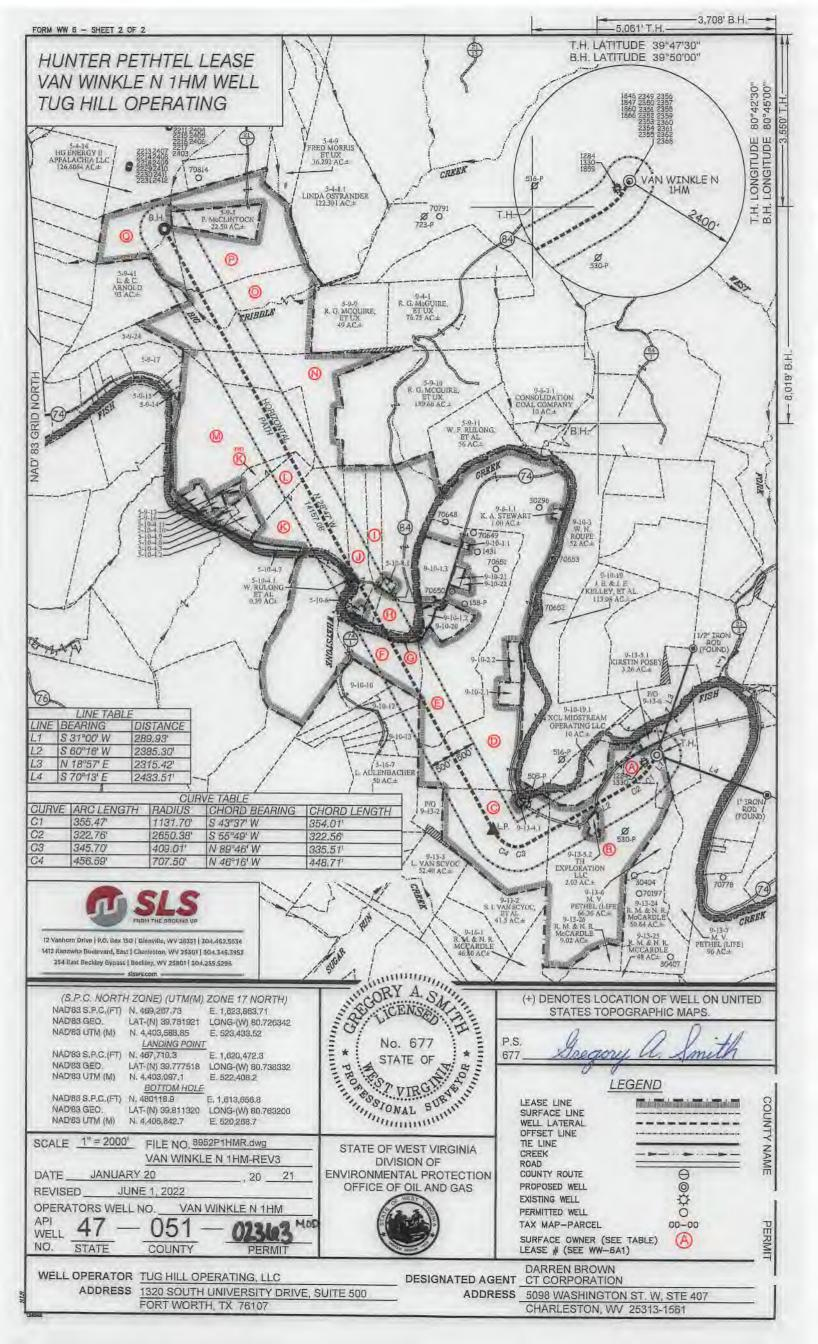
UTM (meters), NAD83, Zone 17 Northing: 4,403,588.88 Easting: 523,433.50

KEY CONTACT FOR WELL SITE SAFETY PLAN DEVELOPMENT AND MAINTENANCE

Jerry V. DeRosa, Director EH&S Affairs (724) 338-2029 (office) (412) 736-5767 (cellular)

24-HOUR EMERGENCY PHONE NUMBER (800) 921-9745





WW-6A1 (5/13)

INFORMATION SUPPLIED UNDER WEST VIRGINIA CODE Chapter 22, Article 6A, Section 5(a)(5) IN LIEU OF FILING LEASE(S) AND OTHER CONTINUING CONTRACT(S)

Under the oath required to make the verification on page 1 of this Notice and Application, I depose and say that I am the person who signed the Notice and Application for the Applicant, and that –

- (1) the tract of land is the same tract described in this Application, partly or wholly depicted in the accompanying plat, and described in the Construction and Reclamation Plan;
- (2) the parties and recordation data (if recorded) for lease(s) or other continuing contract(s) by which the Applicant claims the right to extract, produce or market the oil or gas are as follows:

Number	Grantor, Lessor, etc.	Grantas Lassas ata	Royalty	Book/Pag
INUITDEI	Utalitor, Lessor, etc.	Grantee, Lessee, etc.	Royalty	BUUMTag

*See attached pages

*Co-tenancy utilization - At least 75% of the royalty owners have executed a lease on the tract. The interests of the remaining cotenants were acquired pursuant to the Co-tenancy Modernization and Majority Protection Act.

Acknowledgement of Possible Permitting/Approval In Addition to the Office of Oil and Gas

The permit applicant for the proposed well work addressed in this application hereby acknowledges the possibility of the need for permits and/or approvals from local, state, or federal entities in addition to the DEP, Office of Oil and Gas, including but not limited to the following:

- WV Division of Water and Waste Management
- WV Division of Natural Resources WV Division of Highways
- U.S. Army Corps of Engineers
- U.S. Fish and Wildlife Service
- County Floodplain Coordinator

The applicant further acknowledges that any Office of Oil and Gas permit in no way overrides, replaces, or nullifies the need for other permits/approvals that may be necessary and further affirms that all needed permits/approvals should be acquired from the appropriate authority before the affected activity is initiated.

Well Operator:	Tug Hill Operating, LLC
By:	Amy L. Morris UNULALLOULD
Its:	Permitting Specialist Appalachia Region Office of

Page 1 of Environmental Protection

WW-6A1 Supplement

Lease ID	Parcel	Tag	Grantor, Lessor, Etc.	Grantee, Lessee, Etc.	Royalty	Deed Book	Page	Assignment	Assignment	Assignment
10*31312	9-13-5.3	А	DENNIS W HUNTER AND KATHY A HUNTER	CENTRAL MICHIGAN EXPLORATION LLC	1/8+	668	155	N/A	Stone Energy Corporation to EQT Production Company: 38/75	EQT Production Company to TH Exploration LLC: 48/21
10*31312	9-13-5	В	DENNIS W HUNTER AND KATHY A HUNTER	CENTRAL MICHIGAN EXPLORATION LLC	1/8+	668	155	N/A	Stone Energy Corporation to EQT Production Company: 38/75	EQT Production Company to TH Exploration LLC: 48/21
10*19250	9-13-4	С	LOUIS AULENBACHER	CHEVRON USA INC	1/8+	902	444	N/A	N/A	Chevron USA Inc to TH Exploration LLC: 40/127
10*22355	9-13-4	С	DEL T KELLEY AND DEBORAH A KELLEY	AMERICAN PETROLEUM PARTNERS LLC	1/8+	916	84	N/A	N/A	American Petroleum Partners LLC to TH Exploration LLC: 42/109
10*22362	9-13-4	с	TOD M KELLEY	AMERICAN PETROLEUM PARTNERS LLC	1/8+	916	81	N/A	N/A	American Petroleum Partners LLC to TH Exploration LLC: 42/109
10*22382	9-13-4	с	BETTY LOU KAMPE	AMERICAN PETROLEUM PARTNERS LLC	1/8+	919	399	N/A	N/A	American Petroleum Partners Operating LLC to TH Exploration LLC: 42/109
10*19894	9-10-2	D	CAROL L VANSCYOC	TH EXPLORATION LLC	1/8+	941	392	N/A	N/A	N/A
10*19894	9-10-1	Ε	CAROL L VANSCYOC	TH EXPLORATION LLC	1/8+	941	392	N/A	N/A	N/A
10*19249	5-10-9	F	HERBERT M AULENBACHER	CHEVRON USA INC	1/8+	914	551	N/A	N/A	Chevron USA Inc to TH Exploration LLC: 40/127
10*23458	FISH CREEK	G	WEST VIRGINIA DIVISION OF NATURAL RESOURCES	TH EXPLORATION LLC	1/8+	1019	373	N/A	N/A	N/A
10*27752	FISH CREEK	G	WEST VIRGINIA DIVISION OF NATURAL RESOURCES	TH EXPLORATION LLC	1/8+	1068	550	N/A	N/A	N/A
10*18726	5-10-8	н	EMILY K RULONG AND WILLIAM F RULONG SR	TH EXPLORATION LLC	1/8+	941	441	N/A	N/A	N/A
10*18837	5-10-8	н	THE RODGERS FAMILY TRUST	TH EXPLORATION LLC	1/8+	935	122	N/A	N/A	N/A
10*18943	5-10-8	Н	BRANDY SUE MOORE AND DELMAS L MOORE	TH EXPLORATION LLC	1/8+	940	124	N/A	N/A	N/A
10*19607	5-10-8	Н	DAVA HARTLEY SMITH	TH EXPLORATION LLC	1/8+	944	186	N/A	N/A	N/A
10*19666	5-10-8	н	RALPH TERRY AND MONICA TERRY	TH EXPLORATION LLC	1/8+	944	182	N/A	N/A	N/A
10*22324	5-10-8	Н	RHONDA RISDEN	TH EXPLORATION LLC	1/8+	965	600	N/A	N/A	N/A
10*22542	5-10-8	н	VINCE E OSER AND KAY J OSER	TH EXPLORATION LLC	1/8+	966	198	N/A	N/A	N/A
10*23487	5-10-8	н	ELMER RICHARDSON ET AL CAROLYN FLANNERY SP COMM	TH EXPLORATION LLC	1/8+	1009	255	N/A	N/A	N/A
10*23491	5-10-8	н	GENERAL RECEIVER OF MARSHALL COUNTY	TH EXPLORATION LLC	1/8+	1014	498	N/A	N/A	N/A
10*26513	5-10-8	н	CLIFFORD C HARTLEY AND BARBARA T HARTLEY	TH EXPLORATION LLC	1/8+	1034	226	N/A	N/A	N/A
10*27959	5-10-8	Н	STONE HILL MINERALS HOLDINGS LLC	TH EXPLORATION LLC	1/8+	1063	594	N/A	N/A	N/A
10*28119	5-10-8	Н	WILMA JEAN OSER	TH EXPLORATION LLC	1/8+	1057	328	N/A	N/A	N/A
10*28563	5-10-8	Н	MARGARET TOLER	TH EXPLORATION LLC	1/8+	1074	630	N/A	N/A	N/A
10*28616	5-10-8	Н	SILVIA J NEEHOUSE	TH EXPLORATION LLC	1/8+	1075	37	N/A	N/A	N/A
10*28617	5-10-8	Н	RICKY E DAVIS AIF ALISA M DAVIS	TH EXPLORATION LLC	1/8+	1075	35	N/A	N/A	N/A
10*28812	5-10-8	н	ROBERT N BAKER AND THERESA L BAKER	TH EXPLORATION LLC	1/8+	1077	33	N/A	N/A	N/A
10*28855	5-10-8	Н	PAMELA J WHORTON AND ROBERT D WHORTON	TH EXPLORATION LLC	1/8+	1077	264	N/A	N/A	N/A
10*28926	5-10-8	Н	DAVID M AND SHERRY L TOLER	TH EXPLORATION LLC	1/8+	1078	13	N/A	N/A	N/A
10*28950	5-10-8	Н	ANTHONY C BENEDETTA AND MARY A BENEDETTA	TH EXPLORATION LLC	1/8+	1078	188	N/A	N/A	N/A
10*28969	5-10-8	Н	HARRY MCCRACKEN AND BETH ANN MCCRACKEN	TH EXPLORATION LLC	1/8+	1078	436	N/A	N/A	N/A

WW-6A1 Supplement

Lease ID	Parcel	Tag	Grantor, Lessor, Etc.	Grantee, Lessee, Etc.	Royalty	Deed Book	Page	Assignment	Assignment	Assignment
10*28988	5-10-8	Н	HAROLD L GOUDY AND DONNA D GOUDY	TH EXPLORATION LLC	1/8+	1080	536	N/A	N/A	N/A
10*28989	5-10-8	н	SANDRA K LYTTON AND CHARLES E LYTTON	TH EXPLORATION LLC	1/8+	1080	538	N/A	N/A	N/A
10*28993	5-10-8	H	CALVIN MCGUIRE	TH EXPLORATION LLC	1/8+	1080	541	N/A	N/A	N/A
10*28994	5-10-8	н	JENNIFER T PUMPA AND RICHARD PUMPA	TH EXPLORATION LLC	1/8+	1080	543	N/A	N/A	N/A
10*28995	5-10-8	H	ELLEN SCHMIDT	TH EXPLORATION LLC	1/8+	1080	545	N/A	N/A	N/A
10*28996	5-10-8	H	SHAWN MARIE SEWGARD AND JERRY SWEGARD	TH EXPLORATION LLC	1/8+	1083	124	N/A	N/A	N/A
10*29043	5-10-8	н	DONALD LESTER GOUDY JR AND BILLIE GOUDY	TH EXPLORATION LLC	1/8+	1083	121	N/A	N/A	N/A
10*29044	5-10-8	н	GARREN RAY GOUDY AND HOLLEE J GOUDY	TH EXPLORATION LLC	1/8+	1083	377	N/A	N/A	N/A
10*29073	5-10-8	н	JOEL B MATHIS II AND DEBORAH MATHIS	TH EXPLORATION LLC	1/8+	1083	563	N/A	N/A	N/A
10*29206	5-10-8	н	PAMELA R BENEDETTA	TH EXPLORATION LLC	1/8+	1085	598	N/A	N/A	N/A
10*29245	5-10-8	н	AMFLO ENTERPRISES LLC CO BARRY STIFFLER	TH EXPLORATION LLC	1/8+	1086	508	N/A	N/A	N/A
10*29267	5-10-8	н	ELNORA M BARANICH	TH EXPLORATION LLC	1/8+	1090	141	N/A	N/A	N/A
10*29394	5-10-8	н	WILLIAM ELLIOTT AND MARY MARCIA ELLIOTT	TH EXPLORATION LLC	1/8+	1096	303	N/A	N/A	N/A
10*29512	5-10-8	н	KERRY R AND BARBARA MOORE	TH EXPLORATION LLC	1/8+	1096	305	N/A	N/A	N/A
10*29643	5-10-8	н	JAMES AND DEBRA LEE MATHIS	TH EXPLORATION LLC	1/8+	1100	83	N/A	N/A	N/A
10*29664	5-10-8	H	DALE BRUCE MOORE	TH EXPLORATION LLC	1/8+	1100	89	N/A	N/A	N/A
10*29669	5-10-8	H	JEFFREY & MELISSA M MOORE	TH EXPLORATION LLC	1/8+	1100	91	N/A	N/A	N/A
10*29721	5-10-8	н	CHARLES MICHAEL & TRACEY L BAKER	TH EXPLORATION LLC	1/8+	1100	250	N/A	N/A	N/A
10*29795	5-10-8	н	LOUIS M BENEDETTA	TH EXPLORATION LLC	1/8+	1101	25	N/A	N/A	N/A
10*29801	5-10-8	H	KIRCHGESSNER CONSULTING GROUP*	TH EXPLORATION LLC	1/8+	1100	300	N/A	N/A	N/A
10*29807	5-10-8	Н	DANIEL J NABUDA*	TH EXPLORATION LLC	1/8+	1101	294	N/A	N/A	N/A
10*29809	5-10-8	н	RICHARD D & JULIA M REPASKY*	TH EXPLORATION LLC	1/8+	1101	288	N/A	N/A	N/A
10*29813	5-10-8	н	HELEN E ROBINSON	TH EXPLORATION LLC	1/8+	1101	23	N/A	N/A	N/A
10*29833	5-10-8	H	SKYPOINT RESOURCES LLC	TH EXPLORATION LLC	1/8+	1103	556	N/A	N/A	N/A
10*29857	5-10-8	H	DEAN A BENEDETTA*	TH EXPLORATION LLC	1/8+	1102	298	N/A	N/A	N/A
10*29858	5-10-8	н	H3 LLC	TH EXPLORATION LLC	1/8+	1103	567	N/A	N/A	N/A
10*30033	5-10-8	Н	DANNY MOORE*	TH EXPLORATION LLC	1/8+	1103	579	N/A	N/A	N/A
10*30036	5-10-8	н	RUSSELL ALBERT WHITE*	TH EXPLORATION LLC	1/8+	1103	585	N/A	N/A	N/A
10*30039	5-10-8	Н	MARY RENEE WHITE*	TH EXPLORATION LLC	1/8+	1103	597	N/A	N/A	N/A
10*30041	5-10-8	H	RICHARD NEWMAN WHITE*	TH EXPLORATION LLC	1/8+	1103	591	N/A	N/A	N/A
10*30045	5-10-8	н	ROBERT LEE WHITE JR*	TH EXPLORATION LLC	1/8+	1103	609	N/A	N/A	N/A
10*30075	5-10-8	н	RHONDA SUE DEPAUL*	TH EXPLORATION LLC	1/8+	1103	603	N/A	N/A	N/A
10*31356	5-10-8	н	AMY M TOLER FKN AMY M PARKER	STONE ENERGY CORPORATION	1/8+	874	502	N/A	Stone Energy Corporation to EQT Production Company: 38/75	EQT Production Company TH Exploration LLC: 48/2
10*31357	5-10-8	н	LORI E KESTNER	STONE ENERGY CORPORATION	1/8+	886	251	N/A	Stone Energy Corporation to EQT Production Company: 38/75	EQT Production Company TH Exploration LLC: 48/2
10*31360	5-10-8	н	AVA SMITH	CHEVRON USA INC	1/8+	801	572	Chevron USA Inc to Stone Energy Corporation: 34/143	Stone Energy Corporation to EQT Production Company: 38/75	EQT Production Company TH Exploration LLC: 48/2
10*31361	5-10-8	Н	JAMES W HARTLEY	CHEVRON USA INC	1/8+	801	563	Chevron USA Inc to Stone Energy Corporation: 34/143	Stone Energy Corporation to EQT Production Company: 38/75	EQT Production Company TH Exploration LLC: 48/2

Lease ID	Parcel	Tag	Grantor, Lessor, Etc.	Grantee, Lessee, Etc.	Royalty	Deed Book	Page	Assignment	Assignment	Assignment
10*18726	5-10-7	1	EMILY K RULONG AND WILLIAM F RULONG SR	TH EXPLORATION LLC	1/8+	941	441	N/A	N/A	N/A
10*18837	5-10-7	1 - F	THE RODGERS FAMILY TRUST	TH EXPLORATION LLC	1/8+	935	122	N/A	N/A	N/A
10*18943	5-10-7	- 1 -	BRANDY SUE MOORE AND DELMAS L MOORE	TH EXPLORATION LLC	1/8+	940	124	N/A	N/A	N/A
10*19607	5-10-7	(1) =	DAVA HARTLEY SMITH	TH EXPLORATION LLC	1/8+	944	186	N/A	N/A	N/A
10*19666	5-10-7	1.0.40	RALPH TERRY AND MONICA TERRY	TH EXPLORATION LLC	1/8+	944	182	N/A	N/A	N/A
10*22324	5-10-7	1	RHONDA RISDEN	TH EXPLORATION LLC	1/8+	965	600	N/A	N/A	N/A
10*22542	5-10-7	1	VINCE E OSER AND KAY J OSER	TH EXPLORATION LLC	1/8+	966	198	N/A	N/A	N/A
10*23487	5-10-7	1	ELMER RICHARDSON ET AL CAROLYN FLANNERY AS SP COMM	TH EXPLORATION LLC	1/8+	1009	255	N/A	N/A	N/A
10*23491	5-10-7	1-1	GENERAL RECEIVER OF MARSHALL COUNTY	TH EXPLORATION LLC	1/8+	1014	498	N/A	N/A	N/A
10*26513	5-10-7	1	CLIFFORD C HARTLEY AND BARBARA T HARTLEY	TH EXPLORATION LLC	1/8+	1034	226	N/A	N/A	N/A
10*27959	5-10-7	1	STONE HILL MINERALS HOLDINGS LLC	TH EXPLORATION LLC	1/8+	1063	594	N/A	N/A	N/A
10*28119	5-10-7	i.	WILMA JEAN OSER	TH EXPLORATION LLC	1/8+	1057	328	N/A	N/A	N/A
10*28563	5-10-7	1	MARGARET TOLER	TH EXPLORATION LLC	1/8+	1074	630	N/A	N/A	N/A
10*28515	5-10-7	1	SILVIA J NEEHOUSE	TH EXPLORATION LLC	1/8+	1075	37	N/A	N/A	N/A
10*28617	5-10-7		RICKY E DAVIS AIF ALISA M DAVIS	TH EXPLORATION LLC	1/8+	1075	35	N/A	N/A	N/A
10*28812	5-10-7	1	ROBERT N BAKER AND THERESA L BAKER	TH EXPLORATION LLC	1/8+	1077	33	N/A	N/A	N/A
10*28855	5-10-7	1	PAMELA J WHORTON AND ROBERT D WHORTON	TH EXPLORATION LLC	1/8+	1077	264	N/A	N/A	N/A
10*28926	5-10-7	1	DAVID M AND SHERRY L TOLER	TH EXPLORATION LLC	1/8+	1078	13	N/A	N/A	N/A
10*28950	5-10-7	1	ANTHONY C BENEDETTA AND MARY A BENEDETTA	TH EXPLORATION LLC	1/8+	1078	188	N/A	N/A	N/A
10*28969	5-10-7	1	HARRY MCCRACKEN AND BETH ANN MCCRACKEN	TH EXPLORATION LLC	1/8+	1078	436	N/A	N/A	N/A
10*28988	5-10-7	I.	HAROLD L GOUDY AND DONNA D GOUDY	TH EXPLORATION LLC	1/8+	1080	536	N/A	N/A	N/A
10*28989	5-10-7	1	SANDRA K LYTTON AND CHARLES E LYTTON	TH EXPLORATION LLC	1/8+	1080	538	N/A	N/A	N/A
10*28993	5-10-7	I I	CALVIN MCGUIRE	TH EXPLORATION LLC	1/8+	1080	541	N/A	N/A	N/A
10*28994	5-10-7	i	JENNIFER T PUMPA AND RICHARD PUMPA	TH EXPLORATION LLC	1/8+	1080	543	N/A	N/A	N/A
10*28995	5-10-7	- 0	ELLEN SCHMIDT	TH EXPLORATION LLC	1/8+	1080	545	N/A	N/A	N/A
10*28996	5-10-7	1	SHAWN MARIE SEWGARD AND JERRY SWEGARD	TH EXPLORATION LLC	1/8+	1083	124	N/A	N/A	N/A
10*29043	5-10-7	1	DONALD LESTER GOUDY JR AND BILLIE GOUDY	TH EXPLORATION LLC	1/8+	1083	121	N/A	N/A	N/A
10*29044	5-10-7	1	GARREN RAY GOUDY AND HOLLEE J GOUDY	TH EXPLORATION LLC	1/8+	1083	377	N/A	N/A	N/A
10*29073	5-10-7	i - i	JOEL B MATHIS II AND DEBORAH MATHIS	TH EXPLORATION LLC	1/8+	1083	563	N/A	N/A	N/A
10*29206	5-10-7	- 1	PAMELA R BENEDETTA	TH EXPLORATION LLC	1/8+	1085	598	N/A	N/A	N/A
10*29245	5-10-7	1	AMFLO ENTERPRISES LLC CO BARRY STIFFLER	TH EXPLORATION LLC	1/8+	1086	508	N/A	N/A	N/A
10*29267	5-10-7	1	ELNORA M BARANICH	TH EXPLORATION LLC	1/8+	1090	141	N/A	N/A	N/A
10*29394	5-10-7	1	WILLIAM ELLIOTT AND MARY MARCIA ELLIOTT	TH EXPLORATION LLC	1/8+	1096	303	N/A	N/A	N/A
10*29512	5-10-7	1	KERRY R AND BARBARA MOORE	TH EXPLORATION LLC	1/8+	1096	305	N/A	N/A	N/A
10*29643	5-10-7	i i	JAMES AND DEBRA LEE MATHIS	TH EXPLORATION LLC	1/8+	1100	83	N/A	N/A	N/A
10*29664	5-10-7	1 T	DALE BRUCE MOORE	TH EXPLORATION LLC	1/8+	1100	89	N/A	N/A	N/A
10*29669	5-10-7	I I	JEFFREY & MELISSA M MOORE	TH EXPLORATION LLC	1/8+	1100	91	N/A	N/A	N/A
10*29721	5-10-7	1	CHARLES MICHAEL & TRACEY L BAKER	TH EXPLORATION LLC	1/8+	1100	250	N/A	N/A	N/A
10*29795	5-10-7	1	LOUIS M BENEDETTA	TH EXPLORATION LLC	1/8+	1101	25	N/A	N/A	N/A
10*29793	5-10-7	1	KIRCHGESSNER CONSULTING GROUP*	TH EXPLORATION LLC	1/8+	1100	300	N/A	N/A	N/A
10*29801	5-10-7	1	DANIEL J NABUDA*	TH EXPLORATION LLC	1/8+	1101	294	N/A	N/A	N/A
10*29807	5-10-7	1	RICHARD D & JULIA M REPASKY*	TH EXPLORATION LLC	1/8+	1101	288	N/A	N/A	N/A
10*29809	5-10-7	1	HELEN E ROBINSON	TH EXPLORATION LLC	1/8+	1101	23	N/A	N/A	N/A N/A

Lease ID	Parcel	Tag	Grantor, Lessor, Etc.	Grantee, Lessee, Etc.	Royalty	Deed Book	Page	Assignment	Assignment	Assignment
10*29833	5-10-7	1	SKYPOINT RESOURCES LLC	TH EXPLORATION LLC	1/8+	1103	556	N/A	N/A	N/A
10*29857	5-10-7		DEAN A BENEDETTA*	TH EXPLORATION LLC	1/8+	1102	298	N/A	N/A	N/A
10*29858	5-10-7	1 - 1	H3 LLC	TH EXPLORATION LLC	1/8+	1103	567	N/A	N/A	N/A
10*30033	5-10-7	1	DANNY MOORE*	TH EXPLORATION LLC	1/8+	1103	579	N/A	N/A	N/A
10*30036	5-10-7	14 (1) 21	RUSSELL ALBERT WHITE*	TH EXPLORATION LLC	1/8+	1103	585	N/A	N/A	N/A
10*30039	5-10-7	- T	MARY RENEE WHITE*	TH EXPLORATION LLC	1/8+	1103	597	N/A	N/A	N/A
10*30041	5-10-7	1	RICHARD NEWMAN WHITE*	TH EXPLORATION LLC	1/8+	1103	591	N/A	N/A	N/A
10*30045	5-10-7	1	ROBERT LEE WHITE JR*	TH EXPLORATION LLC	1/8+	1103	609	N/A	N/A	N/A
10*30075	5-10-7	1	RHONDA SUE DEPAUL*	TH EXPLORATION LLC	1/8+	1103	603	N/A	N/A	N/A
10*31356	5-10-7	1	AMY M TOLER FKN AMY M PARKER	STONE ENERGY CORPORATION	1/8+	874	502	N/A	Stone Energy Corporation to EQT Production Company: 38/75	EQT Production Company to TH Exploration LLC: 48/21
10*31357	5-10-7	£	LORI E KESTNER	STONE ENERGY CORPORATION	1/8+	886	251	N/A	Stone Energy Corporation to EQT Production Company: 38/75	EQT Production Company to TH Exploration LLC: 48/21
10*31360	5-10-7	1	AVA SMITH	CHEVRON USA INC	1/8+	801	572	Chevron USA Inc to Stone Energy Corporation: 34/143	Stone Energy Corporation to EQT Production Company: 38/75	EQT Production Company to TH Exploration LLC: 48/21
10*31361	5-10-7	ţ.	JAMES W HARTLEY	CHEVRON USA INC	1/8+	801	563	Chevron USA Inc to Stone Energy Corporation: 34/143	Stone Energy Corporation to EQT Production Company: 38/75	EQT Production Company t TH Exploration LLC: 48/21
10*18350	5-10-5	J	PEGGY SUE HILL DOLIN FORDYCE	TH EXPLORATION LLC	1/8+	931	401	N/A	N/A	N/A
10*18385	5-10-5	1	RICHARD A DOLIN AND MARGARET ANN DOLIN	TH EXPLORATION LLC	1/8+	932	496	N/A	N/A	N/A
10*18388	5-10-5	J	ELIZABETH R MERCER AKA ROSE LEMASTERS MERCER	TH EXPLORATION LLC	1/8+	932	465	N/A	N/A	N/A
10*18389	5-10-5	j	HERSHEL DUTTON AND KATHY DOLIN DUTTON	TH EXPLORATION LLC	1/8+	932	459	N/A	N/A	N/A
10*18390	5-10-5	J	DOLLY M BOYER AND HUBERT R BOYER	TH EXPLORATION LLC	1/8+	932	462	N/A	N/A	N/A
10*18391	5-10-5	1	CAROL A JONES	TH EXPLORATION LLC	1/8+	932	456	N/A	N/A	N/A
10*18392	5-10-5	1.1.2	RUSSELL C LEMASTERS	TH EXPLORATION LLC	1/8+	932	453	N/A	N/A	N/A
10*18393	5-10-5	J	BRANDON S FORRESTER AND CASSIDY M FORRESTER	TH EXPLORATION LLC	1/8+	932	450	N/A	N/A	N/A
10*18394	5-10-5	1	BEATRICA P MADDEN & JOHN R MADDEN SR	TH EXPLORATION LLC	1/8+	932	447	N/A	N/A	N/A
10*18395	5-10-5	1	KELLY JO DOLIN	TH EXPLORATION LLC	1/8+	932	612	N/A	N/A	N/A
10*18473	5-10-5	J	MARY ALICE THOMAS MELLOTT	TH EXPLORATION LLC	1/8+	933	133	N/A	N/A	N/A
10*18581	5-10-5	1	EMMA KATHERINE GILBERT	TH EXPLORATION LLC	1/8+	935	1	N/A	N/A	N/A
10*18582	5-10-5	J	MARGARET GILBERT	TH EXPLORATION LLC	1/8+	934	648	N/A	N/A	N/A.
10*18723	5-10-5	J	TERRI K SONDERGARD	TH EXPLORATION LLC	1/8+	938	525	N/A	N/A	N/A
10*18726	5-10-5	J	EMILY K RULONG AND WILLIAM F RULONG SR	TH EXPLORATION LLC	1/8+	941	441	N/A	N/A	N/A
10*18728	5-10-5	J	TRACY J GILBERT	TH EXPLORATION LLC	1/8+	938	458	N/A	N/A	N/A
10*18837	5-10-5	J	THE RODGERS FAMILY TRUST	TH EXPLORATION LLC	1/8+	935	122	N/A	N/A	N/A
10*18838	5-10-5	1	ROBERT A BAKER	TH EXPLORATION LLC	1/8+	937	403	N/A	N/A	N/A
10*18943	5-10-5	1	BRANDY SUE MOORE AND DELMAS L MOORE	TH EXPLORATION LLC	1/8+	940	124	N/A	N/A	N/A
10*18944	5-10-5	J	CAROLE A GILBERT	TH EXPLORATION LLC	1/8+	940	121	N/A	N/A	N/A
10*19026	5-10-5	J	MARSHA LASHARE BOVEE	CHEVRON USA INC	1/8+	805	21	N/A	N/A	Chevron USA Inc to TH Exploration LLC: 40/127

Lease ID	Parcel	Tag	Grantor, Lessor, Etc.	Grantee, Lessee, Etc.	Royalty	Deed Book	Page	Assignment	Assignment	Assignment
10#10007	F 10 F	1	BRENDA G KITCHENS	CHEVRON USA INC	1/8+	804	383	N/A	N/A	Chevron USA Inc to TH
10*19027	5-10-5	J	BRENDA G KICHENS	CHEVRON 03A INC	1/61	004	565	N/A		Exploration LLC: 40/127
40*40020	E 10 E	1	MARK ANTHONY LASHARE	CHEVRON USA INC	1/8+	804	641	N/A	N/A	Chevron USA Inc to TH
10*19029	5-10-5	J	MARK ANTHONY LASHARE	CHEVRON 05A INC	1/01	004		N/5	N/A	Exploration LLC: 40/127
10*10052	5-10-5		TIMOTHY JOHNSON	CHEVRON USA INC	1/8+	818	18	N/A	N/A	Chevron USA Inc to TH
10*19052	5-10-5	J			1/01	010	10		N/A	Exploration LLC: 40/127
10*10252	5-10-5		BARBARA A FARMER	AB RESOURCES LLC	1/8+	757	391	N/A	AB Resources LLC to Chevron	Chevron USA Inc to TH
10*19253	5-10-5	J		AB RESOURCES ELC	1/01	131		N/5	USA Inc: 29/277	Exploration LLC: 40/127
10*19468	5-10-5	J	NANCY C LONG AND RONALD LONG	TH EXPLORATION LLC	1/8+	942	577	N/A	N/A	N/A
10*19469	5-10-5	J	DONALD E GILBERT	TH EXPLORATION LLC	1/8+	942	600	N/A	N/A	N/A
10*19470	5-10-5	J	BARBARA M CHESNUT AND WAYNE H CHESNUT	TH EXPLORATION LLC	1/8+	942	581	N/A	N/A	N/A
10*19471	5-10-5	J	CANDY JO BAKER	TH EXPLORATION LLC	1/8+	942	585	N/A	N/A	N/A
10*19501	5-10-5	J	LARRY RAY GILBERT	TH EXPLORATION LLC	1/8+	942	596	N/A	N/A	N/A
10*19607	5-10-5	J	DAVA HARTLEY SMITH	TH EXPLORATION LLC	1/8+	944	186	N/A	N/A	N/A
10*19666	5-10-5	J	RALPH TERRY AND MONICA TERRY	TH EXPLORATION LLC	1/8+	944	182	N/A	N/A	N/A
10*19838	5-10-5	J	ROBERT ALLAN PATERSON AND LEZLIE PATERSON	TH EXPLORATION LLC	1/8+	945	625	N/A	N/A	N/A
10*19888	5-10-5	J	EMMA JEAN LASHARE WILSON	TH EXPLORATION LLC	1/8+	945	622	N/A	N/A	N/A
10*19889	5-10-5	J	BRITTANY N LEMASTERS	TH EXPLORATION LLC	1/8+	945	488	N/A	N/A	N/A
10*19977	5-10-5	J	MILDRED ALICE GILBERT SAPP AND EDGAR SAPP	TH EXPLORATION LLC	1/8+	947	571	N/A	N/A	N/A
10*21184	5-10-5	J	TERRY LEE SOVINSKY AND DAWN S SOVINSKY	TH EXPLORATION LLC	1/8+	952	155	N/A	N/A	N/A
10*21186	5-10-5	J	SYLVIA A GILBERT KRAFFT	TH EXPLORATION LLC	1/8+	952	152	N/A	N/A	N/A
10*21915	5-10-5	J	MICHAEL WAYNE THOMAS AND DARLA R THOMAS	TH EXPLORATION LLC	1/8+	960	7	N/A	N/A	N/A
10*21921	5-10-5	J	MARLENE HRIVNAK	TH EXPLORATION LLC	1/8+	960	9	N/A	N/A	N/A
10*22324	5-10-5	J	RHONDA RISDEN	TH EXPLORATION LLC	1/8+	965	600	N/A	N/A	N/A
10*22491	5-10-5	J	MARK A THOMAS AND MICHELLE D J THOMAS	TH EXPLORATION LLC	1/8+	964	487	N/A	N/A	N/A
10*22542	5-10-5	J	VINCE E OSER AND KAY J OSER	TH EXPLORATION LLC	1/8+	966	198	N/A	N/A	N/A
		· .	ROMAN CATHOLIC DIOCESE OF WHEELING BY MICHAEL J	TH EXPLORATION LLC	1/8+	968	292	N/A	N/A	N/A
10*22719	5-10-5	J	BRANSFIELD BISHOP	TH EXPLORATION LLC	1/8+	908	292	N/A	IN/A	N/A
10*22781	5-10-5	J	PAMELA J THOMAS KNIRSCH	TH EXPLORATION LLC	1/8+	972	19	N/A	N/A	N/A
10*22815	5-10-5	J	VIRGINIA R THOMAS	TH EXPLORATION LLC	1/8+	972	21	N/A	N/A	N/A
10*23347	5-10-5	J	MICHAEL BAUM	TH EXPLORATION LLC	1/8+	985	8	N/A	N/A	N/A
			ELMER RICHARDSON ET AL CAROLYN FLANNERY AS SPECIAL		1/0,	1000	255	N/A	N/A	NI / A
10*23487	5-10-5	l 1	COMMISSIONER	TH EXPLORATION LLC	1/8+	1009	255	N/A	N/A	N/A
			GENERAL RECEIVER OF MARSHALL COUNTY ATTN: BERNIE		1/0.	1014	400	NI (0	N//0	NI / A
10*23491	5-10-5	l 1	TWIGG	TH EXPLORATION LLC	1/8+	1014	498	N/A	N/A	N/A
10*25700	5-10-5	J	ANGEL M ROLLINS	TH EXPLORATION LLC	1/8+	1033	302	N/A	N/A	N/A
10*26513	5-10-5	J	CLIFFORD C HARTLEY AND BARBARA T HARTLEY	TH EXPLORATION LLC	1/8+	1034	226	N/A	N/A	N/A
10*26566	5-10-5	J	KATIE LASHARE	TH EXPLORATION LLC	1/8+	1038	458	N/A	N/A	N/A
10*26586	5-10-5	J	CATHY D SOVINSKY	TH EXPLORATION LLC	1/8+	1034	567	N/A	N/A	N/A
10*26587	5-10-5	J	JAMES L LITMAN AND CAROLE J LITMAN	TH EXPLORATION LLC	1/8+	1034	570	N/A	N/A	N/A
10*26588	5-10-5	<u> </u>	TRAVIS H GREER AND BETTY J GREER	TH EXPLORATION LLC	1/8+	1034	561	N/A	N/A	N/A
10*26815	5-10-5		RONALD G BAKER	TH EXPLORATION LLC	1/8+	1038	193	N/A	N/A	N/A
10*26815	5-10-5	†	BARBARA JO JOHNSON AND STEVEN R JOHNSON	TH EXPLORATION LLC	1/8+	1038	199	N/A	N/A	N/A
10*26817	5-10-5		WILLIAM RICHARD HEISER	TH EXPLORATION LLC	1/8+	1039	493	N/A	N/A	N/A

Lease ID	Parcel	Tag	Grantor, Lessor, Etc.	Grantee, Lessee, Etc.	Royalty	Deed Book	Page	Assignment	Assignment	Assignment
10*26938	5-10-5	J	TIMOTHY LASHARE	TH EXPLORATION LLC	1/8+	1046	444	N/A	N/A	N/A
10*27528	5-10-5	J	LAWRENCE ROBERT EARLEWINE	TH EXPLORATION LLC	1/8+	1060	191	N/A	N/A	N/A
10*27599	5-10-5	1	LORI KAY JARVIS	TH EXPLORATION LLC	1/8+	1060	587	N/A	N/A	N/A
10*27959	5-10-5	1	STONE HILL MINERALS HOLDINGS LLC	TH EXPLORATION LLC	1/8+	1063	594	N/A	N/A	N/A
10*28119	5-10-5	1	WILMA JEAN OSER	TH EXPLORATION LLC	1/8+	1057	328	N/A	N/A	N/A
10*28524	5-10-5	1	MONICA ANDERSON	TH EXPLORATION LLC	1/8+	1073	377	N/A	N/A	N/A
10*28525	5-10-5	1	MONICA ANDERSON	TH EXPLORATION LLC	1/8+	1073	375	N/A	N/A	N/A
10*28532	5-10-5	1	JONI HEBERT	TH EXPLORATION LLC	1/8+	1073	379	N/A	N/A	N/A
10*28563	5-10-5	1	MARGARET TOLER	TH EXPLORATION LLC	1/8+	1074	630	N/A	N/A	N/A
10*28616	5-10-5	J	SILVIA J NEEHOUSE	TH EXPLORATION LLC	1/8+	1075	37	N/A	N/A	N/A
10*28617	5-10-5	J	RICKY E DAVIS AIF ALISA M DAVIS	TH EXPLORATION LLC	1/8+	1075	35	N/A	N/A	N/A
10*28812	5-10-5	1	ROBERT N BAKER AND THERESA L BAKER	TH EXPLORATION LLC	1/8+	1077	33	N/A	N/A	N/A
10*28855	5-10-5	1	PAMELA J WHORTON AND ROBERT D WHORTON	TH EXPLORATION LLC	1/8+	1077	264	N/A	N/A	N/A
10*28926	5-10-5	1	DAVID M AND SHERRY L TOLER	TH EXPLORATION LLC	1/8+	1078	13	N/A	N/A	N/A
10*28950	5-10-5	1	ANTHONY C BENEDETTA AND MARY A BENEDETTA	TH EXPLORATION LLC	1/8+	1078	188	N/A	N/A	N/A
10*28969	5-10-5	Ĵ	HARRY MCCRACKEN AND BETH ANN MCCRACKEN	TH EXPLORATION LLC	1/8+	1078	436	N/A	N/A	N/A
10*28988	5-10-5	j.	HAROLD L GOUDY AND DONNA D GOUDY	TH EXPLORATION LLC	1/8+	1080	536	N/A	N/A	N/A
10*28989	5-10-5	J	SANDRA K LYTTON AND CHARLES E LYTTON	TH EXPLORATION LLC	1/8+	1080	538	N/A	N/A	N/A
10*28993	5-10-5	1	CALVIN MCGUIRE	TH EXPLORATION LLC	1/8+	1080	541	N/A	N/A	N/A
10*28994	5-10-5	- J	JENNIFER T PUMPA AND RICHARD PUMPA	TH EXPLORATION LLC	1/8+	1080	543	N/A	N/A	N/A
10*28995	5-10-5	J	ELLEN SCHMIDT	TH EXPLORATION LLC	1/8+	1080	545	N/A	N/A	N/A
10*28996	5-10-5	J	SHAWN MARIE SEWGARD AND JERRY SWEGARD	TH EXPLORATION LLC	1/8+	1083	124	N/A	N/A	N/A
10*29043	5-10-5	1	DONALD LESTER GOUDY JR AND BILLIE GOUDY	TH EXPLORATION LLC	1/8+	1083	121	N/A	N/A	N/A
10*29044	5-10-5	J	GARREN RAY GOUDY AND HOLLEE J GOUDY	TH EXPLORATION LLC	1/8+	1083	377	N/A	N/A	N/A
10*29073	5-10-5	1	JOEL B MATHIS II AND DEBORAH MATHIS	TH EXPLORATION LLC	1/8+	1083	563	N/A	N/A	N/A
10*29206	5-10-5	L	PAMELA R BENEDETTA	TH EXPLORATION LLC	1/8+	1085	598	N/A	N/A	N/A
10*29245	5-10-5	J.	AMFLO ENTERPRISES LLC CO BARRY STIFFLER	TH EXPLORATION LLC	1/8+	1086	508	N/A	N/A	N/A
10*29267	5-10-5	J	ELNORA M BARANICH	TH EXPLORATION LLC	1/8+	1090	141	N/A	N/A	N/A
10*29394	5-10-5	J	WILLIAM ELLIOTT AND MARY MARCIA ELLIOTT	TH EXPLORATION LLC	1/8+	1096	303	N/A	N/A	N/A
10*29512	5-10-5	J	KERRY R AND BARBARA MOORE	TH EXPLORATION LLC	1/8+	1096	305	N/A	N/A	N/A
10*29643	5-10-5	1	JAMES AND DEBRA LEE MATHIS	TH EXPLORATION LLC	1/8+	1100	83	N/A	N/A	N/A
10*29664	5-10-5	J	DALE BRUCE MOORE	TH EXPLORATION LLC	1/8+	1100	89	N/A	N/A	N/A
10*29669	5-10-5	J	JEFFREY & MELISSA M MOORE	TH EXPLORATION LLC	1/8+	1100	91	N/A	N/A	N/A
10*29721	5-10-5	1	CHARLES MICHAEL & TRACEY L BAKER	TH EXPLORATION LLC	1/8+	1100	250	N/A	N/A	N/A
10*29722	5-10-5	1	ROBERT E EARLEWINE JR	TH EXPLORATION LLC	1/8+	1034	226	N/A	N/A	N/A
10*29795	5-10-5	1	LOUIS M BENEDETTA	TH EXPLORATION LLC	1/8+	1101	25	N/A	N/A	N/A
10*29797	5-10-5	1	SHIRLEY C EARLEWINE*	TH EXPLORATION LLC	1/8+	1101	273	N/A	N/A	N/A
10*29799	5-10-5	1	TAMMY L & DOUGLAS E GOULDSBERRY*	TH EXPLORATION LLC	1/8+	1101	270	N/A	N/A	N/A
10*29801	5-10-5	j	KIRCHGESSNER CONSULTING GROUP*	TH EXPLORATION LLC	1/8+	1100	300	N/A	N/A	N/A
10*29803	5-10-5	1	LILLIAN H & JOHN Kurpil*	TH EXPLORATION LLC	1/8+	1101	264	N/A	N/A	N/A
10*29805	5-10-5	J	HELEN VIRGINIA MCKOWN*	TH EXPLORATION LLC	1/8+	1101	258	N/A	N/A	N/A
10*29807	5-10-5	J	DANIEL J NABUDA*	TH EXPLORATION LLC	1/8+	1101	294	N/A	N/A	N/A
10*29809	5-10-5	J	RICHARD D & JULIA M REPASKY*	TH EXPLORATION LLC	1/8+	1101	288	N/A	N/A	N/A
10*29811	5-10-5		TERESA ANN ZIANTS AND THOMAS F ZIANTS*	TH EXPLORATION LLC	1/8+	1101	282	N/A	N/A	N/A

Lease ID	Parcel	Tag	Grantor, Lessor, Etc.	Grantee, Lessee, Etc.	Royalty	Deed Book	Page	Assignment	Assignment	Assignment
10*29813	5-10-5	J	HELEN E ROBINSON	TH EXPLORATION LLC	1/8+	1101	23	N/A	N/A	N/A
10*29833	5-10-5	in dia in	SKYPOINT RESOURCES LLC	TH EXPLORATION LLC	1/8+	1103	556	N/A	N/A	N/A
10*29857	5-10-5	1	DEAN A BENEDETTA*	TH EXPLORATION LLC	1/8+	1102	298	N/A	N/A	N/A
10*29858	5-10-5	J	H3 LLC	TH EXPLORATION LLC	1/8+	1103	567	N/A	N/A	N/A
10*29859	5-10-5	1	H3 LLC	TH EXPLORATION LLC	1/8+	1103	559	N/A	N/A	N/A
10*29927	5-10-5	1	DONALD R REYNOLDS	TH EXPLORATION LLC	1/8+	1103	563	N/A	N/A	N/A
10*29928	5-10-5	1	CAROL L DUNCIL EARLEWINE *	TH EXPLORATION LLC	1/8+	1102	304	N/A	N/A	N/A
10*29977	5-10-5	. 1	KEITH DAWSON*	TH EXPLORATION LLC	1/8+	1103	161	N/A	N/A	N/A
10*30005	5-10-5	j	CHARLES T & MELISSA LASHARE	TH EXPLORATION LLC	1/8+	1103	565	N/A	N/A	N/A
10*30033	5-10-5	1	DANNY MOORE*	TH EXPLORATION LLC	1/8+	1103	579	N/A	N/A	N/A
10*30036	5-10-5	J	RUSSELL ALBERT WHITE*	TH EXPLORATION LLC	1/8+	1103	585	N/A	N/A	N/A
10*30039	5-10-5	J	MARY RENEE WHITE*	TH EXPLORATION LLC	1/8+	1103	597	N/A	N/A	N/A
10*30041	5-10-5	J	RICHARD NEWMAN WHITE*	TH EXPLORATION LLC	1/8+	1103	591	N/A	N/A	N/A
10*30045	5-10-5	1	ROBERT LEE WHITE JR*	TH EXPLORATION LLC	1/8+	1103	609	N/A	N/A	N/A
10*30075	5-10-5	J	RHONDA SUE DEPAUL*	TH EXPLORATION LLC	1/8+	1103	603	N/A	N/A	N/A
10*30093	5-10-5	J	DAVID A JOHNSON*	TH EXPLORATION LLC	1/8+	1104	191	N/A	N/A	N/A
10*31356	5-10-5	1	AMY M TOLER FKN AMY M PARKER	STONE ENERGY CORPORATION	1/8+	874	502	N/A	Stone Energy Corporation to EQT Production Company: 38/75	EQT Production Company to TH Exploration LLC: 48/21
10*31357	5-10-5	L	LORI E KESTNER	STONE ENERGY CORPORATION	1/8+	886	251	N/A	Stone Energy Corporation to EQT Production Company: 38/75	EQT Production Company to TH Exploration LLC: 48/21
10*31360	5-10-5	L	AVA SMITH	CHEVRON USA INC	1/8+	801	572	Chevron USA Inc to Stone Energy Corporation: 34/143	Stone Energy Corporation to EQT Production Company: 38/75	EQT Production Company to TH Exploration LLC: 48/21
10*31361	5-10-5	1	JAMES W HARTLEY	CHEVRON USA INC	1/8+	801	563	Chevron USA Inc to Stone Energy Corporation: 34/143	Stone Energy Corporation to EQT Production Company: 38/75	EQT Production Company to TH Exploration LLC: 48/21
10*19248	5-10-4	к	ALBERT F KAZEMKA	CHEVRON USA INC	1/8+	848	419	N/A	N/A	Chevron USA Inc to TH Exploration LLC: 40/127
10*19248	5-10-4,12	L	ALBERT F KAZEMKA	CHEVRON USA INC	1/8+	848	419	N/A	N/A	Chevron USA Inc to TH Exploration LLC: 40/127
10*47051.307.0	5-9-13.2	M	JASON J STEED	TH EXPLORATION LLC	1/8+	894	508	N/A	N/A	N/A
10*47051.305.0	5-9-12	N	ROBERT G & TERRI L MCGUIRE	TH EXPLORATION LLC	1/8+	895	45	N/A	N/A	N/A
10*40132	5-9-7	0	P & D REALTY	TH EXPLORATION LLC	1/8+	1131	334	N/A	N/A	N/A
10*40132	5-9-6	Р	P & D REALTY	TH EXPLORATION LLC	1/8+	1131	334	N/A	N/A	N/A
Q081124001	5-9-3	Q	JAMES REDMAN LEGG II	NOBLE ENERGY INC	1/8+	879	580	N/A	Noble Energy Inc to HG Energy II Appalachia LLC: 39/1	Memorandum of Operating Agreement between TH Exploration LLC and HG Energ II Appalachia, LLC: 988/286

WW-6A1 Supplement

Lease ID	Parcel	Tag	Grantor, Lessor, Etc.	Grantee, Lessee, Etc.	Royalty	Deed Book	Page	Assignment	Assignment	Assignment
10*31360	5-10-5	1	AVA SMITH	CHEVRON USA INC	1/8+	801	572	Chevron USA Inc to Stone Energy Corporation: 34/143	Stone Energy Corporation to EQT Production Company: 38/75	EQT Production Company to TH Exploration LLC: 48/21
10*31361	5-10-5	J	JAMES W HARTLEY	CHEVRON USA INC	1/8+	801	563	Chevron USA Inc to Stone Energy Corporation: 34/143	Stone Energy Corporation to EQT Production Company: 38/75	EQT Production Company to TH Exploration LLC: 48/21
10*19248	5-10-4	к	ALBERT F KAZEMKA	CHEVRON USA INC	1/8+	848	419	N/A	N/A	Chevron USA Inc to TH Exploration LLC: 40/127
10*19248	5-10-4.12	L	ALBERT F KAZEMKA	CHEVRON USA INC	1/8+	848	419	N/A	N/A	Chevron USA Inc to TH Exploration LLC: 40/127
10*47051.307.0	5-9-13.2	M	JASON J STEED	TH EXPLORATION LLC	1/8+	894	508	N/A	N/A	N/A
10*47051.305.0	5-9-12	N	ROBERT G & TERRI L MCGUIRE	TH EXPLORATION LLC	1/8+	895	45	N/A	N/A	N/A
10*40132	5-9-7	0	P & D REALTY	TH EXPLORATION LLC	1/8+	1131	334	N/A	N/A	N/A
10*40132	5-9-6	Р	P & D REALTY	TH EXPLORATION LLC	1/8+	1131	334	N/A	N/A	N/A
Q081124001	5-9-3	Q	JAMES REDMAN LEGG II	NOBLE ENERGY INC	1/8+	879	580	N/A	Noble Energy Inc to HG Energy I Appalachia LLC: 39/1	Memorandum of Operating Agreement between TH Exploration LLC and HG Energy II Appalachia, LLC: 988/286
Q081124002	5-9-3	Q	JAMES LEGG II, LESLIE SUSANNE WHITE & JEFFREY LEE LEGG utilization — At least 75% of the royalty owners have executed a 1	HG ENERGY II APPALACHIA LLC	1/8+	1041	313	N/A	N/A	Memorandum of Operating Agreement between TH Exploration LLC and HG Energy II Appalachia, LLC: 988/286

ASSIGNMENT AND BILL OF SALE

This ASSIGNMENT AND BILL OF SALE (this "Assignment") dated as of December 1, 2020 (the "Execution Date"), is made by and between EQT PRODUCTION COMPANY, a Pennsylvania corporation, with an address at 625 Liberty Avenue, Suite 1700, Pittsburgh, Pennsylvania 15222 ("EQT"), and TH EXPLORATION, LLC, a Texas limited liability company, with an address at 1320 S. University Drive, Suite 500, Fort Worth, Texas 76107 ("IR") pursuant to the terms of that certain Acreage Trade Agreement by and among EQT, TH and TH Exploration II, LLC ("IH II"), dated July 8, 2020 (the "Agreement"). EQT and TH may be referred to herein together as the "Parties", and each individually as a "Party".

RECITALS

WHEREAS, EQT desires to transfer, convey and assign to TH certain of EQT's oil and gas leasehold interests located in Marshall County, West Virginia set forth on <u>Exhibit A</u> attached hereto and incorporated herein ("EQT Leases") in accordance with this Assignment and the Agreement; and

WHEREAS, TH desires to receive from EQT, all of BQT's right, title and interest in and to the EQT Leases in accordance with this Assignment and the Agreement.

NOW, THEREFORE, for and in consideration of the mutual promises contained herein and in the Agreement, the benefits to be derived by each Party hereunder and under the Agreement, and other good and valuable consideration, the receipt and sufficiency of which are hereby acknowledged, the Parties hereby agree as follows:

ARTICLE I DEFINED TERMS

1.1 Definitions. Capitalized terms used herein and not otherwise defined throughout this Assignment shall have the meanings given such terms in the Agreement.

ARTICLE II ASSIGNMENT OF ASSETS

2.1 Assignment. Subject to the terms and conditions of this Assignment and the Agreement, EQT does hereby assign, convey and transfer to TH all of the right, title and interest of EQT in and to the following (collectively for purposes of this Assignment, the "EQT Assets"):

(a) Subject to the conveyance of the Wells Assets from EQT to TH II as described in the Agreement, the EQT Leases and appurtenances thereto (including rights of access and to install facilities), all Hydrocarbons within, produced from, derived from, or sold from the EQT Leases (and all proceeds related thereto), on and after the Valuation Date, and all Surface Contracts including but not limited to those set forth on <u>Exhibit B</u> attached hereto and incorporated herein (the "EQT Surface Contracts") related to the EQT Leases and such Hydrocarbons; and

(b) Copies of deeds, files and all other ownership information directly related to the acquisition, operations and maintenance of the EQT Leases, lease files for the EQT Leases

ŝ

Nichael Noran Brighton Resources 5851 Ellsworth Avenue, #1 Pittsburgh pa 15232-1707

ŝ

BOOK 0 04 0 BAGE 0 | 27

STATE OF WEST VIRGINIA §

COUNTY OF MARSHALL

ASSIGNMENT AND CONVEYANCE

Marshall County Jan Pest, Clerk Instrument 1428356 08/16/2017 @ 12:08:49 PM ASSIGNMENTS Book 40 @ Page 127 Pages Recorded 25 Recording Cost \$ 33.00

THIS ASSIGNMENT AND CONVEYANCE (the "<u>Assignment</u>") is made and entered into this day of <u>AUQUSE</u>, 2017 (the "<u>Effective Date</u>"), by and between CHEVRON U.S.A. INC. (hereinafter "<u>Assignor</u>") and TH EXPLORATION, LLC (hereinafter "Assignee") pursuant to the terms of that certain Acreage Trade Agreement between the Assignor and the Assignee dated the 1st day of August, 2017 (the "Acreage Trade Agreement"). Capitalized terms used but not defined herein and defined in the Acreage Trade Agreement shall have the meanings given to such terms in the Acreage Trade Agreement.

WITNESSETH:

WHEREAS, Assignor desires to assign, set over, and transfer to Assignee all of Assignor's right, title, and interest in and to those certain Oil and Gas Leases situated in Marshall County, West Virginia, as described in Exhibit "A", attached hereto and made a part hereof (hereinafter the "<u>Leases</u>"), less and except certain overriding royalty interests and exclusions; and

WHEREAS, Assignor desires to assign, set over, and transfer to Assignee all of Assignor's right, title, and interest in and to the Leases as described below, subject to certain overriding royalty interests and less and except certain exclusions.

NOW, THEREFORE, for good and valuable consideration, the receipt and sufficiency of which are hereby acknowledged, and subject to the limited warranties, restrictions and conditions hereinafter mentioned, the parties hereto, intending to be legally bound, do covenant and agree as follows:

1. <u>Assignment</u>. Assignor does hereby grant, bargain, sell, convey, deliver, assign, set over and transfer, as of the Effective Date, to Assignee, its respective successors and assigns, forever, all of Assignor's right, title and interest in and to the Leases, and the lands covered thereby, together with all rights incident thereto and appurtenances thereon, except that Assignor excepts and reserves from this Assignment the following:

A. The Chevron ORRI previously conveyed to Assignor and as described in that certain Memorandum of Assignment of Oil and Gas Lease Interests dated November 6, 2012 by and between Cornell Holdings Incorporated and Chevron U.S.A. Inc., which is recorded at Book 0028, Page 0239 in the Office of the County Clerk of Marshall County, West Virginia, and

B. As to each of the Leases and all oil, gas, and associated hydrocarbons produced, saved and sold thereunder, an overriding royalty interest equal to the difference between 82% and the

STATE OF WEST VIRGINIA

ASHLEY FAVINGER

4600 J BARRY COURT STE 310

CANONSBURG PA 15317-5854

COUNTY OF MARSHALL

ASSIGNMENT AND CONVEYANCE

AMERICAN PETROLEUM PARTNERS OPERATING LLC.

開催 0 0 4 2

THIS ASSIGNMENT AND CONVEYANCE (the "<u>Assignment</u>") is made and entered into this 18th day of May, 2018, and made effective December 12, 2017 (the "<u>Effective Date</u>"), by and between AMERICAN PETROLEUM PARTNERS OPERATING, LLC, (hereinafter "<u>Assigner</u>") and TH EXPLORATION, LLC (hereinafter "<u>Assignee</u>") pursuant to the terms of that certain Acreage Trade Agreement between the Assignor and the Assignee dated December 12, 2017 (the "<u>Acreage Trade Agreement</u>"). Capitalized terms used but not defined herein and defined in the Acreage Trade Agreement shall have the meanings given to such terms in the Acreage Trade Agreement.

WITNESSETH:

WHEREAS, Assignor desires to assign, set over, and transfer to Assignee all of Assignor's right, title; and interest in and to those certain Oil and Gas Leases situated in Marshall County, West Virginia, as described in Exhibit "A", attached hereto and made a part hereof (hereinafter the "Leases"); and

WHEREAS, Assignor desires to assign, set over, and transfer to Assignee all of Assignor's right; title, and interest in and to the Leases as described below.

NOW, THEREFORE, for good and valuable consideration, the receipt and sufficiency of which are hereby acknowledged, and subject to the limited warranties, restrictions and conditions hereinafter mentioned, the parties hereto, intending to be legally bound, do covenant and agree as follows:

1. <u>Assignment</u> Assignor does hereby grant, bargain, sell, convey, deliver, assign, set over and transfer, as of the Effective Date, to Assignee, its respective successors and assigns, forever, all of Assignor's right, title and interest in and to the Leases, and the lands covered thereby, together with all rights incident thereto and appurtenances thereon.

TO HAVE AND TO HOLD such right, title and interest in and to the Leases unto Assignee or its designee, and their respective successors and assigns, forever, in accordance with the provisions of this Assignment.

2. <u>Special Warranty</u>. Assignor represents and warrants that Assignor has not conveyed or otherwise encumbered (other than Permitted Encumbrances) its interest in the

Marshall County Jan Pest, Clerk Instrument 1440860 05/25/2018 @ 02:36:09 PM ASSIGNMENTS Book 42 @ Page 109 Pages Recorded 9 Recording Cost \$ 15.00

::

WI-AG1R-0000

MIK 0988 ME0286

MEMORANDUM OF OPERATING AGREEMENT AND FINANCING STATEMENT

This Memorandum of Operating Agreement and Financing Statement (hereinafter referred to as "Memorandum") is executed to be effective concurrently with that certain Operating Agreement (the "Operating Agreement") by and between TH Exploration, LLC, as Operator, and HG Energy II Appalachia, LLC and TH Exploration II, LLC, as Non-Operators, covering, among other things, the development and production of crude oil, natural gas and associated substances from the leases (hereinafter called the "Contract Area") described on Exhibit "A-1" and Exhibit "A-2" attached hereto and owned by Operator and Non-Operator in the respective percentages of shares indicated on Exhibit "A" to the Operating Agreement.

The Operating Agreement contains an Accounting Procedure, along with provisions giving the parties hereto mutual liens and security interests where one or more parties hereto are or may become Debtors to one or more other parties hereto. This Memorandum incorporates by reference all of the terms and conditions of the Operating Agreement, including but not limited to the lien and security interest provisions.

The purpose of this Memorandum is to place third parties on notice of the Operating Agreement, and to secure and perfect the mutual liens and security interests of the parties hereto.

The Operating Agreement specifically provides and the parties do hereby confirm and agree that:

- 1. The Operator shall conduct and direct and have full control of all operations on the Contract Area as permitted and required by, and within the limits of, the Operating Agreement.
- The liability of the parties under the Operating Agreement shall be several, not joint or collective. Each party shall be responsible only for its obligations and shall be liable only for its proportionate share of costs.
- 3. Each Non-Operator grants to Operator a lien upon its oil and gas rights, oil and gas leases and mineral interests in the Contract Area, and a security interest in its share of oil and/or gas when extracted and its interest in all fixtures, inventory, personal property and equipment located on or used on the Contract Area and in all its contract rights and receivables related thereto and arising therefrom to secure payment of its present and future share of costs and expenses, together with interest thereon at the rate provided in the Accounting Procedure referred to above. To the extent that Operator has a security interest under the Uniform Commercial Code ("Code") of the state or states in which the Contract Area is located, Operator without prejudice and in addition to all other legal, equitable and contractual remedies which are expressly reserved, shall be entitled to exercise the rights and remedies of a secured party under the Code. The bringing of a suit and the obtaining of judgment by Operator for the secured indebtedness shall not be deemed an election of remedies or otherwise affect the rights or security interests for the payment thereof.
- 4. The Operator grants to Non-Operator a lien and security interest equivalent to that granted to Operator as described in Paragraph 3 above, to secure payment by Operator of its own share of costs and expenses when due.



June 20, 2022

WADE STANSBERRY WV DEP OFFICE OF OIL & GAS 601 57TH STREET SE CHARLESTON, WV 25304-2345 RECEIVED Office of Oil and Gas

JUN 27 2022

WV Department of Environmental Protection

VIA USPS

RE: Van Winkle N-1HM API # 47-051-02363 (H6A Permit Modification) Meade District, Marshall County, WV

Dear Wade:

Tug Hill Operating, LLC is submitting a permit modification for its permitted well, Van Winkle N-1HM to add 3,039.76' to the lateral length. Therefore, enclosed please find the following:

- Modified WW-6B with changes highlighted in yellow
- Updated well plat
- Updated WW-6A1 information
- Updated Site Safety Plan

If you have any questions or need any additional information, please do not hesitate to call me on (304) 376-0111. Thank you for attention to this matter, it is greatly appreciated.

Sincerely,

anylours

AMY MORRIS PERMIT SPECIALIST-APPALACHIA REGION TUG HILL OPERATING, LLC

Enclosures



Permit Modification

1/22/20
Received date: <u>6/27/33</u>
Operator: TIS Hill
Pad Name: 1000000000000
Duriter Pothtel

Well Name: Val Winkle N-1HM api: <u>51-023103</u>

	MODIFIED PERMIT	ORIGINAL PERMIT
TVD	-	<i>\$20</i>
TMD	22034	19015
HL	14157.08	11,117,32
FW		70, 415
SW		870
COAL	-	314, 409
CONDUCTOR	-	120
FRESHWATER	~	515
INTERMEDIATE 1	~	2256
INTERMEDIATE 2		
PRODUCTION	22034	19015
otes: <u>A - 9-13-5.3 - 3</u>	J 5-10-51 (07)	A-N/
B- 13-5 r	$K 104^{\nu}$	
C 13-4 r 1 D 10-2 r 1	- 10-4.12 - n 9-13.2 -	
É 10-1 / M	J 9-12 V	
	$2 9-1 \checkmark$	
E NV V	9-6	
DERH 5-10-8- 6	2 9-3 1	



Stansberry, Wade A <wade.a.stansberry@wv.gov>

Modification Horizontal H6A Well Work Permits API: (47-051-02363, 47-051-02365, 47-051-02366) 1 message

Stansberry, Wade A <wade.a.stansberry@wv.gov>

Fri, Jul 29, 2022 at 9:31 AM

To: Amy Morris <amorris@tug-hillop.com>, Eric Buzzard <ebuzzard@marshallcountywv.org>, Strader C Gower <strader.c.gower@wv.gov>, "Gayne J. Knitowski" <gayne.j.knitowski@wv.gov>

I have attached a copy of the newly issued well permit numbers:

47-051-02363 - VAN WINKLE N-1HM 47-091-02365 - VAN WINKLE N-2HM 47-051-02366 - VAN WINKLE N-3HM

These will serve as your copy.

Thank you,

Wade A. Stansberry

Environmental Resource Specialist 3

West Virginia Department of Environmental Protection

Office of Oil & Gas

601 57th St. SE

Charleston, WV 25304

(304) 926-0499 ext. 41115

(304) 926-0452 fax

Wade.A.Stansberry@wv.gov

4 attachments

₱ 47-051-02366 - mod.pdf 1693K

₱ 47-051-02363 - mod.pdf 2439K

₱ 47-051-02365 - mod.pdf 2205K

BIR-26 Blank.pdf