

west virginia department of environmental protection

Office of Oil and Gas 601 57th Street, S.E. Charleston, WV 25304 (304) 926-0450 fax: (304) 926-0452

Harold D. Ward, Cabinet Secretary www.dep.wv.gov

Tuesday, April 13, 2021 WELL WORK PERMIT Horizontal 6A / New Drill

TUG HILL OPERATING, LLC 380 SOUTHPOINTE BOULEVARD, PLAZA II SUITE 200 CANONSBURG, PA 15317

Permit approval for KEITH STERN N-5HM 47-051-02376-00-00

This well work permit is evidence of permission granted to perform the specified well work at the location described on the attached pages and located on the attached plat, subject to the provisions of Chapter 22 of the West Virginia Code of 1931, as amended, and all rules and regulations promulgated thereunder, and to any additional specific conditions and provisions outlined in the pages attached hereto. Notification shall be given by the operator to the Oil and Gas Inspector at least 24 hours prior to the construction of roads, locations, and/or pits for any permitted work. In addition, the well operator shall notify the same inspector 24 hours before any actual well work is commenced and prior to running and cementing casing. Spills or emergency discharges must be promptly reported by the operator to 1-800-642-3074 and to the Oil and Gas Inspector.

Please be advised that form WR-35, Well Operators Report of Well Work is to be submitted to this office within 90 days of completion of permitted well work, as should form WR-34 Discharge Monitoring Report within 30 days of discharge of pits, if applicable. Failure to abide by all statutory and regulatory provisions governing all duties and operations hereunder may result in suspension or revocation of this permit and, in addition, may result in civil and/or criminal penalties being imposed upon the operators.

Per 35 CSR 4-5.2.g this permit will expire in two (2) years from the issue date unless permitted well work is commenced. If there are any questions, please feel free to contact me at (304) 926-0450.

> James A. Martin Chief

Operator's Well Number: KEITH STERN N-5HM

Farm Name: TH EXPLORATION, LLC

Horizontal 6A New Drill

U.S. WELL NUMBER: 47-051-02376-00-00

Date Issued: 4/13/2021

API Number:	
-------------	--

PERMIT CONDITIONS

West Virginia Code § 22-6A-8(d) allows the Office of Oil and Gas to place specific conditions upon this permit. Permit conditions have the same effect as law. Failure to adhere to the specified permit conditions may result in enforcement action.

CONDITIONS

- This proposed activity may require permit coverage from the United States Army Corps of Engineers
 (USACE). Through this permit, you are hereby being advised to consult with USACE regarding this proposed
 activity.
- 2. If the operator encounters an unanticipated void, or an anticipated void at an unanticipated depth, the operator shall notify the inspector within 24 hours. Modifications to the casing program may be necessary to comply with W. Va. Code § 22-6A-5a (12), which requires drilling to a minimum depth of thirty feet below the bottom of the void, and installing a minimum of twenty (20) feet of casing. Under no circumstance should the operator drill more than one hundred (100) feet below the bottom of the void or install less than twenty (20) feet of casing below the bottom of the void.
- 3. When compacting fills, each lift before compaction shall not be more than 12 inches in height, and the moisture content of the fill material shall be within limits as determined by the Standard Proctor Density test of the actual soils used in specific engineered fill, ASTM D698, Standard Test Method for Laboratory Compaction Characteristics of Soil Using Standard Effort, to achieve 95 % compaction of the optimum density. Each lift shall be tested for compaction, with a minimum of two tests per lift per acre of fill. All test results shall be maintained on site and available for review.
- 4. Operator shall install signage per § 22-6A-8g (6) (B) at all source water locations included in their approved water management plan within 24 hours of water management plan activation.
- 5. Oil and gas water supply wells will be registered with the Office of Oil and Gas and all such wells will be constructed and plugged in accordance with the standards of the Bureau for Public Health set forth in its Legislative rule entitled Water Well Regulations, 64 C.S.R. 19. Operator is to contact the Bureau of Public Health regarding permit requirements. In lieu of plugging, the operator may transfer the well to the surface owner upon agreement of the parties. All drinking water wells within fifteen hundred feet of the water supply well shall be flow tested by the operator upon request of the drinking well owner prior to operating the water supply well.
- 6. Pursuant to the requirements pertaining to the sampling of domestic water supply wells/springs the operator shall, no later than thirty (30) days after receipt of analytical data provide a written copy to the Chief and any of the users who may have requested such analyses.
- 7. 24 hours prior to the initiation of the completion process the operator shall notify the Chief or his designee.
- 8. During the completion process the operator shall monitor annular pressures and report any anomaly noticed to the chief or his designee immediately.
- 9. If any explosion or other accident causing loss of life or serious personal injury occurs in or about a well or well work on a well, the well operator or its contractor shall give notice, stating the particulars of the explosion or accident, to the oil and gas inspector and the Chief, within 24 hours of said accident.
- 10. During the casing and cementing process, in the event cement does not return to the surface, the oil and gas inspector shall be notified within 24 hours.

API Number:	

PERMIT CONDITIONS

11. The operator shall provide to the Office of Oil and Gas the dates of each of the following within 30 days of their occurrence: completion of construction of the well pad, commencement of drilling, cessation of drilling, completion of any other permitted well work, and completion of the well. Such notice shall be provided by sending an email to DEPOOGNotify@wv.gov.

API NO.	47- 051	 02376	
			_

OPERATOR WELL NO. Keith Stern N-5HM
Well Pad Name: Keith Stern

STATE OF WEST VIRGINIA DEPARTMENT OF ENVIRONMENTAL PROTECTION, OFFICE OF OIL AND GAS WELL WORK PERMIT APPLICATION

1) Well Operator: Tug Hill Op	perating, LLC	494510851	Marshall	Meade	Glen Easton 7.5'
		Operator ID	County	District	Quadrangle
2) Operator's Well Number: Ke	eith Stern N-5HI	Well Pa	ad Name: Keit	h Stern	
3) Farm Name/Surface Owner:	TH Exploration	, LLC Public Ro	ad Access: Fis	sh Creek Ro	ad (County Route 74)
4) Elevation, current ground:	747' E	Elevation, proposed	d post-construc	tion: 747'	
5) Well Type (a) Gas x Other	Oil _	Uno	derground Stor	age	
(b)If Gas Sh	allow X	Deep			
Ho	orizontal x		n	10/9/	2028
6) Existing Pad: Yes or No No):		_	101.1	
7) Proposed Target Formation (starget Industrial Marcellus is the target formation at a depth of 6259' - 6310			and Expected	Pressure(s):	
8) Proposed Total Vertical Dep	th: 6,410'				
9) Formation at Total Vertical I	Depth: Ononda	ga			
10) Proposed Total Measured D	Depth: 12,919'				
11) Proposed Horizontal Leg L	ength: 5,870.92	2'			
12) Approximate Fresh Water S	Strata Depths:	70'; 406'			
13) Method to Determine Fresh	Water Depths:	Use shallow offset wells to determine dee	pest freshwater, or determine using	ng pre-drill tests, testing while	e drilling or petrophysical evaluation of resistivity.
14) Approximate Saltwater Dep	oths: 1,740'				
15) Approximate Coal Seam Do	epths: Sewickle	y Coal - 307' and	Pittsburgh Co	oal - 400'	
16) Approximate Depth to Poss	sible Void (coal n	nine, karst, other):	None		
17) Does Proposed well locatio directly overlying or adjacent to			N	о х	
(a) If Yes, provide Mine Info:	Name:			Office	ECEIVED
	Depth:				11 7021
	Seam:				
	Owner:			Environm	ental Frotection

02376

OPERATOR WELL NO. Keith Stern N-5HM
Well Pad Name: Keith Stern

18)

CASING AND TUBING PROGRAM

TYPE	Size (in)	New or Used	Grade	Weight per ft. (lb/ft)	FOOTAGE: For Drilling (ft)	INTERVALS: Left in Well (ft)	CEMENT: Fill-up (Cu. Ft.)/CTS
Conductor	30"	NEW	BW	BW	120'	120'	259ft^3(CTS)
Fresh Water	13 3/8"	NEW	J55	54.5#	490'	490'	690ft^3(CTS)
Coal	13 3/8"	NEW	J55	54.5#	490'	490'	690ft^3(CTS)
Intermediate	9 5/8"	NEW	J55	36#	2,216'	2,216'	718ft^3(CTS)
Production	5 1/2"	NEW	P110	20#	12,919'	12,919'	3307ft^3(CTS)
Tubing	2 3/8"	NEW	N80	4.7#	6,234'		
Liners							

mil 1/2020

TYPE	Size (in)	Wellbore Diameter (in)	Wall Thickness (in)	Burst Pressure (psi)	Anticipated Max. Internal Pressure (psi)	Cement Type	Cement Yield (cu. ft./k)
Conductor	30"	36"	1.0	2,333	1,866	CLASS A	1.2
Fresh Water	13 3/8"	17.5"	.33	2,740	2,192	SEE #24	1.2
Coal	13 3/8"	17.5"	.33	2,740	2,192	SEE #24	1.2
Intermediate	9 5/8"	12 1/4"	.352	3,520	2,816	SEE #24	1.19
Production	5 1/2"	8 7/8"_8 3/4"	.361	12,640	10,112	SEE #24	1.17/1.19
Tubing	2 3/8"		.19	11,200	8,960		
Liners							

PACKERS

Kind:	N/A	
Sizes:	N/A	
Depths Set:	N/A	FECEIVED Office of Oil and Gas

MAR 1 1 2021

WV Department of Environmental Protection

OPERATOR WELL NO. Keith Stern N-5HM

Well Pad Name: Keith Stem

10/9/2020

19) Describe proposed well work, including the drilling and plugging back of any pilot hole:

Drill through the Marcellus tagging less than 100' from the top of the Onondaga to get depths and log data. Plug back to proposed kick off point. Drill the horizontal section to planned and proposed TD. Run casing and cement to surface. Run Bond Log from app. 60 deg to surface. Make clean out run and stimulate.

20) Describe fracturing/stimulating methods in detail, including anticipated max pressure and max rate:

Well to completed with approximately 15,097,500 lb. proppant and 233,418 barrels of water. Max rate = 80bpm; max psi = 9,000#.

- 21) Total Area to be disturbed, including roads, stockpile area, pits, etc., (acres): 10.35 acres
- 22) Area to be disturbed for well pad only, less access road (acres): 4.32 acres

23) Describe centralizer placement for each casing string:

Will run 3 centralizers on surface casing at equal distance. Intermediate will have 1 centralizer every other joint. Production casing will have one centralizer every other joint in lateral, one centralizer every joint through curve, one centralizer every other joint to surface.

24) Describe all cement additives associated with each cement type:

Sfc - Premium NE-1 + 2% CaCl; Int1 - Premium NE-1 + 1.5% CaCL + Flake; Int2 - Lead: Premium NE-1 + 5% BA-90 + .85% R-3 + 3% KCI + .75 gals/100sk FP-13L + 1% MPA-170 Tail: Premium NE-1 +.1% R-3 + 5% KCI + 1% CD-32 + .4% FL-52 +.2% ASA-301 + .6% Sodium Metasilicate; Kick Plug - Class H Cement + 1% CD-32 + .7% Sodium Metasilicate + .1% R-3 + .75 gal/100sk FP-13L; Prod - Lead: 50:50 (Poz:Class H) + .3% R-3 + .3% MPA-250 + .75 gal/100sk FP-13L Tail: 25:75 (Poz:Class H) + .3% R-3 + .3% MPA-250 + .375 gal/100sk FP-13L

25) Proposed borehole conditioning procedures:

Will circulate a minimum of 3 hours at TD, short trip to curve, circulate bottoms up, check for flow, MAR 1 1 2021 POOH.

WV Department of Environmental Protection

RECEIVED

*Note: Attach additional sheets as needed.



Tug Hill Operating, LLC Casing and Cement Program

Keith Stern N-5HM

Casing

	String	Grade	Bit Size	Depth (Measured)	Cement Fill Up
Conductor	30"	BW	36"	120'	CTS
Surface	13 3/8"	J55	17 1/2"	490'	CTS
Intermediate	9 5/8"	J55	12 1/4"	2,216'	CTS
Production	5 1/2"	CYHP110	8 7/8 x 8 3/4	12,919'	CTS

Cement

Conductor: Premium NE-1 + 2% bwoc CaC12 + 46.5% Fresh Water - Conductor Cement mixed at 15.6 ppg, Y=1.2

Surface: Premium NE-1 + 2% bwoc CaC12 + 46.5% Fresh Water - Surface Cement mixed at 15.6 ppg, Y=1.2

Intermediate: Premium NE-1 + 1% bwoc CaC12 + 46.5% Fresh Water - Intermediate Cement mixed at 15.6 ppg, Y=1.19

Class H Cement + 1% CD-32 + .7% Sodium Metasilicate + .1% R-3 + .75 gal/100sk FP-13L - KOP Plug Kick Off Plug:

50:50 Poz: Premium NE-1 + .1% bwoc ASA-301 + 60lb/sk ASCA-1 + .35% bwoc BA-10A + .25% bwoc MPA-170, Production:

44 lb sack + .5% bwoc R-3 + .75 gals/100sk FP-13L - Production Cement mixed at 15.2ppg, Y = 1.19

MAR 1 1 2021 W Department of Environmental Protection



9 5/8" Csg @ 2,216' MD /

WELL NAME: Keith Stern N-5HM STATE: WV Marshall COUNTY: DISTRICT: Meade DF Elev: 747 GL Elev: 747 12,919 39.77485957 TH Latitude: TH Longitude: -80.69206155 BH Latitude: 39.788449 BH Longitude -80.696836

FORMATION TO)PS
Formation	Depth TVD
Deepest Fresh Water	406
Sewickley Coal	307
Pittsburgh Coal	400
Big Lime	1614
Weir	1927
Berea	2119
Gordon	2384
Rhinestreet	5595
Geneseo/Burkett	6109
Tully	6140
Hamilton	6175
Marcellus	6259
Landing Depth	6236
Onondaga	6310
Pilot Hole Depth	6410

CASING SUMMARY											
Type	Hole Size (in)	Csg Size (in)	Depth (MD)	Depth (TVD)	Weight (lb/ft)	Grade	Top of Cemen				
Conductor	36	30	120'	120'	BW	BW	Surface				
Surface	17.5	13 3/8	490'	490'	54,5	J55	Surface				
Intermediate 1	12 1/4	9 5/8	2,216	2,200'	36	155	Surface				
Production	87/8×83/4	5 1/2	12,919'	6,134	20	CYHP110	Surface				

	CEMENT SUM	MARY	DRILLING DETAILS			
	Sacks	Class	Density	Fluid Type	Centralizer Notes	
Conductor	338	A	15.6	Air	None	
Surface	669	A	15.6	Air	3 Centralizers at equal distance	
Intermediate 1	731	A	15	Air	1 Centralizer every other jt	
Production	2,921	A	14.5	Air / SOBM	I every other joint in lateral; 1 per joint in curve; 1 every other jt t	

Office of Oil and Gas
MAR 1 1 2021

MAR 1 1 2021

WWW Degard Protections

KOP ® STATE OF THE OFFICE OFFICE

2,200' TVD

Ju /9/2020

PH TD @

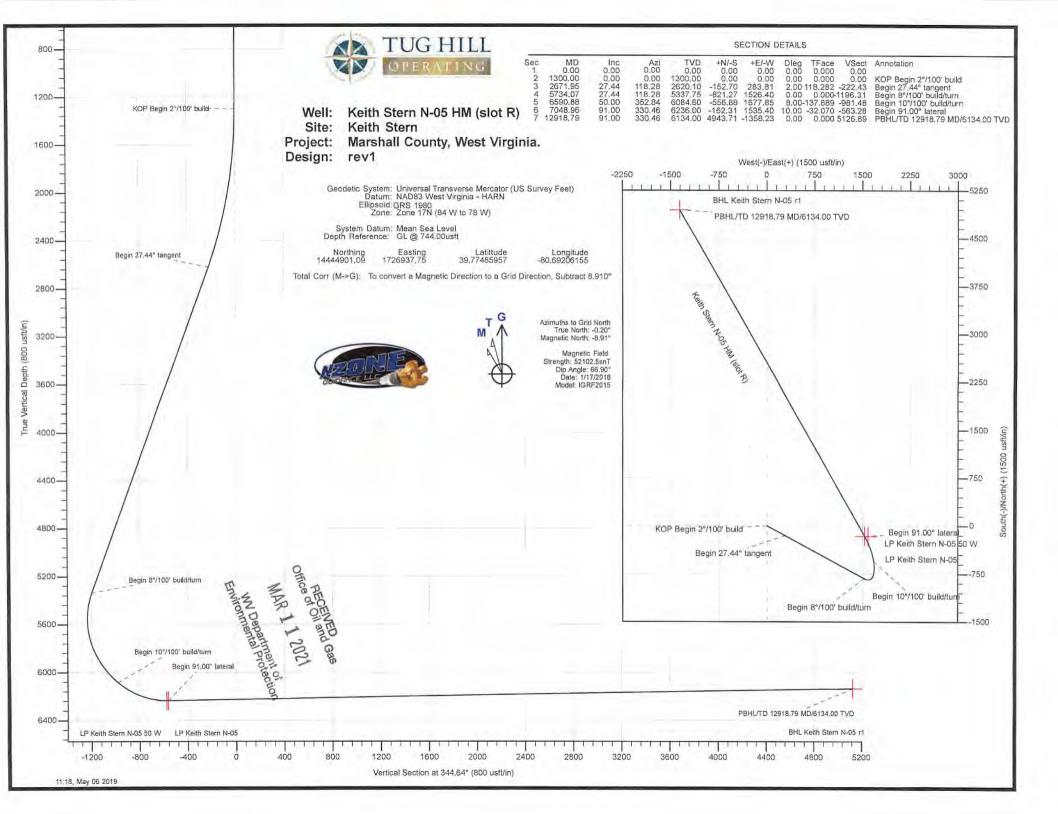
Landing Point @ 7,049' MD / 6,236' TVD

PH TVD = 100' below Onondaga Top

Lateral TD @

12,919' ft MD

6,134 ft TVD





Database: Company: DB Jul2216dt v14

Tug Hill Operating LLC

Project: Site:

Keith Stern

Well:

Keith Stern N-05 HM (slot R)

Wellbore: Design:

Marshall County, West Virginia.

Original Hole

rev1

Local Co-ordinate Reference:

TVD Reference: MD Reference:

North Reference: Survey Calculation Method: Well Keith Stern N-05 HM (slot R)

GL @ 744.00usft GL @ 744.00usft

Grid

Minimum Curvature

Project

Marshall County, West Virginia.

Map System: Geo Datum:

Universal Transverse Mercator (US Survey Feet)

NAD83 West Virginia - HARN

Map Zone: Zone 17N (84 W to 78 W) System Datum:

Mean Sea Level

Site

Keith Stem

Site Position: From:

Well Position

Well

Lat/Long

Easting:

Northing:

14,444,890.33 usft

Latitude: 1,726,932.47 usft

Longitude:

Grid Convergence:

66.896

39.77483004 -80.69208048

0.197

Position Uncertainty:

0.00 usft

Keith Stern N-05 HM (slot R)

Slot Radius:

13-3/16 "

Latitude:

39,77485957

+N/-S +E/-W

Original Hole

rev1

0.00 usft 0.00 usft Northing: Easting:

1,726,937.75 usft

-8.713

14,444,901.10 usft

Longitude:

-80,69206155

Position Uncertainty

0.00 usft

Wellhead Elevation:

1/17/2018

Ground Level:

744.00 usft

Magnetics

Model Name

IGRF2015

Sample Date

Declination (°)

Dip Angle (°)

Field Strength (nT)

52,102.52044754

Design

Wellbore

Audit Notes:

Version:

Phase:

PLAN

Tie On Depth:

0.00

Vertical Section:

Depth From (TVD) (usft) 0.00

+N/-S (usft)

0.00

+E/-W (usft) 0.00

Direction (°) 344.64

Plan Survey Tool Program

Date 5/6/2019

Depth From (usft)

Depth To (usft)

Survey (Wellbore)

Tool Name

Remarks

Office of Oil and Gas

0.00

12,918.79 rev1 (Original Hole)

MWD

MWD - Standard

MAR 1 1 2021

WV Department of vironmental Protection

an Sections									Envir	Official
Measured Depth (usft)	Inclination (°)	Azimuth	Vertical Depth (usft)	+N/-S (usft)	+E/-W (usft)	Dogleg Rate (°/100usft)	Build Rate (°/100usft)	Turn Rate (°/100usft)	TFO (°)	Target
0.00	0.00	0.00	0.00	0.00	0.00	0.00	0.00	0.00	0.000	
1,300.00	0.00	0.00	1,300.00	0.00	0.00	0.00	0.00	0.00	0.000	
2,671.95	27.44	118.28	2,620.10	-152.70	283.81	2.00	2.00	0.00	118.282	
5,734.07	27.44	118.28	5,337.75	-821.27	1,526.40	0.00	0.00	0.00	0.000	
6,590.88	50.00	352.84	6,084.60	-556.88	1,677.85	8.00	2.63	-14.64	-137.889	
7,048.96	91.00	330.46	6,236.00	-162.31	1,535.40	10.00	8.95	-4.89	-32.070	
12,918.79	91.00	330.46	6,134.00	4,943.71	-1,358.23	0.00	0.00	0.00	0.000	BHL Keith Stem N-05



Database: Company: Project:

Site:

DB_Jul2216dt_v14 Tug Hill Operating LLC Marshall County, West Virginia.

Keith Stern

Well: Keith Stern N-05 HM (slot R)

Original Hole

Wellbore:

Design: rev1

Local Co-ordinate Reference:

TVD Reference: MD Reference: North Reference:

Survey Calculation Method:

Well Keith Stern N-05 HM (slot R)

GL @ 744.00usft GL @ 744.00usft

Grid

Minimum Curvature

Office of Oil and Gas

MAR 1 1 2021

A CONTRACTOR OF THE PARTY OF TH						200	400	140	/ Department of
Measured Depth	Inclination	Azimuth	Vertical Depth	+N/-S	+E/-W	Map Northing	Map Easting		V Department of onmental Protec
(usft)	(°)	(°)	(usft)	(usft)	(usft)	(usft)	(usft)	Latitude	Longitude
0.00	0.00	0.00	0.00	0.00	0.00	14,444,901.10	1,726,937,75	39,77485957	-80.692061
100.00	0.00	0.00	100.00	0.00	0.00	14,444,901.10	1,726,937.75	39.77485957	-80.692061
200,00	0.00	0.00	200.00	0.00	0.00	14,444,901.10	1,726,937.75	39.77485957	-80.692061
300.00	0.00	0.00	300.00	0.00	0.00	14,444,901.10	1,726,937.75	39.77485957	-80.692061
400.00	0.00	0,00	400,00	0.00	0.00	14,444,901,10	1,726,937.75	39.77485957	-80.69206
500.00	0.00	0.00	500.00	0.00	0.00	14,444,901.10	1,726,937.75	39.77485957	-80.69206
600.00	0.00	0.00	600,00	0.00	0.00	14,444,901.10	1,726,937.75	39.77485957	-80.69206
700.00	0.00	0.00	700.00	0.00	0.00	14,444,901.10	1,726,937.75	39.77485957	-80.69206
800.00	0.00	0.00	00,008	0.00	0,00	14,444,901.10	1,726,937,75	39.77485957	-80.69206
900.00	0.00	0.00	900,00	0.00	0.00	14,444,901,10	1,726,937.75	39.77485957	-80.69206
1,000.00	0.00	0.00	1,000.00	0.00	0.00	14,444,901.10	1,726,937.75	39.77485957	-80,69206
1,100.00	0.00	0.00	1,100.00	0.00	0.00	14,444,901.10	1,726,937.75	39.77485957	-80.69206
1,200.00	0.00	0.00	1,200,00	0.00	0.00	14,444,901.10	1,726,937.75	39.77485957	-80.69206
1,300.00	0.00	0.00	1,300,00	0.00	0.00	14,444,901.10	1,726,937,75	39.77485957	-80,69206
	in 2°/100' bui		W. 033833	4.44		A dr. shipsonsis			
1,400.00	2.00	118,28	1,399.98	-0.83	1.54	14,444,900.27	1,726,939.29	39,77485729	-80.69205
1,500,00	4.00	118.28	1,499,84	-3.31	6.15	14,444,897.79	1,726,943.90	39.77485043	-80.692039
1,600.00	6,00	118,28	1,599,45	-7.44	13.82	14,444,893.66	1,726,951,57	39.77483902	-80.692013
1,700.00	8.00	118.28	1,698.70	-13.21	24.55	14,444,887.89	1,726,962.30	39.77482306	-80.69197
1,800.00	10.00	118.28	1,797.47	-20.62	38.33	14,444,880,48	1,726,976.08	39.77480258	-80.69192
1,900.00	12.00	118.28	1,895.62	-29.66	55,13	14,444,871.44	1,726,992.88	39.77477759	-80.69186
2,000.00	14.00	118.28	1,993.06	-40.32	74.94	14,444,860.78	1,727,012,69	39.77474813	-80.69179
2,100.00	16,00	118.28	2,089.64	-52.58	97.73	14,444.848.51	1,727,035.48	39.77471424	-80.69171
2,200.00	18.00	118.28	2,185.27	-66.43	123.47	14,444,834.66	1,727,061.23	39.77467596	-80.69162
2,300.00	20.00	118.28	2,279.82	-81.86	152.14	14,444,819.24	1,727,089.90	39.77463332	-80.69152
2,400.00	22.00	118.28	2,373.17	-98.84	183.70	14,444,802.26	1,727,121.45	39.77458640	-80.69140
2,500.00	24.00	118.28	2,465.21	-117.35	218.11	14,444,783.75	1,727,155,86	39.77453523	-80.691286
2,600.00	26,00	118.28	2,555.84	-137.38	255.32	14,444,763.72	1,727,193.07	39.77447989	-80.691154
2,671.95	27.44	118.28	2,620,10	-152.70	283.81	14,444,748.40	1,727,193.07	39,77443753	-80,69105
		110.20	2,020.10	-152.70	203,01	14,444,740.40	1,727,221.50	33.77443733	-00,05100
2,700.00	.44° tangent 27.44	118.28	2,645.00	-158.83	295.19	14 444 740 07	1,727,232,94	39.77442060	-80.691013
						14,444,742.27	and the second s		-80,69086
2,800,00	27.44	118.28	2,733.75	-180.66	335.77	14,444,720.44	1,727,273.52	39,77436025	
2,900.00	27.44	118.28	2,822.50	-202.49	376.35	14,444,698.60	1,727,314.10	39,77429991	-80,69072
3,000.00	27.44	118.28	2,911.25	-224.33	416.93	14,444,676.77	1,727,354.68	39,77423956	-80,69058
3,100.00	27.44	118.28	3,000.00	-246.16	457.51	14,444,654.94	1,727,395.26	39.77417922	-80.690436
3,200.00	27.44	118.28	3,088.75	-267.99	498.09	14,444,633.10	1,727,435.84	39.77411887	-80.69029
3,300.00	27.44	118.28	3,177,50	-289.83	538.67	14,444,611.27	1,727,476.42	39.77405852	-80,690147
3,400.00	27.44	118.28	3,266.25	-311.66	579.25	14,444,589.44	1,727,517.00	39.77399818	-80,69000
3,500.00	27.44	118.28	3,355.00	-333.50	619.83	14,444,567.60	1,727,557.58	39.77393783	-80.689859
3,600.00	27.44	118.28	3,443.75	-355.33	660.41	14,444,545.77	1,727,598.16	39.77387749	-80,689718
3,700.00	27.44	118.28	3,532.50	-377.16	700.99	14,444,523,93	1,727,638.74	39.77381714	-80.689571
3,800.00	27.44	118.28	3,621.25	-399.00	741.57	14,444,502.10	1,727,679.32	39.77375679	-80.689427
3,900.00	27.44	118.28	3,710.00	-420.83	782.15	14,444,480.27	1,727,719.90	39.77369644	-80.689283
4,000.00	27.44	118.28	3,798.75	-442.66	822.73	14,444,458.43	1,727,760,48	39,77363610	-80.689138
4,100.00	27.44	118.28	3,887.50	-464.50	863,31	14,444,436.60	1,727,801.06	39.77357575	-80.688994
4,200.00	27.44	118.28	3,976.25	-486.33	903.88	14,444,414.77	1,727,841.64	39.77351540	-80.688850
4,300.00	27.44	118.28	4,065.00	-508.16	944.46	14,444,392.93	1,727,882.22	39.77345505	-80.688706
4,400.00	27,44	118.28	4,153.75	-530.00	985.04	14,444,371.10	1,727,922.80	39.77339471	-80.688562
4,500.00	27.44	118.28	4,242.50	-551.83	1,025.62	14,444,349.27	1,727,963.37	39.77333436	-80.688418
4,600.00	27.44	118.28	4,331.26	-573.66	1,066.20	14,444,327.43	1,728,003.95	39.77327401	-80.688273
4,700.00	27.44	118.28	4,420.01	-595.50	1,106.78	14,444,305.60	1,728,044.53	39.77321366	-80.688129
4,800.00	27,44	118.28	4,508.76	-617.33	1,147.36	14,444,283.77	1,728,085.11	39.77315331	-80.687985
4,900.00	27.44	118.28	4,597.51	-639.17	1,187.94	14,444,261.93	1,728,125.69	39.77309296	-80.687841
5,000.00	27.44	118.28	4,686.26	-661.00	1,228.52	14,444,240.10	1,728,166.27	39.77303261	-80.687697



Database: Company: DB_Jul2216dt_v14
Tug Hill Operating LLC

Project:

Marshall County, West Virginia. Keith Stem

Site: Well:

Keith Stern N-05 HM (slot R)

Wellbore: Design: Original Hole rev1

Local Co-ordinate Reference:

TVD Reference: MD Reference:

North Reference: Survey Calculation Method: Well Keith Stern N-05 HM (slot R)

GL @ 744.00usft GL @ 744.00usft

Grid

Minimum Curvature

RECEIVED Office of Oil and Gas

MAR 1 1 2021

lanned Survey								1	MV Department of
Measured			Vertical			Мар	Мар	Env	ronmental Protect
Depth (usft)	Inclination (°)	Azimuth (°)	Depth (usft)	+N/-S (usft)	+E/-W (usft)	Northing (usft)	Easting (usft)	Latitude	Longitude
5,100.00	27.44	118.28	4,775.01	-682.83	1,269.10	14,444,218,26	1,728,206,85	39,77297226	-80.68755322
5,200.00	27.44	118.28	4,863.76	-704.67	1,309.68	14,444,196,43	1,728,247.43	39.77291191	-80.68740907
5,300.00	27.44	118.28	4,952.51	-726.50	1,350.26	14,444,174.60	1,728,288.01	39.77285156	-80.68726492
5,400.00	27,44	118.28	5,041.26	-748.33	1,390.84	14,444,152.76	1,728,328.59	39.77279121	-80.68712077
5,500.00	27.44	118.28	5,130.01	-770.17	1,431.42	14,444,130.93	1,728,369,17	39,77273086	-80.68697662
5,600.00	27.44	118.28	5,218.76	-792.00	1,472.00	14,444,109.10	1,728,409.75	39.77267051	-80.68683248
5,700.00	27.44	118.28	5,307.51	-813.83	1,512.58	14,444,087.26	1,728,450.33	39.77261016	-80.68668833
5,734.07	27,44	118.28	5,337.75	-821.27	1,526.40	14,444,079.82	1,728,464.15	39,77258960	-80.68663921
Begin 8°/	100' build/tur								
5,800.00	23.77	109.49	5,397.21	-832.91	1,552.32	14,444,068.19	1,728,490.07	39.77255739	-80.68654711
5,900.00	19.56	90.90	5,490.24	-839.91	1,588.12	14,444,061.19	1,728,525.87	39.77253783	-80.68641980
6,000.00	18.00	66.34	5,585.06	-833.96	1,619.06	14,444,067.13	1,728,556.81	39.77255386	-80.68630960
6,100.00	19.73	41.99	5,679.83	-815.19	1,644.55	14,444,085.91	1,728,582.30	39,77260517	-80.68621867
6,200.00	24.04	23.77	5,772.71	-783.96	1,664.08	14,444,117.14	1,728,601.83	39,77269076	-80.68614877
6,300.00	29.84	11.52	5,861.89	-740.87	1,677.28	14,444,160.23	1,728,615.03	39.77280897	-80.68610125
6,400.00	36.42	3.15	5,945.63	-686.76	1,683.89	14,444,214.33	1,728,621.64	39.77295749	-80,68607706
6,500.00	43.42	357.10	6,022.31	-622.70	1,683.78	14,444,278.40	1,728,621.53	39,77313343	-80.68607665
6,590.88	50.00	352.84	6,084.60	-556.88	1,677.85	14,444,344.22	1,728,615.60	39.77331424	-80.68609692
	"/100' build/tu	iro							
6,600.00	50.77	352.21	6,090.42	-549.91	1,676.94	14,444,351.19	1,728,614.69	39.77333339	-80,68610009
6,700.00	59.45	346.14	6,147.60	-469.52	1,661.33	14,444,431.57	1,728,599.08	39.77355430	-80,68615462
6,800.00	68.36	341.08	6,191.56	-383.54	1,635.88	14,444,517.56	1,728,573.63	39.77379069	-80.68624414
6,900.00	77.41	336.61	6,220.97	-294.56	1,601.34	14,444,606.54	1,728,539.10	39.77403538	-80.68636593
7,000.00	86.52	332.45	6,234.94	-205.29	1,558.78	14,444,695.80	1,728,496.53	39.77428093	-80.68651630
7,048,96	91.00	330.46	6,236.00	-162.31	1,535.40	14,444,738.78	1,728,473.15	39.77439919	-80.68659897
Begin 91.	.00° lateral								
7,100.00	91.00	330.46	6,235.11	-117.91	1,510.24	14,444,783.19	1,728,447.99	39.77452137	-80,68668798
7,200.00	91.00	330.46	6,233.37	-30.92	1,460.94	14,444,870.17	1,728,398.69	39,77476074	-80.68686235
7,300,00	91.00	330.46	6,231.63	56.06	1,411.65	14,444,957.16	1,728,349.40	39.77500010	-80.68703671
7,400.00	91.00	330.46	6,229.90	143.05	1,362.35	14,445,044.15	1,728,300.10	39.77523946	-80.68721108
7,500.00	91.00	330.46	6,228.16	230.04	1,313.05	14,445,131.14	1,728,250.80	39.77547883	-80.68738545
7,600.00	91.00	330.46	6,226.42	317.03	1,263.76	14,445,218.12	1,728,201.51	39.77571819	-80.68755982
7,700.00	91.00	330.46	6,224.68	404.01	1,214.46	14,445,305.11	1,728,152.21	39.77595755	-80.68773420
7,800.00	91.00	330.46	6,222.95	491.00	1,165.16	14,445,392.10	1,728,102.91	39.77619691	-80,68790857
7,900.00	91.00	330.46	6,221.21	577.99	1,115.87	14,445,479.09	1,728,053.62	39.77643628	-80.68808294
8,000.00	91.00	330.46	6,219.47	664.98	1,066.57	14,445,566.07	1,728,004.32	39.77667564	-80.68825732
8,100.00	91.00	330.46	6,217.73	751.96	1,017.27	14,445,653.06	1,727,955.02	39.77691500	-80.68843170
8,200.00	91.00	330.46	6,215.99	838.95	967.98	14,445,740.05	1,727,905.73	39.77715436	-80.68860608
8,300.00	91.00	330.46	6,214.26	925.94	918.68	14,445,827.04	1,727,856.43	39.77739372	-80.68878046
8,400.00	91.00	330.46	6,212.52	1,012.93	869.38	14,445,914.02	1,727,807.14	39.77763308	-80.68895484
8,500.00	91,00	330.46	6,210.78	1,099.91	820.09	14,446,001.01	1,727,757.84	39.77787244	-80.68912922
8,600.00	91.00	330.46	6,209.04	1,186.90	770.79	14,446,088.00	1,727,708.54	39.77811180	-80.68930360
8,700.00	91.00	330.46	6,207.31	1,273.89	721.49	14,446,174.99	1,727,659.25	39,77835116	-80.68947799
8,800.00	91.00	330.46	6,205.57	1,360,88	672.20	14,446,261.97	1,727,609.95	39,77859052	-80.68965237
8,900.00	91.00	330,46	6,203.83	1,447.86	622.90	14,446,348.96	1,727,560.65	39.77882988	-80.68982676
9,000.00	91.00	330.46	6,202.09	1,534.85	573.60	14,446,435.95	1,727,511.36	39.77906924	-80,69000115
9,100.00	91.00	330.46	6,200.36	1,621.84	524.31	14,446,522.94	1,727,462.06	39.77930860	-80.69017554
9,200.00	91.00	330.46	6,198.62	1,708.83	475.01	14,446,609.92	1,727,412.76	39.77954796	-80.69034993
9,300.00	91.00	330.46	6,196.88	1,795.81	425,71	14,446,696.91	1,727,363.47	39.77978731	-80.69052432
9,400.00	91.00	330.46	6,195.14	1,882.80	376.42	14,446,783.90	1,727,314.17	39.78002667	-80.69069871
9,500.00	91.00	330.46	6,193.41	1,969.79	327.12	14,446,870.89	1,727,264.87	39.78026603	-80,69087311
9,600.00	91.00	330.46	6,191.67	2,056.78	277.82	14,446,957.87	1,727,215.58	39.78050539	-80.69104750
9,700.00	91.00	330.46	6,189.93	2,143.76	228.53	14,447,044.86	1,727,166.28	39.78074474	-80.69122190
9,800.00	91.00	330.46	6,188.19	2,230.75	179.23	14,447,131.85	1,727,116.98	39.78098410	-80.69139630 04/16/202



Database: Company: DB_Jul2216dt_v14 Tug Hill Operating LLC Marshall County, West Virginia.

Project: Site:

Keith Stern

Well: Wellbore: Keith Stern N-05 HM (slot R)

Original Hole

Design: rev1

Local Co-ordinate Reference:

TVD Reference: MD Reference:

North Reference: Survey Calculation Method: Well Keith Stern N-05 HM (slot R)

GL @ 744.00usft GL @ 744.00usft

Grid

Minimum Curvature

inned Survey									
Measured Depth (usft)	Inclination (°)	Azimuth	Vertical Depth (usft)	+N/-S (usft)	+E/-W (usft)	Map Northing (usft)	Map Easting (usft)	Latitude	Longitude
9,900.00	91,00	330.46	6,186.46	2,317.74	129.93	14,447,218.84	1,727,067.69	39.78122346	-80.6915706
10,000.00	91.00	330,46	6,184.72	2,404.73	80.64	14,447,305.82	1,727,018.39	39.78146281	-80.6917450
10,100.00	91.00	330.46	6.182.98	2,491.71	31.34	14,447,392.81	1,726,969,09	39.78170217	-80.6919195
10,200.00	91.00	330,46	6,181,24	2,578.70	-17.96	14,447,479.80	1,726,919.80	39.78194152	-80.6920939
10,300.00	91.00	330,46	6,179.50	2,665.69	-67.25	14,447,566.79	1,726,870.50	39,78218088	-80.6922683
10,400.00	91.00	330.46	6,177.77	2,752.68	-116,55	14,447,653.77	1,726,821.20	39.78242024	-80.6924427
10,500.00	91.00	330.46	6,176.03	2,839.66	-165.85	14,447,740.76	1,726,771.91	39.78265959	-80.692617
10,600.00	91.00	330.46	6,174.29	2,926.65	-215.14	14,447,827.75	1,726,722.61	39.78289894	-80.6927915
10,700.00	91.00	330.46	6,172.55	3,013.64	-264.44	14,447,914.74	1,726,673.31	39.78313830	-80,6929659
10,800,00	91.00	330.46	6,170.82	3,100.63	-313.74	14,448,001.72	1,726,624.02	39.78337765	-80.6931403
10,900.00	91.00	330.46	6,169.08	3,187.61	-363.03	14,448,088.71	1,726,574.72	39.78361701	-80.6933147
11,000.00	91.00	330.46	6,167.34	3,274.60	-412.33	14,448,175.70	1,726,525.42	39.78385636	-80,693489
11,100.00	91.00	330.46	6,165.60	3,361.59	-461.63	14.448,262.69	1,726,476.13	39.78409571	-80.6936638
11,200.00	91.00	330.46	6,163.87	3,448.58	-510.92	14,448,349.67	1,726,426.83	39.78433507	-80,6938379
11,300.00	91.00	330.46	6,162.13	3,535.56	-560.22	14,448,436.66	1,726,377.53	39.78457442	-80.6940124
11,400.00	91.00	330.46	6,160.39	3,622.55	-609.51	14,448,523.65	1,726,328,24	39.78481377	-80.6941868
11,500.00	91.00	330.46	6,158.65	3,709.54	-658.81	14,448,610.64	1,726,278.94	39.78505312	-80,6943612
11,600.00	91.00	330.46	6,156.92	3,796.53	-708.11	14,448,697.62	1,726,229.64	39.78529248	-80,6945356
11,700.00	91.00	330.46	6,155.18	3,883.51	-757.40	14,448,784.61	1,726,180.35	39.78553183	-80.694710
11,800.00	91.00	330.46	6,153.44	3,970.50	-806.70	14,448,871.60	1,726,131.05	39.78577118	-80.694884
11,900.00	91.00	330.46	6,151.70	4,057.49	-856.00	14,448,958.59	1,726,081.75	39,78601053	-80,6950589
12,000.00	91.00	330.46	6,149.97	4,144.48	-905.29	14,449,045.57	1,726,032.46	39.78624988	-80,6952333
12,100.00	91.00	330.46	6,148.23	4,231.46	-954.59	14,449,132.56	1,725,983.16	39.78648923	-80,6954077
12,200.00	91.00	330.46	6,146.49	4,318.45	-1,003.89	14,449,219.55	1,725,933.86	39.78672858	-80,6955822
12,300.00	91.00	330.46	6,144.75	4,405.44	-1,053.18	14,449,306.54	1,725,884.57	39.78696793	-80,6957566
12,400.00	91.00	330.46	6,143.01	4,492,43	-1,102.48	14,449,393.52	1,725,835.27	39.78720728	-80,6959310
12,500.00	91.00	330.46	6,141.28	4,579.41	-1,151.78	14,449,480.51	1,725,785.97	39.78744663	-80.6961054
12,600.00	91.00	330.46	6,139.54	4,666.40	-1,201.07	14,449,567.50	1,725,736.68	39.78768598	-80.6962799
12,700.00	91.00	330.46	6,137.80	4,753.39	-1,250.37	14,449,654.49	1,725,687.38	39.78792533	-80,6964543
12,800.00	91.00	330,46	6,136.06	4,840.38	-1,299.67	14,449,741.47	1,725,638.08	39.78816468	-80,6966287
12,900.00	91.00	330.46	6,134.33	4,927.36	-1,348.96	14,449,828.46	1,725,588.79	39.78840403	-80.6968032
12,918.79	91.00	330.46	6,134.00	4,943.71	-1,358.23	14,449,844.81	1,725,579.52	39.78844900	RECEIVED Gas
PBHL/TD	12918.79 MC	0/6134.00 TVE		1-11-1				Offi	ce of Oil and Gas

Design Targets								MA	R 1 1 2021
Target Name - hit/miss target - Shape	Dip Angle (°)	Dip Dir. (°)	TVD (usft)	+N/-S (usft)	+E/-W (usft)	Northing (usft)	Easting (usft)	WV Environ Latitude	Department of mental Protection Longitude
BHL Keith Stern N-05 r1 - plan hits target center - Point	0,00 er	0.00	6,134,00	4,943.71	-1,358.23	14,449,844.81	1,725,579.52	39.78844900	-80.69683600
LP Keith Stern N-05 50 \ - plan misses target c - Point	0.00 enter by 0.15	0.01 jusft at 7048	6,236.00 .89usft MD (-162,44 6236,00 TVD,	1,535.30 -162.37 N, 1	14,444,738.65 535.44 E)	1,728,473.05	39.77439883	-80,68659934
LP Keith Stern N-05 - plan misses target c - Point	0.00 enter by 43.5	0,00 6usft at 702	6,236.00 4.99usft MD	-162.44 (6235.95 TVD	1,585.30), -183.26 N,	14,444,738,65 1547,04 E)	1,728,523.05	39.77439835	-80.68642138



Database: DB_Jul2216dt_v14
Company: Tug Hill Operating LLC
Project: Marshall County, West Virginia.

Site: Keith Stern

Well: Keith Stern N-05 HM (slot R)

Wellbore: Original Hole
Design: rev1

Local Co-ordinate Reference:

TVD Reference: MD Reference: North Reference:

Survey Calculation Method:

Well Keith Stern N-05 HM (slot R)

GL @ 744.00usft GL @ 744.00usft

Grid

Minimum Curvature

an Annotations						
Measured	Vertical	Local Coor	dinates			
Depth (usft)	Depth (usft)	+N/-S (usft)	+E/-W (usft)	Comment		
1,300.00	1,300.00	0.00	0.00	KOP Begin 2°/100' build		
2,671.95	2,620.10	-152.70	283.81	Begin 27.44° tangent		
5,734.07	5,337.75	-821.27	1,526.40	Begin 8°/100' build/turn		
6,590.88	6,084.60	-556.88	1,677.85	Begin 10°/100' build/turn		
7,048.96	6,236.00	-162.31	1,535.40	Begin 91.00° lateral		
12,918.79	6,134.00	4,943.71	-1,358.23	PBHL/TD 12918.79 MD/6134.00 TVD		

RECEIVED
Office of Oil and Gas

MAR 1 1 2021

WV Department of Environmental Protection

4705102376

Operator's Well No. Keith Stern N-5HM

Area of Review

Sources of information to Support 35CSR8 - 5.11: 9.3 et seq.

Description of process to identify potential pathways for well communication during hydraulic fracturing activities.

Data Sources Reviewed:

- 1. IHS Well Data service: Public nationwide data service that pulls directly from State agency Oil and Gas databases
- 2. Farm Maps
- 3. Topo Maps: Recent and older (contact WVGES)
- 4. Check with DPS

Contacted Devin Ducoeur 724-705-0444, dducoeur@dpslandservices.com DPS GIS (12/5/2018) to have him make maps of the wellbores with his information. DPS utilizes WVGES maps for their mapping seems it as the best publicly available. See attached map he provided.

Request maps for:

- 1. Wellbore with IHS All Wells Layer
- 2. Map with Farm lines overlain and any well spots identified on Farm Maps
- 3. More recent (1970s vintage) topos and older topos

Discussion with Phil Dinterman WVGES GIS Department (7/15/2016)

- WVGES has plotted every well spot they have access to and are aware of with that contains a coordinate, 30000, 70000, and 90000 series wells are available via the WVGES online map. Some RECEIVED Gas Office of Oil and Gas locations aren't great due to vintage and manipulation of maps through time
- 30000 series any well drilled prior to 1929 APIs were not assigned to original wells
- 70000 series Well spots pulled from old Farm line maps that the WVGES has access to
- 90000 series Any sources that the WVGES has access that shows a well spot but has no additional supporting information. DEP does not have 90000 series on their maps.
- There can be duplication between wells in the 3 series
- Phil indicated that other Operators are providing a screenshot of the WVGES map with their planned well and using that for permits

MAR 1 1 2021 WV Department of Environmental Protect Keith Stern N-5HM

Wells within 500' Buffer			
Note: Well spots depicted on Area of Review map (page 3) are	derived from State held coordinates. The	e spots may differ from those depicted on	the Well Plat because the Plat

Operator Name	Total Depth	Perforated Fms	Producing zones not perforated	penetrate a depth that could be within the range of Fracture propagation"? 1000' is max limit I would assign to wells that might be within in range of fracture propagation	Comments
Wheeling Natural Gas	2,375' TVD	Gordon Sd	Unknown	No, the well is not deep enough to be within the expected fracture propagation from a Point Pleasant stimulation.	Well was producing as of 2017
Hope Natural Gas Company	Unknown	Unknown	Unknown	Uknown but unlikely. The well likely represents a shallow well that is too shallow to be effected by fracturing in the planned Point Pleasant well.	Well was producing as of 2017
				an old shallow well that is too shallow to be effected by fracturing in the planned Point	
McElroy Coal Comp	Unknown	Unknown	Unknown	Pleasant well. Uknown but unlikely. The well likely represents an old shallow well that is too shallow to be affected by fracturing in the planned Point.	Well was plugged 7/23/1992
McElroy Coal Comp	2780° TVD	Unknown	Unknown	Pleasant well.	Well was plugged 1/4/1993
Unknown	2436' TVD	Unknown	Unknown	Uknown but unlikely. The well likely represents an old shallow well that is too shallow to be effected by fracturing in the planned Point Pleasant well.	Well was plugged 10/30/1951
Wheeling	Unknown	Unknown	Unknown	Uknown but unlikely. The well likely represents an old shallow well that is too shallow to be effected by fracturing in the planned Point Pleasant well.	State records are incomplete
Unknown	Unknown	Unknown	Unknown	an old shallow well that is too shallow to be effected by fracturing in the planned Point	State records are incomplete
Manufacturers Light & Heat Co.	Unknown	Unknown	Unknown	Uknown but unlikely. The well likely represents an old shallow well that is too shallow to be effected by fracturing in the planned Point Pleasant well.	State records are incomplete
	Wheeling Natural Gas Hope Natural Gas Company McElroy Cosl Comp McElroy Cosl Comp Wheeling Unknown Wheeling Unknown	Wheeling Natural Gas 2,375' TVD Hope Natural Gas Company Unknown McElroy Coal Comp Unknown McElroy Coal Comp 2780' TVD Unknown 2436' TVD Wheeling Unknown Unknown Unknown Manufacturers	Operator Name Total Depth Fms Wheeling Natural Gas 2,375' TVD Gordon Sd Hope Natural Gas Company Unknown Unknown McElroy Coal Comp Unknown Unknown McElroy Coal Comp 2780' TVD Unknown Unknown 2436' TVD Unknown Wheeling Unknown Unknown Unknown Unknown Unknown Unknown Unknown Unknown	Operator Name Total Depth Fms perforated Wheeling Natural Gas 2,375'TVD Gordon Sd Unknown Hope Natural Gas Company Unknown Unknown Unknown McElroy Coal Comp Unknown Unknown Unknown McElroy Coal Comp 2780'TVD Unknown Unknown Unknown Unknown Unknown Unknown Unknown Unknown Unknown Unknown Unknown Unknown Wheeling Unknown Unknown Unknown Unknown Unknown Unknown Unknown Unknown Unknown Unknown Unknown Unknown	Perforated Producing zones not perforated September 1. Total Depth Perforated Producing zones not perforated September 1. Total Depth Perforated Producing zones not perforated September 1. Total Depth September 1. Total D

Page 2 of 5

Office of Oil and Gas

MAR 1 1 2021

WV Department of Environmental Protection

Well: County = 57 Parmin = 00584
TWO Researchment Information Repetitions From SECONDATI OUT PROPERTY INSECURITY INSECUR
Contain terrential. (Apr 2015 street accords according to the factor of
Owner Information CHEST SHOP SHOP THE THREE THR
Contraction (Section 1) - Contraction (Secti
There is no Pay data for this self
The state of the s
Well: County = 51 Permit = 00725
COUNTY PROBET MACHINERY DESCRIPTION DESCRIPTION CONTROL TO THAN THE THINK OF THE
One Promotion Control of Control
10 1 1 1 1 1 1 1 1 1 1 1 1 1 1 1 1 1 1
W General & Source Survey Well: County = 81 Permit = 00737
Constant Information: View Using Per Constant Publishers County Class IN Control Date to United United Per Constant Publishers County Class IN Control County County County Per County County County County County County Co
There is no Domos Has Location date for an east Conservation that the Location date for an east Day of the Location of the L
Completion information: Service of the Completion of the Completi
There is no Production Gas case for this seed. "From some coverzing may leave recorded MGL under Co. There is no Production Gas are the seed." "some coverzing may leave recorded MGL under Co. There is no Production Wider skiels for the seed. There is no Bibliography case for this seed. There is no Bibliography case for this seed. There is no Bibliography case for this seed.
W Contract & Country # 51 Fermit = 000740
Location Information: Virgin 150 September Grant / Gallery Gallery (Gallery Meet 150 September Grant / Gallery Meet 150 September Grant / July 150 September
Constitution of the Consti
Francisco Triflico Districto III Extracer Francisco Triflico Triflico Triflico III Extracer Francisco Triflico Triflico Triflico Triflico III Extracer Francisco Triflico Triflio
There is no Production CR (acts for the well "" eoms operators may have reported KGL, under CD There is no Production KGL, cafe to the well." earns operators may tarse seponted MGL, under CD There is no Production Kaller class for this well There is no Destinguistry cafe for this well
There and Uname (F-Log) state for the velo Pulspen Informative Control of the Control

Office of Oil and Gas

MAR 1 1 2021

WV Department of Environmental Protection

Page 3 of 5

Well: _County = 51 Permit = 30337 Location Information: View Man.

AN COUNTY PERSON TAX DESTRICT GUAD N GUAD IS LAT DO LON GO UTIME UTIMN
ETTE STATEMENT TAX DESTRICT GUAD N GUAD IS LAT DO LON GO UTIME UTIMN
ETTE STATEMENT STATEMENT NAMED STATEMENT COUNTY 18 7791 1 CRITTS 12197 2 MCGC77.

TO THE TOTAL STATEMENT STATEMENT STATEMENT COUNTY 18 7791 1 CRITTS 12197 2 MCGC77. Completion information:

[AN CAP OF BUILD OF ELEV DATUM FIELD DEEPERF AN DEEPERF FAIR WHILL CLASS FAMAL CLASS THEF WAS CAP FAIRD FUE THEO HEW FIG WAS A DEP O APP O SEP OF APP O SEP O SEP OF APP O SEP O SE There is no Production NGL date for this well ." some operators may have reported NGL under Cit Plugging Information:
API PLG DT BEPTILPET Lorence organization Voter Vote Control of Control Control of Control Section Control Section Control Section Control Section Control ener bidmiddor P. C. Com Com Brand - 1990 1. Substance (Secure Color Col ADD RECONSTRUCTION OF THE DESIGN FRANCE CONTRACT OF THE CONTRACT OF THE CONTRACT OF THE THEORY OF THE CONTRACT There is no Plugging date for this well There is no Sample data for this well Information Vitry Vitry Vitry Construct Guide in Construct Construct Guide in Construct Cons CONTROL STATES THE STATES THE STATES WELL THE COUNTRIES THAT THE STATES WELL THE STATES WELL THE STATES THAT THE STATES WELL T KON INDONESCO); COMPONICIONESCO DANIMENTALO DELIMENTALO DELIMENTALO TENENTAL CLASS MANACICAS SENIMENTALO COMPONICE MAD MANAGEMENTA NOD ORDANO DELIMENTALO CONTRA NODO ORDANO MAD MANAGEMENTALO CONTRA NODO ORDANO MAD MANAGEMENTALO CONTRA NODO ORDANO MADO ORDANO Control subcrisport Very Map per COURTY PRINT TOU GENERAL COUNTY IN LOS DO 1091 DG 1012 UNION 17201 1721 Demon 17511 (Maris One Santa Carrier 10 1729 2015)19 107001 145001 Denne discriment der Compt under transfer dennet hall der och der halte lichtigker deland, den delandigt zoder med het historie help het help het Mithematikaliste der ON INDUMENON.

COMPTI MODIFY STON DOOR FREE DEMENDER OF MATERIAL STONES FROM COLORS FROM THE NEW COLORS FROM COLOR There is no Stratigraphy data for this was There is no Writtine (E-Log) data for this was There is no Phygong data for this wall There is no Phygong data for this wall

Office of Oil and Gas

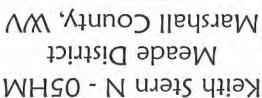
MAR 1 1 2021

WV Department of Environmental Protection

Page 4 of 5

□ Districts WV Department of Wy Department of Environmental Protection Counties = Major Roads ISOS I I AAM Major Highways 1500 Ft. Buffer Office of Oil and Gas - Keith Stern N-05HM 1405015024 Well Locations (ims.wvgs.wvnet.edu) redeuq 1015013071 MARSHALL MEADE CR 744 EE70012074 7610012071 99900190/† TI+DE1307+0 04/16/2021 9188018914









02376

Operator's Well No. Keith Stern N-5HM

STATE OF WEST VIRGINIA DEPARTMENT OF ENVIRONMENTAL PROTECTION OFFICE OF OIL AND GAS

FLUIDS/ CUTTINGS DISPOSAL & RECLAMATION PLAN

Operator Name Tug Hill Operating, LLC	OP Code 494510851
Watershed (HUC 10) Fish Creek	Quadrangle Glen Easton 7.5'
Do you anticipate using more than 5,000 bbls of water to co	emplete the proposed well work? Yes V
Will a pit be used? Yes No V	
If so, please describe anticipated pit waste: AST To	anks with proper containment will be used for staging fresh water for frac and flow back water
Will a synthetic liner be used in the pit? Yes	No If so, what ml.? AST Tanks will be used with proper contains.
Proposed Disposal Method For Treated Pit Wastes	
Land Application	
Underground Injection (UIC Pe Reuse (at API Number	rmit Number UIC 2459, UIC 965, UIC 359, UIC 2D0732540, UIC 2D0732523
Off Site Disposal (Supply form Other (Explain	WW-9 for disposal location)
Will closed loop system be used? If so, describe: Yes - For	r Vertical and Horizontal Drilling
	rontal)? Air, freshwater, oil based, etc. Air for vertical / Oil for Horizontal
-If oil based, what type? Synthetic, petroleum, etc.	Synthetic Oil Base
Additives to be used in drilling medium? Barite for weight	
Drill cuttings disposal method? Leave in pit, landfill, remove	ved offsite, etc. All drill cuttings to be disposed of in a Landfill
-If left in pit and plan to solidify what medium will	
-Landfill or offsite name/permit number? Westzel County	Sanitary Landfil (SWF-1021 / WV0109185) and Westmoreland Sanitary Landfill, LLC (SAN1405 / PA DEP EC#1386426)
	nd Gas of any load of drill cuttings or associated waste rejected at any ded within 24 hours of rejection and the permittee shall also disclose
on August 1, 2005, by the Office of Oil and Gas of the West provisions of the permit are enforceable by law. Violation law or regulation can lead to enforcement action. I certify under penalty of law that I have person application form and all attachments thereto and that, but	and conditions of the GENERAL WATER POLLUTION PERMIT issued to Virginia Department of Environmental Protection. I understand that the s of any term or condition of the general permit and/or other applicable ally examined and am familiar with the information submitted on this ased on my inquiry of those individuals immediately responsible for is true, accurate, and complete. I am aware that there are significant sibility of fine or imprisonment.
Company Official Signature	RECEIVED Office of Oil and Gas
Company Official (Typed Name) Jim Pancake	MAR 1 1 2021
Company Official Title Vice President Geoscience	milities and a second
	WV Department of Environmental Protection
Subscribed and sworn before me this day of	David Gabriel Delallo, Notary Public Notary Public Washington County
My commission expires 2/16/2024	My commission expires February 16, 2024 Commission number 12, 148, 120 2 Member, Pennsylvania Association of Notaries

Operator's Well No. Keith Stern N-5HM

	41	0.40	6.0
Proposed Revegetation Treatme			0.0
Lime 3		et to pH 6.5	
Fertilizer type 10-20-		_	
Fertilizer amount 500	<u> </u>	lbs/acre	
Mulch 2.5		_Tons/acre	
		Seed Mixtures	
Temp	orary	Perma	nent
Seed Type	lbs/acre	Seed Type	lbs/acre
Annual Ryegrass	40	Orchard Grass	12
Spring Oats	96	Ladino	3
		White Clover	2
Maps(s) of road, location, pit an provided). If water from the pit acreage, of the land application a	will be land applied, incarea.	d application (unless engineered plans include lude dimensions (L x W x D) of the pit, and	ling this info have been
Maps(s) of road, location, pit an provided). If water from the pit sacreage, of the land application application of involved	will be land applied, incarea. 7.5' topographic sheet.	d application (unless engineered plans include lude dimensions (L x W x D) of the pit, and	ling this info have been
provided). If water from the pit of acreage, of the land application application application of involved	will be land applied, incarea. 7.5' topographic sheet.	d application (unless engineered plans include lude dimensions (L x W x D) of the pit, and	ling this info have been
Maps(s) of road, location, pit an provided). If water from the pit sacreage, of the land application application of involved Plan Approved by:	will be land applied, incarea. 7.5' topographic sheet.	d application (unless engineered plans include lude dimensions (L x W x D) of the pit, and	ling this info have been
Maps(s) of road, location, pit an provided). If water from the pit sacreage, of the land application application of involved Plan Approved by:	will be land applied, incarea. 7.5' topographic sheet.	d application (unless engineered plans include lude dimensions (L x W x D) of the pit, and	ling this info have been
Maps(s) of road, location, pit an provided). If water from the pit sacreage, of the land application application of involved Plan Approved by:	will be land applied, incarea. 7.5' topographic sheet.	d application (unless engineered plans include lude dimensions (L x W x D) of the pit, and	ling this info have been
Maps(s) of road, location, pit an provided). If water from the pit acreage, of the land application a Photocopied section of involved Plan Approved by:	will be land applied, incarea. 7.5' topographic sheet.	d application (unless engineered plans include lude dimensions (L x W x D) of the pit, and	ling this info have been
Maps(s) of road, location, pit an provided). If water from the pit sacreage, of the land application application of involved Plan Approved by:	will be land applied, incarea. 7.5' topographic sheet.	d application (unless engineered plans include lude dimensions (L x W x D) of the pit, and	ling this info have been dimensions (L x W), and are
Maps(s) of road, location, pit an provided). If water from the pit sacreage, of the land application application of involved Plan Approved by:	will be land applied, incarea. 7.5' topographic sheet.	d application (unless engineered plans include lude dimensions (L x W x D) of the pit, and	fing this info have been dimensions (L x W), and are

WW-9

PROPOSED KEITH STERN N - 5HM

STOCKPILE

SUPPLEMENT PG. 1

NOTES:

- O-- DENOTES INSTALL 18" PVC CULVERT AND APPLY APPROPRIATE SEDIMENT OUTLET CONTROL (RIP RAP SPLASH PAD)
- 2. DRAWING NOT TO SCALE
- 3. REFERENCE IS HEREBY MADE TO THE WYD.E.P. OFFICE OF OIL & GAS. "EROSION AND SEDIMENT CONTROL FIELD MANUAL" FOR REQUIREMENTS AND BMPs FOR AVERAGE FIELD CONDITIONS CONCERNING THE MAINTENANCE OF EXISTING ROADS AND THE CONSTRUCTION OF PROPOSED ROADS. FIELD CONDITIONS MAY REQUIRE VARIANCE FROM THESE GUIDELINES AND THE EARTHWORK CONTRACTOR IS RESPONSIBLE FOR NOTIFICATION TO THE INSPECTOR AND THE OPERATOR SHOULD THESE CONDITIONS OCCUR.
- INSTALL CULVERTS AS SHOWN ON RECLAMATION PLAN OR AS FIELD CONDITIONS REQUIRE.
- ENTRANCES ONTO PUBLIC ROADS SHALL BE CONSTRUCTED OR MAINTAINED IN ACCORDANCE WITH WV D.O.T. REGULATIONS. ADDITIONAL PERMITS MAY BE REQUIRED.
- TEMPORARILY SEED AND MULCH ALL SLOPS UPON CONSTRUCTION OF LOCATION.
- 7. ALL OUT AND FILL SLOPES ARE 2H: 1V SLOPE,
- 8. ALL TREES 6-INCHES AND ABOVE ARE TO BE CUT AND STACKED. BRUSH SLASHINGS ARE TO BE UTILIZED DOWN SLOPE OF SITE AND STRUCTURES TO ACT AS A CONTROL BARRIER IF AVAILABLE.
- SEE KEITH STERN'S SITE PLAN PREPARED BY KELLEY SURVEYING, FOR COMPLETE CONSTRUCTION & EROSION AND SEDIMENT CONTROL DETAILS.

20' @ 0-5% GRADE 60' @ 5-10% GRADE

> 170' @ 10-15% GRADE 20' @ 5-10% GRADE

300' @ 0-5% GRADE

RECEIVED Office of Oil and Gas

MAR 1 1 2021

WV Department of Environmental Protection

SILT FENCE AND/OR SEDIMENT AND EROSION CONTROL MEASURE.



12 Vanhorn Drive | P.O. Box 150 | Sterville, Wv 25351 | 204.452.5614 | 1412 Konawha Baulevard, Earl | Clearinston, WV 25101 | 204.346.1932 | 254 East Bristey Wypara | Bockey, WV 25801 | 104.253.3258

TOPO SE	CTION:	OPERAT	OR:
GLEN EAS	STON 7.5'	PREPARED FOR: TUG HILL OPERA	ATING, LLČ
COUNTY	DISTRICT	380 SOUTHPOINT	E BLVD
MARSHALL	MEADE	SUITE 200 CANONSBURG, F	PA 15317
DRAWN BY	JOB NO.	DATE	SCALE
K.G.M.	8811	08/25/2020	NONE

KEITH STERN N





Well Site Safety Plan

Tug Hill Operating, LLC

Well Name: Keith Stern N-5HM

Pad Location: Keith Stern Pad

Marshall County, West Virginia

UTM meters , NAD83, Zone 17:

Northing: 4,402,814.66

Easting: 526,371.68

RECEIVED
Office of Oil and Gas

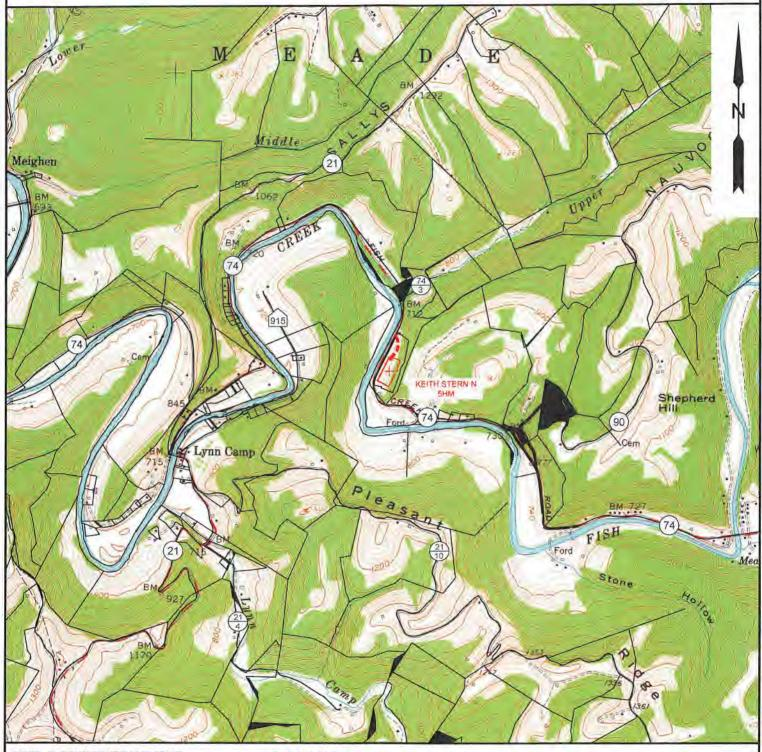
MAR 1 1 2021

WV Department of Environmental Protection September 2020

WW-9

PROPOSED KEITH STERN N - 5HM

SUPPLEMENT PG. 2



NOTE: CLOSEST WATER PURVEYOR GRANDVIEW - DOOLIN PUBLIC SERVICE DISTRICT PROCTOR, WV LAT: 39.7137712 LON: -80.8258327

LOCATED: S 60°11'49" W AT 43,719.31' FROM THE CENTER OF KEITH STERN N WELL PAD LOCATION.



12 Vanhor	Dew PD	Box 150	50m/0	, WV	6.551 3	04,452,56
1412 Kanas	rka Bouleva	ed East I	Charleste	1. WV	255011	104 146 19
254 S	st Beckley E	Sypass B	nchiley. W	VISE	011304	255.5296

TOPO SI	ECTION:	OPERA	ATOR:
GLEN EAS	STON 7.5'	PREPARED FOR	
COUNTY	DISTRICT	380 SOUTHPOI	NTE BLVD
MARSHALL	MEADE	SUITE 200 CANONSBURG	PA 15317
DRAWN BY	JOB NO.	DATE	SCALE
K.G.M.	8811	08/24/2020	1" - 2000'



(S.P.C. NORTH ZONE) (UTM(M) ZONE 17 NORTH) NAD'83 S.P.C.(FT) N. 466,566.14 E. 1,633,462.77 LAT-(N) 39.774860 LONG-(W) 80.692062 NAD'83 GEO.

N. 4,402,814.66 NAD'83 UTM (M) E. 526,371.68 LANDING POINT

NAD'83 S.P.C.(FT) N. 466,378.1 NAD'83 GEO. LAT-(N) 39,774399 NAD'83 UTM (M) N. 4,402,765.2

8,478 B.H.

NAD'83 UTM (M)

-B.H

E. 1,634,995.8 LONG-(W) 80.686599 E. 526,839.7

NAD'83 S.P.C.(FT) N. 471,533.5 NAD'83 GEO.

E. 1,632,186.9 LAT-(N) 39.788449 N. 4,404,321.5

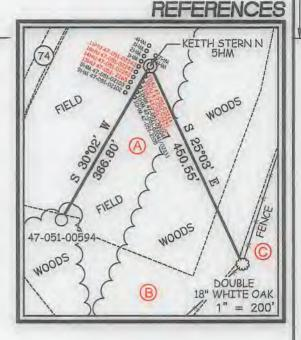
BOTTOM HOLE

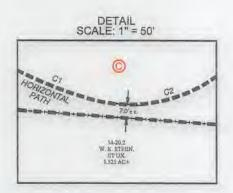
LONG-(W) 80.696836 E. 525,957.7

80°40'00"

LONGITUDE

MAP/PARCEL	ADJOINING SURFACE OWNER LIST	ACRES
9-13-11.1	SAMUEL & HEATHER SUHODOLSKI	0.49
9-13-14	MARGARET K. FOX - LIFE	3.00
9-14-1.1	MICHAEL L. ALVAREZ	1.6
9-14-1.2	KENNETH N. & TERESA A. SMERTNECK	1.02
9-14-2	MICHAEL L. ALVAREZ	0,75
9-14-3	MICHAEL L. ALVAREZ	NORTH P/O 3 PCLS
9-14-4	MICHAEL L. ALVAREZ	3 PCLS & 1/8 AC.
9-14-5	MICHAEL L. ALVAREZ	200 X 60 PCL
9-14-6	MICHAEL L. ALVAREZ	120 X 200 PCL
9-14-7	JOHN T. ERAZMUS, III	0.25
9-14-8	JOHNNY C. HOLCOMB & JOHNNY C. HOLCOMB, IJ	2/5 AC.
9-14-9	JOHN E. DUFFY, ET UX	2/5 AC
9-14-10	ROBERT L DUFFY - LIFE	25/100 AC.
9-14-20.1	WILLIAM K. STERN, ET UX	1,321
9-14-20.2	WILLIAM K. STERN, ET UX	1.525
9-14-20.3	WILLIAM K. STERN, ET UX	0.831
9-14-45	GEORGE R. TAYLOR, ET UX	10.98
0.14.45.1	MADHA IAME EAZZADO	1 512





12 Vannora Drive | P.O. Box 150 | Glanville, WV 26351 | 304.462.5634 1412 Kanawha flouleyard, East | Charleston, WV 25301 | 304,345,3952 254 East Bockley Bypass | Beckley, WV 25801 | 304.253.5298

NOTES ON SURVEY

- NO WATER WELLS WERE FOUND WITHIN 250' OF PROPOSED GAS WELL. NO AGRICULTURAL BUILDINGS OR DWELLINGS ≥ 2500 SQ. FT. WERE FOUND WITHIN 625' OF THE CENTER OF PROPOSED WELL PAD.
 WELL SPOT CIRCLE & TOPO MARK SCALE IS 1"=2000'.
- 1"=2000'. BASED ON WV DOT COUNTY ROUTE 74 IS A 40' STRIP OF LAND ACQUIRED IN NUMEROUS DEEDS.

No. 849
STATE OF

VIRGINAL
SORONAL SORONAL
SORONAL SORONAL (+) DENOTES LOCATION OF WELL ON UNITED I THE UNDERSIGNED, HEREBY CERTIFY THAT THIS PLAT IS CORRECT TO THE BEST OF MY KNOWLEDGE AND BELIEF AND SHOWS ALL STATES TOPOGRAPHIC MAPS. JULY 31 DATE . 20 THE INFORMATION REQUIRED BY LAW AND REVISED_ AUGUST 19 , 20 _ THE REGULATIONS ISSUED AND PRESCRIBED BY THE DIVISION OF ENVIRONMENTAL PROTECTION. OPERATORS WELL NO._ KEITH STERN N-5HM HGA WELL 02376 849 NO. PERMIT STATE COUNTY MINIMUM DEGREE FILE NO. 8811P5HMR.dwg STATE OF WEST VIRGINIA 1 / 2500

TIOTAL OF VERTIONE	CALE	And the second s	OFFICE OF OIL A	1/4	
WELL LIQUID TYPE: OIL GAS X INJECTION	WASTE DISPOSAL	IF "GAS" PRODUCTI	ION X STORAGE	DEEP SHALLOW_X	
LOCATION: GROUND = 745.30' PROPOSED = 744.65'	WATERSHED_	FISH CREEK (HI	UC 10)		
DISTRICT MEADE	COUNTY_	MARSHALL	QUADRANGLE	GLEN EASTON 7.5'	COU
SURFACE OWNER TH EXPLORATION, LLC			ACREAGE	10,05±	E
ROYALTY OWNERISAAC CROW, ET AL - S	SEE WW-6A1		ACREAGE	10.0504/16/202	21
PROPOSED WORK:			LEASE NO	SEE WW-6A1	ME.
DRILL X CONVERT DRILL	DEEPER F	REDRILL	FRACTURE OR STIMULAT	E X PLUG OFF OLD	
FORMATION PERFORATE NEW FORM	ATION PLU	JG AND ABANDON .	CLEAN OUT AND	REPLUGOTHER	- 3
PHYSICAL CHANGE IN WELL (SPECIFY)		т	ARGET FORMATION ESTIMATED DEPTH_TVD:		PERMI

WELL OPERATOR TUG HILL OPERATING, LLC

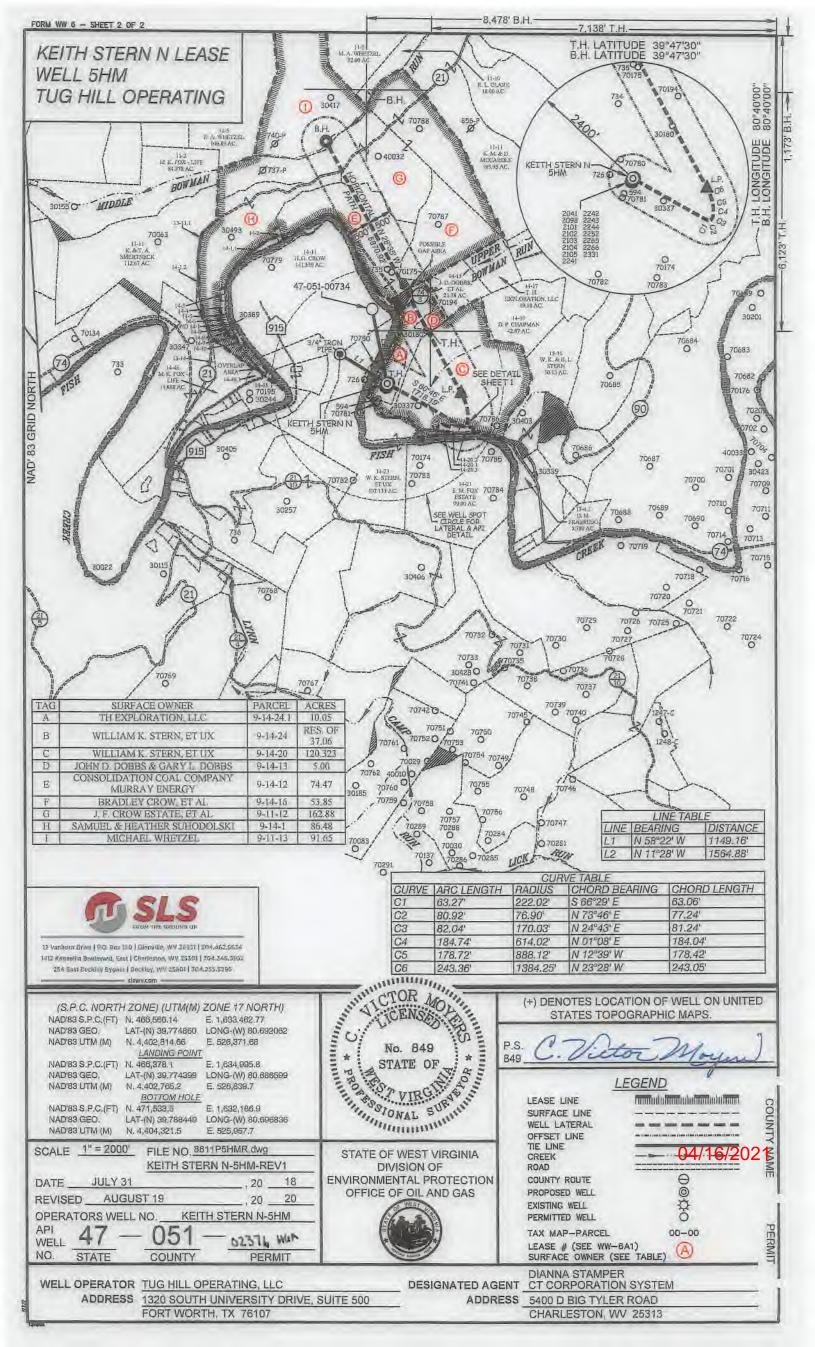
ADDRESS 1320 SOUTH UNIVERSITY DRIVE, SUITE 500

FORT WORTH, TX 76107

DESIGNATED AGENT

DIANNA STAMPER CT CORPORATION SYSTEM

5400 D BIG TYLER ROAD CHARLESTON, WV 25313



WW-6A1 (5/13)

INFORMATION SUPPLIED UNDER WEST VIRGINIA CODE Chapter 22, Article 6A, Section 5(a)(5) IN LIEU OF FILING LEASE(S) AND OTHER CONTINUING CONTRACT(S)

Under the oath required to make the verification on page 1 of this Notice and Application, I depose and say that I am the person who signed the Notice and Application for the Applicant, and that –

- (1) the tract of land is the same tract described in this Application, partly or wholly depicted in the accompanying plat, and described in the Construction and Reclamation Plan;
- (2) the parties and recordation data (if recorded) for lease(s) or other continuing contract(s) by which the Applicant claims the right to extract, produce or market the oil or gas are as follows:

Lease Name or				
Number	Grantor, Lessor, etc.	Grantee, Lessee, etc.	Royalty	Book/Page

*See attached pages

Acknowledgement of Possible Permitting/Approval In Addition to the Office of Oil and Gas

The permit applicant for the proposed well work addressed in this application hereby acknowledges the possibility of the need for permits and/or approvals from local, state, or federal entities in addition to the DEP, Office of Oil and Gas, including but not limited to the following:

- WV Division of Water and Waste Management
- WV Division of Natural Resources WV Division of Highways
- U.S. Army Corps of Engineers
- U.S. Fish and Wildlife Service
- County Floodplain Coordinator

The applicant further acknowledges that any Office of Oil and Gas permit in no way overrides, replaces, or nullifies the need for other permits/approvals that may be necessary and further affirms that all needed permits/approvals should be acquired from the appropriate authority before the affected activity is initiated.

Well Operator: Tug Hill Operating, LLC

By: Amy L. Morris Wy Word

Its: Permitting Specialist - Appalachia Region

Page 1 of

			\$ \.																
Lease ID	Parcel	Tag	Grantor, Lessor, Etc.	Grantee, Lessey, El	Royalty	Deed Bo	ok/Page	Assignment	Assignment	Assignment	Assignment	Assignment	Assignment	Assignment	Assignment	Assignment	Assignment	Assignment	Assignment
10*15605	9-14-24.1		Grantor, Lassor, Etc.	Grandee, Lessey House Company of the	1/8+	74	394	Wheeling Natural Gas Company to The Manufacturers Light & Heat Company: 148/389	Manufacturers to Union Gasoline & Oil Corp: 197/120	Union to The Preston Oil Company: 2/136	Preston to Manufacturers Light & Heat Company: 2/225	Cert. of Merger of Manufactureres Light & Heat Company into Columbia Gas Transmission Corp: 422/204	Columbia Gas Trans. Corp. To Columbia Natural Resources, Inc: 537/518	Columbia Natural Resource inc. to Nicole Gas Production, LTD: 13/623	Nicole Gas Production, LTD to William F. Dobbs, Trustee of Pennsylvania Land Holdings Corp: 619/499	Pennsylvania Land Holdings Corp. appoints Dennis N. Broglio as Successor Trustee: 624/654	Dennis N. Broglio, Successor Trustee to Tri- County Oil & Gas, Inc; 14/471	Tri-County Oil & Gas Inc. merged Into Leatherwood, Inc. on Oct. 24, 2007	CNX Gas Company LLC to TH Exploration, LLC: 42/140
10*15605	9-14-24	В	ISAAC CROW ET UX	JOHN G CRAWFORD	1/8+	74	394	Wheeling Natural Gas Company to The Manufacturers Light & Heat Company: 148/389	Manufacturers to Union Gasoline & Oil Corp: 197/120	Union to The Preston Oil Company: 2/136	Preston to Manufacturers Light & Heat Company: 2/225	Cert. of Merger of Manufactureres Light & Heat Company into Columbia Gas Transmission Corp: 422/204	Columbia Gas Trans. Corp. To Columbia Natural Resources, Inc: 537/518	Columbia Natural Resource Inc. to Nicole Gas Production, LTD: 13/623	Nicole Gas Production, LTD to William F. Dobbs, Trustee of Pennsylvania Land Holdings Corp: 619/499	Pennsylvania Land Holdings Corp. appoints Dennis N. Brogilo as Successor Trustee: 524/654	Dennis N. Broglio, Successor Trustee to Tri- County Oil & Gas, Inc; 14/471		CNX Gas Company LLC to TH Exploration, LLC: 42/140
10*28223	9-14-24	В	WEST VIRGINIA DEPARTMENT OF TRANSPORTATION DIVISION OF HIGHWAYS	TH EXPLORATION LLC	1/8+	1068	313	N/A	N/A	N/A	N/A	N/A	N/A	N/A	N/A	N/A	N/A	N/A	N/A
10*15509	9-14-20	сс	WILLIAM K STERN AND BETTY L STERN	NPAR LLC	1/8+	718	320	N/A	N/A	N/A	N/A	N/A	N/A	N/A	N/A	AB Resources LLC & NPAR LLC to Chief Expl. & Devel. LLC and Radler 2000 Ltd Prtshp: 24/466	Chief, Radier & Enerplus Resources Corp. to Chevron USA Inc: 26/13C	NPAR LLC to Chevron) USA Inc: 756/332	Chevron USA Inc to TH Exploration LLC: AB 36/148
10*28223	9-14-20	с	WEST VIRGINIA DEPARTMENT OF TRANSPORTATION DIVISION OF HIGHWAYS	TH EXPLORATION LLC	1/8+	1068	313	N/A	N/A	N/A	N/A	N/A Cert. of Merger of Manufactureres Light &	N/A	N/A	N/A Nicole Gas Production,	N/A Pennsylvania Land	N/A	N/A	N/A
10*15605	9-14-13	D	ISAAC CROW ET UX	JOHN G CRAWFORD	1/8+	74	394	Wheeling Natural Gas Company to The Manufacturers Light & Heat Company: 148/389		Union to The Preston Oil Company: 2/136	Preston to Manufacturers Light & Heat Company: 2/225	Heat Company into Columbia Gas Transmission Corp: 422/204	Columbia Gas Trans. Corp. To Columbia	Columbia Natural Resource inc. to Nicole Gas Production, LTD: 13/623	LTD to William F. Dobbs, Trustee of Pennsylvania Land Holdings Corp:	Holdings Corp. appoints	Dennis N. Broglio, Successor Trustee to Tri- County Oil & Gas, Inc; 14/471	Tri-County Oil & Gas Inc. merged into Leatherwood, Inc. on Oct. 24, 2007	CNX Gas Company LLC to TH Exploration, LLC: 42/140
10*23087	9-14-12		REASON YOUNG AND CATHERINE V YOUNG	TG STILES	1/8+	68	69	N/A	N/A	N/A	N/A	TG Stiles to South Penn Oil Company: DB 60/367	Hope Natural Gas Company to AM Snider 8 Duane M Snider dba Hundred Gas Company: 7 DB 446/186	AM Snider, Duane M Snider & Kathleen Rinehart dba Hundred Gas Company to Hundred Gas Company: DB 620/630		Carl D Perkins to Perkins Oil & Gas Inc: DB 583/72	Perkins Oil & Gas Inc to Stone Energy Corporation: AB 26/322	Production Company: AB	EQT Production Company to TH Exploration LLC: AB 48/21
10*15469	9-14-16	F	MARRIET J ANDERSON	TH EXPLORATION LLC	1/8+	920	11	N/A	N/A	N/A	N/A	N/A	N/A	N/A	N/A	N/A	N/A	N/A	N/A
10*15470	9-14-16	F	BETTY L LOGES	TH EXPLORATION LLC	1/8+	921	286	N/A	N/A	N/A	N/A	N/A	N/A	N/A	N/A	N/A	N/A	N/A	N/A
10*15473	9-14-16	F	WILLIAM F MCDONALD AND SHIRLEY MCDONALD	TH EXPLORATION LLC	1/8+	921	198	N/A	N/A	N/A	N/A	N/A	N/A	N/A	N/A	N/A	N/A	N/A	N/A
10*15476	9-14-16	, F	CURITS W WEST IR AND DIANE WEST	TH EXPLORATION LLC	1/8+	921	263	N/A	N/A	N/A	N/A	N/A	N/A	N/A	N/A	N/A	N/A	N/A	N/A

Lease ID	Parcel	Tag	Grantor, Lessor, Etc.	Grantee, Lessee, Etc.	Royalty	Deed Bo	ok/Page	Assignment	Assignment	Assignment	Assignment	Assignment	Assignment						
10*15488	9-14-16	F	NANCY F FYE & STEPHEN M FYE	TH EXPLORATION LLC	1/8+	921	226	N/A	N/A	N/A	N/A	N/A	N/A						
Ì		}																	
10*15495	9-14-16	F	BARBARA L AND WALTER L BARNHART	TH EXPLORATION LLC	1/8+	921	222	N/A	N/A	N/A	N/A	N/A	N/A						
10*15694	9-14-16	F	DEBORAH L MERCER	TH EXPLORATION LLC	1/8+	921	271	N/A	N/A	N/A	N/A	N/A	N/A						
10*15695	9-14-16	F	JOHN R AND LOIS L GORBY	TH EXPLORATION LLC	1/8+	929	259	N/A	N/A	N/A	N/A	N/A	N/A						
10*15696	9-14-16	F	JOSEPH JEREMY PALMER	TH EXPLORATION LLC	1/8+	921	275	N/A	N/A	N/A	N/A	N/A	N/A						
							1 1												
								N/A	N/A	N/A	N/A	N/A							
10*15741	9-14-16	F	LOHRN S GORBY	TH EXPLORATION LLC	1/8+	929	641	N/A	N/A	N/A	N/A	N/A	N/A						
															ł				
				THE EVEN OR AT TON HE	1/8+	920	29	N/A	N/A	N/A	N/A	N/A	N/A						
10*16152	9-14-16	F	CONNIE HECKLE	TH EXPLORATION LLC	1/0+	920	29	IVA	19/6			17/2	11/2	19/2	172	N/A	N/A	N/A	N/A
							1												
															l		ĺ		
	0.14.55	F	LARRY JACK EMERY	TH EXPLORATION LLC	1/8+	920	13	N/A	N/A	N/A	N/A	N/A	N/A						
10*16153	9-14-16	† <u>-</u> -	DARNI MCA EMERI	THE ENDORSE LEG	75.				1701					.,,,,,,,,,,,,,,,,,,,,,,,,,,,,,,,,,,,,,,	.,,,,,,,,,,,,,,,,,,,,,,,,,,,,,,,,,,,,,,		.,,,,		,
1																			
10*16186	9-14-16	_	DEBORAH KAY BECK AND ROBERT T BECK	TH EXPLORATION LLC	1/8+	920	65	N/A	N/A	N/A	N/A	N/A	N/A						
10 10100	214-10	†	1111 1111 1111 1111 1111 1111 1111 1111																
	-																		
10*16187	9.14.15	F	PATRICIA D BABL AND JOHN J BABL	TH EXPLORATION LLC	1/8+	920	31	N/A	N/A	N/A	N/A	N/A	N/A						
10 1010/	1 24-10	Ė																	
						}													5
10*16191	9-14-16	F	MADELYN E MOSSOR DO NOT USE	TH EXPLORATION LLC	1/8+	920	76	N/A	N/A	N/A	N/A	N/A	N/A						
-0 10171	, AT-10																		

Lease ID	Parcel	Tag	Grantor, Lessor, Etc.	Grantee, Lessee, Etc.	Royalty	Deed Boo	ck/Page	Assignment											
10*16403	9-14-16	_	WILLIAM C EDGAR AND CHRISTY E EDGAR	TH EXPLORATION LLC	1/8+	920	61	N/A											
10*16403	9-14-16		WILLIAM CEDGAR AND CHRISTY E EDGAR	THE CONTROL CO	2,0			.,,						.,,			.,,		
10*16404	9-14-16	F	KATHRYN M WHIPKEY	TH EXPLORATION LLC	1/8+	921	194	N/A											
10*16406	9-14-16	F	ARELENA B HORNER AND QUAY ALLEN HORNER	TH EXPLORATION LLC	1/8+	925	190	N/A											
10*16407	9-14-16	F	JANICE F BROOKOVER	TH EXPLORATION LLC	1/8+	920	74	N/A											
10*16408	9-14-16	F	KATHLEEN I FRANCIS	TH EXPLORATION LLC	1/8+	921	196	N/A											
10*16409	9-14-16	F	JEANETTE M HEATH	TH EXPLORATION LLC	1/8+	920	72	N/A											
																			. 1
10*16425	9-14-16	F	WILLIAM A MASON JR AND ROBIN MASON	TH EXPLORATION LLC	1/8+	920	25	N/A											
ļ!			BRUCE LYNN JOHNSON AND KIMBERLY A JOHNSON	TH EXPLORATION LLC	1/8+	920	50	N/A											
10*16428	9-14-16		BRUCE LTNN JOHNSON AND KIMBERLT A JOHNSON	TH EXPLORATION CCC	2/5-	320	30			.,,,,		.,,,,	.,,	.,,	.,,,,		177		
10*16438	9-14-16	F	ALICE MARLENE PERSINGER	TH EXPLORATION LLC	1/8+	921	236	N/A											
10*16468	9-14-16	F	LARRY W JOHNSON	TH EXPLORATION LLC	1/8+	920	57	N/A											
10*16469	9-14-16	F	JAMES EARL AND MARGARET L SIBURT	TH EXPLORATION LLC	1/8+	921	245	N/A											

Lease ID	Parcel	Tag	Grantor, Lessor, Etc.	Grantee, Lessee, Etc.	Royalty	Deed Bo	ok/Page	Assignment											
10*16470	9-14-16	F	CAROLYN SUE FRANKLIN AND RAYMOND EUGENE FRANKLIN	TH EXPLORATION LLC	1/8+	921	219	N/A											
10*16472	9-14-16	F	JUDY DELORIS SIBURT	TH EXPLORATION LLC	1/8+	929	643	N/A											
10816472	01415		LINDA ELAINE AND RICHARD LEROY LITTELL	TH EXPLORATION LLC	1/8+	929	256	N/A											
10*16473	9-14-16		EINDA ELAINE AND RICHARD EEROT ETTELL	THE CONTROL CO	7														
10*16474	9-14-16	_	BARBARA KAY SIBURT	TH EXPLORATION LLC	1/8+	921	266	N/A	, N/A	N/A									
10*16474	9-14-16		BARBARA KAT SIBURT	THE ESTATION CEC	-7/5			.,,,,,			,								
	0.445	F	MARY LOUISE GORBY	TH EXPLORATION LLC	1/8+	921	234	N/A											
10*16475	9-14-16	-	MARY LOUISE GORBY	TH EXPLORATION LLC	2/8+	721	1 257	19/6	N/A			.,,,,		.,,			.,,	1971	,
10*16476	9-14-16	F	ROGER ALLAN AND CYNTHIA L JOHNSON	TH EXPLORATION LLC	1/8+	921	257	N/A											
									.va	2/4	n/a								
10*16477	9-14-16	F	BRENDA K YOHO	TH EXPLORATION LLC	1/8+	921	228	N/A											
	9-14-16	F	CHARLES LEROY LEACH AND MARTHA G LEACH	TH EXPLORATION LLC	1/8+	920	19	N/A											
10*16550	9-14-16	 	CHARLES LEROY LEACH AND MARTINA O LEACH	THE CONTROL LEG															
				THE FUND OF A TICKNING	1/0.	m1	360	N/A											
10*16551	9-14-16	F	JACK L CROW JR AND VIRGINIA L CROW	TH EXPLORATION LLC	1/8+	921	260	N/A	IN/A										
10*16867	9-14-16	F	APRIL M WEED	TH EXPLORATION LLC	1/8+	921	279	N/A											
20 20007	24-23																		
10*16883	9-14-16	F	VICKIE LYNN PAPE AND JOHN EDWARD PAPE	TH EXPLORATION LLC	1/8+	921	248	N/A											

Lease ID	Parcel	Tag	Grantor, Lessor, Etc.	Grantee, Lessee, Etc.	Royalty	Deed Bo	ok/Page	Assignment											
10*16884	9-14-16	F_	DELORES A BOWERS & LEONARD B BOWERS	TH EXPLORATION LLC	1/8+	921	281	N/A											
		_		TH EXPLORATION LLC	1/8+	024	277	N/A											
10*16916	9-14-16		ROGER LEE WEST	TH EXPLORATION LLC	1/8+	541	2//	1976		1/8	N/A		N/A	17/5	19/0		17/6	. IVA	N/A
10*16971	9-14-16		LEONA M SIBURT	TH EXPLORATION LLC	1/8+	921	238	N/A											
10 109/1	31410		ECONA III SISSIII		1										,		•		
10*16972	0.14.16	_	SCOTT BRADLEY GRIMM & SHERRY ANN GRIMM	TH EXPLORATION LLC	1/8+	921	242	N/A											
10-16972	9-14-16		SCOTT BRADET GRITAIN & STERRY PART SHIPTIN	THE EDITION EEC	1,5					121								76.	
10*16973	9.14.16	_	NANCY C KESSELRING & CARL E KESSELRING	TH EXPLORATION LLC	1/8+	920	22	N/A											
10-16973	5-14-10		MANCE C RESIDENTIAL OF CASE OF RESIDENTIAL	THE ESTATION OF THE STATE OF TH					.42.								.,,		
10*17358	9-14-16	 	KAREN LOUISE AND ROGER L DUNHAM	TH EXPLORATION LLC	1/8+	921	254	N/A											
10*17359	9-14-16	F	JULIA ALLISON CROW	TH EXPLORATION LLC	1/8+	921	224	N/A											
												į							
10*17361	9-14-16	F	SHEILA RAMONA CROW	TH EXPLORATION LLC	1/8+	920	78	N/A											
										:									
10*17362	9-14-16	F	NILA VIRGINIA AND FREDERICK EUGENE STREIGHT	TH EXPLORATION LLC	1/8+	921	251	N/A											
10*17366	9-14-16	F	SYLVIA DEE WOOD	TH EXPLORATION LLC	1/8+	921	230	N/A											
10*17367	9-14-16	F	JERRY HOWELL	TH EXPLORATION LLC	1/8+	920	37	N/A											

17 19 19 19 19 19 19 19 19 19 19 19 19 19	Lease ID	Parcei	Tag	Grantor, Lessor, Etc.	Grantee, Lessee, Etc.	Royalty	Deed Bo	ok/Page	Assignment											
27-28																				
27-28																				
20177 1-24 1 0001-000-0001-0001 1000-0001-0001	10*17368	9-14-16	F	DONALD PAUL CROW AND CRYSTAL LYNN CROW	TH EXPLORATION LLC	1/8+	921	201	N/A											
20177 1-24 1 0001-000-0001-0001 1000-0001-0001															i					
20177 1-24 1 0001-000-0001-0001 1000-0001-0001																				
	10*17369	9-14-16	F	DELORES A WALLACE	TH EXPLORATION LLC	1/8+	920	63	N/A											
10-7777 5-1-15 F SULF RECEDENCE TO THE PROPERTY OF THE PROPERT	10*17371	9-14-16	F	MACK A AND CAROL A CROW	TH EXPLORATION LLC	1/8+	921	204	N/A											
10-7777 5-1-15 F SULF RECEDENCE TO THE PROPERTY OF THE PROPERT																				
10-7777 5-1-15 F SULF RECEDENCE TO THE PROPERTY OF THE PROPERT																				
2017720	10*17372	9-14-16	F	DONNIE JASON HEDGEPETH AND KAREN L HEDGEPETH	TH EXPLORATION LLC	1/8+	920	42	N/A											
2017720																				
2017720			1																	
10°17380 8-14-15 F DEPLOMENTIAL PRINCE THE PRINCE THE EPRICE THE EPRICATION LLC 1/8 500 34 N/A	10*17373	9-14-16	F	NILA F HEDGEPETH	TH EXPLORATION LLC	1/8+	920	45	N/A											
10°17380 8-14-15 F DEPLOMENTIAL PRINCE THE PRINCE THE EPRICE THE EPRICATION LLC 1/8 500 34 N/A																				
10°17380 8-14-15 F DEPLOMENTIAL PRINCE THE PRINCE THE EPRICE THE EPRICATION LLC 1/8 500 34 N/A																				
10*17281 9-14-16 F CHOY I AND GARRELLE PLANS THE EPHORATION LLC 1/8+ 921 268 N/A	10*17374	9-14-16	F	EZRA HOWARD COCHRAN	TH EXPLORATION LLC	1/8+	920	27	N/A											
10*17281 9-14-16 F CHOY I AND GARRELLE PLANS THE EPHORATION LLC 1/8+ 921 268 N/A																				
10*17281 9-14-16 F CHOY I AND GARRELLE PLANS THE EPHORATION LLC 1/8+ 921 268 N/A													i							
10*17382 9-14-15 F HELEN MARIE AND DAVID E MCCRAY TH EXPLORATION LLC 1/8+ 920 47 N/A	10*17380	9-14-16	F	DEBORAH IRENE PIERCE AND BARRETT LEE PIERCE	TH EXPLORATION LLC	1/8+	920	34	N/A											
10*17382 9-14-15 F HELEN MARIE AND DAVID E MCCRAY TH EXPLORATION LLC 1/8+ 920 47 N/A																				
10*17382 9-14-15 F HELEN MARIE AND DAVID E MCCRAY TH EXPLORATION LLC 1/8+ 920 47 N/A																				
10°17389 9-14-16 F MELBA EILEEN HUDDLESTUN TH EXPLORATION LLC 1/8+ 920 53 N/A	10*17381	9-14-16	F	CINDY J AND DARNELL L FULKS	TH EXPLORATION LLC	1/8+	921	268	N/A											
10°17389 9-14-16 F MELBA EILEEN HUDDLESTUN TH EXPLORATION LLC 1/8+ 920 53 N/A																				
10°17389 9-14-16 F MELBA EILEEN HUDDLESTUN TH EXPLORATION LLC 1/8+ 920 53 N/A		}																		
	10*17382	9-14-16	F	HELEN MARIE AND DAVID E MCCRAY	TH EXPLORATION LLC	1/8+	920	47	N/A											
10*17390 9-14-16 F HAROLD B CROW AND CONNIE SUE CROW TH EXPLORATION LLC 1/8+ 921 207 N/A	10*17389	9-14-16	F	MELBA EILEEN HUDDLESTUN	TH EXPLORATION LLC	1/8+	920	53	N/A											
10*17390 9-14-16 F HAROLD 8 CROW AND CONNIE SUE CROW TH EXPLORATION LLC 1/8+ 921 207 N/A	}																			
10*17390 9-14-16 F HAROLD B CROW AND CONNIE SUE CROW TH EXPLORATION LLC 1/8+ 921 207 N/A																				
	10*17390	9-14-16	F	HAROLD B CROW AND CONNIE SUE CROW	TH EXPLORATION LLC	1/8+	921	207	N/A											

Lease ID	Parcel	Tag	Grantor, Lessor, Etc.	Grantee, Lessee, Etc.	Royalty	Deed Bo	ok/Page	Assignment											
10*17391	9-14-16		BETTY LOU HUGGINS	TH EXPLORATION LLC	1/8+	921	210	N/A											
10-17391	9-14-16		BETT LOU NUGURA	THE COUNTY CO	2,0:					·			·						
10*17392	9-14-16	F	BEVERLY KATHRYN GODDARD	TH EXPLORATION LLC	1/8+	920	55	N/A											
														31/4					
10*17393	9-14-16	F	CHARLIE M TURNER AND BESSIE M TURNER	TH EXPLORATION LLC	1/8+	920	39	N/A											
									N/A	21/2	N/A								
10*17394	9-14-16	F	JUDY LOUISE GLOVER	TH EXPLORATION LLC	1/8+	921	232	N/A											
		_	TINIFO AND THE OFFICE TIMES	TH EXPLORATION LLC	1/8+	925	117	N/A											
10*17397	9-14-16	 f	PAT DARRELL TURNER AND TINA DENISE TURNER	TH EXPLORATION LLC	1/8+	923		N/A	NyA	17/2			11/0	IVA	17/2			11/2	
10*17399	9-14-16	F	RONALD EDWARD WATSON AND DIANA L WATSON	TH EXPLORATION LLC	1/8+	925	120	N/A											
10 27032																			
10*17401	9-14-16	F	JOHN M HAUGHT JR AND CHERYL A HAUGHT	TH EXPLORATION LLC	1/8+	925	182	N/A											
10*17402	9-14-16	F	DIANA LYNN BUMGARDNER	TH EXPLORATION LLC	1/8+	920	68	N/A											
							457	W/a		N/A	N/0	N/A	N/A						
10*17403	9-14-16	F	JAMES B CROW AND PENNY G CROW	TH EXPLORATION LLC	1/8+	925	187	N/A											
					1/8+		185	N/A											
10*17404	9-14-16	F	BRIAN K CROW	TH EXPLORATION LLC	1/8+	925	183	N/A	N/A	N/A	IN/A	170	170		17/2	N/A	17/5	19/6	19/4
10*17408	9.14.15		WILLIAM JAMES HEDGEPETH AND ERIN ELIZABETH HEDGEPETH	TH EXPLORATION LLC	1/8+	924	572	N/A											
TA 11-100	1 2 1 - 10																		

Lease ID	Parcel	Tag	Grantor, Lessor, Etc.	Grantee, Lessee, Etc.	Royalty	Deed Bo	ok/Page	Assignment											
				1															
40447400	01415		JUDY A AND CLYDE E ELLZEY	TH EXPLORATION LLC	1/8+	924	569	N/A											
10*17409	9-14-16	<u> </u>	JODY A AND CLYDE E ELLZEY	THE EXPLORATION ELEC	1,0			.,,						•					
													:						
											11/4	N/A							
10*17410	9-14-16	F	LILLIE L GAREY	TH EXPLORATION LLC	1/8+	924	567	N/A											
							i												
		l		1															
10*17420	9-14-16	F	DAVID LEE AND ANN F BAKER	TH EXPLORATION LLC	1/8+	924	564	N/A											
ļ										İ									
10*17490	9-14-16	F	CONNIE SUE DOUGLAS AND RONNIE J DOUGLAS	TH EXPLORATION LLC	1/8+	924	578	N/A											
		Ì					l i												
	i																		
		1																	
10*17491	9-14-16	F	THOMAS LEE AND CLARA J HAUGHT	TH EXPLORATION LLC	1/8+	924	575	N/A											
	l																		
																	ĺ		
10*17598	9-14-16	_	TERRY LEE PETTIT AND STEPHANIE LYNN PETIT	TH EXPLORATION LLC	1/8+	921	288	N/A											
10.17596	5-14-10		TERRI CEL PETTY AND STELLIANCE ETTY ETT																
						İ													
				TH EXPLORATION LLC	1/8+	929	634	N/A											
10*17710	9-14-16	F	DEBRA JEAN LANCASTER AND DARRELL R LANCASTER	TH EXPLORATION LLC	1/0+	929	054		172	N/A	195		.,,,	147	_14.0				
		1																	
													ļ]
		1									11/4	N/A		N/A	N/A	N/A	N/A		
10*17811	9-14-16	F	PANSY M ASTON AND ELMER L ASTON	TH EXPLORATION LLC	1/8+	921	216	N/A											
10*17821	9-14-16	F	GREGORY S CROW	TH EXPLORATION LLC	1/8+	929	639	N/A											
10*17902	9-14-16	F	SUSAN LYNN SEDGMER	TH EXPLORATION LLC	1/8+	920	59	N/A											
						1													
							[[
																			1
10*17904	9-14-16	F	RICKY LEE AND TAMMY J WATSON	TH EXPLORATION LLC	1/8+	921	213	N/A											
10 1,504	, , , , , , 10																		 -

Lease ID	Parcel	Tag	Grantor, Lessor, Etc.	Grantee, Lessee, Etc.	Royalty	Deed Bo	ok/Page	Assignment	Assignment	Assignment	Assignment	Assignment	Assignment	Assignment	Assignment	Assignment	Assignment	Assignment	Assignment
10*17958	9-14-16	F	SANDRA KAY RICHMOND	TH EXPLORATION LLC	1/8+	929	632	N/A											
10*18250	9-14-16	F	BRENDA KAY COFFIELD AND WILLIAM E COFFIELD	TH EXPLORATION LLC	1/8+	928	546	N/A											
					1/8+		F-7F	N/A											
10*18251	9-14-16	F	BARBARA JEAN TOMASZCZYK AND LAWRENCE M TOMASZCZYK	TH EXPLORATION LLC	1/8+	928	575	N/A											
10110352	9-14-16	_	SHARON L AND DONALD N KAISER	TH EXPLORATION LLC	1/8+	928	572	N/A											
10*18252	3-14-10	-	PRINCIPLE COMPANY IN INCIDENT		1			747					.,,	.,,	.,,	","		170	''''
10*18253	9-14-16	F	JOAN M SCHRANTZ	TH EXPLORATION LLC	1/8+	928	569	N/A											
10*18285	9-14-16	F	KATHERINE LYNN SMITH	TH EXPLORATION LLC	1/8+	929	637	N/A											
40440707	0.14.15		WILLIAM E MOORE AND CYNTHIA M MOORE	TH EXPLORATION LLC	1/8+	944	438	N/A											
10*18303																			
10*18304	9-14-16	F	EVA L FAWCETT	TH EXPLORATION LLC	1/8+	929	321	N/A											
10*18305	9-14-16	F	MARY L WOLFKILL AND HARRY H WOLFKILL	TH EXPLORATION LLC	1/8+	929	324	N/A											
10-10303	3-14-10	┌ └	INOUT E TO SE OFF OUR HOURT IT TO SEE	The sound of the s	1 7,57						,				1975		17/0		- N/A
10*18306	9-14-16	F	MILAN B MARINCOV AND ELIZABETH E MARINCOV	TH EXPLORATION LLC	1/8+	929	327	N/A											
10*18307	9-14-16	F	DEBORAH S KACKLEY AND ROBERT A KACKLEY	TH EXPLORATION LLC	1/8+	929	330	N/A											

Lease ID	Parcel	Tag	Grantor, Lessor, Etc.	Grantee, Lessee, Etc.	Royalty	Deed Bo	ok/Page	Assignment	Assignment	Assignment	Assignment	Assignment	Assignment	Assignment	Assignment	Assignment	Assignment	Assignment	Assignment
					:														
10*18308	9-14-16	F	LINDA A DAVIS AND JAMES M DAVIS	TH EXPLORATION LLC	1/8+	929	333	N/A											
				TH EXPLORATION LLC	1/8+	929	225	N/A											
10*18309	9-14-16	F	LARRY W HOBOKEN AND KATHRYN J HOBOKEN	TH EXPLORATION LLC	1/8+	929	336	N/A	N/A	N/A	N/A	1978	N/A						
			AND THE RESERVE OF THE PERSON	TH EXPLORATION LLC	1/8+	945	478	N/A											
10*18310	9-14-16	F	VIRGINIA A PASQUALUCCI	TH EXPLORATION LLC	1/0+	943	4/8	N/A		N/A	17/2	N/A							
10*18311	9-14-16	F	JOYCE D JONES	TH EXPLORATION LLC	1/8+	929	339	N/A											
					46			n/a	2/4	N/A	N/A	N/A	N/A	21/2		N/a			
10*18347	9-14-16	F	ELMA LOU LADNER	TH EXPLORATION LLC	1/8+	931	397	N/A											
10*18348	9-14-16	F	FORREST N SIBURT AND ARLENE G SIBURT	TH EXPLORATION LLC	1/8+	931	362	N/A											
				THE CONTROLLE	1/8+	931	365	N/A											
10*18349	9-14-16		DAWN C GOSKY AND GLENN P GOSKY	TH EXPLORATION LLC															
10*18400	9-14-16	F	CHERYL ANN VYHNAL AND FRANK T VYHNAL	TH EXPLORATION LLC	1/8+	932	609	N/A											
					460		177	N/A	N/A	N/A	N/A	N/A	N/A	N/O	N/a	N/4			
10*18457	9-14-16	 F	SHEILA M KRULL AND JAMES W KRULL	TH EXPLORATION LLC	1/8+	933	177	N/A											
10*18459	9-14-16	F	SANDRA K NELSON AND RICKEY A NELSON	TH EXPLORATION LLC	1/8+	933	174	N/A											
10 10439	2-14-10	1	7,176,000																77.1
10*18460	9-14-16	i F	ROBERT W CERMAK AND PATRICIA LYNNE CERMAK	TH EXPLORATION LLC	1/8+	933	171	N/A											

Lease ID	Parcel	Tag	Grantor, Lessor, Etc.	Grantee, Lessee, Etc.	Royalty	Deed Boo	ok/Page	Assignment	Assignment	Assignment	Assignment	Assignment	Assignment	Assignment	Assignment	Assignment	Assignment	Assignment	Assignment
	İ				- 1	ŀ													
1																			
	1	_		TH EXPLORATION LLC	1/8+	933	168	N/A											
10*18461	9-14-16	F	STEVEN E RUNION AND JAN M RUNION	TH EXPLORATION ECC	1/84	933				170	.1970			1971			17/6	17/2	
	1			1	İ														
	1																		
1																	1		
10*18462	9-14-16	F	NANCY L PAULETTE AND JOSEPH L PAULETTE	TH EXPLORATION LLC	1/8+	933	165	N/A											
		Į.											1						
		1							ļ										
		F	MILANA L REDLINGER AND ROBERT W REDLINGER	TH EXPLORATION LLC	1/8+	933	162	N/A											
10*18463	9-14-16	+	MILANA E REDLINGER AND ROBERT W REDLINGER	TH EXPLONATION CEC	2/9!					.,,					.,,				
	1	1																	
	1																		
10*18464	9-14-16	F	ROBERTA J EDDY AND RONALD D EDDY	TH EXPLORATION LLC	1/8+	933	159	N/A											
	1																		
-						l													
10*18465	0.14.16	ء ا	GAYLE C HATHAWAY	TH EXPLORATION LLC	1/8+	933	156	N/A											
10-18465	9-14-16	-	GAILE CHAINAWAI																
	1																		
l																			
10*18466	9-14-16	F F	REBECCA M PENNINGTON	TH EXPLORATION LLC	1/8+	933	154	N/A											
	i	1																	
							l												
10*18467	9-14-16	, F	SAMANTHA L BOYLES	TH EXPLORATION LLC	1/8+	933	145	N/A											
10 10-107	1																		
		1															1		
1	1																		
		1																	
10*18468	9-14-16	5 F_	PATTY J LICITIS AND GEORGE LICITIS	TH EXPLORATION LLC	1/8+	933	142	N/A	N/A	N/A	N/A_	N/A							
İ																			
											l								
10*18523	9-14-16	5 F	KENT R HARRIS	TH EXPLORATION LLC	1/8+	933	600	N/A											
											l								
											l								
	1						!					N/4	N/-	A1.4-		***			1
10*18525	9-14-16	6 F	WAYNE M CERMAK	TH EXPLORATION LLC	1/8+	933	594	N/A											
		1																	
			1																1
10*18574	9-14-10	6 F	DAE MARIE WARDEN	TH EXPLORATION LLC	1/8+	935	24	N/A											
						-													

Lease ID	Parcel	Tag	Grantor, Lessor, Etc.	Grantee, Lessee, Etc.	Royalty	Deed Boo	k/Page	Assignment	Assignment	Assignment	Assignment	Assignment	Assignment	Assignment	Assignment	Assignment	Assignment	Assignment	Assignment
10*18575	9-14-16	F	DEAN P PENNINGTON	TH EXPLORATION LLC	1/8+	935	14	N/A	· N/A	N/A	N/A	N/A	N/A						
10*18576	9-14-16	F	SCOTT D VANNEWHOUSE	TH EXPLORATION LLC	1/8+	935	12	N/A											
10*18577	9-14-16	F	KELLY ANN DENOON	TH EXPLORATION LLC	1/8+	935	10	N/A											
					4.5	ONE		N/A											
10*18578	9-14-16	₩ F	KIMBERLY ELLEN DENOON	TH EXPLORATION LLC	1/8+	935	*	N/A											
			Access Column Criscoli In	TH EXPLORATION LLC	1/8+	935	6	N/A											
10*18579	9-14-16	F_	ROGER EDWARD DENOON JR	TH EXPLORATION LLC	1/8+	935	-	N/A											
10*18580	9-14-16	F_	BRADLEY R CROW	TH EXPLORATION LLC	1/8+	935	4	N/A											
10*18611	9-14-16	F_	DARYL MCGUFFIN AND NALENA H MCGUFFIN	TH EXPLORATION LLC	1/8+	934	598	N/A	N/A	N/A	N/A	N/A	N/A	N/A	N/A	N/A	N/A	N/A	N/A
10*18627	9-14-16	F.	GERALDINE MAY SPONAUGLE AND JUNIOR RICHARD SPONAUGLE	TH EXPLORATION LLC	1/8+	936	234	N/A	N/A	N/A	N/A	N/A	N/A	N/A	N/A	N/A	N/A	N/A	N/A
			THO MAD DIVIDED AND CATHERINE A HILLIAM	TH EXPLORATION LLC	1/8+	936	230	N/A	N/A	N/A	N/A	N/A	N/A	N/A	N/A	n/a	N/A	N/A	N/A
10*18629	9-14-16		THOMAS D ULLOM AND CATHERINE A ULLOM																. IVA
10*18630	9-14-16	F	TIMOTHY D ULLOM AND NANCY M ULLOM	TH EXPLORATION LLC	1/8+	936	232	N/A	N/A	N/A	N/A	N/A	N/A	N/A	N/A	N/A	N/A	N/A	N/A
				TH EXPLORATION LLC	1/8+	936	236	N/A	N/A	N/A	N/A	N/A	N/A	N/A	N/A	N/A	N/A	N/A	N/A
10°18634	9-14-16	<u> </u>	KATHRYN E SIBURT	THE EXPLORATION LLC	1 1/07	1 230	230		11/0	1 1/2	11/0		140	1970	11/17		17/0	IV/M	IV/A

Lease ID	Parcel	Tag	Grantor, Lessor, Etc.	Grantee, Lessee, Etc.	Royalty	Deed Bo	ok/Page	Assignment	Assignment	Assignment	Assignment	Assignment	Assignment	Assignment	Assignment	Assignment	Assignment	Assignment	Assignment
			GLADYS CROW	TH EXPLORATION LLC	1/8+	936	238	N/A											
10*18635	9-14-16		GOUTS CROW										·						
10*18705	9-14-16	l F	DOLORES JEAN POLAND	TH EXPLORATION LLC	1/8+	938	535	N/A											
				TH EXPLORATION LLC	1/8+	938	540	N/A											
10*18708	9-14-16	F	DELORES KOLAKOWSKI	TH EXPLORATION LLC	1/6+	936	340	19/6	17/2	N/2	170	11/2	19/6	19/6	19/2	19/6	19/8	N/A	N/A
10*18709	9-14-16	F	CONSTANCE M SIMPSON AND DANIEL L SIMPSON	TH EXPLORATION LLC	1/8+	938	537	N/A											
10,10,03	32120																		
10*18710	9-14-16	F	LEWIS M QUIGLEY AND MAXINE V QUIGLEY	TH EXPLORATION LLC	1/8+	938	267	N/A											
10 10/10	3.17.10																		
10*18711	9-14-16	F	H GLENN CROW	TH EXPLORATION LLC	1/8+	938	269	N/A											
10 10/11	71410																		
10*18712	9-14-16	F	KENNETH R BURCH	TH EXPLORATION LLC	1/8+	938	272	N/A											
10*18713	9-14-16	F	GEORGE A JOHNS JR AND KAREN L JOHNS	TH EXPLORATION LLC	1/8+	938	275	N/A											
10*18830	9-14-16	F	GERALD Q MOORE AND SLYVIA JUDITH MOORE	TH EXPLORATION LLC	1/8+	937	393	N/A											
10*18831	9-14-16	F	JACQUELYN A ROBERTS	TH EXPLORATION LLC	1/8+	937	395	N/A	/ N/A	N/A	N/A								
																		į	
10*18832	9-14-16	F	DAN HELTON AND PEGGY ANNA HELTON	TH EXPLORATION LLC	1/8+	937	397	N/A											
																			·

Lease ID	Parcel	Tag	Grantor, Lessor, Etc.	Grantee, Lessee, Etc.	Royalty	Deed Bo	ok/Page	Assignment	Assignment	Assignment	Assignment	Assignment	Assignment	Assignment	Assignment	Assignment	Assignment	Assignment	Assignment
							1	j											
		1																	
10*18833	9-14-16	F_	WILLIAM J ULLOM	TH EXPLORATION LLC	1/8+	937	399	N/A	N/A	N/A	N/A	N/A							
					1														Ì
					i														
10*18834	9-14-16	F	JAMES R ROCKEY	TH EXPLORATION LLC	1/8+	938	1	N/A	N/A	N/A	N/A	N/A							
		i																	
	l	1																	
10*18939	9-14-16	F	PEGGY J CROW	TH EXPLORATION LLC	1/8+	939	384	N/A	N/A	N/A	N/A	N/A							
																			}
	1									İ									
																1	[
10*18940	9-14-16	F	STEVEN T JOHNS AND KAREN A JOHNS	TH EXPLORATION LLC	1/8+	939	277	N/A	N/A	N/A	N/A	N/A	N/A	N/A	N/A	N/A	N/A	N/A	N/A
10*18941	9-14-16	F	MARGARET E JONES AND CHARLES T JONES	TH EXPLORATION LLC	1/8+	939	393	N/A	N/A	N/A	N/A	N/A	N/A	N/A	N/A	N/A	N/A	N/A	N/A
							i I												
10*18942	9-14-16	F	MARY JO ROCKEY	TH EXPLORATION LLC	1/8+	939	391	N/A	N/A	N/A	N/A	N/A	N/A	N/A	N/A	N/A	N/A	N/A	N/A
10*18953	9-14-16	F	CYNTHIA M GROSS AND MICHAEL D GROSS	TH EXPLORATION LLC	1/8+	941	299	N/A	N/A	N/A	N/A	N/A	N/A	N/A	N/A	N/A	N/A	N/A	N/A
					1														
					1														
10°18954	9-14-16	F	ROBERT E TOEPFER JR AND ELIZABETH A TOEPFER	TH EXPLORATION LLC	1/8+	941	295	N/A	N/A	N/A	N/A	N/A	N/A	N/A	N/A	N/A	N/A	N/A	N/A
						1													
10*18955	9-14-16	5 F	CHARLES W LADNER	TH EXPLORATION LLC	1/8+	941	293	N/A	N/A	N/A	N/A	N/A	N/A	N/A	N/A	N/A	N/A	N/A	N/A
										ļ									
10*18956	9-14-16	5 F	MICHELE T VALYKEO	TH EXPLORATION LLC	1/8+	941	297	N/A	N/A	N/A	N/A	N/A	N/A	N/A	N/A	N/A	N/A	N/A	N/A
					1														
10*19506	9-14-16	5 F	MARK R MOORE AND ASHTYN C MOORE	TH EXPLORATION LLC	1/8+	942	610	N/A	N/A	N/A	N/A	N/A	N/A	N/A	N/A	N/A	N/A	N/A	N/A
10,000	, , , , , , 10	<u> </u>									·				· · · · · · · · · · · · · · · · · · ·				

Lease ID	Parcel	Tag	Grantor, Lessor, Etc.	Grantee, Lessee, Etc.	Royalty	Deed Bo	ok/Page	Assignment	Assignment	Assignment	Assignment	Assignment	Assignment	Assignment	Assignment	Assignment	Assignment	Assignment	Assignment
			JAMES KEITH NATIONS BY HIS COURT APPNTD GUARDIAN AD LITEM																
10*19603	9-14-16	F	DAVID C WHITE ESQ	TH EXPLORATION LLC	1/8+	944	134	N/A	N/A	N/A	N/A	N/A	N/A	N/A	N/A	N/A	N/A	N/A	N/A
10*19609	9-14-16	F	LLOYD T HALL AND LORNA K HALL	TH EXPLORATION LLC	1/8+	937	320	N/A	N/A	N/A	N/A	N/A	N/A	N/A	N/A	N/A	N/A	N/A	N/A
	0.445	F	PAUL EUGENE SUTTON JR & NICKIE L SUTTON	TH EXPLORATION LLC	1/8+	944	436	N/A	n/a	N/A	N/A	N/A	N/A	N/A	N/A	N/A	N/A	N/A	N/A
10*19664	9-14-16	<u> </u>	PAUL EUGENE SUTTON JK & NICKIE E SOTTON	TH EXPLORATION CCC	1,0	211	1 100	505		.,,			.,,,,			1970	11/2	17/6	IVA.
10*19665	9-14-16	E	GAIL L SUTTON	TH EXPLORATION LLC	1/8+	944	138	N/A	N/A	N/A	N/A	N/A	N/A	N/A	N/A	N/A	N/A	N/A	N/A
10-19663	914-10		GALE SOFTON								•							.,,,,	N/A
10*19836	9-14-16	F	SUSAN E MARTIN	TH EXPLORATION LLC	1/8+	945	582	N/A	N/A	N/A	N/A	N/A	N/A	N/A	N/A	N/A	N/A	N/A	N/A
10-19836	9-14-16	 	SUSAIVE WARTIN							· ·							.,,,,		
10*19837	9-14-16	F	SHARON K LEONARD	TH EXPLORATION LLC	1/8+	944	440	N/A	N/A	N/A	N/A	N/A	N/A	N/A	N/A	N/A	N/A	N/A	N/A
				THE SAME OF THE SA	1/0.	OAE.	E94	N/A	N/A	N/A	N/A	N/A	N/A	N/A	N/A	N/A	N/A	n/a	
10*19839	9-14-16	F	PAMELA DOYLE BROWN	TH EXPLORATION LLC	1/8+	945	584	N/A	IV/A	IV/A	IV/A	IV/A	N/A						
10*19840	9-14-16		PHYLLIS JEAN CROW HEWITT	TH EXPLORATION LLC	1/8+	945	: 586	N/A	N/A	N/A	N/A	N/A	N/A	N/A	N/A	N/A	N/A	N/A	N/A
10.19840	F14-10	 	The second state of the second		1												,,,	.,	
				TH EVELOPATION LLC	1/8+	948	569	N/A	N/A	N/A	N/A	N/A	N/A	N/A	N/A	N/A	N/A	N/A	N/4
10*19890	9-14-16	F	JO ANN FORRESTER	TH EXPLORATION LLC	1/8+	948	203	N/A	IV/A	IV/A	N/A	IV/A	IN/A	IN/A	N/A	IV/A	N/A	N/A	N/A
10*19891	9-14-16	; F_	TWILA J GORDON AND ALEXANDER J GORDON	TH EXPLORATION LLC	1/8+	945	475	N/A	N/A	N/A	N/A	N/A	N/A	N/A	N/A	N/A	N/A	N/A	N/A
10*19974	9-14-16	5 <u>F</u>	RONDA L SKILTON AND THOMAS A SKILTON	TH EXPLORATION LLC	1/8+	948	200	N/A	N/A	N/A	N/A	N/A	N/A	N/A	N/A	N/A	N/A	N/A	N/A

Lease ID	Parcel	Tag	Grantor, Lessor, Etc.	Grantee, Lessee, Etc.	Royalty	Deed Bo	ok/Page	Assignment	Assignment	Assignment	Assignment	Assignment	Assignment	Assignment	Assignment	Assignment	Assignment	Assignment	Assignment
												21/2							
10*21010	9-14-16	F	LISA A HALL AND KYLE W HALL	TH EXPLORATION LLC	1/8+	951	185	N/A	N/A	N/A	N/A	N/A	N/A	N/A	N/A	N/A	N/A	N/A	N/A
		-																	
10*21038	9-14-16	F	LAURA A WALSH AND MICHAEL P WALSH SR	TH EXPLORATION LLC	1/8+	951	188	N/A	N/A	N/A	N/A	N/A	N/A	N/A	N/A	N/A	N/A	N/A	N/A
		-																	
10*21040	9-14-16	F	VICKIE L POND AND SIDNEY P POND	TH EXPLORATION LLC	1/8+	949	360	N/A	N/A	N/A	N/A	N/A	N/A	N/A	N/A	N/A	N/A	N/A	N/A
10*21049	9-14-16	F	JOHN J HENRY III	TH EXPLORATION LLC	1/8+	951	175	N/A	N/A	N/A	N/A	N/A	N/A	N/A	N/A	N/A	N/A	N/A	N/A
					4.00	054	172	11/4	N/A										
10*21059	9-14-16	F	JOHN B HIZER AND SONYA L HIZER	TH EXPLORATION LLC	1/8+	951	1/2	N/A	N/A	N/A	N/A	N/A	N/A	N/A	N/A	N/A	N/A	N/A	N/A
		1																	
		ł																	
10*21060	9-14-16	F	PETER DOMINICK DENOON & DENISE J DENOON	TH EXPLORATION LLC	1/8+	951	170	N/A	N/A	N/A	N/A	N/A	N/A	N/A	N/A	N/A	N/A	N/A	N/A
	1																		
				TH EXPLORATION LLC	1/8+	951	179	N/A	N/A	N/A	N/A	N/A	N/A	N/A	N/A	N/A	N/A	N/A	N/A
10°21134	9-14-16		NANCY J ULLOM	TH EAFLORATION ELC	*/**	- 551	1	N/E	Wa				1974				N/6	17/4	N/A
							}												
10*21135	9-14-16	F	CHARLES K NATIONS	TH EXPLORATION LLC	1/8+	953	53	N/A											
																		ļ	
		. .	STEVEN J KIM AND LICIA B KIM	TH EXPLORATION LLC	1/8+	953	51	N/A											
10*21136	9-14-16	5 F	DIEAEM 7 VIM WAD TICHE & VIM	III CAI CONNITON ECC	*/, 5.		"					1971		.4/		1975	'''		N/A
									1										
10*21137	9-14-16	5 F_	GLORIA JEAN SELMON	TH EXPLORATION LLC	1/8+	951	177	N/A	N/A	N/A	N/A	N/A	N/A	N/A	N/A	N/A	N/A	N/A	N/A
						1													
																			1
			THE PARTY OF THE P	TH EXPLORATION LLC	1/8+	951	183	N/A	N/A	N/A	N/A	N/A	N/A	N/A	N/A	N/A	N/A	N/A	N/A
10*21187	9-14-16	5 F	JEFFREY S HIZER AND BONNIE LYNN HIZER	THE EAPLORATION LLC	1/8+	1 321	1 100	N/A	nyn	IV/A	17/15		19/15	11/15		N/A	IN/A	N/A	N/A

Lease ID	Parcel	Tag	Grantor, Lessor, Etc.	Grantee, Lessee, Etc.	Royalty	Deed Bo	ok/Page	Assignment	Assignment	Assignment	Assignment	Assignment	Assignment	Assignment	Assignment	Assignment	Assignment	Assignment	Assignment
10°21188	9-14-16	F	TERRY S WEEKLEY AND KRYSTAL D WEEKLEY	TH EXPLORATION LLC	1/8+	951	181	N/A	N/A	N/A	N/A	N/A	N/A	N/A	N/A	N/A	N/A	N/A	N/A
10*21247	9-14-16	F	GLORIA LUCAS	TH EXPLORATION LLC	1/8+	953	57	N/A											
		_	PECIF RUSUANAN	TH EXPLORATION LLC	1/8+	953	219	N/A	N/A	N/A	N/A	N/A	N/A	N/A	N/A	N/A	N/A	N/A	N/A
10*21248	9-14-16	 	ESSIE BUCHANAN	TH EXPLORATION LLC	2,0.	,,,,,	1.2			.,,,,	.,,,,			17/1		14/2	7/6	19/6	N/A
	04445		PEGGY HARTLEY	TH EXPLORATION LLC	1/8+	953	55	N/A											
10*21249	9-14-16	+	PEGGY HARILEY	THE CAPTON TON LEC	1,5,	300		.,,,,				,	.,,	.,,,,,					N/A
	0.14.16	F	DOROTHY I WHITE	TH EXPLORATION LLC	1/8+	953	217	N/A	N/A	N/A	N/A	N/A	N/A	N/A	N/A	N/A	N/A	N/A	N/A
10*21338	9-14-16	 	DOROTHYTWHITE	TH EAFLORATION LLC	1 .,,,,	333		N/A		.,,,		19,3	.,,,,	.,		1970			N/A
10*21339	9-14-16	F	MICHAEL W SMITH	TH EXPLORATION LLC	1/8+	953	212	N/A	N/A	N/A	N/A	N/A	N/A	N/A	N/A	N/A	N/A	N/A	N/A
10*21340	9-14-16	F	MARY ANN BURNS	TH EXPLORATION LLC	1/8+	953	214	N/A	N/A	N/A	N/A	N/A	N/A	N/A	N/A	N/A	N/A	N/A	N/A
				TH EXPLORATION LLC	1/8+	956	598	N/A	N/A	N/A	N/A	N/A	N/A	N/A	N/A	N/A	N/A	N/A	N/A
10*21413	9-14-16	F	CHIKAKO YAMASHIRO HIZER	TH EXPLORATION LLC	1/8+	930	398	N/A	N/A	N/A	N/A	N/A	N/A	19/6	N/A	N/A	N/A	N/A	N/A
				TUEVOLOGATIONULG	1/9.	956	594	N/A	N/A	N/A	N/A	N/A	N/A	N/A	N/A	N/A	N/A	N/A	
10*21446	9-14-16	F	LAURA L GORBY	TH EXPLORATION LLC	1/8+	956	394	N/A	IS/A	N/A	IV/A	N/A	N/A	N/A	N/A	IV/A	N/A	N/A	N/A
40474	0.445	, F	GINA L UPDEGRAFF	TH EXPLORATION LLC	1/8+	956	596	N/A	N/A	N/A	N/A	N/A	N/A	N/A	N/A	N/A	N/A	N/A	N/A
10*21447	9-14-16	' 	GIIYA L OFDEGRAFF	THE CONTINUE CO		-50				-472								- 3/2	17/0
				THE EVEN OR A TICK	1/0.	944	136	N/A	N/A	N/A	N/A	N/A	N/A	N/A	N/A	N/A	N/A	AV.	
10*21477	9-14-16	5 F	PAUL EUGENE SUTTON SR	TH EXPLORATION LLC	1/8+	1 244	130	II/A	17/0	<u></u>	17/5	"/"	11/0	17/0	17/5	N/A	N/A	N/A	N/A

	Lease ID	Parcel	Tag	Grantor, Lessor, Etc.	Grantee, Lessee, Etc.	Royalty	Deed Bo	ok/Page	Assignment	Assignment	Assignment	Assignment	Assignment	Assignment	Assignment	Assignment	Assignment	Assignment	Assignment	Assignment
17-18	10*21555	9-14-15	F	HOWARD A BLAKE & SHARON ANN BLAKE HOWARD A BLAKE POA FOR SHARON ANN BLAKE	TH EXPLORATION LLC	1/8+	957	390	N/A	N/A	N/A	N/A	N/A	N/A	N/A	N/A	N/A	N/A	N/A	N/A
19710 1466 7 PROTECTION WAS ASSOCIATED TO SECURISE TO																				
17-160 14-5 7	10*21610	9-14-16	F	THERESA E CREEGER AND GREGORY J CREEGER	TH EXPLORATION LLC	1/8+	958	467	N/A	N/A	N/A	N/A	N/A	N/A	N/A	N/A	N/A	N/A	N/A	N/A
20-1385	10*21611	9-14-16	F	KEITH GOUDY AND NANCY GOUDY	TH EXPLORATION LLC	1/8+	959	459	N/A	N/A	N/A	N/A	N/A	N/A	N/A	N/A	N/A	N/A	N/A	N/A
20-1385		0.14.15	_	VANCY & ARRINGTON AND TERESA C ARRINGTON	TH EXPLORATION LLC	1/8+	959	457	N/A	N/A	N/A	N/A	N/A	N/A	N/A	N/A	N/A	N/A	N/A	N/A
257323	10*21612	9-14-16		TANCY R ARRINGTON AND TERESA C ARRINGTON	THE STEEN AND THE STEEN						.,,,							.,,.		
257323	*********	0.14.16		UELEN LAUKE HIIGHES	TH EXPLORATION LLC	1/8+	953	221	N/A	N/A	N/A	N/A	N/A	N/A	N/A	N/A	N/A	N/A	N/A	N/A
10722239 9-14-16 F DATION HIGH FLIMA THE EPPLORATION LIC 1/29 953 285 N/A N/A N/A N/A N/A N/A N/A N/A N/A N/A	10*21881	9-14-16	 	HELEN LOUISE HUGHES	THE EAR CONTINUE CC	2/0	335		.,,,,				.,,		.,,				N/A	
2072235 5-1-55 F CREATE WALTER BERTH WOLFS AND SAMES BERTH WOLF AND SAMES BERTH WOLF AND SAMES BERTH WOLF AND SAMES BERTH WOLF AND SAMES BERTH WOLF AND SAMES BERTH WOLF AND SAMES BERTH WOLF AND SAMES BERTH WOLF AND SAMES BERTH WOLF AND SAMES	10*21933	9-14-16	F	BRENDA WEEKLEY BEAVER & DANIEL T BEAVER	TH EXPLORATION LLC	1/8+	960	4	N/A											
10722289 9-14-16 F KAREN BLANES WOLFE AND JAMES BRENT WOLFE TH DEPLORATION LIC 1/8+ 962 285 N/A N/A N/A N/A N/A N/A N/A N/A N/A N/A						4/0		340	N/A	N/A	N/A	N/A	N/A	N/A	N/A	N/A	3/4	n/a		
10*22290 9-14-16 F DAVID W HUMMEL SR TH EXPLORATION LLC 1/3+ 962 281 N/A N/A N/A N/A N/A N/A N/A N/A N/A N/A	10*22151	9-14-16																		
10*22297 9-14-16 F MARK LADAMS TH EXPLORATION LIC 1/8+ 962 283 N/A N/A N/A N/A N/A N/A N/A N/A N/A N/A	10*22289	9-14-16	F	KAREN ELAINE WOLFE AND JAMES BRENT WOLFE	TH EXPLORATION LLC	1/8+	962	285	N/A	N/A	N/A	N/A	N/A	N/A	N/A	N/A	N/A	N/A	N/A	N/A
10*22297 9-14-16 F MARK LADAMS TH EXPLORATION LIC 1/8+ 962 283 N/A N/A N/A N/A N/A N/A N/A N/A N/A N/A					TUEVO ODATIONUS	1/0.	062	201	N/A	N/A	N/A	N/A	N/A	N/A	N/A	N/A	N/A	N/O	N/A	
	10*22290	9-14-16	F_	DAVID W HUMMEL SR	TH EXPLORATION LLC	1/8+	962	281	N/A	IN/A	IN/A	N/A	IV/A	IV/A	IV/A	IN/A	N/A	N/A	N/A	N/A
	10*22297	9-14-16	F	MARK L ADAMS	TH EXPLORATION LLC	1/8+	962	283	N/A	N/A	N/A	N/A	N/A	N/A	n/A	N/A	N/A	N/A	N/A	N/A
10*22399 9-14-16 F WILLIAM T SCHMITT AND PENNY E SCHMITT TH EXPLORATION LLC 1/8+ 963 118 N/A N/A N/A N/A N/A N/A N/A N/A N/A N/A	10 24231	2 17-10	·																	
	10*22399	9-14-16	F_	WILLIAM T SCHMITT AND PENNY E SCHMITT	TH EXPLORATION LLC	1/8+	963	118	N/A	N/A	N/A	N/A	N/A	N/A	N/A	N/A	N/A	N/A	N/A	N/A

Lease ID	Parcel	Tag	Grantor, Lessor, Etc.	Grantee, Lessee, Etc.	Royalty	Deed Bo	ok/Page	Assignment	Assignment	Assignment	Assignment	Assignment	Assignment	Assignment	Assignment	Assignment	Assignment	Assignment	Assignment
		_	NAMES A CHARGE & DALPH E CHARGE	TH EXPLORATION LLC	1/8+	963	115	N/A	N/A	N/A	N/A	N/A	N/A	N/A	N/A	N/A	N/A	N/A	N/A
10*22400	9-14-16	F	NANCY A CHURCH & RALPH E CHURCH	TH EXPLORATION LLC	1/64	303		N/A		N/A	N/A			N/A	N/A	N/A	N/A	N/A	N/A
		İ																	
													!						
10*22401	9-14-16	F	DEBORAH L ONEAL	TH EXPLORATION LLC	1/8+	963	113	N/A	N/A	N/A	N/A	N/A	N/A	N/A	N/A	N/A	N/A	N/A	N/A
		ŀ												1					İ
10*22402	9-14-16	F	RUSSELL B GODDARD	TH EXPLORATION LLC	1/8+	963	111	N/A	N/A	N/A	N/A	N/A	N/A	N/A	N/A	N/A	N/A	N/A	N/A
10*22403	9-14-16	F_	DONNA M TAYLOR	TH EXPLORATION LLC	1/8+	963	109	N/A	N/A	N/A	N/A	N/A	N/A	N/A	N/A	N/A	N/A	N/A	N/A
10*22409	9-14-16	F	LORI ANN OAKS AND LARRY D OAKS	TH EXPLORATION LLC	1/8+	963	121	N/A	N/A	N/A	N/A	N/A	N/A	N/A	N/A	N/A	N/A	N/A	N/A
		ļ																	
10°22416	9-14-16	F	ADA M MOORE	TH EXPLORATION LLC	1/8+	963	350	N/A	N/A	N/A	N/A	N/A	N/A	N/A	N/A	N/A	N/A	N/A	N/A
10*22456	9-14-16	F	MICHAEL V GODDARD	TH EXPLORATION LLC	1/8+	964	460	N/A	N/A	N/A	N/A	N/A	N/A	N/A	N/A	N/A	N/A	N/A	N/A
10*22457	9-14-16	[CATHERINE M MESSNER	TH EXPLORATION LLC	1/8+	964	462	N/A	N/A	N/A	N/A	N/A	N/A	N/A	N/A	N/A	N/A	N/A	N/A
10.22437	514-10	<u> </u>	7/1007351											•				.,,	
																	i		
						1													
10*22522	9-14-16	F	JAMES D COCHRAN AND LINDA M COCHRAN	TH EXPLORATION LLC	1/8+	966	493	N/A	N/A	N/A	N/A	N/A	N/A	N/A	N/A	N/A	N/A	N/A	N/A
											İ								
40400555			DEBRA E MOORE AND SCOTT MOORE	TH EXPLORATION LLC	1/8+	966	490	N/A	N/A	N/A	N/A	N/A	N/A	N/A	N/A	N/A	N/A	N/A	N/A
10*22523	9-14-16	+-	DEDRA E MIJORE AND SCOTT MIJORE	III EN LORAHOH LLC	1,00	- 300	72	N/A	.0(0	ngo .	.,,,,	1972		170	17/6	17/0	N/A	N/A	N/A
10*22543	9-14-16	, F_	MITCHELL FORRESTER AND CECELIA FORRESTER	TH EXPLORATION LLC	1/8+	966	188	N/A	N/A	N/A	N/A	N/A	N/A	N/A	N/A	N/A	N/A	N/A	N/A

Lease ID	Parcel	Tag	Grantor, Lessor, Etc.	Grantee, Lessee, Etc.	Royalty	Deed Bo	ok/Page	Assignment	Assignment	Assignment	Assignment	Assignment	Assignment	Assignment	Assignment	Assignment	Assignment	Assignment	Assignment
10*22544	9-14-16	F	MELODIE J HOFF AND DOUGLAS T HOFF	TH EXPLORATION LLC	1/8+	966	191	N/A	N/A	N/A	N/A	N/A	N/A	N/A	N/A	N/A	N/A	N/A	N/A
10*22602	9-14-16	F	CYNTHIA JO MOORE	TH EXPLORATION LLC	1/8+	966	484	N/A	N/A	N/A	N/A	N/A	N/A	N/A	N/A	N/A	N/A	N/A	N/A
					İ									1					
							l 1												
				T 5/21/20 17/20 1/4	1/8+	966	487	N/A	N/A	N/A	N/A	N/A	N/A	N/A	N/A	N/A	N/A	N/A	N/A
10*22603	9-14-16	F	APRIL BERISFORD AND MICHAEL BERISFORD	TH EXPLORATION LLC	1/8+	500	467	N/A	IN/A	N/A	N/A		170	N/6	N/A	17/6	N/A	N/A	N/A
10*22628	9-14-16	_ F	JAMES C BALL	TH EXPLORATION LLC	1/8+	966	586	N/A	N/A	N/A	N/A	N/A	N/A	N/A	N/A	N/A	N/A	N/A	N/A
10 22020	5-4-10	· ·							-										
		ļ																	
10*22629	9-14-16	F	LISA R GODDARD	TH EXPLORATION LLC	1/8+	966	588	N/A	N/A	N/A	N/A	N/A	N/A	N/A	N/A	N/A	N/A	N/A	N/A
							1 1												
	ŀ								ı										!
10*22782	9-14-16	F	JULIE LYNN SCOTT	TH EXPLORATION LLC	1/8+	972	43	N/A	N/A	N/A	N/A	N/A	N/A	N/A	N/A	N/A	N/A	N/A	N/A
İ																			
10*23005	9-14-16	F	VIRGINIA E SAKALO AND MICHAEL A SAKALO	TH EXPLORATION LLC	1/8+	984	40	N/A	N/A	N/A	N/A	N/A	N/A	N/A	N/A	N/A	N/A	N/A	N/A
			•																
																	İ		
1				THE SYNLODATION	1/8+	988	82	N/A	N/A	N/A	N/A	N/A	N/A	N/A	N/A	N/A	N/A	N/A	N/A
10*23331	9-14-16	F	JAQUELINE A PATTERSON AND CHARLES ALLEN PATTERSON	TH EXPLORATION LLC	1/8+	788	- 84	II/A		17/8	17/8	17/0	10/0		17/8	N/A	, N/A	IN/A	IV/A
10*23453	9-14-16	F	ROGER W RHODES	TH EXPLORATION LLC	1/8+	1008	303	N/A	N/A	N/A	N/A	N/A	N/A	N/A	N/A	N/A	N/A	N/A	N/A
10.72422	2-14-19	†																	
		1																	
	1																		
10*23457	9-14-16	F	GEORGIA MITCHELL ETAL HERMAN LANTZ, SPECIAL COMMISSIONER	TH EXPLORATION LLC	1/8+	1008	305	N/A	N/A	N/A	N/A	N/A	N/A	N/A	N/A	N/A	N/A	N/A	N/A
			AND THE RESERVE AND THE CORPORT SPECIAL																
10*23952	9-14-16	F	COMMISSIONER	TH EXPLORATION LLC	1/8+	1020	247	N/A	N/A	N/A	N/A	N/A	N/A	N/A	N/A	N/A	N/A	N/A	N/A
10*23952	9-14-16	F	MATTHEW S BRITTON, A MINOR ERIC GORDON, SPECIAL COMMISSIONER	TH EXPLORATION LLC	1/8+	1020	247	N/A	N/A	N/A	N/A	N/A	N/A	N/A	N/A	N/A	N/A	N/A	N/A

Lease ID	Parcel	Tag	Grantor, Lessor, Etc.	Grantee, Lessee, Etc.	Royalty	Deed Bo	ok/Page	Assignment	Assignment	Assignment	Assignment	Assignment	Assignment	Assignment	Assignment	Assignment	Assignment	Assignment	Assignment
10*24083	9-14-16	F	JOSEPH B CROW JR	TH EXPLORATION LLC	1/8+	1021	134	N/A	N/A	N/A	N/A	N/A	N/A	N/A	N/A	N/A	N/A	N/A	N/A
10 24000	V 2. 20																		
10*24240	9-14-16	F	ALF THOMAS MOORE AND CHERYL A MOORE	TH EXPLORATION LLC	1/8+	1022	362	N/A	N/A	N/A	N/A	N/A	N/A	N/A	N/A	N/A	N/A	N/A	N/A
40424275	9-14-16	F	GEORGE B CROW JR AND SHIRLEY CROW	TH EXPLORATION LLC	1/8+	1023	485	N/A	N/A	N/A	N/A	N/A	N/A	N/A	N/A	N/A	N/A	N/A	N/A
10*24275																			
10*24276	9-14-16	F	MARTHA L PULVER	TH EXPLORATION LLC	1/8+	1023	483	N/A	N/A	N/A	N/A	N/A	N/A	N/A	N/A	N/A	N/A	N/A	N/A
			TOTAL WILLIAMS AND A MANY I WILLIAM	TH EXPLORATION LLC	1/8+	1023	488	N/A	N/A	N/A	N/A	N/A	N/A	N/A	N/A	N/A	N/A	N/A	N/A
10*24277	9-14-16	<u> </u>	HOWARD L KUHN AND MARY L KUHN	TH EXPLORATION LLC	1/8+	1023	400	N/A	N/A	N/A	19/6	II/A	17/2	N/A	N/A	NA	N/A	N/A	N/A
10*24292	9-14-16	F	MARK CURTIS	TH EXPLORATION LLC	1/8+	1023	520	N/A	N/A	N/A	N/A	n/a	n/a	n/a	N/A	n/a	N/A	N/A	N/A
								200			21/4	N/A		N/A					
10*24401	9-14-16	F	JOSEPH KOLAKOWSKI JR	TH EXPLORATION LLC	1/8+	1024		N/A	N/A	N/A	N/A	N/A	N/A	N/A	N/A	N/A	N/A	N/A	N/A
10*24410	9-14-16	F_	MICHAEL KOLAKOWSKI AND LEA KOLAKOWSKI	TH EXPLORATION LLC	1/8+	1024	319	N/A	N/A	N/A	N/A	N/A	N/A	N/A	N/A	N/A	N/A	N/A	N/A
					4/0	4005	155	N/A	N/A	N/A	N/A	n/a	N/A	N/A	N/A	W/A	n/a		
10*24411	9-14-16	F	MARGIE M MILTON	TH EXPLORATION LLC	1/8+	1025	156	N/A	N/A	N/A_	N/A	N/A	N/A	N/A	N/A	N/A	N/A	N/A	N/A
	9-14-16		JAMES P DERROW AND CHRISTINE M DERROW	TH EXPLORATION LLC	1/8+	1024	315	N/A	N/A	N/A	N/A	N/A	N/A	N/A	N/A	N/A	N/A	N/A	N/A
10*24412	9-14-16	+	PAINES F DENIEST AND CHRISTINE IN DENIEST									•					-74.5	.,	
10*24414	9-14-16	, F	ROBERT ALLEN SUTTON AND MICKIE L SUTTON	TH EXPLORATION LLC	1/8+	1024	313	N/A	N/A	N/A	N/A	N/A	N/A	N/A	N/A	N/A	N/A	N/A	N/A

Lease ID	Parcel	Tag	Grantor, Lessor, Etc.	Grantee, Lessee, Etc.	Royalty	Deed Bo	ck/Page	Assignment	Assignment	Assignment	Assignment	Assignment	Assignment	Assignment	Assignment	Assignment	Assignment	Assignment	Assignment
10*24435	9-14-16	F	JAMES C ADAMS AND NICOLE D ADAMS	TH EXPLORATION LLC	1/8+	1025	158	N/A	N/A	N/A	N/A	N/A	N/A	N/A	N/A	N/A	N/A	N/A	N/A
10*24675	9-14-16	F	MICHELLE M KOLAKOWSKI	TH EXPLORATION LLC	1/8+	1027	126	N/A	N/A	N/A	N/A	N/A	N/A	N/A	N/A	N/A	N/A	N/A	N/A
10 24073	31410		INICIPELE IN NO MOTION														.,,,,	.,,,	17/6
		Ì																	
10*24676	9-14-16	F	THERESA THOMAS	TH EXPLORATION LLC	1/8+	1025	338	N/A	N/A	N/A	N/A	N/A	N/A	N/A	N/A	N/A	N/A	N/A	N/A
						:													
10*24735	9-14-16	F_	EARL SELMON	TH EXPLORATION LLC	1/8+	1027	304	N/A	N/A	N/A	N/A	N/A	N/A	N/A	N/A	N/A	N/A	N/A	N/A
10*24736	9-14-16	F	SUSAN L SCHULTE	TH EXPLORATION LLC	1/8+	1027	300	N/A	N/A	N/A	N/A	N/A	N/A	N/A	N/A	N/A	N/A	N/A	N/A
20 24/30	1 22120																		
	ļ																		
10*24764	9-14-16	F	MARLENA PENNINGTON ET AL	TH EXPLORATION LLC	1/8+	1038	236	N/A	N/A	N/A	N/A	N/A	N/A	N/A	N/A	N/A	N/A	N/A	N/A
10*24765	9-14-16	F	CRYSTAL CURTIS	TH EXPLORATION LLC	1/8+	1027	592	N/A	N/A	N/A	N/A	N/A	N/A	N/A	N/A	N/A	N/A	N/A	N/A
								i											
10*24766	9-14-16	F	LLOYD E YOHO	TH EXPLORATION LLC	1/8+	1027	590	N/A	N/A	N/A	N/A	N/A	N/A	N/A	N/A	N/A	N/A	N/A	N/A
		1															1		
																			İ
10*24857	9-14-16	F	JANET KIMBLE AND JOHN KIMBLE	TH EXPLORATION LLC	1/8+	1028	109	N/A	N/A	N/A	N/A	N/A	N/A	N/A	N/A	N/A	N/A	N/A	N/A
								İ									1		
																	1		
			Lucyus Pries	TH EXPLORATION LLC	1/8+	1028	117	N/A	N/A	N/A	N/A	N/A	N/A	N/A	N/A	N/A	,,,,	N/:	
10*24873	9-14-16	F.	WAYNE PRICE	I I EAPLORATION LLC	1/8+	1028	11/	N/A	N/A	N/A	N/A	N/A	N/A	N/A	N/A	N/A	N/A	N/A	N/A
10*24874	9-14-16	F	DONALD SMOTHERMAN AND MARGARET SMOTHERMAN	TH EXPLORATION LLC	1/8+	1028	115	N/A	N/A	N/A	N/A	N/A	N/A	N/A	N/A	N/A	N/A	N/A	N/A
-																			

Lease ID	Parcel	Tag	Grantor, Lessor, Etc.	Grantee, Lessee, Etc.	Royalty	Deed Bo	ok/Page	Assignment	Assignment	Assignment	Assignment	Assignment	Assignment	Assignment	Assignment	Assignment	Assignment	Assignment	Assignment
10*24876	9-14-16	F	JAMES D WHITE AND BRITTNEY C WHITE	TH EXPLORATION LLC	1/8+	1028	113	N/A	N/A	N/A	N/A	N/A	N/A	N/A	N/A	N/A	N/A	N/A	N/A
							ŀ												
					40.	4000	l l			N/A	N/A	N/A	81/4						
10*24877	9-14-16	F	DEBORAH LEDGER AND JOHN H LEDGER	TH EXPLORATION LLC	1/8+	1028	111	N/A	N/A	N/A	N/A	N/A	N/A	N/A	N/A	N/A	N/A	N/A	N/A
										1									
10*25011	9-14-16	F	JOHN DAVID CROW JEAN GARY AIF	TH EXPLORATION LLC	1/8+	1029	537	N/A	N/A	N/A	N/A	N/A	N/A	N/A	N/A	N/A	N/A	N/A	N/A
10 23011	31410																		
																		ļ	
																			ļ
10*25012	9-14-16	F	LARRY B PATTERSON	TH EXPLORATION LLC	1/8+	1029	535	N/A	N/A	N/A	N/A	N/A	N/A	N/A	N/A	N/A	N/A	N/A	N/A
							1		1										
												;							
10*25219	9-14-16	F	THE ESTATE OF PAUL W BLAKE	TH EXPLORATION LLC	1/8+	1030	125	N/A	N/A	N/A	N/A	N/A	N/A	N/A	N/A	N/A	N/A	N/A	N/A
]												
	ŀ																		
10*25220	9-14-16	F	MISTY MOORE	TH EXPLORATION LLC	1/8+	1030	127	N/A	N/A	N/A	N/A	N/A	N/A	N/A	N/A	N/A	N/A	N/A	N/A
10*25221	9-14-16		CHARLES ROY SUTTON	TH EXPLORATION LLC	1/8+	1030	129	N/A	N/A	N/A	N/A	N/A	N/A	N/A	N/A	N/A	N/A	N/A	N/A
10 23221	31410		CHARLES NO. 35 TVON					<u> </u>									- ''		3/3
																			İ
10*25321	9-14-16	F	CINDY L WINTERS AND KERRY L WINTERS	TH EXPLORATION LLC	1/8+	1031	571	N/A	N/A	N/A	N/A	N/A	N/A	N/A	N/A	N/A	N/A	N/A	N/A
1																			
10*25353	9-14-16	F	MATTHEW RICHARD EGGLESTON	TH EXPLORATION LLC	1/8+	1024	561	N/A	N/A	N/A	N/A	N/A	N/A	N/A	N/A	N/A	N/A	N/A_	N/A
1									ļ i										
10*25354	9-14-16	F F	LISA LUANN EGGLESTON	TH EXPLORATION LLC	1/8+	1024	185	N/A	N/A	N/A	N/A	N/A	N/A	N/A	N/A	N/A	N/A	N/A	N/A
		İ															l		
		1																	
10175400		_	DAN CVETANOVICH AND SHARON CVETANOVICH	TH EXPLORATION LLC	1/8+	1034	232	N/A	N/A	N/A	N/A	N/A	N/A	N/A	N/A	N/A	N/A	N/A	N/A
10*25498	9-14-16		IDMIT CYCIMINOVICE MITD SHARON CYCIMINOVICE	1 Eni Economicii Elec	-/0-			- 175	.,,,,,		:45		.,,,,,	.,,,,	.7/5	/M	N/A	N/A	N/A

Lease ID	Parcel	Tag	Grantor, Lessor, Etc.	Grantee, Lessee, Etc.	Royalty	Deed Bo	ook/Page	Assignment	Assignment	Assignment	Assignment	Assignment	Assignment	Assignment	Assignment	Assignment	Assignment	Assignment	Assignment
10*26626	9-14-16	F	MARLENA PENNINGTON	TH EXPLORATION LLC	1/8+	1027	594	N/A	N/A	N/A	N/A	N/A	N/A	N/A	N/A	N/A	N/A	N/A	N/A
10 2020	32,20																		
10*27947	9-14-16	F	STONE HILL MINERALS HOLDINGS LLC	TH EXPLORATION LLC	1/8+	1063	568	N/A	N/A	N/A	N/A	N/A	N/A	N/A	N/A	N/A	N/A	N/A	N/A
10*28157	9-14-16	_	WILLIAM H CURTIS IR AND SUESANN D BUCKLAND-CURTIS	TH EXPLORATION LLC	1/8+	1067	322	N/A	N/A	N/A	N/A	N/A	N/A	N/A	N/A	N/A	N/A	N/A	N/A
10.58137	514-10		WILLIAM I CONTO SA AND SOCIAL OF SOC															- "/"	17/2
10*15510	9-11-12	G	ELAINE PHELPS ET VIR	TRIENERGY HOLDINGS LLC	1/8+	718	326	N/A	N/A	N/A	N/A	N/A	N/A	N/A	N/A	TriEnergy Holdings LLC to NPAR LLC: AB 24/430	NPAR LLC to Chevron USA Inc: DB 756/332	TriEnergy Holdings LLC & TriEnergy Inc to Chevron USA Inc: AB 28/356	Chevron USA Inc to TH Exploration LLC: AB 36/148
10*15511	9-11-12	G	DAVID E CROW	TRIENERGY HOLDINGS LLC	1/8+	718	376	N/A	N/A	N/A	N/A	N/A	N/A	N/A	TriEnergy Holdings LLC to NPAR LLC: AB 25/463	NPAR LLC to Chevron USA Inc: AB 26/269	NPAR LLC to Chevron USA Inc: DB 756/307	TriEnergy Holdings LLC & TriEnergy Inc to Chevron USA Inc: AB 28/356	Exploration LLC: AB
10*15512	9-11-12	G	FRANCES COFFEY	TRIENERGY HOLDINGS LLC	1/8+	718	328	N/A	n/a	N/A	N/A	N/A	N/A	n/a	N/A	TriEnergy Holdings LLC to NPAR LLC: AB 24/430	NPAR LLC to Chevron USA Inc: DB 756/332	TriEnergy Holdings LLC & TriEnergy Inc to Chevron USA Inc: AB 28/356	Exploration LLC: AB
																TriEnergy Holdings LLC to	NPAR LLC to Chevron	TriEnergy Holdings LLC &	Chevron USA Inc to TH
10*15513	9-11-12	G	KAY KEYES RALPH L KEYES JR AIF	TRIENERGY HOLDINGS LLC	1/8+	718	330	N/A	N/A	N/A	N/A	N/A	N/A	N/A	N/A	NPAR LLC: AB 24/430	USA Inc: DB 756/332	USA Inc: AB 28/356	36/148
10*15514	9-11-12	G	L PAUL CROW	TRIENERGY HOLDINGS LLC	1/8+	718	336	N/A	n/a	n/a	N/A	N/A	N/A	N/A	N/A	TriEnergy Holdings LLC to NPAR LLC: AB 24/430	NPAR LLC to Chevron USA Inc: DB 756/332	TriEnergy Holdings LLC & TriEnergy Inc to Chevron USA Inc: AB 28/356	Exploration LLC: AB
																		TriEnergy Holdings LLC &	Chayron USA Inc. to TH
10*15515	9-11-12	G	DESIRE L CROW	TRIENERGY HOLDINGS LLC	1/8+	718	334	N/A	N/A	N/A	N/A	N/A	N/A	N/A	N/A	TriEnergy Holdings LLC to NPAR LLC: AB 24/430	NPAR LLC to Chevron USA Inc: DB 756/332	TriEnergy Inc to Chevron USA Inc: AB 28/356	Exploration LLC: AB
																		TriEnergy Holdings LLC &	Chevron USA Inc to TH
10*15516	9-11-12		ROSE MARIE KIELCZEWSKI	TRIENERGY HOLDINGS LLC	1/8+	718	354	N/A	N/A	N/A	N/A	N/A	N/A	N/A	N/A	TriEnergy Holdings LLC to NPAR LLC: AB 24/430	NPAR LLC to Chevron USA Inc: DB 756/332	TriEnergy Inc to Chevron USA Inc: AB 28/356	Exploration LLC: AB 36/148
10*15517	9-11-12	G	DIANNE GELLNER & GARY GELLNER	TRIENERGY HOLDINGS LLC	1/8+	718	345	N/A	n/a	N/A	N/A	N/A	N/A	N/A	N/A	TriEnergy Holdings LLC to NPAR LLC: AB 24/430	NPAR LLC to Chevron USA Inc: DB 756/332	TriEnergy Holdings LLC & TriEnergy Inc to Chevron USA Inc: AB 28/356	Exploration LLC: AB

Lease ID	Parcel	Tag	Grantor, Lessor, Etc.	Grantee, Lessee, Etc.	Royalty	Deed Bo	ok/Page	Assignment	Assignment	Assignment	Assignment	Assignment	Assignment	Assignment	Assignment	Assignment	Assignment	Assignment	Assignment
							İ									TriEngray Holdings II C to	NPAR II C to Chauran	TriEnergy Holdings LLC &	Chevron USA Inc to TH
10*15518	9-11-12	G	JAMES P HOLLIDAY AND JACQUELINE HOLLIDAY	TRIENERGY HOLDINGS LLC	1/8+	718	347	N/A	N/A	N/A	N/A	N/A	N/A	N/A	N/A	TriEnergy Holdings LLC to NPAR LLC: AB 24/430	USA Inc: DB 756/332	TriEnergy Inc to Chevron USA Inc: AB 28/356	36/148
																TriEnergy Holdings LLC to	NPAR LLC to Chevron	TriEnergy Holdings LLC & TriEnergy inc to Chevron	Chevron USA Inc to TH Exploration LLC: AB
10*15519	9-11-12	G	JOHN CROW	TRIENERGY HOLDINGS LLC	1/8+	726	580	N/A	N/A	N/A	N/A	N/A	N/A	N/A	N/A	NPAR LLC: AB 25/449	USA Inc: DB 756/332	TriEnergy Inc to Chevron USA Inc: AB 28/356	36/148
																TriEnergy Holdings LLC to NPAR LLC: AB 25/449	NPAR LLC to Chevron	TriEnergy Holdings LLC & TriEnergy Inc to Chevron USA Inc: AB 28/356	Chevron USA Inc to TH Exploration LLC: AB
10*15520	9-11-12	G	TIMOTHY CROW	TRIENERGY HOLDINGS LLC	1/8+	726	582	N/A	N/A	N/A	N/A	N/A	N/A	N/A	N/A	NPAR LLC: AB 25/449	USA Inc: DB 756/332	USA Inc: AB 28/356	36/148
	l																		
10*19685	9-11-12	G_	MORGAN H MOSSER AND NANCY MOSSER	TH EXPLORATION LLC	1/8+	944	445	N/A	N/A	N/A	N/A	N/A	N/A	N/A	N/A	N/A	N/A	N/A	N/A
															1				
													ĺ						
									N/A	N/A	N/A	N/A	N/A	N/A	N/A				
10*21093	9-11-12	G	DUNCAN S LINN AND POLLY LU BROWN	TH EXPLORATION LLC	1/8+	952	157	N/A	N/A	N/A	N/A	N/A	N/A	N/A	N/A	N/A	N/A	N/A	N/A
																1			
															i				
				TH EXPLORATION LLC	1/8+	957	282	N/A	N/A	N/A	N/A	N/A	N/A	N/A	N/A	N/A	N/A	N/A	N/A
10*21492	9-11-12	G	JUDITH FISK	TH EXPLORATION LLC	1,0.		202	.,,,,	.,,,,	.,,	.,,	.,		.,,.		.,,,,		N/A	N/A
															1				
10°21494	9-11-12	.	EILEEN M SLATE AND DALE A SLATE	TH EXPLORATION LLC	1/8+	957	284	N/A	N/A	N/A	N/A	N/A	N/A	N/A	N/A	N/A	N/A	N/A	N/A
10 21454	3444	-	ELECTIVITIES OF THE STATE OF TH																
	Ì]		
10*21495	9-11-12	G	E JEN BAIRD AND GEORGE S BAIRD AMENDED REVOCABLE TRUST AGREEMENT	TH EXPLORATION LLC	1/8+	966	618	N/A	N/A	N/A	N/A	N/A	N/A	N/A	N/A	N/A	N/A	N/A	N/A
																			7
	1																		
10*21843	9-11-12	G	JOHN B HOAGLAND AND PATRICIA A HOAGLAND	TH EXPLORATION LLC	1/8+	959	620	N/A	N/A	N/A	N/A	N/A	N/A	N/A	N/A	N/A	N/A	N/A	N/A
10*21923	9-11-12	<u> </u>	DOROTHY JEAN BURKLE BOYD	TH EXPLORATION LLC	1/8+	953	468	N/A	N/A	N/A	N/A	N/A	N/A	N/A	N/A	N/A	N/A	N/A	N/A
																1			
		1																	1
10*22090	9-11-12	2 G	KATHERINE ANN BOYD BLAKE	TH EXPLORATION LLC	1/8+	953	473	N/A	N/A	N/A	N/A	N/A	N/A	N/A	N/A	N/A	N/A	N/A	N/A

Lease ID	Parcel	Tag	Grantor, Lessor, Etc.	Grantee, Lessee, Etc.	Royalty	Deed Bo	ck/Page	Assignment	Assignment	Assignment	Assignment	Assignment	Assignment	Assignment	Assignment	Assignment	Assignment	Assignment	Assignment
10*22153	9-11-12	G	JODY A SCHOTTLER AND THOMAS A SCHOTTLER	TH EXPLORATION LLC	1/8+	953	470	N/A	N/A	N/A	N/A	N/A	N/A	N/A	N/A	N/A	N/A	N/A	N/A
			DOORDT CALDINELL MEAD	TH EXPLORATION LLC	1/8+	964	490	N/A	N/A	N/A	N/A	N/A	N/A	N/A	N/A	N/A	N/A	N/A	N/A
10*22462	9-11-12	G	ROBERT CALDWELL MEAD	TH EXPLORATION LLC	1/8+	304	130	17/4	N/A		N/A	11/0	17.5	1775	. 19/2	19/2	172	N/A	N/A
10*22608	9-11-12	G	SARAH BAIRD LINN	TH EXPLORATION LLC	1/8+	966	620	N/A	N/A	N/A	N/A	N/A	N/A	N/A	N/A	N/A	N/A	N/A	N/A
10*22666	9-11-12	G	JOSEPH W LINN JR AND TAMMY S LINN	TH EXPLORATION LLC	1/8+	968	230	N/A	N/A	N/A	N/A	N/A	N/A	N/A	N/A	N/A	N/A	N/A	N/A
										i									
					4.0		,			N/A		11/4	b1/A						
10*22771	9-11-12	G	KATHARINE B SILBAUGH AND DANIEL JURAYJ	TH EXPLORATION LLC	1/8+	970	24	N/A	N/A	N/A	N/A	N/A	N/A	N/A	N/A	N/A	N/A	N/A	N/A
																			' I
10*22855	0.11-12	۰	KIM O MAGHAN AND JAMES G MAGHAN	TH EXPLORATION LLC	1/8+	977	49	N/A	N/A	N/A	N/A	N/A	N/A	N/A	N/A	N/A	N/A	N/A	N/A
10 22855	511-12	<u> </u>																	
10*23024	9-11-12	G	KATHRYN A TAGGART AND EVERETT TAGGART JR	TH EXPLORATION LLC	1/8+	977	289	N/A	N/A	N/A	N/A	N/A	N/A	N/A	N/A	N/A	N/A	N/A	N/A
10*23059	9-11-12	G	GAIL W STEWART	TH EXPLORATION LLC	1/8+	977	287	N/A	N/A	N/A	N/A	N/A	N/A	N/A	N/A	N/A	N/A	N/A	N/A
																			-
			TOTAL DOUB ORD AND MEMBEL TO COME TO COME	TH EVELOPATION 11.5	1/8+	984	68	N/A	N/A	N/A	N/A	N/A	N/A	N/A	N/A	N/A	N/A	N/A	
10*23165	9-11-12	G	EDITH BOYD ORR AND WENDELL FRANKLIN ORR	TH EXPLORATION LLC	1/8+	704	- 00	N/A	11/A	n/A	11/4	nyn,	II/A	19/4	N/A	n/A	N/A	N/A	N/A
]		
10*23389	9-11-12	G	LEESA O THOMPSON	TH EXPLORATION LLC	1/8+	972	45	N/A	N/A	N/A	N/A	N/A	N/A	N/A	N/A	N/A	N/A	N/A	N/A
20 2000	1																		
10*23427	9-11-12	G	SANDY VINCENT AND STEVEN VINCENT	TH EXPLORATION LLC	1/8+	1008	307	N/A	N/A	N/A	N/A	N/A	N/A	N/A	N/A	N/A	N/A	N/A	N/A

Lease ID	Parcel	Tag	Grantor, Lessor, Etc.	Grantee, Lessee, Etc.	Royalty	Deed Bo	ook/Page	Assignment	Assignment	Assignment	Assignment	Assignment	Assignment	Assignment	Assignment	Assignment	Assignment	Assignment	Assignment
10*23652	9-11-12	G	KATHARINE ATWOOD AND MICHAEL GRITTON	TH EXPLORATION LLC	1/8+	1009	291	N/A	N/A	N/A	N/A	N/A	N/A	N/A	N/A	N/A	N/A	N/A	N/A
10*23686	9-11-12	G	RANDALL T ULLOM AND ROSALIE FERMO-ULLOM	TH EXPLORATION LLC	1/8+	1010	400	N/A	N/A	N/A	N/A	N/A	N/A	N/A	N/A	N/A	N/A	N/A	N/A
10*23687	9-11-12	G	ELIZABETH F BAIRD	TH EXPLORATION LLC	1/8+	1010	402	N/A	N/A	N/A	N/A	N/A	N/A	N/A	N/A	N/A	N/A	N/A	N/A
10*23688	9-11-12	G	MELISSA DUBOIS BAIRD	TH EXPLORATION LLC	1/8+	1010	404	N/A	N/A	N/A	N/A	N/A	N/A	N/A	N/A	N/A	N/A	N/A	N/A
10*23692	9-11-12	G	WILLIAM ATWOOD AND ELIZABETH ATWOOD	TH EXPLORATION LLC	1/8+	1010	408	N/A	N/A	N/A	N/A	N/A	N/A	N/A	N/A	N/A	N/A	N/A	N/A
10*23693	9-11-12	G	JOHN ATWOOD AND ANNETTE ATWOOD	TH EXPLORATION LLC	1/8+	1010	406	N/A	N/A	N/A	N/A	N/A	N/A	N/A	N/A	N/A	N/A	N/A	N/A
10*24222	9-11-12	G	SALVATION ARMY	TH EXPLORATION LLC	1/8+	1022	371	N/A	N/A	N/A	N/A	N/A	N/A	N/A	N/A	N/A	N/A	N/A	N/A
10*24282	9-11-12	G	CLARA OSBORNE DOUGLAS	TH EXPLORATION LLC	1/8+	1023	481	N/A	N/A	N/A	N/A	N/A	N/A	N/A	N/A	N/A	N/A	N/A	N/A
10*24296	9-11-12	G	KATHARINE D LINN	TH EXPLORATION LLC	1/8+	1023	522	N/A	N/A	N/A	N/A	N/A	N/A	N/A	N/A	N/A	N/A	N/A	N/A
10*24400	9-11-12	G	JANE W VARDY ET AL	TH EXPLORATION LLC	1/8+	1024	317	N/A	N/A	N/A	N/A	N/A	N/A	N/A	N/A	N/A	N/A	N/A	N/A
10*27947	9-11-12	G	STONE HILL MINERALS HOLDINGS LLC	TH EXPLORATION LLC	1/8+	1063	568	N/A	N/A	N/A	N/A	N/A	N/A	N/A	N/A	N/A	N/A	N/A	N/A

Lease ID	Parcel	Tag	Grantor, Lessor, Etc.	Grantee, Lessee, Etc.	Royalty	Deed Bo	ok/Page	Assignment	Assignment	Assignment	Assignment	Assignment	Assignment	Assignment	Assignment	Assignment	Assignment	Assignment	Assignment
10*47051.123.1	9-11-12	G	LLOYD G BAKER	TH EXPLORATION LLC	1/8+	865	389	N/A	N/A	N/A	N/A	N/A	N/A	N/A	N/A	N/A	N/A	N/A	N/A
														1					
		1																	
10*19621	9-14-1	н	MARY RUTH FROHNAPFEL	TH EXPLORATION LLC	1/8+	938	595	N/A	N/A	N/A	N/A	N/A	N/A	N/A	N/A	N/A	N/A	N/A	N/A
	ļ																		
10*19622	9-14-1	н	KENNETH D SIBURT JR AND LORI SIBURT	TH EXPLORATION LLC	1/8+	938	597	N/A	N/A	N/A	N/A	N/A	N/A	N/A	N/A	N/A	N/A	N/A	N/A
10*19623	9-14-1	н	SANDRA SIBURT FROWEN & GEORGE FROWEN	TH EXPLORATION LLC	1/8+	938	600	N/A	N/A	N/A	N/A	N/A	N/A	N/A	N/A	N/A	N/A	N/A	N/A
10*19627	9-14-1	н	RONALD S YOUNG	TH EXPLORATION LLC	1/8+	944	192	N/A	N/A	N/A	N/A	N/A	N/A	N/A	N/A	N/A	N/A	N/A	N/A
10*19655	9-14-1	н	CHESTNUT HOLDINGS INC	TH EXPLORATION LLC	1/8+	949	309	N/A	N/A	N/A	N/A	N/A	N/A	N/A	N/A	N/A	N/A	N/A	N/A
10*19678	9-14-1	н	WILLIAM O. JOBES	TH EXPLORATION LLC	1/8+	944	188	N/A	N/A	N/A	N/A	N/A	N/A	N/A	N/A	N/A	N/A	N/A	N/A
10*19679	9-14-1	н	DAVID A DARRAH SR AND ANITA SLOUGH-DARRAH	TH EXPLORATION LLC	1/8+	946	54	N/A	N/A	N/A	N/A	N/A	N/A	N/A	N/A	N/A	N/A	N/A	N/A
		1																	
10*19725	9-14-1	. н	MAMIE V ARNOLD	TH EXPLORATION LLC	1/8+	944	454	N/A	N/A	N/A	N/A	N/A	N/A	N/A	N/A	N/A	N/A	N/A	N/A
10*21213	9-14-1	н	JAMES B SIBURT AND DELILA D SIBURT	TH EXPLORATION LLC	1/8+	957	1077	N/A	N/A	N/A	N/A	N/A	N/A	N/A	N/A	N/A	N/A	N/A_	N/A
1						İ													
10*21214	9-14-1	<u> Н</u>	VICKI J CHERRY	TH EXPLORATION LLC	1/8+	949	139	N/A	N/A	N/A	N/A	N/A	N/A	N/A	N/A	N/A	N/A	N/A	N/A

Lease ID	Parcel	Tag	Grantor, Lessor, Etc.	Grantee, Lessee, Etc.	Royalty	Deed Bo	ook/Page	Assignment	Assignment	Assignment	Assignment	Assignment	Assignment	Assignment	Assignment	Assignment	Assignment	Assignment	Assignment
																			l l
10*21215	9-14-1	Н Н	ALAN K SIBURT ET UX	TH EXPLORATION LLC	1/8+	949	136	N/A	N/A	N/A	N/A	N/A	N/A	N/A	N/A	N/A	N/A	N/A	N/A
10*21216	9-14-1	н	RODNEY L SIBURT	TH EXPLORATION LLC	1/8+	949	142	N/A	N/A	N/A	N/A	N/A	N/A	N/A	N/A	N/A	N/A	N/A	N/A
1																			1
10*21559	9-14-1	н	GUY L BUZZARD TRUSTEE THE GUY L BUZZARD 2017 IRREVOCABLE TRUST	TH EXPLORATION LLC	1/8+	957	388	N/A	N/A	N/A	N/A	N/A	N/A	N/A	N/A	N/A	N/A	N/A	N/A
10 21355	5141	"	The state of the s	THE ENGLISH SEC	2,0.	<u> </u>				170			liva .	198				.,,,	
10*22464	9-14-1	н	DONNA KYLE	TH EXPLORATION LLC	1/8+	964	470	N/A	N/A	N/A	N/A	N/A	N/A	N/A	N/A	N/A	N/A	N/A	N/A
10*22465	9-14-1	н	LOIS KURPIL FKA LOIS HERCULES	TH EXPLORATION LLC	1/8+	964	472	N/A	N/A	N/A	N/A	N/A	N/A	N/A	N/A	N/A	N/A	N/A	N/A
																			1
	ŀ						l i												1
1																			
10*22466	9-14-1	н	JUDITH MAY CONNER	TH EXPLORATION LLC	1/8+	964	468	N/A	N/A	N/A	N/A	N/A	N/A	N/A	N/A	N/A	N/A	N/A_	N/A
																			1 1
10*22516	9-14-1	н	SHARON RUSSELL	TH EXPLORATION LLC	1/8+	964	464	N/A	N/A	N/A	N/A	N/A	N/A	N/A	N/A	N/A	N/A	N/A	N/A
																			i i
10*22518	9-14-1		GEORGE EDWARDS	TH EXPLORATION LLC	1/8+	964	466	N/A	N/A	N/A	N/A	N/A	N/A	N/A	N/A	N/A	N/A	N/A	N/A
10 22310	7.44	T."	CLONGE ED TRAINS	III Dia Islamon III	2,0				14/1			.,,,,		.,,,					
10*22856	9-14-1	н	CHARLES W MILLER AND ESTHER JEAN MILLER	TH EXPLORATION LLC	1/8+	977	51	N/A	N/A	N/A	N/A	N/A	N/A	N/A	N/A	N/A	N/A	N/A	N/A
10*23435	9-14-1	н	LLOYD C. ARNOLD & JUDITH C. ARNOLD	TH EXPLORATION LLC	1/8+	1008	301	N/A	N/A	N/A	N/A	N/A	N/A	N/A	N/A	N/A	N/A	N/A	N/A
																Chesapeake Appalachia			
												,				LLC to Statoil USA Onshore Properties Inc:	Statoil USA Onshore Properties Inc to Chevron	LLC to Chevron USA Inc:	Exploration LLC: AB
10*15604	9-11-13		HAYHURST COMPANY A FLORIDA PARTNERSHIP	CHESAPEAKE APPALACHIA LLC	1/8+	724	8	N/A	N/A	N/A	N/A	N/A	N/A	N/A	N/A	AB 25/582	USA Inc: AB 30/427	AB 30/461	36/148

STATE OF WEST VIRGINIA
COUNTY OF MARSHALL

ASSIGNMENT AND CONVEYANCE

THIS ASSIGNMENT AND CONVEYANCE (the "Assignment") is made and entered into this 18th day of May, 2018, and made effective December 12, 2017 (the "Effective Date"), by and between AMERICAN PETROLEUM PARTNERS OPERATING, LLC, (hereinafter "Assignor") and TH EXPLORATION, LLC (hereinafter "Assignee") pursuant to the terms of that certain Acreage Trade Agreement between the Assignor and the Assignee dated December 12, 2017 (the "Acreage Trade Agreement"). Capitalized terms used but not defined herein and defined in the Acreage Trade Agreement shall have the meanings given to such terms in the Acreage Trade Agreement.

WITNESSETH:

WHEREAS, Assignor desires to assign, set over, and transfer to Assignee all of Assignor's right, title, and interest in and to those certain Oil and Gas Leases situated in Marshall County, West Virginia, as described in Exhibit "A"; attached hereto and made a part hereof (hereinafter the "Leases"); and

WHEREAS, Assignor desires to assign, set over, and transfer to Assignee all of Assignor's right; title, and interest in and to the Leases as described below.

NOW, THEREFORE, for good and valuable consideration, the receipt and sufficiency of which are hereby acknowledged, and subject to the limited warranties, restrictions and conditions hereinafter mentioned, the parties hereto, intending to be legally bound, do covenant and agree as follows:

Assignment. Assignor does hereby grant, bargain, sell, convey deliver, assign, set over and transfer, as of the Effective Date, to Assignee, its respective successors and assigns, forever, all of Assignor's right, title and interest in and to the Leases, and the lands covered thereby, together with all rights incident thereto and appurtenances thereon.

TO HAVE AND TO HOLD such right, title and interest in and to the Leases unto Assignee or its designee, and their respective successors and assigns, forever, in accordance with the provisions of this Assignment.

2. <u>Special Warranty</u>. Assignor represents and warrants that Assignor has not conveyed or otherwise encumbered (other than Permitted Encumbrances) its interest in the

RECEIVED
Office of Oil and Gas

MAR 1 1 2021

WV Department of Environmental Protection

Marshall County
Jan Pest, Clerk
Instrument 1440860
05/25/2018 @ 02:36:09 PM
ASSIGNMENTS
Book 42 @ Page 109
Pages Recorded 9
Recording Cost \$ 15.00

WY-AGIR-0009

THE LANT STRUCTURE STRUCTS FOR THE BASE LASS CANDESPERENCE PROTECTS FOR THE BASE LASS CONTRACT FOR THE

STATE OF WEST VIRGINIA § §
COUNTY OF MARSHALL §

to Pesi MARGHALL County 12:43:01 PM Instrument No 140:876 Date Pesordes 95/20/2016 Bocument Type ASI Pages Recordes 20 Book-Page 36-148 Recording Fee 920.00 Additional \$8.00

ASSIGNMENT AND CONVEYANCE

THIS ASSIGNMENT AND CONVEYANCE (the "Assignment") is made and entered into this 17th day of May, 2016 (the "Effective Date"), by and between CHEVRON U.S.A. INC. (hereinafter "Assignor") and TH EXPLORATION, LLC (hereinafter "Assignee") pursuant to the terms of that certain Acreage Trade Agreement between the Assignor and the Assignee dated May 2, 2016 (the "Acreage Trade Agreement"). Capitalized terms used but not defined herein and defined in the Acreage Trade Agreement shall have the meanings given to such terms in the Acreage Trade Agreement.

WITNESSETH:

WHEREAS, Assignor desires to assign, set over, and transfer to Assignee all of Assignor's right, title, and interest in and to those certain Oil and Gas Leases situated in Marshall County, West Virginia, as described in Exhibit "A", and as depicted in Exhibits "A-1" and "A-2", attached hereto and made a part hereof (hereinafter the "Leases"); and

WHEREAS, Assignor desires to assign, set over, and transfer to Assignee all of Assignor's right, title, and interest in and to the Leases as described below.

NOW, THEREFORE, for good and valuable consideration, the receipt and sufficiency of which are hereby acknowledged, and subject to the limited warranties, restrictions and conditions hereinafter mentioned, the parties hereto, intending to be legally bound, do covenant and agree as follows:

I. Assignment. Assignor does hereby grant, bargain, sell, convey, deliver, assign, set over and transfer, as of the Effective Date, to Assignee, its respective successors and assigns, forever, all of Assignor's right, title and interest in and to the Leases, and the lands covered thereby, together with all rights incident thereto and appurtenances thereon, except that Assignor accepts and reserves from this Assignment the Chevron ORRI previously conveyed to Assignor and as described in that certain Memorandum of Assignment of Oil and Gas Lease Interests dated November 6, 2012 by and between Cornell Holdings Incorporated and Chevron U.S.A. Inc., which is recorded at Book 0028, Page 0239 in the Office of the County Clerk of Marshall County, West Virginia.

TO HAVE AND TO HOLD such right, title and interest in and to the Leases unto Assignee or its designee, and their respective successors and assigns, forever, in accordance with the provisions of this Assignment.

2. Special Warranty. Assignor represents and warrants that Assignor has not conveyed or otherwise encumbered (other than Permitted Encumbrances) its interest in the Conveyed Interests since the time that Assignor obtained its interests in the Leases. Assignor does covenant, promise and agree, to and with the Assignee, its respective successors and assigns, to forever specially warrant and defend the title to the Leases or portions thereof included under this Assignment, unto the Assignee and its respective successors and assigns, against the lawful claims of Assignor, and all persons claiming, or to claim, the same or any part thereof, by, through or under Assignor.

RECEIVED Office of Oil and Gas

MAR 1 1 2021

ASSIGNMENT AND BILL OF SALE

This ASSIGNMENT AND BILL OF SALE (this "Assignment") dated as of December 1, 2020 (the "Execution Date"), is made by and between EQT PRODUCTION COMPANY, a Pennsylvania corporation, with an address at 625 Liberty Avenue, Suite 1700, Pittsburgh, Pennsylvania 15222 ("EQI"), and TH EXPLORATION, LLC, a Texas limited liability company, with an address at 1320 S. University Drive, Suite 500, Fort Worth, Texas 76107 ("TH") pursuant to the terms of that certain Acreage Trade Agreement by and among EQT, TH and TH Exploration II, LLC ("TH II"), dated July 8, 2020 (the "Agreement"). EQT and TH may be referred to herein together as the "Parties", and each individually as a "Party".

RECITALS

WHEREAS, EQT desires to transfer, convey and assign to TH certain of EQT's oil and gas leasehold interests located in Marshall County, West Virginia set forth on Exhibit A attached hereto and incorporated herein ("EQT Leases") in accordance with this Assignment and the Agreement; and

WHEREAS, TH desires to receive from EQT, all of EQT's right, title and interest in and to the EQT Leases in accordance with this Assignment and the Agreement.

NOW, THEREFORE, for and in consideration of the mutual promises contained herein and in the Agreement, the benefits to be derived by each Party hereunder and under the Agreement, and other good and valuable consideration, the receipt and sufficiency of which are hereby acknowledged, the Parties hereby agree as follows:

ARTICLE I DEFINED TERMS

1.1 Definitions. Capitalized terms used herein and not otherwise defined throughout this Assignment shall have the meanings given such terms in the Agreement.

ARTICLE II ASSIGNMENT OF ASSETS

- 2.1 Assignment. Subject to the terms and conditions of this Assignment and the Agreement, EQT does hereby assign, convey and transfer to TH all of the right, title and interest of EQT in and to the following (collectively for purposes of this Assignment, the "EQT Assets"):
- (a) Subject to the conveyance of the Wells Assets from EQT to TH II as described in the Agreement, the EQT Leases and appurtenances thereto (including rights of access and to install facilities), all Hydrocarbons within, produced from, derived from, or sold from the EQT Leases (and all proceeds related thereto), on and after the Valuation Date, and all Surface Contracts including but not limited to those set forth on Exhibit B attached hereto and incorporated herein (the "EQT Surface Contracts") related to the EQT Leases and such Hydrocarbons; and
- (b) Copies of deeds, files and all other ownership information directly related to the acquisition, operations and maintenance of the EQT Leases, lease files for the EQT Leases

ŝ

RECEIVED
Office of Oil and Gas

MAR 1 1 2021



March 5, 2021

WV Department of Environmental Protection Office of Oil & Gas 601 57th Street, SE Charleston, WV 25304 Attention: Wade Stansberry

RE: Keith Stern N-5HM

Subject: Marshall County Route 74/3 and Route 21 Road Crossing Letter

Dear Wade:

Tug Hill Operating, LLC (THO) hereby submits this letter as confirmation that THO has obtained the right to drill, extract and produce the minerals under Marshall County Route 74/3 and Route 21 in the area reflected on the Keith Stern N-5HM well plat. THO has conducted a full title search in the relevant Court House to confirm its ownership under said County Routes and is not currently aware of any recorded document that would suggest an ownership other than THO.

If your office has any questions or concerns regarding the contents of this letter, please do not hesitate to contact me directly at 304-376-0111, or by email at amorris@tug-hillop.com.

Sincerely,

Amy L. Morris

any sloves

Permitting Specialist - Appalachia

RECEIVED Office of Oil and Gas

MAR 1 1 2021

API No. 47- 051 -

WW-6AC (1/12)

Date of Notice Certification: 03/05/2021

STATE OF WEST VIRGINIA DEPARTMENT OF ENVIRONMENTAL PROTECTION, OFFICE OF OIL AND GAS **NOTICE CERTIFICATION**

		C	perator's	Well No. Keith	Stern N-5HM
		V	Vell Pad N	Name: Keith Ste	ern
Notice has b	oeen given:				
	ne provisions in West Virginia Code §	22-6A, the Operator has provide	led the rec	juired parties w	ith the Notice Forms listed
	tract of land as follows:	-	N	500 074 00	
State:	West Virginia		Easting:	526,371.68	
County:	Marshall	Public Road Acces	Northing:	4,402,814.66 Fish Creek Road	(CP 74)
District:	Meade Glen Easton 7.5'	Generally used fari		TH Exploration, L	
Quadrangle: Watershed:	Fish Creek (HUC 10)	Generally used fair	ii iiaiiie.	TTT Exploration, E	
watersheu.	TISH Cleek (FICC 10)				
prescribed by it has provide information re of giving the requirements Virginia Code	West Virginia Code § 22-6A-7(b), e the secretary, shall be verified and shed the owners of the surface describe equired by subsections (b) and (c), sec surface owner notice of entry to sur of subsection (b), section sixteen of e § 22-6A-11(b), the applicant shall te have been completed by the applicant	all contain the following informed in subdivisions (1), (2) and stion sixteen of this article; (ii) wey pursuant to subsection (a) this article were waived in winder proof of and certify to the	mation: (14), substitution that the rection to the	4) A certification (b), section (b), section (c), section (d), section	on from the operator that (intion ten of this article, the deemed satisfied as a result cle six-a; or (iii) the notice wher; and Pursuant to Wes
	West Virginia Code § 22-6A, the Operator has properly served the required		s Notice C	ertification	The second secon
*PLEASE CHE	ECK ALL THAT APPLY				OOG OFFICE USE ONLY
☐ 1. NO	TICE OF SEISMIC ACTIVITY or	■ NOTICE NOT REQUIRE SEISMIC ACTIVITY WAS			RECEIVED/ NOT REQUIRED
■ 2. NO	ΓΙCE OF ENTRY FOR PLAT SURVI	EY or D NO PLAT SURVE	Y WAS CO	ONDUCTED	□ RECEIVED
□ 3. NO		■ NOTICE NOT REQUIRE NOTICE OF ENTRY FOR PI WAS CONDUCTED or			☐ RECEIVED/ NOT REQUIRED
		☐ WRITTEN WAIVER BY (PLEASE ATTACH)	Y SURFA	CE OWNER	
■ 4. NO	ΓICE OF PLANNED OPERATION				☐ RECEIVED
■ 5. PUE	BLIC NOTICE		~~~	FIVED _	☐ RECEIVED
■ 6. NO	TICE OF APPLICATION		Office of	EIVED Oil and Gas 1 1 2021	RECEIVED
D			••	partment of	

Required Attachments:

W Department of Protection

The Operator shall attach to this Notice Certification Form all Notice Forms and Certifications of Notice that have been provided to the required parties and/or any associated written waivers. For the Public Notice, the operator shall attach a copy of the Class II Legal Advertisement with publication date verification or the associated Affidavit of Publication. The attached Notice Forms and Certifications of Notice shall serve as proof that the required parties have been noticed as required under West Virginia Code § 22-6A. Pursuant to West Virginia Code § 22-6A-11(b), the Certification of Notice to the person may be made by affidavit of personal service, the return receipt card or other postal receipt for certified mailing.

WW-6AC (1/12)

Certification	of Notice is	hereby	given:
---------------	--------------	--------	--------

above, to the resignature confirming this Notice Cobtaining the in	at as required under West Virginia Cod equired parties through personal service mation. I certify under penalty of law the Certification and all attachments, and	le § 22-6A, I have so e, by registered mail nat I have personally that based on my in is true, accurate and	the notice requirements within West Virginia Code § 22- erved the attached copies of the Notice Forms, identified or by any method of delivery that requires a receipt or examined and am familiar with the information submitted nquiry of those individuals immediately responsible for d complete. I am aware that there are significant penalties onment.
Well Operator:	Tug Hill Operating, LLC	Address:	380 Southpointe Boulevard, Plaza II, Suite 200
By:	Amy L. Morris MILKHOULL		Canonsburg, PA 15317
Its:	Permitting Specialist - Appalachia Region	Facsimile:	724-338-2030
Telephone:	724-749-8388	Email:	amorris@tug-hillop.com
My com Co	NOTARY SEAL swealth of Pennsylvania - Notary Seal sanne Deliere, Notary Public Washington County mission expires January 15, 2025 ommission number 1382332 Pennsylvania Association of Notaries	Subscribed and swo	orn before me this 5th day of March 2021 Wotary Public prices 1/15/2025

Oil and Gas Privacy Notice:

The Office of Oil and Gas processes your personal information, such as name, address and telephone number, as part of our regulatory duties. Your personal information may be disclosed to other State agencies or third parties in the normal course of business or as needed to comply with statutory or regulatory requirements, including Freedom of Information Act requests. Our office will appropriately secure your personal information. If you have any questions about our use or your personal information, please contact DEP's Chief Privacy Officer at deprivacyofficer@wv.gov.

RECEIVED Office of Oil and Gas

MAR 1 1 2021

WW-6A (9-13) API NO. 47-051 - 0237k
OPERATOR WELL NO. see attached list
Well Pad Name: Keith Stern

STATE OF WEST VIRGINIA DEPARTMENT OF ENVIRONMENTAL PROTECTION, OFFICE OF OIL AND GAS NOTICE OF APPLICATION

Notice Time Requirement: notice shall be provided no later than the filing date of permit application. Date of Notice: 2/24/2021 Date Permit Application Filed: 2/25/2021 Notice of: ☐ CERTIFICATE OF APPROVAL FOR THE PERMIT FOR ANY CONSTRUCTION OF AN IMPOUNDMENT OR PIT WELL WORK Delivery method pursuant to West Virginia Code § 22-6A-10(b) REGISTERED ✓ METHOD OF DELIVERY THAT REQUIRES A ☐ PERSONAL RECEIPT OR SIGNATURE CONFIRMATION **SERVICE** MAIL Pursuant to W. Va. Code § 22-6A-10(b) no later than the filing date of the application, the applicant for a permit for any well work or for a certificate of approval for the construction of an impoundment or pit as required by this article shall deliver, by personal service or by registered mail or by any method of delivery that requires a receipt or signature confirmation, copies of the application, the erosion and sediment control plan required by section seven of this article, and the well plat to each of the following persons: (1) The owners of record of the surface of the tract on which the well is or is proposed to be located; (2) The owners of record of the surface tract or tracts overlying the oil and gas leasehold being developed by the proposed well work, if the surface tract is to be used for roads or other land disturbance as described in the erosion and sediment control plan submitted pursuant to subsection (c), section seven of this article; (3) The coal owner, operator or lessee, in the event the tract of land on which the well proposed to be drilled is located [sic] is known to be underlain by one or more coal seams; (4) The owners of record of the surface tract or tracts overlying the oil and gas leasehold being developed by the proposed well work, if the surface tract is to be used for the placement, construction, enlargement, alteration, repair, removal or abandonment of any impoundment or pit as described in section nine of this article; (5) Any surface owner or water purveyor who is known to the applicant to have a water well, spring or water supply source located within one thousand five hundred feet of the center of the well pad which is used to provide water for consumption by humans or domestic animals; and (6) The operator of any natural gas storage field within which the proposed well work activity is to take place. (c)(1) If more than three tenants in common or other co-owners of interests described in subsection (b) of this section hold interests in the lands, the applicant may serve the documents required upon the person described in the records of the sheriff required to be maintained pursuant to section eight, article one, chapter eleven-a of this code. (2) Notwithstanding any provision of this article to the contrary, notice to a lien holder is not notice to a landowner, unless the lien holder is the landowner. W. Va. Code R. § 35-8-5.7.a requires, in part, that the operator shall also provide the Well Site Safety Plan ("WSSP") to the surface owner and any water purveyor or surface owner subject to notice and water testing as provided in section 15 of this rule. ☐ Application Notice ☐ WSSP Notice ☐ E&S Plan Notice ☐ Well Plat Notice is hereby provided to: ☑ SURFACE OWNER(s) M COAL OWNER OR LESSEE Name: CONSOL Energy, Inc. Attn: Casey Saunders Name: TH Exploration, LLC (Access Road and Well Pad) Address: 380 Southpointe Boulevard, Plaza II, Suite 200 Address: 1000 CONSOL Energy Drive Canonsburg, PA 15318 Canonsburg, PA 15317 Name: ☐ COAL OPERATOR Address: Name: Address: ☐ SURFACE OWNER(s) (Road and/or Other Disturbance) ☑ SURFACE OWNER OF WATER WELL Office of Oil and Gas Name: Address: AND/OR WATER PURVEYOR(s) Name: *See attached list MAR 1 1 2021 Name: Address: WV Department of OPERATOR OF ANY NATURAL GAS STORAGE FIELD Address: ☐ SURFACE OWNER(s) (Impoundments or Pits) Name: Name: Address: Address: *Please attach additional forms if necessary

WW-6A (8-13)

API NO. 47-051 OPERATOR WELL NO. see attached list

Well Pad Name: Keith Stem

Notice is hereby given:

Pursuant to West Virginia Code § 22-6A-10(b), notice is hereby given that the undersigned well operator has applied for a permit for well work or for a certificate of approval for the construction of an impoundment or pit.

This Notice Shall Include:

Pursuant to W. Va. Code § 22-6A-10(b), this notice shall include: (1) copies of the application; (2) the erosion and sediment control plan required by section seven of this article; and (3) the well plat.

Pursuant to W. Va. Code § 22-6A-10(f), this notice shall include: (1) a statement of the time limits for filing written comments; (2) who may file written comments; (3) the name and address of the secretary for the purpose of filing the comments and obtaining additional information; and (4) a statement that the persons may request, at the time of submitting written comments, notice of the permit decision and a list of persons qualified to test water.

Pursuant to W. Va. Code R, § 35-8-5.7.a, the operator shall provide the Well Site Safety Plan to the surface owner and any water purveyor or surface owner subject to notice and water testing as provided in section 15 of this rule.

Pursuant to W. Va. Code R. § 35-8-15.2.c, this notice shall: (1) contain a statement of the surface owner's and water purveyor's right to request sampling and analysis; (2) advise the surface owner and water purveyor of the rebuttable presumption for contamination or deprivation of a fresh water source or supply; advise the surface owner and water purveyor that refusal to allow the operator to conduct a pre-drilling water well test constitutes a method to rebut the presumption of liability; (3) advise the surface owner and water purveyor of his or her independent right to sample and analyze any water supply at his or her own expense; advise the surface owner and water purveyor whether or not the operator will utilize an independent laboratory to analyze any sample; and (4) advise the surface owner and or water purveyor that he or she can obtain from the Chief a list of water testing laboratories in the subject area capable of and qualified to test water supplies in accordance with standard acceptable methods.

Additional information related to horizontal drilling may be obtained from the Secretary, at the WV Department of Environmental Environmental Case Protection headquarters, located at 601 57th Street, SE, Charleston, WV 25304 (304-926-0450) or by visiting www.dep.wwigev/et-pilland-case and-gas/pages/default.aspx. MAR 1 1 2021

Well Location Restrictions

Pursuant to W. Va. Code § 22-6A-12, Wells may not be drilled within two hundred fifty feet measured horizontally from water well or developed spring used for human or demostic spring used for human or demostic spring. water well or developed spring used for human or domestic animal consumption. The center of well pads may not be located within six hundred twenty-five feet of an occupied dwelling structure, or a building two thousand five hundred square feet or larger used to house or shelter dairy cattle or poultry husbandry. This limitation is applicable to those wells, developed springs, dwellings or agricultural buildings that existed on the date a notice to the surface owner of planned entry for surveying or staking as provided in section ten of this article or a notice of intent to drill a horizontal well as provided in subsection (b), section sixteen of this article was provided, whichever occurs first, and to any dwelling under construction prior to that date. This limitation may be waived by written consent of the surface owner transmitted to the department and recorded in the real property records maintained by the clerk of the county commission for the county in which such property is located. Furthermore, the well operator may be granted a variance by the secretary from these distance restrictions upon submission of a plan which identifies the sufficient measures, facilities or practices to be employed during well site construction, drilling and operations. The variance, if granted, shall include terms and conditions the department requires to ensure the safety and protection of affected persons and property. The terms and conditions may include insurance, bonding and indemnification, as well as technical requirements. (b) No well pad may be prepared or well drilled within one hundred feet measured horizontally from any perennial stream, natural or artificial lake, pond or reservoir, or a wetland, or within three hundred feet of a naturally reproducing trout stream. No well pad may be located within one thousand feet of a surface or ground water intake of a public water supply. The distance from the public water supply as identified by the department shall be measured as follows: (1) For a surface water intake on a lake or reservoir, the distance shall be measured from the boundary of the lake or reservoir. (2) For a surface water intake on a flowing stream, the distance shall be measured from a semicircular radius extending upstream of the surface water intake. (3) For a groundwater source, the distance shall be measured from the wellhead or spring. The department may, in its discretion, waive these distance restrictions upon submission of a plan identifying sufficient measures, facilities or practices to be employed during well site construction, drilling and operations to protect the waters of the state. A waiver, if granted, shall impose any permit conditions as the secretary considers necessary. (c) Notwithstanding the foregoing provisions of this section, nothing contained in this section prevents an operator from conducting the activities permitted or authorized by a Clean Water Act Section 404 permit or other approval from the United States Army Corps of Engineers within any waters of the state or within the restricted areas referenced in this section. (d) The well location restrictions set forth in this section shall not apply to any well on a multiple well pad if at least one of the wells was permitted prior to the effective date of this article. (e) The secretary shall, by December 31, 2012, report to the Legislature on the noise, light, dust and volatile organic compounds generated by the drilling of horizontal wells as they relate to the well location restrictions regarding occupied dwelling structures pursuant to this section. Upon a finding, if any, by the secretary that the well location restrictions regarding occupied dwelling structures are inadequate or otherwise require alteration to address the items.

API NO. 47-051 - 023 (6

OPERATOR WELL NO. see attached list

Well Pad Name: Keith Stern

examined in the study required by this subsection, the secretary shall have the authority to propose for promulgation legislative rules establishing guidelines and procedures regarding reasonable levels of noise, light, dust and volatile organic compounds relating to drilling horizontal wells, including reasonable means of mitigating such factors, if necessary.

Water Well Testing:

Pursuant to West Virginia Code § 22-6A-10(d), notification shall be made, with respect to surface landowners identified in subsection (b) or water purveyors identified in subdivision (5), subsection (b) of this section, of the opportunity for testing their water well. The operator shall provide an analysis to such surface landowner or water purveyor at their request.

Water Testing Laboratories:

Pursuant to West Virginia Code § 22-6A-10(i), persons entitled to notice pursuant to subsection (b) of this section may contact the department to ascertain the names and locations of water testing laboratories in the subject area capable and qualified to test water supplies in accordance with standard accepted methods. In compiling that list of names the department shall consult with the state Bureau for Public Health and local health departments. A surface owner and water purveyor has an independent right to sample and analyze any water supply at his or her own expense. The laboratory utilized by the operator shall be approved by the agency as being certified and capable of performing sample analyses in accordance with this section.

Rebuttable Presumption for Contamination or Deprivation of a Fresh Water Source or Supply:

W. Va. Code § 22-6A-18 requires that (b) unless rebutted by one of the defenses established in subsection (c) of this section, in any action for contamination or deprivation of a fresh water source or supply within one thousand five hundred feet of the center of the well pad for horizontal well, there is a rebuttable presumption that the drilling and the oil or gas well or either was the proximate cause of the contamination or deprivation of the fresh water source or supply. (c) In order to rebut the presumption of liability established in subsection (b) of this section, the operator must prove by a preponderance of the evidence one of the following defenses: (1) The pollution existed prior to the drilling or alteration activity as determined by a predrilling or prealteration water well test. (2) The landowner or water purveyor refused to allow the operator access to the property to conduct a predrilling or prealteration water well test. (3) The water supply is not within one thousand five hundred feet of the well. (4) The pollution occurred more than six months after completion of drilling or alteration activities. (5) The pollution occurred as the result of some cause other than the drilling or alteration activity. (d) Any operator electing to preserve its defenses under subdivision (1), subsection (c) of this section shall retain the services of an independent certified laboratory to conduct the predrilling or prealteration water well test. A copy of the results of the test shall be submitted to the department and the surface owner or water purveyor in a manner prescribed by the secretary. (e) Any operator shall replace the water supply of an owner of interest in real property who obtains all or part of that owner's supply of water for domestic, agricultural, industrial or other legitimate use from an underground or surface source with a comparable water supply where the secretary determines that the water supply has been affected by contamination, diminution or interruption proximately caused by the oil or gas operation, unless waived in writing by that owner. (f) The secretary may order the operator conducting the oil or gas operation to: (1) Provide an emergency drinking water supply within twenty-four hours; (2) Provide temporary water supply within seventy-two hours; (3) Within thirty days begin activities to establish a permanent water supply or submit a proposal to the secretary outlining the measures and timetables to be used in establishing a permanent supply. The total time in providing a permanent water supply may not exceed two years. If the operator demonstrates that providing a permanent replacement water supply cannot be completed within two years, the secretary may extend the time frame on case-by-case basis; and (4) Pay all reasonable costs incurred by the real property owner in securing a water supply. (g) A person as described in subsection (b) of this section aggrieved under the provisions of subsections (b), (e) or (f) of this section may seek relief in court... (i) Notwithstanding the denial of the operator of responsibility for the damage to the real property owner's water supply or the status of any appeal on determination of liability for the damage to the real property owner's water supply, the operator may not discontinue providing the required water service until authorized to do so by the secretary or a court of competent jurisdiction.

Written Comment:

Pursuant to West Virginia Code § 22-6A-11(a), all persons described in subsection (b), section ten of this article may file written comments with the secretary as to the location or construction of the applicant's proposed well work within thirty days after the application is filed with the secretary. All persons described in West Virginia Code § 22-6A-10(b) may file written comments as to the location or construction of the applicant's proposed well work to the Secretary at:

Chief, Office of Oil and Gas

Chief, Office of Oil and Gas
Department of Environmental Protection
601 57th St. SE
Charleston, WV 25304
(304) 926-0450

MAR 1 1 2021

WW Department of Environmental Protection

Such persons may request, at the time of submitting written comments, notice of the permit decision and a list of persons qualified to test water. NOTE: YOU ARE NOT REQUIRED TO FILE ANY COMMENT.

WW-6A (8-13) API NO. 47-051 - 02376

OPERATOR WELL NO. see attached list

Well Pad Name: Keith Stern

Time Limits and Methods for Filing Comments.

The law requires these materials to be served on or before the date the operator files its Application. You have THIRTY (30) DAYS after the filing date to file your comments. Comments must be filed in person or received in the mail by the Chief's office by the time stated above. You may call the Chief's office to be sure of the date. Check with your postmaster to ensure adequate delivery time or to arrange special expedited handling. If you have been contacted by the well operator and you have signed a "voluntary statement of no objection" to the planned work described in these materials, then the permit may be issued at any time.

Pursuant to West Virginia Code § 22-6A-11(c)(2), Any objections of the affected coal operators and coal seam owners and lessees shall be addressed through the processes and procedures that exist under sections fifteen, seventeen and forty, article six of this chapter, as applicable and as incorporated into this article by section five of this article. The written comments filed by the parties entitled to notice under subdivisions (1), (2), (4), (5) and (6), subsection (b), section ten of this article shall be considered by the secretary in the permit issuance process, but the parties are not entitled to participate in the processes and proceedings that exist under sections fifteen, seventeen or forty, article six of this chapter, as applicable and as incorporated into this article by section five of this article.

Comment Requirements

Your comments must be in writing and include your name, address and telephone number, the well operator's name and well number and the approximate location of the proposed well site including district and county from the application. You may add other documents, such as sketches, maps or photographs to support your comments.

Disclaimer: All comments received will be placed on our web site http://www.dep.wv.gov/oil-and-gas/Horizontal-Permits/Pages/default.aspx and the applicant will automatically be forwarded an email notice that such comments have been submitted. The applicant will be expected to provide a response to comments submitted by any surface owner, water purveyor or natural gas storage operator noticed within the application.

Permit Denial or Condition

The Chief has the power to deny or condition a well work permit. Pursuant to West Virginia Code § 22-6A-8(d), the permit may not be issued or be conditioned, including conditions with respect to the location of the well and access roads prior to issuance if the director determines that:

- (1) The proposed well work will constitute a hazard to the safety of persons;
- (2) The plan for soil erosion and sediment control is not adequate or effective;
- (3) Damage would occur to publicly owned lands or resources; or
- (4) The proposed well work fails to protect fresh water sources or supplies.

A permit may also be denied under West Virginia Code § 22-6A-7(k), the secretary shall deny the issuance of a permit if the secretary determines that the applicant has committed a substantial violation of a previously issued permit for a horizontal well, including the applicable erosion and sediment control plan associated with the previously issued permit, or a substantial violation of one or more of the rules promulgated under this article, and in each instance has failed to abate or seek review of the violation within the time prescribed by the secretary pursuant to the provisions of subdivisions (1) and (2), subsection (a), section five of this article and the rules promulgated hereunder, which time may not be unreasonable.

Pursuant to West Virginia Code § 22-6A-10(g), any person entitled to submit written comments to the secretary pursuant to subsection (a), section eleven of this article, shall also be entitled to receive from the secretary a copy of the permit as issued or a copy of the order modifying or denying the permit if the person requests receipt of them as a part of the written comments submitted concerning the permit application. Such persons may request, at the time of submitting written comments, notice of the permit decision and a list of persons qualified to test water.

Office of Oil and Gas

MAR 1 1 2021

WV Department of Environmental Protection

WW-6A (8-13)

API NO. 47-051 OPERATOR WELL NO. see attached list Well Pad Name: Keith Stern

Notice is hereby given by:

Well Operator: Tug Hill Operating, LLC

Telephone: 724-749-8388

Email: amiller@tug-hillop.com

Address: 380 Southpointe Boulevard, Plaza II, Suite 200

Canonsburg, PA 15317

Facsimile: 724-338-2030

Oil and Gas Privacy Notice:

The Office of Oil and Gas processes your personal information, such as name, address and telephone number, as part of our regulatory duties. Your personal information may be disclosed to other State agencies or third parties in the normal course of business or as needed to comply with statutory or regulatory requirements, including Freedom of Information Act requests. Our office will appropriately secure your personal information. If you have any questions about our use or your personal information, please contact DEP's Chief Privacy Officer at depprivacyofficer@wv.gov.

Commonwealth of Pennsylvania - Notary Seal Susanne Deliere, Notary Public **Washington County** My commission expires January 15, 2025 Commission number 1382332

Member, Pennsylvania Association of Notaries

Subscribed and sworn before me this 23 day of Me Susanne Suliere

Notary Public

My Commission Expires

RECEIVED Office of Oil and Gas MAR 1 1 2021 WV Department of Environmental Protection

Exhibit WW-6A

Supplement Pg. 1A

Tug Hill Operating, LLC 380 Southpointe Blvd, Suite 200 Cannonsburg, PA 15137

Residences within Two-Thousand Feet (2,000')

Well:

KEITH STERN N – 5HM

District:

Meade (House #'s 1-5)

State:

WV

There are five (5) residences, no businesses, no churches, no schools or no emergency facilities within two-thousand feet (2,000') of the above referenced well location.

House 1 TM 14 Pcl. 20 William K. Stern, Et Ux Phone: 304-843-1478 (Per Address – Keith, Betty & Ginger Sue Stern) Physical Address: 14912 Fish Creek Rd. Glen Easton, WV 26039 Tax Address: Same	House 2 TM 14 Pcl. 20.1 William K. Stern, Et Ux Phone: 304-843-1478 (Per Address – Keith, Betty & Ginger Sue Stern) Physical Address: 15056 Fish Creek Rd. Glen Easton, WV 26039 Tax Address: 14912 Fish Creek Rd.	House 3 TM 14 Pcl. 21 Eleanore M. Fox Est. Phone: 304-845-6016 (Per Tax Address – Thomas Fox) Physical Address: None Found – Appears to be an old home. Tax Address: 100 Lynn Camp Ln.
Same	Glen Easton, WV 26039	Glen Easton, WV 26039-9707
House 4 TM 14 Pcl. 27 Patrick J. Shellhase Phone: 304-845-0742; 304-810-0258 Physical Address: 593 Crow Dr. Glen Easton, WV 26039 Tax Address: 2300 7 th St. Moundsville, WV 26041	House 5 TM 14 Pcl. 25 Patricia A. Dugas Phone: None Found Physical Address: 681 Crow Dr. Glen Easton, WV 26039 Tax Address: Same	

Office of Oil and Gas

MAR 1 1 2021

WW Department of Environmental Protection

WW-6A Notice of Application Well Number Attachment

Keith Stern N-1HM

Keith Stern N-2HM

Keith Stern N-3HM

Keith Stern N-4HM

Keith Stern N-5HM

Keith Stern N-6HM (47-051-02098)

Keith Stern N-7HM (47-051-02101)

Keith Stern S-8HM (47-051-02103)

Keith Stern S-9HM (47-051-02102)

Keith Stern S-10HM (47-051-02105)

Keith Stern S-12HM (47-051-02104)

Office of Oil and Gas

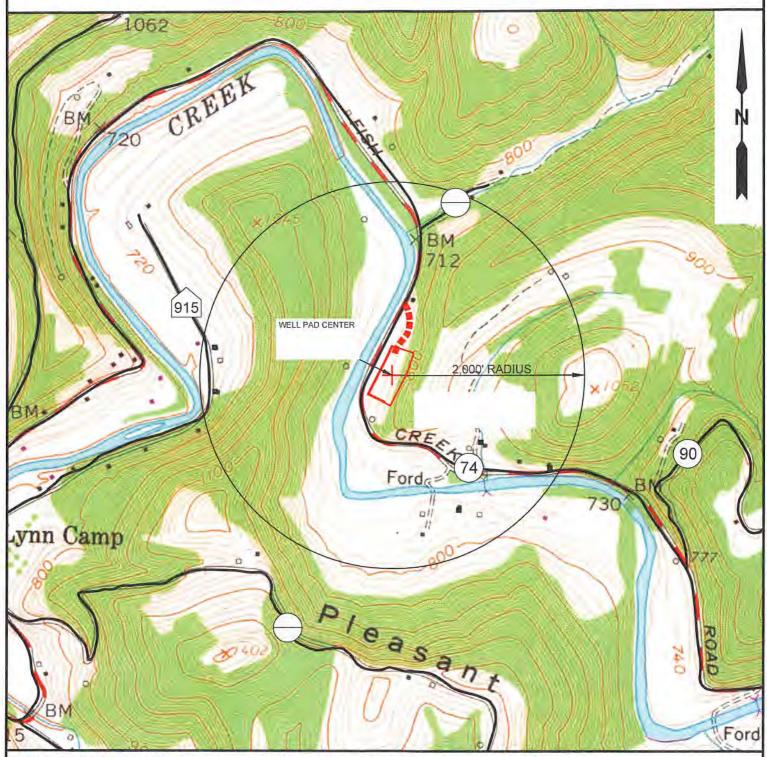
MAR 1 1 2021

W Department of Environmental Protection

WW-6A

PROPOSED KEITH STERN N - 5HM

SUPPLEMENT PG. 1B



NOTE: THERE APPEARS TO BE FIVE (5) POSSIBLE WATER SOURCES WITHIN 2,000'.

RECEIVED Office of Oil and Gas



(2 Vanhorn Drive P.O. S. x (3D Glenville, WV 2038) 304.467.5634
1412 Kanawin Baulayard, East Charleston, WV 25301 304.346.3452
254 Basi Buckley Byoaks Beekley, WV 28801 804-255-5298
siswy.com

TOPO SI	ECTION:	OPERA	ATOR:
GLEN EAS	STON 7.5'	PREPARED FOR	
COUNTY	DISTRICT	380 SOUTHPOI	NTE BLVD
MARSHALL	MEADE	SUITE 200 CANONSBURG	PA 15317
DRAWN BY	JOB NO.	DATE	SCALE
K.G.M.	8811	08/24/2020	1" - 1000'



WW-6A3 (1/12)

STATE OF WEST VIRGINIA DEPARTMENT OF ENVIRONMENTAL PROTECTION, OFFICE OF OIL AND GAS NOTICE OF ENTRY FOR PLAT SURVEY

	Requirement:	Notice shall be prov	ided at	least SEVEN (7) da	ys but no more tha	n FORTY-FIVE	(45) days prior to
Date of Notice	ce: 12/11/17	Date of Plan	ned E	ntry: 12/18/17			
Delivery met	hod pursuant	to West Virginia C	ode § 2	2-6A-10a			
☐ PERSO	NAL 🗆	REGISTERED		METHOD OF DEL	IVERY THAT R	EQUIRES A	
SERVIC		MAIL		RECEIPT OR SIGN			
on to the surf but no more to beneath such owner of min and Sediment Secretary, whenable the sur-	ace tract to cond han forty-five d tract that has fil erals underlying Control Manuatich statement sl rface owner to con	duct any plat surveys ays prior to such en- led a declaration pur- g such tract in the co al and the statutes an hall include contact obtain copies from the	s requir try to: (suant to unty ta: d rules informa	related to oil and gas tion, including the a	ticle. Such notice r of such tract; (2) rticle six, chapter t e shall include a st s exploration and p	shall be provided a to any owner or le twenty-two of this atement that copie production may be	at least seven days ssee of coal seams code; and (3) any s of the state Erosion obtained from the
	eby provided t	0:	1				
	CE OWNER(s)	L VIII VIII VIII VIII VIII VIII VIII VI	/		L OWNER OR LE	ESSER	
	oration, LLC (Access Southpointe Boulevan		- Y		nsol Energy, Inc. CNX Center, 1000 Conso	(Engress Drive	_
C. C. C. C. C. C. C. C. C. C. C. C. C. C	nsburg, PA 15318	J, Plaza II, Sulle 200	-		Canonsburg, PA 15317	Energy Drive	_
-	11 1 1 1 1 1 1 1 1 1 1 1 1 1 1 1 1 1 1		-		Janon Soung (1 7 1 1 1 1 1 1 1 1 1 1 1 1 1 1 1 1 1	1	-
				■ MINI	ERAL OWNER(s)	/	
DOM: N					iam K. and Betty L. Stem	V	
Name:					14912 Fish Creek Road		
Address:			_		Glen Easton, WV 26039		
			-	*please attac	h additional forms if no	ecessary	
a plat survey	est Virginia Co on the tract of la	ode § 22-6A-10(a), n and as follows:	otice is	hereby given that th		l operator is plann	ing entry to conduct
State:	West Virginia				ude & Longitude:	39,7748867; -80,69203	·
County: District:	Marshall			Public Road A	Access:	Fish Creek Road (Cour	ty Route 74)
Quadrangle:	Meade Glen Easton 7.5'			_ Watershed: Generally use	d form name.	Fish Creek (HUC 10) TH Exploration, LLC	
Quadrangie.	Oldit Editori 7.0			Generally use	d farm name.	TH Exploration, LLC	
may be obtain Charleston, W	ned from the Sec VV 25304 (304-	cretary, at the WV D -926-0450). Copies	epartm of such	al and the statutes and ent of Environmental documents or additi v/oil-and-gas/pages/o	I Protection headq	uarters, located at	601 57 th Street, SE, Il drilling may be
				,			RECEIVED Gas
Well Operato	reby given by r: Tug Hill Operation			Address;	non comments of	and Discus II O. IV- OCC	Office of Oil and
Telephone:	724-749-8388	y, LLC		Addiess;	380 Southpointe Bouler Canonsburg, PA 15317		MAR 1 1 2021
Email:	amiller@tug-hillo	n com	_	Facsimile:	724-338-2030		MAN >
	annica (e.tog-11110	Mewill			127-330-2030		WV Department of Environmental Prote
Oil and Gas	Privacy Noti	ce:					Environmenta

The Office of Oil and Gas processes your personal information, such as name, address and telephone number, as part of our regulatory duties. Your personal information may be disclosed to other State agencies or third parties in the normal course of business or as needed to comply with statutory or regulatory requirements, including Freedom of Information Act requests. Our office will appropriately secure your personal information. If you have any questions about our use or your personal information, please contact DEP's Chief Privacy Officer at depprivacyofficer@wv.gov.

WW-6A5 (1/12)

STATE OF WEST VIRGINIA DEPARTMENT OF ENVIRONMENTAL PROTECTION, OFFICE OF OIL AND GAS NOTICE OF PLANNED OPERATION

Delivery met	hod pursuant to West Virginia C	ode § 22-6A-16(c)			
☐ CERTII	FIED MAIL	■ HAND			
	RN RECEIPT REQUESTED	DELIVERY			
return receipt the planned of required to be drilling of a l damages to the	V. Va. Code § 22-6A-16(c), no late requested or hand delivery, give the operation. The notice required by a provided by subsection (b), section norizontal well; and (3) A propose a surface affected by oil and gas on the section shall be a section shall be a	the surface owner whose lan- this subsection shall inclu- nate of this article to a surface use and compen- perations to the extent the di-	d will be used for de: (1) A copy face owner whose sation agreement amages are com-	or the drilling of a hor of this code section; se land will be used in it containing an offer pensable under article	rizontal well notice of (2) The information conjunction with the of compensation for e six-b of this chapter
	eby provided to the SURFACE Os listed in the records of the sheriff oration, LLC				
Address 3805	Southpointe Boulevard, Plaza II, Suite 200	Addres			
Addiess.	southpointe boulevard, Flaza II, Suite 200	Addres	S:		
Notice is here Pursuant to W	eby given: /est Virginia Code § 22-6A-16(c), r	notice is hereby given that t	he undersigned		
Notice is here Pursuant to W operation on State: County:	eby given: /est Virginia Code § 22-6A-16(c), rethe surface owner's land for the pure west Virginia	notice is hereby given that t rpose of drilling a horizonta UTM NAD 8	he undersigned valued well on the tra Beasting: Northing:	ct of land as follows: 526,371.68 4,402,814.66	
Notice is here Pursuant to W operation on State: County: District:	eby given: /est Virginia Code § 22-6A-16(c), rethe surface owner's land for the pur West Virginia Marshall Meade	notice is hereby given that t rpose of drilling a horizonta UTM NAD 8	he undersigned of the transport of the t	ct of land as follows: 526,371.68 4,402,814.66 Fish Creek Road (County R	
Notice is here Pursuant to W operation on State: County: District: Quadrangle:	eby given: /est Virginia Code § 22-6A-16(c), rethe surface owner's land for the pure west Virginia	notice is hereby given that t rpose of drilling a horizonta UTM NAD 8	he undersigned valued well on the tra Beasting: Northing:	ct of land as follows: 526,371.68 4,402,814.66	
Notice is here Pursuant to Woperation on State: County: District: Quadrangle: Watershed: This Notice S Pursuant to W to be provide horizontal we surface affect	eby given: /est Virginia Code § 22-6A-16(c), rethe surface owner's land for the pur West Virginia Marshall Meade Glen Easton 7.5' Fish Creek (HUC 10) Shall Include: /est Virginia Code § 22-6A-16(c), rethe surface owner's land (3) A proposed surface use the latest to the surface of the latest to the surface of the latest to the surface of the latest to the latest of the latest of the latest of the latest of the latest of the latest of the latest owner.	protice is hereby given that to repose of drilling a horizontal UTM NAD & Public Road Generally us this notice shall include: (1 to a surface owner whose and compensation agreement extention of the surface owner whose and compensation agreement extention of the surface owner whose account the damages are owner whose agreement of the surface owner whose account the surface owner whose account the surface owner whose account the surface owner whose account the surface of the surface	he undersigned of the transport of the transport of the transport of this eland will be understable understable understable understable under the transport of	code section; (2) The used in conjunction with offer of compensation of the article six-b of this	e information required with the drilling of a on for damages to the is chapter. Additional ironmental Protection v.dep.wv.gov/oil-and-recoil and Grand
Notice is here Pursuant to W operation on State: County: District: Quadrangle: Watershed: This Notice S Pursuant to W to be provide horizontal we surface affect information re headquarters, gas/pages/defi	eby given: /est Virginia Code § 22-6A-16(c), rest virginia Code § 22-6A-16(c), rest virginia Code § 22-6A-16(c), rest virginia Code § 22-6A-16(c), rest Virginia Code § 22-6A-16(c), rest virginia Code § 22-6A-16(b) ll; and (3) A proposed surface use rest virginia del gas operations to the elated to horizontal drilling may be located at 601 57th Street, SE, ault.aspx.	protice is hereby given that the prose of drilling a horizontal UTM NAD and Enerally us this notice shall include: (1 to a surface owner whose and compensation agreement extent the damages are one obtained from the Secret Charleston, WV 25304	he undersigned of all well on the trace Easting: Northing: Access: ed farm name: A copy of thise all land will be understont and the containing and the containing and the land will be underly, at the WV (304-926-0450)	code section; (2) The ased in conjunction was offer of compensation or by visiting www.	e information required with the drilling of a on for damages to the is chapter. Additional ironmental Protection v.dep.wv.gov/oil-and-
Notice is here Pursuant to Woperation on State: County: District: Quadrangle: Watershed: This Notice S Pursuant to W to be provide horizontal we surface affect	eby given: /est Virginia Code § 22-6A-16(c), rest virginia Code § 22-6A-16(c), rest virginia Code § 22-6A-16(c), rest virginia Code § 22-6A-16(c), rest Virginia Code § 22-6A-16(c), rest virginia Code § 22-6A-16(b) ll; and (3) A proposed surface use rest virginia del gas operations to the elated to horizontal drilling may be located at 601 57th Street, SE, ault.aspx.	protice is hereby given that to repose of drilling a horizontal UTM NAD & Public Road Generally us this notice shall include: (1 to a surface owner whose and compensation agreement extention of the surface owner whose and compensation agreement extention of the surface owner whose account the damages are owner whose agreement of the surface owner whose account the surface owner whose account the surface owner whose account the surface owner whose account the surface of the surface	he undersigned of all well on the trace Easting: Northing: Access: ed farm name: A copy of thise all land will be understont and the containing and the containing and the land will be underly, at the WV (304-926-0450)	ct of land as follows: 526,371,68 4,402,814.66 Fish Creek Road (County Find Creek Road (County Find Co	e information required with the drilling of a on for damages to the is chapter. Additiona

The Office of Oil and Gas processes your personal information, such as name, address and telephone number, as part of our regulatory duties. Your personal information may be disclosed to other State agencies or third parties in the normal course of business or as needed to comply with statutory or regulatory requirements, including Freedom of Information Act requests. Our office will appropriately secure your personal information. If you have any questions about our use or your personal information, please contact DEP's Chief Privacy Officer at deprivacyofficer@wv.gov.



WEST VIRGINIA DEPARTMENT OF TRANSPORTATION

Division of Highways

1900 Kanawha Boulevard East • Building Five • Room 110 Charleston, West Virginia 25305-0430 • (304) 558-3505

August 20, 2020

Byrd E. White, III Secretary of Transportation

Jimmy Wriston, P. E. Deputy Secretary/ **Acting Commissioner**

James A. Martin, Chief Office of Oil and Gas Department of Environmental Protection 601 57th Street, SE Charleston, WV 25304

Subject: DOH Permit for the Keith Stern Pad, Marshall County Keith Stern N-5HM Well site

Dear Mr. Martin,

This well site will be accessed from a DOH permit #06-2018-0068 issued to Tug Hill Operating for access to the State Road for a well site located off Marshall County Route 74 SLS.

This operator is in compliance with §22-6A-20 of the WV Code. Operator has signed a STATEWIDE OIL AND GAS ROAD MAINTENANCE BONDING AGREEMENT and provided the required Bond. This operator is currently in compliance with the DOH OIL AND GAS POLICY dated October 1, 2018.

Very Truly Yours,

Gary K. Clayton, P.E. Regional Maintenance Engineer

Central Office O&G Coordinator

RECEIVED Office of Oil and Gas

MAR 1 1 2021

WV Department of Environmental Protection

Cc:

Amy Morris Tug Hill Operating

CH, OM, D-6

File



PLANNED ADDITIVES TO BE USED IN FRACTURING OR STIMULATION

Keith Stern Wells

HAZARDOUS COMPONENT: CHEMICAL DESCRIPTION: PRODUCT USE: PRODUCT NAME:

Hemicellulase Breaker Breaker - Water None GBW-20C

Glutaraldehyde - CAS#000111-30-8 Biocide **ALPHA 1427**

Quaternary ammonium chloride

CAS# 007173-51-5

CAS# 14808-60-7

Alky dimethyl benzyl ammonium Chloride (C12-16) - CAS#068424-85-1

Ethanol - CAS# 000064-17-5 Water - CAS# 007732-18-5

FRAC SAND Silica Sand (various Mesh Proppant Crystalline silica (quartz)

sizes)

S-8C, Sand Silica Sand (100 mesh) Silica - CAS# 14808-60-7 Sand

GW-3LDF Gellant - Water Petroleum Distillate Blend - Proprietary,

> (Not Associated with Diesel Fuel) Guar gum - CAS# 009000-30-0

FRW-18 Friction Reducer Hydrotreated light distillate

CAS# 064742-47-8

Scaletrol Scale Inhibitor Ethylene glycol – CAS# 000107-21-1

Diethylene glycol - CAS# 000111-46-6

RECEIVED Office of Oil and Gas

W Departm Environmental

