

west virginia department of environmental protection

Office of Oil and Gas 601 57th Street, S.E. Charleston, WV 25304 (304) 926-0450 fax: (304) 926-0452

Harold D. Ward, Cabinet Secretary www.dep.wv.gov

Friday, January 21, 2022 WELL WORK PERMIT Horizontal 6A / New Drill

SWN PRODUCTION COMPANY, LLC POST OFFICE BOX 12359 SPRING, TX 773914954

Re: Permit approval for CHARLES JAMISON MSH 610H 47-051-02426-00-00

This well work permit is evidence of permission granted to perform the specified well work at the location described on the attached pages and located on the attached plat, subject to the provisions of Chapter 22 of the West Virginia Code of 1931, as amended, and all rules and regulations promulgated thereunder, and to any additional specific conditions and provisions outlined in the pages attached hereto. Notification shall be given by the operator to the Oil and Gas Inspector at least 24 hours prior to the construction of roads, locations, and/or pits for any permitted work. In addition, the well operator shall notify the same inspector 24 hours before any actual well work is commenced and prior to running and cementing casing. Spills or emergency discharges must be promptly reported by the operator to 1-800-642-3074 and to the Oil and Gas Inspector.

Please be advised that form WR-35, Well Operators Report of Well Work is to be submitted to this office within 90 days of completion of permitted well work, as should form WR-34 Discharge Monitoring Report within 30 days of discharge of pits, if applicable. Failure to abide by all statutory and regulatory provisions governing all duties and operations hereunder may result in suspension or revocation of this permit and, in addition, may result in civil and/or criminal penalties being imposed upon the operators.

Per 35 CSR 4-5.2.g this permit will expire in two (2) years from the issue date unless permitted well work is commenced. If there are any questions, please feel free to contact me at (304) 926-0450.

James A. Martin Chief

Operator's Well Number: Farm Name: U.S. WELL NUMBER: Horizontal 6A Date Issued: 1/21/2022 CHARLES JAMISON MSH 61 CHARLES AND JEAN JAMIS 47-051-02426-00-00 New Drill

Promoting a healthy environment.

PERMIT CONDITIONS

West Virginia Code § 22-6A-8(d) allows the Office of Oil and Gas to place specific conditions upon this permit. Permit conditions have the same effect as law. <u>Failure to adhere to the specified permit</u> conditions may result in enforcement action.

CONDITIONS

- 1. This proposed activity may require permit coverage from the United States Army Corps of Engineers (USACE). Through this permit, you are hereby being advised to consult with USACE regarding this proposed activity.
- 2. If the operator encounters an unanticipated void, or an anticipated void at an unanticipated depth, the operator shall notify the inspector within 24 hours. Modifications to the casing program may be necessary to comply with W. Va. Code § 22-6A-5a (12), which requires drilling to a minimum depth of thirty feet below the bottom of the void, and installing a minimum of twenty (20) feet of casing. Under no circumstance should the operator drill more than one hundred (100) feet below the bottom of the void or install less than twenty (20) feet of casing below the bottom of the void.
- 3. When compacting fills, each lift before compaction shall not be more than 12 inches in height, and the moisture content of the fill material shall be within limits as determined by the Standard Proctor Density test of the actual soils used in specific engineered fill, ASTM D698, Standard Test Method for Laboratory Compaction Characteristics of Soil Using Standard Effort, to achieve 95 % compaction of the optimum density. Each lift shall be tested for compaction, with a minimum of two tests per lift per acre of fill. All test results shall be maintained on site and available for review.
- 4. Operator shall install signage per § 22-6A-8g (6) (B) at all source water locations included in their approved water management plan within 24 hours of water management plan activation.
- 5. Oil and gas water supply wells will be registered with the Office of Oil and Gas and all such wells will be constructed and plugged in accordance with the standards of the Bureau for Public Health set forth in its Legislative rule entitled *Water Well Regulations*, 64 C.S.R. 19. Operator is to contact the Bureau of Public Health regarding permit requirements. In lieu of plugging, the operator may transfer the well to the surface owner upon agreement of the parties. All drinking water wells within fifteen hundred feet of the water supply well shall be flow tested by the operator upon request of the drinking well owner prior to operating the water supply well.
- 6. Pursuant to the requirements pertaining to the sampling of domestic water supply wells/springs the operator shall, no later than thirty (30) days after receipt of analytical data provide a written copy to the Chief and any of the users who may have requested such analyses.
- 7. 24 hours prior to the initiation of the completion process the operator shall notify the Chief or his designee.
- 8. During the completion process the operator shall monitor annular pressures and report any anomaly noticed to the chief or his designee immediately.
- 9. If any explosion or other accident causing loss of life or serious personal injury occurs in or about a well or well work on a well, the well operator or its contractor shall give notice, stating the particulars of the explosion or accident, to the oil and gas inspector and the Chief, within 24 hours of said accident.
- 10. During the casing and cementing process, in the event cement does not return to the surface, the oil and gas inspector shall be notified within 24 hours.

API Number: 47051-02426

Ì

PERMIT CONDITIONS

11. The operator shall provide to the Office of Oil and Gas the dates of each of the following within 30 days of their occurrence: completion of construction of the well pad, commencement of drilling, cessation of drilling, completion of any other permitted well work, and completion of the well. Such notice shall be provided by sending an email to DEPOOGNotify@wv.gov.

•- •

,

4705102426


WW-6B (04/15) API NO, 47-051 -OPERATOR WELL NO, Charles Janison MSH 610H

Well Pad Name: Charles Jamison MSH

STATE OF WEST VIRGINIA DEPARTMENT OF ENVIRONMENTAL PROTECTION, OFFICE OF OIL AND GAS WELL WORK PERMIT APPLICATION

1) Well Operator: SWN Prod	uction Co., LLC	494512924	051-Marsha	7-Liberty 2	78-Cameron
· · · · · · · · · · · · · · · · · · ·		Operator ID	County		uadrangle
2) Operator's Well Number: Cl	harles Jamison MS	SH 610H Well F	ad Name: Charl	es Jamison N	<i>I</i> SH
3) Farm Name/Surface Owner:	Charles & Jean Ja	amison Public R	oad Access: Gra	pevine Ridge	Road
4) Elevation, current ground:	1335' E	levation, propose	ed post-constructi	on: 1335'	
5) Well Type (a) Gas <u>×</u> Other	Oil	Ur	nderground Storag	ge	
(b)If Gas Sh	allow x	Deep			
Ho	rizontal <u>x</u>		0	LAD .	
6) Existing Pad: Yes or No Ye	S		_ Bary	Allip	- 10-20-21
7) Proposed Target Formation(Target Formation- Marcellus, Down-Dip we					ciated Pressure- 4841'
8) Proposed Total Vertical Dep	th: 7431'				
9) Formation at Total Vertical I		S			
10) Proposed Total Measured E	Depth: 29568'				
11) Proposed Horizontal Leg L	ength: 20,882.2	3'			
12) Approximate Fresh Water S	Strata Depths:	322'			
13) Method to Determine Fresh	Water Depths:	Salinity Calculations	from Charles Jamiso	n MSH 206H log	is (API 47-051-02295)
14) Approximate Saltwater Dep	oths: 1121' Salini	ity Profile			
15) Approximate Coal Seam De	epths: 1119'				-
16) Approximate Depth to Poss	ible Void (coal m	ine, karst, other)	None that we	are aware of.	
					RECEIVED ffice of Oil and Gas
 Does Proposed well locatio directly overlying or adjacent to 		Yes x	No		DEC 1 3 2021
(a) If Yes, provide Mine Info:	Name: McE	lroy Mine/Marsh	all County Mine	()	WV Department of vironmental Protection
	Depth: 1060)'		Em	Inonmental From Store
		burgh			
	Owner: Murr	ay Energy Corp	oration		

4705102426 Charles Jamison MSH Pad Coal Map



WV Department of Environmental Pre-section

4705102426

API NO. 47- 051

OPERATOR WELL NO. Charles Jamison MSH 610H Well Pad Name: Charles Jamison MSH

WW-6B (04/15)

18)

CASING AND TUBING PROGRAM

TYPE	Size (in)	<u>New</u> <u>or</u> <u>Used</u>	<u>Grade</u>	<u>Weight per ft.</u> (lb/ft)	<u>FOOTAGE: For</u> <u>Drilling (ft)</u>	INTERVALS: Left in Well (ft)	<u>CEMENT:</u> <u>Fill-up</u> (Cu. Ft.)/CTS
Conductor	20"	New	J-55	94#	126'	126'	CTS
Fresh Water	13 3/8"	New	H-40	48#	390'	390'	426 sx/CTS
Coal	See	Interm	Casing				
Intermediate	9 5/8"	New	J-55	36#	0'	2600'	1497 sx/CTS
Intermediate	9 5/8"	New	J/K-55	40#	2600'	2790'	
Production	6	New	P-110	24.5#	0'	4900'	
Production	5 1/2"	New	P-110 HP	20#	4900'	29568'	Tai 5649 sa/ 100' Inside Intermediate

				A	3.8 10-	20-2	1
ТҮРЕ	Size (in)	<u>Wellbore</u> Diameter (in)	<u>Wall</u> <u>Thickness</u> <u>(in)</u>	Burst Pressure (psi)	Anticipated Max. Internal Pressure (psi)	Cement <u>Type</u>	<u>Cement</u> <u>Yield</u> (cu. ft./k)
Conductor	20"	30"	0.25	2120	81	Class A	1.20/30% Excess
Fresh Water	13 3/8"	17.5"	0.380	2730	633	Class A	1.20/30% Excess
Coal	See	Interm	Casing				
Intermediate	9 5/8"	12 1/4"	0.395	3950	1768	Class A	1.19/40% Excess
Production	5 1/2"	8 3/4"-8 1/2"	0.361	14360	10500	Class A	1.19/5% Excess
Tubing				1.00			
Liners						BECE	

RECEIVED Office of Oil and Gas

DEC 1 3 2021

PACKERS

WV Department of Environmental Protection

Kind:		
Sizes:		
Depths Set:	 	

API NO. 47- 051

a new service meaning in the

Page/3 qf/3022

OPERATOR WELL NO. Charles Jamison MSH 610H Well Pad Name: Charles Jamison MSH

19) Describe proposed well work, including the drilling and plugging back of any pilot hole:

Drill and stimulate any potential zones between and including the Benson to Marcellus. **If we should encounter a void place basket above and below void area- balance cement to bottom of void and grout from basket to surface or run external casing packer/cementing stage tool above void interval and perform 2 stage cementing operation dependent upon depth of void. Run casing not less than 20' below void nor more than 75' below void. (*If freshwater is encountered deeper than anticipated it must be protected, set casing 50' below and cts.)

20) Describe fracturing/stimulating methods in detail, including anticipated max pressure and max rate:

Well will be perforated within the target formation and stimulated with a slurry of water, sand, and chemical additives at a high rate. This will be performed in stages with the plug and perf method along the wellbore until the entire lateral has been stimulated within the target formation. All stage plugs are then drilled out and the well is flowed back to surface. In some instances, additional toe prep may be performed by pumping additional water in the toe of the well prior to perforating and pumping Stage 1 to ensure that the toe guns/toe sleeves are fully open prior to pumping stage 1. The well is produced through surface facilities consisting of high pressure production unites, horizontal separation units, water and oil storage tanks. Max press and anticipated max rate- 9000 lbs @ 100 barrels a minute.

21) Total Area to be disturbed, including roads, stockpile area, pits, e	etc., (acres)	16.54	
		- traint	
22) Area to be disturbed for well pad only, less access road (acres):	12.20		

23) Describe centralizer placement for each casing string:

All casing strings will be ran with a centralizer at a minimum of 1 per every 3 joints of casing.

24) Describe all cement additives associated with each cement type:

See Attachment ***

25) Proposed borehole conditioning procedures:

All boreholes will be conditioned with circulation and rotation for a minimum of one bottoms up and continuing until operator is satisfied with borehole conditions.

*Note: Attach additional sheets as needed.

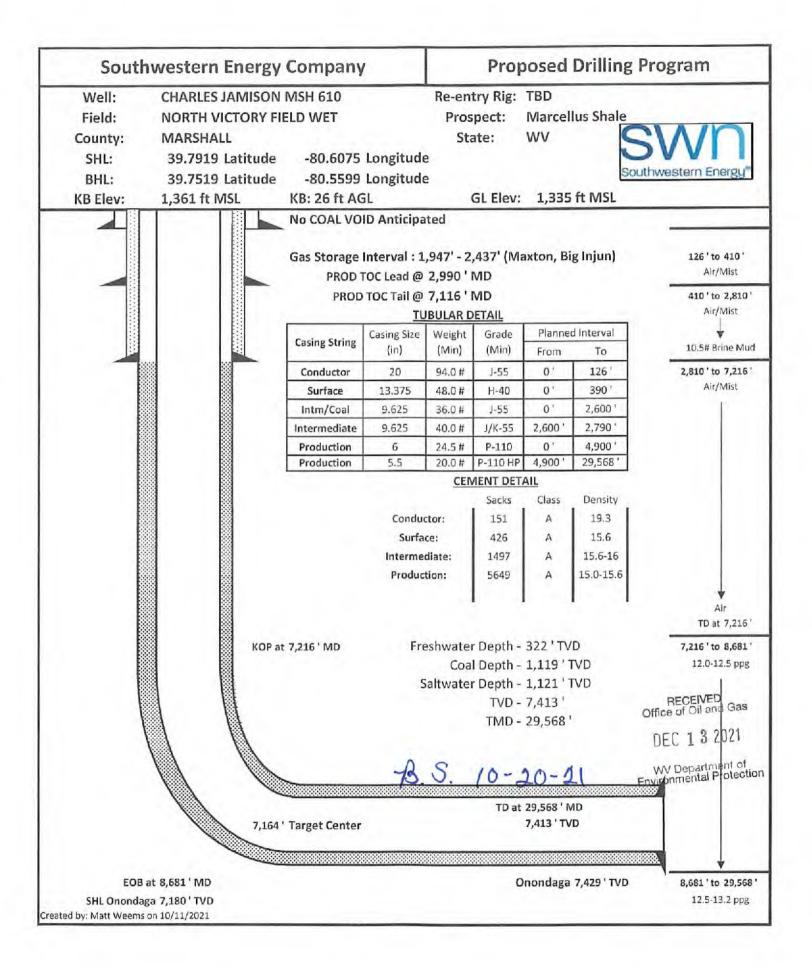
			CEMENT A	ADDITIVES		
INTERVAL	SCHLUMBERGER PRODUCT NAME	BJ PRODUCT NAME	NEXTIER PRODUCT NAME	PRODUCT USE	CHEMICAL NAME	CAS-Number
SURFACE (FRESHWATER)	\ge	INTEGRA SEAL	CJ600	LOST CIRC MATERIAL	CELLOPHANE FLAKES	9005-81-6
up to 3%	S001	A-7P	CJ110	ACCELERATOR	CALCIUM CHLORIDE	10043-52-4
COAL PROTECTION	\ge	INTEGRA SEAL	CJ600	LOST CIRC MATERIAL	CELLOPHANE FLAKES	9005-81-6
up to 3%	S001	A-7P	CJ110	ACCELERATOR	CALCIUM CHLORIDE	10043-52-4
	D020	BENTONITE	CJ020	EXTENDER	BENTONITE	1302-78-9
	D047	FP 28L	\succ	LIQUID ANTIFOAM AGENT	POLYPROPYLENE GLYCOL	25322-69-4
INTERMEDIATE	\ge	INTEGRA SEAL	CJ600	LOST CIRC MATERIAL	CELLOPHANE FLAKES	9005-81-6
	CemNet	$>\!\!<$	\ge	LOST CIRC MATERIAL	COATED FIBERGLASS FIBERS	PROPRIETAR
	SUGAR	SUGAR	CJ795	CMT RETARDER	SUCROSE	57-50-1
	S001	A-7P	CJ110	ACCELERATOR	CALCIUM CHLORIDE	10043-52-4
	>	> <	CJ111	ACCELERATOR	SODIUM CHLORIDE	7440-23-5
	\ge	SS-11W	CJ880	SURFACTANT	NONIONIC SURFACTANT	6540-99-4
	D047	FP 28L	\times	LIQUID ANTIFOAM AGENT	POLYPROPYLENE GLYCOL	25322-69-4
	\geq	\ge	CJX157011	SOLID ANTIFOAM AGENT	FULLERS EARTH(ATTAPULGITE)	8031-18-3
	\sim	\ge	CJ540	HP FLUID LOSS ADDITIVE	ALIPHATIC AMIDE POLYMER	PROPRIETAR
PRODUCTION	D255	$\boldsymbol{\succ}$	\times	MED TEMP FLUID	POLYACRILIC POLYMER	PROPRIETAR
	\sim	\sim	CJ213	RETARDER	CHRYSTALLINE SILICA	14808-60-7
	>>	FL-66	CJ501	LOW TEMP FLUID LOSS ADD	POWDERED POLYSACCHARIDE	PROPRIETARY
	\sim	BENTONITE	CJ020	EXTENDER	BENTONITE	1302-78-9
	D208	ASA-301	\ge	VISCOSIFIER/ANTI- SETTLING AGENT	REFINED POLYMER/ CHRYSTALLINE SILICA	PROPRIETARY
	D198	R-3		CEMENT RETARDER	LIGNIN	8068-51-6
· · · · · · · · · · · · · · · · · · ·	SUGAR	SUGAR	CJ795	CEMENT RETARDER	SUCROSE	57-50-1

.

RECEIVED Office of Oil and Gas

DEC 1 3 2021

WV Department of Environmental Protection



Area of Review

#NAME?	Jamison MSH 610H AOR						
API	Operator	Status	Latitude	Longitude	Vertical TD	Producing Formation	Producing Zones Not Perforated
4705100426	Consolidated Coal Company	Plugged	39.790731	-80.605316	2217	Big Injun	Big Injun
051-30178	N/A	N/A	N/A	N/A	N/A	N/A	N/A (0
4705100411	Consolidated Coal Company	Plugged	39.78952	-80.60709	2290	Big Injun	Big Injun 🕺
4705100409	Consolidated Coal Company	Plugged	39.796581	-80.609453	2500	Big injun	Big Injun DO
051-30282	N/A	N/A	N/A	N/A	N/A	N/A	
051-70457	N/A	N/A	N/A	N/A	N/A	N/A	<u>N/A ≥ ∞</u>
051-30175	N/A	N/A	N/A	N/A	N/A	N/A	N/A 🖁 O
4705101068	Consolidated Coal Company	Plugged	39.800931	-80.606823	N/A	N/A	<u>N/A Щ́ б</u>
4705100975	Consolidated Coal Company	Cancelled	39.800931	-80.606823	N/A	N/A	
4705101078	Consolidated Coal Company	Plugged	39.801076	-80.604567	N/A	N/A	
051-30025	N/A	N/A	N/A	<u>N/A</u>	N/A	<u>N/A</u>	<u>N/A O </u>
051-70462	N/A	N/A	N/A	N/A	N/A	N/A	N/A
051-30156	N/A	N/A	N/A	N/A	N/A	N/A	N/A
4705101035	Consolidated Coal Company	Plugged	39.803107	-80.603251	N/A	N/A	N/A
4705101079	Consolidated Coal Company	Plugged	39.800932	-80.601935	N/A	N/A	N/A
4705101151	Consolidated Coal Company	Plugged	39.805103	-80.602701	N/A	N/A	N/A
4705101181	Consolidated Coal Company	Plugged	39.804925	-80.600992	N/A	N/A	N/A
051-70461	N/A	N/A	N/A	N/A	N/A	N/A	N/A
4705101044	Consolidated Coal Company	Plugged	39.803542	-80.600619	N/A	N/A	N/A
051-30340	N/A	N/A	N/A	N/A	N/A	N/A	N/A
051-70460	N/A	N/A	N/A	N/A	N/A	N/A	N/A
051-30031	N/A	N/A	N/A	N/A	N/A	N/A	N/A
4705100386	Manufactures Light & Heat Company	Plugged	39.791651	-80.597985	3266	Big Injun	Big Injun
4705100143	Columbia Gas Transmission Corp.	Completed	39.791942	-80.595354	2300	Price	Big Injun
4705100376	Manufactures Light & Heat Company	Plugged	39.788991	-80.599676	N/A	Big Injun	Big Injun
4705101008	Consolidated Coal Company	Plugged	39.795277	-80.592158	N/A	N/A	Pittsburgh Coal
4705100427	Manufactures Light & Heat Company	Plugged	39.794117	-80.593098	2320	Big Injun	Big Injun
051-30157	N/A	N/A	N/A	N/A	N/A	N/A	N/A
4705100428	Consolidated Coal Company	Plugged	39.792812	-80.59291	2190	Big Injun	Big Injun
051-30145	N/A	<u>N/A</u>	N/A	<u>N/A</u>	N/A	N/A	N/A
4705100098	Columbia Gas Transmission Corp.	N/A	39.787251	-80.597232	1945	Big injun	Big Injun
4705100375	Manufactures Light & Heat Company	Plugged	39.788701	-80.595917	2220	Big Injun	Gordon
051-30438	N/A	<u>N/A</u>	N/A	N/A	N/A	N/A	N/A
4705100053	Cameron Heat & Light	Completed	39.790296	-80.592722	3143	Fifth	Fifth
051-00055	N/A	<u>N/A</u>	N/A	<u>N/A</u>	N/A	N/A	<u>N/A</u>
051-30439	N/A	<u>N/A</u>	N/A	<u>N/A</u>	N/A	N/A	N/A
4705100773	Columbia Gas Transmission Corp.	Plugged	39.793102	-80.588775	2994	Gordon	Gordon
4705100055	Columbia Gas Transmission Corp.	Reassign	39.79285	-80.587528	N/A	N/A	<u>N/A</u>
051-30438	N/A	N/A	<u>N/A</u>	N/A	N/A	N/A	N/A
4705100053	Cameron Heat & Light	Completed	39.790296	-80.592722	3143	Fifth	Fifth
051-30176	N/A	<u>N/A</u>	N/A	<u>N/A</u>	N/A	N/A	N/A
4705100371	Columbia Gas Transmission Corp.	Completed	39.784641	-80.600615	2220	Price	Big Injun
4705100094	N/A	N/A	39.784496	-80.595916	N/A	N/A	N/A
4705100383	Manufactures Light & Heat Company	Plugged	39.787251	-80.592346	2380	Big Injun	Big Injun
051-70051	N/A	<u>N/A</u>	N/A	<u>N/A</u>	N/A	N/A	N/A
4705100429	Manufactures Light & Heat Company	Completed	39.788867	-80.590781	3000	Gordon	Gordon
4705101150	Columbia Gas Transmission Corp.	Plugged	39.79097	-80.587315	2520	Price	Big Injun
4705100430	Manufactures Light & Heat Company	Plugged	39790297	-80.586331	2412	Big Injun	Big Injun
051-30152	N/A	N/A	N/A	N/A	N/A	N/A	N/A
051-30313	N/A	N/A	N/A	N/A	N/A	N/A	N/A
4705100377		Completed	39.786381	-80.584827	2030	Big Injun	Big Injun
051-30410	N/A	N/A	N/A	N/A	N/A	N/A	N/A
4705100374		Plugged	39.782611	-80.583512	2999	Big Injun	Big Injun
4705100391	Manufactures Light & Heat Company	Plugged	39.783192	-80.580748	2200	Big Injun	Big Injun
051-70441	N/A	N/A	N/A	N/A	N/A	N/A	N/A
4705100389	Manufactures Light & Heat Company	Plugged	39.784642	-80.577553	2872	Hampshire	Gordon
051-70440	N/A	N/A	N/A	N/A	N/A	N/A	N/A

Area of Review

API	Operator	Status	Latitude	Longitude	Vertical TD	Producing Formation	Producing Zones Not Perforated
4705100157	Manufactures Light & Heat Company	Completed	39.775651	-80.588398	3009	Big Injun	Big Injun
4705100781	Consolidated Coal Company	Plugged	39.777681	-80.584639	2364	Big Injun	Big injun
4705100045	Manufactures Light & Heat Company	Completed	39.782031	-80.580371	2186	Big Injun	Big Injun
4705100042	Patterson, G. & A.	Completed	39.780726	-80.580183	3014	Fifth	Fifth
051-30456	N/A	N/A	N/A	N/A	N/A	N/A	N/A
4705100043	Patterson, G. & A.	Completed	39.778696	-80.577926	3141	N/A	Fifth
051-30280	N/A	N/A	N/A	N/A	N/A	N/A	N/A
4705100145	Manufactures Light & Heat Company	Completed	39.768691	-80.5737	3120	Up Devonian	Up Devonian
4705100355	Manufactures Light & Heat Company	Plugged	39.765791	-80.583136	2320	Big Injun	Big Injun
4705101103	CNX Gas Company, LLC.	Completed	39.761934	-80.577619	683	Pennsylvanian System	Pittsburgh Coal
4705101102	CNX Gas Company, LLC.	Completed	39.761934	-80.577619	990	Pennsylvanian System	Pittsburgh Coal
4705100083	Manufactures Light & Heat Company	Plugged	39.763036	-80.567585	3238	Up Devonian	Up Devonian
051-70418	N/A	N/A	N/A	N/A	N/A	N/A	N/A
051-00138	N/A	N/A	N/A	N/A	N/A	N/A	N/A
051-30075	N/A	N/A	N/A	N/A	N/A	N/A	N/A
051-70222	N/A	N/A	N/A	N/A	N/A	N/A	N/A
4705100353	Manufactures Light & Heat Company	Completed	39.757526	-80.572092	2000	Big Injun	Big Injun
051-70222	N/A	N/A	N/A	N/A	N/A	N/A	N/A
051-70418	N/A	N/A	N/A	N/A	N/A	N/A	N/A
051-30303	N/A	N/A	N/A	N/A	N/A	N/A	N/A
051-30292	N/A	N/A	N/A	N/A	N/A	N/A	N/A
4705100604	Manufactures Light & Heat Company	Completed	39.758976	-80.5560256	2818	Hampshire	Fifth
4705100603	Manufactures Light & Heat Company	Completed	39.758397	-80.558001	2791	Fifth	Fifth
051-30460	N/A	N/A	N/A	N/A	N/A	N/A	N/A
051-70416	N/A	N/A	N/A	N/A	N/A	N/A	N/A
051-30344	N/A	N/A	N/A	N/A	N/A	N/A	N/A
051-70414	N/A	N/A	N/A	N/A	N/A	N/A	N/A
051-70412	N/A	N/A	N/A	N/A	N/A	N/A	N/A
051-30291	N/A	N/A	N/A	N/A	N/A	N/A	N/A
051-30290	N/A	N/A	N/A	N/A	N/A	N/A	N/A
051-70407	N/A	N/A	N/A	N/A	N/A	N/A	N/A
051-70411		N/A	N/A	N/A	N/A	N/A	N/A
051-30138	N/A	N/A	N/A	N/A	N/A	N/A	N/A
051-30139	N/A	N/A	N/A	N/A	N/A	N/A	N/A
051-70412	N/A	N/A	N/A	N/A	N/A	N/A	N/A
4705101120	CNX Gas Company, LLC.	Completed	39.749936	-80.562884	1500	Pittsburgh	Pittsburgh Coal
051-70123	N/A	N/A	N/A	N/A	N/A	N/A	N/A
4705101121	CNX Gas Company, LLC.	Completed	39.749066	-80.563447	1500	Pittsburgh Coal	Pittsburgh Coal
4705100433	Hope Natural Gas Company	Plugged	39.748631	-80.56232	1442	Pennsylvanian System	Mahonig
4705100065	Patterson, G. & A.	Plugged	39.750421	-80.560254	2227	Big Lime	Big Lime
4705100713	Haddad & Brooks, Inc.	Cancelled	39.744571	-80.561567	N/A	N/A	N/A

(4/16)	API Number 47 - 051 -
	Operator's Well No. Charles Jamison MSH 610H
	E OF WEST VIRGINIA
	ENVIRONMENTAL PROTECTION
OFFI	CE OF OIL AND GAS
FLUIDS/ CUTTINGS	DISPOSAL & RECLAMATION PLAN
Operator Name_ SWN Production Co., LLC	OP Code 494512924
Watershed (HUC 10) Maggoty Run	Quadrangle Cameron
Do you anticipate using more than 5,000 bbls of water to Will a pit be used? Yes $$ No \checkmark	complete the proposed well work? Yes 🔽 No
If so, please describe anticipated pit waste:	
Will a synthetic liner be used in the pit? Yes	No 🗸 If so, what ml.?
Proposed Disposal Method For Treated Pit Wast	es:
Land Application	
Underground Injection (UIC)	Permit Number_ Various Approved Facilities)
Reuse (at API Number_At the n	ext anticplated well)
Off Site Disposal (Supply form	n WW-9 for disposal location)
Other (Explain recovery and s	olidification on site
Will closed loop system be used? If so, describe: Yes-S	ee Attachment 3A
Drilling medium anticipated for this well (vertical and how	rizontal)? Air, freshwater, oil based, etc. Ar dell to KOP, fluid and with SOBM from KOP to TD
-If oil based, what type? Synthetic, petroleum, e	tc. Synthetic Oil Base RECEIVED Office of Oil and Gas
Additives to be used in drilling medium? Attachment 3B	
Drill cuttings disposal method? Leave in pit, landfill, rem	noved offsite, etc. landfill DEC 1 3 2021
-If left in pit and plan to solidify what medium w	
-Landfill or offsite name/permit number? Meadow Apex Sanitary Lanotill Ub-U8438, Brooke C	vfill SWF- 1032, Short Creek SWF-1034, Carbon Limestone MSWL018781, Wetzel County 1021 O SVVF-1013,

WW-9

Permittee shall provide written notice to the Office of Oil and Gas of any load of drill cuttings or associated waste rejected at any West Virginia solid waste facility. The notice shall be provided within 24 hours of rejection and the permittee shall also disclose where it was properly disposed.

I certify that I understand and agree to the terms and conditions of the GENERAL WATER POLLUTION PERMIT issued on August 1, 2005, by the Office of Oil and Gas of the West Virginia Department of Environmental Protection. I understand that the provisions of the permit are enforceable by law. Violations of any term or condition of the general permit and/or other applicable law or regulation can lead to enforcement action.

I certify under penalty of law that I have personally examined and am familiar with the information submitted on this application form and all attachments thereto and that, based on my inquiry of those individuals immediately responsible for obtaining the information, I believe that the information is true, accurate, and complete. I am aware that there are significant penalties for submitting false information, including the possibility of fine or imprisonment.

Company Official Signature BAttany Woody	RECEIVED
Company Official (Typed Name) Brittany Woody	
Company Official Title Senior Regulatory Analyst	DEC 18
Subscribed and sworn before me this 19th day of October , 20 21	W Dense in the Environmental Protection
My commission expires May 6, 2023	OFFICIAL SEAL ary Public, State O' st Virginia ELIZABETH A Y 632 Winery Road Buckhannon, WV 26201 commission Exp201 M2/0522023

09/201/202 Potection

SWN Production Co., LLC

Lime <u>s determined by pH test min 2</u> Tons/acre or to correct to pH <u>12.2</u> Fertilizer type <u>10-20-20</u> Fertilizer amount <u>600/500</u> lbs/acre Mulch Hay/StrawTons/acre <u>Seed Mixt</u> Temporary	e
Fertilizer amount 600/500 Ibs/acre Mulch Hay/Straw Tons/acre Seed Mixt	
Mulch Hay/Straw Tons/acre Seed Mixt	
Seed Mixt	
Temporany	ctures
remborary	Permanent
Seed Type Ibs/acre	Seed Type Ibs/acre
ttachment 3C	

Attach:

Maps(s) of road, location, pit and proposed area for land application (unless engineered plans including this info have been provided). If water from the pit will be land applied, include dimensions (L x W x D) of the pit, and dimensions (L x W), and area in acreage, of the land application area.

Photocopied section of involved 7.5' topographic sheet.

Plan Approved by: Bary States.	
Comments:	
Title: Oil & Gas Inspector Date: 10	-20-21
Field Reviewed? () Yes () No	RECEIVED Office of Oil and Gas
	DEC 1 3 2021
	WV Department of

Attachment 3A

CLOSED LOOP SYSTEM

The closed loop system is designed to eliminate the use of reserve pits by providing a higher level of solids control processing and using steel pits for capture of drill cuttings. The cuttings are then processed to achieve landfill requirements before hauling to approved landfills. The liquids are processed to recycle into the active mud system or to transfer to onsite temporary storage as needed.

The closed loop system consists of several sets of a shale gas separator (often called a 'methana'), several banks of solids shakers, high speed centrifuges (1 or 2) used to process the fluid portion of the mud system to remove low gravity solids, low speed centrifuge used for barite recovery in high weight liquid drilling systems, a dewatering system (for air intervals and if freshwater mud systems are in use) used to further clean liquids by flocculation and additional mechanical separation, associated open top tanks for processing liquids and capturing solids for disposal, and transfer pumps to move fluids through the processes. There is an area adjacent to the cuttings tanks (Red Zone) where a track hole is utilized to recover the processed cuttings for loading into containers for hauloff. (See attached schematic of a generic closed loop system layout)

Below are discussions of the processes used when drilling the air interval or liquids interval.

AIR DRILLING INTERVALS

During air drilling operations, flow from the rig will pass down the flowline to the Shale Gas Separater (sometimes called a methane) where gas and liquids/solids are separated. Gas is sent to the flare scrubber tank and is flared at the flare stack. Solids and fluids pass across a shaker system to separate solids from liquids. Solids pass into the cuttings tanks where they are captured for drying and hauloff to an approved landfill site. Liquids fall into a shaker tank and are collected by a centrifugal pump to be processed by the high speed centrifuge to further separate liquids and solids. Solids are then dumped into the cuttings tank for drying and hauloff. Liquids are further processed to remove additional low gravity solids before being reused or transferred to onsite storage.

LIQUIDS DRILLING (FRESHWATER, BRINE, SOBM)

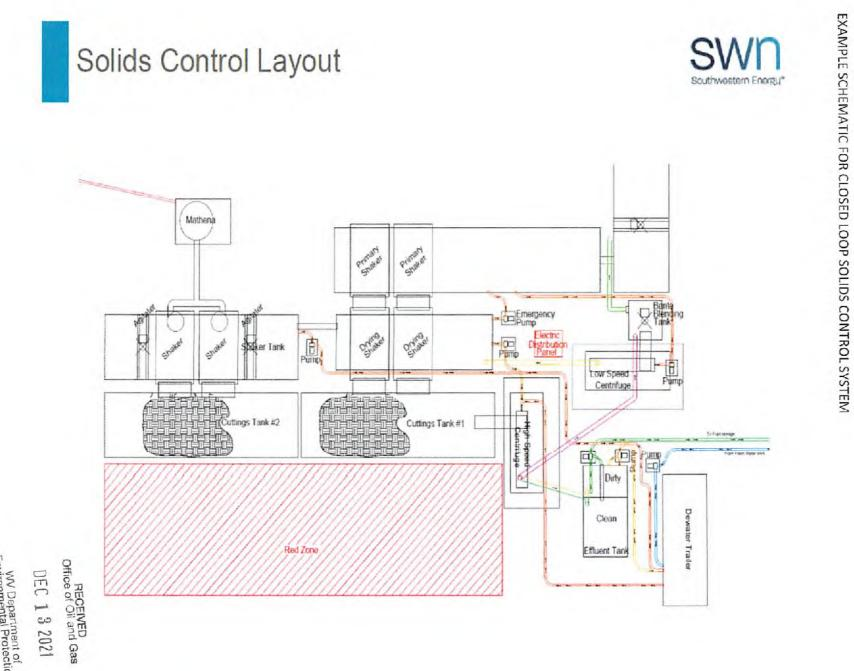
When drilling is converted to liquids drilling, the shale gas separator and associated shaker tank are bypassed, and the liquids system is processed over the primary and drying shaker systems. Cuttings drop into the cuttings tank for additional processing. Any recoverable associated liquids attached to the cutting are recovered out the tank and processed through the low gravity (high speed) and barite recovery centrifuges (low speed) to further remove low gravity solids and to recover barite for reuse in the mud systems.

> RECEIVED Office of Oil and Gas

DEC 1 3 2021

WV Department of Environmental Protection





WV Department of Environmental Protection

Attachment 3B

Drilling Mediums

Surface/Coal(if present)/Freshwater Intervals:

Air

Freshwater (if needed based on conditions)

Intermediate/Coal (if present):

Air

Production Hole:

Air

Synthetic Oil (Base Fluid for mud system)

Barite

Calcium Chloride

Lime

Organophilic Bentonite

Primary and Secondary Emulsifiers

Gilsonite

Calcium Carbonate

Friction Reducers

RECEIVED Office of Oil and Gas

DEC 1 3 2021



RECEIVED of Oil and Gas WV Department of Environmental Protection 1 3 2021 Attachment 3C DEC Office **WVD Seeding Specification** Southwestern Energy To Order Seed contact Lyndsi Eddy Flippo office 570-996-4271 cell 501-269-5451 lyndsi_eddy@swn.com (please allow 7 to 10 days for delivery) NON-ORGANIC PROPERTIES ORGANIC PROPERTIES **SWN Supplied** Seed Mixture: SWN Production Organic Mix Seed Mixture: ROW Mix **SWN Supplied** 40% Organic Timothy 50% Orchardgrass Organic Red or White Clover Timothy 15% 50% Annual Ryegrass 15% OR **Brown Top Millet** 5% **Organic Perennial Ryegrass** 50% 5% Organic Red or White Clover 50% Red Top Medium Red Clover 5% All legumes are Apply @ 100lbs per acre Apply @ 200lbs per acre innoculated at 5x normal White Clover 5% April 16th- Oct. 14th Oct. 15th- April 15th rate **Birdsfoot Trefoil** 5% Organic Fertilizer @ 200lbs per Acre Pelletized Lime @ 2 Tons per Acre **Rough Bluegrass** 5% Apply @ 200lbs per acre Apply @ 100lbs per acre Oct. 15th- April 15th PLUS April 16th- Oct. 14th WETLANDS (delineated as jurisdictional wetlands) 50lbs per acre of Winter Wheat SOIL AMENDMENTS Seed Mixture: Wetland Mix **SWN Supplied** VA Wild Ryegrass 10-20-20 Fertilizer *Apply @ 500lbs per Acre 20% Pelletized Lime Apply @ 2 Tons per Acre Annual Ryegrass 20% *unless otherwise dictated by soil test results Fowl Bluegrass 20% Cosmos 'Sensation' 10% Seeding Calculation Information: Redtop 5% 1452' of 30' ROW/LOD is One Acre 871' of 50' ROW/LOD is One Acre Golden Tickseed 5% 622' of 70' ROW/LOD is One Acre Maryland Senna 5% Showy Tickseed 5% Fox Sedge Synopsis: 2.5% Soft Rush 2.5% Every 622 linear feet in a 70' ROW/LOD, you should be using (2) 50lb bags of seed, (4) 50lb bags of fertilizer and (80) 50lb bags of Lime (2x seed in winter months + 50lb Winter Woolgrass 2.5% Wheat/ac). Swamp Verbena 2.5% Special Considerations: Apply @ 25lbs per acre Apply @ 50lbs per acre Landowner Special Considerations including CREP program participants require additional April 16th- Oct. 14th Oct. 15th- April 15th guidance that is not given here. Discuss these requirements with SWN supervision at the NO FERTILIZER OR LIME INSIDE WETLAND LIMITS beginning of the project to allow time for special seed delivery.

Rev. 5/22/2018

MARCELLUS WELL DRILLING PROCEDURES AND WELL SITE SAFETY PLAN



SWN Production Company, LLC 1300 Fort Pierpont Drive, Suite 201 Morgantown, West Virginia 26508

API NO. 47-XXX-XXXXX WELL NAME: Charles Jamison MSH 610H Cameron QUAD Liberty DISTRICT MARSHALL COUNTY, WEST VIRGINIA

Submitted by:

B.S. 10-20-21

Name: <u>Brittany Woody</u> Shttanu/Woody

Title: Senior Regulatory Analyst

Date: 10/15/2021

SWN Production Co., LLC

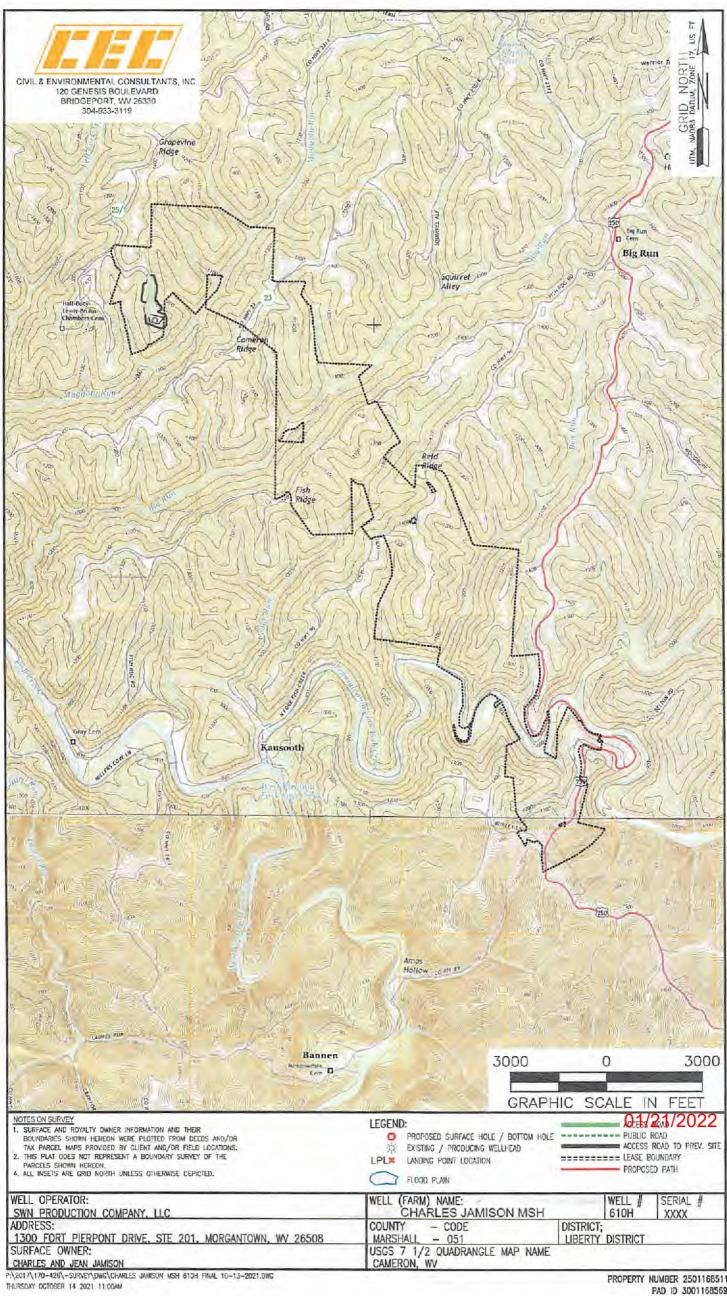
 Approved by:
 Date:
 DEC 1 3 2021

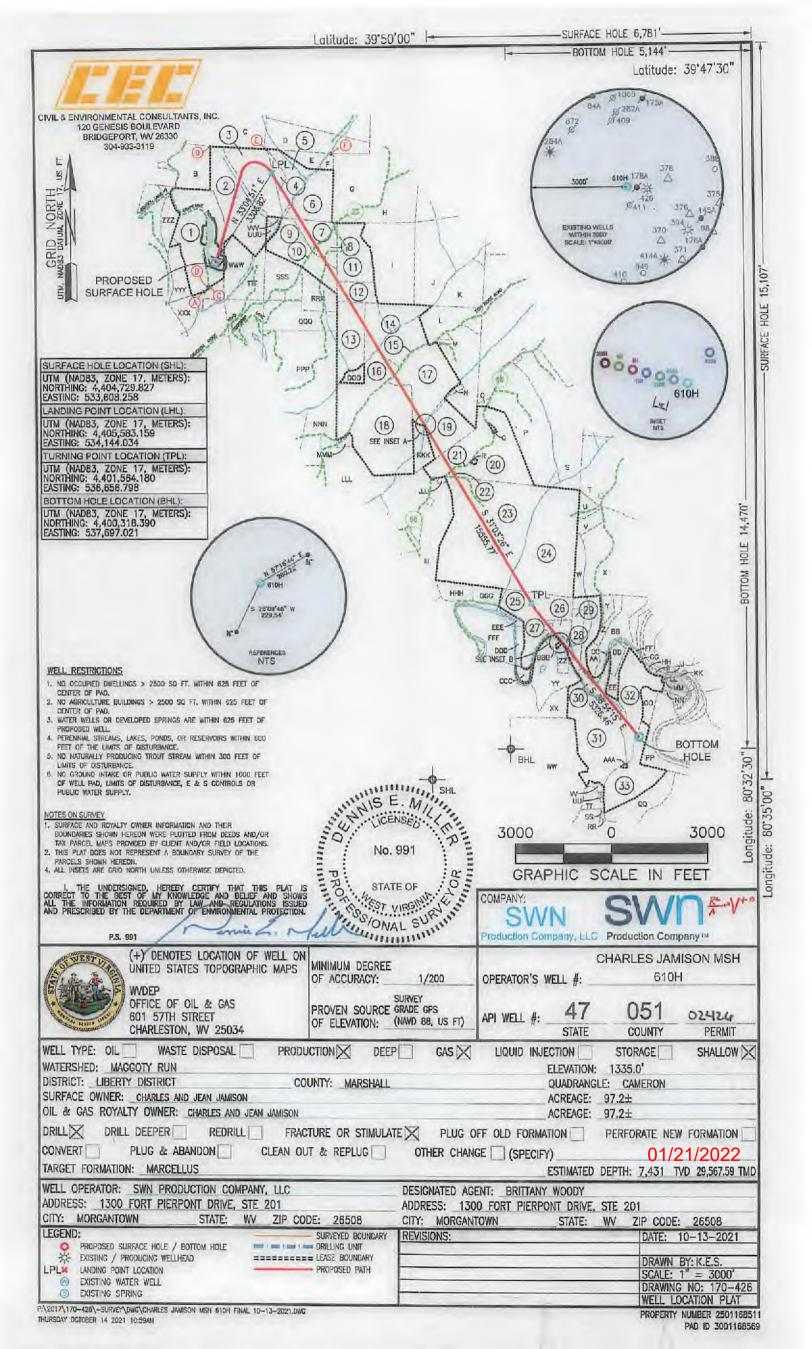
 Name:
 Date:
 WV Department of Environmental Protection

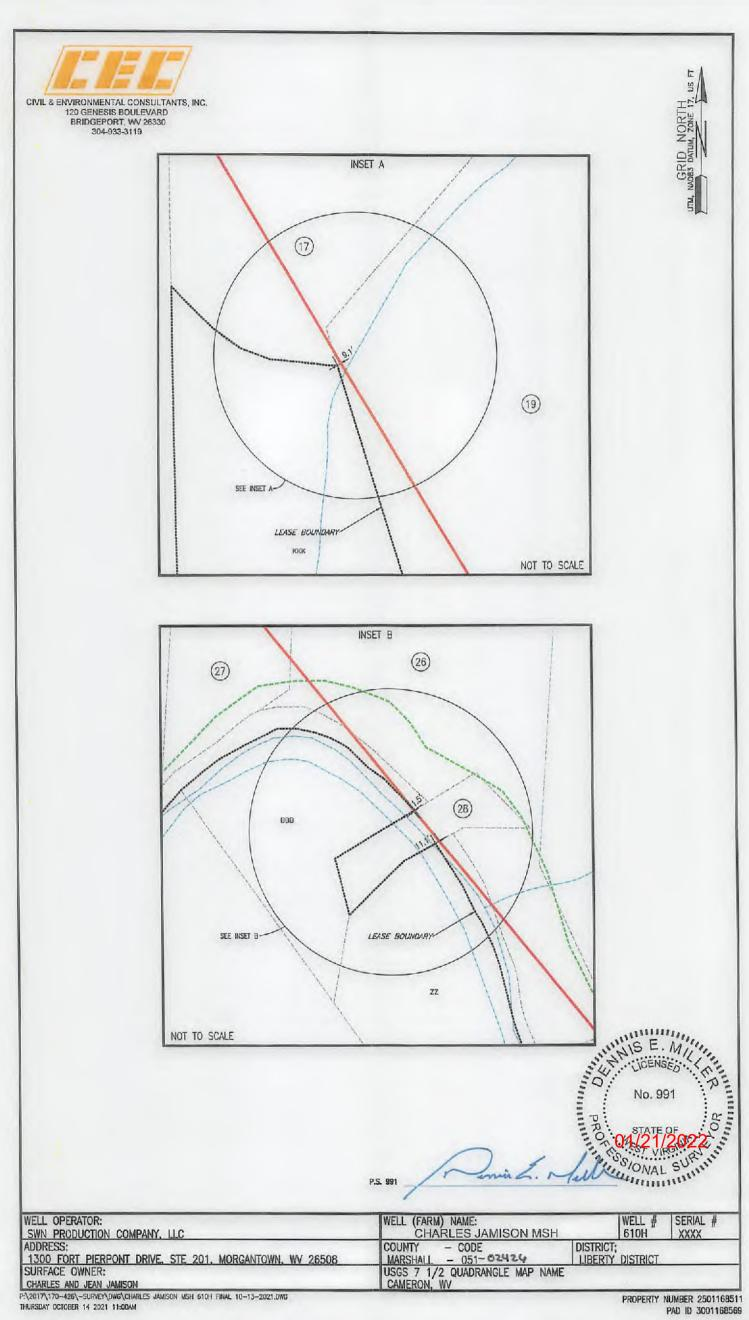
 Approved by:
 Date:
 Title:

 Name:
 Date:
 Date:

SWN PRODUCTION COMPANY, LLC - CONFIDENTIAL







1	
CIVIL &	ENVIRONMENTAL CONSULTANTS, INC.
	120 GENESIS BOULEVARD
	ERIDGEPORT, WV 26330
	304-933-3119

10 mm

RACT	WELL BORE TABLE FOR SURFACE OWNE SURFACE OWNER	TAX PARCEL
1	CHARLES AND JEAN JAMISON	07-007-0006
2	KENNELH WAYNE STEELE REVOCABLE LIVING TRUST AGREENENT	10000000
3	ANTHONY M. SKRYPEK	07-007-0010
4	ANTHONY M. SKRYPEK	07-006-0004
5	ANTHONY M. SKRYPEK	07-005-0005
6	CNX LAND, LLC	07-006-0006
7	CNX LAND, LLC	07-006-0009
8	MARSHALL COUNTY COAL COMPANY	
	ENX LAND, LLC	07-006-0009.1
9		07-006-0010
10	CO. RT. 23 ROW (CAMERON RIDGE ROAD)	The star star
11	MARVIN AND SHIRLEY BYARD	07-006-0013
12	MARVIN AND SHIRLEY BYARD	07-006-0014
13	ROBIN E. AND DONALD QUIGLEY	07-011-0001
14	CNX LAND, LLC	07-011-0008
15	FISH RIDGE ROAD ROW	
16	CNX LAND, LLC	07-011-0003
17	DOUGLAS AND DEANA MCCOMBS	07-011-0007
18	SCOTT C. MARLING AND JESSICA L. PARRY	07-011-0004
19	AMANDA MARIE LINDSEY, ANDREW DAVID MCCUROY AND TIMOTHY S. MCCURDY	07-011-0008
20	ELLEN MARIE QUIGLEY AND DIANA MATHEWS	07-011-0017
21	CO. RT. 96 ROW	
22	ANDREW DAVID MCCURDY	07-011-0017.1
23	HINKLE FAMILY TRUST	07-015-0001
24	DAVID W. JR. AND MELANIE A. HUMMEL	07-015-0001.1
25	DAVID W. JR. AND MELANIE A. HUMMEL	07-015-0017
26	MOUNTAIN VIEW REALTY LLC	07-015-0015
27	MOUNTAIN VIEW REALTY LLC	07-015-0016
28	BEAU V. MARTIN AND AMELIA D. YOUNG	07-015-0015.1
29	TREVOR L. NEELY	07-015-0012.1
30	CODY MILLER	07-015-0012
31	AMMON A. BURLEY, ET UX	07-020-0026
32	SEAN D. HALL AND DEBBIE L HALL	07-020-0028
33	RICARDO S. GREGG, ET UX	07-020-0032

	ADJOINING OWNERS TABLE	And the second second
TRACT	SURFACE OWNER	TAX PARCEL
A	MARSHALL COUNTY COAL RESOURCES INC.	07-007-0007
В	KENNETH WAYNE STEELE REVOCABLE LIVING TRUST AGREEMENT	07-007-0008.1
Ç	JEAN JAMISON	07-007-0009.1
D	ANTHONY M. SKRYPEK	07-005-0002
E	ANTHONY M. SKRYPEK	07-005-0003
F	ANTHONY M. SKRYPEK	07-006-0006.1
G	WANDA L. ALLMAN, ET AL	07-006-0015
H	MARKWEST LIBERTY MIDSTREAM AND RESOURCES LLC	07-006-0015.1
1	CNX LAND, LLC	07-006-0014.1
J	BARBARA J. REID AND SANDRA SUMPSTON	07-006-0019
К	DONALD MACK QUIGLEY	07-011-0011
1	LARRY C. WILLIAMS, ET UX	07-011-0009
М	DOUGLAS R. AND DEANA MCCOMBS	07-011-0009.
N	LARRY C. WILLIAMS, ET UX	07-011-0007.
0	RICKY JAY BERESFORD JR., ET UX	07-011-0015.

Ρ	DONALD MACK QUIGLEY, ET UX	07-011-0018
Q	DONALD MACK AND ROBIN QUIGLEY	07-011-0017.2
R	DIANA LYNN MATHEWS	07-011-0017.3
S	DOUGLAS R. AND REBECCA J. MCCOMBS	07-011-0019
T	APPALACHIA MIDSTREAM SERVICES LLC	07-015-0006
U	DAVID W. HUMMEL JR. AND MELANIE A. HUMMEL	07-015-0004
V	DAVID W. HUMMEL JR. AND MELANIE A. HUMMEL	07-015-0003
W	DAVID W. HUMMEL JR. AND MELANIE A. HUMMEL	07-015-0002
X		
Y	VERA S. CAIN - LIFE	07-015-0007
-	CLYDE F. HARRINGTON	07-015-0011
Z	AARON LEE AND BONNIE BARR	07-015-0010.1
AA	CHAD R. AND BETSY J. WILLIAMS	07-015-0010.2
BB	DONALD T. STUHMER AND KIMBERLY A. SCHMITT	07-015-0010
CC	WEST VIRGINA DEPARTMENT OF TRANSPORTATION, DIVISION OF HIGHWAYS	07-015-0013
DD	STATE ROAD COMMISSION VICTOR J. SEIFERT, ET UX - DARRELL H. II	07-020-0027.1
EE	AND VICTOR J. SEIFERI, ET DX - DARRELL H. II AND VICKI A. MCNEELY	07-020-0027
FF	TRIPLE J RANCH LLC	07-020-0028.2
GG	VEMURI HOME AND GARDEN LLC	07-020-0028.1
HH	TRIPLE J RANCH LLC	07-014-0038
11	ROGER B. KUPFER, ET AL	07-014-0042
JJ	CNX LAND, LLC	07-014-0043
KK	CNX LAND, LLC	07-0214-0025
LL	ANGELA JUNE WYKERT	07-021A-0001
MM	ANGELA JUNE WYKERT	07-021A-0019
NN	DONALD W. AND MARTHA J. KENNEDY	07-021A-0008.
00	RICARDO S. GREGG, ET UX	07-020-0031
PP	DONALD W. AND MARTHA J. KENNEDY	07-021-0001
QQ	ANDREW C. BROWN III	07-025-0004
RR	AMMON A. BURLEY, ET UX	07-025-0002.1
SS TT	AMMON A. BURLEY, ET UX	07-020-0005
UU	ZACCHEUS PROPERTIES LLC	07-020-0033
W	DENNIS DEAN HALL, ET UX	07-020-0035
WW	AMMON A. BURLEY	07-020-0037
XX	AMMON A. BURLEY	07-020-0024
W 77	MOUNTAIN VIEW REALTY, LLC.	07-020-0025
ZZ	MOUNTAIN VIEW REALTY, LLC.	07-015-0014 07-020-0032.1
BBB	JANEEN L. CZOLBA	07-015-0014.1
CCC	WILLIAM H. AND GAIL K. PORTER	07-015-0017.3
DDD	WILLIAM H. AND GALL K. PORTER	07-015-0017.1
EEE	WILLIAM H. AND GAIL K. PORTER	07-015-0017.2
FFF	CYNTHIA ANTILL, JOANNE M. HATZELL, CLAUDE R.	07-020-0023
	STEPHENS, JR. AND EDWARD K. STEPHENS	07-015-0019
GGG HHH	HINKLE FAMILY TRUST DANKEL W. DEVER, DAVID S. DEVER, GREGORY T. DEVER, JOHN	2 - 10 C - 10 - 2
	A. DEVER, LAWRENCE A. DEVER AND DEBORAH KAY KINCAID	
WI	ELLEN MARIE QUIGLEY	07-016-0036
JJJ	ANDREW MCCURDY ET UX	07-016-0036.2
KKK	ELLEN MARIE QUICLEY	07-011-0005
LEE	RUSSELL ALLEN JR. AND JODI D. DOTSON	07-016-0031
ммм	RYAN HILL	07-016-0031.
NNN	MICHAEL KNOWLTON	07-010-0025
000	CNX LAND, LLC	07-011-0002
PPP	JAN CAROL DOBBS, TRUSTEE OF THE G AND	07-010-0021
QQQ	JAN DOEBS FAMILY TRUST ROBIN E, AND DONALD QUIGLEY	07-010-0020
RRR	CNX LAND, LLC	07-006-0012
SSS	GAUL L. ZWICK - LIFE	07-006-0012.
तत	GAIL L. ZWICK - LIFE	07-007-0014
UUU	GAIL L. ZWICK - LIFE	07-006-0008
ww	GAIL L. ZWICK - LIFE	07-006-0007
WWW	GAIL L. ZWICK - LIFE	07-007-0012
XXX	TIMOTHY R. CAIN	07-007-0006.
		13-003-0006.
YYY	TIMOTHY R. CAIN 01/2	

API WELL #: _	47 STATE	051 COUNTY	02426 PERMIT	YYY ZZZ	TIMOTHY R. CAL MARSHALL COUNTY COAL RE	N 01/21/27-003-0006.2
REVISIONS:			COMPANY:		ULC Production	Mn [#] →V+° Company™
			OPERATOR'S WELL #:		JAMISON MSH 610H	DATE: 10-13-2021 DRAWN BY: K.E.S.
			DISTRICT: LIBERTY DISTRICT	COUNTY: MARSHALL	STATE: WV	SCALE: N/A DRAWING NO: 170-42 WELL LOCATION PLAT

F:\2017\170-426\-SURVEY.DWG\CHARLES JAMEON MSH 810H FINAL 10-13-2021.DWG THURSONY DCTOBER 14 2021 10:58AM

Operator's Well No. Charles Jamison MSH 610H

WW-6A1 (5/13)

INFORMATION SUPPLIED UNDER WEST VIRGINIA CODE Chapter 22, Article 6A, Section 5(a)(5) IN LIEU OF FILING LEASE(S) AND OTHER CONTINUING CONTRACT(S)

Under the oath required to make the verification on page 1 of this Notice and Application, I depose and say that I am the person who signed the Notice and Application for the Applicant, and that -

- (1) the tract of land is the same tract described in this Application, partly or wholly depicted in the accompanying plat, and described in the Construction and Reclamation Plan;
- (2) the parties and recordation data (if recorded) for lease(s) or other continuing contract(s) by which the Applicant claims the right to extract, produce or market the oil or gas are as follows:

Lease Name or Number	Grantor, Lessor, etc.	Grantee, Lessee, etc.	Royalty	Book/Page
	Se	e Exhibit		
			REC Office of (EIVED Dil and Gas

DEC 1 3 2021

WV Department of Environmental Protection

*Co-tenancy utilization - At least 7 mineral owners in tract and at least 75% of the royalty owners have consented to the lawful use or development of the oil or natural gas mineral property on the tract. The interests of the remaining co-tenants will be secured pursuant to the Co-tenancy Modernization and Majority Protection Act.

Acknowledgement of Possible Permitting/Approval In Addition to the Office of Oil and Gas

The permit applicant for the proposed well work addressed in this application hereby acknowledges the possibility of the need for permits and/or approvals from local, state, or federal entities in addition to the DEP. Office of Oil and Gas, including but not limited to the following:

- WV Division of Water and Waste Management
- WV Division of Natural Resources WV Division of Highways
- U.S. Anny Corps of Engineers
- U.S. Fish and Wildlife Service
- · County Floodplain Coordinator

The applicant further acknowledges that any Office of Oil and Gas permit in no way overrides, replaces, or nullifies the need for other permits/approvals that may be necessary and further affirms that all needed permits/approvals should be acquired from the appropriate authority before the affected activity is initiated.

Well Operator:	SWN Production Company, LLC		
By:	an		
Its:	Staff Landman		

Pag01/21/2022

	Tax Parcel	Lease Number	Lessor	Lessee	Royalty	Book/Page	% Interest Not Leased by Southwestern Production Company, LLC
	Tux / ditter		Cora Gosney and H.M. Gosney, her husband; O.L.		12.50%	342/268	0.00%
_		734613.000	Bruhn and Nola Bruhn, his wife; Dora W. Wagner,	The Manufacturers Light and Heat Company			
	7-7-6	724513-000	widow	Columbia Gas Transmission Corporation		422/204	
			The Manufacturers ugin and near dompting	Columbia Natural Resources, LLC		642/281 650/63	
			Columbia Gas Transmassion Corporation	Chesapeake Appalachia, LLC.		33/110	
			Columbia Natural Resources, LLC	SWN Production Company, LLC			0.00%
			Chesapeake Appalachia, LLC	The Manufacturers Light and Heat Company	12.50%	371/10	••••
2	7-7-11	724510-000	Agnes Prendergast, whow	Columbia Gas Transmission Corporation		422/204	
-			The Manufacturers Ugin and meat company	Columbia Natural Resources, LIC		642/281	
			Columbia Gas Transmission Corporation	Chesapeake Appalachia, L.L.C.		650/63	
			Columbia Natural Resources, LLC	SWN Production Company, LLC		33/110	
			Chesapeake Appalachia, LLC	The Manufacturers Light and Heat Company	12.50%	360/219	0.00%
	7-7-10	724509-000	Ella Welling, widow; and Edna Welling, widow			422/204	
3	/-/-10		The Manufacturers Light and Heat Company	Columbia Gas Transmission Corporation		642/281	
			Columbia Gas Transmission Corporation	Columbia Natural Resources, LLC		650/63	
			Columbia Natural Resources, LLC	Chesapeake Appalachia, LLC SWN Production Company, LLC		33/110	
			Chesapeake Appalachia, LLC	TH Exploration, LLC	17.00%	894/496	
		747598-001	Stone Hill Mineral Holdings, LLC	SWN Production Company, LLC		41/299	
			TH Exploration, LLC		12.50%	360/219	0.00%
		724509-000	Ella Welling, widow; and Edna Welling, widow	The Manufacturers Light and Heat Company		422/204	
4	7-6-4	124303-000	The Manufacturers Light and Heat Company	Columbia Gas Transmission Corporation		642/281	
			Columbia Gas Transmission Corporation	Columbia Natural Resources, LLC		650/63	
			Columbia Natural Resources, LLC	Chesapeake Appalachia, LLC		33/110	
			Chesapeake Appalachia, LLC	SWN Production Company, LLC	17.00%	894/496	
		747598-001	Stone Hill Mineral Holdings, LLC	TH Exploration, LLC		41/299	
		/4/390-071	TH Exploration, LLC	SWN Production Company, LLC	12.50%	360/219	0.00%
_			Ella Weiling, widow; and Edna Welling, widow	The Manufacturers Light and Heat Company	12.50%	422/204	
5	7-6-5	724509-000		Columbia Gas Transmission Corporation		642/281	
			The Manufacturers Light and Heat Company Columbia Gas Transmission Corporation	Columbia Natural Resources, LLC		650/63	
			Columbia Gas Transmission Coliporation	Chesapeake Appalachia, LLC		33/110	
			Columbia Natural Resources, LLC	SWN Production Company, LLC	17.00%	894/496	
			Chesapeake Appalachia, LLC Stone Hill Mineral Holdings, LLC	TH Exploration, LLC	17.00%	41/299	
		747598-001	TH Exploration, LLC	SWN Production Company, LLC			0.00%
				The Manufacturers Light and Heat Company	12.50%	360/219	
6	7-6-6	724509-000	Ella Welling, widow; and Edna Welling, widow	Columbia Gas Transmission Corporation		422/204	
-			The Manufacturers Light and Heat Company	Columbia Natural Resources, LLC		642/281	
			Columbia Gas Transmission Corporation	Chesapeake Appalachia, LLC		650/63	
			Columbia Natural Resources, LLC	SWN Production Company, LLC		33/110	
			Chesapeake Appatachia, LLC	TH Exploration, LLC	17.00%	894/496 41/299	
		747598-001	Stone Hill Mineral Holdings, LLC	SWN Production Company, LLC		150/426	0.00%
			TH Exploration, LLC Levi Rush and M.C. Rush, his wife	The Carnegie Natural Gas Company	12.50%		
	7 7-6-9	724598-000		The Manufacturers Light and Heat Company		3/93	
			The Carnegie Natural Gas Company	Columbia Gas Transmission Corporation		422/204	
			The Manufacturers Light and Heat Company	Columbia Gas Transmission Col poration Columbia Natural Resources, LLC		642/281	
			Columbia Gas Transmission Corporation	Columbia Natural Resources, coo Chesapeake Appalachia, LLC		650/63	
			Columbia Natural Resources, LLC	SWN Production Company, LLC		33/110	0.00%
			Chesapeake Appalachia, LLC	The Carnegie Natural Gas Company	12.50%	150/426	0.00%
-	8 7-6-9.1	724598-000	Levi Rush and M.C. Rush, his wife	The Manufacturers Light and Heat Company		3/93	
			The Carnegie Natural Gas Company			422/204	
			The Manufacturers Light and Heat Company	Columbia Gas Transmission Corporation		642/281	
			Columbia Gas Transmission Corporation	Columbia Natural Resources, LLC		650/63	
			Columbia Natural Resources, LLC	Chesapeake Appalachia, LLC		33/110	
			Chesapeake Appalachia, LLC	SWN Production Company, LLC		1096/15	9 0.00%
┡	9 7-6-10	FEE INTEREST	SWN Production Company, LLC				
	9 7-6-10					1096/15	9 0.00%
⊢	10 N/A	FEE INTEREST	SWN Production Company, LLC	d		% 164/25	•
	** 140		M. E. Davis, widow, Maude Davis for herself, an Maude Davis as Committee for George W. Davis	s, a L L Howard	12.50	vo 104152	-
		724629-000	Lunatic	The Cameron Heat and Light Company		166/53	9
1			L L Howard	The Cameron Heat and Light Company Municipal Gas Company of West Virginia		196/56	
			The Cameron Heat and Light Company	Municipal Gas Company of West Virginio The Cameron Heat and Light Company		195/36	
			Municipal Gas Company of West Virginia	Cameron Gas Company		227/26	0
			The Cameron Heat and Light Company		v	351/20	14
			Cameron Gas Company	The Manufacturers Light and Heat Company	T	422/20	
1			The Manufacturers Light and Heat Company	Columbia Gas Transmission Corporation		642/2	
			Columbia Gas Transmission Corporation	Columbia Natural Resources, LLC		650/6	
1			Columbia Gas Transitission Colpetentia Columbia Natural Resources, LLC	Chesapeake Appalachia, LLC		33/11	
			Charanaske Annatachia, LLC	SWN Production Company, LLC		30121	
L			A. F. Denie wordow Maude Davis for herself, a	nd	12.5	0% 164/2	59 0.00
			Maude Davis as Committee for George W. Dav	ds, a L. L. Howard			

			L. L. Howard	The Cameron Heat and Light Company		166/539	
			The Cameron Heat and Light Company	Municipal Gas Company of West Virginia		196/566	
			Municipal Gas Company of West Virginia	The Cameron Heat and Light Company		195/360	
			The Cameron Heat and Light Company	Cameron Gas Company		227/260	
			Cameron Gas Company	The Manufacturers Light and Heat Company		351/204	
			The Manufacturers Light and Heat Company	Columbia Gas Transmission Corporation		422/204	
			Columbia Gas Transmission Corporation	Columbia Natural Resources, LLC		642/281	
			Columbia Natural Resources, LLC	Chesapeake Appalachia, LLC		650/63	
			Chesapeake Appalachia, LLC	SWN Production Company, LLC		33/110	
			M. E. Davis, widow, Maude Davis for herself, and	1 4 11	13 50%	164/350	0.00%
12	7-6-14	724629-000	Maude Davis as Committee for George W. Davis, a Lunatic	L. L. Howard	12.50%	164/259	0.00%
			L. L. Howard	The Cameron Heat and Light Company		166/539	
			The Cameron Heat and Light Company	Municipal Gas Company of West Virginia		196/565	
			Municipal Gas Company of West Virginia	The Cameron Heat and Light Company		195/360	
			The Cameron Heat and Light Company	Cameron Gas Company		227/260	
			Cameron Gas Company	The Manufacturers Light and Heat Company		351/204	
			The Manufacturers Light and Heat Company	Columbia Gas Transmission Corporation		422/204	
			Columbia Gas Transmission Corporation	Columbia Natural Resources, LLC		642/281	
			Columbia Natural Resources, LLC	Chesapeake Appalachia, LLC		650/63 33/110	
			Chesapeake Appalachia, LLC	SWN Production Company, LLC		33/110	·
13	7-11-1	724471-000	Jack Buzzard and Alice Buzzard, wife; Barbara L. Yeater, widow; Willa R. Clark, widow; and Margaret F. Howard and Gene E. Howard, husband	Columbia Gas Transmission Corporation	12.50%	566/316	0.00%
			Columbia Gas Transmission Corporation	Columbia Natural Resources, LLC		642/281	
			Columbia Natural Resources, LLC	Chesapeake Appalachia, LLC.		650/63	
			Chesapeake Appalachia, LLC	SWN Production Company, LLC		33/110	
		740322 000			20.00%	1060/502	
		749266-000	Chestnut Holdings, Inc., a Florida corporation	SWN Production Company, LLC		-	
14	7-11-8	724373-000	W. C. Fish and Ruth J. Fish, his and wife	The Wheeling Natural Gas Company	12.50%	140/305	0.00%
			The Wheeling Natural Gas Company	The Manufacturers Light and Heat Company		148/389	
			The Manufacturers Light and Heat Company	Columbia Gas Transmission Corporation		422/204	
			Columbia Gas Transmission Corporation	Columbia Natural Resources, LLC		642/281	
			Columbia Natural Resources, LLC	Chesapeake Appalachia, LLC.		650/63	
			Chesapeake Appalachia, LLC	SWN Production Company, LLC		33/110	
15	N/A	724373-000	W. C. Fish and Ruth J. Fish, his and wife	The Wheeling Natural Gas Company	12.50%	140/305	0.00%
-	-		The Wheeling Natural Gas Company	The Manufacturers Light and Heat Company		148/389	
			The Manufacturers Light and Heat Company	Columbia Gas Transmission Corporation		422/204	
			Columbia Gas Transmission Corporation	Columbia Natural Resources, LLC		642/281	
			Columbia Natural Resources, LLC	Chesapeake Appalachia, L.L.C.		650/63	
			Chesapeake Appalachia, LLC	SWN Production Company, LLC		33/110	
		724374-000	W. C. Fish and Ruth J. Fish, his wife; and George E. Fish and Cora Fish, his wife The Udwarlian Natural Can Company	Ine wheeling Natural Gas Company	12.50%	140/302	
			The Wheeling Natural Gas Company	The Manufacturers Light and Heat Company		148/389	
			The Manufacturers Light and Heat Company	Columbia Gas Transmission Corporation		422/204	
			Columbia Gas Transmission Corporation	Columbia Natural Resources, LLC		642/281	
			Columbia Natural Resources, LLC	Chesapeake Appalachia, L.L.C.		650/63	
_			Chesapeake Appalachia, LLC	SWN Production Company, LLC		33/110	
16	7-11-3	724374-000	W. C. Fish and Ruth J. Fish, his wife; and George E. Fish and Cora Fish, his wife The Wheeling Natural Gas Company.	ine wheeling Natural Gas Company	12.50%	140/302	0.00%
			The Wheeling Natural Gas Company	The Manufacturers Light and Heat Company		148/389	
			The Manufacturers Light and Heat Company	Columbia Gas Transmission Corporation		422/204	
			Columbia Gas Transmission Corporation	Columbia Natural Resources, LLC		642/281	
			Columbia Natural Resources, LLC	Chesapeake Appatachia, L.L.C.		650/63	
		_	Chesapeake Appalachia, LLC	SWN Production Company, LLC		33/110	
_			Evanna Clouston Bennigton, widow; Sarah E. Carson,				
17	7-11-7	724616-000	widow; Brtha Wise and Clarence H. Wise, her husband; Winnie Robinson and Frank Robinson, her husband; Touris L. Nuss, widow; Mary Varden, widow Aleo Nillians and Beth Millians bits wide between a	The Manufacturers Light and Heat Company	12.50%	326/461	0,00%
			Alan Williams and Betty Williams, his wife; Robert A. Williams, single The Manufacturers Light and Heat Company	Columbia Gas Transmission Corporation		422/204	
			Columbia Gas Transmission Corporation	Columbia Gas Transmission Corporation Columbia Natural Resources, LLC		422/204 642/281	
			Columbia Natural Resources, LLC	Chesapeake Appalachia, LLC.		650/63	
			Chesapeake Appalachia, LLC	SWN Production Company, LLC		33/110	
18	p/o 7·11-4	724374-000	W. C. Fish and Ruth J. Fish, his wife; and George E. Fish and Cora Fish, his wife	h The Wheoling Natural Gas Company	12.50%	140/302	0.00%
			The Wheeling Natural Gas Company	The Manufacturers Light and Heat Company		148/389	
			The Manufacturers Light and Heat Company	Columbia Gas Transmission Corporation		422/204	PEn
			Columbia Gas Transmission Corporation	Columbia Natural Resources, LLC		642/281	Office of A
			Columbia Natural Resources, LLC	Chesapeake Appalachia, LLC.		650/63	RECEIVED Office of Oil and
			Chesapeake Appalachia, LLC	SWN Production Company, LLC		33/110	
	p/o 7-11-4	724365-000	George Chambers and Annie Chambers, his wife	Clinton Oil and Gas Company	12.50%	137/425	
	P1 ~ 1 - 22-4				12.30%		
			Clinton Oil and Gas Company	The Wheeling Natural Gas Company		150/36	WV Department vironmental Prote

			The Wheeling Natural Gas Company	The Manufacturers Light and Heat Company		148/389	
			The Manufacturers Light and Heat Company	Columbia Gas Transmission Corporation		422/204	
			Columbia Gas Transmission Corporation	Columbia Natural Resources, LLC		642/281	
			Columbia Natural Resources, LLC	Chesapeake Appalachia, L.L.C.		650/63	
			Chesapeake Appalachia, LLC	SWN Production Company, LLC		33/110	
19	7-11-6	724356-000	Frank Quigley and Catharine Quigley, his wife	T. L. Davis	12.50%	132/551	0.00%
			T. L. Davis	The Wheeling Natural Gas Company		150/56	
			The Wheeling Natural Gas Company	The Manufacturers Light and Heat Company		148/389	
			The Manufacturers Light and Heat Company	Columbia Gas Transmission Corporation		422/204	
			Columbia Gas Transmission Corporation	Columbia Natural Resources, LLC		642/281	
			Columbia Natural Resources, LLC	Chesapeake Appalachia, LLC.		650/63	
			Chesapeake Appalachia, LLC	SWN Production Company, LLC		33/110	
20	7-11-17	724380-000	J. P. Reid and Mary C. Reid, his wife; and L. F. Wilhelm and Jennie Wähelm, his wife	The Manufacturers Light and Heat Company	12.50%	147/449	0.00%
			The Wheeling Natural Gas Company	The Manufacturers Light and Heat Company		148/389	
			The Manufacturers Light and Heat Company	Columbia Gas Transmission Corporation		422/204	
			Columbia Gas Transmission Corporation	Columbia Natural Resources, LLC		642/281	
			Columbia Natural Resources, LLC	Chesapeake Appalachia, L.L.C.		650/63	
			Chesapeake Appalachia, LLC	SWN Production Company, LLC		33/110	
21	N/A	724380-000	J. P. Reid and Mary C. Reid, his wife; and L F. Wilhelm and Jennie Wilhelm, his wife	The Manufacturers Light and Heat Company	12.50%	147/449	0.00%
			The Wheeling Natural Gas Company	The Manufacturers Light and Heat Company		148/389	
			The Manufacturers Light and Heat Company	Columbia Gas Transmission Corporation		422/204	
			Columbia Gas Transmission Corporation	Columbia Natural Resources, LLC		642/281	
			Columbia Natural Resources, LLC	Chesapeake Appalachia, L.L.C.		650/63	
			Chesapeake Appalachia, LLC	SWN Production Company, LLC		33/110	
22	7-11-17.1	724380-000	J. P. Reid and Mary C. Reid, his wife; and L. F. Wilhelm and Jennie Wilhelm, his wife	The Manufacturers Light and Heat Company	12.50%	147/449	0.00%
			The Wheeling Natural Gas Company	The Manufacturers Light and Heat Company		148/389	
			The Manufacturers Light and Heat Company	Columbia Gas Transmission Corporation		422/204	
			Columbia Gas Transmission Corporation	Columbia Natural Resources, LLC		642/281	
			Columbia Natural Resources, LLC	Chesapeake Appalachia, L.L.C.		650/63	
			Chesapeake Appalachia, LLC	SWN Production Company, LLC		33/110	
23	7-15-1	744485-000	William Hinkle and Sarah E. Hinkle, his wife	The Wheeling Natural Gas Company	12.50%	130/245	0.00%
			The Wheeling Natural Gas Company	The Manufacturers Light and Heat Company		148/389	
			The Manufacturers Light and Heat Company	Columbia Gas Transmission Corporation		422/204	
			Columbia Gas Transmission Corporation	Columbia Natural Resources, LLC		642/281	
			Columbia Natural Resources, LLC	Chesapeake Appalachia, L.L.C.		650/63	
			Chesapeake Appalachia, LLC	SWN Production Company, LLC		33/110	
			W.H. Hinkle and Leona Hinkle, his wife; R.C.				
			Hinkle and Edna Hinkle, his wife; S.F. Hinkle				
24	p/o 7-15-1.1	734197-000	and Nora Hinkle, his wife; Carl P. Hinkle and Mabel Hinkle, his wife; Margaret McCutcheon	The Manufacturers Light and Heat Company	12.50%	187/471	0.00%
			and J. Mack McCutcheon, her husband; and				
			Mary Shepherd and J.R. Shepherd, her husband				
			The Manufacturers Light and Heat Company	Columbia Gas Transmission Corporation		422/204	
			Columbia Gas Transmission Corporation	Columbia Natural Resources, LLC		537/518	
			Columbia Natural Resources, LLC	Chesapeake Appalachia, L.L.C.		650/63	
			Chesapeake Appalachia, LLC	SWN Production Company, LLC		33/110	
			W.H. Hinkle and Leona Hinkle, his wife; R.C.				
			Hinkle and Edna Hinkle, his wife; S.F. Hinkle and Nora Hinkle, his wife; Carl P. Hinkle and				
	p/o 7-15-1.1	734197-000	Mabel Hinkle, his wife; Carl P. Hinkle and Mabel Hinkle, his wife; Margaret McCutcheon	The Manufacturers Light and Heat Company	12.50%	187/471	0.00%
			and J. Mack McCutcheon, her husband; and				
			Mary Shepherd and J.R. Shepherd, her husband				
			The Manufacturers Light and Heat Company	Columbia Gas Transmission Corporation		422/204	
			Columbia Gas Transmission Corporation	Columbia Natural Resources, LLC		537/518	
			Columbia Natural Resources, LLC Chesapeake Appalachia, LLC	Chesapeake Appalachia, L.L.C. SWN Production Company, LLC		650/63 33/110	
25	7-15-17	724399-000	Sadie M. Spragg, widow	The Manufacturers Light and Heat Company	12.50%	326/519	0.00%
			The Manufacturers Light and Heat Company	Columbia Gas Transmission Corporation		422/204	
			Columbia Gas Transmission Corporation	Columbia Natural Resources, LLC		642/281	
			Columbia Natural Resources, LLC	Chesapeake Appalachia, LLC.		650/63	
						33/110	
			Chesapeake Appalachia, LLC	SWN Production Company, LLC		22/220	
26	p/o 7-15-15	724505-000	Lee E. McCleary and Isabell McCleary, his wife; Grace		12.50%		0.00%
26	p/o 7-15-15	724505-000	Lee E. McCleary and Isabell McCleary, his wife; Grace McCleary, single, Susan G. Smith Heirs; and Eleanor Dunham, widow	SWN Production Company, LLC The Manufacturers Light and Heat Company	12.50%	353/465	0.00%
26	p/o 7-15-15	724505-000	Lee E. McCleary and Isabell McCleary, his wife; Grace McCleary, single, Susan G. Smith Heirs; and Eleanor Dunham, widow The Manufacturers Light and Heat Company	The Manufacturers Light and Heat Company Columbia Gas Transmission Corporation	12.50%	353/465 422/204	0.00%
26	p/o 7-15-15	724505-000	Lee E. McCleary and Isabell McCleary, his wife; Grace McCleary, single, Susan G. Smith Heirs; and Eleanor Dunham, widow The Manufacturers Light and Heat Company Columbia Gas Transmission Corporation	The Manufacturers Light and Heat Company Columbia Gas Transmission Corporation Columbia Natural Resources, LLC	12.50%	353/465 422/204 642/281	0.00%
26	p/o 7-15-15	724505-000	Lee E. McCleary and Isabell McCleary, his wife; Grace McCleary, single, Susan G. Smith Heirs; and Eleanor Dunham, widow The Manufacturers Light and Heat Company	The Manufacturers Light and Heat Company Columbia Gas Transmission Corporation	12.50%	353/465 422/204	0.00%

			Isabel Fowler, single; Laverne Stinger				
			Oliver and Thomas M. Oliver, her				
	p/o 7-15-15	724506-000	husband; Clara P. Hopkins, widow; Effie M. Wallace, single; and Maggie	The Manufacturers Light and Heat Company	12.50%	361/573	0.00%
			Entern. Watace, single, and Maggie Buzzard, widow				
			The Manufacturers Light and Heat Company	Columbia Gas Transmission Corporation		422/204	
			Columbia Gas Transmission Corporation	Columbia Natural Resources, LLC		642/281	
			Columbia Natural Resources, LLC	Chesapeake Appalachia, L.L.C.		650/63	
			Chesapeake Appalachia, LLC	SWN Production Company, LLC		33/110	
			Isabel Fowler, single; Laverne Stinger Oliver and Thomas M. Oliver, her				
27	7-15-16	724506-000	husband; Clara P. Hopkins, widow;	The Manufacturers Light and Heat Company	12.50%	361/573	0.00%
			Effie M. Wallace, single; and Maggie				
			Buzzard, widow The Manufacturers Light and Heat Company	Columbia Gas Transmission Corporation		422/204	
			Columbia Gas Transmission Corporation	Columbia Natural Resources, LLC		642/281	
			Columbia Natural Resources, LLC	Chesapeake Appalachia, L.L.C.		650/63	
			Chesapeake Appalachia, LLC	SWN Production Company, LLC		33/110	
20	-/- 7 45 15 1	724484-000	Effie M. Wallace, single; Maggie Wallace Buzzard,		12.50%	353/281	0.00%
28	p/o 7-15-15.1	724404+000	widow	The Manufacturers Light and Heat Company	12.50%		0.0076
			The Manufacturers Light and Heat Company	Columbia Gas Transmission Corporation		422/204	
			Columbia Gas Transmission Corporation	Columbia Natural Resources, LLC		642/281	
			Columbia Natural Resources, LLC	Chesapeake Appalachia, L.L.C.		650/63	
			Chesapeake Appalachia, LLC Isabel Fowler, single; Laverne Stinger	SWN Production Company, LLC		33/110	
			Oliver and Thomas M. Oliver, her				
	p/o 7-15-15.1	724506-000	husband; Clara P. Hopkins, widow;	The Manufacturers Light and Heat Company	12.50%	361/573	0.00%
			Effie M. Wallace, single; and Maggie				
			Buzzard, widow The Manufacturers Light and Heat Company	Columbia Gas Transmission Corporation		422/204	
			Columbia Gas Transmission Corporation	Columbia Natural Resources, LLC		642/281	
			Columbia Natural Resources, LLC	Chesapezke Appalachia, L.L.C.		650/63	
			Chesapeake Appalachia, LLC	SWN Production Company, LLC		33/110	
			tee E. McCleary and Isabell McCleary, his wife; Grace				,
29	7-15-12.1	724505-000	McCleary, single, Susan G. Smith Heirs; and Eleanor Dunham, widow	The Manufacturers Light and Heat Company	12.50%	353/465	0.00%
			The Manufacturers Light and Heat Company	Columbia Gas Transmission Corporation		422/204	
			Columbia Gas Transmission Corporation	Columbia Natural Resources, LLC		642/281	
			Columbia Natural Resources, LLC	Chesapeake Appalachia, L.L.C.		650/63	
			Chesapeake Appalachia, LLC	SWN Production Company, LLC		33/110	
			Lee E. McCleary and Isabell McCleary, his wife; Grace				
30	7-15-12	724505-000	McCleary, single, Susan G. Smith Heirs; and Eleanor Dunbarn, widow	The Manufacturers Light and Heat Company	12.50%	353/465	0.00%
			Dunham, widow The Manufacturers Light and Heat Company	Columbia Gas Transmission Corporation		422/204	
			Columbia Gas Transmission Corporation	Columbia Natural Resources, LLC		642/281	
			Columbia Natural Resources, LLC	Chesapeake Appalachia, L.L.C.		650/63	
_				Chesapeake Appalachia, L.L.C. SWN Production Company, LLC		650/63 33/110	
31	p/o 7-20-26	724261-009	Columbia Natural Resources, LLC Chesapeake Appalachia, LLC Ammon A. Burley and Flora Joanne Burley, husband	SWN Production Company, LLC	TBD	33/110	0.00%
31	p/o 7-20-26	724261-009	Columbia Natural Resources, LLC Chesapeake Appalachia, LLC Ammon A. Burley and Flora Joanne Burley, husband and wife	SWN Production Company, LLC TH Exploration, LLC	TBD	33/110 844/337	0.00%
31	p/o 7-20-26		Columbia Natural Resources, LLC Chesapeake Appalachia, LLC Ammon A. Burley and Flora Joanne Burley, husband and wife TH Exploration, LLC	SWN Production Company, LLC TH Exploration, LLC SWN Production Company, LLC		33/110 844/337 41/299	0.00%
31	p/o 7-20-26	724261-009 725752-001	Columbia Natural Resources, LLC Chesapeake Appalachia, LLC Ammon A. Burley and Flora Joanne Burley, husband and wife	SWN Production Company, LLC TH Exploration, LLC	TBD 12.50%	33/110 844/337	0.00%
31	p/o 7-20-26		Columbia Natural Resources, LLC Chesapeake Appalachia, LLC Ammon A. Burley and Flora Joanne Burley, husband and wife TH Exploration, LLC Rosemary Cain, a married woman dealing in her sole	SWN Production Company, LLC TH Exploration, LLC SWN Production Company, LLC		33/110 844/337 41/299	0.00%
31	p/o 7-20-26		Columbia Natural Resources, LLC Chesapeake Appalachia, LLC Ammon A. Burley and Flora Joanne Burley, husband and wife TH Exploration, LLC Rosemary Cain, a married woman dealing in her sole and separate property Chesapeake Appalachia, LLC Elizabeth Ann Cain, a married woman dealing in her	SWN Production Company, LLC TH Exploration, LLC SWN Production Company, LLC Chesapeake Appalachia, LLC		33/110 844/337 41/299 685/227	0.00%
31	p/o 7-20-26	725752-001	Columbia Natural Resources, LLC Chesapeake Appalachia, LLC Ammon A. Burley and Flora Joanne Burley, husband and wife TH Exploration, LLC Rosemary Cain, a married woman dealing in her sole and separate property Chesapeake Appalachia, LLC Elizabeth Ann Cain, a married woman dealing in her sole and separate property	SWN Production Company, LLC TH Exploration, LLC SWN Production Company, LLC Chesapeake Appalachia, LLC SWN Production Company, LLC Chesapeake Appalachia, LLC	12.50%	33/110 844/337 41/299 685/227 33/110 685/235	0.00%
31	p/o 7-20-26	725752-001 725752-002	Columbia Natural Resources, LLC Chesapeake Appalachia, LLC Ammon A. Burley and Flora Joanne Burley, husband and wife TH Exploration, LLC Rosemary Cain, a married woman dealing in her sole and separate property Chesapeake Appalachia, LLC Elizabeth Ann Cain, a married woman dealing in her sole and separate property Chesapeake Appalachia, LLC	SWN Production Company, LLC TH Exploration, LLC SWN Production Company, LLC Chesapeake Appalachia, LLC SWN Production Company, LLC Chesapeake Appalachia, LLC SWN Production Company, LLC	12.50 % 12.50%	33/110 844/337 41/299 685/227 33/110 685/235 33/110	0.00%
31	p/o 7-20-26	725752-001	Columbia Natural Resources, LLC Chesapeake Appalachia, LLC Ammon A. Burley and Flora Joanne Burley, husband and wife TH Exploration, LLC Rosemary Cain, a married woman dealing in her sole and separate property Chesapeake Appalachia, LLC Elizabeth Ann Cain, a married woman dealing in her sole and separate property Chesapeake Appalachia, LLC Beulah Kathleen Mackey, a widow	SWN Production Company, LLC TH Exploration, LLC SWN Production Company, LLC Chesapeake Appalachia, LLC SWN Production Company, LLC Chesapeake Appalachia, LLC SWN Production Company, LLC Chesapeake Appalachia, LLC	12.50%	33/110 844/337 41/299 685/227 33/110 685/235 33/110 685/231	0.00%
31	p/o 7-20-26	725752-001 725752-002	Columbia Natural Resources, LLC Chesapeake Appalachia, LLC Ammon A. Burley and Flora Joanne Burley, husband and wife TH Exploration, LLC Rosemary Cain, a married woman dealing in her sole and separate property Chesapeake Appalachia, LLC Elizabeth Ann Cain, a married woman dealing in her sole and separate property Chesapeake Appalachia, LLC	SWN Production Company, LLC TH Exploration, LLC SWN Production Company, LLC Chesapeake Appalachia, LLC SWN Production Company, LLC Chesapeake Appalachia, LLC SWN Production Company, LLC	12.50 % 12.50%	33/110 844/337 41/299 685/227 33/110 685/235 33/110	0.00%
31	p/o 7-20-26	725752-001 725752-002 725752-003	Columbia Natural Resources, LLC Chesapeake Appalachia, LLC Ammon A. Burley and Flora Joanne Burley, husband and wife TH Exploration, LLC Rosemary Cain, a married woman dealing in her sole and separate property Chesapeake Appalachia, LLC Elizabeth Ann Cain, a married woman dealing in her sole and separate property Chesapeake Appalachia, LLC Beulah Kathleen Mackey, a widow Chesapeake Appalachia, LLC	SWN Production Company, LLC TH Exploration, LLC SWN Production Company, LLC Chesapeake Appalachia, LLC SWN Production Company, LLC Chesapeake Appalachia, LLC SWN Production Company, LLC Chesapeake Appalachia, LLC SWN Production Company, LLC	12.50% 12.50% 12.50%	33/110 844/337 41/299 685/227 33/110 685/235 33/110 685/231 33/110	0.00%
31	p/o 7-20-26	725752-001 725752-002 725752-003	Columbia Natural Resources, LLC Chesapeake Appalachia, LLC Ammon A. Burley and Flora Joanne Burley, husband and wife TH Exploration, LLC Rosemary Cain, a married woman dealing in her sole and separate property Chesapeake Appalachia, LLC Elizabeth Ann Cain, a married woman dealing in her sole and separate property Chesapeake Appalachia, LLC Beulah Kathleen Mackey, a widow Chesapeake Appalachia, LLC Charles F. Geho, a widower Chesapeake Appalachia, LLC	SWN Production Company, LLC TH Exploration, LLC SWN Production Company, LLC Chesapeake Appalachia, LLC SWN Production Company, LLC	12.50% 12.50% 12.50%	33/110 844/337 41/299 685/227 33/110 685/235 33/110 685/231 33/110 685/231	0.00%
31	p/o 7-20-26	725752-001 725752-002 725752-003	Columbia Natural Resources, LLC Chesapeake Appalachia, LLC Ammon A. Burley and Flora Joanne Burley, husband and wife TH Exploration, LLC Rosemary Cain, a married woman dealing in her sole and separate property Chesapeake Appalachia, LLC Elizabeth Ann Cain, a married woman dealing in her sole and separate property Chesapeake Appalachia, LLC Beulah Kathleen Mackey, a widow Chesapeake Appalachia, LLC Charles F. Geho, a widower Chesapeake Appalachia, LLC Kathy Watkins Hoopes, also known as Kathy J. Hoopes also known as Kathy Hoopes, a married woman	SWN Production Company, LLC TH Exploration, LLC SWN Production Company, LLC Chesapeake Appalachia, LLC SWN Production Company, LLC	12.50% 12.50% 12.50%	33/110 844/337 41/299 685/227 33/110 685/235 33/110 685/231 33/110 685/231	0.00%
31	p/o 7-20-26	725752-001 725752-002 725752-003 725752-004	Columbia Natural Resources, LLC Chesapeake Appalachia, LLC Ammon A. Burley and Flora Joanne Burley, husband and wife TH Exploration, LLC Rosemary Cain, a married woman dealing in her sole and separate property Chesapeake Appalachia, LLC Elizabeth Ann Cain, a married woman dealing in her sole and separate property Chesapeake Appalachia, LLC Beulah Kathleen Mackey, a widow Chesapeake Appalachia, LLC Charles F. Geho, a widower Chesapeake Appalachia, LLC Kathy Watkins Hoopes, also known as Kathy J. Hoopes	SWN Production Company, LLC TH Exploration, LLC SWN Production Company, LLC Chesapeake Appalachia, LLC	12.50% 12.50% 12.50% 12.50%	33/110 844/337 41/299 685/227 33/110 685/235 33/110 685/231 33/110 685/373 33/110	0.00%
31	p/o 7-20-26	725752-001 725752-002 725752-003 725752-004 725752-005	Columbia Natural Resources, LLC Chesapeake Appalachia, LLC Ammon A. Burley and Flora Joanne Burley, husband and wife TH Exploration, LLC Rosemary Cain, a married woman dealing in her sole and separate property Chesapeake Appalachia, LLC Elizabeth Ann Cain, a married woman dealing in her sole and separate property Chesapeake Appalachia, LLC Beulah Kathleen Mackey, a widow Chesapeake Appalachia, LLC Charles F. Geho, a widower Chesapeake Appalachia, LLC Kathy Watkins Hoopes, also known as Kathy J. Hoopes also known as Kathy Hoopes, a married woman dealing in her sole and separate property Chesapeake Appalachia, LLC Kathy Watkins Hoopes, also known as Kathy J. Hoopes	SWN Production Company, LLC TH Exploration, LLC SWN Production Company, LLC Chesapeake Appalachia, LLC SWN Production Company, LLC	12.50% 12.50% 12.50% 12.50%	33/110 844/337 41/299 685/227 33/110 685/235 33/110 685/231 33/110 685/373 33/110 685/369 33/110	0.00%
31	p/o 7-20-26	725752-001 725752-002 725752-003 725752-004	Columbia Natural Resources, LLC Chesapeake Appalachia, LLC Ammon A. Burley and Flora Joanne Burley, husband and wife TH Exploration, LLC Rosemary Cain, a married woman dealing in her sole and separate property Chesapeake Appalachia, LLC Elizabeth Ann Cain, a married woman dealing in her sole and separate property Chesapeake Appalachia, LLC Beulah Kathleen Mackey, a widow Chesapeake Appalachia, LLC Charles F. Geho, a widower Chesapeake Appalachia, LLC Charles F. Geho, a widower Chesapeake Appalachia, LLC Kathy Watkins Hoopes, also known as Kathy J. Hoopes also known as Kathy Hoopes, a married woman dealing in her sole and separate property Chesapeake Appalachia, LLC Donald Marlin Watkins, also known as Marlin Watkins a married man dealing in his sole and separate	SWN Production Company, LLC TH Exploration, LLC SWN Production Company, LLC Chesapeake Appalachia, LLC SWN Production Company, LLC	12.50% 12.50% 12.50% 12.50%	33/110 844/337 41/299 685/227 33/110 685/235 33/110 685/231 33/110 685/373 33/110 685/369	0.00%
31	p/o 7-20-26	725752-001 725752-002 725752-003 725752-004 725752-005	Columbia Natural Resources, LLC Chesapeake Appalachia, LLC Ammon A. Burley and Flora Joanne Burley, husband and wife TH Exploration, LLC Rosemary Cain, a married woman dealing in her sole and separate property Chesapeake Appalachia, LLC Elizabeth Ann Cain, a married woman dealing in her sole and separate property Chesapeake Appalachia, LLC Beulah Kathleen Mackey, a widow Chesapeake Appalachia, LLC Charles F. Geho, a widower Chesapeake Appalachia, LLC Kathy Watkins Hoopes, also known as Kathy J. Hoopes also known as Kathy Hoopes, a married woman dealing in her sole and separate property Chesapeake Appalachia, LLC Donald Marlin Watkins, also known as Marlin Watkins a married man dealing in his sole and separate property	SWN Production Company, LLC TH Exploration, LLC SWN Production Company, LLC Chesapeake Appalachia, LLC	12.50% 12.50% 12.50% 12.50%	33/110 844/337 41/299 685/227 33/110 685/235 33/110 685/231 33/110 685/373 33/110 685/369 33/110 685/365	0.00%
31	p/o 7-20-26	725752-001 725752-002 725752-003 725752-004 725752-005	Columbia Natural Resources, LLC Chesapeake Appalachia, LLC Ammon A. Burley and Flora Joanne Burley, husband and wife TH Exploration, LLC Rosemary Cain, a married woman dealing in her sole and separate property Chesapeake Appalachia, LLC Elizabeth Ann Cain, a married woman dealing in her sole and separate property Chesapeake Appalachia, LLC Beulah Kathleen Mackey, a widow Chesapeake Appalachia, LLC Charles F. Geho, a widower Chesapeake Appalachia, LLC Kathy Watkins Hoopes, also known as Kathy J. Hoopes also known as Kathy Hoopes, a married woman dealing in her sole and separate property Chesapeake Appalachia, LLC Donald Marlin Watkins, also known as Marlin Watkins a married man dealing in his sole and separate property Chesapeake Appalachia, LLC	SWN Production Company, LLC TH Exploration, LLC SWN Production Company, LLC Chesapeake Appalachia, LLC SWN Production Company, LLC	12.50% 12.50% 12.50% 12.50%	33/110 844/337 41/299 685/227 33/110 685/235 33/110 685/231 33/110 685/373 33/110 685/369 33/110	0.00%
31	p/o 7-20-26	725752-001 725752-002 725752-003 725752-004 725752-005	Columbia Natural Resources, LLC Chesapeake Appalachia, LLC Ammon A. Burley and Flora Joanne Burley, husband and wife TH Exploration, LLC Rosemary Cain, a married woman dealing in her sole and separate property Chesapeake Appalachia, LLC Elizabeth Ann Cain, a married woman dealing in her sole and separate property Chesapeake Appalachia, LLC Beulah Kathleen Mackey, a widow Chesapeake Appalachia, LLC Charles F. Geho, a widower Chesapeake Appalachia, LLC Kathy Watkins Hoopes, also known as Kathy J. Hoopes also known as Kathy Hoopes, a married woman dealing in her sole and separate property Chesapeake Appalachia, LLC Donald Marlin Watkins, also known as Marlin Watkins a married man dealing in his sole and separate property	SWN Production Company, LLC TH Exploration, LLC SWN Production Company, LLC Chesapeake Appalachia, LLC	12.50% 12.50% 12.50% 12.50%	33/110 844/337 41/299 685/227 33/110 685/235 33/110 685/231 33/110 685/373 33/110 685/369 33/110 685/365	0.00%
31	p/o 7-20-26	725752-001 725752-002 725752-003 725752-004 725752-005 725752-005	Columbia Natural Resources, LLC Chesapeake Appalachia, LLC Ammon A. Burley and Flora Joanne Burley, husband and wife TH Exploration, LLC Rosemary Cain, a married woman dealing in her sole and separate property Chesapeake Appalachia, LLC Elizabeth Ann Cain, a married woman dealing in her sole and separate property Chesapeake Appalachia, LLC Beulah Kathleen Mackey, a widow Chesapeake Appalachia, LLC Charles F. Geho, a widower Chesapeake Appalachia, LLC Kathy Watkins Hoopes, also known as Kathy J. Hoopes also known as Kathy Hoopes, a married woman dealing in her sole and separate property Chesapeake Appalachia, LLC Donald Marlin Watkins, also known as Marlin Watkins a married man dealing in his sole and separate property Chesapeake Appalachia, LLC Marguerite Kaczorowski, also known as Marguerite	SWN Production Company, LLC TH Exploration, LLC SWN Production Company, LLC Chesapeake Appalachia, LLC	12.50% 12.50% 12.50% 12.50%	33/110 844/337 41/299 685/227 33/110 685/235 33/110 685/231 33/110 685/373 33/110 685/369 33/110	0.00%
31	p/o 7-20-26	725752-001 725752-002 725752-003 725752-004 725752-005 725752-005	Columbia Natural Resources, LLC Chesapeake Appalachia, LLC Ammon A. Burley and Flora Joanne Burley, husband and wife TH Exploration, LLC Rosemary Cain, a married woman dealing in her sole and separate property Chesapeake Appalachia, LLC Elizabeth Ann Cain, a married woman dealing in her sole and separate property Chesapeake Appalachia, LLC Beulah Kathleen Mackey, a widow Chesapeake Appalachia, LLC Charles F. Geho, a widower Chesapeake Appalachia, LLC Kathy Watkins Hoopes, also known as Kathy J. Hoopes also known as Kathy Hoopes, a married woman dealing in her sole and separate property Chesapeake Appalachia, LLC Kathy Watkins, Hoopes, a married woman dealing in her sole and separate property Chesapeake Appalachia, LLC Donald Marlin Watkins, also known as Marlin Watkins a married man dealing in his sole and separate property Chesapeake Appalachia, LLC Marguerite Kazzorowski, also known as Marguerite Jean Kazzorowski, a married woman dealing in her	SWN Production Company, LLC TH Exploration, LLC SWN Production Company, LLC Chesapeake Appalachia, LLC	12.50% 12.50% 12.50% 12.50%	33/110 844/337 41/299 685/227 33/110 685/235 33/110 685/231 33/110 685/373 33/110 685/369 33/110	0.00%
31	p/o 7-20-26	725752-001 725752-002 725752-003 725752-004 725752-005 725752-005	Columbia Natural Resources, LLC Chesapeake Appalachia, LLC Ammon A. Burley and Flora Joanne Burley, husband and wife TH Exploration, LLC Rosemary Cain, a married woman dealing in her sole and separate property Chesapeake Appalachia, LLC Elizabeth Ann Cain, a married woman dealing in her sole and separate property Chesapeake Appalachia, LLC Beulah Kathleen Mackey, a widow Chesapeake Appalachia, LLC Charles F. Geho, a widower Chesapeake Appalachia, LLC Charles F. Geho, a widower Chesapeake Appalachia, LLC Kathy Watkins Hoopes, also known as Kathy J. Hoopes also known as Kathy Hoopes, a married woman dealing in her sole and separate property Chesapeake Appalachia, LLC Donald Marlin Watkins, also known as Marlin Watkins a married man dealing in his sole and separate property Chesapeake Appalachia, LLC Marguerite Kaczorowski, amarried woman dealing in her sole and separate property Chesapeake Appalachia, LLC Marguerite Kaczorowski, a married woman dealing in her sole and separate property Chesapeake Appalachia, LLC Marguerite Kaczorowski, amarried woman dealing in her sole and separate property Chesapeake Appalachia, LLC Patricia Loy, also known as Elsle Patricia Loy, a married	SWN Production Company, LLC TH Exploration, LLC SWN Production Company, LLC Chesapeake Appalachia, LLC SWN Production Company, LLC	12.50% 12.50% 12.50% 12.50% 12.50%	33/110 844/337 41/299 685/227 33/110 685/235 33/110 685/231 33/110 685/373 33/110 685/369 33/110 685/365 33/110	0.00%
31	p/o 7-20-26	725752-001 725752-002 725752-003 725752-004 725752-005 725752-006 725752-008	Columbia Natural Resources, LLC Chesapeake Appalachia, LLC Ammon A. Burley and Flora Joanne Burley, husband and wife TH Exploration, LLC Rosemary Cain, a married woman dealing in her sole and separate property Chesapeake Appalachia, LLC Elizabeth Ann Cain, a married woman dealing in her sole and separate property Chesapeake Appalachia, LLC Beulah Kathleen Mackey, a widow Chesapeake Appalachia, LLC Charles F. Geho, a widower Chesapeake Appalachia, LLC Kathy Watkins Hoopes, also known as Kathy J. Hoopes also known as Kathy Hoopes, a married woman dealing in her sole and separate property Chesapeake Appalachia, LLC Donald Marlin Watkins, also known as Marlin Watkins a married man dealing in his sole and separate property Chesapeake Appalachia, LLC Marguerite Kaczorowski, also known as Marguerite Jean Kaczorowski, a married woman dealing in her sole and separate property Chesapeake Appalachia, LLC	SWN Production Company, LLC TH Exploration, LLC SWN Production Company, LLC Chesapeake Appalachia, LLC SWN Production Company, LLC	12.50% 12.50% 12.50% 12.50%	33/110 844/337 41/299 685/227 33/110 685/235 33/110 685/231 33/110 685/373 33/110 685/369 33/110 685/365 33/110 685/365	0.00%
31	p/o 7-20-26	725752-001 725752-002 725752-003 725752-004 725752-005 725752-006 725752-008 725752-009	Columbia Natural Resources, LLC Chesapeake Appalachia, LLC Ammon A. Burley and Flora Joanne Burley, husband and wife TH Exploration, LLC Rosemary Cain, a married woman dealing in her sole and separate property Chesapeake Appalachia, LLC Elizabeth Ann Cain, a married woman dealing in her sole and separate property Chesapeake Appalachia, LLC Beulah Kathleen Mackey, a widow Chesapeake Appalachia, LLC Charles F. Geho, a widower Chesapeake Appalachia, LLC Charles F. Geho, a widower Chesapeake Appalachia, LLC Kathy Watkins Hoopes, also known as Kathy J. Hoopes also known as Kathy Hoopes, a married woman dealing in her sole and separate property Chesapeake Appalachia, LLC Donald Marlin Watkins, also known as Marlin Watkins a married man dealing in his sole and separate property Chesapeake Appalachia, LLC Marguerite Kaczorowski, a married woman dealing in her sole and separate property Chesapeake Appalachia, LLC Marguerite Kaczorowski, a married woman dealing in her sole and separate property Chesapeake Appalachia, LLC Patricia Loy, also known as Elsie Patricia Loy, a married woman dealing in her sole and separate property Chesapeake Appalachia, LLC	SWN Production Company, LLC TH Exploration, LLC SWN Production Company, LLC Chesapeake Appalachia, LLC SWN Production Company, LLC	12.50% 12.50% 12.50% 12.50% 12.50%	33/110 844/337 41/299 685/227 33/110 685/235 33/110 685/231 33/110 685/373 33/110 685/369 33/110 685/365 33/110	0.00%
31	p/o 7-20-26	725752-001 725752-002 725752-003 725752-004 725752-005 725752-006 725752-008	Columbia Natural Resources, LLC Chesapeake Appalachia, LLC Ammon A. Burley and Flora Joanne Burley, husband and wife TH Exploration, LLC Rosemary Cain, a married woman dealing in her sole and separate property Chesapeake Appalachia, LLC Elizabeth Ann Cain, a married woman dealing in her sole and separate property Chesapeake Appalachia, LLC Beulah Kathleen Mackey, a widow Chesapeake Appalachia, LLC Charles F. Geho, a widower Chesapeake Appalachia, LLC Kathy Watkins Hoopes, also known as Kathy J. Hoopes also known as Kathy Hoopes, a married woman dealing in her sole and separate property Chesapeake Appalachia, LLC Donald Marlin Watkins, also known as Marlin Watkins a married man dealing in his sole and separate property Chesapeake Appalachia, LLC Marguerite Kaczorowski, also known as Marguerite Jean Kaczorowski, a married woman dealing in her sole and separate property Chesapeake Appalachia, LLC Marguerite Kaczorowski, also known as Marguerite Jean Kaczorowski, also known as Elsle Patricia Loy, a married woman dealing in her sole and separate property Chesapeake Appalachia, LLC Margury Jeanette Hale, a widow	SWN Production Company, LLC TH Exploration, LLC SWN Production Company, LLC Chesapeake Appalachia, LLC	12.50% 12.50% 12.50% 12.50% 12.50%	33/110 844/337 41/299 685/227 33/110 685/235 33/110 685/231 33/110 685/369 33/110 685/365 33/110 685/365 33/110 685/229 33/110 685/229 33/110	0.00%
31	p/o 7-20-26	725752-001 725752-002 725752-003 725752-004 725752-005 725752-006 725752-008 725752-009 725752-010	Columbia Natural Resources, LLC Chesapeake Appalachia, LLC Ammon A. Burley and Flora Joanne Burley, husband and wife TH Exploration, LLC Rosemary Cain, a married woman dealing in her sole and separate property Chesapeake Appalachia, LLC Elizabeth Ann Cain, a married woman dealing in her sole and separate property Chesapeake Appalachia, LLC Beulah Kathleen Mackey, a widow Chesapeake Appalachia, LLC Charles F. Geho, a widower Chesapeake Appalachia, LLC Kathy Watkins Hoopes, also known as Kathy J. Hoopes also known as Kathy Hoopes, a married woman dealing in her sole and separate property Chesapeake Appalachia, LLC Donald Marlin Watkins, also known as Marlin Watkins a married man dealing in his sole and separate property Chesapeake Appalachia, LLC Marguerite Kaczorowski, also known as Marguerite Jean Kaczorowski, a married woman dealing in her sole and separate property Chesapeake Appalachia, LLC Marguerite Kaczorowski, also known as Marguerite Jean Kaczorowski, a married woman dealing in her sole and separate property Chesapeake Appalachia, LLC Patricia Loy, also known as Elsie Patricia Loy, a married woman dealing in her sole and separate property Chesapeake Appalachia, LLC Margery Jeanette Hale, a widow Chesapeake Appalachia, LLC	SWN Production Company, LLC TH Exploration, LLC SWN Production Company, LLC Chesapeake Appalachia, LLC SWN Production Company, LLC	12.50% 12.50% 12.50% 12.50% 12.50% 12.50% 12.50%	33/110 844/337 41/299 685/227 33/110 685/235 33/110 685/231 33/110 685/373 33/110 685/365 33/110 685/365 33/110 685/229 33/110 685/229 33/110	0.00%
31	p/o 7-20-26	725752-001 725752-002 725752-003 725752-004 725752-005 725752-006 725752-008 725752-009	Columbia Natural Resources, LLC Chesapeake Appalachia, LLC Ammon A. Burley and Flora Joanne Burley, husband and wife TH Exploration, LLC Rosemary Cain, a married woman dealing in her sole and separate property Chesapeake Appalachia, LLC Elizabeth Ann Cain, a married woman dealing in her sole and separate property Chesapeake Appalachia, LLC Beulah Kathleen Mackey, a widow Chesapeake Appalachia, LLC Charles F. Geho, a widower Chesapeake Appalachia, LLC Kathy Watkins Hoopes, also known as Kathy J. Hoopes also known as Kathy Hoopes, a married woman dealing in her sole and separate property Chesapeake Appalachia, LLC Donald Marlin Watkins, also known as Marlin Watkins a married man dealing in his sole and separate property Chesapeake Appalachia, LLC Marguerite Kaczorowski, also known as Marguerite Jean Kaczorowski, anarrled woman dealing in her sole and separate property Chesapeake Appalachia, LLC Marguerite Kaczorowski, also known as Marguerite Jean Kaczorowski, also known as Elsie Patricia Loy, a married woman dealing in her sole and separate property Chesapeake Appalachia, LLC Margery Jeanette Hale, a widow Chesapeake Appalachia, LLC Margery Senter Hale, a widow	SWN Production Company, LLC TH Exploration, LLC SWN Production Company, LLC Chesapeake Appalachia, LLC SWN Production Company, LLC SWN Production Company, LLC SWN Production Co	12.50% 12.50% 12.50% 12.50% 12.50% 12.50%	33/110 844/337 41/299 685/227 33/110 685/235 33/110 685/231 33/110 685/373 33/110 685/365 33/110 685/365 33/110 685/112 33/110 685/229 33/110 685/219	0.00%
31	p/o 7-20-26	725752-001 725752-002 725752-003 725752-004 725752-005 725752-008 725752-009 725752-010 725752-011	Columbia Natural Resources, LLC Chesapeake Appalachia, LLC Ammon A. Burley and Flora Joanne Burley, husband and wife TH Exploration, LLC Rosemary Cain, a married woman dealing in her sole and separate property Chesapeake Appalachia, LLC Elizabeth Ann Cain, a married woman dealing in her sole and separate property Chesapeake Appalachia, LLC Beulah Kathleen Mackey, a widow Chesapeake Appalachia, LLC Charles F. Geho, a widower Chesapeake Appalachia, LLC Kathy Watkins Hoopes, also known as Kathy J. Hoopes also known as Kathy Hoopes, a married woman dealing in her sole and separate property Chesapeake Appalachia, LLC Donald Marlin Watkins, also known as Marlin Watkins a married man dealing in his sole and separate property Chesapeake Appalachia, LLC Marguerite Kaczorowski, also known as Marguerite Jean Kaczorowski, a married woman dealing in her sole and separate property Chesapeake Appalachia, LLC Marguerite Kaczorowski, also known as Marguerite Jean Kaczorowski, a married woman dealing in her sole and separate property Chesapeake Appalachia, LLC Patricia Loy, also known as Elsie Patricia Loy, a married woman dealing in her sole and separate property Chesapeake Appalachia, LLC Margery Jeanette Hale, a widow Chesapeake Appalachia, LLC	SWN Production Company, LLC TH Exploration, LLC SWN Production Company, LLC Chesapeake Appalachia, LLC SWN Production Company, LLC	12.50% 12.50% 12.50% 12.50% 12.50% 12.50% 12.50%	33/110 844/337 41/299 685/227 33/110 685/235 33/110 685/231 33/110 685/373 33/110 685/365 33/110 685/365 33/110 685/229 33/110 685/229 33/110	0.00%
31	p/o 7-20-26	725752-001 725752-002 725752-003 725752-004 725752-005 725752-006 725752-008 725752-009 725752-010	Columbia Natural Resources, LLC Chesapeake Appalachia, LLC Ammon A. Burley and Flora Joanne Burley, husband and wife TH Exploration, LLC Rosemary Cain, a married woman dealing in her sole and separate property Chesapeake Appalachia, LLC Elizabeth Ann Cain, a married woman dealing in her sole and separate property Chesapeake Appalachia, LLC Beulah Kathleen Mackey, a widow Chesapeake Appalachia, LLC Charles F. Geho, a widower Chesapeake Appalachia, LLC Kathy Watkins Hoopes, also known as Kathy J. Hoopes also known as Kathy Hoopes, a married woman dealing in her sole and separate property Chesapeake Appalachia, LLC Donald Marlin Watkins, also known as Marlin Watkins a married man dealing in his sole and separate property Chesapeake Appalachia, LLC Marguerite Kaczorowski, also known as Marguerite Jean Kaczorowski, anarrled woman dealing in her sole and separate property Chesapeake Appalachia, LLC Marguerite Kaczorowski, also known as Marguerite Jean Kaczorowski, also known as Elsie Patricia Loy, a married woman dealing in her sole and separate property Chesapeake Appalachia, LLC Margery Jeanette Hale, a widow Chesapeake Appalachia, LLC Margery Senter Hale, a widow	SWN Production Company, LLC TH Exploration, LLC SWN Production Company, LLC Chesapeake Appalachia, LLC SWN Production Company, LLC SWN Production Company, LLC SWN Production Co	12.50% 12.50% 12.50% 12.50% 12.50% 12.50% 12.50%	33/110 844/337 41/299 685/227 33/110 685/235 33/110 685/231 33/110 685/373 33/110 685/365 33/110 685/365 33/110 685/112 33/110 685/229 33/110 685/219	0.00%

725752-013	Dorothy Maxine Katzmeyer and Paul Richard	Chesapeake Appalachia, LLC	12.50%	687/126
	Katzmeyer, her husband Chesapeake Appalachia, LLC	SWN Production Company, LLC		33/110
	Mary Lou Rubini, formerly known as Mary Lou Bleim, a			
725752-014	married woman dealing in her sole and separate	Chesapeake Appalachia, LLC	12.50%	687/130
	property			22/220
	Chesapeake Appalachia, LLC	SWN Production Company, LLC		33/110
725752-015	Robert Burley, a single man; Barbara J. Burley, a single	Chesapeake Appalachia, LLC	12.50%	688/112
	woman; Wayne E. Burley, a single man			
	Chesapeake Appalachia, LLC	SWN Production Company, LLC		33/110
725752-016	Karen J. Jones, a married woman dealing in her sole	Chesapeake Appalachia, LLC	12.50%	688/176
	and separate property Chesapeake Appalachia, LLC	SWN Production Company, LLC		33/110
	Susan Smurthwaite, a married woman dealing in her		12.50%	688/172
725752-017	sole and separate property	Chesapeake Appalachia, LLC	12.30%	
	Chesapcake Appalachia, LLC	SWN Production Company, LLC		33/110
725752-018	Franklin Thomas Barrett, also known as Franklin T. Barrett, a married man dealing in his sole and separate	• Chesaneake Annalachia UC	12.50%	689/192
120702 020	property			,
	Chesapeake Appalachia, LLC	SWN Production Company, LLC		33/110
	Sharon Neala Barrett Zeppernick, also known as			
725752-019	Sharon N. Zeppernick, also known as Sharon Neala	Chesapeake Appalachia, LLC	12.50%	689/188
	Zeppernick, a married woman dealing in her sole and			
	separate property			
	Chesapeake Appalachia, LLC	SWN Production Company, LLC		33/110
725752-020	Betty J. Burley, a widow Chesapcake Appalachia, LLC	Chesapeake Appalachia, LLC	12.50%	691/21 33/110
775757 071	John Yeager and Linda S. Yeager, his wife	SWN Production Company, LLC	12.50%	692/222
725752-021	Chesapeake Appalachia, LLC	Chesapeake Appalachia, LLC SWN Production Company, LLC	12.30%	33/110
725752-022	John F. Yeager and Gertrud Yeager, his wife	Chesapeake Appalachia, LLC	12.50%	693/566
125752-022	Chesapeake Appalachia, LLC	SWN Production Company, LLC		33/110
	Annette Aldine Lloyd, also known as Annette A. Lloyd,		12.50%	
725752-023	a widow	Chesapeake Appalachia, LLC	12.50%	693/589
	Chesapeake Appalachia, LLC	SWN Production Company, LLC		33/110
	Huida Marie Gilbertson-Wayt, also known as Hiida			
725752-024	Marie Gilbertson-Wayt, a married woman dealing in her sole and separate property (Life Estate Interest)	Chesapeake Appalachia, LLC	12.50%	708/118
123132-024	and Kimberty Ann Wayt, a single woman, and Kerry	Chicalphake Appaiacina, LLC	12.3070	/00/110
	Dean Wayt, a single woman (Remainder Interest)			
	Chesapeake Appalachia, LLC	SWN Production Company, LLC		33/110
725752-025	Edward L. Conaway, a single man	Chesapeake Appalachia, LLC	12.50%	694/21
	Chesapeake Appalachia, LLC	SWN Production Company, LLC		33/110
725752-026	Ronald W. Conaway, a married man dealing in his sole	Chesapeake Appalachia, LLC	12.50%	694/336
	and separate property			
	Chesapeake Appalachia, LLC Krystal K. Camp, a married woman dealing in her sole	SWN Production Company, LLC		33/110
725752-027	and separate property	Chesapeake Appalachia, LLC	12.50%	694/147
	Chesapeake Appalachia, LLC	SWN Production Company, LLC		33/110
725752-028	Timothy N. Burley, a married man dealing in his sole	Chesapeake Appalachia, LLC	12.50%	694/152
	and separate property Chesapeake Appalachia, LLC	SWN Production Company, LLC		33/110
725752-029	Jeffrey L Fish, a single man	Chesapeake Appalachia, LLC	12.50%	694/160
	Chesapeake Appalachia, LLC	SWN Production Company, LLC		33/110
725752-030	Michael A. Fish, a married man dealing in his sole and		12.50%	694/165
/25/52-030	separate property	Chesapeake Appalachia, LLC	12.30%	
	Chesapeake Appalachia, LLC	SWN Production Company, LLC		33/110
725752-031	Darrel Kerns, also known as Darrel Wayne Kerns, a	Chesapeake Appalachia, LLC	12.50%	695/507
	married man dealing in his sole and separate property	, , , , , , , , , , , , , , , , , , , ,		•
	Chesapeake Appalachia, LLC	SWN Production Company, LLC		33/110
725752-051	Robert W. Conaway, Jr., a single man	SWN Production Company, LLC	16.00%	932/636
725752-052	Donald Scott Conaway, a single man	SWN Production Company, LLC	16.00%	932/629 932/644
725752-053	John Wanchick, a married man dealing in his sole and	SWN Production Company, LLC	17.00%	1019/218
	separate property			
725752-057	Michael Wanchick, a married man dealing in his sole	SWN Production Company, LLC	17.00%	935/291
	and separate property			1019/216
745029-001	Richard J. McKenry, Sr. and Martha Duncan McHenry, individually and as husband and wife	CNX Gas Company, LLC	15.00%	699/638
				25.62
	CNX Gas Company, LLC Loren Gene Gray, also known as L. Gene Gray, also	SWN Production Company, LLC		35/32
748876-001	known as Gene Gray, a married man, dealing in his	CNX Gas Company, LLC	15.00%	694/598
	sole separate property			
	CNX Gas Company, LLC	SWN Production Company, LLC		42/124
748876-002	Janice L. Mysliwiec, also known as Janice Mysliwiec	CNX Gas Company, LLC	15.00%	694/594
	CNX Gas Company, LLC	SWN Production Company, LLC		42/124
725752-056	Stone Hill Minerals Holdings, LLC	TH Exploration, LLC	17.00%	894/489
	TH Exploration, LLC	SWN Production Company, LLC		41/299
725752-062	Carolyn Stowe, a married woman dealing in her sole	SWN Production Company, LLC	17.00%	1038/401
	and separate property Andrew F. Wood, a married man dealing in his sole			
725752-059	and separate property	SWN Production Company, LLC	17.00%	1040/242
725752-063	Thomas David Conaway, a married man dealing in his sole and separate property.	SWN Production Company, LLC	17.00%	1045/529
	sole and separate property			

		Pending	The First Assembly of God Church of Alliance, Ohio, an Ohio non-profit corporation, by Reverend Lawrence A. Grow, Agent	SWN Production Company, LLC	17.00%	1065/68	
	p/o 7-20-26	724261-002	The Hostetler Family Trust, dates January 31, 1989, by Kenneth L. Hostetler, acting as Trustee	Chesapeake Appalachia, LLC	12.50%	690/273	16.67%
			Chesapeake Appalachia, LLC	SWN Production Company, LLC		33/110	
		724251-003	Brenda I. Atkinson, a single woman	Chesapeake Appalachia, LLC	17.00%	715/376	
			Chesapeake Appalachia, LLC	SWN Production Company, i1C		33/110	
		724261-004	Lawrence Paul Uhler, also known as Lawrence P. Uhler, a married man dealing in his sole and separate	Chesapeake Appalachia, LLC	17.00%	706/243	
			property Chesapeake Appalachia, LLC	SWN Production Company, LLC		33/110	
			Lynn Marie Uhler, also known as Lynn M. Uhler, a				
		724261-005	single woman	Chesapeake Appalachia, LLC	17.00%	706/248	
			Chesapeake Appalachia, LLC	SWN Production Company, LLC		33/110	
		724261-006	Stephen Thomas Uhler, also known as Stephen T.	Chesapeake Appalachia, LLC	17.00%	706/252	
			Uhler, a single man			33/110	
			Chesapeake Appalachia, LLC Leslie A. Marshall, also known as Leslie Ann Marshall.	SWN Production Company, LLC			
		724261-007	formerly known as Leslie A. Uhler	Chesapeake Appalachia, LLC	17.00%	706/255	
			Chesapeake Appalachia, LLC	SWN Production Company, LLC		33/110	
		Pending	Chestnut Holdings, Inc.	SWN Production Company, LLC	20.00%	Pending	
		OPEN	AMP IV, LP			OPEN	
		OPEN	Nancy B Divita			OPEN	
32	7-20-28	724261-002	The Hostetler Family Trust, dates January 31, 1989, by Kenneth L. Hostetler, acting as Trustee	Chesapeake Appalachia, ULC	12,50%	690/273	15 67%
			Chesapeake Appalachia, LLC	SWN Production Company, LLC		33/110	
		724261-003	Brenda J. Atkinson, a single woman	Chesapeake Appalachia, LLC	17.00%	715/376	
			Chesapeake Appalachia, LLC	SWN Production Company, LLC		33/110	
		724261-004	Lawrence Paul Ubler, also known as Lawrence P. Uhler, a married man dealing in his sole and separate	Chesapeake Appalachia, LC	17.00%	706/243	
			property Chesapeake Appalachia, LLC	SWN Production Company, LLC		33/110	
			Lynn Marie Uhler, also known as Lynn M. Uhler, a				
		724261-005	single woman	Chesapeake Appalachia, LLC	17.00%	706/248	
			Chesapeake Appalachia, LLC	SWN Production Company, LLC		33/110	
		724261-006	Stephen Thomas Uhler, also known as Stephen T.	Chesapeake Appalachia, LLC	17.00%	706/252	
			Uhler, a single man Chesapeake Appalachia, LLC	SWN Production Company, LLC		33/110	
			Leslie A. Marshall, also known as Leslie Ann Marshall,				
		724261-007	formerly known as Leslie A. Uhler	Chesapeake Appalachia, U.C.	17.00%	706/256	
			Chesapeake Appalachia, LLC	SWN Production Company, LLC		33/110	
		Pending	Chestnut Holdings, Inc.	SWN Production Company, LLC	.26.0096	Pending	
		OPEN	AMP IV, LP			OPEN	
		ÓPEN	Nancy B. Divita	a - Ok		OPEN	
33	7-20-32	724261-002	The Hostetler Family Trust, dates January 31, 1989, by Kenneth L. Hostetler, acting as Trustee	Chesapeake Appalachia, LLC	12.50%	690/273	16.67%
			Chesapeake Appalachia, LLC	SWN Production Company, LLC		33/110	
		724261-003	Brenda J. Atkinson, a single woman	Chesapeake Appalachia, LLC	17.00%	715/376	
			Chesapeake Appalachia, LLC	SWN Production Company, LLC		33/110	
		724261-004	Lawrence Paul Uhler, also known as Lawrence P. Uhler, a married man dealing in his sole and separate property	Chesapeake Appalachia, LLC	17.00%	706/243	
			Chesapeake Appalachia, LLC	SWN Production Company, LLC		33/110	
		724261-005	Lynn Marie Uhler, also known as Lynn M. Uhler, a	Chesapeake Appalachia, LLC	17.00%	706/248	
		124201-003	single woman		17.0074		
			Chesapeake Appalachia, LLC	SWN Production Company, LLC		33/110	
		724261-006	Stephen Thomas Uhler, also known as Stephen T.	Chesapeake Appalachia, LLC	17.00%	705/252	
			Uhler, a single man Chesapeake Appalachia, LLC	SWN Production Company, LEC		33/110	
			Leslie A. Marshall, also known as Leslie Ann Marshall,				
		724261-007	formerly known as Leslie A. Uhler	Chesapeake Appalachia, LLC	17.00%	705/256	
			Chesapeake Appalachia, LLC	SWN Production Company, LLC		33/110	
		Pending	Chestnut Holdings, Inc.	SWN Production Company, LLC	20.00%	Pending	
				and an international second second second			
		OPEN	AMP IV, LP			OPEN	



SWN Production Company, LLC 1300 Fort Pierpont Dr, Ste 201 Morgantown, WV 26508 Tel: 304 884 1610 Fax: 304 471 2497 www.swn.com

December 6, 2021

Taylor Brewer WV DEP Office of Oil & Gas 601 57th St., SE Charleston, WV 25304

RE: SWN's proposed New Well: Charles Jamison MSH 610H in Marshall County, West Virginia, Drilling under Cameron Ridge Road, Teardrop Lane, Fish Ridge Road, Reid Ridge, and N. Fish Creek Road.

Υ.

Dear Mr. Brewer:

SWN Production Company, LLC ("SWN") is applying for a drilling permit for the above referenced well. The State of West Virginia has raised some concern as to SWN's right to drill Cameron Ridge Road, Teardrop Lane, Fish Ridge Road, Reid Ridge, and N. Fish Creek Road. Please be advised that SWN has leased all mineral owners under said route as it relates to the above-referenced well and unit.

Thank you.

Sincerely,

11

Ian R. Nicas Staff Landman SWN Production Company, LLC

RECEIVED Office of Oil and Gas

DEC 1 3 20%

WV Department of Environmental Protection

The Right explosion of the Right Things, wisely investing the cash flow from our underlying Assets, will create Value+®



SWN Production Company, LLC 1300 Fort Pierpont Dr, Ste 201 Morgantown, WV 26508 Tel: 304 884 1610 Fax: 304 471 2497 www.swn.com

December 6, 2021

Taylor Brewer WV DEP Office of Oil & Gas 601 57th St., SE Charleston, WV 25304

RE: SWN's proposed New Well: Charles Jamison MSH 610H in Marshall County, West Virginia, Drilling under Cameron Ridge Road, Teardrop Lane, Fish Ridge Road, Reid Ridge, and N. Fish Creek Road.

Dear Mr. Brewer:

SWN Production Company, LLC ("SWN") is applying for a drilling permit for the above referenced well. The State of West Virginia has raised some concern as to SWN's right to drill Cameron Ridge Road, Teardrop Lane, Fish Ridge Road, Reid Ridge, and N. Fish Creek Road. Please be advised that SWN has leased all mineral owners under said route as it relates to the above-referenced well and unit.

Thank you.

Sincerely, 11 1

Ian R. Nicas Staff Landman SWN Production Company, LLC

RECEIVED Office of Oil and Gas

DEC 1 3 20%

WV Department of Environmental Protection

The Right beople2oing the ward hings, wisely investing the cash flow from our underlying Assets, will create Value+® WW-6AC (1/12)

STATE OF WEST VIRGINIA DEPARTMENT OF ENVIRONMENTAL PROTECTION, OFFICE OF OIL AND GAS <u>NOTICE CERTIFICATION</u>

Date of Notice Certification:

API No. 47- 051	-
Operator's Well	No. Charles Jamison MSH 610H
Well Pad Name:	Charles Jamison MSH

Notice has been given:

notice has been given.	····
Pursuant to the provisions in West Virginia Code § 22-6A	, the Operator has provided the required parties with the Notice Forms listed
below for the tract of land as follows:	

State:	West Virginia		Easting:	533,608.258	
County:	051-Marshall	UTM NAD 83	Northing:	4,404,729.827	
District:	Liberty	Public Road Access: Generally used farm name:		Grapevine Ridge Road	
Quadrangle:	Cemeron			Charles Jamison	
Watershed:	Maggoty Run	-			

Pursuant to West Virginia Code § 22-6A-7(b), every permit application filed under this section shall be on a form as may be prescribed by the secretary, shall be verified and shall contain the following information: (14) A certification from the operator that (i) it has provided the owners of the surface described in subdivisions (1), (2) and (4), subsection (b), section ten of this article, the information required by subsections (b) and (c), section sixteen of this article; (ii) that the requirement was deemed satisfied as a result of giving the surface owner notice of entry to survey pursuant to subsection (a), section ten of this article-six-a; or (iii) the notice requirements of subsection (b), section sixteen of this article were waived in writing by the surface owner; and Pursuant to West Virginia Code § 22-6A-11(b), the applicant shall tender proof of and certify to the secretary that the notice requirements of section ten of this article by the applicant.

Pursuant to West Virginia Code § 22-6A, the Operator has attached proof to this Notice Certification that the Operator has properly served the required parties with the following:	
*PLEASE CHECK ALL THAT APPLY	OOG OFFICE USE ONLY
1. NOTICE OF SEISMIC ACTIVITY or INOTICE NOT REQUIRED BECAUSE NO SEISMIC ACTIVITY WAS CONDUCTED	RECEIVED/
■ 2. NOTICE OF ENTRY FOR PLAT SURVEY or □ NO PLAT SURVEY WAS CONDUCTED	
3. NOTICE OF INTENT TO DRILL or ONTICE NOT REQUIRED BECAUSE NOTICE OF ENTRY FOR PLAT SURVEY WAS CONDUCTED or	RECEIVED/ NOT REQUIRED
U WRITTEN WAIVER BY SURFACE OWNER (PLEASE ATTACH)	
4. NOTICE OF PLANNED OPERATION	E RECEIVED
5. PUBLIC NOTICE	P RECEIVED
6. NOTICE OF APPLICATION	P RECEIVED

Required Attachments:

The Operator shall attach to this Notice Certification Form all Notice Forms and Certifications of Notice that have been provided to the required parties and/or any associated written waivers. For the Public Notice, the operator shall attach a copy of the Class II Legal Advertisement with publication date verification or the associated Affidavit of Publication. The attached Notice Forms and Certifications of Notice shall serve as proof that the required parties have been noticed as required under West Virginia Code § 22-6A. Pursuant to West Virginia Code § 22-6A-11(b), the Certification of Notice to the person may be made by affidavit of personal service, the return receipt card or other postal receipt for certified mailing.

WW-6AC (1/12)

Certification of Notice is hereby given:

THEREFORE, I Brittany Woody

, have read and understand the notice requirements within West Virginia Code § 22-6A. I certify that as required under West Virginia Code § 22-6A, I have served the attached copies of the Notice Forms, identified above, to the required parties through personal service, by registered mail or by any method of delivery that requires a receipt or signature confirmation. I certify under penalty of law that I have personally examined and am familiar with the information submitted in this Notice Certification and all attachments, and that based on my inquiry of those individuals immediately responsible for obtaining the information, I believe that the information is true, accurate and complete. I am aware that there are significant penalties for submitting false information, including the possibility of fine and imprisonment.

Well Operator:	SWN Production Co., LLC	, hody	Address:	1300 Fort Pierpont Dr., Suite 201
By:	Brittany Woody	an a		Morgantown, WV 26508
Its:	Senior Regulatory Analysta HANN		Facsimile:	304-884-1690
Telephone:	304-884-1610		Email:	Brittany_Woody@swn.com
	NOT OFFICIAL SEAL Notary Public, State O'st Virginia ELIZABETH AY 632 Winery Road Buckhannon, WV 26201 My Commission Expires May 06, 2023		ribed and swo Curry L ommission Es	orn before me this 12th day of October 202/ All A Day Notary Public spires Mary Le 2023

Oil and Gas Privacy Notice:

The Office of Oil and Gas processes your personal information, such as name, address and telephone number, as part of our regulatory duties. Your personal information may be disclosed to other State agencies or third parties in the normal course of business or as needed to comply with statutory or regulatory requirements, including Freedom of Information Act requests. Our office will appropriately secure your personal information. If you have any questions about our use or your personal information, please contact DEP's Chief Privacy Officer at depprivacyofficer@wy.gov.

4705102426

Date Permit Application Filed:

API NO. 47- 051 OPERATOR WELL NO. Charles Jamison MSH 61DH Well Pad Name: Charles Jamison MSH

Α

STATE OF WEST VIRGINIA DEPARTMENT OF ENVIRONMENTAL PROTECTION, OFFICE OF OIL AND GAS NOTICE OF APPLICATION

Notice Time Requirement: notice shal	be provided no later than th	he filing date of permit application.
--------------------------------------	------------------------------	---------------------------------------

Date of Notice: 129 Notice of:

WW-6A

(9-13)

\checkmark	PERMIT FOR ANY			
	WELL WORK			

CERTIFICATE OF APPROVAL FOR THE CONSTRUCTION OF AN IMPOUNDMENT OR PIT

Delivery method pursuant to West Virginia Code § 22-6A-10(b)

PERSONAL	REGISTERED	METHOD OF DELIVERY THAT REQUIRES .
SERVICE	MAIL	RECEIPT OR SIGNATURE CONFIRMATION

Pursuant to W. Va. Code § 22-6A-10(b) no later than the filing date of the application, the applicant for a permit for any well work or for a certificate of approval for the construction of an impoundment or pit as required by this article shall deliver, by personal service or by registered mail or by any method of delivery that requires a receipt or signature confirmation, copies of the application, the erosion and sediment control plan required by section seven of this article, and the well plat to each of the following persons: (1) The owners of record of the surface of the tract on which the well is or is proposed to be located; (2) The owners of record of the surface tract or tracts overlying the oil and gas leasehold being developed by the proposed well work, if the surface tract is to be used for roads or other land disturbance as described in the erosion and sediment control plan submitted pursuant to subsection (c), section seven of this article; (3) The coal owner, operator or lessee, in the event the tract of land on which the well proposed to be drilled is located [sic] is known to be underlain by one or more coal seams; (4) The owners of record of the surface tract or tracts overlying the oil and gas leasehold being developed by the proposed well work, if the surface tract is to be used for the placement, construction, enlargement, alteration, repair, removal or abandonment of any impoundment or pit as described in section nine of this article; (5) Any surface owner or water purveyor who is known to the applicant to have a water well, spring or water supply source located within one thousand five hundred feet of the center of the well pad which is used to provide water for consumption by humans or domestic animals; and (6) The operator of any natural gas storage field within which the proposed well work activity is to take place. (c)(1) If more than three tenants in common or other co-owners of interests described in subsection (b) of this section hold interests in the lands, the applicant may serve the documents required upon the person described in the records of the sheriff required to be maintained pursuant to section eight, article one, chapter eleven-a of this code. (2) Notwithstanding any provision of this article to the contrary, notice to a lien holder is not notice to a landowner, unless the lien holder is the landowner. W. Va. Code R. § 35-8-5.7.a requires, in part, that the operator shall also provide the Well Site Safety Plan ("WSSP") to the surface owner and any water purveyor or surface owner subject to notice and water testing as provided in section 15 of this rule.

Application Notice WSSP Notice E&S Plan Notice Well Plat Notice is hereby provided to:

SURFACE OWNER(s)	COAL OWNER OR LESSEE
Name: Charles Jamison & Jean Jamison /	Name: Murray Energy Attn: Mason Smith
Address: 90 Liberty St	Address: 46226 National Road
Seville, OH 44273	St. Clairsville, OH 43950
Name: Mitchell Zwick	COAL OPERATOR
Address: 911 Hillcrest Drive	Name:
St. Albans, WV 25177	Address:
SURFACE OWNER(s) (Road and/or Other Disturbance)	
Name:	SURFACE OWNER OF WATER WELL
Address:	AND/OR WATER PURVEYOR(s)
	Name: See Attachment 13A
Name:	Address:
Address:	
	OPERATOR OF ANY NATURAL GAS STORAGE FIELD
□ SURFACE OWNER(s) (Impoundments or Pits)	Name: Transcanada Corporation Attn: Luke Stull
Name:	Address: PO Box 1273
Address:	Charleston, WV 25325
	*Please attach additional forms if necessary

WW-6A	
(9-13)	

STATE OF WEST VIRGINIA

DEPARTMENT OF ENVIRONMENTAL PROTECTION, OFFICE OF OIL AND GAS NOTICE OF APPLICATION

Notice Time Requirement: notice shall be provided no later than the filing date of permit application.

	e of Notice: <u>12/9</u> D ice of:	Date Permit Applicati	on Filed: <u>12/9</u>	
2	PERMIT FOR ANY WELL WORK		CATE OF APPROVAL FOR THE UCTION OF AN IMPOUNDMENT OR PIT	
Delivery method pursuant to West Virginia Code § 22-6A-10(b)				
	PERSONAL SERVICE	REGISTERED MAIL	METHOD OF DELIVERY THAT REQUIRES A RECEIPT OR SIGNATURE CONFIRMATION	
certi regis sedi the s oil a desc	ficate of approval for the stered mail or by any metl ment control plan require surface of the tract on whi nd gas leasehold being do ribed in the erosion and s	construction of an import hod of delivery that required d by section seven of the ich the well is or is proper eveloped by the propose rediment control plan su	the filing date of the application, the applicant for a permit for any well work or for a oundment or pit as required by this article shall deliver, by personal service or by uires a receipt or signature confirmation, copies of the application, the erosion and this article, and the well plat to each of the following persons: (1) The owners of record of posed to be located; (2) The owners of record of the surface tract or tracts overlying the ed well work, if the surface tract is to be used for roads or other land disturbance as abmitted pursuant to subsection (c), section seven of this article; (3) The coal owner, hich the well proposed to be drilled is located [sic] is known to be underlain by one or	

more coal seams; (4) The owners of record of the surface tract or tracts overlying the oil and gas leasehold being developed by the proposed well work, if the surface tract is to be used for the placement, construction, enlargement, alteration, repair, removal or abandonment of any impoundment or pit as described in section nine of this article; (5) Any surface owner or water purveyor who is known to the applicant to have a water well, spring or water supply source located within one thousand five hundred feet of the center of the well pad which is used to provide water for consumption by humans or domestic animals; and (6) The operator of any natural gas storage field within which the proposed well work activity is to take place. (c)(1) If more than three tenants in common or other co-owners of interests described in subsection (b) of this section hold interests in the lands, the applicant may serve the documents required upon the person described in the records of the sheriff required to be maintained pursuant to section eight, article one, chapter eleven-a of this code. (2) Notwithstanding any provision of this article to the contrary, notice to a lien holder is not notice to a landowner, unless the lien holder is the landowner. W. Va. Code R. § 35-8-5.7.a requires, in part, that the operator shall also provide the Well Site Safety Plan ("WSSP") to the surface owner and any

Application Notice WSSP Notice E&S Plan Notice Well Plat Notice is hereby provided to:

water purveyor or surface owner subject to notice and water testing as provided in section 15 of this rule.

SURFACE OWNER(s)	COAL OWNER OR LESSEE
Name: Ronnie E. Evans	Name: Consolidation Coal Company
Address: 3780 Grapevine Ridge	Address: 1000 Consol Energy Drive
Cameron, WV 26033	Canonsburg, PA 15317
Name: Gail Zwick	COAL OPERATOR
Address: 159 Edgington Lane #15	Name:
Wheeling, WV 26003	Address:
SURFACE OWNER(s) (Road and/or Other Disturbance)	
Name:	SURFACE OWNER OF WATER WELL
Address:	AND/OR WATER PURVEYOR(s)
	Name:
Name:	Address:
Address:	
	OPERATOR OF ANY NATURAL GAS STORAGE FIELD
SURFACE OWNER(s) (Impoundments or Pits)	Name:
Name:	Address:
Address:	· · · · · · · · · · · · · · · · · · ·
	*Please attach additional forms if necessary

API NO. 47-051 -OPERATOR WELL NO. Charles Jamoon MSH 6104 Well Pad Name: Charles Jamison MSH

Notice is hereby given:

Pursuant to West Virginia Code § 22-6A-10(b), notice is hereby given that the undersigned well operator has applied for a permit for well work or for a certificate of approval for the construction of an impoundment or pit.

This Notice Shall Include:

Pursuant to W. Va. Code § 22-6A-10(b), this notice shall include: (1) copies of the application; (2) the erosion and sediment control plan required by section seven of this article; and (3) the well plat.

Pursuant to W. Va. Code § 22-6A-10(f), this notice shall include: (1) a statement of the time limits for filing written comments; (2) who may file written comments; (3) the name and address of the secretary for the purpose of filing the comments and obtaining additional information; and (4) a statement that the persons may request, at the time of submitting written comments, notice of the permit decision and a list of persons qualified to test water.

Pursuant to W. Va. Code R. § 35-8-5.7.a, the operator shall provide the Well Site Safety Plan to the surface owner and any water purveyor or surface owner subject to notice and water testing as provided in section 15 of this rule.

Pursuant to W. Va. Code R. § 35-8-15.2.c, this notice shall: (1) contain a statement of the surface owner's and water purveyor's right to request sampling and analysis: (2) advise the surface owner and water purveyor of the rebuttable presumption for contamination or deprivation of a fresh water source or supply; advise the surface owner and water purveyor that refusal to allow the operator to conduct a pre-drilling water well test constitutes a method to rebut the presumption of liability; (3) advise the surface owner and water purveyor of his or her independent right to sample and analyze any water supply at his or her own expense; advise the surface owner and water purveyor whether or not the operator will utilize an independent laboratory to analyze any sample; and (4) advise the surface owner and or water purveyor that he or she can obtain from the Chief a list of water testing laboratories in the subject area capable of and qualified to test water supplies in accordance with standard acceptable methods.

Additional information related to horizontal drilling may be obtained from the Secretary, at the WV Department of Environmental Protection headquarters, located at 601 57th Street, SE, Charleston, WV 25304 (304-926-0450) or by visiting <u>www.dep.wv.gov/oil-and-gas/pages/default.aspx</u>.

Well Location Restrictions

Pursuant to W. Va. Code § 22-6A-12, Wells may not be drilled within two hundred fifty feet measured horizontally from any existing water well or developed spring used for human or domestic animal consumption. The center of well pads may not be located within six hundred twenty-five feet of an occupied dwelling structure, or a building two thousand five hundred square feet or larger used to house or shelter dairy cattle or poultry husbandry. This limitation is applicable to those wells, developed springs, dwellings or agricultural buildings that existed on the date a notice to the surface owner of planned entry for surveying or staking as provided in section ten of this article or a notice of intent to drill a horizontal well as provided in subsection (b), section sixteen of this article was provided, whichever occurs first, and to any dwelling under construction prior to that date. This limitation may be waived by written consent of the surface owner transmitted to the department and recorded in the real property records maintained by the clerk of the county commission for the county in which such property is located. Furthermore, the well operator may be granted a variance by the secretary from these distance restrictions upon submission of a plan which identifies the sufficient measures, facilities or practices to be employed during well site construction, drilling and operations. The variance, if granted, shall include terms and conditions the department requires to ensure the safety and protection of affected persons and property. The terms and conditions may include insurance, bonding and indemnification, as well as technical requirements. (b) No well pad may be prepared or well drilled within one hundred feet measured horizontally from any perennial stream, natural or artificial lake, pond or reservoir, or a wetland, or within three hundred feet of a naturally reproducing trout stream. No well pad may be located within one thousand feet of a surface or ground water intake of a public water supply. The distance from the public water supply as identified by the department shall be measured as follows: (1) For a surface water intake on a lake or reservoir, the distance shall be measured from the boundary of the lake or reservoir. (2) For a surface water intake on a flowing stream, the distance shall be measured from a semicircular radius extending upstream of the surface water intake. (3) For a groundwater source, the distance shall be measured from the wellhead or spring. The department may, in its discretion, waive these distance restrictions upon submission of a plan identifying sufficient measures, facilities or practices to be employed during well site construction, drilling and operations to protect the waters of the state. A waiver, if granted, shall impose any permit conditions as the secretary considers necessary. (c) Notwithstanding the foregoing provisions of this section, nothing contained in this section prevents an operator from conducting the activities permitted or authorized by a Clean Water Act Section 404 permit or other approval from the United States Army Corps of Engineers within any waters of the state or within the restricted areas referenced in this section. (d) The well location restrictions set forth in this section shall not apply to any well on a multiple well pad if at least one of the wells was permitted prior to the effective date of this article. (c) The secretary shall, by December 31, 2012, report to the Legislature on the noise, light, dust and volatile organic compounds generated by the drilling of horizontal wells as they relate to the well location restrictions regarding occupied dwelling structures pursuant to this section. Upon a finding, if any, by the secretary that the well location restrictions regarding occupied dwelling structures are inadequate or otherwise require alteration to address the items



WW-6A (8-13)

Well Pad Name: Charles Jamison MSH

examined in the study required by this subsection, the secretary shall have the authority to propose for promulgation legislative rules establishing guidelines and procedures regarding reasonable levels of noise, light, dust and volatile organic compounds relating to drilling horizontal wells, including reasonable means of mitigating such factors, if necessary.

Water Well Testing:

Pursuant to West Virginia Code § 22-6A-10(d), notification shall be made, with respect to surface landowners identified in subsection (b) or water purveyors identified in subdivision (5), subsection (b) of this section, of the opportunity for testing their water well. The operator shall provide an analysis to such surface landowner or water purveyor at their request.

Water Testing Laboratories:

Pursuant to West Virginia Code § 22-6A-10(i), persons entitled to notice pursuant to subsection (b) of this section may contact the department to ascertain the names and locations of water testing laboratories in the subject area capable and qualified to test water supplies in accordance with standard accepted methods. In compiling that list of names the department shall consult with the state Bureau for Public Health and local health departments. A surface owner and water purveyor has an independent right to sample and analyze any water supply at his or her own expense. The laboratory utilized by the operator shall be approved by the agency as being certified and capable of performing sample analyses in accordance with this section.

Rebuttable Presumption for Contamination or Deprivation of a Fresh Water Source or Supply:

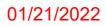
W. Va. Code § 22-6A-18 requires that (b) unless rebutted by one of the defenses established in subsection (c) of this section, in any action for contamination or deprivation of a fresh water source or supply within one thousand five hundred feet of the center of the well pad for horizontal well, there is a rebuttable presumption that the drilling and the oil or gas well or either was the proximate cause of the contamination or deprivation of the fresh water source or supply. (c) In order to rebut the presumption of liability established in subsection (b) of this section, the operator must prove by a preponderance of the evidence one of the following defenses: (1) The pollution existed prior to the drilling or alteration activity as determined by a predrilling or prealteration water well test. (2) The landowner or water purveyor refused to allow the operator access to the property to conduct a predrilling or prealteration water well test. (3) The water supply is not within one thousand five hundred feet of the well. (4) The pollution occurred more than six months after completion of drilling or alteration activities. (5) The pollution occurred as the result of some cause other than the drilling or alteration activity. (d) Any operator electing to preserve its defenses under subdivision (1), subsection (c) of this section shall retain the services of an independent certified laboratory to conduct the predrilling or prealteration water well test. A copy of the results of the test shall be submitted to the department and the surface owner or water purveyor in a manner prescribed by the secretary. (e) Any operator shall replace the water supply of an owner of interest in real property who obtains all or part of that owner's supply of water for domestic, agricultural, industrial or other legitimate use from an underground or surface source with a comparable water supply where the secretary determines that the water supply has been affected by contamination, diminution or interruption proximately caused by the oil or gas operation, unless waived in writing by that owner. (f) The secretary may order the operator conducting the oil or gas operation to: (1) Provide an emergency drinking water supply within twenty-four hours; (2) Provide temporary water supply within seventy-two hours; (3) Within thirty days begin activities to establish a permanent water supply or submit a proposal to the secretary outlining the measures and timetables to be used in establishing a permanent supply. The total time in providing a permanent water supply may not exceed two years. If the operator demonstrates that providing a permanent replacement water supply cannot be completed within two years, the secretary may extend the time frame on case-by-case basis; and (4) Pay all reasonable costs incurred by the real property owner in securing a water supply. (g) A person as described in subsection (b) of this section aggrieved under the provisions of subsections (b), (e) or (f) of this section may seek relief in court... (i) Notwithstanding the denial of the operator of responsibility for the damage to the real property owner's water supply or the status of any appeal on determination of liability for the damage to the real property owner's water supply, the operator may not discontinue providing the required water service until authorized to do so by the secretary or a court of competent jurisdiction.

Written Comment:

Pursuant to West Virginia Code § 22-6A-11(a), all persons described in subsection (b), section ten of this article may file written comments with the secretary as to the location or construction of the applicant's proposed well work within thirty days after the application is filed with the secretary. All persons described in West Virginia Code § 22-6A-10(b) may file written comments as to the location or construction of the applicant's proposed well work to the Secretary at:

Chief, Office of Oil and Gas Department of Environmental Protection 601 57th St. SE Charleston, WV 25304 (304) 926-0450

Such persons may request, at the time of submitting written comments, notice of the permit decision and a list of persons qualified to test water. NOTE: YOU ARE NOT REQUIRED TO FILE ANY COMMENT.



WW-6A (8-13) API NO. 47-051 -OPERATOR WELL NO. Charles Jamicon MSH 610H Well Pad Name: Charles Jamicon MSH

Time Limits and Methods for Filing Comments.

The law requires these materials to be served on or before the date the operator files its Application. You have **THIRTY (30) DAYS** after the filing date to file your comments. Comments must be filed in person or received in the mail by the Chief's office by the time stated above. You may call the Chief's office to be sure of the date. Check with your postmaster to ensure adequate delivery time or to arrange special expedited handling. If you have been contacted by the well operator and you have signed a "voluntary statement of no objection" to the planned work described in these materials, then the permit may be issued at any time.

Pursuant to West Virginia Code § 22-6A-11(c)(2), Any objections of the affected coal operators and coal seam owners and lessees shall be addressed through the processes and procedures that exist under sections fifteen, seventeen and forty, article six of this chapter, as applicable and as incorporated into this article by section five of this article. The written comments filed by the parties entitled to notice under subdivisions (1), (2), (4), (5) and (6), subsection (b), section ten of this article shall be considered by the secretary in the permit issuance process, but the parties are not entitled to participate in the processes and proceedings that exist under sections fifteen, seventeen or forty, article six of this chapter, as applicable and as incorporated into this article by section five of this article.

Comment Requirements

Your comments must be in writing and include your name, address and telephone number, the well operator's name and well number and the approximate location of the proposed well site including district and county from the application. You may add other documents, such as sketches, maps or photographs to support your comments.

Disclaimer: All comments received will be placed on our web site <u>http://www.dep.wv.gov/oil-and-gas/Horizontal-</u> <u>Permits/Pages/default.aspx</u> and the applicant will automatically be forwarded an email notice that such comments have been submitted. The applicant will be expected to provide a response to comments submitted by any surface owner, water purveyor or

Permit Denial or Condition

natural gas storage operator noticed within the application.

The Chief has the power to deny or condition a well work permit. Pursuant to West Virginia Code § 22-6A-8(d), the permit may not be issued or be conditioned, including conditions with respect to the location of the well and access roads prior to issuance if the director determines that:

- (1) The proposed well work will constitute a hazard to the safety of persons;
- (2) The plan for soil erosion and sediment control is not adequate or effective;
- (3) Damage would occur to publicly owned lands or resources; or
- (4) The proposed well work fails to protect fresh water sources or supplies.

A permit may also be denied under West Virginia Code § 22-6A-7(k), the secretary shall deny the issuance of a permit if the secretary determines that the applicant has committed a substantial violation of a previously issued permit for a horizontal well, including the applicable erosion and sediment control plan associated with the previously issued permit, or a substantial violation of one or more of the rules promulgated under this article, and in each instance has failed to abate or seek review of the violation within the time prescribed by the secretary pursuant to the provisions of subdivisions (1) and (2), subsection (a), section five of this article and the rules promulgated hereunder, which time may not be unreasonable.

Pursuant to West Virginia Code § 22-6A-10(g), any person entitled to submit written comments to the secretary pursuant to subsection (a), section eleven of this article, shall also be entitled to receive from the secretary a copy of the permit as issued or a copy of the order modifying or denying the permit if the person requests receipt of them as a part of the written comments submitted concerning the permit application. Such persons may request, at the time of submitting written comments, notice of the permit decision and a list of persons qualified to test water.

WW-6A (8-13)

Notice is hereby given by:

Telephone	: 304-884-1610	n.	1110 001.	IL Las	4.
Email: Brit	: 304-884-1610 any_Woody@swn.com	n	Utilluv	INNO	un

API NO. 47-051 -OPERATOR WELL NO. Charles Jamison MSH610H Well Pad Name: Charles Jamison MSH

Address: 13	300 Fort Pierpont Dr., Suite 201	
Morgantown, M	WV 26508	
Facsimile:	304-884-1690	

Oil and Gas Privacy Notice:

ANTIFO	OFFICIAL SEAL
ALL IN	Notary Public, State C 'st Virginia
1日前版:12-6	ELIZABETH A. Y
14223/4	632 Winery Road
	Buckhannon, WV 26201
A N	Ay Commission Expires May 06, 2023

Subscribed and-sworn befor	ore me this	19th	tay of Octo	per 2021
Lind	Left	RK	by	Notary Public
My Commission Expires_	May	- le	2023	

Attachment 13

OWNER	ADDRESS	CITY_STATE_ZIP	WATERSOURCE
JAMISON CHARLES & JEAN	90 LIBERTY ST	SEVILLE, OH 44273	4



Coordinate System: NAD 1983 UTM Zone 17N

Coordinates: 39.792781. -80.608056

Southwestern Energy* Date: 5/7/2018 Author: willish

WW-6A3	
(1/12)	

Notice Time Requirement: Notice shall be provided at least SEVEN (7) days but no more than FORTY-FIVE (45) days prior to entry Date of Planned Entry: 4/25/2019 Date of Planned Entry: 4/25/2019

Delivery method pursuant to West Virginia Code § 22-6A-10a

PERSONA
SERVICE

REGISTERED MAIL METHOD OF DELIVERY THAT REQUIRES A RECEIPT OR SIGNATURE CONFIRMATION

Pursuant to West Virginia Code § 22-6A-10(a), Prior to filing a permit application, the operator shall provide notice of planned entry on to the surface tract to conduct any plat surveys required pursuant to this article. Such notice shall be provided at least seven days but no more than forty-five days prior to such entry to: (1) The surface owner of such tract; (2) to any owner or lessee of coal seams beneath such tract that has filed a declaration pursuant to section thirty-six, article six, chapter twenty-two of this code; and (3) any owner of minerals underlying such tract in the county tax records. The notice shall include a statement that copies of the state Brosion and Sediment Control Manual and the statutes and rules related to oil and gas exploration and production may be obtained from the Secretary, which statement shall include contact information, including the address for a web page on the Secretary's web site, to enable the surface owner to obtain copies from the secretary. RECEIVED

Notice is hereby provided to:

SURFACE OWNER(s)	1	COAL OWNER OR LESSEE	DEC 1 3 2021
Name: Ronnie E. Evans		Name: Murray Energy Altn: Mason Smith	WV Department of
Address: 3780 Grapevine Ridge		Address: 46336 National Road	Environmental Protection
Cameron, WV 26033		Saint Clairsville, OH 43950	
Name:			
Address:		MINERAL OWNER(s)	
		Name: Raymond Bentz	
Name:		Address: 2724 Wyoming Ave. SW	
Address:		Wyoming, MI 49519	
		*please attach additional forms if necessary	

Notice is hereby given:

Pursuant to West Virginia Code § 22-6A-10(a), notice is hereby given that the undersigned well operator is planning entry to conduct a plat survey on the tract of land as follows:

State: West Virginia		Approx. Latitude & Longitude:	39.792781, -80.608055	
County: Marshall		Public Road Access:	Grapevine Road CR 25/31	
District:	Liberty	Watershed:	Upper Fish Creek	
Quadrangle:	Cameron	Generally used farm name:	Charles Jamison	

Copies of the state Brosion and Sediment Control Manual and the statutes and rules related to oil and gas exploration and production may be obtained from the Secretary, at the WV Department of Environmental Protection headquarters, located at 601 57th Street, SE, Charleston, WV 25304 (304-926-0450). Copies of such documents or additional information related to horizontal drilling may be obtained from the Secretary by visiting <u>www.dep.wv.gov/oil-and-gas/pages/default.aspx</u>.

				Environmental Protection
Email:	brillany_woody@swn.com	Facsimile:	304-884-1690	WV.Department of
Telephone:	304-884-1610		Morgantown, WV26508	DEC 1 3 2021
Well Operator:	SWN PRODUCTION COMPANY, LLC	Address:	1300 Fort Plerpont Dr., Suite 201	DEC 1 3 2021
Notice is here	by given by:			Office of Oil and Gas

Oil and Gas Privacy Notice:

The Office of Oil and Gas processes your personal information, such as name, address and telephone number, as part of our regulatory duties. Your personal information may be disclosed to other State agencies or third parties in the normal course of business or as needed to comply with statutory or regulatory requirements, including Freedom of Information Act requests. Our office will appropriately secure your personal information. If you have any questions about our use or your personal information, please contact DEP's Chief Privacy Officer at depprivacyofficer@wv.gov.

Office of Oil and Gas

STATE OF WEST VIRGINIA DEPARTMENT OF ENVIRONMENTAL PROTECTION. OFFICE OF OIL AND GAS NOTICE OF ENTRY FOR PLAT SURVEY

Notice Time Requirement: Notice shall be provided at least SEVEN (7) days but no more than FORTY-FIVE (45) days prior to entry Date of Notice: 5/17/2018 Date of Planned Entry: 5/24/2018

Delivery method pursuant to West Virginia Code § 22-6A-10a

PERSONAL	
SERVICE	

REGISTERED MAIL

☐ METHOD OF DELIVERY THAT REQUIRES A RECEIPT OR SIGNATURE CONFIRMATION

Pursuant to West Virginia Code § 22-6A-10(a), Prior to filing a permit application, the operator shall provide notice of planned entry on to the surface tract to conduct any plat surveys required pursuant to this article. Such notice shall be provided at least seven days but no more than forty-five days prior to such entry to; (1) The surface owner of such tract; (2) to any owner or lessee of coal seams beneath such tract that has filed a declaration pursuant to section thirty-six, article six, chapter twenty-two of this code; and (3) any owner of minerals underlying such tract in the county tax records. The notice shall include a statement that copies of the state Erosion and Sediment Control Manual and the statutes and rules related to oil and gas exploration and production may be obtained from the Secretary, which statement shall include contact information, including the address for a web page on the Secretary's web site, to RECEIVED Office of Oil and Gas enable the surface owner to obtain copies from the secretary.

Notice is hereby provided to:

Notice is hereby provided to:		Office of a a a 21
SURFACE OWNER(s)	COAL OWNER OR LESSEE	DEC 1 3 2021
Name: Charles Jamison & Jean Jamison	Name: Consolidation Coal Company Attn: Casey Saunders	WV Department of Environmental Protection
Address: 90 Liberty St.	Address: 1000 Consol Energy Drive	WV Deprital Protect
Sevile, OH 44273	Canonsburg, PA 15317	Environ
Name:		-
Address:	MINERAL OWNER(s)	
	Name: Nancy Bentz	
Name:	Address: 12 Forest Ave	
Address:	Rockville, MD 20850	
	*please attach additional forms if necessary	

Notice is hereby given:

Pursuant to West Virginia Code § 22-6A-10(a), notice is hereby given that the undersigned well operator is planning entry to conduct a plat survey on the tract of land as follows:

State:	West Virginia	Approx. Latitude & Longitude:	39,792781, -80,608055
County:	Marshall	Public Road Access:	Grapevine Road CR 25/31
District:	Liberty	Watershed:	Upper Fish Creek
Quadrangle:	Cameron	Generally used farm name:	Charles Jamison

Copies of the state Erosion and Sediment Control Manual and the statutes and rules related to oil and gas exploration and production may be obtained from the Secretary, at the WV Department of Environmental Protection headquarters, located at 601 57th Street, SE, Charleston, WV 25304 (304-926-0450). Copies of such documents or additional information related to horizontal drilling may be obtained from the Secretary by visiting www.dep.wv.gov/oil-and-gas/pages/default.aspx.

Notice is hereby given by:

Well Operator:	SWN PRODUCTION COMPANY, LLC	Address:	1300 Fort Pierpont Dr., Suite 201	
Telephone:	304-654-1610		Morgantown, WV 26508	
Email:	britteny_woody@swn.com	Facsimile:	304-884-1690	

Oil and Gas Privacy Notice:



WW-6A3	
(1/12)	

Notice Time Requirement: Notice shall be provided at least SEVEN (7) days but no more than FORTY-FIVE (45) days prior to entry Date of Notice: 4/18/2019 Date of Planned Entry: 4/25/2019 Delivery method pursuant to West Virginia Code § 22-6A-10a D PERSONAL REGISTERED METHOD OF DELIVERY THAT REQUIRES A SERVICE MAIL RECEIPT OR SIGNATURE CONFIRMATION Pursuant to West Virginia Code § 22-6A-10(a). Prior to filing a permit application, the operator shall provide notice of planned entry on to the surface tract to conduct any plat surveys required pursuant to this article. Such notice shall be provided at least seven days but no more than forty-five days prior to such entry to: (1) The surface owner of such tract; (2) to any owner or lessee of coal seams beneath such tract that has filed a declaration pursuant to section thirty-six, article six, chapter twenty-two of this code; and (3) any owner of minerals underlying such tract in the county tax records. The notice shall include a statement that copies of the state Erosion and Sediment Control Manual and the statutes and rules related to oil and gas exploration and production may be obtained from the Secretary, which statement shall include contact information, including the address for a web page on the Secretary's web site, to enable the surface owner to obtain copies from the secretary. Notice is hereby provided to: RECEIVED Office of Oil and Gas SURFACE OWNER(s) COAL OWNER OR LESSEE DEC 1 3 2021 Name: Name: Address: Address: WV Department of Environmental Protection Name: MINERAL OWNER(s) Address: Name: Kriss T. Wager a/k/a Kriss T. Haren Name: Address: 6300 Heffner Rd Address: Tipp City, OH 45371 *please attach additional forms if necessary

Notice is hereby given:

Pursuant to West Virginia Code § 22-6A-10(a), notice is hereby given that the undersigned well operator is planning entry to conduct a plat survey on the tract of land as follows:

State:	West Virginia	Approx. Latitude & Longitude:	39.792781, -80,608055	
County:	Marshall	Public Road Access:	Grapevine Road CR 25/31	
District:	Liberty	Watershed:	Upper Fish Creek	
Quadrangle:	Cameron	Generally used farm name:	Charles Jamison	

Copies of the state Erosion and Sediment Control Manual and the statutes and rules related to oil and gas exploration and production may be obtained from the Secretary, at the WV Department of Environmental Protection headquarters, located at 601 57th Street, SE, Charleston, WV 25304 (304-926-0450). Copies of such documents or additional information related to horizontal drilling may be obtained from the Secretary by visiting www.dep.wv.gov/oil-and-gas/pages/default.aspx.

Notice is hereby given by:

Well Operator:	SWN PRODUCTION COMPANY, LLC	Address:	1300 Fort Pierpont Dr., Suite 201
Telephone:	304-884-1610	and setting to	Morgantown, WV 26508
Email:	brittany_woody@swn.com	Facsimile:	304-884-1690

Oil and Gas Privacy Notice:



STATE OF WEST VIRGINIA DEPARTMENT OF ENVIRONMENTAL PROTECTION, OFFICE OF OIL AND GAS <u>NOTICE OF ENTRY FOR PLAT SURVEY</u>

Notice Time Requirement: Notice shall be provided at least SEVEN (7) days but no more than FORTY-FIVE (45) days prior to entry Date of Notice: 4/18/2019 Date of Planned Entry: 4/25/2019

Delivery method pursuant to West Virginia Code § 22-6A-10a

PERSONAL	REGISTERED	METHOD OF DELIVERY THAT REQUIRES A
SERVICE	MAIL	RECEIPT OR SIGNATURE CONFIRMATION

Pursuant to West Virginia Code § 22-6A-10(a), Prior to filing a permit application, the operator shall provide notice of planned entry on to the surface tract to conduct any plat surveys required pursuant to this article. Such notice shall be provided at least seven days but no more than forty-five days prior to such entry to: (1) The surface owner of such tract; (2) to any owner or lessee of coal seams beneath such tract that has filed a declaration pursuant to section thirty-six, article six, chapter twenty-two of this code; and (3) any owner of minerals underlying such tract in the county tax records. The notice shall include a statement that copies of the state Erosion and Sediment Control Manual and the statutes and rules related to oil and gas exploration and production may be obtained from the Secretary, which statement shall include contact information, including the address for a web page on the Secretary's web site, to enable the surface owner to obtain copies from the secretary.

Notice is hereby provided to:

□ SURFACE OWNER(s)	□ COAL OWNER OR LESSEE	
Name:	Name:	
Address:	Address:	
Name:		
Address:	MINERAL OWNER(s)	RECEIVED Office of Oil and Gas
	Name: Diane L. Peny alk/a Diane Lynne Russell	Office of Office
Name:	Address: 8554 Softwind Ave, NW	DEC 1 3 2021
Address:	North Canton, OH 44720	
	"please attach additional forms if necessary	WV Department of Environmental Protection

Notice is hereby given:

Pursuant to West Virginia Code § 22-6A-10(a), notice is hereby given that the undersigned well operator is planning entry to conduct a plat survey on the tract of land as follows:

West Virginia	Approx. Latitude & Longitude:	39.79278180.608055
Marshell	Public Road Access:	Grapevine Road CR 25/31
Liberty	Watershed:	Upper Fish Creek
Cameron	Generally used farm name:	Charles Jamison
	Marshell Liberty	Marshell Public Road Access: Liberty Watershed:

Copies of the state Erosion and Sediment Control Manual and the statutes and rules related to oil and gas exploration and production may be obtained from the Secretary, at the WV Department of Environmental Protection headquarters, located at 601 57th Street, SE, Charleston, WV 25304 (304-926-0450). Copies of such documents or additional information related to horizontal drilling may be obtained from the Secretary by visiting <u>www.dep.wv.gov/oil-and-gas/pages/default.aspx</u>.

Notice is hereby given by:

Email:	brittany_woody@swn.com	Facsimile:	304-884-1690	
Telephone:	304-884-1610		Morgantown, WV 26508	
Well Operator:	SWN PRODUCTION COMPANY, LLC	Address:	1300 Fort Pierpont Dr., Suite 201	

Oil and Gas Privacy Notice:



STATE OF WEST VIRGINIA DEPARTMENT OF ENVIRONMENTAL PROTECTION, OFFICE OF OIL AND GAS NOTICE OF ENTRY FOR PLAT SURVEY

Notice Time Requirement: Notice shall be provided at least SEVEN (7) days but no more than FORTY-FIVE (45) days prior to entry Date of Notice: 4/18/2019 Date of Planned Entry: 4/25/2019

Delivery method pursuant to West Virginia Code § 22-6A-10a

PERSONAL	REGISTERED	METHOD OF DELIVERY THAT REQUIRES A
SERVICE	MAIL	RECEIPT OR SIGNATURE CONFIRMATION

Pursuant to West Virginia Code § 22-6A-10(a), Prior to filing a permit application, the operator shall provide notice of planned entry on to the surface tract to conduct any plat surveys required pursuant to this article. Such notice shall be provided at least seven days but no more than forty-five days prior to such entry to: (1) The surface owner of such tract; (2) to any owner or lessee of coal seams beneath such tract that has filed a declaration pursuant to section thirty-six, article six, chapter twenty-two of this code; and (3) any owner of minerals underlying such tract in the county tax records. The notice shall include a statement that copies of the state Erosion and Sediment Control Manual and the statutes and rules related to oil and gas exploration and production may be obtained from the Secretary, which statement shall include contact information, including the address for a web page on the Secretary's web site, to enable the surface owner to obtain copies from the secretary.

Notice is hereby provided to:

SURFACE OWNER(s)	COAL OWNER OR LESSEE	2
Name:	DEC 1 3 2021	
Address:	Address:	
Name: Address:	WV Department of Environmental Protection Name: Linda L. Rice	'n
Name:	Address: 2415 Coker Ave	
Address:	Knoxville, TN 37917	
	*please attach additional forms if necessary	

Notice is hereby given:

Pursuant to West Virginia Code § 22-6A-10(a), notice is hereby given that the undersigned well operator is planning entry to conduct a plat survey on the tract of land as follows:

State:	West Virginia	Approx. Latitude & Longitude:	39,792781, -80.608056	
County:	Marshall	Public Road Access:	Grapevine Road CR 25/31	
District:	Liberty	Watershed:	Upper Fish Creek	
Quadrangle:	Cameron	Generally used farm name:	Charles Jamison	

Copies of the state Erosion and Sediment Control Manual and the statutes and rules related to oil and gas exploration and production may be obtained from the Secretary, at the WV Department of Environmental Protection headquarters, located at 601 57th Street, SE, Charleston, WV 25304 (304-926-0450). Copies of such documents or additional information related to horizontal drilling may be obtained from the Secretary by visiting <u>www.dep.wv.gov/oil-and-gas/pages/default.aspx</u>.

Notice is hereby given by:

Well Operator:	SWN PRODUCTION COMPANY, LLC	Address:	1300 Fort Plerpont Dr., Suite 201	
Telephone:	304-884-1610		Morgantown, WV 26508	
Email:	brittany_woody@swn.com	Facsimile:	304-884-1690	

Oil and Gas Privacy Notice:

The Office of Oil and Gas processes your personal information, such as name, address and telephone number, as part of our regulatory duties. Your personal information may be disclosed to other State agencies or third parties in the normal course of business or as needed to comply with statutory or regulatory requirements, including Freedom of Information Act requests. Our office will appropriately secure your personal information. If you have any questions about our use or your personal information, please contact DEP's Chief Privacy Officer at <u>depprivacyofficer@wv.gov</u>.



RECEIVED

Notice Time	Requirement: Notice shall be prov	ided at least SEVEN (7) days but no more tha	n FORTY-FIVE (45) days prior to
entry	and an ansature course and a pro-		
	ce: 4/18/2019 Date of Plan	aned Entry: 4/25/2019	
Delivery me	thod pursuant to West Virginia C	ode § 22-6A-10a	
D PERSO	NAL 🔳 REGISTERED	METHOD OF DELIVERY THAT RE	QUIRES A
SERVIC	CE MAIL	RECEIPT OR SIGNATURE CONFIR	MATION
on to the surf but no more t beneath such owner of min and Sedimen Secretary, wh enable the su	ace tract to conduct any plat surveys than forty-five days prior to such en- tract that has filed a declaration pur erals underlying such tract in the co t Control Manual and the statutes an	Prior to filing a permit application, the operator is required pursuant to this article. Such notice a try to: (1) The surface owner of such tract; (2) suant to section thirty-six, article six, chapter to unity tax records. The notice shall include a sta- dd rules related to oil and gas exploration and p information, including the address for a web pa- te secretary.	shall be provided at least seven days to any owner or lessee of coal seams wenty-two of this code; and (3) any atement that copies of the state Erosion roduction may be obtained from the
	CE OWNER(s)	COAL OWNER OF LE	SSEE
			face of the second s
Address:		Address:	RECEIVED
			Office of Oil and Gas
Name:			DEGIN
Address:		MINERAL OWNER(s)	DEC 1 3
21			UNT D
Name:		Address: 343 Skyviaw Dr	WV Della hot Environmental intection
Address:		Wintersville, OH 43953 *please attach additional forms if ne	and a second sec
		- please attach additional forms if ne	cessary
Pursuant to W	reby given: Vest Virginia Code § 22-6A-10(a), r on the tract of land as follows:	notice is hereby given that the undersigned wel	operator is planning entry to conduct
State:	West Virginia	Approx. Latitude & Longitude:	39.792781, -80.608056
County:	Marshall	Public Road Access:	Grapevine Road CR 25/31
District:	Liberty	Watershed:	Upper Fish Greek
Quadrangle: Cameron		Generally used farm name:	Charles Jamison

Copies of the state Erosion and Sediment Control Manual and the statutes and rules related to oil and gas exploration and production may be obtained from the Secretary, at the WV Department of Environmental Protection headquarters, located at 601 57th Street, SE, Charleston, WV 25304 (304-926-0450). Copies of such documents or additional information related to horizontal drilling may be obtained from the Secretary by visiting <u>www.dep.wv.gov/oil-and-gas/pages/default.aspx</u>.

Notice is hereby given by:

Well Operator:	SWN PRODUCTION COMPANY, LLC	Address:	1300 Fort Plerpont Dr., Suite 201
Telephone:	304-884-1610		Morgantown, WV 26508
Email:	britteny_woody@swn.com	Facsimile:	304-884-1690

Oil and Gas Privacy Notice:



STATE OF WEST VIRGINIA DEPARTMENT OF ENVIRONMENTAL PROTECTION, OFFICE OF OIL AND GAS <u>NOTICE OF ENTRY FOR PLAT SURVEY</u>

Notice Time Requirement: Notice shall be provided at least SEVEN (7) days but no more than FORTY-FIVE (45) days prior to entry Date of Planned Entry: 4/25/2019 Date of Notice: 4/18/2019 Delivery method pursuant to West Virginia Code § 22-6A-10a REGISTERED METHOD OF DELIVERY THAT REQUIRES A D PERSONAL RECEIPT OR SIGNATURE CONFIRMATION SERVICE MATL. Pursuant to West Virginia Code § 22-6A-10(a), Prior to filing a permit application, the operator shall provide notice of planned entry on to the surface tract to conduct any plat surveys required pursuant to this article. Such notice shall be provided at least seven days but no more than forty-five days prior to such entry to: (1) The surface owner of such tract; (2) to any owner or lessee of coal seams beneath such tract that has filed a declaration pursuant to section thirty-six, article six, chapter twenty-two of this code; and (3) any owner of minerals underlying such tract in the county tax records. The notice shall include a statement that copies of the state Erosion and Sediment Control Manual and the statutes and rules related to oil and gas exploration and production may be obtained from the Secretary, which statement shall include contact information, including the address for a web page on the Secretary's web site, to enable the surface owner to obtain copies from the secretary. Notice is hereby provided to: □ SURFACE OWNER(s) COAL OWNER OR LESSEE RECEIVED Office of Oil and Gas Name: Name:

Address:	Address:	DEC 1 3 2021
Name: Address:	MINERAL OWNER(s)	WV Department of Environmental Protection
Name:	Address: 879 Meadow View, NW	Environme
Address:	Canal Fulton, OH 44614	
	"please attach additional forms if necessary	

Notice is hereby given:

Pursuant to West Virginia Code § 22-6A-10(a), notice is hereby given that the undersigned well operator is planning entry to conduct a plat survey on the tract of land as follows:

State:	West Virginia	Approx. Latitude & Longitude:	39.792781, -80.608056
County:	Marshall	Public Road Access:	Grapevine Road CR 25/31
District:	Liberty	Watershed:	Upper Fish Creek
Quadrangle:	Cameron	Generally used farm name:	Charles Jamison
Quadrangle:	Cameron	Generally used farm name:	Charles Jamison

Copies of the state Brosion and Sediment Control Manual and the statutes and rules related to oil and gas exploration and production may be obtained from the Secretary, at the WV Department of Environmental Protection headquarters, located at 601 57th Street, SE, Charleston, WV 25304 (304-926-0450). Copies of such documents or additional information related to horizontal drilling may be obtained from the Secretary by visiting <u>www.dep.wv.gov/oil-and-gas/pages/default.aspx</u>.

Notice is hereby given by:

Well Operator:	SWN PRODUCTION COMPANY, LLC	Address:	1300 Fort Pierpont Dr., Suite 201	
Telephone:	304-884-1610		Morgantown, WV 26508	
Email:	brittany_woody@swn.com	Facsimile:	304-884-1690	

Oil and Gas Privacy Notice:



WW-6A3	
(1/12)	

Notice Time Requirement: Notice shall be provided at least SEVEN (7) days but no more than FORTY-FIVE (45) days prior to entry
Date of Notice: 4/18/2019
Date of Planned Entry: 4/25/2019

Delivery method pursuant to West Virginia Code § 22-6A-10a

PERSONAL
SERVICE

REGISTERED MAIL METHOD OF DELIVERY THAT REQUIRES A RECEIPT OR SIGNATURE CONFIRMATION

Pursuant to West Virginia Code § 22-6A-10(a), Prior to filing a permit application, the operator shall provide notice of planned entry on to the surface tract to conduct any plat surveys required pursuant to this article. Such notice shall be provided at least seven days but no more than forty-five days prior to such entry to: (1) The surface owner of such tract; (2) to any owner or lessee of coal seams beneath such tract that has filed a declaration pursuant to section thirty-six, article six, chapter twenty-two of this code; and (3) any owner of minerals underlying such tract in the county tax records. The notice shall include a statement that copies of the state Erosion and Sediment Control Manual and the statutes and rules related to oil and gas exploration and production may be obtained from the Secretary, which statement shall include contact information, including the address for a web page on the Secretary's web site, to enable the surface owner to obtain copies from the secretary.

Notice is hereby provided to:	RECEIVED OF LESSEE Office of Oil and Gas	
□ SURFACE OWNER(s)	COAL OWNER OR LESSEE Office of ON Name:	
Name:	Name: DEC 10	
Address:	Address:	io
Name:	Address:	
Address:	MINERAL OWNER(s)	
	Name: Joy Elaine Dunn	
Name:	Address: 2422 Oxford Down Center	
Address:	Sun City Center, FL 33573	
	^e please attach additional forms if necessary	

Notice is hereby given:

Pursuant to West Virginia Code § 22-6A-10(a), notice is hereby given that the undersigned well operator is planning entry to conduct a plat survey on the tract of land as follows:

West Virginia	Approx. Latitude & Longitude:	39.792781,-80.608056
Marshall	Public Road Access:	Grapevine Road CR 25/31
Liberty	Watershed:	Upper Fish Creek
Cameron	Generally used farm name:	Charles Jamison
	Marshall Liberty	Marshall Public Road Access: Liberty Watershed:

Copies of the state Erosion and Sediment Control Manual and the statutes and rules related to oil and gas exploration and production may be obtained from the Secretary, at the WV Department of Environmental Protection headquarters, located at 601 57th Street, SE, Charleston, WV 25304 (304-926-0450). Copies of such documents or additional information related to horizontal drilling may be obtained from the Secretary by visiting <u>www.dep.wv.gov/oil-and-gas/pages/default.aspx</u>.

Notice is hereby given by:

Well Operator:	SWN PRODUCTION COMPANY, LLC	Address:	1300 Fort Plerpont Dr., Suite 201	
Telephone:	304-884-1610		Morganiown, WV 26508	
Email:	brittany_woody@swn.com	Facsimile:	304-884-1690	

Oil and Gas Privacy Notice:



STATE OF WEST VIRGINIA DEPARTMENT OF ENVIRONMENTAL PROTECTION, OFFICE OF OIL AND GAS NOTICE OF ENTRY FOR PLAT SURVEY

Notice Time Requirement: Notice shall be provided at least SEVEN (7) days but no more than FORTY-FIVE (45) days prior to entry
Date of Notice: 4/18/2019 Date of Planned Entry: 4/25/2019

Delivery method pursuant to West Virginia Code § 22-6A-10a

PERSONAL	REGISTERED	METH
SERVICE	MAIL	RECEI

METHOD OF DELIVERY THAT REQUIRES A RECEIPT OR SIGNATURE CONFIRMATION

Pursuant to West Virginia Code § 22-6A-10(a), Prior to filing a permit application, the operator shall provide notice of planned entry on to the surface tract to conduct any plat surveys required pursuant to this article. Such notice shall be provided at least seven days but no more than forty-five days prior to such entry to: (1) The surface owner of such tract; (2) to any owner or lessee of coal seams beneath such tract that has filed a declaration pursuant to section thirty-six, article six, chapter twenty-two of this code; and (3) any owner of minerals underlying such tract in the county tax records. The notice shall include a statement that copies of the state Erosion and Sediment Control Manual and the statutes and rules related to oil and gas exploration and production may be obtained from the Secretary, which statement shall include contact information, including the address for a web page on the Secretary's web site, to enable the surface owner to obtain copies from the secretary.

Notice is hereby provided to:

SURFACE OWNER(s)	COAL OWNER OR LESSEE	Office of Oil and Gas
Name:	Name:	DEC 1 3 2021
Address:	Address:	
Name:	MINERAL OWNER(s)	WV Department of Environmental Protection
Address:	The second	Eline
	Name: Norma Jean Hamel	_/
Name:	Address: 24583 Calle Magdalena	1
Address:	Murrieta, CA 92562	
	*please attach additional forms if necessary	

Notice is hereby given:

Pursuant to West Virginia Code § 22-6A-10(a), notice is hereby given that the undersigned well operator is planning entry to conduct a plat survey on the tract of land as follows:

State:	West Virginia	Approx. Latitude & Longitude:	39.792781, -80.608056	
County:	Marshall	Public Road Access:	Grapevine Road CR 25/31	
District:	Liberty	Watershed:	Upper Fish Creek	
Quadrangle:	Cameron	Generally used farm name:	Charles Jamison	

Copies of the state Erosion and Sediment Control Manual and the statutes and rules related to oil and gas exploration and production may be obtained from the Secretary, at the WV Department of Environmental Protection headquarters, located at 601 57th Street, SE, Charleston, WV 25304 (304-926-0450). Copies of such documents or additional information related to horizontal drilling may be obtained from the Secretary by visiting <u>www.dep.wv.gov/oil-and-gas/pages/default.aspx</u>.

Notice is hereby given by:

Well Operator:	SWN PRODUCTION COMPANY, LLC	Address:	1300 Fort Plarpont Road, Suite 201	
Telephone:	304-884-1610		Morgantown, WV 26508	
Email:	bntlany_woody@swn.com	Facsimile:	304-884-1690	

Oil and Gas Privacy Notice:

The Office of Oil and Gas processes your personal information, such as name, address and telephone number, as part of our regulatory duties. Your personal information may be disclosed to other State agencies or third parties in the normal course of business or as needed to comply with statutory or regulatory requirements, including Freedom of Information Act requests. Our office will appropriately secure your personal information. If you have any questions about our use or your personal information, please contact DEP's Chief Privacy Officer at depprivacyofficer@wv.gov.



- OFIVED

WW-6A3
(1/12)

Notice Time Requirement: Notice shall be provided at least SEVEN (7) days but no more than FORTY-FIVE (45) days prior to entry Date of Notice: 4/18/2019 Date of Planned Entry: 4/25/2019

Delivery method pursuant to West Virginia Code § 22-6A-10a

PERSONAL	目	REGISTERED	METHOD OF DELIVERY THAT REQUIRES A
SERVICE		MAIL	RECEIPT OR SIGNATURE CONFIRMATION

Pursuant to West Virginia Code § 22-6A-10(a), Prior to filing a permit application, the operator shall provide notice of planned entry on to the surface tract to conduct any plat surveys required pursuant to this article. Such notice shall be provided at least seven days but no more than forty-five days prior to such entry to: (1) The surface owner of such tract; (2) to any owner or lessee of coal seams beneath such tract that has filed a declaration pursuant to section thirty-six, article six, chapter twenty-two of this code; and (3) any owner of minerals underlying such tract in the county tax records. The notice shall include a statement that copies of the state Erosion and Sediment Control Manual and the statutes and rules related to oil and gas exploration and production may be obtained from the Secretary, which statement shall include contact information, including the address for a web page on the Secretary's web site, to enable the surface owner to obtain copies from the secretary.

Notice is hereby provided to:

□ SURFACE OWNER(s)	COAL OWNER OR LESSEE
Name:	Name:
Address:	Address:
Name:	
Address:	MINERAL OWNER(s)
	Name: Joyce A. Wegner
Name:	Address: B317 Chinaberry Pl.
Address:	Huber Heights, OH 45424
	*please attach additional forms if necessary

Notice is hereby given:

Pursuant to West Virginia Code § 22-6A-10(a), notice is hereby given that the undersigned well operator is planning entry to contact of and as follows: a plat survey on the tract of land as follows: Sice O

a plat survey	on the tract of land as follows:			noton only
State:	West Virginia	Approx. Latitude & Longitude:	39,792781, -80,608056	Office 13 2UL
County:	Marshall	Public Road Access:	Grapevine Road CR 25/31	DEC tment of tion
District:	Liberty	Watershed:	Upper Fish Craek	Constitution Protection
Quadrangle:	Cameron	Generally used farm name:	Charles Jamison	WV Dorental.
				2401

Copies of the state Erosion and Sediment Control Manual and the statutes and rules related to oil and gas exploration and production may be obtained from the Secretary, at the WV Department of Environmental Protection headquarters, located at 601 57th Street, SE, Charleston, WV 25304 (304-926-0450). Copies of such documents or additional information related to horizontal drilling may be obtained from the Secretary by visiting www.dep.wv.gov/oil-and-gas/pages/default.aspx.

Notice is hereby given by:

Well Operator:	SWN PRODUCTION COMPANY, LLC	Address:	1300 Fort Pierpont Dr., Suite 201	
Telephone:	304-884-1610		Morgantown, WV 26508	
Email:	brittany_woody@swn.com	Facsimile:	304-834-1590	_

Oil and Gas Privacy Notice:



STATE OF WEST VIRGINIA DEPARTMENT OF ENVIRONMENTAL PROTECTION, OFFICE OF OIL AND GAS NOTICE OF ENTRY FOR PLAT SURVEY

Notice Time Requirement: Notice shall be provided at least SEVEN (7) days but no more than FORTY-FIVE (45) days prior to entry
Date of Notice: 4/18/2019
Date of Planned Entry: 4/25/2019

Delivery method pursuant to West Virginia Code § 22-6A-10a

PERSONAL	REGISTERED	METHOD OF DELIVERY THAT REQUIRES A
SERVICE	MAIL	RECEIPT OR SIGNATURE CONFIRMATION

Pursuant to West Virginia Code § 22-6A-10(a), Prior to filing a permit application, the operator shall provide notice of planned entry on to the surface tract to conduct any plat surveys required pursuant to this article. Such notice shall be provided at least seven days but no more than forty-five days prior to such entry to: (1) The surface owner of such tract; (2) to any owner or lessee of coal seams beneath such tract that has filed a declaration pursuant to section thirty-six, article six, chapter twenty-two of this code; and (3) any owner of minerals underlying such tract in the county tax records. The notice shall include a statement that copies of the state Erosion and Sediment Control Manual and the statutes and rules related to oil and gas exploration and production may be obtained from the Secretary, which statement shall include contact information, including the address for a web page on the Secretary's web site, to enable the surface owner to obtain copies from the secretary.

Notice is hereby provided to:

SURFACE OWNER(s)	COAL OWNER OR LESSEE	
Name:	Name:	
Address:	Address:	RECEIVED Office of Off and Gas
Name: Address:	MINERAL OWNER(s)	DEC 1 3 2021
	Name: Douglas Gosney	
Name:	Address: 231 Woodridge Dr Apt. C-204	WV Department of Environmental Protection
Address:	Wintersville, OH 43953	
	*please attach additional forms if necessary	

Notice is hereby given:

Pursuant to West Virginia Code § 22-6A-10(a), notice is hereby given that the undersigned well operator is planning entry to conduct a plat survey on the tract of land as follows:

State:	West Virginia	Approx. Latitude & Longitude:	39,792781, -80,603056	
County:	Marshall	Public Road Access:	Grapevine Road CR 25/31	
District:	Liberty	Watershed:	Upper Fish Creek	
Quadrangle:	Cameron	Generally used farm name:	Charles Jamison	

Copies of the state Erosion and Sediment Control Manual and the statutes and rules related to oil and gas exploration and production may be obtained from the Secretary, at the WV Department of Environmental Protection headquarters, located at 601 57th Street, SE, Charleston, WV 25304 (304-926-0450). Copies of such documents or additional information related to horizontal drilling may be obtained from the Secretary by visiting <u>www.dep.wv.gov/oil-and-gas/pages/default.aspx</u>.

Notice is hereby given by:

Well Operator:	SWN PRODUCTION COMPANY, LLC	Address:	1300 Fort Plerpont Dr., Suite 201	
Telephone:	304-884-1610		Morganiown, WV 26508	
Email:	brittany_woody@swn.com	Facsimile:	304-884-1690	

Oil and Gas Privacy Notice:



01/21/2022

WW-6A3
(1/12)

STATE OF WEST VIRGINIA DEPARTMENT OF ENVIRONMENTAL PROTECTION, OFFICE OF OIL AND GAS NOTICE OF ENTRY FOR PLAT SURVEY

Notice Time Requirement: Notice shall be provided at least SEVEN (7) days but no more than FORTY-FIVE (45) days prior to entry Date of Notice: 4/18/2019 Date of Planned Entry: 4/25/2019 Delivery method pursuant to West Virginia Code § 22-6A-10a D PERSONAL REGISTERED ☐ METHOD OF DELIVERY THAT REQUIRES A RECEIPT OR SIGNATURE CONFIRMATION SERVICE MAIL Pursuant to West Virginia Code § 22-6A-10(a), Prior to filing a permit application, the operator shall provide notice of planned entry on to the surface tract to conduct any plat surveys required pursuant to this article. Such notice shall be provided at least seven days but no more than forty-five days prior to such entry to: (1) The surface owner of such tract; (2) to any owner or lessee of coal seams beneath such tract that has filed a declaration pursuant to section thirty-six, article six, chapter twenty-two of this code; and (3) any owner of minerals underlying such tract in the county tax records. The notice shall include a statement that copies of the state Erosion and Sediment Control Manual and the statutes and rules related to oil and gas exploration and production may be obtained from the Secretary, which statement shall include contact information, including the address for a web page on the Secretary's web site, to enable the surface owner to obtain copies from the secretary. Notice is hereby provided to: RECEIVED Office of Oil and Gas □ SURFACE OWNER(s) COAL OWNER OR LESSEE Name: Name: DEC 1 3 2021 Address: Address: WV Department of Name: Environmental Protection MINERAL OWNER(s) Address: Name: Sandra Sue Peklinsky Name: Address: 125 Grant Ave Address: Wheeling, WV 26003 *please attach additional forms if necessary Notice is hereby given: Pursuant to West Virginia Code § 22-6A-10(a), notice is hereby given that the undersigned well operator is planning entry to conduct a plat survey on the tract of land as follows:

State:	West Virginia	Approx. Latitude & Longitude:	39.792781, -80.603056	
County:	Marshall	Public Road Access:	Grapevine Road CR 25/31	
District:	Liberty	Watershed:	Upper Fish Creek	
Quadrangle:	Cameron	Generally used farm name:	Charles Jamison	

Copies of the state Erosion and Sediment Control Manual and the statutes and rules related to oil and gas exploration and production may be obtained from the Secretary, at the WV Department of Environmental Protection headquarters, located at 601 57th Street, SE, Charleston, WV 25304 (304-926-0450). Copies of such documents or additional information related to horizontal drilling may be obtained from the Secretary by visiting <u>www.dep.wv.gov/oil-and-gas/pages/default.aspx</u>.

Notice is hereby given by:

	SWN PRODUCTION COMPANY, LLC	Address:	1300 Fort Pierpont Dr., Suite 201	
Telephone:	304-884-1510		Morgantown, WV 26508	
Email:	brittany_woody@swn.com	Facsimile:	304-884-1690	

Oil and Gas Privacy Notice:

STATE OF WEST VIRGINIA DEPARTMENT OF ENVIRONMENTAL PROTECTION, OFFICE OF OIL AND GAS NOTICE OF ENTRY FOR PLAT SURVEY

Notice Time Requirement: Notice shall be provided at least SEVEN (7) days but no more than FORTY-FIVE (45) days prior to entry Date of Notice: 4/18/2019 Date of Planned Entry: 4/25/2019

Delivery method pursuant to West Virginia Code § 22-6A-10a

 PERSONAL	REGISTERED	METHOD OF DELIVERY THAT REQUIRES A
SERVICE	MAIL	RECEIPT OR SIGNATURE CONFIRMATION

Pursuant to West Virginia Code § 22-6A-10(a), Prior to filing a permit application, the operator shall provide notice of planned entry on to the surface tract to conduct any plat surveys required pursuant to this article. Such notice shall be provided at least seven days but no more than forty-five days prior to such entry to: (1) The surface owner of such tract; (2) to any owner or lessee of coal seams beneath such tract that has filed a declaration pursuant to section thirty-six, article six, chapter twenty-two of this code; and (3) any owner of minerals underlying such tract in the county tax records. The notice shall include a statement that copies of the state Erosion and Sediment Control Manual and the statutes and rules related to oil and gas exploration and production may be obtained from the Secretary, which statement shall include contact information, including the address for a web page on the Secretary's web site, to enable the surface owner to obtain copies from the secretary. **F**

Notice i	is here	by provi	ided to:
----------	---------	----------	----------

□ SURFACE OWNER(s)	COAL OWNER OR LESSEE DEC 1 3 2021	
Name:	Name:	
Address:	Address: WV Department of Environmental Protection	011
Name:	has a second sec	
Address:	MINERAL OWNER(s)	
and a second	Name: Manager Enlerprises, LLC	
Name:	Address: PO Box 6812	
Address:	Wheeling, WV 26003	
1	*please attach additional forms if necessary	

Notice is hereby given:

Pursuant to West Virginia Code § 22-6A-10(a), notice is hereby given that the undersigned well operator is planning entry to conduct a plat survey on the tract of land as follows:

State:	West Virginia	Approx. Latitude & Longitude:	39.792781, -80.608055	
County:	Marshall	Public Road Access:	Grapevine Road CR 25/31	
District:	Liberty	Watershed:	Upper Fish Creek	
Quadrangle:	Cameron	Generally used farm name:	Charles Jamison	

Copies of the state Erosion and Sediment Control Manual and the statutes and rules related to oil and gas exploration and production may be obtained from the Secretary, at the WV Department of Environmental Protection headquarters, located at 601 57th Street, SE, Charleston, WV 25304 (304-926-0450). Copies of such documents or additional information related to horizontal drilling may be obtained from the Secretary by visiting <u>www.dep.wv.gov/oil-and-gas/pages/default.aspx</u>.

Notice is hereby given by:

Telephone: Email:	304-884-1610 britteny woody@swn.com	Facsimile:	Morgantown, WV 26508 304-884-1690	
	The second se	Address:	1300 Fort Plerpont Dr., Suite 201	

Oil and Gas Privacy Notice:

The Office of Oil and Gas processes your personal information, such as name, address and telephone number, as part of our regulatory duties. Your personal information may be disclosed to other State agencies or third parties in the normal course of business or as needed to comply with statutory or regulatory requirements, including Freedom of Information Act requests. Our office will appropriately secure your personal information. If you have any questions about our use or your personal information, please contact DEP's Chief Privacy Officer at deprivacyofficer@wy.gov.



Office of Oil and Gas

Notice Time Requirement: Notice shall be provided at least SEVEN (7) days but no more than FORTY-FIVE (45) days prior to entry
Date of Notice: 4/18/2019
Date of Planned Entry: 4/25/2019

Delivery method pursuant to West Virginia Code § 22-6A-10a

PERSONAL	REGISTERED	METHOD OF DELIVERY THAT REQUIRES A
SERVICE	MAIL	RECEIPT OR SIGNATURE CONFIRMATION

Pursuant to West Virginia Code § 22-6A-10(a), Prior to filing a permit application, the operator shall provide notice of planned entry on to the surface tract to conduct any plat surveys required pursuant to this article. Such notice shall be provided at least seven days but no more than forty-five days prior to such entry to: (1) The surface owner of such tract; (2) to any owner or lessee of coal seams beneath such tract that has filed a declaration pursuant to section thirty-six, article six, chapter twenty-two of this code; and (3) any owner of minerals underlying such tract in the county tax records. The notice shall include a statement that copies of the state Erosion and Sediment Control Manual and the statutes and rules related to oil and gas exploration and production may be obtained from the Secretary, which statement shall include contact information, including the address for a web page on the Secretary's web site, to enable the surface owner to obtain copies from the secretary.

Notice is hereby provided to:

□ SURFACE OWNER(s) □ COAL OWNER OR LESSEE		
Name: Name:		
Address:	Address:	
Name:		
Address:	MINERAL OWNER(s)	
	Name: Summer Daun Miller	
Name:	Address: 1309 Center St	
Address:	Moundsville, WV 26003	
	*please attach additional forms if necessary	

Notice is hereby given:

Pursuant to West Virginia Code § 22-6A-10(a), notice is hereby given that the undersigned well operator is planning entry to conduct a plat survey on the tract of land as follows:

West Virginia	Approx. Latitude & Longitude:	39.792781, -80.608056
Marshall	Public Road Access:	Grapevine Road CR 25/31
Liberty	Watershed:	Upper Fish Creek
Cameron	Generally used farm name:	Charles Jamison
	Mershall Liberty	Mershall Public Road Access: Liberty Watershed:

Copies of the state Erosion and Sediment Control Manual and the statutes and rules related to oil and gas exploration and production may be obtained from the Secretary, at the WV Department of Environmental Protection headquarters, located at 601 57th Street, SE, Charleston, WV 25304 (304-926-0450). Copies of such documents or additional information related to horizontal drilling may be obtained from the Secretary by visiting <u>www.dep.wv.gov/oil-and-gas/pages/default.aspx</u>.

Notice is hereby given by:

Well Operator:	SWN PRODUCTION COMPANY, LLC	Address:	1300 Fort Pierpont Dr., Suite 201	
Telephone:	304-884-1610		Morgantown, WV 26508	
Email:	brittany_woody@swn.com	Facsimile:	304-884-1690	

Oil and Gas Privacy Notice:

The Office of Oil and Gas processes your personal information, such as name, address and telephone number, as part of our regulatory duties. Your personal information may be disclosed to other State agencies or third parties in the normal course of business or as needed to comply with statutory or regulatory requirements, including Freedom of Information Act requests. Our office will appropriately secure your personal information. If you have any questions about our use or your personal information, please contact DEP's Chief Privacy Officer at depprivacyofficer@wy.gov.

01/21/2022

STATE OF WEST VIRGINIA DEPARTMENT OF ENVIRONMENTAL PROTECTION, OFFICE OF OIL AND GAS NOTICE OF ENTRY FOR PLAT SURVEY

Notice Time Requirement: Notice shall be provided at least SEVEN (7) days but no more than FORTY-FIVE (45) days prior to entry Date of Notice: 4/18/2019 Date of Planned Entry: 4/25/2019

Delivery method pursuant to West Virginia Code § 22-6A-10a

PERSONAL	REGISTERED	METHOD OF DELIVERY THAT REQUIRES A
SERVICE	MAIL	RECEIPT OR SIGNATURE CONFIRMATION

Pursuant to West Virginia Code § 22-6A-10(a), Prior to filing a permit application, the operator shall provide notice of planned entry on to the surface tract to conduct any plat surveys required pursuant to this article. Such notice shall be provided at least seven days but no more than forty-five days prior to such entry to: (1) The surface owner of such tract; (2) to any owner or lessee of coal seams beneath such tract that has filed a declaration pursuant to section thirty-six, article six, chapter twenty-two of this code; and (3) any owner of minerals underlying such tract in the county tax records. The notice shall include a statement that copies of the state Erosion and Sediment Control Manual and the statutes and rules related to oil and gas exploration and production may be obtained from the Secretary, which statement shall include contact information, including the address for a web page on the Secretary's web site, to enable the surface owner to obtain copies from the secretary.

Notice is hereby provided to:

□ SURFACE OWNER(s) □ COAL OWNER OR LESSEE	
Name:	Name:
Address:	Address:
Name:	-
Address:	MINERAL OWNER(s)
	Name: Jeffrey H. Cunningham I
Name:	Address: 1947 Burch Ridge Road
Address:	Proctor, WV 26055
	*please attach additional forms if necessary

Notice is hereby given:

Pursuant to West Virginia Code § 22-6A-10(a), notice is hereby given that the undersigned well operator is planning entry to conduct a plat survey on the tract of land as follows:

State: V	West Virginia	Approx. Latitude & Longitude:	39,792781,-80.608055	
County: N	Marsheli	Public Road Access:	Grapevine Road CR 25/31	
District: L	Liberty	Watershed:	Upper Fish Creek	
Quadrangle: c	Cameron	Generally used farm name:	Charles Jamison	

Copies of the state Erosion and Sediment Control Manual and the statutes and rules related to oil and gas exploration and production may be obtained from the Secretary, at the WV Department of Environmental Protection headquarters, located at 601 57th Street, SE, Charleston, WV 25304 (304-926-0450). Copies of such documents or additional information related to horizontal drilling may be obtained from the Secretary by visiting <u>www.dep.wv.gov/oil-and-gas/pages/default.aspx</u>.

Notice is hereby given by:

Well Operator: Telephone:	SWN PRODUCTION COMPANY, LLC	Address:	1300 Fort Plerpont Dr., Suite 201
	304-384-1610		Morganiown, WV 26508
Email:	brittany_woody@swn.com	Facsimile:	304-384-1690

Oil and Gas Privacy Notice:

The Office of Oil and Gas processes your personal information, such as name, address and telephone number, as part of our regulatory duties. Your personal information may be disclosed to other State agencies or third parties in the normal course of business or as needed to comply with statutory or regulatory requirements, including Freedom of Information Act requests. Our office will appropriately secure your personal information. If you have any questions about our use or your personal information, please contact DEP's Chief Privacy Officer at depprivacyofficer@wy.gov.

01/21/2022

01/21/2022

WW-6A3	ļ
(1/12)	

STATE OF WEST VIRGINIA DEPARTMENT OF ENVIRONMENTAL PROTECTION, OFFICE OF OIL AND GAS NOTICE OF ENTRY FOR PLAT SURVEY

	Ce: 4/10/2019	Date of Pla	nned Entry: 4/25/2019		
Delivery me	thod pursuant	to West Virginia C	ode § 22-6A-10a		
D PERSO	NAL I	REGISTERED	☐ METHOD OF DELIVERY THAT RE	QUIRES A	
SERVIC	CE	MAIL	RECEIPT OR SIGNATURE CONFIR	MATION	
on to the surf out no more to beneath such owner of min and Sediment Secretary, when able the sur-	face tract to con than forty-five c tract that has fi herals underlying t Control Manu- hich statement s	duct any plat survey lays prior to such en led a declaration pur g such tract in the or al and the statutes ar hall include contact obtain copies from th	Prior to filing a permit application, the operator s required pursuant to this article. Such notice s try to: (1) The surface owner of such tract; (2) to suant to section thirty-six, article six, chapter to bunty tax records. The notice shall include a stand of rules related to oil and gas exploration and pu- information, including the address for a web-pa- ne secretary.	shall be provided at least seven days to any owner or lessee of coal seams wenty-two of this code; and (3) any atement that copies of the state Erosion roduction may be obtained from the	
			-		
	CE OWNER(s)		COAL OWNER OR LE		
Name:		Name:	Name:		
tadress:			Address:		
Vame:			i lizza izani		
			MINERAL OWNER(s)		
			Name: Gary Hesking		
			Address: 847 Basswood Ave		
Address:			Canal Fulton, OH 44614		
			*please attach additional forms if nee	cessary	
ursuant to W	vest Virginia Co on the tract of 1 West Virginia Marshall	and as follows:	Approx. Latitude & Longitude: Public Road Access:	39,792781,-80.608056	
District:	Liberty		Watershed:	Grapevine Road CR 25/31 Upper Fish Creek	
10-11-10-6-			Generally used farm name:	Charles Jamison	
Quadrangle:			Generally used faith fidule.	Onares same	

Notice is hereby given by:

Well Operator:	SWN PRODUCTION COMPANY, LLC	Address:	1300 Fort Pierpont Dr., Suite 201	
Telephone:	304-884-1610		Morgantown, WV 26508	
Email:	brittany_woody@swn.com	Facsimile:	0: 304-584-1690	

Oil and Gas Privacy Notice:

Notice Time Requirement: Notice shall be provided at least SEVEN (7) days but no more than FORTY-FIVE (45) days prior to entry Date of Notice: <u>4/18/2019</u> Date of Planned Entry: <u>4/25/2019</u> Delivery method pursuant to West Virginia Code § 22-6A-10a

PERSONAL
SERVICE

REGISTERED MAIL METHOD OF DELIVERY THAT REQUIRES A RECEIPT OR SIGNATURE CONFIRMATION

Pursuant to West Virginia Code § 22-6A-10(a), Prior to filing a permit application, the operator shall provide notice of planned entry on to the surface tract to conduct any plat surveys required pursuant to this article. Such notice shall be provided at least seven days but no more than forty-five days prior to such entry to: (1) The surface owner of such tract; (2) to any owner or lessee of coal seams beneath such tract that has filed a declaration pursuant to section thirty-six, article six, chapter twenty-two of this code; and (3) any owner of minerals underlying such tract in the county tax records. The notice shall include a statement that copies of the state Erosion and Sediment Control Manual and the statutes and rules related to oil and gas exploration and production may be obtained from the Secretary, which statement shall include contact information, including the address for a web page on the Secretary's web site, to enable the surface owner to obtain copies from the secretary.

Notice is hereby provided to:

SURFACE OWNER(s)	□ COAL OWNER OR LESSEE
Name:	Name:
Address:	Address:
Name:	
Address:	MINERAL OWNER(s)
	Name: Bryan Hosking
Name:	Address: 603 Indian Tr
Address:	Akron, OH 44314
	*please attach additional forms if necessary

Notice is hereby given:

Pursuant to West Virginia Code § 22-6A-10(a), notice is hereby given that the undersigned well operator is planning entry to conduct a plat survey on the tract of land as follows:

State:	West Virginia	Approx. Latitude & Longitude:	39.792781, -80.608056	
County:	Marshall	Public Road Access:	Grapevine Road CR 25/31	
District:	Liberty	Watershed:	Upper Fish Creek	
Quadrangle:	Cameron	Generally used farm name:	Charles Jamison	

Copies of the state Erosion and Sediment Control Manual and the statutes and rules related to oil and gas exploration and production may be obtained from the Secretary, at the WV Department of Environmental Protection headquarters, located at 601 57th Street, SE, Charleston, WV 25304 (304-926-0450). Copies of such documents or additional information related to horizontal drilling may be obtained from the Secretary by visiting <u>www.dep.wv.gov/oil-and-gas/bages/default.aspx</u>.

Notice is hereby given by:

Well Operator:	SWN PRODUCTION COMPANY, LLC	Address:	1300 Fort Pierpont Dr., Suite 201	
Telephone:	304-884-1610		Morganiown, WV 26508	
Email:	brittany_woody@swn.com	Facsimile:	304-884-1690	

Oil and Gas Privacy Notice:



WW-6A3	
(1/12)	

Notice Time Requirement: Notice shall be provided at least SEVEN (7) days but no more than FORTY-FIVE (45) days prior to entry Date of Notice: <u>4/18/2019</u> Date of Planned Entry: <u>4/25/2019</u> Delivery method pursuant to West Virginia Code § 22-6A-10a

\Box	PERSONAL	REGISTERED	METHOD OF DELIVERY THAT REQUIRES A
	SERVICE	MAIL	RECEIPT OR SIGNATURE CONFIRMATION

Pursuant to West Virginia Code § 22-6A-10(a), Prior to filing a permit application, the operator shall provide notice of planned entry on to the surface tract to conduct any plat surveys required pursuant to this article. Such notice shall be provided at least seven days but no more than forty-five days prior to such entry to: (1) The surface owner of such tract; (2) to any owner or lessee of coal seams beneath such tract that has filed a declaration pursuant to section thirty-six, article six, chapter twenty-two of this code; and (3) any owner of minerals underlying such tract in the county tax records. The notice shall include a statement that copies of the state Erosion and Sediment Control Manual and the statutes and rules related to oil and gas exploration and production may be obtained from the Secretary, which statement shall include contact information, including the address for a web page on the Secretary's web site, to enable the surface owner to obtain copies from the secretary.

Notice is hereby provided to:

SURFACE OWNER(s)	COAL OWNER OR LESSEE	
Name:	Name:	
Address:	Address:	
Name:		DEDENJER
Address:	MINERAL OWNER(s)	RECEIVED Office of Oil and Gas
	Name: Seth Thomas Holl	
Name:	Address: 4927 Charles Partin Dr	DEC 1 3 2021
Address:	Parrish, FL 34219	14-0 0 0 0 000
	*please attach additional forms if necessary	WV Department of Environmental Protection

Notice is hereby given:

Pursuant to West Virginia Code § 22-6A-10(a), notice is hereby given that the undersigned well operator is planning entry to conduct a plat survey on the tract of land as follows:

State:	West Virginia	Approx. Latitude & Longitude:	39,792781, -80.608056	-
County:	Marshall	Public Road Access:	Grapevine Road CR 25/31	
District:	Liberty	Watershed:	Upper Fish Creek	
Quadrangle:	Cameron	Generally used farm name:	Charles Jamison	

Copies of the state Erosion and Sediment Control Manual and the statutes and rules related to oil and gas exploration and production may be obtained from the Secretary, at the WV Department of Environmental Protection headquarters, located at 601 57th Street, SE, Charleston, WV 25304 (304-926-0450). Copies of such documents or additional information related to horizontal drilling may be obtained from the Secretary by visiting <u>www.dep.wv.gov/oil-and-gas/pages/default.aspx</u>.

Notice is hereby given by:

Telephone:	SWN PRODUCTION COMPANY, LLC 304-884-1610	Address:	1300 Fort Pierpont Dr., Suite 201 Morgantown, WV 26503	
Email:	brittany_wcody@swn.com	Facsimile:	304-884-1690	

Oil and Gas Privacy Notice:



WW-6A3
(1/12)

entry		rided at least SEVEN (7) days but no more than		
Date of Noti	ce: 4/18/2019 Date of Plan	nned Entry: 4/25/2019		
Delivery me	thod pursuant to West Virginia C	ode § 22-6A-10a		
and a second second	PERSONAL REGISTERED METHOD OF DELIVERY THAT REQUIRES A SERVICE MAIL RECEIPT OR SIGNATURE CONFIRMATION			
on to the surf but no more to beneath such owner of min and Sedimen Secretary, wh	face tract to conduct any plat survey, than forty-five days prior to such en- tract that has filed a declaration pur- terals underlying such tract in the co- t Control Manual and the statutes ar	Prior to filing a permit application, the operator s required pursuant to this article. Such notice s try to: (1) The surface owner of such tract; (2) t suant to section thirty-six, article six, chapter t bounty tax records. The notice shall include a stand rules related to oil and gas exploration and p information, including the address for a web pa he secretary.	shall be provided at least seven days to any owner or lessee of coal seams wenty-two of this code; and (3) any atement that copies of the state Erosion roduction may be obtained from the	
Notice is her	eby provided to:			
SURFA	CE OWNER(s)	COAL OWNER OR LE	SSEE	
Name:		Name:		
Name:		Name:		
Name: Address:		Address:		
Name: Address: Name:		Name: Address: 	BECEIVED	
Name:		Address:	RECEIVED Office of Oil and Gas	
Name:		Address:	BECEIVED	
Name:		Name:Address:	RECEIVED Office of Oil and Gas DEC 1 3 2021	
Name: Address: Address: Address: Name: Address:		Address:	RECEIVED Office of Oil and Gas DEC 1 3 2021	
Name:	ereby given:	Name:Address: MINERAL OWNER(s) Name:dames Hosking Address: Address: Canal Fulton, OH 44614 *please attach additional forms if ne	RECEIVED Office of Oil and Gas DEC 1 3 2021 WV Department of Environmental Protection	
Name:	ereby given: Vest Virginia Code § 22-6A-10(a), 1	Name:Address:	RECEIVED Office of Oil and Gas DEC 1 3 2021 WV Department of Environmental Protection	
Name:	ereby given:	Name:	RECEIVED Office of Oil and Gas DEC 1 3 2021 WV Department of Environmental Protection I operator is planning entry to conduct	
Name:	ereby given: Vest Virginia Code § 22-6A-10(a), 1 on the tract of land as follows:	Name:Address: MINERAL OWNER(s) Name:dames Hosking Address: Address: Canal Fulton, OH 44614 *please attach additional forms if ne	RECEIVED Office of Oil and Gas DEC 1 3 2021 WV Department of Environmental Protection	
Name: Address: Address: Name: Address: Notice is he Pursuant to V a plat survey State:	ereby given: Vest Virginia Code § 22-6A-10(a), 1 on the tract of land as follows: West Virginia	Name:	RECEIVED Office of Oil and Gas DEC 1 3 2021 WV Department of Environmental Protection I operator is planning entry to conduct 39.792781,-80.608055	

may be obtained from the Secretary, at the WV Department of Environmental Protection headquarters, located at 601 57th Street, SE, Charleston, WV 25304 (304-926-0450). Copies of such documents or additional information related to horizontal drilling may be obtained from the Secretary by visiting <u>www.dep.wv.gov/oil-and-gas/pages/default.aspx</u>.

Notice is hereby given by:

Well Operator:	SWN PRODUCTION COMPANY, LLC	Address:	1300 Fort Pierpont Dr., Suite 201	
Telephone:	304-884-1610		Morgantown, WV 26508	
Email:	brittany_woody@swn.com	Facsimile:	304-884-1690	

Oil and Gas Privacy Notice:



STATE OF WEST VIRGINIA DEPARTMENT OF ENVIRONMENTAL PROTECTION, OFFICE OF OIL AND GAS NOTICE OF ENTRY FOR PLAT SURVEY

Notice Time Requirement: Notice shall be provided at least SEVEN (7) days but no more than FORTY-FIVE (45) days prior to entry Date of Notice: 4/18/2019 Date of Planned Entry: 4/25/2019

Delivery method pursuant to West Virginia Code § 22-6A-10a

PERSONAL	11	REGISTERED	METHOD OF DELIVERY THAT REQUIRES A
SERVICE		MAIL	RECEIPT OR SIGNATURE CONFIRMATION

Pursuant to West Virginia Code § 22-6A-10(a), Prior to filing a permit application, the operator shall provide notice of planned entry on to the surface tract to conduct any plat surveys required pursuant to this article. Such notice shall be provided at least seven days but no more than forty-five days prior to such entry to: (1) The surface owner of such tract; (2) to any owner or lessee of coal seams beneath such tract that has filed a declaration pursuant to section thirty-six, article six, chapter twenty-two of this code; and (3) any owner of minerals underlying such tract in the county tax records. The notice shall include a statement that copies of the state Erosion and Sediment Control Manual and the statutes and rules related to oil and gas exploration and production may be obtained from the Secretary, which statement shall include contact information, including the address for a web page on the Secretary's web site, to enable the surface owner to obtain copies from the secretary.

Notice is hereby provided to:

SURFACE OWNER(s)	COAL OWNER OR LESSEE	
Name:	Name:	
Address:	Address:	
Name:	3	
Address:	MINERAL OWNER(s)	
	Name: Jeffrey Todd Fromhart	
Name:	Address: 1309 Center St	
Address:	Moundsville, WV 26041	
	*please attach additional forms if necessary	RECEIVED

Notice is hereby given:

Pursuant to West Virginia Code § 22-6A-10(a), notice is hereby given that the undersigned well operator is planning entry to conduct 1 3 2021 a plat survey on the tract of land as follows:

State:	West Virginia	Approx. Latitude & Longitude:	39.792781, -80.609056	and the second s
County:	Marshell	Public Road Access:	Grapevine Road CR 25/31	WV Department of Environmental Protection
District:	Liberty	Watershed:	Upper Fish Creek	Envio anonali interna
Quadrangle:	Cameron	Generally used farm name:	Charles Jamison	

Copies of the state Erosion and Sediment Control Manual and the statutes and rules related to oil and gas exploration and production may be obtained from the Secretary, at the WV Department of Environmental Protection headquarters, located at 601 57th Street, SE, Charleston, WV 25304 (304-926-0450). Copies of such documents or additional information related to horizontal drilling may be obtained from the Secretary by visiting <u>www.dep.wv.gov/oil-and-gas/pages/defaulLaspx</u>.

Notice is hereby given by:

Well Operator:	SWN PRODUCTION COMPANY, LLC	Address:	1300 Fort Plerpont Dr., Suite 201
Telephone:	304-884-1610		Morgantown, WV 26508
Email:	brittany_woody@swn.com	Facsimile:	304-884-1690

Oil and Gas Privacy Notice:

The Office of Oil and Gas processes your personal information, such as name, address and telephone number, as part of our regulatory duties. Your personal information may be disclosed to other State agencies or third parties in the normal course of business or as needed to comply with statutory or regulatory requirements, including Freedom of Information Act requests. Our office will appropriately secure your personal information. If you have any questions about our use or your personal information, please contact DEP's Chief Privacy Officer at depprivacyofficer@wy.gov.



Office of Oil and Gas

WW-6A3
(1/12)

Notice Time Requirement: N	lotice shall be provided at least SEVEN (7) days but no more than FORTY-FIVE (45) days prior to
entry	
Date of Notice: 4/18/2019	Date of Planned Entry: 4/25/2019

Delivery method pursuant to West Virginia Code § 22-6A-10a

PERSONAL
SERVICE

REGISTERED MAIL

METHOD OF DELIVERY THAT REQUIRES A RECEIPT OR SIGNATURE CONFIRMATION

Pursuant to West Virginia Code § 22-6A-10(a), Prior to filing a permit application, the operator shall provide notice of planned entry on to the surface tract to conduct any plat surveys required pursuant to this article. Such notice shall be provided at least seven days but no more than forty-five days prior to such entry to: (1) The surface owner of such tract; (2) to any owner or lessee of coal seams beneath such tract that has filed a declaration pursuant to section thirty-six, article six, chapter twenty-two of this code; and (3) any owner of minerals underlying such tract in the county tax records. The notice shall include a statement that copies of the state Erosion and Sediment Control Manual and the statutes and rules related to oil and gas exploration and production may be obtained from the Secretary, which statement shall include contact information, including the address for a web page on the Secretary's web site, to enable the surface owner to obtain copies from the secretary.

Notice is hereby provided to:

SURFACE OWNER(s)	COAL OWNER OR LESSEE	
Name:	Name:	
Address:	Address:	
Name:		
Address:	MINERAL OWNER(s)	
	Name: Marilyn Troyer a/k/a Marilyn Hamel	RECEIVED Office of Oil and Gas
Name:	Address: 2430 Meadows Ave. NW	Child of on and das
Address:	Massilon, OH 44708	DEC 1 3 2021
	*please attach additional forms if necessary	- DEC 1 3 2021

Notice is hereby given:

Environmental Protection Pursuant to West Virginia Code § 22-6A-10(a), notice is hereby given that the undersigned well operator is planning entry to conduct a plat survey on the tract of land as follows:

State:	West Virginia	Approx. Latitude & Longitude:	39.792781, -80.608056 Grapevine Road CR 25/31	
County:	Marshall	Public Road Access:		
District:	Liberty	Watershed:	Upper Fish Creek	
Quadrangle:	Cameron	Generally used farm name:	Charles Jamison	

Copies of the state Erosion and Sediment Control Manual and the statutes and rules related to oil and gas exploration and production may be obtained from the Secretary, at the WV Department of Environmental Protection headquarters, located at 601 57th Street, SE, Charleston, WV 25304 (304-926-0450). Copies of such documents or additional information related to horizontal drilling may be obtained from the Secretary by visiting www.dep.wv.gov/oil-and-gas/pages/default.aspx.

Notice is hereby given by:

	SWN PRODUCTION COMPANY, LLC	Address:	1300 Fort Pierpont Dr., Suite 201	
Telephone:	304-884-1610		Morgantown, WV 25508	
Email:	brittany_woody@swn.com	Facsimile:	304-884-1690	

Oil and Gas Privacy Notice:

The Office of Oil and Gas processes your personal information, such as name, address and telephone number, as part of our regulatory duties. Your personal information may be disclosed to other State agencies or third parties in the normal course of business or as needed to comply with statutory or regulatory requirements, including Freedom of Information Act requests. Our office will appropriately secure your personal information. If you have any questions about our use or your personal information, please contact DEP's Chief Privacy Officer at depprivacyofficer@wy.gov.



WV Department of

WW-	6A:
(1/12))

Notice Time Requirement: Notice shall be provided at least SEVEN (7) days but no more than FORTY-FIVE (45) days prior to entry Date of Notice: 4/18/2019 Date of Planned Entry: 4/25/2019

Delivery method pursuant to West Virginia Code § 22-6A-10a

-	PERSONAL
	SERVICE

REGISTERED MAIL METHOD OF DELIVERY THAT REQUIRES A RECEIPT OR SIGNATURE CONFIRMATION

Pursuant to West Virginia Code § 22-6A-10(a), Prior to filing a permit application, the operator shall provide notice of planned entry on to the surface tract to conduct any plat surveys required pursuant to this article. Such notice shall be provided at least seven days but no more than forty-five days prior to such entry to: (1) The surface owner of such tract; (2) to any owner or lessee of coal seams beneath such tract that has filed a declaration pursuant to section thirty-six, article six, chapter twenty-two of this code; and (3) any owner of minerals underlying such tract in the county tax records. The notice shall include a statement that copies of the state Erosion and Sediment Control Manual and the statutes and rules related to oil and gas exploration and production may be obtained from the Secretary, which statement shall include contact information, including the address for a web page on the Secretary's web site, to enable the surface owner to obtain copies from the secretary.

Notice is hereby provided to:

SURFACE OWNER(s)	COAL OWNER OR LESSEE	
Name:	Name:	
Address:	Address:	
Name:		
Address:	MINERAL OWNER(s)	RECEIVED Office of Oil and Gas
	Name: Darren Gosney	Drice of Or and Gas
Name:	Address: 3333 Crist Rd	DEC 1 3 2021
Address:	Springfield, OH 45502	DECIDECT
	"please attach additional forms if necessary	WV Department of Environmental Protection

Notice is hereby given:

Pursuant to West Virginia Code § 22-6A-10(a), notice is hereby given that the undersigned well operator is planning entry to conduct a plat survey on the tract of land as follows:

State:	West Virginia	Approx. Latitude & Longitude:	39.792781, -80.608056	
County:	Marshall	Public Road Access:	Grapevine Road CR 25/31 Upper Fish Greek	
District:	Liberty.	Watershed:		
Quadrangle:	Cameron	Generally used farm name:	Charles Jamison	

Copies of the state Erosion and Sediment Control Manual and the statutes and rules related to oil and gas exploration and production may be obtained from the Secretary, at the WV Department of Environmental Protection headquarters, located at 601 57th Street, SE, Charleston, WV 25304 (304-926-0450). Copies of such documents or additional information related to horizontal drilling may be obtained from the Secretary by visiting <u>www.dep.wv.gov/oil-and-gas/pages/default.aspx</u>.

Notice is hereby given by:

Fort Pierpont Dr., Suite 201
antown, WV 26508
884-1690
-

Oil and Gas Privacy Notice:



STATE OF WEST VIRGINIA DEPARTMENT OF ENVIRONMENTAL PROTECTION, OFFICE OF OIL AND GAS <u>NOTICE OF ENTRY FOR PLAT SURVEY</u>

Notice Time Requirement: Notice shall be provided at least SEVEN (7) days but no more than FORTY-FIVE (45) days prior to entry Date of Notice: 4/18/2019 Date of Planned Entry: 4/25/2019

Delivery method pursuant to West Virginia Code § 22-6A-10a

PERSONAL	1	REGISTERED	METHOD OF DELIVERY THAT REQUIRES A
SERVICE		MAIL	RECEIPT OR SIGNATURE CONFIRMATION

Pursuant to West Virginia Code § 22-6A-10(a), Prior to filing a permit application, the operator shall provide notice of planned entry on to the surface tract to conduct any plat surveys required pursuant to this article. Such notice shall be provided at least seven days but no more than forty-five days prior to such entry to: (1) The surface owner of such tract; (2) to any owner or lessee of coal seams beneath such tract that has filed a declaration pursuant to section thirty-six, article six, chapter twenty-two of this code; and (3) any owner of minerals underlying such tract in the county tax records. The notice shall include a statement that copies of the state Erosion and Sediment Control Manual and the statutes and rules related to oil and gas exploration and production may be obtained from the Secretary, which statement shall include contact information, including the address for a web page on the Secretary's web site, to enable the surface owner to obtain copies from the secretary.

Notice is hereby provided to:

□ SURFACE OWNER(s)	COAL OWNER OR LESSEE	
Name:	Name:	
Address:	Address:	
Name: Address:	MINERAL OWNER(s)	RECEIVED Office of Oil and Gas
Name:	Address: 11519 Domina ST	DEC 1 3 2021
Address:	Richmond, TX 77406	WV Department of
	*please attach additional forms if necessary	Environmental Protection

Notice is hereby given:

Pursuant to West Virginia Code § 22-6A-10(a), notice is hereby given that the undersigned well operator is planning entry to conduct a plat survey on the tract of land as follows:

State:	West Virginia	Approx. Latitude & Longitude:	39,792781,-80,608056	
County:	Marshall	Public Road Access:	Grapevine Road CR 25/31	
District:	Liberty	Watershed:	Upper Fish Creek	
Quadrangle:	Cameron	Generally used farm name:	Charles Jamison	

Copies of the state Erosion and Sediment Control Manual and the statutes and rules related to oil and gas exploration and production may be obtained from the Secretary, at the WV Department of Environmental Protection headquarters, located at 601 57th Street, SE, Charleston, WV 25304 (304-926-0450). Copies of such documents or additional information related to horizontal drilling may be obtained from the Secretary by visiting <u>www.dep.wv.gov/oil-and-gas/pages/default.aspx</u>.

Notice is hereby given by:

SWN PRODUCTION COMPANY, LLC	Address:	1300 Fort Pierpont Dr., Suite 201	
304-884-1610		Morgantown, WV 26508	
brittany_woody@swn.com	Facsimile:	304-884-1690	
	304-884-1610	304-884-1610	304-884-1610 Morgantown, WV 26508

Oil and Gas Privacy Notice:



STATE OF WEST VIRGINIA DEPARTMENT OF ENVIRONMENTAL PROTECTION, OFFICE OF OIL AND GAS NOTICE OF ENTRY FOR PLAT SURVEY

Notice Time Requirement: Notice shall be provided at least SEVEN (7) days but no more than FORTY-FIVE (45) days prior to entry Date of Notice: 4/18/2019 Date of Planned Entry: 4/25/2019

Delivery method pursuant to West Virginia Code § 22-6A-10a

PERSONAL
 SERVICE

REGISTERED MAIL METHOD OF DELIVERY THAT REQUIRES A RECEIPT OR SIGNATURE CONFIRMATION

Pursuant to West Virginia Code § 22-6A-10(a), Prior to filing a permit application, the operator shall provide notice of planned entry on to the surface tract to conduct any plat surveys required pursuant to this article. Such notice shall be provided at least seven days but no more than forty-five days prior to such entry to: (1) The surface owner of such tract; (2) to any owner or lessee of coal seams beneath such tract that has filed a declaration pursuant to section thirty-six, article six, chapter twenty-two of this code; and (3) any owner of minerals underlying such tract in the county tax records. The notice shall include a statement that copies of the state Erosion and Sediment Control Manual and the statutes and rules related to oil and gas exploration and production may be obtained from the Secretary, which statement shall include contact information, including the address for a web page on the Secretary's web site, to enable the surface owner to obtain copies from the secretary.

Notice is hereby provided to:

SURFACE OWNER(s)	COAL OWNER OR LESSEE	
Name:	Name:	
Address:	Address:	
		RECEIVED Office of Oil and Gas
Name:	-	Office of Off and Las
Address:	MINERAL OWNER(s)	DEC 1 3 2021
	Name: Sharon Sue Tuersley	DEC I a LOLI
Name:	Address: 3250 Stillwater Ave NW	
Address:	Canton, OH 4470B	WV Department of Environmental Protection
	*please attach additional forms if necessary	Environmentar (101201

Notice is hereby given:

Pursuant to West Virginia Code § 22-6A-10(a), notice is hereby given that the undersigned well operator is planning entry to conduct a plat survey on the tract of land as follows:

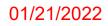
State:	West Virginia	Approx. Latitude & Longitude:	39,792781, -80,608056
County:	Marshall	Public Road Access:	Grapevine Road CR 25/31
District:	Liberty	Watershed:	Upper Fish Creek
Quadrangle:	Cameron	Generally used farm name:	Charles Jamison

Copies of the state Brosion and Sediment Control Manual and the statutes and rules related to oil and gas exploration and production may be obtained from the Secretary, at the WV Department of Environmental Protection headquarters, located at 601 57th Street, SE, Charleston, WV 25304 (304-926-0450). Copies of such documents or additional information related to horizontal drilling may be obtained from the Secretary by visiting <u>www.dep.wv.gov/oil-and-gas/pages/default.aspx</u>.

Notice is hereby given by:

Well Operator:	SWN PRODUCTION COMPANY, LLC	Address:	1300 Fort Plerpont Dr., Suite 201	
Telephone:	304-884-1610		Morgantown, WV 26508	
Email:	brittany_woody@swo.com	Facsimile:	304-884-1690	

Oil and Gas Privacy Notice:



STATE OF WEST VIRGINIA DEPARTMENT OF ENVIRONMENTAL PROTECTION, OFFICE OF OIL AND GAS NOTICE OF ENTRY FOR PLAT SURVEY

Notice Time Requirement: Notice shall be provided at least SEVEN (7) days but no more than FORTY-FIVE (45) days prior to entry
Date of Notice: 4/18/2019
Date of Planned Entry: 4/25/2019

Delivery method pursuant to West Virginia Code § 22-6A-10a

PERSONAL	11	REGISTERED	METHOD OF DELIVERY THAT REQUIRES A
SERVICE		MAIL	RECEIPT OR SIGNATURE CONFIRMATION

Pursuant to West Virginia Code § 22-6A-10(a), Prior to filing a permit application, the operator shall provide notice of planned entry on to the surface tract to conduct any plat surveys required pursuant to this article. Such notice shall be provided at least seven days but no more than forty-five days prior to such entry to: (1) The surface owner of such tract; (2) to any owner or lessee of coal seams beneath such tract that has filed a declaration pursuant to section thirty-six, article six, chapter twenty-two of this code; and (3) any owner of minerals underlying such tract in the county tax records. The notice shall include a statement that copies of the state Erosion and Sediment Control Manual and the statutes and rules related to oil and gas exploration and production may be obtained from the Secretary, which statement shall include contact information, including the address for a web page on the Secretary's web site, to enable the surface owner to obtain copies from the secretary.

Notice is hereby provided to:

SURFACE OWNER(s)	COAL OWNER OR LESSEE
Name:	Name:
Address:	Address:
Name:	/
Address:	MINERAL OWNER(s)
	Name: Gary Fletcher
Name:	Address: 381 Jim Carbin Rd
Address:	Franklin, NC 28734
	*please attach additional forms if necessary

Notice is hereby given:

Pursuant to West Virginia Code § 22-6A-10(a), notice is hereby given that the undersigned well operator is planning entry to conduct a plat survey on the tract of land as follows:

State:	West Virginia	Approx. Latitude & Longitude:	39.792781, -80.608056	
County:	Marshall	Public Road Access:	Grapevine Road CR 25/31	
District:	Liberty	Watershed:	Upper Fish Creek	
Quadrangle:	Cameron	Generally used farm name:	Charles Jamison	

Copies of the state Brosion and Sediment Control Manual and the statutes and rules related to oil and gas exploration and production may be obtained from the Secretary, at the WV Department of Environmental Protection headquarters, located at 601 57th Street, SE, Charleston, WV 25304 (304-926-0450). Copies of such documents or additional information related to horizontal drilling may be obtained from the Secretary by visiting <u>www.dep.wv.gov/oil-and-gas/pages/default.aspx</u>.

Notice is hereby given by:

Well Operator:	SWN PRODUCTION COMPANY, LLC	Address:	1300 Fort Plerpont Dr., Suite 201	
Telephone:	304-884-1610		Morgantown, WV 26508	
Email:	brittany_woody@swn.com	Facsimile:	304-884-1690	

Oil and Gas Privacy Notice:

The Office of Oil and Gas processes your personal information, such as name, address and telephone number, as part of our regulatory duties. Your personal information may be disclosed to other State agencies or third parties in the normal course of business or as needed to comply with statutory or regulatory requirements, including Freedom of Information Act requests. Our office will appropriately secure your personal information. If you have any questions about our use or your personal information, please contact DEP's Chief Privacy Officer at deprivacyofficer@wv.gov.

01/21/2022

Notice Time Requirement: Notice shall be provided at least SEVEN (7) days but no more than FORTY-FIVE (45) days prior to entry. Date of Notice: 4/18/2019 Date of Planned Entry: 4/25/2019

Delivery method pursuant to West Virginia Code § 22-6A-10a

PERSONAL	REGISTERED	METHOD OF DELIVERY THAT REQUIRES A
SERVICE	MAIL	RECEIPT OR SIGNATURE CONFIRMATION

Pursuant to West Virginia Code § 22-6A-10(a), Prior to filing a permit application, the operator shall provide notice of planned entry on to the surface tract to conduct any plat surveys required pursuant to this article. Such notice shall be provided at least seven days but no more than forty-five days prior to such entry to: (1) The surface owner of such tract; (2) to any owner or lessee of coal seams beneath such tract that has filed a declaration pursuant to section thirty-six, article six, chapter twenty-two of this code; and (3) any owner of minerals underlying such tract in the county tax records. The notice shall include a statement that copies of the state Erosion and Sediment Control Manual and the statutes and rules related to oil and gas exploration and production may be obtained from the Secretary, which statement shall include contact information, including the address for a web page on the Secretary's web site, to enable the surface owner to obtain copies from the secretary.

Notice is hereby provided to:

SURFACE OWNER(s)	COAL OWNER OR LESSEE		
Name:	Name:		
Address:	Address:		
Name: Address:	MINERAL OWNER(s)		
	Name: Dennis Gosney		
Name:	Address: 914 W. Dorothy Ln		
Address:	Dayton, OH 45409		
	*please attach additional forms if necessary		

Notice is hereby given:

Pursuant to West Virginia Code § 22-6A-10(a), notice is hereby given that the undersigned well operator is planning entry to conduct a plat survey on the tract of land as follows:

State:	West Virginia	Approx. Latitude & Longitude:	39.792781, -80.608056	
County:	Marshall	Public Road Access:	Grapevine Road CR 25/31	
District:	Liberty	Watershed:	Upper Fish Creek	
Quadrangle:	Cameron	Generally used farm name:	Charles Jamison	

Copies of the state Erosion and Sediment Control Manual and the statutes and rules related to oil and gas exploration and production may be obtained from the Secretary, at the WV Department of Environmental Protection headquarters, located at 601 57th Street, SE, Charleston, WV 25304 (304-926-0450). Copies of such documents or additional information related to horizontal drilling may be obtained from the Secretary by visiting www.dep.wv.gov/oil-and-gas/pages/default.aspx.

Notice is hereby given by:

Telephone:	SWN PRODUCTION COMPANY, LLC 304-884-1610	Address:	1300 Fort Pierpont Dr., Suite 201 Morgantown, WV 26508	
Email:	brittany_woody@swn.com	Facsimile:	304-884-1690	

Oil and Gas Privacy Notice:



STATE OF WEST VIRGINIA DEPARTMENT OF ENVIRONMENTAL PROTECTION, OFFICE OF OIL AND GAS <u>NOTICE OF ENTRY FOR PLAT SURVEY</u>

Notice Time Requirement: Notice shall be provided at least SEVEN (7) days but no more than FORTY-FIVE (45) days prior to entry
Date of Notice: 4/19/2019
Date of Planned Entry: 4/25/2019

Delivery method pursuant to West Virginia Code § 22-6A-10a

\Box	PERSONAL	REGISTERED	METHOD OF DELIVERY THAT REQUIRES A
	SERVICE	MAIL	RECEIPT OR SIGNATURE CONFIRMATION

Pursuant to West Virginia Code § 22-6A-10(a), Prior to filing a permit application, the operator shall provide notice of planned entry on to the surface tract to conduct any plat surveys required pursuant to this article. Such notice shall be provided at least seven days but no more than forty-five days prior to such entry to: (1) The surface owner of such tract; (2) to any owner or lessee of coal seams beneath such tract that has filed a declaration pursuant to section thirty-six, article six, chapter twenty-two of this code; and (3) any owner of minerals underlying such tract in the county tax records. The notice shall include a statement that copies of the state Erosion and Sediment Control Manual and the statutes and rules related to oil and gas exploration and production may be obtained from the Secretary, which statement shall include contact information, including the address for a web page on the Secretary's web site, to enable the surface owner to obtain copies from the secretary.

Notice is hereby provided to:

□ SURFACE OWNER(s)	COAL OWNER OR LESSEE		
Name: Name:			
Address:	Address:		
Name:			
Address:	MINERAL OWNER(s)		
	Name: David Shayne Fromhart		
Name:	Address: 10052 Bedford Rd		
Address:	Spring Hill, HL 34608		
	*please attach additional forms if necessary		

Notice is hereby given:

Pursuant to West Virginia Code § 22-6A-10(a), notice is hereby given that the undersigned well operator is planning entry to conduct a plat survey on the tract of land as follows:

West Virginia	Approx. Latitude & Longitude:	39,792781, -80.608056	
Marshall	Public Road Access:	Grapevine Road CR 25/31	
Liberty	Watershed:	Upper Fish Creek	
Cameron	Generally used farm name:	Charles Jamison	
	Marshall Liberty	Marshall Public Road Access: Liberty Watershed:	Marshall Public Road Access: Grapevine Road CR 25/31 Liberty Watershed: Upper Fish Creek

Copies of the state Erosion and Sediment Control Manual and the statutes and rules related to oil and gas exploration and production may be obtained from the Secretary, at the WV Department of Environmental Protection headquarters, located at 601 57th Street, SE, Charleston, WV 25304 (304-926-0450). Copies of such documents or additional information related to horizontal drilling may be obtained from the Secretary by visiting <u>www.dep.wv.gov/oil-and-gas/pages/default.aspx</u>.

Notice is hereby given by:

Well Operator:	SWN PRODUCTION COMPANY, LLC	Address:	1300 Fort Pierpont Dr., Suite 201	
Telephone:	304-884-1510		Morgantown, WV 26503	
Email:	brillany_woody@swn.com	Facsimile:	304-884-1690	

Oil and Gas Privacy Notice:



STATE OF WEST VIRGINIA DEPARTMENT OF ENVIRONMENTAL PROTECTION, OFFICE OF OIL AND GAS NOTICE OF ENTRY FOR PLAT SURVEY

Notice Time Requirement: Notice shall be provided at least SEVEN (7) days but no more than FORTY-FIVE (45) days prior to entry
Date of Notice: 4/18/2019 Date of Planned Entry: 4/25/2019

Delivery method pursuant to West Virginia Code § 22-6A-10a

PERSONAL	11	REGISTERED	METHOD OF DELIVERY THAT REQUIRES A
SERVICE		MAIL	RECEIPT OR SIGNATURE CONFIRMATION

Pursuant to West Virginia Code § 22-6A-10(a), Prior to filing a permit application, the operator shall provide notice of planned entry on to the surface tract to conduct any plat surveys required pursuant to this article. Such notice shall be provided at least seven days but no more than forty-five days prior to such entry to: (1) The surface owner of such tract; (2) to any owner or lessee of coal seams beneath such tract that has filed a declaration pursuant to section thirty-six, article six, chapter twenty-two of this code; and (3) any owner of minerals underlying such tract in the county tax records. The notice shall include a statement that copies of the state Erosion and Sediment Control Manual and the statutes and rules related to oil and gas exploration and production may be obtained from the Secretary, which statement shall include contact information, including the address for a web page on the Secretary's web site, to enable the surface owner to obtain copies from the secretary.

Notice is hereby provided to:

SURFACE OWNER(s)	COAL OWNER OR LESSEE	
Name:	Name:	_
Address:	Address:	
Name:		- /
Address:	MINERAL OWNER(s)	/
	Name: Mindy Cardinal, t/k/a Mindy Marie Zufra	
Name:	Address: 10403 Red Rose Dr	
Address:	Wadsworth, OH 44281	
	*please attach additional forms if necessary	

Notice is hereby given:

Pursuant to West Virginia Code § 22-6A-10(a), notice is hereby given that the undersigned well operator is planning entry to conduct a plat survey on the tract of land as follows:

State:	West Virginia	Approx. Latitude & Longitude:	39.792781, -80.608055	
County:	Marshall	Public Road Access:	Grapevine Road CR 25/31	
District:	Liberty	Watershed:	Upper Fish Creek	
Quadrangle:	Cameron	Generally used farm name:	Charles Jamison	

Copies of the state Erosion and Sediment Control Manual and the statutes and rules related to oil and gas exploration and production may be obtained from the Secretary, at the WV Department of Environmental Protection headquarters, located at 601 57th Street, SE, Charleston, WV 25304 (304-926-0450). Copies of such documents or additional information related to horizontal drilling may be obtained from the Secretary by visiting <u>www.dep.wv.gov/oil-and-gas/pages/default.aspx</u>.

Notice is hereby given by:

Well Operator:	SWN PRODUCTION COMPANY, LLC	Address:	1300 Fort Plerpont Dr., Suite 201	
Telephone:	304-884-1610		Morganiown, VVV 26508	
Email:	brittany_woody@swn.com	Facsimile:	304-884-1690	

Oil and Gas Privacy Notice:

RECEIVED

STATE OF WEST VIRGINIA DEPARTMENT OF ENVIRONMENTAL PROTECTION, OFFICE OF OIL AND GAS <u>NOTICE OF ENTRY FOR PLAT SURVEY</u>

Notice Time Requirement: Notice shall be provided at least SEVEN (7) days but no more than FORTY-FIVE (45) days prior to entry Date of Notice: 4/18/2019 Date of Planned Entry: 4/25/2019

Delivery method pursuant to West Virginia Code § 22-6A-10a

PERSONAL	REGISTERED	METHOD OF DELIVERY THAT REQUIRES A
SERVICE	MAIL	RECEIPT OR SIGNATURE CONFIRMATION

Pursuant to West Virginia Code § 22-6A-10(a), Prior to filing a permit application, the operator shall provide notice of planned entry on to the surface tract to conduct any plat surveys required pursuant to this article. Such notice shall be provided at least seven days but no more than forty-five days prior to such entry to: (1) The surface owner of such tract; (2) to any owner or lessee of coal seams beneath such tract that has filed a declaration pursuant to section thirty-six, article six, chapter twenty-two of this code; and (3) any owner of minerals underlying such tract in the county tax records. The notice shall include a statement that copies of the state Erosion and Sediment Control Manual and the statutes and rules related to oil and gas exploration and production may be obtained from the Secretary, which statement shall include contact information, including the address for a web page on the Secretary's web site, to enable the surface owner to obtain copies from the secretary.

Notice is hereby provided to:

SURFACE OWNER(s)	COAL OWNER OR LESSEE	Office of Oil and Gas
Name:	Name:	DEC 1 3 2021
Address:	Address:	
Name:		WV Department of Environmental Protection
Address:	MINERAL OWNER(s)	
	Name: Michael Cunningham	/
Name:	Address: 3 Hemlock Dr	
Address:	Canton, MA 02021	
	*please attach additional forms if necessary	

Notice is hereby given:

Pursuant to West Virginia Code § 22-6A-10(a), notice is hereby given that the undersigned well operator is planning entry to conduct a plat survey on the tract of land as follows:

State:	West Virginia	Approx. Latitude & Longitude:	39.792781, -80,608055	
County:	Marshall	Public Road Access:	Grapevine Road CR 25/31	
District:	Liberty	Watershed:	Upper Fish Creek	
Quadrangle:	Cameron	Generally used farm name:	Charles Jamison	

Copies of the state Erosion and Sediment Control Manual and the statutes and rules related to oil and gas exploration and production may be obtained from the Secretary, at the WV Department of Environmental Protection headquarters, located at 601 57th Street, SE, Charleston, WV 25304 (304-926-0450). Copies of such documents or additional information related to horizontal drilling may be obtained from the Secretary by visiting <u>www.dep.wv.gov/oil-and-gas/pages/default.aspx</u>.

Notice is hereby given by:

Well Operator:	SWN PRODUCTION COMPANY, LLC	Address:	1300 Fort Pierpont Dr., Suite 201	
Telephone:	304-884-1610	T. Links	Morgantown, WV 26508	
Email:	brittany_woody@swn.com	Facsimile:	304-884-1690	

Oil and Gas Privacy Notice:



Office of Oil and Gas

WW-6A3 (1/12)

STATE OF WEST VIRGINIA DEPARTMENT OF ENVIRONMENTAL PROTECTION, OFFICE OF OIL AND GAS NOTICE OF ENTRY FOR PLAT SURVEY

Notice Time Requirement: Notice shall be provided at least SEVEN (7) days but no more than FORTY-FIVE (45) days prior to entry Date of Notice: 4/18/2019 Date of Planned Entry: 4/25/2019

Delivery method pursuant to West Virginia Code § 22-6A-10a

PERSONAL			
SERVICE			

REGISTERED MAIL METHOD OF DELIVERY THAT REQUIRES A RECEIPT OR SIGNATURE CONFIRMATION

Pursuant to West Virginia Code § 22-6A-10(a), Prior to filing a permit application, the operator shall provide notice of planned entry on to the surface tract to conduct any plat surveys required pursuant to this article. Such notice shall be provided at least seven days but no more than forty-five days prior to such entry to: (1) The surface owner of such tract; (2) to any owner or lessee of coal seams beneath such tract that has filed a declaration pursuant to section thirty-six, article six, chapter twenty-two of this code; and (3) any owner of minerals underlying such tract in the county tax records. The notice shall include a statement that copies of the state Erosion and Sediment Control Manual and the statutes and rules related to oil and gas exploration and production may be obtained from the Secretary, which statement shall include contact information, including the address for a web page on the Secretary's web site, to enable the surface owner to obtain copies from the secretary.

Notice is hereby provided to	Notice	is	hereby	provided	to:
------------------------------	--------	----	--------	----------	-----

SURFACE OWNER(s)	COAL OWNER OR LESSEE	DEC 1 3 2021
Name:	Name:	new Department of
Address:	Address:	WV Department of Environmental Protection
Name:		
Address:	MINERAL OWNER(s)	
	Name: Barbara Jean Bruhn	
Name:	Address: 527 21st St. NW	
Address:	Canton, OH 44718	
	*please attach additional forms if necessary	

Notice is hereby given:

Pursuant to West Virginia Code § 22-6A-10(a), notice is hereby given that the undersigned well operator is planning entry to conduct a plat survey on the tract of land as follows:

West Virginia	Approx. Latitude & Longitude:	39.79278180.608056	
Marshall	Public Road Access:	Grapevine Road CR 25/31	
Liberty	Watershed:	Upper Fish Creek	
Cameron	Generally used farm name:	Charles Jamison	
	Marshall Liberty	Marshell Public Road Access: Liberty Watershed:	Marshell Public Road Access: Grapevine Road CR 25/31 Liberty Watershed: Upper Fish Greek

Copies of the state Erosion and Sediment Control Manual and the statutes and rules related to oil and gas exploration and production may be obtained from the Secretary, at the WV Department of Environmental Protection headquarters, located at 601 57th Street, SE, Charleston, WV 25304 (304-926-0450). Copies of such documents or additional information related to horizontal drilling may be obtained from the Secretary by visiting <u>www.dep.wv.gov/oil-and-gas/pages/default.aspx</u>.

Notice is hereby given by:

Well Operator:	SWN PRODUCTION COMPANY, LLC	Address:	1300 Fort Pierpont Dr., Suite 201	
Telephone:	304-884-1610		Morgantown, WV 26508	
Email:	brittany_woody@swn.com	Facsimile:	: 304-884-1690	

Oil and Gas Privacy Notice:



STATE OF WEST VIRGINIA DEPARTMENT OF ENVIRONMENTAL PROTECTION, OFFICE OF OIL AND GAS NOTICE OF ENTRY FOR PLAT SURVEY

Notice Time Requirement: Notice shall be provided at least SEVEN (7) days but no more than FORTY-FIVE (45) days prior to entry
Date of Notice: 4/18/2019
Date of Planned Entry: 4/25/2019

Delivery method pursuant to West Virginia Code § 22-6A-10a

PERSONAL	REGISTERED	METHOD OF DELIVERY THAT REQUIRES A
SERVICE	MAIL	RECEIPT OR SIGNATURE CONFIRMATION

Pursuant to West Virginia Code § 22-6A-10(a), Prior to filing a permit application, the operator shall provide notice of planned entry on to the surface tract to conduct any plat surveys required pursuant to this article. Such notice shall be provided at least seven days but no more than forty-five days prior to such entry to: (1) The surface owner of such tract; (2) to any owner or lessee of coal seams beneath such tract that has filed a declaration pursuant to section thirty-six, article six, chapter twenty-two of this code; and (3) any owner of minerals underlying such tract in the county tax records. The notice shall include a statement that copies of the state Erosion and Sediment Control Manual and the statutes and rules related to oil and gas exploration and production may be obtained from the Secretary, which statement shall include contact information, including the address for a web page on the Secretary's web site, to enable the surface owner to obtain copies from the secretary.

RECEIVED Office of Oil and Gas

SURFACE OWNER(s)	COAL OWNER OR LESSEE	DEC 1 3 2021
Name:Address:	Name:Address:	WV Department of Environmental Protection
Name:Address:	MINERAL OWNER(s)	
	Name: Black Gold Group, LTD	
Name:	Address: PO Box 85	
Address:	Stratsburg, OH 44680	
	*please attach additional forms if necessary	

Notice is hereby given:

Notice is hereby provided to:

Pursuant to West Virginia Code § 22-6A-10(a), notice is hereby given that the undersigned well operator is planning entry to conduct a plat survey on the tract of land as follows:

State: County:	West Virginia	Approx. Latitude & Longitude:	39,792781, -80.603056 Grapevine Road CR 25/31	
	Marshall	Public Road Access:		
District:	Liberty	Watershed:	Upper Fish Creek	
Quadrangle:	Cameron	Generally used farm name:	Charles Jamison	

Copies of the state Erosion and Sediment Control Manual and the statutes and rules related to oil and gas exploration and production may be obtained from the Secretary, at the WV Department of Environmental Protection headquarters, located at 601 57th Street, SE, Charleston, WV 25304 (304-926-0450). Copies of such documents or additional information related to horizontal drilling may be obtained from the Secretary by visiting <u>www.dep.wv.gov/oil-and-gas/pages/default.aspx</u>.

Notice is hereby given by:

Well Operator:	SWN PRODUCTION COMPANY, LLC	Address:	1300 Fort Plemont Dr., Suite 201	
Telephone:	304-684-1610		Morgantown, WV 26508	
Email:	brittany_woody@swn.com	Facsimile:	304-884-1690	

Oil and Gas Privacy Notice:

The Office of Oil and Gas processes your personal information, such as name, address and telephone number, as part of our regulatory duties. Your personal information may be disclosed to other State agencies or third parties in the normal course of business or as needed to comply with statutory or regulatory requirements, including Freedom of Information Act requests. Our office will appropriately secure your personal information. If you have any questions about our use or your personal information, please contact DEP's Chief Privacy Officer at <u>depprivacyofficer@wy.gov</u>.

01/21/2022

WW-6A3 (1/12)

STATE OF WEST VIRGINIA DEPARTMENT OF ENVIRONMENTAL PROTECTION, OFFICE OF OIL AND GAS NOTICE OF ENTRY FOR PLAT SURVEY

Notice Time Requirement: Notice shall be provided at least SEVEN (7) days but no more than FORTY-FIVE (45) days prior to entry
Date of Notice: 4/18/2019 Date of Planned Entry: 4/25/2019

Delivery method pursuant to West Virginia Code § 22-6A-10a

PERSONAL	REGISTERED	METHOD OF DELIVERY THAT REQUIRES A
SERVICE	MAIL	RECEIPT OR SIGNATURE CONFIRMATION

Pursuant to West Virginia Code § 22-6A-10(a), Prior to filing a permit application, the operator shall provide notice of planned entry on to the surface tract to conduct any plat surveys required pursuant to this article. Such notice shall be provided at least seven days but no more than forty-five days prior to such entry to: (1) The surface owner of such tract; (2) to any owner or lessee of coal seams beneath such tract that has filed a declaration pursuant to section thirty-six, article six, chapter twenty-two of this code; and (3) any owner of minerals underlying such tract in the county tax records. The notice shall include a statement that copies of the state Erosion and Sediment Control Manual and the statutes and rules related to oil and gas exploration and production may be obtained from the Secretary, which statement shall include contact information, including the address for a web page on the Secretary's web site, to enable the surface owner to obtain copies from the secretary.

RECEIVED Office of Oil and Gas

NEC	1	3	2021
-----	---	---	------

SURFACE OWNER(s)	□ COAL OWNER OR LESSEE	DEC 10 COL
Name:	Name:	WV Department of Environmental Protection
Address:	Address:	Environmentar (reter
Name: Address:	MINERAL OWNER(s)	
	Name: Naomi Daiger	
Name:	Address: 15372 Marshallville St. NW	
Address:	Canal Fulton, OH 44614	
	*please attach additional forms if necessary	

Notice is hereby given:

Notice is hereby provided to:

Pursuant to West Virginia Code § 22-6A-10(a), notice is hereby given that the undersigned well operator is planning entry to conduct a plat survey on the tract of land as follows:

est Virginia	Approx. Latitude & Longitude:	39,792781, -80.608055	
irshall	Public Road Access:	Grapevine Road CR 25/31	
ierty	Watershed:	Upper Fish Craek	
meron	Generally used farm name:	Charles Jamison	
	rshall erty	rshall Public Road Access: erty Watershed;	rshall Public Road Access: Grapevine Road CR 25/31 erty Watershed: Upper Fish Creek

Copies of the state Erosion and Sediment Control Manual and the statutes and rules related to oil and gas exploration and production may be obtained from the Secretary, at the WV Department of Environmental Protection headquarters, located at 601 57th Street, SE, Charleston, WV 25304 (304-926-0450). Copies of such documents or additional information related to horizontal drilling may be obtained from the Secretary by visiting <u>www.dep.wv.gov/oil-and-gas/pages/default.aspx</u>.

Notice is hereby given by:

Well Operator:	SWN PRODUCTION COMPANY, LLC	Address:	1300 Fort Pierpont Dr., Suite 201	
Telephone:	304-884-1610		Morgantown, WV 26508	
Email:	britteny_woody@swn.com	Facsimile:	304-884-1690	

Oil and Gas Privacy Notice:

The Office of Oil and Gas processes your personal information, such as name, address and telephone number, as part of our regulatory duties. Your personal information may be disclosed to other State agencies or third parties in the normal course of business or as needed to comply with statutory or regulatory requirements, including Freedom of Information Act requests. Our office will appropriately secure your personal information. If you have any questions about our use or your personal information, please contact DEP's Chief Privacy Officer at depprivacyofficer@wv.gov.

01/21/2022

WW-6A3 (1/12)

STATE OF WEST VIRGINIA DEPARTMENT OF ENVIRONMENTAL PROTECTION, OFFICE OF OIL AND GAS NOTICE OF ENTRY FOR PLAT SURVEY

Notice Time Requirement: Notice shall be provided at least SEVEN (7) days but no more than FORTY-FIVE (45) days prior to entry Date of Notice: 4/18/2019 Date of Planned Entry: 4/25/2019

Delivery method pursuant to West Virginia Code § 22-6A-10a

PERSONAL	REGISTERED	☐ METHOD OF DELIVERY THAT REQUIRES A
SERVICE	MAIL	RECEIPT OR SIGNATURE CONFIRMATION

Pursuant to West Virginia Code § 22-6A-10(a), Prior to filing a permit application, the operator shall provide notice of planned entry on to the surface tract to conduct any plat surveys required pursuant to this article. Such notice shall be provided at least seven days but no more than forty-five days prior to such entry to: (1) The surface owner of such tract; (2) to any owner or lessee of coal seams beneath such tract that has filed a declaration pursuant to section thirty-six, article six, chapter twenty-two of this code; and (3) any owner of minerals underlying such tract in the county tax records. The notice shall include a statement that copies of the state Erosion and Sediment Control Manual and the statutes and rules related to oil and gas exploration and production may be obtained from the Secretary, which statement shall include contact information, including the address for a web page on the Secretary's web site, to enable the surface owner to obtain copies from the secretary.

Notice is hereby provided to:

SURFACE OWNER(s)	COAL OWNER OR LESSEE	Office of Oil and Gas
Name:Address:	Address:	DEC 1 3 2021
Name:Address:	MINERAL OWNER(s)	WV Department of Environmental Protection
Name:Address:	Address: 6692 Hampton Dr. San Jose, CA 95120	2
	*please attach additional forms if necessary	

Notice is hereby given:

Pursuant to West Virginia Code § 22-6A-10(a), notice is hereby given that the undersigned well operator is planning entry to conduct a plat survey on the tract of land as follows:

State:	West Virginia	Approx. Latitude & Longitude:	39.79278180.608056	
County:	Marshall	Public Road Access:	Grapevine Road CR 25/31	
District:	Liberty	Watershed:	Upper Fish Creek	
Quadrangle:	Cameron	Generally used farm name:	Charles Jamison	
District:		Watershed:		

Copies of the state Erosion and Sediment Control Manual and the statutes and rules related to oil and gas exploration and production may be obtained from the Secretary, at the WV Department of Environmental Protection headquarters, located at 601 57th Street, SE, Charleston, WV 25304 (304-926-0450). Copies of such documents or additional information related to horizontal drilling may be obtained from the Secretary by visiting <u>www.dep.wv.gov/oil-and-gas/pages/default.aspx</u>.

Notice is hereby given by:

Well Operator:	SWN PRODUCTION COMPANY, LLC	Address:	1300 Fort Pierpont Dr., Suite 201	
Telephone:	304-884-1610		Morganiown, WV 26508	
Email:	brittany_woody@swn.com	Facsimile:	304-884-1690	

Oil and Gas Privacy Notice:



WW-6A3 (1/12)-

STATE OF WEST VIRGINIA DEPARTMENT OF ENVIRONMENTAL PROTECTION, OFFICE OF OIL AND GAS NOTICE OF ENTRY FOR PLAT SURVEY

Notice Time Requirement: Notice shall be provided at least SEVEN (7) days but no more than FORTY-FIVE (45) days prior to entry
Date of Notice: 4/18/2019
Date of Planned Entry: 4/25/2019

Delivery method pursuant to West Virginia Code § 22-6A-10a

PERSONAL	REC REC	GISTERED	METHOD OF DELIVERY THAT REQUIRES .
SERVICE	MA	IL.	RECEIPT OR SIGNATURE CONFIRMATION

Pursuant to West Virginia Code § 22-6A-10(a), Prior to filing a permit application, the operator shall provide notice of planned entry on to the surface tract to conduct any plat surveys required pursuant to this article. Such notice shall be provided at least seven days but no more than forty-five days prior to such entry to: (1) The surface owner of such tract; (2) to any owner or lessee of coal seams beneath such tract that has filed a declaration pursuant to section thirty-six, article six, chapter twenty-two of this code; and (3) any owner of minerals underlying such tract in the county tax records. The notice shall include a statement that copies of the state Erosion and Sediment Control Manual and the statutes and rules related to oil and gas exploration and production may be obtained from the Secretary, which statement shall include contact information, including the address for a web page on the Secretary's web site, to enable the surface owner to obtain copies from the secretary.

Notice is hereby provided to:

SURFACE OWNER(5)	COAL OWNER OR LESSEE
Name:	Name:
Address:	Address:
Name:Address:	MINERAL OWNER(s)
	Name: Anne Marie Strebel
Name:	Address: 149 Briar Ridge Dr
Address:	San Jose, VA 95123
	*please attach additional forms if necessary

Notice is hereby given:

Pursuant to West Virginia Code § 22-6A-10(a), notice is hereby given that the undersigned well operator is planning entry to conduct a plat survey on the tract of land as follows:

State:	West Virginia	Approx. Latitude & Longitude:	39.792781, -80.608055	-
County:	Marshall	Public Road Access:	Grapevine Road CR 25/31	
District:	Liberty	Watershed:	Upper Fish Greek	
Quadrangle:	Cameron	Generally used farm name:	Charles Jamison	

Copies of the state Erosion and Sediment Control Manual and the statutes and rules related to oil and gas exploration and production may be obtained from the Secretary, at the WV Department of Environmental Protection headquarters, located at 601 57th Street, SE, Charleston, WV 25304 (304-926-0450). Copies of such documents or additional information related to horizontal drilling may be obtained from the Secretary by visiting <u>www.dep.wv.gov/oil-and-gas/pages/default.aspx</u>.

Notice is hereby given by:

Well Operator:	SWN PRODUCTION COMPANY, LLC	Address:	1300 Fort Pierpont Dr., Suite 201	
Telephone:	304-884-1610		Morgantown, WV 26508	
Email:	brillany_woody@swn.com	Facsimile:	304-884-1690	

Oil and Gas Privacy Notice:

The Office of Oil and Gas processes your personal information, such as name, address and telephone number, as part of our regulatory duties. Your personal information may be disclosed to other State agencies or third parties in the normal course of business or as needed to comply with statutory or regulatory requirements, including Freedom of Information Act requests. Our office will appropriately secure your personal information. If you have any questions about our use or your personal information, please contact DEP's Chief Privacy Officer at deprivacyofficer@wy.gov.

01/21/2022

WW-6A3 (1/12)

STATE OF WEST VIRGINIA DEPARTMENT OF ENVIRONMENTAL PROTECTION, OFFICE OF OIL AND GAS NOTICE OF ENTRY FOR PLAT SURVEY

Notice Time Requirement: Notice shall be provided at least SEVEN (7) days but no more than FORTY-FIVE (45) days prior to entry Date of Notice: 4/18/2019 Date of Planned Entry: 4/25/2019

Delivery method pursuant to West Virginia Code § 22-6A-10a

PERSONAL	REGISTERED	☐ METHOD OF DELIVERY THAT REQUIRES A	
SERVICE	MAIL	RECEIPT OR SIGNATURE CONFIRMATION	

Pursuant to West Virginia Code § 22-6A-10(a). Prior to filing a permit application, the operator shall provide notice of planned entry on to the surface tract to conduct any plat surveys required pursuant to this article. Such notice shall be provided at least seven days but no more than forty-five days prior to such entry to: (1) The surface owner of such tract; (2) to any owner or lessee of coal seams beneath such tract that has filed a declaration pursuant to section thirty-six, article six, chapter twenty-two of this code; and (3) any owner of minerals underlying such tract in the county tax records. The notice shall include a statement that copies of the state Erosion and Sediment Control Manual and the statutes and rules related to oil and gas exploration and production may be obtained from the Secretary, which statement shall include contact information, including the address for a web page on the Secretary's web site, to enable the surface owner to obtain copies from the secretary.

Notice is hereby provided to:

SURFACE OWNER(s)	COAL OWNER OR LESSEE
Name:	Name:
Address:	Address:
Name:	MINERAL OWNER(s)
Address:	Name: Kelly Thomason
Name:	Address: 287 Wilber Dr. NE Apl. 2
Address:	North Canton, OH 44720
	*please attach additional forms if necessary

Notice is hereby given:

Pursuant to West Virginia Code § 22-6A-10(a), notice is hereby given that the undersigned well operator is planning entry to conduct a plat survey on the tract of land as follows:

State:	West Virginia	Approx. Latitude & Longitude:	39,792781, -80.608056	
County:	Marshall	Public Road Access:	Grapevine Road CR 25/31	
District:	Liberty	Watershed:	Upper Fish Creek	
Quadrangle:	Cameron	Generally used farm name:	Charles Jamison	

Copics of the state Erosion and Sediment Control Manual and the statutes and rules related to oil and gas exploration and production may be obtained from the Secretary, at the WV Department of Environmental Protection headquarters, located at 601 57th Street, SE, Charleston, WV 25304 (304-926-0450). Copies of such documents or additional information related to horizontal drilling may be obtained from the Secretary by visiting <u>www.dep.wv.gov/oil-and-gas/pages/default.aspx</u>.

Notice is hereby given by:

Well Operator:	SWN PRODUCTION COMPANY, LLC	Address:	1300 Fort Pierpont Dr., Suite 201	
Telephone:	304-864-1610		Morgantown, WV 26508	
Email:	brittany_woedy@swn.com	Facsimile:	304-884-1690	

Oil and Gas Privacy Notice:



WW-6A3	
(1/12)	

STATE OF WEST VIRGINIA DEPARTMENT OF ENVIRONMENTAL PROTECTION, OFFICE OF OIL AND GAS NOTICE OF ENTRY FOR PLAT SURVEY

Notice Time Requirement: Notice shall be provided at least SEVEN (7) days but no more than FORTY-FIVE (45) days prior to entry Date of Notice: 4/18/2019 Date of Planned Entry: 4/25/2019

Delivery method pursuant to West Virginia Code § 22-6A-10a

PERSONAL	REGISTERED	METHOD OF DELIVERY THAT REQUIRES A
SERVICE	MATL	RECEIPT OR SIGNATURE CONFIRMATION

Pursuant to West Virginia Code § 22-6A-10(a), Prior to filing a permit application, the operator shall provide notice of planned entry on to the surface tract to conduct any plat surveys required pursuant to this article. Such notice shall be provided at least seven days but no more than forty-five days prior to such entry to: (1) The surface owner of such tract; (2) to any owner or lessee of coal seams beneath such tract that has filed a declaration pursuant to section thirty-six, article six, chapter twenty-two of this code; and (3) any owner of minerals underlying such tract in the county tax records. The notice shall include a statement that copies of the state Erosion and Sediment Control Manual and the statutes and rules related to oil and gas exploration and production may be obtained from the Secretary, which statement shall include contact information, including the address for a web page on the Secretary's web site, to enable the surface owner to obtain copies from the secretary.

Notice is hereby provided to:

SURFACE OWNER(s)	COAL OWNER OR LESSEE	RECEIVED
Name:	Name:	Office of Oil and Gas
Address:	Address:	DEC 1 3 2021
Name:	2 Company and the second second second	DEC 10 LOLI
Address:	MINERAL OWNER(s)	WV Department of
	Name: Gary Hosking	WV Department of Environmental Protection
Name:	Address: 847 Basswood Ave	
Address:	Canal Fulton, OH 44614	
	*please attach additional forms if necessary	

Notice is hereby given:

Pursuant to West Virginia Code § 22-6A-10(a), notice is hereby given that the undersigned well operator is planning entry to conduct a plat survey on the tract of land as follows:

State:	West Virginia	Approx. Latitude & Longitude:	39.792781, -80.608056	
County:	Marshall	Public Road Access:	Grapevine Road CR 25/31	
District:	Liberty	Watershed:	Upper Fish Creek	
Quadrangle:	Cameron	Generally used farm name:	Charles Jamison	

Copies of the state Brosion and Sediment Control Manual and the statutes and rules related to oil and gas exploration and production may be obtained from the Secretary, at the WV Department of Environmental Protection headquarters, located at 601 57th Street, SE, Charleston, WV 25304 (304-926-0450). Copies of such documents or additional information related to horizontal drilling may be obtained from the Secretary by visiting www.dep.wv.gov/oil-and-gas/pages/default.aspx.

Notice is hereby given by:

Email:	brittany_woody@swn.com	Facsimile:	: 304-384-1690	
Telephone:	304-884-1610	the second	Morganiowa, WV 26508	
Well Operator:	SWN PRODUCTION COMPANY, LLC	Address:	1300 Fort Pierpont Dr., Suite 201	

Oil and Gas Privacy Notice:



01/21/2022

WW-6A3 (1/12)

STATE OF WEST VIRGINIA DEPARTMENT OF ENVIRONMENTAL PROTECTION, OFFICE OF OIL AND GAS NOTICE OF ENTRY FOR PLAT SURVEY

entry Date of Notic			ided at least SEVEN (7) days but no mor med Entry: <u>4/25/2019</u>	re man	FORT F-FIVE (4	ay days prior to	
Delivery met	hod pursuant to W	est Virginia Co	ode § 22-6A-10a				
D PERSO		GISTERED	METHOD OF DELIVERY THA RECEIPT OR SIGNATURE CO				
on to the surf but no more t beneath such owner of min and Sediment Secretary, wh enable the sur	ace tract to conduct han forty-five days p tract that has filed a erals underlying suc Control Manual an lich statement shall i face owner to obtain	any plat surveys prior to such ent declaration pur h tract in the co d the statutes an nclude contact i	rior to filing a permit application, the op- required pursuant to this article. Such no ry to: (1) The surface owner of such tract suant to section thirty-six, article six, cha unty tax records. The notice shall includ d rules related to oil and gas exploration information, including the address for a v e secretary.	otice sl t; (2) to opter tw le a sta and pr	hall be provided at o any owner or less venty-two of this co tement that copies o roduction may be ob	least seven days ee of coal seams ode; and (3) any of the state Erosion otained from the	
Notice is her	eby provided to:						
SURFAC	CE OWNER(s)		COAL OWNER O	RLES	SSEE		
Name:			Name:	Name:			
Address:			Address:	Address:			
Name:						-	
Address:			MINERAL OWNER(s)				
			Name: Eric Thomason	Name: Eric Thomason			
Name:			Address: 288 Crittenden Wa	Address: 288 Crittenden Way, Apt 6		- /	
Address.			Rochester, NY 14623	Rothester, NY 14623 *please attach additional forms if necessary			
a plat survey State: County:	Vest Virginia Code § on the tract of land a West Virginia Marshall	as follows:	otice is hereby given that the undersigne Approx. Latitude & Longit Public Road Access:		39,792781, -80,608055 Grapevine Road CR 25/3		
District:	Liberty		Watershed:		Upper Fish Creek		
Quadrangle:	Cameron		Generally used farm name	¢	Charles Jamison		
Copies of the may be obtain	state Erosion and S ned from the Secreta VV 25304 (304-926	ry, at the WV I -0450). Copies	Manual and the statutes and rules relate Department of Environmental Protection I of such documents or additional informa	d to oi headqu ation re	l and gas exploration parters, located at 60	01 57th Street, SE	

Notice is hereby given by:

SWN PRODUCTION COMPANY, LLC	Address:	1300 Fort Pierpont Dr., Suite 201	
304-884-1610		Morgantown, WV 26508	
brittany_woody@swn.com	Facsimile:	304-884-1690	
	304-884-1610	304-884-1610	304-884-1610 Morganitown, WV 26508

Oil and Gas Privacy Notice:

STATE OF WEST VIRGINIA DEPARTMENT OF ENVIRONMENTAL PROTECTION, OFFICE OF OIL AND GAS NOTICE OF ENTRY FOR PLAT SURVEY

Notice Time Requirement: Notice shall be provided at least SEVEN (7) days but no more than FORTY-FIVE (45) days prior to entry Date of Notice: 4/18/2019 Date of Planned Entry: 4/25/2019

Delivery method pursuant to West Virginia Code § 22-6A-10a

PERSONAL	1	REGISTERED	METHOD OF DELIVERY THAT REQUIRES A
SERVICE		MAIL	RECEIPT OR SIGNATURE CONFIRMATION

Pursuant to West Virginia Code § 22-6A-10(a), Prior to filing a permit application, the operator shall provide notice of planned entry on to the surface tract to conduct any plat surveys required pursuant to this article. Such notice shall be provided at least seven days but no more than forty-five days prior to such entry to: (1) The surface owner of such tract; (2) to any owner or lessee of coal seams beneath such tract that has filed a declaration pursuant to section thirty-six, article six, chapter twenty-two of this code; and (3) any owner of minerals underlying such tract in the county tax records. The notice shall include a statement that copies of the state Erosion and Sediment Control Manual and the statutes and rules related to oil and gas exploration and production may be obtained from the Secretary, which statement shall include contact information, including the address for a web page on the Secretary's web site, to enable the surface owner to obtain copies from the secretary.

Notice is hereby provided to:

SURFACE OWNER(s)	COAL OWNER OR LESSEE	
Name:	Name:	
Address:	Address:	
Name:		
Address:	MINERAL OWNER(s)	
	Name: Bradley Paul Hamel	/
Name:	Address: 25100 Vista Murietta Rd Apt 43	- /
Address:	Murrieta, CA 92562	-
	*please attach additional forms if necessary	

Notice is hereby given:

Pursuant to West Virginia Code § 22-6A-10(a), notice is hereby given that the undersigned well operator is planning entry to conduct a plat survey on the tract of land as follows:

West Virginia	Approx. Latitude & Longitude:	39.792781, -80.608056
Marshall	Public Road Access:	Grapevine Road CR 25/31
Liberty	Watershed:	Upper Fish Creek
Cameron	Generally used farm name:	Charles Jamison
h	Marehali iberty	Marehall Public Road Access: iberiy Watershed:

Copies of the state Erosion and Sediment Control Manual and the statutes and rules related to oil and gas exploration and production may be obtained from the Secretary, at the WV Department of Environmental Protection headquarters, located at 601 57th Street, SE, Charleston, WV 25304 (304-926-0450). Copies of such documents or additional information related to horizontal drilling may be obtained from the Secretary by visiting <u>www.dep.wv.gov/oil-and-gas/pages/default.aspx</u>.

Notice is hereby given by:

Well Operator:	SWN PRODUCTION COMPANY, LLC	Address:	1300 Fort Pierpont Dr., Suite 201	
Telephone:	304-884-1610		Morgantown, WV 26508	
Email:	brittany_wcody@swn.com	Facsimile:	304-884-1690	

Oil and Gas Privacy Notice:



STATE OF WEST VIRGINIA DEPARTMENT OF ENVIRONMENTAL PROTECTION, OFFICE OF OIL AND GAS NOTICE OF INTENT TO DRILL

Pursuant to W. Va. Code § 22-6A-16(b), the Notice of Intent to Drill is only required if the notice requirements of W. Va. Code § 22-6A-10(a) have NOT been met or if the Notice of Intent to Drill requirement has NOT been waived in writing by the surface owner.

Notice Time Requirement: Notice shall be provided at least TEN (10) days prior to filing a permit application. Date of Notice: 10/06/2021 Date Permit Application Filed: 12/09/2022

Delivery method pursuant to West Virginia Code § 22-6A-16(b)

HAND	CERTIFIED MAIL
DELIVERY	RETURN RECEIPT REQUESTED

Pursuant to W. Va. Code § 22-6A-16(b), at least ten days prior to filing a permit application, an operator shall, by certified mail return receipt requested or hand delivery, give the surface owner notice of its intent to enter upon the surface owner's land for the purpose of drilling a horizontal well: *Provided*, That notice given pursuant to subsection (a), section ten of this article satisfies the requirements of this subsection as of the date the notice was provided to the surface owner: *Provided*, *however*, That the notice requirements of this subsection may be waived in writing by the surface owner. The notice, if required, shall include the name, address, telephone number, and if available, facsimile number and electronic mail address of the operator and the operator's authorized representative.

Notice is hereby provided to the SURFACE OWNER(s):

Name: Gail Zwick	Name:
Address: 159 Edgington Lane #15	Address:
Wheeling, WV 26003	

Notice is hereby given:

Pursuant to West Virginia Code § 22-6A-16(b), notice is hereby given that the undersigned well operator has an intent to enter upon the surface owner's land for the purpose of drilling a horizontal well on the tract of land as follows:

State:	West Virginia	LITTA NAD 02	Easting:	533,608.258
County:	Marshail	UTM NAD 83	Northing:	4,404,729.827
District:	Liberty District	Public Road Ac	cess:	Grapevine Ridge Road
Quadrangle:	Cameron	Generally used	farm name:	Charles Jamison
Watershed:	Maggoty Run			-

This Notice Shall Include:

Pursuant to West Virginia Code § 22-6A-16(b), this notice shall include the name, address, telephone number, and if available, facsimile number and electronic mail address of the operator and the operator's authorized representative. Additional information related to horizontal drilling may be obtained from the Secretary, at the WV Department of Environmental Protection headquarters, located at 601 57th Street, SE, Charleston, WV 25304 (304-926-0450) or by visiting <u>www.dep.wv.gov/oil-and-gas/pages/default.aspx</u>.

Notice is hereby given by:

Well Operator:	SWN Production Company, LLC	Authorized Representative:	Justin Booth	
Address:	1300 Fort Pierpont Drive, Suite 201	Address:	1300 Fort Pierpont Drive, Suite 201	
	Morgantown, WV 26508		Morgantown, WV 26508	
Telephone:	304-884-1675	Telephone:	304-884-1675	
Email:	justin_booth@swn.com	Email:	justin_booth@swn.com	
Facsimile:		Facsimile:		

Oil and Gas Privacy Notice:



STATE OF WEST VIRGINIA DEPARTMENT OF ENVIRONMENTAL PROTECTION, OFFICE OF OIL AND GAS NOTICE OF INTENT TO DRILL

Pursuant to W. Va. Code § 22-6A-16(b), the Notice of Intent to Drill is only required if the notice requirements of W. Va. Code § 22-6A-10(a) have NOT been met or if the Notice of Intent to Drill requirement has NOT been waived in writing by the surface owner.

Notice Time Requirement: Notice shall be provided at least TEN (10) days prior to filing a permit application. Date of Notice: 10/06/2021 Date Permit Application Filed:

Delivery method pursuant to West Virginia Code § 22-6A-16(b)

HAND		CERTIFIED MAIL	
DELIVERY		RETURN RECEIPT REQUESTED	

Pursuant to W. Va. Code § 22-6A-16(b), at least ten days prior to filing a permit application, an operator shall, by certified mail return receipt requested or hand delivery, give the surface owner notice of its intent to enter upon the surface owner's land for the purpose of drilling a horizontal well: Provided, That notice given pursuant to subsection (a), section ten of this article satisfies the requirements of this subsection as of the date the notice was provided to the surface owner: Provided, however, That the notice requirements of this subsection may be waived in writing by the surface owner. The notice, if required, shall include the name, address, telephone number, and if available, facsimile number and electronic mail address of the operator and the operator's authorized representative. RECEIVED Office of Oil and Gas

Notice is hereby provided to the SURFACE OWNER(s):

Name: Charles Jamison and Jean Jamison	Name:	DEC 1 3 2021
Address: 90 Liberty Street	Address:	DEC 1 3 2021
Seville, OH 44273		WV Department of
		Environmental Protection

Notice is hereby given:

Pursuant to West Virginia Code § 22-6A-16(b), notice is hereby given that the undersigned well operator has an intent to enter upon the surface owner's land for the purpose of drilling a horizontal well on the tract of land as follows:

State:	West Virginia	UTM NAD 83
County:	Marshall	UTMINAD 65 No
District:	Liberty District	Public Road Access
Quadrangle:	Cameron	Generally used farm
Watershed:	Maggoty Run	

Easting:	533,608.258
Northing:	4,404,729.827
ccess:	Grapevine Ridge Road
farm name:	Charles Jamison
farm name:	Charles Jamison

This Notice Shall Include:

Pursuant to West Virginia Code § 22-6A-16(b), this notice shall include the name, address, telephone number, and if available, facsimile number and electronic mail address of the operator and the operator's authorized representative. Additional information related to horizontal drilling may be obtained from the Secretary, at the WV Department of Environmental Protection headquarters, located at 601 57th Street, SE, Charleston, WV 25304 (304-926-0450) or by visiting www.dep.wv.gov/oil-and-gas/pages/default.aspx.

Notice is hereby given by:

Well Operator:	SWN Production Company, LLC	Authorized Representative:	Justin Booth
Address:	1300 Fort Pierpont Drive, Suite 201	Address:	1300 Fort Pierpont Drive, Suite 201
	Morgantown, WV 26508		Morgantown, WV 26508
Telephone:	304-884-1675	Telephone:	304-884-1675
Email:	justin_booth@swn.com	Email:	justin_booth@swn.com
Facsimile:		Facsimile:	
Telephone: Email: Facsimile:		Email:	Carl and Charles

Oil and Gas Privacy Notice:



RECEIVED Office of Oil and Gas

STATE OF WEST VIRGINIA DEPARTMENT OF ENVIRONMENTAL PROTECTION, OFFICE OF OIL AND GAS <u>NOTICE OF INTENT TO DRILL</u>

Pursuant to W. Va. Code § 22-6A-16(b), the Notice of Intent to Drill is only required if the notice requirements of W. Va. Code § 22-6A-10(a) have NOT been met or if the Notice of Intent to Drill requirement has NOT been waived in writing by the surface owner.

Notice Time Requirement: Notice shall be provided at least TEN (10) days prior to filing a permit application.
Date of Notice: 10/06/2021 Date Permit Application Filed:

Delivery method pursuant to West Virginia Code § 22-6A-16(b)

HAND	CERTIFIED MAIL
DELIVERY	RETURN RECEIPT REQUESTED

Pursuant to W. Va. Code § 22-6A-16(b), at least ten days prior to filing a permit application, an operator shall, by certified mail return receipt requested or hand delivery, give the surface owner notice of its intent to enter upon the surface owner's land for the purpose of drilling a horizontal well: *Provided*, That notice given pursuant to subsection (a), section ten of this article satisfies the requirements of this subsection as of the date the notice was provided to the surface owner: *Provided*, *however*, That the notice requirements of this subsection may be waived in writing by the surface owner. The notice, if required, shall include the name, address, telephone number, and if available, facsimile number and electronic mail address of the operator and the operator's authorized representative.

Notice is hereby	provided	o the SURF	ACE O	WNER(s):
------------------	----------	------------	-------	----------

Name: Mitchell Zwick	Name:	DEC 1 9 2021
Address: 911 Hillcrest Drive	Address:	DEC 1 3 2021
St. Albans, WV 25177	1	
12 Martin A. Charl		WV Department of Environmental Protection

Notice is hereby given:

Pursuant to West Virginia Code § 22-6A-16(b), notice is hereby given that the undersigned well operator has an intent to enter upon the surface owner's land for the purpose of drilling a horizontal well on the tract of land as follows:

State:	West Virginia	LITTA NA D 82	Easting:	533,608.258	
County:	Marshall	UTM NAD 83	Northing:	4,404,729.827	
District:	Liberty District	Public Road Acc	ess:	Grapevine Ridge Road	
Quadrangle:	Cameron	Generally used f	arm name:	Charles Jamison	
Waterched	Mananty Run				

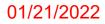
This Notice Shall Include:

Pursuant to West Virginia Code § 22-6A-16(b), this notice shall include the name, address, telephone number, and if available, facsimile number and electronic mail address of the operator and the operator's authorized representative. Additional information related to horizontal drilling may be obtained from the Secretary, at the WV Department of Environmental Protection headquarters, located at 601 57th Street, SE, Charleston, WV 25304 (304-926-0450) or by visiting www.dep.wv.gov/oil-and-gas/pages/default.aspx.

Notice is hereby given by:

Well Operator:	SWN Production Company, LLC	Authorized Representative:	Justin Booth
Address:	1300 Fort Pierpont Drive, Suite 201	Address:	1300 Fort Pierpont Drive, Suite 201
	Morgantown, WV 26508		Morgantown, WV 26508
Telephone:	304-884-1675	Telephone:	304-884-1675
Email:	justin_booth@swn.com	Email:	justin_booth@swn.com
Facsimile:		Facsimile:	

Oil and Gas Privacy Notice:



STATE OF WEST VIRGINIA DEPARTMENT OF ENVIRONMENTAL PROTECTION, OFFICE OF OIL AND GAS NOTICE OF INTENT TO DRILL

Pursuant to W. Va. Code § 22-6A-16(b), the Notice of Intent to Drill is only required if the notice requirements of W. Va. Code § 22-6A-10(a) have NOT been met or if the Notice of Intent to Drill requirement has NOT been waived in writing by the surface owner.

 Notice Time Requirement: Notice shall be provided at least TEN (10) days prior to filing a permit application.

 Date of Notice:
 10/05/2021

 Date Permit Application Filed:
 0

Delivery method pursuant to West Virginia Code § 22-6A-16(b)

HAND	CERTIFIED MAIL
DELIVERY	RETURN RECEIPT REQUESTED

Pursuant to W. Va. Code § 22-6A-16(b), at least ten days prior to filing a permit application, an operator shall, by certified mail return receipt requested or hand delivery, give the surface owner notice of its intent to enter upon the surface owner's land for the purpose of drilling a horizontal well: *Provided*, That notice given pursuant to subsection (a), section ten of this article satisfies the requirements of this subsection as of the date the notice was provided to the surface owner: *Provided*, *however*, That the notice requirements of this subsection may be waived in writing by the surface owner. The notice, if required, shall include the name, address, telephone number, and if available, facsimile number and electronic mail address of the operator and the operator's authorized representative.

Notice is hereby provided to the SURFACE OWNER(s):

Name: Gail Zwick	Name:	Office of Oil and Gas
Address: 159 Edgington Lane #15	Address:	DEC 1 9 2021
Wheeling, WV 26003		DEC 13 COL

Notice is hereby given:

WV Department of Environmental Protection

RECEIVED

Pursuant to West Virginia Code § 22-6A-16(b), notice is hereby given that the undersigned well operator has an intent to enter upon the surface owner's land for the purpose of drilling a horizontal well on the tract of land as follows:

State:	West Virginia	
County:	Marshall	
District:	Liberty District	
Quadrangle:	Cameron	
Watershed:	Maggoty Run	

ien on me nue	a or idina us i	ono and.
TM NAD 83	Easting:	533,608
TIMINAD 85	Northing:	4,404,72
ublic Road Ac	cess:	Grapevi
enerally used t	farm name:	Charles

533,608.258	
4,404,729.827	
Grapevine Ridge Road	
Charles Jamison	

This Notice Shall Include:

Pursuant to West Virginia Code § 22-6A-16(b), this notice shall include the name, address, telephone number, and if available, facsimile number and electronic mail address of the operator and the operator's authorized representative. Additional information related to horizontal drilling may be obtained from the Secretary, at the WV Department of Environmental Protection headquarters, located at 601 57th Street, SE, Charleston, WV 25304 (304-926-0450) or by visiting www.dep.wv.gov/oil-and-gas/pages/default.aspx.

Notice is hereby given by:

Well Operator:	SWN Production Company, LLC	Authorized Representative:	Justin Booth
Address:	1300 Fort Pierpont Drive, Suite 201	Address:	1300 Fort Plerpont Drive, Suite 201
	Morgantown, WV 26508		Morgantown, WV 26508
Telephone:	304-884-1675	Telephone:	304-884-1675
Email:	justin_booth@swn.com	Email:	justin_booth@swn.com
Facsimile:		Facsimile:	

Oil and Gas Privacy Notice:



STATE OF WEST VIRGINIA DEPARTMENT OF ENVIRONMENTAL PROTECTION, OFFICE OF OIL AND GAS NOTICE OF PLANNED OPERATION

Notice Time Requirement: notice shall be provided no later than the filing date of permit application. Date Permit Application Filed: 10. Date of Notice: 10/06/2021

Delivery method pursuant to West Virginia Code § 22-6A-16(c)

н	CERTIFIED MAIL	HAND
	RETURN RECEIPT REOUESTED	DELIVERY

Pursuant to W. Va. Code § 22-6A-16(c), no later than the date for filing the permit application, an operator shall, by certified mail return receipt requested or hand delivery, give the surface owner whose land will be used for the drilling of a horizontal well notice of the planned operation. The notice required by this subsection shall include: (1) A copy of this code section; (2) The information required to be provided by subsection (b), section ten of this article to a surface owner whose land will be used in conjunction with the drilling of a horizontal well; and (3) A proposed surface use and compensation agreement containing an offer of compensation for damages to the surface affected by oil and gas operations to the extent the damages are compensable under article six-b of this chapter. (d) The notices required by this section shall be given to the surface owner at the address listed in the records of the sheriff at the time of notice.

Notice is hereby provided to the SURFACE OWNER(s)

(at the address listed in the records of the Name: Gail Zwick		Name:	
Address: 159 Edgington Lane #15	1	Address:	
Wheeling, WV 26003			RECEIVED
			Office of Oil and Gas

Notice is hereby given:

Pursuant to West Virginia Code § 22-6A-16(c), notice is hereby given that the undersigned well operator has developed a planned operation on the surface owner's land for the purpose of drilling a horizontal well on the tract of land as follows:

State:	West Virginia	UTM NAD 83	Easting:	533,608.258	Environmental Protection
County:	Marshall	UTMINAD 83	Northing:	4,404,729.827	Environmental
District:	Liberty District	Public Road Acc	ess:	Grapevine Ridge Roa	ad
Quadrangle:	Cameron	Generally used f	arm name:	Charles Jamison	
Watershed:	Magooty Run				

This Notice Shall Include:

Pursuant to West Virginia Code § 22-6A-16(c), this notice shall include: (1)A copy of this code section; (2) The information required to be provided by W. Va. Code § 22-6A-10(b) to a surface owner whose land will be used in conjunction with the drilling of a horizontal well; and (3) A proposed surface use and compensation agreement containing an offer of compensation for damages to the surface affected by oil and gas operations to the extent the damages are compensable under article six-b of this chapter. Additional information related to horizontal drilling may be obtained from the Secretary, at the WV Department of Environmental Protection headquarters, located at 601 57th Street, SE, Charleston, WV 25304 (304-926-0450) or by visiting www.dep.wv.gov/oil-andgas/pages/default.aspx.

Well Operator:	SWN Production Company, LLC	Address:	1300 Fort Plerport Drive, Suite 201	
Telephone:	304-884-1675		Morgantown, WV 26508	
Email:	justin_booth@swn.com	Facsimile:		

Oil and Gas Privacy Notice:

STATE OF WEST VIRGINIA DEPARTMENT OF ENVIRONMENTAL PROTECTION, OFFICE OF OIL AND GAS NOTICE OF PLANNED OPERATION

Notice Time Requirement: notice shall be provided no later than the filing date of permit application. Date of Notice: 10/06/2021 Date Permit Application Filed:

Delivery method pursuant to West Virginia Code § 22-6A-16(c)

CERTIFIED MAIL	HAND
RETURN RECEIPT REQUESTED	DELIVERY

Pursuant to W. Va. Code § 22-6A-16(c), no later than the date for filing the permit application, an operator shall, by certified mail return receipt requested or hand delivery, give the surface owner whose land will be used for the drilling of a horizontal well notice of the planned operation. The notice required by this subsection shall include: (1) A copy of this code section; (2) The information required to be provided by subsection (b), section ten of this article to a surface owner whose land will be used in conjunction with the drilling of a horizontal well; and (3) A proposed surface use and compensation agreement containing an offer of compensation for damages to the surface affected by oil and gas operations to the extent the damages are compensable under article six-b of this chapter. (d) The notices required by this section shall be given to the surface owner at the address listed in the records of the sheriff at the time of notice.

Notice is hereby provided to the SURFACE OWNER(s)

(at the address listed in the records of the sherif	RECEIVED	
Name: Mitchell Zwick	Name:	Office of Oil and Gas
Address: 911 Hillcrest Drive	Address:	-DEC 1 9 2021
St. Albans, WV 25177	- /	DEC 1 3 2021

Notice is hereby given:

WV Department of Environmental Protection

Pursuant to West Virginia Code § 22-6A-16(c), notice is hereby given that the undersigned well operator has developed a planned operation on the surface owner's land for the purpose of drilling a horizontal well on the tract of land as follows:

State:	West Virginia	UTM NAD 83	Easting:	533,608.258	
County:	Marshall	UTM NAD 83	Northing:	4,404,729,827	
District:	Liberty District	Public Road Acc	ess:	Grapevine Ridge Road	
Quadrangle:	Cameron	Generally used fa	arm name:	Charles Jamison	
Watershed:	Maggoty Run				

This Notice Shall Include:

Pursuant to West Virginia Code § 22-6A-16(c), this notice shall include: (1)A copy of this code section; (2) The information required to be provided by W. Va. Code § 22-6A-10(b) to a surface owner whose land will be used in conjunction with the drilling of a horizontal well; and (3) A proposed surface use and compensation agreement containing an offer of compensation for damages to the surface affected by oil and gas operations to the extent the damages are compensable under article six-b of this chapter. Additional information related to horizontal drilling may be obtained from the Secretary, at the WV Department of Environmental Protection headquarters, located at 601 57th Street, SE, Charleston, WV 25304 (304-926-0450) or by visiting <u>www.dep.wv.gov/oil-and-gas/pages/default.aspx</u>.

Well Operator:	SWN Production Company, LLC	Address:	1300 Fort Plerpont Drive, Suite 201	
Telephone:	304-884-1675		Morgantown, WV 26508	
Email:	justn_booth@swn.com	Facsimile:		

Oil and Gas Privacy Notice:

DEC 1 3 2021

STATE OF WEST VIRGINIA DEPARTMENT OF ENVIRONMENTAL PROTECTION, OFFICE OF OIL AND GAS NOTICE OF PLANNED OPERATION

Notice Time Requirement: notice shall be provided no later than the filing date of permit application. Date of Notice: 10/05/2021 Date Permit Application Filed:

Delivery method pursuant to West Virginia Code § 22-6A-16(c)

3	CERTIFIED MAIL	HAND
	RETURN RECEIPT REQUESTED	DELIVERY

Pursuant to W. Va. Code § 22-6A-16(c), no later than the date for filing the permit application, an operator shall, by certified mail return receipt requested or hand delivery, give the surface owner whose land will be used for the drilling of a horizontal well notice of the planned operation. The notice required by this subsection shall include: (1) A copy of this code section; (2) The information required to be provided by subsection (b), section ten of this article to a surface owner whose land will be used in conjunction with the drilling of a horizontal well; and (3) A proposed surface use and compensation agreement containing an offer of compensation for damages to the surface affected by oil and gas operations to the extent the damages are compensable under article six-b of this chapter. (d) The notices required by this section shall be given to the surface owner at the address listed in the records of the sheriff allocatione of notice.

Notice is hereby provided to the SURFACE OWNER(s)

(at the address listed in the records of the sheriff at the time of notice):

Name: Charles Jamison and Jean Jamison	Name:	WV Department of Environmental Protection
Address: 90 Liberty Street	Address:	Environmental Protection
Seville, OH 44273		

Notice is hereby given:

Pursuant to West Virginia Code § 22-6A-16(c), notice is hereby given that the undersigned well operator has developed a planned operation on the surface owner's land for the purpose of drilling a horizontal well on the tract of land as follows:

State:	West Virginia	UTM NAD 02	Easting:	533,608 258	
County:	Marshall	UTM NAD 83	Northing:	4,404,729.827	
District:	Liberty District	Public Road Acc	ess:	Grapevine Ridge Road	
Quadrangle:	Cameron	Generally used f	arm name:	Charles Jamison	
Watershed:	Maggoty Run				

This Notice Shall Include:

Pursuant to West Virginia Code § 22-6A-16(c), this notice shall include: (1)A copy of this code section; (2) The information required to be provided by W. Va. Code § 22-6A-10(b) to a surface owner whose land will be used in conjunction with the drilling of a horizontal well; and (3) A proposed surface use and compensation agreement containing an offer of compensation for damages to the surface affected by oil and gas operations to the extent the damages are compensable under article six-b of this chapter. Additional information related to horizontal drilling may be obtained from the Secretary, at the WV Department of Environmental Protection headquarters, located at 601 57th Street, SE, Charleston, WV 25304 (304-926-0450) or by visiting <u>www.dep.wv.gov/oil-and-gas/pages/default.aspx</u>.

Well Operator:	SWN Production Company, LLC	Address:	1300 Fort Pierpont Drive, Suite 201	
Telephone:	304-884-1675		Morganlown, WV 26508	
Email:	justin_booth@swn.com	Facsimile:		

Oil and Gas Privacy Notice:



WEST VIRGINIA DEPARTMENT OF TRANSPORTATION Division of Highways

1900 Kanawha Boulevard East • Building Five • Room 110

Charleston, West Virginia 25305-0430 • (304) 558-3505

D. Alan Reed, P.E. State Highway Engineer

October 6, 2021

Jimmy Wriston, P. E. Secretary of Transportation Commissioner of Highways

James A. Martin, Chief Office of Oil and Gas Department of Environmental Protection 601 57th Street, SE Charleston, WV 25304

Subject: DOH Permit for the Charles Jamison Pad, Marshall County

Charles Jamison 610H Well Site

Dear Mr. Martin,

This well site will be accessed from a DOH permit #06-2018-0459 which has been issued to Southwestern Energy for access to the State Road for a well site located off Marshall County Route 25/1 SLS MP 3.5.

This operator is in compliance with §22-6A-20 of the WV Code. Operator has signed a STATEWIDE OIL AND GAS ROAD MAINTENANCE BONDING AGREEMENT and provided the required Bond. This operator is currently in compliance with the DOH OIL AND GAS POLICY dated October 1, 2018. This letter is valid for permitting purposes for one year from the date of this letter.

Very Truly Yours,

Dary K Clayton

Gary K. Clayton, P.E. Regional Maintenance Engineer Central Office O&G Coordinator

Cc: Brittany Woody Southwestern Energy CH, OM, D-6 File

Attachment VI Frac Additives

Product Name	Product Use	Chemical Name	CAS Numbe 107-21 1
AI-303 (U.S. Well Services)	Mixture	Ethylene glycol	
		Cinnamaldehyde Butyl cellosolve	104-55 2 111-76 2
		Formic acid	64-18 6
		Polyether	Proprietary
		Acetophenone, thiourea, formaldehyde polymer	68527-49 1
	mainform	Ammonium persulfate	7727-54-0
AP ONE (U.S. Well Services)	Breaker		and the second second
Bactron K-139 (Champion Technologies) Bactron K-219 (Champion Technologies)	Biocide	Glutaraidehyde	111-30-8
		Quaternary Ammonium Compounds, Benzyl-C12-16-Alkyldimethyl, Chlorides	68424-85-1
		Ethanol	64-17-5
	Biocide	Methanol	67-56-1
		Quaternary Ammonium Compounds, Benzyl-C12-16-Alkyldimethyl, Chlorides	68424-85-1
CarboNRT	Tracer	Ceramic Proppant	65402-68-4
EC6486A (Nalco Champion)	Scale Inhibitor	Amine Triphosphate	Proprietary
		Ethylene Glycol	107-21-1
EC6734A (Champion Technologies)	Biocide	Hydrogen Peroxide	7722-84-1
		Acetic Acid	64-19-7
		Peroxyacetic Acid	79-21-0
Econo-Cl200 (SWN Well Services)	Corresion Inhibitor	Methanol	67-56-1
		Oxyalkylated fatty acid	68951-67-7
		Fatty acids	61790-12-3
		Modified thiourea polymer	6B527-49-1
		Water	7732-18-5
		Hydrochloric acid	7647-01-0
		Potassium acetate	127-08-2
		Formaldehyde	50-00-0
Ecopol-FEAC (SWN Well Services)	Iron Control	Acetic Acid	64-19-7
		Citric Acid	77-92-9
		Water	7732-18-5
FDP-S1176-15 (Halliburton)	Friction Reducer	Polyacylate	Proprietary
		Hydrotreated light petroleum distillate	64742-47-8
FLOJET DR900 LPP (SWN Well Services)	Friction Reducer	Distillates (petroleum) hydrotreated light	64674-47-8
	(action the date)	Ethylene Glycol	107-21-1
		Alcohols, C12-16, Exoxylated propoxylated	58213-24-1
		Fatty Alcohols ethoxylated	Proprietary
		Water	7732-18-5
FLOJET DRP 1130X (SWN Well Services)	Friction Reducer	Proprietary	Proprietary
FR-76 (Halliburton) GYFTRON T-390 (Champion Technologies)	Friction Reducer	Hydrotreated light petroleum distillate	64742-47-8
	FIGTON REDUCET	inorganic Salt.	Proprietary
	Scale Inhibitor	Methanol	57-56-1
	scale inn oltor	Nonviphenol Ethoxylate	Proprietary
HAI-150E (Halliburton)	Corrosion Inhibitor	No hazardous substance	
and the second se			N/A
HCL (SWN Well Services)	Hydrocholic Acid	Hydrochloric Acid Water	7647-01-0
an op and frields. See 1			7732-18-5
LP-65 MC (Halliburton)	Scale Inhibitor	Organic phosphonate	Proprietary
		Ammonium Chloride	12125-02-9
OPTI-FLEX (U.S. Well Services)	Viscosifying Agent	Distillates, petroleum, hydrotreated light	64742-47-8
Plexslick 930	Friction Reducer	Copolymer of 2-propenamide	Proprietary
		Hydrotreated Distillate	54742-47-8
		Sodium Chloride	7647-14-5
		Alcohols, C12-16, Exoxylated	58551-12-2
		Cleic Acid Diethanolamide	93-83-4
		Animanium Chloride	12125-02-9
Plexslick 953	Friction Reducer	Petroleum Distillate	64742-47-8
		Sodium Chloride	7647-14-5
		Ammanium Chloride	12125-02-9
		N,N-bis (2-hydroxyethyl) oleamide	93-83-4
Plexslick 957	Friction Reducer	Petroleum Distillate	64742-47-8
		Ammonium Chloride	12125-02-9
		Cleic Acid Diethanolamide	93-83-4
		Alcohols, C12-16, Exoxylated	68551-12-2
		Water	7732-15-5
WFRA-2000 (U.S. Well Services)	Anionic Friction Reducer	Hydrotreated light distillate (petroleum)	64742-47-8
		Propenoic acid, polymer with propenamide	9003-06 9
Plexaid 655 NM	Scale Inhibitor	Diethylenetriamine penta (methylene phosphonic acid)	15827-30-8
Plexslick 922	no data available	Copolymer of 2-propenaminde	69418-26-4
		Distillates (petroleum), hydotreated light	64742-47-8
		Ammonium chloride ((NH4)CI)	12125-02-9
		Oleic Acid Diethnolamide	93-83-4
Tolcide PSSOA	Biocidal product	Tetrakis (hydroxymethyl) phosphonium sulphate Acrylic acid terpolymer containing carboxylate phosphonate and sulfonate	55566-30-8
		groups	397256-50-1
LD-2950	Friction Reducer	Hydrotreated light petroleum distillate	64742-47-8
		Ethoxylated alcohol	Proprietary
			A DAY OF A DAY
Legend LD-7750W	Scale Control	Poly (oxy-1.2-ethanediyl) alpha,-tridecyl- omega,-hydroxy-, branched Methanol	69011-36-5
-B-10 -0-11-011	State Control	Phosphonic Acid Salt	67-56-1 Proprietary

01/21/2022

