

west virginia department of environmental protection

Office of Oil and Gas 601 57<sup>th</sup> Street, S.E. Charleston, WV 25304 (304) 926-0450 fax: (304) 926-0452

Harold D. Ward, Cabinet Secretary www.dep.wv.gov

Friday, January 21, 2022 WELL WORK PERMIT Horizontal 6A / New Drill

SWN PRODUCTION COMPANY, LLC POST OFFICE BOX 12359 SPRING, TX 773914954

Re: Permit approval for CHARLES JAMISON MSH 810H 47-051-02427-00-00

This well work permit is evidence of permission granted to perform the specified well work at the location described on the attached pages and located on the attached plat, subject to the provisions of Chapter 22 of the West Virginia Code of 1931, as amended, and all rules and regulations promulgated thereunder, and to any additional specific conditions and provisions outlined in the pages attached hereto. Notification shall be given by the operator to the Oil and Gas Inspector at least 24 hours prior to the construction of roads, locations, and/or pits for any permitted work. In addition, the well operator shall notify the same inspector 24 hours before any actual well work is commenced and prior to running and cementing casing. Spills or emergency discharges must be promptly reported by the operator to 1-800-642-3074 and to the Oil and Gas Inspector.

Please be advised that form WR-35, Well Operators Report of Well Work is to be submitted to this office within 90 days of completion of permitted well work, as should form WR-34 Discharge Monitoring Report within 30 days of discharge of pits, if applicable. Failure to abide by all statutory and regulatory provisions governing all duties and operations hereunder may result in suspension or revocation of this permit and, in addition, may result in civil and/or criminal penalties being imposed upon the operators.

Per 35 CSR 4-5.2.g this permit will expire in two (2) years from the issue date unless permitted well work is commenced. If there are any questions, please feel free to contact me at (304) 926-0450.

ames A. Martin Chief

Operator's Well Number: Farm Name: U.S. WELL NUMBER: Horizontal 6A Date Issued: 1/21/2022 CHARLES JAMISON MSH 81 CHARLES AND JEAN JAMIS 47-051-02427-00-00 New Drill

Promoting a healthy environment.

## **PERMIT CONDITIONS**

West Virginia Code § 22-6A-8(d) allows the Office of Oil and Gas to place specific conditions upon this permit. Permit conditions have the same effect as law. <u>Failure to adhere to the specified permit</u> conditions may result in enforcement action.

## CONDITIONS

- 1. This proposed activity may require permit coverage from the United States Army Corps of Engineers (USACE). Through this permit, you are hereby being advised to consult with USACE regarding this proposed activity.
- 2. If the operator encounters an unanticipated void, or an anticipated void at an unanticipated depth, the operator shall notify the inspector within 24 hours. Modifications to the casing program may be necessary to comply with W. Va. Code § 22-6A-5a (12), which requires drilling to a minimum depth of thirty feet below the bottom of the void, and installing a minimum of twenty (20) feet of casing. Under no circumstance should the operator drill more than one hundred (100) feet below the bottom of the void or install less than twenty (20) feet of casing below the bottom of the void.
- 3. When compacting fills, each lift before compaction shall not be more than 12 inches in height, and the moisture content of the fill material shall be within limits as determined by the Standard Proctor Density test of the actual soils used in specific engineered fill, ASTM D698, Standard Test Method for Laboratory Compaction Characteristics of Soil Using Standard Effort, to achieve 95 % compaction of the optimum density. Each lift shall be tested for compaction, with a minimum of two tests per lift per acre of fill. All test results shall be maintained on site and available for review.
- 4. Operator shall install signage per § 22-6A-8g (6) (B) at all source water locations included in their approved water management plan within 24 hours of water management plan activation.
- 5. Oil and gas water supply wells will be registered with the Office of Oil and Gas and all such wells will be constructed and plugged in accordance with the standards of the Bureau for Public Health set forth in its Legislative rule entitled *Water Well Regulations*, 64 C.S.R. 19. Operator is to contact the Bureau of Public Health regarding permit requirements. In lieu of plugging, the operator may transfer the well to the surface owner upon agreement of the parties. All drinking water wells within fifteen hundred feet of the water supply well shall be flow tested by the operator upon request of the drinking well owner prior to operating the water supply well.
- 6. Pursuant to the requirements pertaining to the sampling of domestic water supply wells/springs the operator shall, no later than thirty (30) days after receipt of analytical data provide a written copy to the Chief and any of the users who may have requested such analyses.
- 7. 24 hours prior to the initiation of the completion process the operator shall notify the Chief or his designee.
- 8. During the completion process the operator shall monitor annular pressures and report any anomaly noticed to the chief or his designee immediately.
- 9. If any explosion or other accident causing loss of life or serious personal injury occurs in or about a well or well work on a well, the well operator or its contractor shall give notice, stating the particulars of the explosion or accident, to the oil and gas inspector and the Chief, within 24 hours of said accident.
- 10. During the casing and cementing process, in the event cement does not return to the surface, the oil and gas inspector shall be notified within 24 hours.

## **PERMIT CONDITIONS**

11. The operator shall provide to the Office of Oil and Gas the dates of each of the following within 30 days of their occurrence: completion of construction of the well pad, commencement of drilling, cessation of drilling, completion of any other permitted well work, and completion of the well. Such notice shall be provided by sending an email to DEPOOGNotify@wv.gov.

•

.

WW-6B (04/15)

## API NO. 47- 051

OPERATOR WELL NO. Charles Jacobson MSH 61081

Well Pad Name: Charles Jamson MSH

## STATE OF WEST VIRGINIA DEPARTMENT OF ENVIRONMENTAL PROTECTION. OFFICE OF OIL AND GAS WELL WORK PERMIT APPLICATION

Operator ID       County       District       Quadrangle         2) Operator's Well Number:       Charles Jamison MSH 810H       Well Pad Name:       Charles Jamison MSH         3) Farm Name/Surface Owner:       Charles & Jean Jamison       Public Road Access:       Grapevine Ridge Road         4) Elevation, current ground:       1335'       Elevation, proposed post-construction:       1335'	1) Well Operat	SWN Produ	uction Co., LL	C 494512924	051-Marsha	7-Liberty	278-Camerson
Barm Name/Surface Owner:       Charles & Jean Jamison       Public Road Access:       Grapevine Ridge Road         4) Elevation, eurrent ground:       1335'       Elevation, proposed post-construction:       1335'         5) Well Type       (a) Gas       x       Oil       Underground Storage         Other	ij wen operat	01.	<u></u>	and the second s		MI	171
4) Elevation, current ground:       1335'       Elevation, proposed post-construction:       1335'         5) Well Type       (a) Gas       x       Oil       Underground Storage         Other       (b)If Gas       Shallow       x       Deep         Horizontal       x	2) Operator's V	Well Number: Ch	arles Jamison I	MSH 810H Well P	ad Name: Cha	rles Jamiso	n MSH
5) Well Type       (a) Gas       X       Oil       Underground Storage         Other	3) Farm Name/	Surface Owner:	Charles & Jean	Jamison Public R	oad Access: Gr	apevine Ric	lge Road
Other	4) Elevation, ci	urrent ground:	1335'	Elevation, propose	ed post-construct	tion: 1335'	1
(b)If Gas       Shallow       x       Deep         Horizontal       x         6) Existing Pad: Yes or No       Yes         7) Proposed Target Formation(s). Depth(s). Anticipated Thickness and Expected Pressure(s): Iarget Formation-Marcellus. Down-Dip well to the South, Target Top TVD- 7429, Antiopate: Thickness-47, Associated Pressure-4829'         8) Proposed Total Vertical Depth:       7413'         9) Formation at Total Vertical Depth:       26407'         10) Proposed Total Measured Depth:       26407'         11) Proposed Horizontal Leg Length:       17442.67         12) Approximate Fresh Water Strata Depths:       322'         13) Method to Determine Fresh Water Depths:       Salinity Calculations from Charles Jamison MSH 206H logs (API 47-051-02295)         14) Approximate Coal Seam Depths:       1195' Salinity Profile         15) Approximate Coal Seam Depths:       1087'         16) Approximate Depth to Possible Void (coal mine, karst, other):       None that we are aware of.         17) Does Proposed well location contain coal seams       Office of 01 and Gas         directly overlying or adjacent to an active mine?       Yes       X       No         Office of 01 and Gas         (a) If Yes, provide Mine Info:       Name:       McElroy Mine/Marshall County Mine       DEC 1	5) Well Type	(a) Gas X	Oil	Ur	nderground Stora	ige	
Horizontal X         6) Existing Pad: Yes or No       Yes         7) Proposed Target Formation(s). Depth(s). Anticipated Thickness and Expected Pressure(s): Target Formation-Marcellus. Down-Dip well to the South, Target Top TVD: 7352, Target Base TVD: 7429, Antiopate: Thickness: 47, Associated Pressure: 4829'         8) Proposed Total Vertical Depth:       7413'         9) Formation at Total Vertical Depth:       26407'         10) Proposed Total Mensured Depth:       26407'         11) Proposed Horizontal Leg Length:       17442.67         12) Approximate Fresh Water Strata Depths:       322'         13) Method to Determine Fresh Water Depths:       Salinity Calculations from Charles Jamison MSH 206H logs (API 47-051-02295)         14) Approximate Coal Seam Depths:       1195' Salinity Profile         15) Approximate Coal Seam Depths:       1087'         16) Approximate Depth to Possible Void (coal mine, karst, other):       None that we are aware of.         17) Does Proposed well location contain coal seams       Office of Oil and Gas         directly overlying or adjacent to an active mine?       Yes       No         0       Depth:       1060'       DEC 1 3 2021         0       Webpartment of Environmental Protection         0       Pittsburgh       WV Department of Environmental Protection		Other					
6) Existing Pad: Yes or No       Yes         7) Proposed Target Formation(s). Depth(s). Anticipated Thickness and Expected Pressure(s):         Target Formation-Marcellus. Down-Olg well to the South, Target For TVD- 7382, Target Base TVD- 7429, Antiopate: Thickness-47, Associated Pressure-4829'         8) Proposed Total Vertical Depth:       7413'         9) Formation at Total Vertical Depth:       Marcellus         10) Proposed Total Mensured Depth:       26407'         11) Proposed Horizontal Leg Length:       17442.67         12) Approximate Fresh Water Strata Depths:       322'         13) Method to Determine Fresh Water Depths:       Salinity Calculations from Charles Jamison MSH 206H logs (API 47-051-02285)         14) Approximate Coal Seam Depths:       1087'         16) Approximate Depth to Possible Void (coal mine, karst, other):       None that we are aware of.         17) Does Proposed well location contain coal seams directly overlying or adjacent to an active mine?       Yes X       No         (a) If Yes, provide Mine Info:       Name:       McElroy Mine/Marshall County Mine       Office of 0il and Gas         (bett):       2060'       Yes X       No       PECE13 2021         (bett):       1060'       WV Department of Environmental Protection       State Protection		1.7.1		Deep			
7) Proposed Target Formation(s). Depth(s). Anticipated Thickness and Expected Pressure(s): target Formation-Marcellus. Down-Dip well to the Soath, Target Top TVD- 7352', Target Base TVD- 7429', Anticipated Thickness- 47', Associated Pressure- 4829'         8) Proposed Total Vertical Depth:       7413'         9) Formation at Total Vertical Depth:       Marcellus         10) Proposed Total Measured Depth:       26407'         11) Proposed Horizontal Leg Length:       17442.67         12) Approximate Fresh Water Strata Depths:       322'         13) Method to Determine Fresh Water Depths:       Salinity Calculations from Charles Jamison MSH 206H logs (API 47-051-02295)         14) Approximate Saltwater Depths:       1195' Salinity Profile         15) Approximate Coal Seam Depths:       1087'         16) Approximate Depth to Possible Void (coal mine, karst, other):       None that we are aware of.         17) Does Proposed well location contain coal seams       Office of Oil and Gas         (a) If Yes, provide Mine Info:       Name:       McElroy Mine/Marshall County Mine         Depth:       1060'       DEC 1 3 2021'         Pittsburgh       Pittsburgh       WV Department of Environmental Protection							
Target Formation- Marcellus. Down-Dip well to the South, Target Top TVD- 7392, Target Base TVD- 7429, Antropatec Trickmess-47, Associated Pressure-4829         8) Proposed Total Vertical Depth:       7413'         9) Formation at Total Vertical Depth:       26407'         10) Proposed Total Measured Depth:       26407'         11) Proposed Horizontal Leg Length:       17442.67         12) Approximate Fresh Water Strata Depths:       322'         13) Method to Determine Fresh Water Depths:       Salinity Calculations from Charles Jamison MSH 206H logs (API 47-051-02295)         14) Approximate Saltwater Depths:       1195' Salinity Profile         15) Approximate Coal Seam Depths:       1087'         16) Approximate Depth to Possible Void (coal mine, karst, other):       None that we are aware of.         17) Does Proposed well location contain coal seams directly overlying or adjacent to an active mine?       Yes X       No         16) If Yes, provide Mine Info:       Name:       McElroy Mine/Marshall County Mine       Office of Oil and Gas         1060'       1060'       DEC 1 3 2021'       Pittsburgh       WV Department of Environmental Protection							
9) Formation at Total Vertical Depth:       Marcellus         10) Proposed Total Measured Depth:       26407'         11) Proposed Horizontal Leg Length:       17442.67         12) Approximate Fresh Water Strata Depths:       322'         13) Method to Determine Fresh Water Depths:       Salinity Calculations from Charles Jamison MSH 206H logs (API 47-051-02295)         14) Approximate Saltwater Depths:       1195' Salinity Profile         15) Approximate Coal Seam Depths:       1087'         16) Approximate Depth to Possible Void (coal mine, karst, other):       None that we are aware of.         17) Does Proposed well location contain coal seams directly overlying or adjacent to an active mine?       Yes       No         a) If Yes, provide Mine Info:       Name:       McElroy Mine/Marshall County Mine       DEC 1 3 2021         Depth:       060'       WV Department of Environmental Protection         Yes       Yes       WV Department of Environmental Protection	7) Proposed Ta Target Formation-	Irget Formation(s Marcellus, Down-Dip well	). Depth(s). An to the South, Target T	ticipated Thicknes: op TVD- 7382', Target Base	s and Expected I TVD- 7429', Anticipate	ressure(s): c Thickness- 47, 7	Associated Pressure- 4829
9) Formation at Total Vertical Depth:       Marcellus         10) Proposed Total Measured Depth:       26407'         11) Proposed Horizontal Leg Length:       17442.67         12) Approximate Fresh Water Strata Depths:       322'         13) Method to Determine Fresh Water Depths:       Salinity Calculations from Charles Jamison MSH 206H logs (API 47-051-02295)         14) Approximate Saltwater Depths:       1195' Salinity Profile         15) Approximate Coal Seam Depths:       1087'         16) Approximate Depth to Possible Void (coal mine, karst, other):       None that we are aware of.         17) Does Proposed well location contain coal seams directly overlying or adjacent to an active mine?       Yes       No         a) If Yes, provide Mine Info:       Name:       McElroy Mine/Marshall County Mine       DEC 1 3 2021         Depth:       060'       WV Department of Environmental Protection         Yes       Yes       WV Department of Environmental Protection	8) Proposed To	tal Vertical Dept	h: 7413'				
11) Proposed Horizontal Leg Length:       17442.67         12) Approximate Fresh Water Strata Depths:       322'         13) Method to Determine Fresh Water Depths:       Salinity Calculations from Charles Jamison MSH 206H logs (API 47-051-02295)         14) Approximate Saltwater Depths:       1195' Salinity Profile         15) Approximate Coal Seam Depths:       1087'         16) Approximate Depth to Possible Void (coal mine, karst, other):       None that we are aware of.         17) Does Proposed well location contain coal seams directly overlying or adjacent to an active mine?       Yes X       No         (a) If Yes, provide Mine Info:       Name:       McElroy Mine/Marshall County Mine       DEC 1 3 2021'         Depth:       1060'       WV Department of Environmental Protection         WV Department of Seam:       Pittsburgh       WV Department of Environmental Protection				lus			
12) Approximate Fresh Water Strata Depths:       322'         13) Method to Determine Fresh Water Depths:       Salinity Calculations from Charles Jamison MSH 206H logs (API 47-051-02295)         14) Approximate Saltwater Depths:       1195' Salinity Profile         15) Approximate Coal Seam Depths:       1087'         16) Approximate Depth to Possible Void (coal mine, karst, other):       None that we are aware of.         17) Does Proposed well location contain coal seams directly overlying or adjacent to an active mine?       Yes       X       No         (a) If Yes, provide Mine Info:       Name:       McElroy Mine/Marshall County Mine       DEC 1 3 2021         Depth:       Pittsburgh       WV Department of Environmental Protection	10) Proposed T	otal Measured D	epth: 26407'				
13) Method to Determine Fresh Water Depths:       Salinity Calculations from Charles Jamison MSH 206H logs (API 47-051-02295)         14) Approximate Saltwater Depths:       1195' Salinity Profile         15) Approximate Coal Seam Depths:       1087'         16) Approximate Depth to Possible Void (coal mine, karst, other):       None that we are aware of.         17) Does Proposed well location contain coal seams directly overlying or adjacent to an active mine?       Yes       X       No         (a) If Yes, provide Mine Info:       Name:       McElroy Mine/Marshall County Mine       DEC 13 2021         Depth:       1060'       WV Department of Environmental Protection	11) Proposed F	forizontal Leg Le	ngth: 17442	2.67			
14) Approximate Saltwater Depths:       1195' Salinity Profile         15) Approximate Coal Seam Depths:       1087'         16) Approximate Depth to Possible Void (coal mine, karst, other):       None that we are aware of.         17) Does Proposed well location contain coal seams directly overlying or adjacent to an active mine?       Yes       X       No         (a) If Yes, provide Mine Info:       Name:       McElroy Mine/Marshall County Mine       DEC 1 3 2021         Depth:       1060'       WV Department of Environmental Protection         Ves       2       WV Department of Environmental Protection	12) Approxima	ite Fresh Water S	trata Depths:	322'			
14) Approximate Saltwater Depths:       1195' Salinity Profile         15) Approximate Coal Seam Depths:       1087'         16) Approximate Depth to Possible Void (coal mine, karst, other):       None that we are aware of.         17) Does Proposed well location contain coal seams directly overlying or adjacent to an active mine?       Yes       X       No       RECEIVED         (a) If Yes, provide Mine Info:       Name:       McElroy Mine/Marshall County Mine       DEC 1 3 2021         Depth:       1060'       WV Department of Environmental Protection         Ves       Fittsburgh       WV Department of Environmental Protection	13) Method to	Determine Fresh	Water Depths:	Salinity Calculations	from Charles Jamis	son MSH 206H	logs (API 47-051-02295)
16) Approximate Depth to Possible Void (coal mine, karst, other):       None that we are aware of.         17) Does Proposed well location contain coal seams directly overlying or adjacent to an active mine?       Yes ×       No       RECEIVED         (a) If Yes, provide Mine Info:       Name:       McElroy Mine/Marshall County Mine       DEC 13 2021         Depth:       1060'       WV Department of Environmental Protection							
17) Does Proposed well location contain coal seams directly overlying or adjacent to an active mine?       Yes       X       No       RECEIVED         (a) If Yes, provide Mine Info:       Name:       McElroy Mine/Marshall County Mine       Office of Oil and Gas         Depth:       Depth:       1060'       WV Department of Environmental Protectio	15) Approxima	ite Coal Seam De	pths: 1087'				
directly overlying or adjacent to an active mine? Yes X No <u>RECEIVED</u> (a) If Yes, provide Mine Info: Name: McElroy Mine/Marshall County Mine Depth: Depth: 1060' Seam: Pittsburgh WV Department of Environmental Protectio	16) Approxima	ite Depth to Possi	ble Void (coal	mine. karst, other)	None that we	are aware	of.
(a) If Yes, provide Mine Info:     Name:     McElroy Mine/Marshall County Mine       Depth:     Depth:     Depth:       Seam:     Pittsburgh					N	0	RECEIVED
Depth: 1060' UEC 1 3 2021 Seam: Pittsburgh Environmental Protectio	(a) If Ves pr	wide Mine Info:	Name- Mc	Elroy Mine/Marsh	all County Min	е	Office of Oil and Gas
Seam: Pittsburgh WV Department of Environmental Protectio	(a) ii i co, pic	ride mille mill.		the second s			DEC 1 3 2021
			D:+	tsburgh			WV Department of Environmental Protectio
				Irray Energy Corp	oration		

B.S. 10-12-21

Page 1/2 1/2022

APINO. 47- 41705102427

OPERATOR WELL NO. Charas Jaminos MSH 810H

Well Pad Name: Charles Jamison MSH

WW-6B (04/15)

18)

## CASING AND TUBING PROGRAM

ТҮРЕ	Size (in)	<u>New</u> or Used	Grade	Weight per ft. (lb/ft)	FOOTAGE: For Drilling (ft)	INTERVALS: Left in Well (ft)	CEMENT: Fill-up (Cu. Ft.)/CTS
Conductor	20"	New	J-55	94#	126'	126'	CTS
Fresh Water	13 3/8"	New	H-40	48#	390'	390'	426 sx/CTS
Coal	See	Interm	Casing				
Intermediate	9 5/8"	New	J-55	36#	0'	2600'	1440 sx/CTS
Intermediate	9 5/8"	New	J/K-55	40#	2600'	2745'	
Production	6"	New	P-110	24.5#	0	4900'	
Production	5 1/2"	New	P-110 HP	20#	4900'	26407'	Tell 5007 sel 100' incide interneodote

# B.S. 10-20-21

TYPE	Size (in)	<u>Wellbore</u> <u>Diameter (in)</u>	<u>Wall</u> Thickness (in)	Burst Pressure (psi)	Anticipated Max. Internal Pressure (psi)	Cement Type	<u>Cement</u> <u>Yield</u> (cu. ft./k)
Conductor	20"	30"	0.25	2120	81	Class A	1 20/30% Excess
Fresh Water	13 3/8"	17.5"	0.380	2730	633	Class A	1.20/30% Excess
Coal	See	Interm	Casing				
Intermediate	9 5/8"	12 1/4"	0.395	3950	1768	Class A	1 19/40% Excess
Production	5 1/2"	8 3/4"-8 1/2"	0.361	14360	10500	Class A	1.19/5% Excess
Tubing	1111		1.7				
Liners							

## PACKERS

Kind:	
Sizes:	
Depths Set:	
	BECEIVED


Office of Oil and Gas

DEC 1 3 2021

WV Department of Environmental Protection



# Charles Jamison MSH Pad Coal Map



**Underground Mining** 

DEC 1 3 2021

WV Department of Environmental Protection



OPERATOR WELL NO. Charles Jamison MSH 810H Well Pad Name: Charles Jamison MSH

## 19) Describe proposed well work, including the drilling and plugging back of any pilot hole:

Drill and stimulate any potential zones between and including the Benson to Marcellus. \*\*If we should encounter a void place basket above and below void area- balance cement to bottom of void and grout from basket to surface or run external casing packer/cementing stage tool above void interval and perform 2 stage cementing operation dependent upon depth of void. Run casing not less than 20' below void nor more than 75' below void. (\*If freshwater is encountered deeper than anticipated it must be protected, set casing 50' below and cts.)

## 20) Describe fracturing/stimulating methods in detail, including anticipated max pressure and max rate:

Well will be perforated within the target formation and stimulated with a slurry of water, sand, and chemical additives at a high rate. This will be performed in stages with the plug and perf method along the wellbore until the entire lateral has been stimulated within the target formation. All stage plugs are then drilled out and the well is flowed back to surface. In some instances, additional toe prep may be performed by pumping additional water in the toe of the well prior to perforating and pumping Stage 1 to ensure that the toe guns/toe sleeves are fully open prior to pumping stage 1. The well is produced through surface facilities consisting of high pressure production unites, horizontal separation units, water and oil storage tanks. Max press and anticipated max rate- 9000 lbs @ 100 barrels a minute.

21) Total Area to be disturbed, including roads, stockpile area, pits, etc., (acres): 16.54

22) Area to be disturbed for well pad only, less access road (acres): 12.20

23) Describe centralizer placement for each casing string:

All casing strings will be ran with a centralizer at a minimum of 1 per every 3 joints of casing.

24) Describe all cement additives associated with each cement type:

See Attachment \*\*\*

25) Proposed borehole conditioning procedures:

All boreholes will be conditioned with circulation and rotation for a minimum of one bottoms up and continuing until operator is satisfied with borehole conditions.


RECEIVED Office of Oil and Gas

DEC 1 3 2021

WV Department of Environmental Protection

\*Note: Attach additional sheets as needed.







4705102427

			CEIVIENT	ADDITIVES		
INTERVAL	SCHLUMBERGER PRODUCT NAME	BJ PRODUCT NAME	NEXTIER PRODUCT NAME	PRODUCT USE	CHEMICAL NAME	CAS-Number
SURFACE (FRESHWATER)	$\ge$	INTEGRA SEAL	CJ600	LOST CIRC MATERIAL	CELLOPHANE FLAKES	9005-81-6
up to 3%	S001	A-7P	CJ110	ACCELERATOR	CALCIUM CHLORIDE	10043-52-4
COAL PROTECTION	$\ge$	INTEGRA SEAL	CJ600	LOST CIRC MATERIAL	CELLOPHANE FLAKES	9005-81-6
up to 3%	S001	A-7P	CJ110	ACCELERATOR	CALCIUM CHLORIDE	10043-52-4
	D020	BENTONITE	CJ020	EXTENDER	BENTONITE	1302-78-9
	D047	FP 28L	$\ge$	LIQUID ANTIFOAM AGENT	POLYPROPYLENE GLYCOL	25322-69-4
INTERMEDIATE	$\ge$	INTEGRA SEAL	CJ600	LOST CIRC MATERIAL	CELLOPHANE FLAKES	9005-81-6
	CemNet	$\ge$	$\succ$	LOST CIRC MATERIAL	COATED FIBERGLASS FIBERS	PROPRIETARY
	SUGAR	SUGAR	CJ795	CMT RETARDER	SUCROSE	57-50-1
	S001	A-7P	CJ110	ACCELERATOR	CALCIUM CHLORIDE	10043-52-4
	>	> <	CJ111	ACCELERATOR	SODIUM CHLORIDE	7440-23-5
0 ]]	$\geq$	SS-11W	CJ880	SURFACTANT	NONIONIC SURFACTANT	6540-99-4
	D047	FP 28L	$\times$	LIQUID ANTIFOAM AGENT	POLYPROPYLENE GLYCOL	25322-69-4
	$\ge$	$\ge$	CJX157011	SOLID ANTIFOAM AGENT	FULLERS EARTH(ATTAPULGITE)	8031-18-3
	$\ge$	$\boldsymbol{\times}$	CJ540	HP FLUID LOSS ADDITIVE	ALIPHATIC AMIDE POLYMER	PROPRIETARY
PRODUCTION	D255	$\ge$	$\ge$	MED TEMP FLUID LOSS ADDITIVE	POLYACRILIC POLYMER	PROPRIETARY
	> <	> <	CJ213	RETARDER	CHRYSTALLINE SILICA	14808-60-7
	>	FL-66	CJ501	LOW TEMP FLUID LOSS ADD	POWDERED POLYSACCHARIDE	PROPRIETARY
	>	BENTONITE	CJ020	EXTENDER	BENTONITE	1302-78-9
	D208	ASA-301	$\ge$	VISCOSIFIER/ANTI- SETTLING AGENT	REFINED POLYMER/ CHRYSTALLINE SILICA	PROPRIETARY
	D198	R-3		CEMENT RETARDER	LIGNIN	8068-51-6
	SUGAR	SUGAR	CJ795	CEMENT RETARDER	SUCROSE	57-50-1

RECEIVED Office of Oil and Gas

DEC 1 3 2021

WV Department of Environmental Protection

01/21/2022

## Area of Review

1

1

---

-

\_\_\_\_

API	Operator	Status	Latitude	Longitude	Vertical TD	Producing Formation	Producing Zones Not Perforated
051-30178	No Information Advailable	No Information Advailable	No Information Advailable	No Information Advailable	No Information Advailable	No Information Advailable	N/A
4705100426	Consolidated Coal Company	Plugged	39.790731	-80.605316	2217	Big Injun	Big Injun
4705100378	Manufactures Light & Heat Company	Completed	39.791166	-80.603436	N/A	Big Injun	Big Injun
4705100409	Consolidated Coal Company	Plugged	39.796581	-80.609453	2500	Big Injun	Big Injun
051-30282	No Information Advailable	No Information Advailable	No Information Advailable	No Information Advailable	No Information Advailable	No Information Advailable	N/A
051-70457	No Information Advailable	No Information Advailable	No Information Advailable	No Information Advailable	No Information Advailable	No Information Advailable	N/A
051-30084	No Information Advailable	No Information Advailable	No Information Advailable	No Information Advailable	No Information Advailable	No Information Advailable	N/A
051-70458	No Information Advailable	No Information Advailable	No Information Advailable	No Information Advailable	No Information Advailable	No Information Advailable	N/A
4705101065	Consolidated Coal Company	Plugged	39.801366	-80.609267	No Information Advailable	No information Advailable	N/A
4705100971	Consolidated Coal Company	Plugged	39.801366	-80.612275	No Information Advailable	No Information Advailable	N/A
4705101068	Consolidated Coal Company	Completed	39.800931	-80.606823	No Information Advailable	No Information Advailable	N/A
4705100975	Consolidated Coal Company	Plugged	39.800931	-80.606823	No Information Advailable	No Information Advailable	N/A
051-30025	No Information Advailable	No Information Advailable	No Information Advailable	No Information Advailable	No Information Advailable	No Information Advailable	N/A
4705101078	Consolidated Coal Company	Plugged	39.801076	-80.604567	No Information Advailable	No Information Advailable	N/A
051-70462	No Information Advailable	No Information Advailable	No Information Advailable	No Information Advailable	No Information Advailable	No Information Advailable	N/A
4705101007	Consolidated Coal Company	No Information Advailable	N/A				
4705101048	Consolidated Coal Company	Plugged	39.803251	-80.608139	No Information Advailable	No Information Advailable	N/A
051-30184	No Information Advailable	No Information Advailable	No Information Advailable	No Information Advailable	No Information Advailable	No Information Advailable	N/A
4705101016	Consolidated Coal Company	Plugged	39.803251	-80.605507	No Information Advailable	No Information Advailable	N/A
051-30156	No Information Advailable	No Information Advailable	No Information Advailable	No Information Advailable	No Information Advailable	No Information Advailable	Ν/Δ
4705101035	Consolidated Coal Company	Plugged	39.803107	-80.603251	No Information Advailable	No Information Advailable	N/A Office of Cive
051-70460	No Information Advailable	No Information Advailable	No Information Advailable	No Information Advailable	No Information Advailable	No Information Advailable	N/A N/A
051-70459	No Information Advailable	No Information Advailable	No Information Advailable	No Information Advailable	No Information Advailable	No Information Advailable	N/A DEC 132
4705101079	Consolidated Coal Company	Plugged	39.800932	-80.601935	No Information Advailable	No Information Advailable	IN/A -
051-70461	No Information Advailable	No Information Advailable	No Information Advailable	No Information Advailable	No Information Advailable	No Information Advailable	N/A WV Departmen N/A Environmental Prov
051-30340	No Information Advailable	No Information Advailable	No Information Advailable	No Information Advailable	No Information Advailable	No Information Advailable	N/A Environmental Prot
4705101151	Consolidated Coal Company	Plugged	39.805103	-80.602701	No Information Advailable	No Information Advailable	N/A
4705101181	McElroy Coal Company	Plugged	39.804925	-80.600992	No Information Advailable	No Information Advailable	N/A
4705101044	Consolidated Coal Company	Plugged	39.803542	-80.600619	No Information Advailable	No Information Advailable	N/A
4705100627	South Penn Oil	Completed	39.806587	-80.6025	3129	Gordon	Gordon
051-70468	No Information Advailable	No Information Advailable	No Information Advailable	No Information Advailable	No Information Advailable	No Information Advailable	N/A
4705101015	Consolidated Coal Company	Plugged	39.806297	-80.600244	No Information Advailable	No Information Advailable	N/A
051-30031	No Information Advailable	No Information Advailable	No Information Advailable	No Information Advailable	No Information Advailable	No Information Advailable	N/A
4705101008	Consolidated Coal Company	Plugged	39.795277	-80.592158	No Information Advailable	No Information Advailable	N/A
4705100427	Manufactures Light & Heat Company	Plugged	39.794117	-80.593098	2320	Big Injun	Big Injun
4705100386	Manufactures Light & Heat Company	Plugged	39.791651	-80.597985	3266	Big Injun	Greenbrier
4705100143	Columbia Gas Transmission Corp.	Completed	39.791942	-80.595354	2300	Price Fm	Big Injun
4705100428	Consolidated Coal Company	Plugged	39.792812	-80.59291	2190	Big Injun	Big Injun
051-30157	No Information Advailable	No Information Advailable	No Information Advailable	No Information Advailable	No Information Advailable	No Information Advailable	N/A
051-30439	No Information Advailable	No Information Advailable	No Information Advailable	No Information Advailable	No Information Advailable	No Information Advailable	N/A
4705100773	Columbia Gas Transmission Corp.	Plugged	39.793102	-80.588775	2994	Gordon	Gordon
4705100055	Columbia Gas Transmission Corp.	Reassign	39.79285	-80.587528	No Information Advailable	No Information Advailable	N/A
051-30433	No Information Advailable	No Information Advailable	No Information Advailable	No Information Advailable	No Information Advailable	No Information Advailable	N/A
051-30438	No Information Advailable	No Information Advailable	No Information Advailable	No Information Advailable	No Information Advailable	No Information Advailable	N/A

## Area of Review

1

.

API	Operator	Status	Latitude	Longitude	Vertical TD	Producing Formation	Producing Zones Not Perforated
4705100053	Cameron Heat & Light	Completed	39.790296	-80.592722	3143	Fifth	Fifth
4705100098	Columbia Gas Transmission Corp.	Completed	39.787251	-80.597232	1945	Big Injun	Big Injun
4705100375	Manufactures Light & Heat Company	Plugged	39.788701	-80.595917	2220	Big Injun	N/A
4705100429	Manufactures Light & Heat Company	Completed	39.788867	-80.590781	3000	Gordon	Gordon
4705101150	Columbia Gas Transmission Corp.	Plugged	39.79097	-80.587315	2520	Price Fm	Big Injun
4705100430	Manufactures Light & Heat Company	Plugged	39.790297	-80.586331	2412	Big Injun	Big Injun
051-70051	No Information Advailable	No Information Advailable	No Information Advailable	No Information Advailable	No Information Advailable	No Information Advailable	N/A
4705100383	Manufactures Light & Heat Company	Plugged	39.787251	-80.592346	2380	Big Injun	Big Injun
051-30152	No Information Advailable	No Information Advailable	No Information Advailable	No Information Advailable	No Information Advailable	No Information Advailable	N/A
051-30313	No Information Advailable	No Information Advailable	No Information Advailable	No Information Advailable	No Information Advailable	No Information Advailable	N/A
4705100385	Manufactures Light & Heat Company	Plugged	39.788992	-80.582631	No Information Advailable	Big Injun	Big Injun
4705100377	Manufactures Light & Heat Company	Completed	39.786381	-80.584827	2030	Big Injun	Big Injun
051-30410	No Information Advailable	No Information Advailable	No Information Advailable	No Information Advailable	No Information Advailable	No Information Advailable	N/A
4705100374	Manufactures Light & Heat Company	Plugged	39.782611	-80.583512	2999	Big Injun	Big Injun
4705100391	Manufactures Light & Heat Company	Plugged	39.783192	-80.580748	2200	Big Injun	Big Injun
051-70441	No Information Advailable	No Information Advailable	No Information Advailable	No Information Advailable	No Information Advailable	No Information Advailable	N/A
4705100389	Manufactures Light & Heat Company	Plugged	39.784642	-80.577553	2872	Hampshire	Gordon Stray
051-70440	No Information Advailable	No Information Advailable	No Information Advailable	No Information Advailable	No Information Advailable	No Information Advailable	N/A
4705100045	Manufactures Light & Heat Company	Completed	39.782031	-80.580371	2186	Big Injun	Big Injun
4705100781	Consolidated Coal Company	Plugged	39.777681	-80.584639	2364	Big Injun	Big Injun
4705100157	Manufactures Light & Heat Company	Completed	39.775651	-80.588398	3009	Big Injun	Big Injun
4705100042	Patterson, G & A	Completed	39.780726	-80.580183	3014	Fifth	Fifth
051-30456	No Information Advailable	No Information Advailable	No Information Advailable	No Information Advailable	No Information Advailable	No Information Advailable	N/A
051-30277	No Information Advailable	No Information Advailable	No Information Advailable	No Information Advailable	No Information Advailable	No Information Advailable	N/A
4705100044	Manufactures Light & Heat Company	Plugged	39.780872	-80.575672	3250	Fourth	Fourth
4705100043	Patterson, G & A	Completed	39.778696	-80.577926	3141	No Information Advailable	Fifth
051-30280	No Information Advailable	No Information Advailable	No Information Advailable	No Information Advailable	No Information Advailable	No Information Advailable	N/A
051-70439	No Information Advailable	No Information Advailable	No Information Advailable	No Information Advailable	No Information Advailable	No Information Advailable	N/A
051-70437	No Information Advailable	No Information Advailable	No Information Advailable	No Information Advailable	No Information Advailable	No Information Advailable	N/A
4705100016	Manufactures Light & Heat Company	Completed	39.771157	-80.569279	3186	4th Salt Sand	4th Salt Sand
4705100898	CNX Gas Co. LLC	Cancelled	39.771012	-80.562702	No Information Advailable	No Information Advailable	N/A
4705100138	Manufactures Light & Heat Company	Plugged	39.761296	-80.576227	2917	Up Devonian	Up Devonian
4705100083	Manufactures Light & Heat Company	Plugged	39.763036	-80.567585	3238	Up Devonian	Up Devonian
051-70418	No Information Advailable	No Information Advailable	No Information Advailable	No Information Advailable	No Information Advailable	No Information Advailable	N/A
051-70222	No Information Advailable	No Information Advailable	No Information Advailable	No Information Advailable	No Information Advailable	No Information Advailable	N/A
051-70417	No Information Advailable	No Information Advailable	No Information Advailable	No Information Advailable	No Information Advailable	No Information Advailable	N/A
051-30292	No Information Advailable	No Information Advailable	No Information Advailable	No Information Advailable	No Information Advailable	No Information Advailable	N/A
051-30344	No Information Advailable	No Information Advailable	No Information Advailable	No Information Advailable	No Information Advailable	No Information Advailable	N/A
051-70416	No Information Advailable	No Information Advailable	No Information Advailable	No Information Advailable	No Information Advailable	No Information Advailable	N/A
051-30292	No Information Advailable	No Information Advailable	No Information Advailable	No Information Advailable	No Information Advailable	No Information Advailable	N/A
051-70411	No Information Advailable	No Information Advailable	No Information Advailable	No Information Advailable	No Information Advailable	No Information Advailable	N/A
051-30290	No Information Advailable	No Information Advailable	No Information Advailable	No Information Advailable	No Information Advailable	No Information Advailable	N/A
051-30291	No Information Advailable	No Information Advailable	No Information Advailable	No Information Advailable	No Information Advailable	No Information Advailable	N/A
0.01-00201			,				• • •

WW-9 (4/16)

(4/16)	API Number 47 - 051 -
a 0 - 1 /	Operator's Well No, Charles Jamison MSH 810H
STA	TE OF WEST VIRGINIA
DEPARTMENT (	F ENVIRONMENTAL PROTECTION
OF	FICE OF OIL AND GAS
FLUIDS/ CUTTING	3\$ DISPOSAL & RECLAMATION PLAN
Operator Name_SWN Production Co., LLC	OP Code 494512924
Watershed (HUC 10) Maggoty Run	Quadrangle Cameron
Do you anticipate using more than 5,000 bbls of water	to complete the proposed well work? Yes 🗸 No
Will a pit be used? Yes No	
If so, please describe anticipated pit waste:	
Will a synthetic liner be used in the pit? Yes	No 🖌 If so, what ml.?
Proposed Disposal Method For Treated Pit W	astes:
Land Application	
	C Permit Number_ Various Approved Facilities
	orm WW-9 for disposal location) d solidification on site DEC 1 3 2021
Other (Explain recovery and	d solidification on site
Will closed loop system be used? If so, describe: Yes	- See Attachment 3A WV Department of Environmental Protection

Drilling medium anticipated for this well (vertical and horizontal)? Air, freshwater, oil based, etc. Ar drill to KOP, had delived SOBM horis KOP to TD

-If oil based, what type? Synthetic, petroleum, etc. Synthetic Oil Base

Additives to be used in drilling medium? Attachment 3B

Drill cuttings disposal method? Leave in pit, landfill, removed offsite, etc. landfill

-If left in pit and plan to solidify what medium will be used? (cement, lime, sawdust)

-Landfill or offsite name/permit number? Meedowfill SWF- 1032, Short Creek SWF-1034, Carbon Limestone MSWL018781, Wetzel County 1021 Apex Sanitary Landfill Ub-U8438, Brooke Co SWF-1013,

Permittee shall provide written notice to the Office of Oil and Gas of any load of drill cuttings or associated waste rejected at any West Virginia solid waste facility. The notice shall be provided within 24 hours of rejection and the permittee shall also disclose where it was properly disposed.

I certify that I understand and agree to the terms and conditions of the GENERAL WATER POLLUTION PERMIT issued on August 1, 2005, by the Office of Oil and Gas of the West Virginia Department of Environmental Protection. I understand that the provisions of the permit are enforceable by law. Violations of any term or condition of the general permit and/or other applicable law or regulation can lead to enforcement action.

I certify under penalty of law that I have personally examined and am familiar with the information submitted on this application form and all attachments thereto and that, based on my inquiry of those individuals immediately responsible for obtaining the information, I believe that the information is true, accurate, and complete. I am aware that there are significant penalties for submitting false information, including the possibility of fine or imprisonment.

Company Official Signature	OFFICIAL SEAL Notary Public, State Of Const Virginia
Company Official (Typed Name) Brittany Woody	ELIZABETH /
Company Official Title_Senior Regulatory Analyst	Buckhannon, WV 26201 My Commission Expires May 06, 2023
Subscribed and sworn before me this 19th day of October	20 Shannansynsson
augalish & Lay	Notary Public :: Virginia
My commission expires May Ob, 2023	6: Buckson
· · · · · · · · · · · · · · · · · · ·	My Commo 1/21/20222023

Form WW-9

-----

Operator's Well No. Charles Jamison MSH 810H

and the second second

01/21/2022

· .\*\* ----

SWN Production Co., LLC	10.51			2 1211
roposed Revegetation Treatment: Acres Disturbed		Prevegetation pl	1	
Lime to 20 00	prrect to pH			
Fertilizer type 10-20-20				
Fertilizer amount 600/500 Mulch Hay/Straw	lbs/acre			
MulchHay/Straw	Tons/acre			
	Seed Mixtures			
Temporary		Perma	nent	
Seed Type Ibs/acre Attachment 3C		Seed Type	lbs/acre	
faps(s) of road, location, pit and proposed area for rovided). If water from the pit will be land applied.	land application (unles include dimensions (L	s engineered plans includ x W x D) of the pit, and	ling this info have been dimensions (L x W), a	nd area in
laps(s) of road, location, pit and proposed area for rovided). If water from the pit will be land applied, creage, of the land application area, hotocopied section of involved 7.5' topographic sho lan Approved by:	, include dimensions (L eet.	s engineered plans includ x W x D) of the pit. and	ling this info have been dimensions (L x W), a	nd area in
laps(s) of road, location, pit and proposed area for rovided). If water from the pit will be land applied, creage, of the land application area, hotocopied section of involved 7.5' topographic sho lan Approved by:	, include dimensions (L eet.	x W x D) of the pit, and	ling this info have been dimensions (L x W), a	nd area in
laps(s) of road, location, pit and proposed area for rovided). If water from the pit will be land applied. creage, of the land application area, hotocopied section of involved 7.5' topographic sho lan Approved by:	, include dimensions (L eet.	x W x D) of the pit, and	ling this info have been dimensions (L x W), a	nd area in
laps(s) of road, location, pit and proposed area for rovided). If water from the pit will be land applied, creage, of the land application area, hotocopied section of involved 7.5' topographic sho lan Approved by:	, include dimensions (L eet.	x W x D) of the pit, and	ling this info have been dimensions (L x W), a	nd area in
Aaps(s) of road, location, pit and proposed area for rovided). If water from the pit will be land applied, creage, of the land application area, hotocopied section of involved 7.5' topographic sho lan Approved by: Bary Mark	, include dimensions (L eet.	x W x D) of the pit, and	ling this info have been dimensions (L x W), a Off	RECEIVED ce of Oil and C EC 1 3 202
Aaps(s) of road, location, pit and proposed area for rovided). If water from the pit will be land applied, creage, of the land application area, hotocopied section of involved 7.5' topographic sho lan Approved by: Bary Mark	, include dimensions (L eet.	x W x D) of the pit, and	ling this info have been dimensions (L x W), a Off	RECEIVED ce of Oil and (
Attach: Aaps(s) of road, location, pit and proposed area for rovided). If water from the pit will be land applied, creage, of the land application area, Photocopied section of involved 7.5' topographic sho Plan Approved by: Dawy MC 'omments:	, include dimensions (L eet.	x W x D) of the pit, and	ling this info have been dimensions (L x W), a Off	RECEIVED ce of Oil and C EC 1 3 202
Aaps(s) of road, location, pit and proposed area for rovided). If water from the pit will be land applied, creage, of the land application area, thotocopied section of involved 7.5' topographic sho lan Approved by: Bary Markov 'omments:	. include dimensions (L eet.	x W x D) of the pit. and	ling this info have been dimensions (L x W), a Off D Enviro	RECEIVED ce of Oil and C EC 1 3 202
Aaps(s) of road, location, pit and proposed area for rovided). If water from the pit will be land applied, creage, of the land application area, thotocopied section of involved 7.5' topographic sho lan Approved by: Bary Mark	. include dimensions (L eet.	x W x D) of the pit, and	ling this info have been dimensions (L x W), a Off D Enviro	RECEIVED ce of Oil and C EC 1 3 202

## Attachment 3A

## **CLOSED LOOP SYSTEM**

The closed loop system is designed to eliminate the use of reserve pits by providing a higher level of solids control processing and using steel pits for capture of drill cuttings. The cuttings are then processed to achieve landfill requirements before hauling to approved landfills. The liquids are processed to recycle into the active mud system or to transfer to onsite temporary storage as needed.

The closed loop system consists of several sets of a shale gas separator (often called a 'methana'), several banks of solids shakers, high speed centrifuges (1 or 2) used to process the fluid portion of the mud system to remove low gravity solids, low speed centrifuge used for barite recovery in high weight liquid drilling systems, a dewatering system (for air intervals and if freshwater mud systems are in use) used to further clean liquids by flocculation and additional mechanical separation, associated open top tanks for processing liquids and capturing solids for disposal, and transfer pumps to move fluids through the processes. There is an area adjacent to the cuttings tanks (Red Zone) where a track hole is utilized to recover the processed cuttings for loading into containers for hauloff. (See attached schematic of a generic closed loop system layout)

Below are discussions of the processes used when drilling the air interval or liquids interval.

### AIR DRILLING INTERVALS

During air drilling operations, flow from the rig will pass down the flowline to the Shale Gas Separater (sometimes called a methane) where gas and liquids/solids are separated. Gas is sent to the flare scrubber tank and is flared at the flare stack. Solids and fluids pass across a shaker system to separate solids from liquids. Solids pass into the cuttings tanks where they are captured for drying and hauloff to an approved landfill site. Liquids fall into a shaker tank and are collected by a centrifugal pump to be processed by the high speed centrifuge to further separate liquids and solids. Solids are then dumped into the cuttings tank for drying and hauloff. Liquids are further processed to remove additional low gravity solids before being reused or transferred to onsite storage.

## LIQUIDS DRILLING (FRESHWATER, BRINE, SOBM)

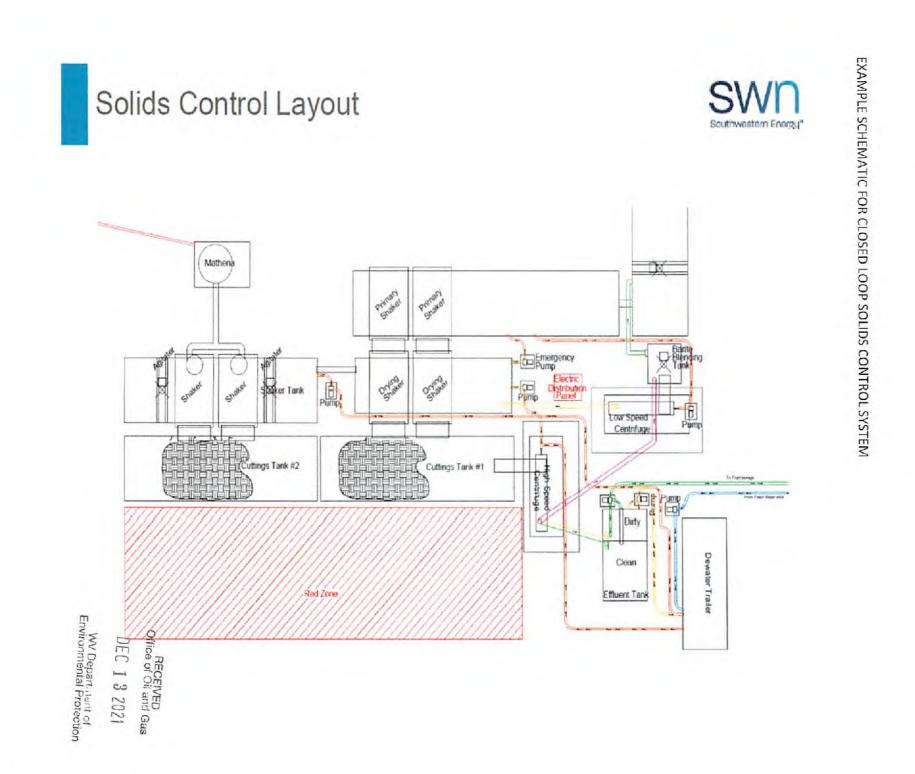
When drilling is converted to liquids drilling, the shale gas separator and associated shaker tank are bypassed, and the liquids system is processed over the primary and drying shaker systems. Cuttings drop into the cuttings tank for additional processing. Any recoverable associated liquids attached to the cutting are recovered out the tank and processed through the low gravity (high speed) and barite recovery centrifuges (low speed) to further remove low gravity solids and to recover barite for reuse in the mud systems.

RECEIVED Office of Oil and Gas •

DEC 1 3 2021

WV Department of Environmental Protection

01/21/2022



## **Attachment 3B**

## **Drilling Mediums**

## Surface/Coal(if present)/Freshwater Intervals:

Air

Freshwater (if needed based on conditions)

Intermediate/Coal (if present):

Air

## **Production Hole:**

Air

Synthetic Oil (Base Fluid for mud system)

Barite

Calcium Chloride

Lime

**Organophilic Bentonite** 

**Primary and Secondary Emulsifiers** 

Gilsonite

**Calcium Carbonate** 

Friction Reducers

Office of Oil and Gas

WV Department of Environmental Protection

Rev. 6/11/2018

## 01/21/2022

			Attachment 3C			
Southwestern Energy"		WVD Seeding	Specification	$\frac{R^{L}}{A} \rightarrow V^{+^{\circ}}$		
To Order S	eed contact Lyndsi Edd	ly Flippo office 570-996-4271 cell 501-20	i9-5451 lyndsi_eddy@swn.com (please allow 7 to 10 c	lays for delivery)		
NON-ORGANIC PROPERTIES			ORGANIC PROPERTIES			
Seed Mixture: ROW Mix	SWN	Supplied	Seed Mixture: SWN Production Organic	Mix SWN Supplied		
Orchardgrass Timothy Annual Ryegrass Brown Top Millet Red Top Medium Red Clover White Clover Birdsfoot Trefoil Rough Bluegrass Apply @ 100lbs per acre April 16th- Oct, 14th		All legumes are innoculated at 5x normal rate Apply @ 200lbs per acre ct. 15th- April 15th PLUS	Organic Timothy Organic Red or White Clover OR Organic Perennial Ryegrass Organic Red or White Clover Apply @ 100lbs per acre April 16th- Oct. 14th Organic Fertilizer @ 200lbs per Acre	50% 50% 50% Apply @ 200lbs per acre Oct. 15th- April 15th Pelletized Lime @ 2 Tons per Acre		
	50lb	s per acre of Winter Wheat	WETLANDS (delineated as jurisdict			
SOIL AMENDMENTS 10-20-20 Fertilizer	**	Anniha @ 500lika man Anna	Seed Mixture: Wetland Mix	SWN Supplied		
Pelletized Lime	A	Apply @ 500lbs per Acre Apply @ 2 Tons per Acre therwise dictated by soil test results	VA Wild Ryegrass Annual Ryegrass Fowl Bluegrass	20% 20% 20%		
Seeding Calculation Information:			Cosmos 'Sensation'	10%		
1452' of 30' ROW/LOD is One Acre 871' of 50' ROW/LOD is One Acre 622' of 70' ROW/LOD is One Acre			Redtop Golden Tickseed Maryland Senna Showy Tickseed	5% 5% 5% 5%		
Synopsis:			Fox Sedge	2.5%		
Every 622 linear feet in a 70' ROW/LOD, bags of fertilizer and (80) 50lb bags of Li Wheat/ac).			Soft Rush Woolgrass Swamp Verbena	2.5% 2.5% 2.5%		
Special Considerations:			Apply @ 25lbs per acre	Apply @ 50lbs per acre		
Landowner Special Considerations including guidance that is not given here. Discuss the beginning of the project to allow time for sp	ese requirements wi	th SWN supervision at the	April 16th- Oct. 14th	Oct. 15th- April 15th		

Rev. 5/22/2018

01/21/2022

# MARCELLUS WELL DRILLING PROCEDURES AND WELL SITE SAFETY PLAN



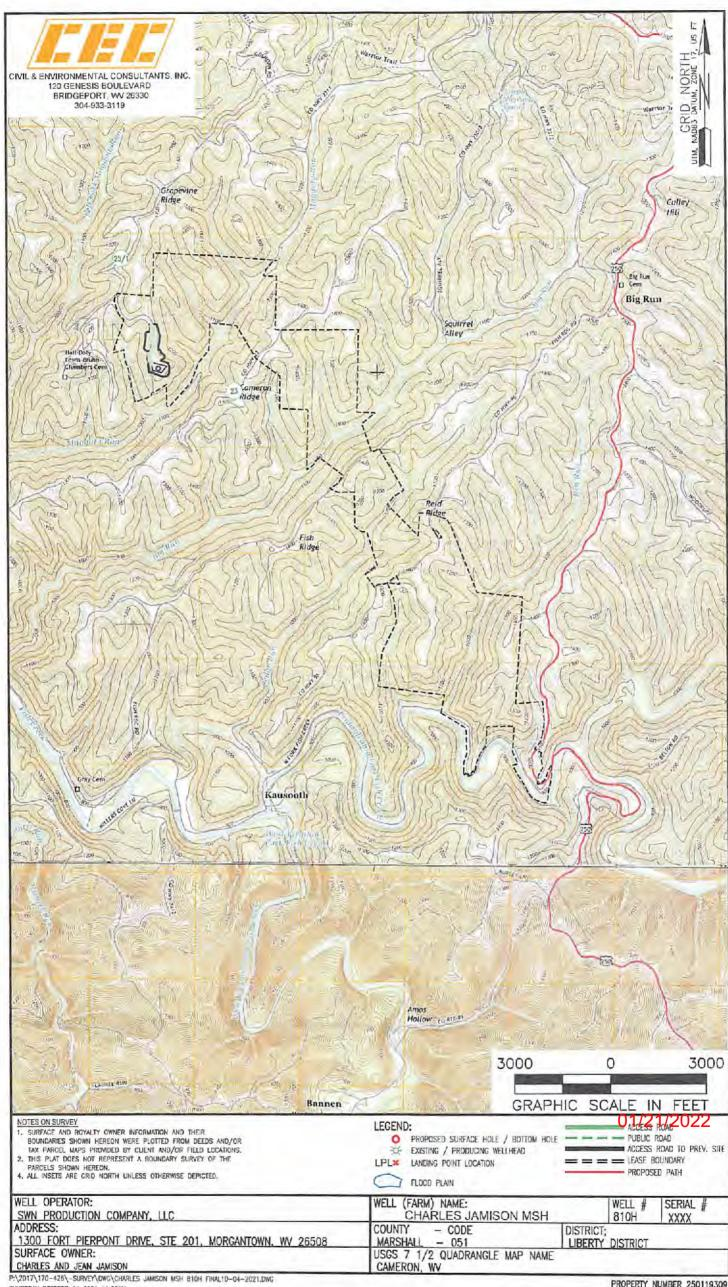
SWN Production Company, LLC 1300 Fort Pierpont Drive, Suite 201 Morgantown, West Virginia 26508

## API NO. 47-XXX-XXXXX WELL NAME: Charles Jamison MSH 810H Cameron QUAD Liberty DISTRICT MARSHALL COUNTY, WEST VIRGINIA

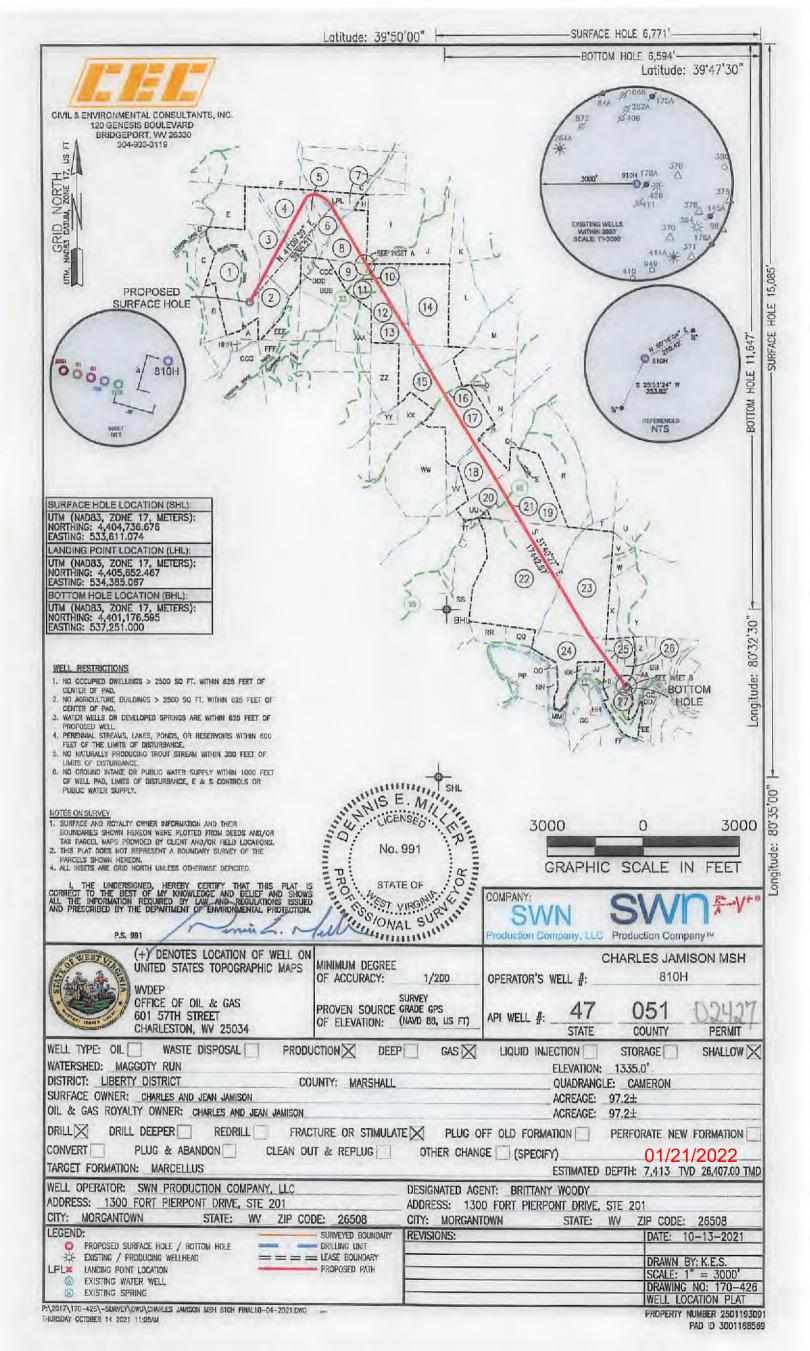
Submitted by:		
Name: Brittany Woody	Date: <u>9/28/2021</u>	
Grittany Moody		
Title: Senior Regulatory Analyst	SWN Production Co., LLC	
Approved by:		
Name:	Date:	
Title:	_	RECEIVED Office of Oil and Gas
Approved by:		DEC 1 3 2021
Name:	Date:	WV Department of Environmental Protection
Title:		

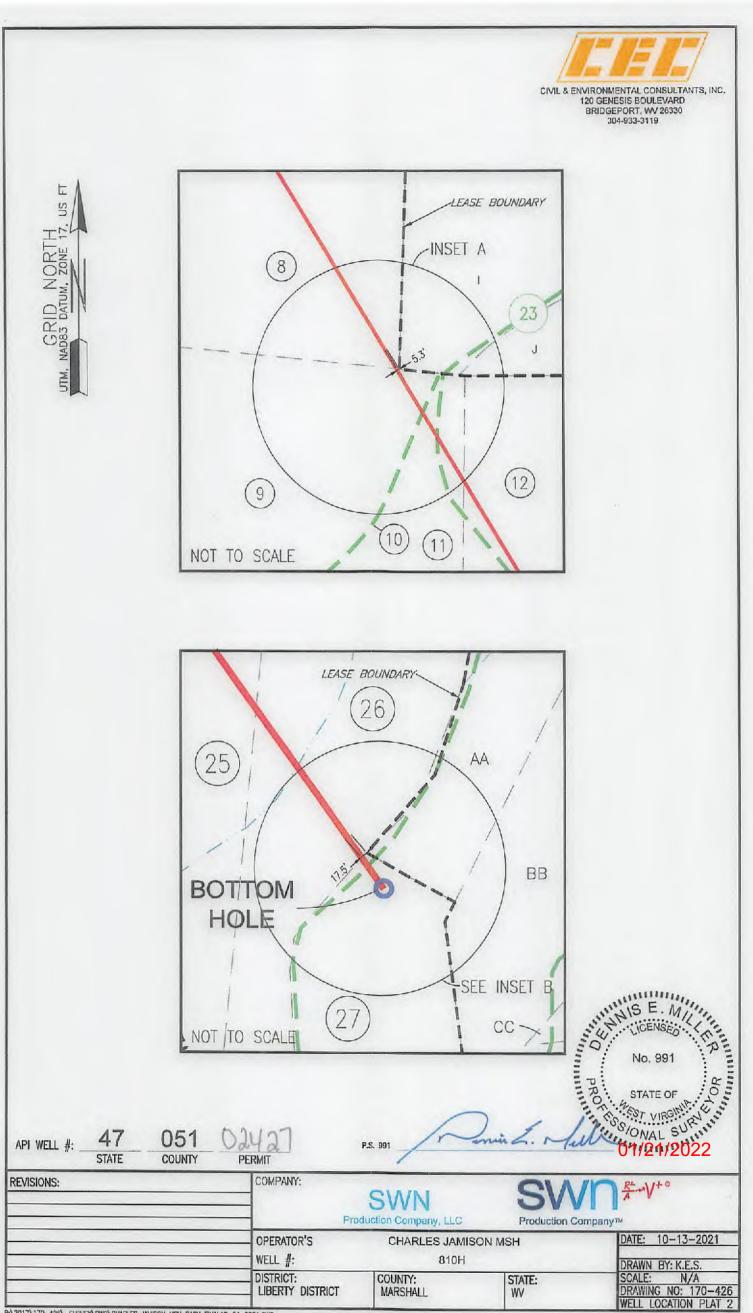
B.S. 10-12-21

SWN PRODUCTION COMPANY, LLC - CONFIDENTIAL



THURSDAY OCTOBER 14 2021 11:D5AM





P:\2017\170-426\-SURVEY\DWG\CHARLES JAMISON MSH 810H FINAL10-04-2021.DWG THURSDAY OCTOBER 14 2021 11:07AM



	WELL BORE TABLE FOR SURFACE OWNE	Participant -
TRACT		TAX PARCEL
1	CHARLES AND JEAN JAMISON	07-007-0005
2	GAIL ZWICK - LIFE	07-007-0012
3	KENNETH WAYNE STEELE REVOCABLE LIVING TRUST AGREEMENT	07-007-0011
4	ANTHONY M. SKRYPEK	07-007-0010
5	ANTHONY M. SKRYPEK	07-006-0004
6	ANTHONY M. SKRYPEK	07-006-0005
7	ANTHONY M. SKRYPEK	07-006-0003
8	CNX LAND, LLC	07-006-0006
9	CNX LAND, LLC	07-005-0009
10	CO. RT. 23 ROW (CAMERON RIDGE ROAD)	
11	MARSHALL COUNTY COAL COMPANY	07-006-0009.1
12	MARVIN AND SHIRLEY BYARD	07-006-0013
13	MARVIN AND SHIRLEY BYARD	07-006-0014
14	CNX LAND, LLC	07-006-0014.1
15	CNX LAND, LLC	07-011-0008
16	FISH RIDGE ROAD ROW	
17	DOUGLAS AND DEANA MCCOMBS	07-011-0007
18	AMANDA MARIE LINDSEY, ANDREW DAVID MCCURDY AND TIMOTHY S. MCCURDY	07-011-0006
19	ELLEN MARIE QUIGLEY AND DIANA MATHEWS	07-011-0017
20	CO. RT. 96 ROW	
21	DIANA LYNN MATHEWS	07-011-0017.3
22	HINKLE FAMILY TRUST	07-015-0001
23	DAVID W. HUMMEL JR. AND MELANIE A. HUMMEL	07-015-0001.1
24	DAVID W. HUMMEL JR. AND MELANIE A. HUMMEL	07-015-0017
25	TREVOR L. NEELY	07-015-0012.1
26	CODY MILLER	07-015-0012
27	CHAD R. AND BETSY J. WILLIAMS	07-015-0010.2

ACT	ADJOINING OWNERS TABLE SURFACE OWNER	TAX PARCEL
A	TIMOTHY R. CAIN	07-007-0006.1
B	TIMOTHY R. CAIN	07-007-0006.2
C	MARSHALL COUNTY COAL RESOURCES INC.	07-007-0006.3
D	MARSHALL COUNTY COAL RESOURCES INC.	07-007-0007
E	KENNETH WAYNE STEELE REVOCABLE LIVING TRUST AGREEMENT	07-007-0008.1
F	JEAN JAMISON	07-007-0009.1
G	ANTHONY M. SKRYPEK	07-006-0002
н	ANTHONY M. SKRYPEK	07-006-0006.1
1	WANDA L. ALLMAN, ET AL	07-006-0015
-		
1	MARKWEST LIBERTY MIDSTREAM AND RESOURCES, LLC.	07-006-0015.1
к	CNX LAND, LLC	07-006-0018
L	BARBARA J. REID AND SANDRA CUMPSTON	07-006-0019
М	DONALD M. QUIGLEY	07-011-0011
	LARRY C. WILLIAMS, ET UX	07-011-0009
N		
0	DOUGLAS AND DEANA MCCOMBS	07-011-0009.1
Ρ	LARRY C. WILLAMS, ET UX	07-011-0007.1
Q	RICKY JAY BERESFORD JR., ET UX	07-011-0015.1
R	DONALD MACK QUIGLEY, ET UX	07-011-0018
S	DONALD M. AND ROBIN QUIGLEY	07-011-0017.2
	DOUGLAS R. AND REBECCA J. MCCOMBS	07-011-0019
T		
U	APPALACHIA MIDSTREAM SERVICES, LLC	07-015-0006
٧	DAVID W. HUMMEL JR. AND MELANIE A. HUMMEL	07-015-0004
W	DAVID W. HUMMEL JR. AND MELANIE A. HUMMEL	07-015-0003
х	DAVID W. HUMMEL JR. AND MELANIE A. HUMMEL	07-015-0002
Y	VERA S. CAIN - LIFE	07-015-0007
Z	CLYDE F. HARRINGTON	07-015-0011
AA	AARON LEE AND BONNIE BARR	07-015-0010.1
88	DONALD T. STUHMER AND KIMBERLY A. SCHMITT	07-015-0010
CC	WEST VIRGINIA DEPARTMENT OF TRANSPORTATION,	07-015-0013
DD	DIVISION OF HIGHWAYS STATE ROAD COMMISSION	07-020-0027.1
EE	VICTOR J. SEIFERT, ET UX	07-020-0027.1
FF	AMMON A. BURLEY, ET UX	07-020-0027
GG	MOUNTAIN VIEW REALTY, LLC.	07-020-0025
HH	MOUNTAIN VIEW REALTY, LLC.	07-015-0014
11	BEAU V. MARTIN AND AMELIA D. YOUNG	07-015-0015.1
JJ	MOUNTAIN VIEW REALTY, LLC.	07-015-0015
KK	MOUNTAIN VIEW REALTY, LLC.	07-015-0016
LL		07-015-0014.1
	JANEEN L. CZOLBA	
MM	WILLIAM H. AND GAIL K. PORTER	07-015-0017.3
NN	WILLIAM H. AND GAIL K. PORTER	07-015-0017.1
00	WILLIAM H. AND GAIL K. PORTER	07-015-0017.2
PP	CYNTHIA ANTILL, JOANNE M. HATZELL, CLAUDE R.	07-020-0023
	STEPHENS, JR. AND EDWARD K. STEPHENS	
QQ	HINKLE FAMILY TRUST	07-015-0019
RR	DANIEL W. DEVER, DAVID S. DEVER, GREGORY T. DEVER,	07-020-0022
	JOHN & DEVER, LAWRENCE & DEVER AND DEBORAH KAY KINCAD	The second second second
SS	ELLEN MARIE QUIGLEY ANDREW MCCURDY, ET UX	07-016-0036
UU	ANDREW DAVID MCCURDY	07-011-0017.1
W	ELLEN MARIE QUIGLEY	07-011-0005
WW	SCOTT C. MARLING AND JESSICA L. PARRY	07-011-0004
XX	CNX LAND, LLC	07-011-0003
YY	CNX LAND, LLC	07-011-0002
ZZ	ROBIN E. AND DONALD QUIGLEY	07-011-0001
AAA	CNX LAND, LLC	07-006-0012
888	CNX LAND, LLC	07-006-0010
CCC	GAIL L. ZWICK - LIFE	07-006-0007
DDD	GAIL L. ZWICK - LIFE	07-005-0008
EEE	GAIL L. ZWICK - LIFE MARSHALL COUNTY COAL RESOURCES INC.	07-007-0014
FFF	JAN CAROL DOBBS, TRUSTEE OF THE G AND JAN	
	DOBBS FAMILY TRUST	2172022
HHH	CHARLES AND JEAN JAMISON	07-007-0013

REVISIONS:	COMPANY:	SWN Production Company, LLC	SN Production C	/n ╬V+° compeny™
	OPERATOR'S WELL #:	CHARLES JAMISON MSH 810H		DATE: 10-13-2021 DRAWN BY: K.E.S.
P:\2017\170-426\-SURVEY\UWG\CHARLES JAMIS	DISTRICT: LIBERTY DISTRICT	COUNTY: MARSHALL	STATE: WV	SCALE: N/A DRAWING NO: 170-426 WELL LOCATION PLAT 2

P:\2017\170-426\-SURVEY\DWG\CHAR THURSDAY DCTOBER 14 2021 11:07AM

47

STATE

API WELL #:

051

COUNTY

0242

PERMIT

## INFORMATION SUPPLIED UNDER WEST VIRGINIA CODE Chapter 22, Article 6A, Section 5(a)(5) IN LIEU OF FILING LEASE(S) AND OTHER CONTINUING CONTRACT(S)

Under the oath required to make the verification on page 1 of this Notice and Application, I depose and say that I am the person who signed the Notice and Application for the Applicant, and that –

- (1) the tract of land is the same tract described in this Application, partly or wholly depicted in the accompanying plat, and described in the Construction and Reclamation Plan;
- (2) the parties and recordation data (if recorded) for lease(s) or other continuing contract(s) by which the Applicant claims the right to extract, produce or market the oil or gas are as follows:

Lease Name or				
Number	Grantor, Lessor, etc.	Grantee, Lessee, etc.	Royalty	Book/Page

See Exhibit

## Acknowledgement of Possible Permitting/Approval In Addition to the Office of Oil and Gas

The permit applicant for the proposed well work addressed in this application hereby acknowledges the possibility of the need for permits and/or approvals from local, state, or federal entities in addition to the DEP, Office of Oil and Gas, including but not limited to the following:

- WV Division of Water and Waste Management
- WV Division of Natural Resources WV Division of Highways
- U.S. Army Corps of Engineers
- U.S. Fish and Wildlife Service
- County Floodplain Coordinator

The applicant further acknowledges that any Office of Oil and Gas permit in no way overrides, replaces, or nullifies the need for other permits/approvals that may be necessary and further affirms that all needed permits/approvals should be acquired from the appropriate authority before the affected activity is initiated.

Well Operator:	SWN Production Company, LLC.
By:	an
lts:	Staff Landman

ract #	Tax Parcel	Lease Number	Lessor	Lessee	Royalty	Book/Page	% Interest Not Lease by Southwestern Production Compar- LLC
1	7-7-6	724513-000	Cora Gosney and H.M. Gosney, her husband; O.L. Bruhn and Nola Bruhn, his wife; Dora W. Wagner,	The Manufacturers Light and Heat Company	12.50%	342/268	0.00%
			widow The Manufacturers Light and Heat Company	Columbia Gas Transmission Corporation		422/204	
			Columbia Gas Transmission Corporation	Columbia Natural Resources, LLC		642/281	
			Columbia Natural Resources, LLC	Chesapeake Appalachia, L.L.C.		650/63	
			Chesapeake Appalachia, LLC	SWN Production Company, ILC		33/110	
2	2 2 1 2	724632-000	Eleanor Reynolds Hinerman and Emmet Hinerman, her husband; Lutie Hicks, single; W. J. Booher and Virginia H. Booher, his wife; Mary Booher Hamilton	The Manufacturers Light and Heat Company	12.50%	342/426	0.00%
2	7-7-12	/24632-000	and A. E. Hamilton, her husband; Jeannette Booher Parker and Curtis E. Parker, her husband; and Sam Booher, Jr. and Helen Booher, his wife	The Manufacturers Light and Heat Company	12.50%		0.00%
			The Manufacturers Light and Heat Company	Columbia Gas Transmission Corporation		422/204	
			Columbia Gas Transmission Corporation	Columbia Natural Resources, LLC		642/281	
			Columbia Natural Resources, LLC	Chesapeake Appalachia, L.L.C.		650/63 33/110	
			Chesapeake Appalachia, LLC	SWN Production Company, LLC			
3	7-7-11	724510-000	Agnes Prendergast, widow	The Manufacturers Light and Heat Company	12.50%	371/10	0.00%
			The Manufacturers Light and Heat Company	Columbia Gas Transmission Corporation		422/204	
			Columbia Gas Transmission Corporation	Columbia Natural Resources, LLC		642/281	
			Columbia Natural Resources, LLC	Chesapeake Appalachia, LLC.		650/63	
			Chesapeake Appalachia, LLC	SWN Production Company, LLC		33/110	
4	7-7-10	724509-000	Ella Welling, widow; and Edna Welling, widow	The Manufacturers Light and Heat Company	12.50%	360/219	0.00%
			The Manufacturers Light and Heat Company	Columbia Gas Transmission Corporation		422/204	
			Columbia Gas Transmission Corporation	Columbia Natural Resources, LLC		642/281	
			Columbia Natural Resources, LLC	Chesapeake Appalachia, LLC		650/63	
			Chesapeake Appalachia, LLC	SWN Production Company, LLC		33/110	
		747598-001	Stone Hill Mineral Holdings, LLC	TH Exploration, LLC	17.00%	894/495	
			TH Exploration, LLC	SWN Production Company, LLC		41/299	
5	7-6-4	724509-000	Ella Welling, widow; and Edna Welling, widow	The Manufacturers Light and Heat Company	12.50%	360/219	0.00%
			The Manufacturers Light and Heat Company	Columbia Gas Transmission Corporation		422/204	
			Columbia Gas Transmission Corporation	Columbia Natural Resources, LLC		642/281	
			Columbia Natural Resources, LLC	Chesapeake Appalachia, LLC		650/63	
			Chesapeake Appalachia, LLC	SWN Production Company, LLC		33/110	
		747598-001	Stone Hill Mineral Holdings, LLC	TH Exploration, LLC	17.00%	894/496	
			TH Exploration, LLC	SWN Production Company, LLC		41/299	
6	7-6-5	724509-000	Ella Welling, widow; and Edna Welling, widow	The Manufacturers Light and Heat Company	12.50%	360/219	0.00%
			The Manufacturers Light and Heat Company	Columbia Gas Transmission Corporation		422/204	
			Columbia Gas Transmission Corporation	Columbia Natural Resources, LLC		642/281	
			Columbia Natural Resources, LLC	Chesapeake Appalachia, LLC		650/63	
			Chesapeake Appalachia, LLC	SWN Production Company, LLC		33/110	
		747598-001	Stone Hill Mineral Holdings, LLC	TH Exploration, LLC	17.00%	894/496	
			TH Exploration, LLC	SWN Production Company, LLC		41/299	
7	7-6-3	724509-000	Ella Welling, widow; and Edna Welling, widow	The Manufacturers Light and Heat Company	12.50%	360/219	0.00%
			The Manufacturers Light and Heat Company	Columbia Gas Transmission Corporation		422/204	
			Columbia Gas Transmission Corporation	Columbia Natural Resources, LLC		642/281	
			Columbia Natural Resources, LLC	Chesapeake Appalachia, LLC		650/63	
			Chesapeake Appalachia, LLC	SWN Production Company, LLC		33/110	
		747598-001	Stone Hill Mineral Holdings, LLC	TH Exploration, LLC	17.00%	894/496	
			TH Exploration, LLC	SWN Production Company, LLC		41/299	
8	7-6-6	724509-000	Ella Welling, widow; and Edna Welling, widow	The Manufacturers Light and Heat Company	12.50%	360/219	0.00%
			The Manufacturers Light and Heat Company	Columbia Gas Transmission Corporation		422/204	
			Columbia Gas Transmission Corporation	Columbia Natural Resources, LLC		642/281	
			Columbia Natural Resources, LLC	Chesapeake Appalachia, LLC		650/63	
			Chesapeake Appalachia, LLC	SWN Production Company, LLC		33/110	
		747598-001	Stone Hill Mineral Holdings, LLC	TH Exploration, LLC	17.00%	894/496	
9	7-6-9	724598-000	TH Exploration, LLC Levi Rush and M.C. Rush, his wife	SWN Production Company, LLC The Carnegie Natural Gas Company	12.50%	41/299 150/426	0.00%
د		/24550400			12.30%		0.00%
			The Carnegie Natural Gas Company	The Manufacturers Light and Heat Company		3/93	
			The Manufacturers Light and Heat Company	Columbia Gas Transmission Corporation		422/204	
	-	FD. Cas	Columbia Gas Transmission Corporation	Columbia Natural Resources, LLC		642/281	
	-ECE	N and	Columbia Natural Resources, LLC	Chesapeake Appalachia, LLC		650/63	
10	N/A CO	NED Gas 1245592 (NL)	Chesapeake Appalachia, LLC Levi Rush and M.C. Rush, his wife The Carnegie Natural Gas Company Office Manufacturers Light and Heat Company Columbia Gas Transmission Corporation Columbia Natural Resources, LLC Chesapeake Appalachia, LLC	SWN Production Company, LLC	12 504	33/110	0.00%
	Office	J. J. TUL		The Carnegie Natural Gas Company	12.50%	150/426	0.00%
	25	I . A	The Carnegie Natural Gas Company	The Manufacturers Light and Heat Company		3/93	
	DEC	mentect	OThe Manufacturers Light and Heat Company	Columbia Gas Transmission Corporation		422/204	
		Departal Provo	Columbia Gas Transmission Corporation	Columbia Natural Resources, LLC		642/281	
	W	menu	Columbia Natural Resources, LLC	Chesapeake Appalachia, LLC		650/63	
		· · ·	Cheraneske Annalschis 11C	SWN Production Company, LLC		33/110	

.

							•
		724629-000	M. E. Davis, widow, Maude Davis for herself, and Maude Davis as Committee for George W. Davis, a	L. L. Howard	12.50%	164/259	
			Lunatic			100/200	
			L L. Howard	The Cameron Heat and Light Company		166/539 196/566	
			The Cameron Heat and Light Company Municipal Gas Company of West Virginia	Municipal Gas Company of West Virginia		196/360	
			Municipal Gas Company of West Virginia The Cameron Heat and Light Company	The Cameron Heat and Light Company Cameron Gas Company		227/260	
			Cameron Gas Company	The Manufacturers Light and Heat Company		351/204	
			The Manufacturers Light and Heat Company	Columbia Gas Transmission Corporation Columbia Natural Resources, LLC		422/204 642/281	
			Columbia Gas Transmission Corporation Columbia Natural Resources, LLC	Chesapeake Appalachia, LLC		650/63	
			Chesapeake Appalachia, LLC	SWN Production Company, LLC		33/110	
11	7-6-9.1	724598-000	Levi Rush and M.C. Rush, his wife	The Carnegie Natural Gas Company	12.50%	150/426	0.00%
			The Carnegie Natural Gas Company	The Manufacturers Light and Heat Company		3/93	
			The Manufacturers Light and Heat Company	Columbia Gas Transmission Corporation		422/204	
			Columbia Gas Transmission Corporation	Columbia Natural Resources, LLC		642/281	
			Columbia Natural Resources, LLC	Chesapeake Appalachia, LLC		650/63	
			Chesapeake Appalachia, LLC	SWN Production Company, LLC		33/110	
		724630 000	M. E. Davis, widow, Maude Davis for herself, and	A   Henred	12.50%	164/259	0.00%
12	7-6-13	724629-000	Maude Davis as Committee for George W. Davis, a Lunatic	L L Howard	12.50%	104/259	0.00%
			L. L. Howard	The Cameron Heat and Light Company		166/539	
			The Cameron Heat and Light Company	Municipal Gas Company of West Virginia		196/566	:
			Municipal Gas Company of West Virginia	The Cameron Heat and Light Company		195/360	
			The Cameron Heat and Light Company	Cameron Gas Company		227/260	
			Cameron Gas Company	The Manufacturers Light and Heat Company		351/204	
			The Manufacturers Light and Heat Company	Columbia Gas Transmission Corporation		422/204	
			Columbia Gas Transmission Corporation	Columbia Natural Resources, LLC		642/281	
			Columbia Natural Resources, LLC	Chesapeake Appalachia, LLC		650/63	
			Chesapeake Appalachia, LLC	SWN Production Company, LLC		33/110	
13	7-6-14	724629-000	M. E. Davis, widow, Maude Davis for herself, and Maude Davis as Committee for George W. Davis, a	L. L. Howard	12.50%	164/259	0.00%
			Lunatic	<b>T</b> . <b>C</b>		100/230	
			L. L. Howard The Cameron Kest and Light Company	The Cameron Heat and Light Company		166/539 196/566	
			The Cameron Heat and Light Company Municipal Gas Company of West Virginia	Municipal Gas Company of West Virginia The Cameron Heat and Light Company		195/360	
			The Cameron Heat and Light Company	Cameron Gas Company		227/260	
			Cameron Gas Company	The Manufacturers Light and Heat Company		351/204	
						-	
			The Manufacturers Light and Heat Company Columbia Gas Transmission Corporation	Columbia Gas Transmission Corporation Columbia Natural Resources, LLC		422/204 642/281	
			Columbia Natural Resources, LLC	Chesapeake Appaiachia, LLC		650/63	
			Chesapeake Appalachia, LLC	SWN Production Company, LLC		33/110	
			M. E. Davis, widow, Maude Davis for herself, and				
14	7-6-14.1	724629-000	Maude Davis as Committee for George W. Davis, a Lunatic	L L Howard	12.50%	164/259	0.00%
			L. L. Howard	The Cameron Heat and Light Company		166/539	
			The Cameron Heat and Light Company	Municipal Gas Company of West Virginia		196/566 .	
			Municipal Gas Company of West Virginia	The Cameron Heat and Light Company		195/360	
			The Cameron Heat and Light Company	Cameron Gas Company		227/260	
			Cameron Gas Company	The Manufacturers Light and Heat Company		351/204	
			The Manufacturers Light and Heat Company	Columbia Gas Transmission Corporation		422/204	
			Columbia Gas Transmission Corporation	Columbia Natural Resources, LLC		642/281	
			Columbia Natural Resources, LLC	Chesapeake Appzlachia, LLC		650/63	
			Chesapeake Appalachia, LLC	SWN Production Company, LLC		33/110	
15	7-11-8	724373-000	W. C. Fish and Ruth J. Fish, his and wife	The Wheeling Natural Gas Company	12.50%	140/305	0.00%
			The Wheeling Natural Gas Company	The Manufacturers Light and Heat Company		148/389	
						422/204	
			The Manufacturers Light and Heat Company	Columbia Gas Transmission Corporation			
			Columbia Gas Transmission Corporation	Columbia Natural Resources, LLC		642/281	
			Columbia Gas Transmission Corporation Columbia Natural Resources, LLC	Columbia Natural Resources, LLC Chesapeake Appalachia, L.L.C.		642/281 650/63	
		734372.000	Columbia Gas Transmission Corporation Columbia Natural Resources, LLC Chesapeake Appalachia, LLC	Columbia Natural Resources, LLC Chesapeake Appalachia, LLC SWN Production Company, LLC	12500	642/281 650/63 33/110	0.00%
16	N/A	724373-000	Columbia Gas Transmission Corporation Columbia Natural Resources, LLC Chesapeake Appalachia, LLC W. C. Fish and Ruth J. Fish, his and wife	Columbia Natural Resources, LLC Chesapeake Appalachia, LLC. SWN Production Company, LLC The Wheeling Natural Gas Company	12.50%	642/281 650/63 33/110 140/305	0.00%
16	N/A	724373-000	Columbia Gas Transmission Corporation Columbia Natural Resources, LLC Chesapeake Appalachia, LLC W. C. Fish and Ruth J. Fish, his and wife The Wheeling Natural Gas Company	Columbia Natural Resources, LLC Chesapeake Appalachia, L.L.C SWN Production Company, LLC The Wheeling Natural Gas Company The Manufacturers Light and Heat Company	12.50%	642/281 650/63 33/110 140/305 148/389	0.00%
16	N/A	724373-000	Columbia Gas Transmission Corporation Columbia Natural Resources, LLC Chesapeake Appalachia, LLC W. C. Fish and Ruth J. Fish, his and wife The Wheeling Natural Gas Company The Manufacturers Light and Heat Company	Columbia Natural Resources, LLC Chesapeake Appalachia, LLC. SWN Production Company, LLC The Wheeling Natural Gas Company The Manufacturers Light and Heat Company Columbia Gas Transmission Corporation	12.50%	642/281 650/63 33/110 140/305 148/389 422/204	0.00%
16	N/A	724373-000	Columbia Gas Transmission Corporation Columbia Natural Resources, LLC Chesapeake Appalachia, LLC W. C. Fish and Ruth J. Fish, his and wife The Wheeling Natural Gas Company The Manufacturers Light and Heat Company Columbia Gas Transmission Corporation	Columbia Natural Resources, LLC Chesapeake Appalachia, L.L.C. SWN Production Company, LLC The Wheeling Natural Gas Company The Manufacturers Light and Heat Company Columbia Gas Transmission Corporation Columbia Natural Resources, LLC	12.50%	642/281 650/63 33/110 140/305 148/389 422/204 642/281	0.00%
16	N/A	724373-000	Columbia Gas Transmission Corporation Columbia Natural Resources, LLC Chesapeake Appalachia, LLC W. C. Fish and Ruth J. Fish, his and wife The Wheeling Natural Gas Company The Manufacturers Light and Heat Company	Columbia Natural Resources, LLC Chesapeake Appalachia, LLC. SWN Production Company, LLC The Wheeling Natural Gas Company The Manufacturers Light and Heat Company Columbia Gas Transmission Corporation	12.50%	642/281 650/63 33/110 140/305 148/389 422/204	0.00%
16	N/A	724373-000	Columbia Gas Transmission Corporation Columbia Natural Resources, LLC Chesapeake Appalachia, LLC W. C. Fish and Ruth J. Fish, his and wife The Wheeling Natural Gas Company The Manufacturers Light and Heat Company Columbia Gas Transmission Corporation Columbia Natural Resources, LLC Chesapeake Appalachia, LLC	Columbia Natural Resources, LLC Chesapeake Appalachia, LLC. SWN Production Company, LLC The Wheeling Natural Gas Company The Manufacturers Light and Heat Company Columbia Gas Transmission Corporation Columbia Natural Resources, LLC Chesapeake Appalachia, LLC.	12.50%	642/281 650/63 33/110 140/305 148/389 422/204 642/281 650/63	0.00%
16	N/A	724373-000	Columbia Gas Transmission Corporation Columbia Natural Resources, LLC Chesspeake Appalachia, LLC W. C. Fish and Ruth J. Fish, his and wife The Wheeling Natural Gas Company The Manufacturers Light and Heat Company Columbia Gas Transmission Corporation Columbia Natural Resources, LLC Chesapeake Appalachia, LLC Evanna Clouston Bennigton, widow; Sarah E. Carson, widow; Brtha Wise and Clarence H. Wise, her	Columbia Natural Resources, LLC Chesapeake Appalachia, LLC. SWN Production Company, LLC The Wheeling Natural Gas Company The Manufacturers Light and Heat Company Columbia Gas Transmission Corporation Columbia Natural Resources, LLC Chesapeake Appalachia, LLC.	12.50%	642/281 650/63 33/110 140/305 148/389 422/204 642/281 650/63	0.00%
	N/A	724373-000 724616-000	Columbia Gas Transmission Corporation Columbia Natural Resources, LLC Chesapeake Appalachia, LLC W. C. Fish and Ruth J. Fish, his and wife The Wheeling Natural Gas Company The Manufacturers Light and Heat Company Columbia Gas Transmission Corporation Columbia Natural Resources, LLC Chesapeake Appalachia, LLC Evanna Clouston Bennigton, widow; Sarah E. Carson, widow; Brtha Wise and Clarence H. Wise, her husband; Winnie Robinson and Frank Robinson, her husband; Touris L. Nuss, widow; Mary Varden, widow Alan Williams and Betty Williams, his wife; Robert A.	Columbia Natural Resources, LLC Chesapeake Appalachia, LLC. SWN Production Company, LLC The Wheeling Natural Gas Company The Manufacturers Light and Heat Company Columbia Gas Transmission Corporation Columbia Natural Resources, LLC Chesapeake Appalachia, LLC SWN Production Company, LLC	12.50%	642/281 650/63 33/110 140/305 148/389 422/204 642/281 650/63	0.00%
16	N/A		Columbia Gas Transmission Corporation Columbia Natural Resources, LLC Chesapeake Appalachia, LLC W. C. Fish and Ruth J. Fish, his and wife The Wheeling Natural Gas Company The Manufacturers Light and Heat Company Columbia Gas Transmission Corporation Columbia Natural Resources, LLC Chesapeake Appalachia, LLC Evanna Clouston Bennigton, widow; Sarah E. Carson, widow; Brtha Wise and Clarence H. Wise, her husband; Winnie Robinson and Frank Robinson, her husband; Touris L. Nuss, widow; Mary Varden, widow Alan Williams and Betty Williams, his wife; Robert A. Williams, single	Columbia Natural Resources, LLC Chesapeake Appalachia, LL.C. <u>SWN Production Company, LLC</u> The Wheeling Natural Gas Company The Manufacturers Light and Heat Company Columbia Gas Transmission Corporation Columbia Natural Resources, LLC Chesapeake Appalachia, LL.C. SWN Production Company, LLC		642/281 650/63 33/110 140/305 148/389 422/204 642/281 650/63 33/110 326/461	0.00%
16	N/A		Columbia Gas Transmission Corporation Columbia Natural Resources, LLC Chesapeake Appalachia, LLC W. C. Fish and Ruth J. Fish, his and wife The Wheeling Natural Gas Company The Manufacturers Light and Heat Company Columbia Gas Transmission Corporation Columbia Natural Resources, LLC Chesapeake Appalachia, LLC Evanna Clouston Bennigton, widow; Sarah E. Carson, widow; Brtha Wise and Clarence H. Wise, her husband; Winnie Robinson and Frank Robinson, her husband; Winnie Robinson and Frank Robinson, her husband; Touris L. Nuss, widow; Mary Varden, widow Alan Williams and Betty Williams, his wife; Robert A. Williams, single The Manufacturers Light and Heat Company	Columbia Natural Resources, LLC Chesapeake Appalachia, LLC. SWN Production Company, LLC The Wheeling Natural Gas Company The Manufacturers Light and Heat Company Columbia Gas Transmission Corporation Columbia Natural Resources, LLC Chesapeake Appalachia, LLC SWN Production Company, LLC The Manufacturers Light and Heat Company Columbia Gas Transmission Corporation		642/281 650/63 33/110 140/305 148/389 422/204 642/281 650/63 33/110 326/461	0.00%
16	N/A		Columbia Gas Transmission Corporation Columbia Natural Resources, LLC Chesapeake Appalachia, LLC W. C. Fish and Ruth J. Fish, his and wife The Wheeling Natural Gas Company The Manufacturers Light and Heat Company Columbia Gas Transmission Corporation Columbia Natural Resources, LLC Chesapeake Appalachia, LLC Evanna Clouston Bennigton, widow; Sarah E. Carson, widow; Brtha Wise and Clarence H. Wise, her husband; Winnie Robinson and Frank Robinson, her husband; Touris L. Nuss, widow; Mary Varden, widow Alan Williams and Betty Williams, his wife; Robert A. Williams, single The Manufacturers Light and Heat Company Columbia Gas Transmission Corporation	Columbia Natural Resources, LLC Chesapeake Appalachia, LLC. SWN Production Company, LLC The Wheeling Natural Gas Company The Manufacturers Light and Heat Company Columbia Gas Transmission Corporation Columbia Natural Resources, LLC Chesapeake Appalachia, LLC. SWN Production Company, LLC The Manufacturers Light and Heat Company Columbia Gas Transmission Corporation Columbia Gas Transmission Corporation		642/281 650/63 33/110 140/305 148/389 422/204 642/281 650/63 33/110 326/461 422/204 642/281	0.00%
16	N/A		Columbia Gas Transmission Corporation Columbia Natural Resources, LLC Chesapeake Appalachia, LLC W. C. Fish and Ruth J. Fish, his and wife The Wheeling Natural Gas Company The Manufacturers Light and Heat Company Columbia Gas Transmission Corporation Columbia Natural Resources, LLC Chesapeake Appalachia, LLC Evanna Clouston Bennigton, widow; Sarah E. Carson, widow; Brtha Wise and Clarence H. Wise, her husband; Winnie Robinson and Frank Robinson, her husband; Winnie Robinson and Frank Robinson, her husband; Touris L. Nuss, widow; Mary Varden, widow Alan Williams and Betty Williams, his wife; Robert A. Williams, single The Manufacturers Light and Heat Company	Columbia Natural Resources, LLC Chesapeake Appalachia, LLC. SWN Production Company, LLC The Wheeling Natural Gas Company The Manufacturers Light and Heat Company Columbia Gas Transmission Corporation Columbia Natural Resources, LLC Chesapeake Appalachia, LLC SWN Production Company, LLC The Manufacturers Light and Heat Company Columbia Gas Transmission Corporation		642/281 650/63 33/110 140/305 148/389 422/204 642/281 650/63 33/110 326/461	0.00%

			Evanna Clouston Bennigton, widow; Sarah E. Carson,				
			widow; Brtha Wise and Clarence H. Wise, her				
17	7-11-7	724616-000	husband; Winnie Robinson and Frank Robinson, her	The Manufacturers Light and Heat Company	12.50%	326/461	0.00%
			husband; Touris L. Nuss, widow; Mary Varden, widow Alan Williams and Betty Williams, his wife; Robert A.	, <u> </u>			
			Williams, single				
			The Manufacturers Light and Heat Company	Columbia Gas Transmission Corporation		422/204	
			Columbia Gas Transmission Corporation	Columbia Natural Resources, LLC		642/281	
			Columbia Natural Resources, LLC	Chesapcake Appalachia, L.L.C.		650/63	
			Chesapeake Appalachia, UC	SWN Production Company, LLC		33/110	
18	7-11-6	724356-000	Frank Quigley and Catharine Quigley, his wife	T. L. Davis	12.50%	132/551	0.00%
			T. L. Davis	The Wheeling Natural Gas Company		150/56	
			The Wheeling Natural Gas Company	The Manufacturers Light and Heat Company		148/389	
			The Manufacturers Light and Heat Company Columbia Gas Transmission Corporation	Columbia Gas Transmission Corporation Columbia Natural Resources, LLC		422/204 642/281	
			Columbia Natural Resources, LLC	Chesapeake Appalachia, L.L.C.		650/63	
			Chesapeake Appalachia, LLC	SWN Production Company, LLC		33/110	
19	7-11-17	724380-000	J. P. Reid and Mary C. Reid, his wife; and L. F. Wilhelm		12.50%	147/449	0.00%
		124300 000	and Jennie Wilhelm, his wife	The manufacturers agin and their company	11.50%	147,442	0.0070
			The Wheeling Natural Gas Company	The Manufacturers Light and Heat Company		148/389	
			The Manufacturers Light and Heat Company	Columbia Gas Transmission Corporation		422/204	
			Columbia Gas Transmission Corporation	Columbia Natural Resources, LLC		642/281	
			Columbia Natural Resources, LLC	Chesapeake Appalachia, LLC.		650/63	
			Chesapeake Appaiachia, LLC	SWN Production Company, LLC		33/110	
20	N/A	724380-000	J. P. Reid and Mary C. Reid, his wife; and L. F. Wilhelm and Jennie Wilhelm, his wife	The Manufacturers Light and Heat Company	12.50%	147/449	0.00%
			The Wheeling Natural Gas Company	The Manufacturers Light and Heat Company		148/389	
			The Manufacturers Light and Heat Company Columbia Gas Transmission Corporation	Columbia Gas Transmission Corporation Columbia Natural Resources, LLC		422/204 642/281	
			Columbia Natural Resources, LLC	Chesapeake Appalachia, LLC.		650/63	
			Chesapeake Appalachia, LLC	SWN Production Company, LLC		33/110	
21	7-11-17.3	724380-000	J. P. Reid and Mary C. Reid, his wife; and L. F. Wilhelm		12.50%	147/449	0.00%
	/-11-17.5	724300 000	and Jennie Wilhelm, his wife	the manufacturers light and reat company	12.30%	14//445	0.0074
	•		The Wheeling Natural Gas Company	The Manufacturers Light and Heat Company		148/389	
			The Manufacturers Light and Heat Company	Columbia Gas Transmission Corporation		422/204	
			Columbia Gas Transmission Corporation	Columbia Natural Resources, LLC		642/281	
			Columbia Natural Resources, LLC	Chesapeake Appalachia, LL.C.		650/63	
			Chesapezke Appzlachia, LLC	SWN Production Company, LLC		33/110	
22	7-15-1	744485-000	William Hinkle and Sarah E. Hinkle, his wife	The Wheeling Natural Gas Company	12.50%	130/245	0.00%
			The Wheeling Natural Gas Company	The Manufacturers Light and Heat Company		148/389	
			The Manufacturers Light and Heat Company	Columbia Gas Transmission Corporation		422/204	
			Columbia Gas Transmission Corporation	Columbia Natural Resources, LLC		642/281	
			Columbia Natural Resources, LLC	Chesapeake Appalachia, L.L.C.		650/63	
			Chesapeake Appalachia, LLC	SWN Production Company, LLC		33/110	
			W.H. Hinkle and Leona Hinkle, his wife; R.C.				
			Hinkle and Edna Hinkle, his wife; S.F. Hinkle				
23	p/o 7-15-1.1	734197-000	and Nora Hinkle, his wife; Carl P. Hinkle and	The Manufacturers Light and Heat Company	12.50%	187/471	0.00%
			Mabei Hinkle, his wife; Margaret McCutcheon and J. Mack McCutcheon, her husband; and				
			Mary Shepherd and J.R. Shepherd, her husband				
			The Manufactures lists and these formation	Columbia Gas Tassantation C			
			The Manufacturers Light and Heat Company Columbia Gas Transmission Corporation	Columbia Gas Transmission Corporation		422/204	
				Columbia Natural Resources, LLC Chesapcake Appalachia, L.L.C.		537/518 650/63	
			Columbia Natural Resources. LLC				
			Columbia Natural Resources, LLC Chesapeake Appalachia, LLC			33/110	
			Columbia Natural Resources, LLC Chesapeake Appalachia, LLC	SWN Production Company, LLC		33/110	
			Chesapeake Appalachia, LLC W.H. Hinkle and Leona Hinkle, his wife; R.C.			33/110	
			Chesapeake Appalachia, LLC W.H. Hinkle and Leona Kinkle, his wife; R.C. Hinkle and Edna Hinkle, his wife; S.F. Hinkle	SWN Production Company, LLC		33/110	
	p/o 7-15-1.1	734197-000	Chesapeake Appalachia, LLC W.H. Hinkle and Leona Hinkle, his wife; R.C.		12.50%	33/110	0.00%
	p/o 7-15-1.1	734197-000	Chesapeake Appalachia, LLC W.H. Hinkle and Leona Hinkle, his wife; R.C. Hinkle and Edna Hinkle, his wife; S.F. Hinkle and Nora Hinkle, his wife; Carl P. Hinkle and Mabel Hinkle, his wife; Margaret McCutcheon and J. Mack McCutcheon, her husband; and	SWN Production Company, LLC	12.50%		0.00%
	p/o 7-15-1.1	734197-000	Chesapeake Appalachia, LLC W.H. Hinkle and Leona Hinkle, his wife; R.C. Hinkle and Edna Hinkle, his wife; S.F. Hinkle and Mora Hinkle, his wife; Carl P. Hinkle and Mabel Hinkle, his wife; Margaret McCutcheon	SWN Production Company, LLC	12.50%		0.00%
	p/o 7-15-1.1	734197-000	Chesapeake Appalachia, LLC W.H. Hinkle and Leona Hinkle, his wife; R.C. Hinkle and Edna Hinkle, his wife; S.F. Hinkle and Nora Hinkle, his wife; Carl P. Hinkle and Mabel Hinkle, his wife; Margaret McCutcheon and J. Mack McCutcheon, her husband; and	SWN Production Company, LLC	12.50%		0.00%
	p/o 7-15-1.1	734197-000	Chesapeake Appalachia, LLC W.H. Hinkle and Leona Kinkle, his wife; R.C. Hinkle and Edna Hinkle, his wife; S.F. Hinkle and Nora Hinkle, his wife; Carl P. Hinkle and Mabel Hinkle, his wife; Margaret McCutcheon and J. Mack McCutcheon, her husband; and Mary Shepherd and J.R. Shepherd, her husband	SWN Production Company, LLC	12.50%	187/471	0.00%
	p/o 7-15-1.1	734197-000	Chesapeake Appalachia, LLC W.H. Hinkle and Leona Hinkle, his wife; R.C. Hinkle and Edna Hinkle, his wife; S.F. Hinkle and Nora Hinkle, his wife; Carl P. Hinkle and Mabel Hinkle, his wife; Margaret McCutcheon and J. Mack McCutcheon, her husband; and Mary Shepherd and J.R. Shepherd, her husband The Manufacturers Light and Heat Company Columbia Gas <sup>3</sup> Transmission Corporation Columbia Natural Resources, LLC	SWN Production Company, LLC The Manufacturers Light and Heat Company Columbia Gas Transmission Corporation	12.50%	187/471 422/204	0.00%
	p/o 7-15-1.1	734197-000	Chesapeake Appalachia, LLC W.H. Hinkle and Leona Hinkle, his wife; R.C. Hinkle and Edna Hinkle, his wife; S.F. Hinkle and Nora Hinkle, his wife; Carl P. Hinkle and Mabel Hinkle, his wife; Margaret McCutcheon and J. Mack McCutcheon, her husband; and Mary Shepherd and J.R. Shepherd, her husband The Manufacturers Light and Heat Company Columbia Gas Transmission Corporation	SWN Production Company, LLC The Manufacturers Light and Heat Company Columbia Gas Transmission Corporation Columbia Natural Resources, LLC	12.50%	187/471 422/204 537/518	0.00%
24	p/o 7-15-1.1 7-15-17	734197-000 724399-000	Chesapeake Appalachia, LLC W.H. Hinkle and Leona Hinkle, his wife; R.C. Hinkle and Edna Hinkle, his wife; S.F. Hinkle and Nora Hinkle, his wife; Carl P. Hinkle and Mabel Hinkle, his wife; Margaret McCutcheon and J. Mack McCutcheon, her husband; and Mary Shepherd and J.R. Shepherd, her husband The Manufacturers Light and Heat Company Columbia Gas <sup>3</sup> Transmission Corporation Columbia Natural Resources, LLC	SWN Production Company, LLC The Manufacturers Light and Heat Company Columbia Gas Transmission Corporation Columbia Natural Resources, LLC Chesapeake Appalachia, LLC.	12.50%	187/471 422/204 537/518 650/63	0.00%
24			Chesapeake Appalachia, LLC W.H. Hinkle and Leona Kinkle, his wife; R.C. Hinkle and Edna Hinkle, his wife; S.F. Hinkle and Nora Hinkle, his wife; Carl P. Hinkle and Mabel Hinkle, his wife; Margaret McCutcheon and J. Mack McCutcheon, her husband; and Mary Shepherd and J.R. Shepherd, her husband The Manufacturers Light and Heat Company Columbia Gas Transmission Corporation Columbia Natural Resources, LLC Chesapeake Appalachia, LLC	SWN Production Company, LLC The Manufacturers Light and Heat Company Columbia Gas Transmission Corporation Columbia Natural Resources, LLC Chesapeake Appalachia, LLC. SWN Production Company, LLC		187/471 422/204 537/518 650/63 33/110 326/519	
24			Chesapeake Appalachia, LLC W.H. Hinkle and Leona Kinkle, his wife; R.C. Hinkle and Edna Hinkle, his wife; S.F. Hinkle and Nora Hinkle, his wife; Carl P. Hinkle and Mabel Hinkle, his wife; Margaret McCutcheon and J. Mack McCutcheon, her husband; and Mary Shepherd and J.R. Shepherd, her husband The Manufacturers Light and Heat Company Columbia Gas Transmission Corporation Columbia Natural Resources, LLC Chesapeake Appalachia, LLC Sadie M. Spragg, widow	SWN Production Company, LLC The Manufacturers Light and Heat Company Columbia Gas Transmission Corporation Columbia Natural Resources, LLC Chesapeake Appalachia, LLC. SWN Production Company, LLC The Manufacturers Light and Heat Company		187/471 422/204 537/518 650/63 33/110	
24			Chesapeake Appalachia, LLC W.H. Hinkle and Leona Kinkle, his wife; R.C. Hinkle and Edna Hinkle, his wife; S.F. Hinkle and Nora Hinkle, his wife; Carl P. Hinkle and Mabel Hinkle, his wife; Margaret McCutcheon and J. Mack McCutcheon, her husband; and Mary Shepherd and J.R. Shepherd, her husband The Manufacturers Light and Heat Company Columbia Gas' Transmission Corporation Columbia Natural Resources, LLC Chesapeake Appalachia, LLC Sadie M. Spragg, wildow The Manufacturers Light and Heat Company	SWN Production Company, LLC The Manufacturers Light and Heat Company Columbia Gas Transmission Corporation Columbia Natural Resources, LLC Chesapeake Appalachia, LLC. SWN Production Company, LLC The Manufacturers Light and Heat Company Columbia Gas Transmission Corporation		187/471 422/204 537/518 650/63 33/110 326/519 422/204	
24			Chesapeake Appalachia, LLC W.H. Hinkle and Leona Kinkle, his wife; R.C. Hinkle and Edna Hinkle, his wife; S.F. Hinkle and Nora Hinkle, his wife; Carl P. Kinkle and Mabel Hinkle, his wife; Margaret McCutcheon and J. Mack McCutcheon, her husband; and Mary Shepherd and J.R. Shepherd, her husband The Manufacturers Light and Heat Company Columbia Gas <sup>2</sup> Transmission Corporation Columbia Natural Resources, LLC Chesapeake Appalachia, LLC Sadie M. Spragg, widow	SWN Production Company, LLC The Manufacturers Light and Heat Company Columbia Gas Transmission Corporation Columbia Natural Resources, LLC Chesapeake Appalachia, L.LC. SWN Production Company, LLC The Manufacturers Light and Heat Company Columbia Gas Transmission Corporation Columbia Natural Resources, LLC		187/471 422/204 537/518 650/63 33/110 326/519 422/204 642/281	
	7-15-17	724399-000	Chesapeake Appalachia, LLC W.H. Hinkle and Leona Kinkle, his wife; R.C. Hinkle and Edna Hinkle, his wife; S.F. Hinkle and Nora Hinkle, his wife; Carl P. Hinkle and Mabel Hinkle, his wife; Carl P. Hinkle and Mabel Hinkle, his wife; Margaret McCutcheon and J. Mack McCutcheon, her husband; and Mary Shepherd and J.R. Shepherd, her husband The Manufacturers Light and Heat Company Columbia Gas Transmission Corporation Columbia Natural Resources, LLC Chesapeake Appalachia, LLC Sadie M. Spragg, widow The Manufacturers Light and Heat Company Columbia Gas Transmission Corporation Columbia Natural Resources, LLC Chesapeake Appalachia, LLC Lee E. McCleary and Isabeli McCleary, his wife; Grace	SWN Production Company, LLC The Manufacturers Light and Heat Company Columbia Gas Transmission Corporation Columbia Natural Resources, LLC GWN Production Company, LLC The Manufacturers Light and Heat Company Columbia Gas Transmission Corporation Columbia Resources, LLC Chesapeake Appalachia, LLC SWN Production Company, LLC	12.50%	187/471 422/204 537/518 650/63 33/110 326/519 422/204 642/281 650/63 33/110	0.00%
24			Chesapeake Appalachia, LLC W.H. Hinkle and Leona Kinkle, his wife; R.C. Hinkle and Edna Hinkle, his wife; S.F. Hinkle and Nora Hinkle, his wife; Carl P. Hinkle and Mabel Hinkle, his wife; Margaret McCutcheon and J. Mack McCutcheon, her husband; and Mary Shepherd and J.R. Shepherd, her husband The Manufacturers Light and Heat Company Columbia Gas Transmission Corporation Columbia Natural Resources, LLC Chesapeake Appalachia, LLC Sadie M. Spragg, widow The Manufacturers Light and Heat Company Columbia Gas Transmission Corporation Columbia Natural Resources, LLC Chesapeake Appalachia, LLC Lees E. McCleary and Isabell McCleary, his wife; Grace McCleary, single, Susan G. Smith Heirs; and Eleanor	SWN Production Company, LLC The Manufacturers Light and Heat Company Columbia Gas Transmission Corporation Columbia Natural Resources, LLC Chesapeake Appalachia, LLC. SWN Production Company, LLC The Manufacturers Light and Heat Company Columbia Gas Transmission Corporation Columbia Natural Resources, LLC Chesapeake Appalachia, LLC.		187/471 422/204 537/518 650/63 33/110 326/519 422/204 642/281 650/63	
	7-15-17	724399-000	Chesapeake Appalachia, LLC W.H. Hinkle and Leona Kinkle, his wife; R.C. Hinkle and Edna Hinkle, his wife; S.F. Hinkle and Nora Hinkle, his wife; Carl P. Hinkle and Mabel Hinkle, his wife; Carl P. Hinkle and Mabel Hinkle, his wife; Margaret McCutcheon and J. Mack McCutcheon, her husband; and Mary Shepherd and J.R. Shepherd, her husband The Manufacturers Light and Heat Company Columbia Gas Transmission Corporation Columbia Natural Resources, LLC Chesapeake Appalachia, LLC Sadie M. Spragg, widow The Manufacturers Light and Heat Company Columbia Gas Transmission Corporation Columbia Natural Resources, LLC Chesapeake Appalachia, LLC Lee E. McCleary and Isabeli McCleary, his wife; Grace	SWN Production Company, LLC The Manufacturers Light and Heat Company Columbia Gas Transmission Corporation Columbia Natural Resources, LLC GWN Production Company, LLC The Manufacturers Light and Heat Company Columbia Gas Transmission Corporation Columbia Resources, LLC Chesapeake Appalachia, LLC SWN Production Company, LLC	12.50%	187/471 422/204 537/518 650/63 33/110 326/519 422/204 642/281 650/63 33/110	0.00%
	7-15-17	724399-000	Chesapeake Appalachia, LLC W.H. Hinkle and Leona Kinkle, his wife; R.C. Hinkle and Edna Hinkle, his wife; S.F. Hinkle and Nora Hinkle, his wife; Carl P. Hinkle and Mabel Hinkle, his wife; Margaret McCutcheon and J. Mack McCutcheon, her husband; and Mary Shepherd and J.R. Shepherd, her husband The Manufacturers Light and Heat Company Columbia Gas <sup>3</sup> Transmission Corporation Columbia Gas <sup>3</sup> Transmission Corporation Columbia Natural Resources, LLC Chesapeake Appalachia, LLC Sadie M. Spragg, wildow The Manufacturers Light and Heat Company Columbia Gas Transmission Corporation Columbia Natural Resources, LLC Chesapeake Appalachia, LLC Lee E. McCleary and Isabell McCleary, his wife; Grace McCleary, single, Susan G. Smith Heirs; and Eleanor Dunham, widow	SWN Production Company, LLC The Manufacturers Light and Heat Company Columbia Gas Transmission Corporation Columbia Natural Resources, LLC Chesapeake Appalachia, L.LC. SWN Production Company, LLC The Manufacturers Light and Heat Company Columbia Natural Resources, LLC Chesapeake Appalachia, L.L.C. SWN Production Company, LLC The Manufacturers Light and Heat Company	12.50%	187/471 422/204 537/518 650/63 33/110 326/519 422/204 642/281 650/63 33/110 353/465	0.00%

			Chesapeake Appalachia, LLC	SWN Production Company, LLC		33/110	
			Lee E. McCleary and Isabell McCleary, his wife; Grace	!			
26	7-15-12	724505-000	McCleary, single, Susan G. Smith Heirs; and Eleanor Dunham, widow	The Manufacturers Light and Heat Company	12.50%	353/465	0.00%
			The Manufacturers Light and Heat Company	Columbia Gas Transmission Corporation		422/204	
			Columbia Gas Transmission Corporation	Columbia Natural Resources, LLC		642/281	
			Columbia Natural Resources, LLC	Chesapeake Appalachia, L.L.C.		650/63	
			Chesapeake Appalachia, LLC	SWN Production Company, LLC		33/110	
			Lee E. McCleary and Isabell McCleary, his wife; Grace	· · · · · · · · · · · · · · · · · · ·			
27	7-15-10.2	724505-000	McCleary, single, Susan G. Smith Heirs; and Eleanor Dunham, widow	The Manufacturers Light and Heat Company	12.50%	353/465	0.00%
			The Manufacturers Light and Heat Company	Columbia Gas Transmission Corporation		422/204	
			Columbia Gas Transmission Corporation	Columbia Natural Resources, LLC		642/281	
			Columbia Natural Resources, LLC	Chesapeake Appalachia, L.L.C.		650/63	
			Chesapeake Appalachia, LLC	SWN Production Company, LLC		33/110	



December 6, 2021

Taylor Brewer WV DEP Office of Oil & Gas 601 57<sup>th</sup> St., SE Charleston, WV 25304 705102427 SWN Production Company, LLC I300 Fort Plerpont Dr, Ste 201 Morgantown, WV 26508 Tel: 304 884 1610 Fax: 304 471 2497 www.swn.com

RECEIVED Office of Oil and Gas

DEC 1 3 2021

WV Department of Environmental Protection

**RE:** SWN's proposed New Well: Charles Jamison MSH 810H in Marshall County, West Virginia, Drilling under Cameron Ridge Road, Teardrop Lane, Fish Ridge Road, Reid Ridge, and 258 US 250.

Dear Mr. Brewer:

SWN Production Company, LLC ("SWN") is applying for a drilling permit for the above referenced well. The State of West Virginia has raised some concern as to SWN's right to drill Cameron Ridge Road, Teardrop Lane, Fish Ridge Road, Reid Ridge, and 258 US 250. Please be advised that SWN has leased all mineral owners under said route as it relates to the above-referenced well and unit.

Thank you.

Sincerely,

Ian R. Nicas Staff Landman SWN Production Company, LLC



The Right Pool of Strate Republic, the Republic of the Cash Town our underlying Assets, will create Value+®

## STATE OF WEST VIRGINIA

STATE OF WEST VINGING DEPARTMENT OF ENVIRONMENTAL PROTECTION, OFFICE OF OIL AND GAS Office of Oil and Gas

DEC. 1 2 2024

Date of Notice Certification:

API No. 47- 051		- 0 2021
<b>Operator's Well N</b>	O. Charles Jamison MSI	H 810 WV Department of
Well Pad Name:	Charles Jamison MSH	Environmental Protection

#### Notice has been given:

ection

Pursuant to the provisions in West Virginia Code § 22-6A, the Operator has provided the required parties with the Notice Forms listed below for the tract of land as follows:

State:	West Virginia	UTM NAD 83	Easting:	533611.074
County:	051-Marshall	UTIVI INAD 65	Northing:	4404736.676
District:	Liberty	Public Road Acc	cess:	Grapevine Ridge Road
Quadrangle:	Cameron	Generally used f	arm name:	Charles Jamison
Watershed:	Maggoty Run			

Pursuant to West Virginia Code § 22-6A-7(b), every permit application filed under this section shall be on a form as may be prescribed by the secretary, shall be verified and shall contain the following information: (14) A certification from the operator that (i) it has provided the owners of the surface described in subdivisions (1), (2) and (4), subsection (b), section ten of this article, the information required by subsections (b) and (c), section sixteen of this article; (ii) that the requirement was deemed satisfied as a result of giving the surface owner notice of entry to survey pursuant to subsection (a), section ten of this article-six-a; or (iii) the notice requirements of subsection (b), section sixteen of this article were waived in writing by the surface owner; and Pursuant to West Virginia Code § 22-6A-11(b), the applicant shall tender proof of and certify to the secretary that the notice requirements of section ten of this article have been completed by the applicant.

Pursuant to West Virginia Code § 22-6A, the Operator has attached proof to this Notice Certification that the Operator has properly served the required parties with the following:	
*PLEASE CHECK ALL THAT APPLY	OOG OFFICE USE ONLY
□ 1. NOTICE OF SEISMIC ACTIVITY or ■ NOTICE NOT REQUIRED BECAUSE NO SEISMIC ACTIVITY WAS CONDUCTED	RECEIVED/ NOT REQUIRED
■ 2. NOTICE OF ENTRY FOR PLAT SURVEY or □ NO PLAT SURVEY WAS CONDUCTED	RECEIVED
3. NOTICE OF INTENT TO DRILL or NOTICE NOT REQUIRED BECAUSE NOTICE OF ENTRY FOR PLAT SURVEY WAS CONDUCTED or	RECEIVED/ NOT REQUIRED
U WRITTEN WAIVER BY SURFACE OWNER (PLEASE ATTACH)	
4. NOTICE OF PLANNED OPERATION	RECEIVED
5. PUBLIC NOTICE	RECEIVED
6. NOTICE OF APPLICATION	RECEIVED

### **Required Attachments**:

٦

The Operator shall attach to this Notice Certification Form all Notice Forms and Certifications of Notice that have been provided to the required parties and/or any associated written waivers. For the Public Notice, the operator shall attach a copy of the Class II Legal Advertisement with publication date verification or the associated Affidavit of Publication. The attached Notice Forms and Certifications of Notice shall serve as proof that the required parties have been noticed as required under West Virginia Code § 22-6A. Pursuant to West Virginia Code § 22-6A-11(b), the Certification of Notice to the person may be made by affidavit of personal service, the return receipt card or other postal receipt for certified mailing.

#### Certification of Notice is hereby given:

THEREFORE, I Brittany Woody \_\_\_\_\_\_, have read and understand the notice requirements within West Virginia Code § 22-6A. I certify that as required under West Virginia Code § 22-6A. I have served the attached copies of the Notice Forms, identified above, to the required parties through personal service, by registered mail or by any method of delivery that requires a receipt or signature confirmation. I certify under penalty of law that I have personally examined and am familiar with the information submitted in this Notice Certification and all attachments, and that based on my inquiry of those individuals immediately responsible for obtaining the information, I believe that the information is true, accurate and complete. I am aware that there are significant penalties for submitting false information, including the possibility of fine and imprisonment.

Well Operator:	SWN Production Co., LLC	All Address:	1300 Fort Pierpont Dr., Suite 201
By:	Brittany Woody	MARY	Morgantown, WV 26508
Its:	Senior Regulatory Analyst, HTANUV	Facsimile:	304-884-1690
Telephone:	304-884-1610	Email:	Brittany_Woody@swn.com
	NOTA: OFFICIAL SEAL Notary Public, State O' st Virginia ELIZABETH A. Y 832 Winery Road Buckhannon, WV 26201 My Commission Expires May 06, 2023	Subscribed and swo	Well a Deep Notary Public

#### Oil and Gas Privacy Notice:

The Office of Oil and Gas processes your personal information, such as name, address and telephone number, as part of our regulatory duties. Your personal information may be disclosed to other State agencies or third parties in the normal course of business or as needed to comply with statutory or regulatory requirements, including Freedom of Information Act requests. Our office will appropriately secure your personal information. If you have any questions about our use or your personal information, please contact DEP's Chief Privacy Officer at <u>depprivacyofficer@wv.gov</u>.

WW-6A (9-13)

## STATE OF WEST VIRGINIA DEPARTMENT OF ENVIRONMENTAL PROTECTION, OFFICE OF OIL AND GAS <u>NOTICE OF APPLICATION</u>

		no later than the filing date of permit application.
Date of Notice: 12 D Notice of:	ate Permit Application	Filed: Pola
PERMIT FOR ANY WELL WORK		E OF APPROVAL FOR THE FION OF AN IMPOUNDMENT OR PIT
Delivery method pursuant	to West Virginia Code §	22-6A-10(b)
PERSONAL SERVICE	registered [ mail	METHOD OF DELIVERY THAT REQUIRES A RECEIPT OR SIGNATURE CONFIRMATION
certificate of approval for the registered mail or by any meth sediment control plan required the surface of the tract on whicoil and gas leasehold being de described in the erosion and se operator or lessee, in the event more coal seams; (4) The own well work, if the surface tract	construction of an impound od of delivery that requires I by section seven of this ar eh the well is or is propose veloped by the proposed w ediment control plan submit t the tract of land on which ers of record of the surface is to be used for the placen	filing date of the application, the applicant for a permit for any well work or for a dment or pit as required by this article shall deliver, by personal service or by s a receipt or signature confirmation, copies of the application, the crosion and ticle, and the well plat to each of the following persons: (1) The owners of record of d to be located; (2) The owners of record of the surface tract or tracts overlying the ell work, if the surface tract is to be used for roads or other land disturbance as itted pursuant to subsection (c), section seven of this article; (3) The coal owner, the well proposed to be drilled is located [sic] is known to be underlain by one or tract or tracts overlying the oil and gas leasehold being developed by the proposed nent, construction, enlargement, alteration, repair, removal or abandonment of any rticle; (5) Any surface owner or water purveyor who is known to the applicant to

impoundment or pit as described in section nine of this article; (5) Any surface owner or water purveyor who is known to the applicant to have a water well, spring or water supply source located within one thousand five hundred feet of the center of the well pad which is used to provide water for consumption by humans or domestic animals; and (6) The operator of any natural gas storage field within which the proposed well work activity is to take place. (c)(1) If more than three tenants in common or other co-owners of interests described in subsection (b) of this section hold interests in the lands, the applicant may serve the documents required upon the person described in the records of the sheriff required to be maintained pursuant to section eight, article one, chapter eleven-a of this code. (2) Notwithstanding any provision of this article to the contrary, notice to a lien holder is not notice to a landowner, unless the lien holder is the landowner. W. Va, Code R. § 35-8-5.7.a requires, in part, that the operator shall also provide the Well Site Safety Plan ("WSSP") to the surface owner and any water purveyor or surface owner subject to notice and water testing as provided in section 15 of this rule.

☑ Application Notice ☑ WSSP Notice ☑ E&S Plan Notice ☑ Well Plat Notice is hereby provided to:

☑ SURFACE OWNER(s)	
Name: Charles Jamison & Jean Jamison	
Address: 90 Liberty St	
Seville, OH 44273	
Name: Mitchell Zwick	1
Address: 911 Hillcrest Drive	
St. Albans, WV 25177	5
SURFACE OWNER(s) (Road and/or Other Dis Name: Address:	- -
Name:	5
Address:	
SURFACE OWNER(s) (Impoundments or Pits)	Ē.
Name:	
Address:	

Address:	46226 National Road		
St. Clairsville	, OH 43950		
COAL	OPERATOR		
Name:			
Address:			
SURFA	CE OWNER OF WATER WELL		
AND/OR	WATER PURVEYOR(s)		
Name: S	se Attachment 13A		
Address:			

OPE	RATOR OF ANY NATURAL GAS STORAGE FIELD
Name:	Transcanada Corporation Attn: Luke Stur
Addres	s. PO Box 1273

Charleston, WV 25325

\*Please attach additional forms if necessary

WW-6A (9-13)

## STATE OF WEST VIRGINIA DEPARTMENT OF ENVIRONMENTAL PROTECTION, OFFICE OF OIL AND GAS NOTICE OF APPLICATION

Notice Time Requirement: notice shall be	provided no later than the filing date of permit application.
--	---

	e of Notice: <u>ドト[</u> ( ice of:	D	ate Permit Applica	tion Fi	led: 1219
7	PERMIT FOR AN WELL WORK	Y			OF APPROVAL FOR THE ON OF AN IMPOUNDMENT OR PIT
Del	ivery method pursu	ant I	to West Virginia C	ode § 22	2-6A-10(b)
	PERSONAL SERVICE		REGISTERED MAIL		METHOD OF DELIVERY THAT REQUIRES A RECEIPT OR SIGNATURE CONFIRMATION
certi regi sedi the so oil a desc	ificate of approval for stered mail or by any i ment control plan req surface of the tract on ind gas leasehold bein cribed in the erosion a	the c meth- uired whice g dev nd se	construction of an im od of delivery that re by section seven of t the well is or is pro- veloped by the propo- cdiment control plan s	poundm quires a this artic posed t sed well submitte	ling date of the application, the applicant for a permit for any well work or for a ent or pit as required by this article shall deliver, by personal service or by receipt or signature confirmation, copies of the application, the erosion and ele, and the well plat to each of the following persons: (1) The owners of record of o be located; (2) The owners of record of the surface tract or tracts overlying the work, if the surface tract is to be used for roads or other land disturbance as ed pursuant to subsection (c), section seven of this article: (3) The coal owner, e well proposed to be drilled is located [sic] is known to be underlain by one or

operator or lessee, in the event the tract of land on which the well proposed to be drilled is located [sic] is known to be underlain by one or more coal seams; (4) The owners of record of the surface tract or tracts overlying the oil and gas leasehold being developed by the proposed well work, if the surface tract is to be used for the placement, construction, enlargement, alteration, repair, removal or abandonment of any impoundment or pit as described in section nine of this article; (5) Any surface owner or water purveyor who is known to the applicant to have a water well, spring or water supply source located within one thousand five hundred feet of the center of the well pad which is used to provide water for consumption by humans or domestic animals; and (6) The operator of any natural gas storage field within which the proposed well work activity is to take place. (c)(1) If more than three tenants in common or other co-owners of interests described in subsection (b) of this section hold interests in the lands, the applicant may serve the documents required upon the person described in the records of the sheriff required to be maintained pursuant to section eight, article one, chapter eleven-a of this code. (2) Notwithstanding any provision of this article to the contrary, notice to a lien holder is not notice to a landowner, unless the lien holder is the landowner. W. Va. Code R. § 35-8-5.7.a requires, in part, that the operator shall also provide the Well Site Safety Plan ("WSSP") to the surface owner and any water purveyor or surface owner subject to notice and water testing as provided in section 15 of this rule.

☑ Application Notice ☑ WSSP Notice ☑ E&S Plan Notice ☑ Well Plat Notice is hereby provided to:

	ACE OWNER(s)
Name: Ro	onnie E. Evans
Address:	3780 Grapevine Ridge
Cameron, W	V 26033
Name: Ga	ill Zwick
Address:	159 Edgington Lane #15
Wheeling, W	V 26003
SURFA Name: Address:	CE OWNER(s) (Road and/or Other Disturbance)
Name:	
Address;	
SURFA	CE OWNER(s) (Impoundments or Pits)
Address:	

Address:	1000 Consol Energy Drive
Canonsburg.	PA 15317
COAL	OPERATOR
Name:	a server to personal and the server server and the server s
Address:	
SURFA	CE OWNER OF WATER WELL
AND/OR	WATER PURVEYOR(s)
Name:	
Address:	
OPERA	TOR OF ANY NATURAL GAS STOR.
Name:	
Address:	

\*Please attach additional forms if necessary

FIELD

WW-6A (9-13)

## STATE OF WEST VIRGINIA DEPARTMENT OF ENVIRONMENTAL PROTECTION, OFFICE OF OIL AND GAS NOTICE OF APPLICATION

Notice Time Requirement: notice shall be provided no later than the filing date of permit application.

	e of Notice: 17 9	Date Permit Applica	ition Filed: 12/01
	PERMIT FOR ANY WELL WORK		ICATE OF APPROVAL FOR THE RUCTION OF AN IMPOUNDMENT OR PIT
Del	ivery method pursu	ant to West Virginia C	ode § 22-6A-10(b)
	PERSONAL SERVICE	REGISTERED MAIL	METHOD OF DELIVERY THAT REQUIRES A RECEIPT OR SIGNATURE CONFIRMATION
Pur			an the filing date of the application, the applicant for a permit

mit for any well work or for a certificate of approval for the construction of an impoundment or pit as required by this article shall deliver, by personal service or by registered mail or by any method of delivery that requires a receipt or signature confirmation, copies of the application, the erosion and sediment control plan required by section seven of this article, and the well plat to each of the following persons: (1) The owners of record of the surface of the tract on which the well is or is proposed to be located; (2) The owners of record of the surface tract or tracts overlying the oil and gas leasehold being developed by the proposed well work, if the surface tract is to be used for roads or other land disturbance as described in the erosion and sediment control plan submitted pursuant to subsection (c), section seven of this article; (3) The coal owner, operator or lessee, in the event the tract of land on which the well proposed to be drilled is located [sic] is known to be underlain by one or more coal seams; (4) The owners of record of the surface tract or tracts overlying the oil and gas leasehold being developed by the proposed well work, if the surface tract is to be used for the placement, construction, enlargement, alteration, repair, removal or abandonment of any impoundment or pit as described in section nine of this article; (5) Any surface owner or water purveyor who is known to the applicant to have a water well, spring or water supply source located within one thousand five hundred feet of the center of the well pad which is used to provide water for consumption by humans or domestic animals; and (6) The operator of any natural gas storage field within which the proposed well work activity is to take place. (c)(1) If more than three tenants in common or other co-owners of interests described in subsection (b) of this section hold interests in the lands, the applicant may serve the documents required upon the person described in the records of the sheriff required to be maintained pursuant to section eight, article one, chapter eleven-a of this code. (2) Notwithstanding any provision of this article to the contrary, notice to a lien holder is not notice to a landowner, unless the lien holder is the landowner. W. Va. Code R, § 35-8-5.7.a requires, in part, that the operator shall also provide the Well Site Safety Plan ("WSSP") to the surface owner and any water purveyor or surface owner subject to notice and water testing as provided in section 15 of this rule.

Application Notice WSSP Notice E&S Plan Notice Well Plat Notice is hereby provided to:

SURFACE	EOWNER(s)	1
Name: Ronnie	E. Evans	/
Address: 378	0 Grapevine Ridge	
Cameron, WV 26	033	
Name: Gail Zv	vick	1
Address: 159	Edgington Lane #15	1
Wheeling, WV 26	003	
Name:	E OWNER(s) (Road and/or	r Other Disturba
Address:		
Name:		
Address:		
	and the second	
SURFACE	EOWNER(s) (Impoundme	nts or Pits)
Name:		
Address:		

COAL OWNER OR LESSEE Name: Consolidation Coal Company	
Address: 1000 Consol Energy Drive	
Canonsburg, PA 15317	
COAL OPERATOR Name:	
Address:	
SURFACE OWNER OF WATER WELL AND/OR WATER PURVEYOR(s) Name:	
Address:	
OPERATOR OF ANY NATURAL GAS STORA	GE FIELD
Address:	

\*Please attach additional forms if necessary

API NO. 47-051 OPERATOR WELL NO. Starves Jamison MSH 810H Well Pad Name: Charles Jamison MSH

#### Notice is hereby given:

Pursuant to West Virginia Code § 22-6A-10(b), notice is hereby given that the undersigned well operator has applied for a permit for well work or for a certificate of approval for the construction of an impoundment or pit.

#### This Notice Shall Include:

Pursuant to W. Va. Code § 22-6A-10(b), this notice shall include: (1) copies of the application; (2) the erosion and sediment control plan required by section seven of this article; and (3) the well plat.

Pursuant to W. Va. Code § 22-6A-10(f), this notice shall include: (1) a statement of the time limits for filing written comments; (2) who may file written comments; (3) the name and address of the secretary for the purpose of filing the comments and obtaining additional information; and (4) a statement that the persons may request, at the time of submitting written comments, notice of the permit decision and a list of persons qualified to test water.

Pursuant to W. Va. Code R. § 35-8-5.7.a, the operator shall provide the Well Site Safety Plan to the surface owner and any water purveyor or surface owner subject to notice and water testing as provided in section 15 of this rule.

Pursuant to W. Va. Code R. § 35-8-15.2.c, this notice shall: (1) contain a statement of the surface owner's and water purveyor's right to request sampling and analysis; (2) advise the surface owner and water purveyor of the rebuttable presumption for contamination or deprivation of a fresh water source or supply; advise the surface owner and water purveyor that refusal to allow the operator to conduct a pre-drilling water well test constitutes a method to rebut the presumption of liability; (3) advise the surface owner and water purveyor of his or her independent right to sample and analyze any water supply at his or her own expense; advise the surface owner and water purveyor whether or not the operator will utilize an independent laboratory to analyze any sample; and (4) advise the surface owner and or water purveyor that he or she can obtain from the Chief a list of water testing laboratories in the subject area capable of and qualified to test water supplies in accordance with standard acceptable methods.

Additional information related to horizontal drilling may be obtained from the Secretary, at the WV Department of Environmental Protection headquarters, located at 601 57<sup>th</sup> Street, SE. Charleston, WV 25304 (304-926-0450) or by visiting <u>www.dep.wv.gov/oil-and-gas/pages/default.aspx</u>.

#### Well Location Restrictions

Pursuant to W. Va. Code § 22-6A-12, Wells may not be drilled within two hundred fifty feet measured horizontally from any existing water well or developed spring used for human or domestic animal consumption. The center of well pads may not be located within six hundred twenty-five feet of an occupied dwelling structure, or a building two thousand five hundred square feet or larger used to house or shelter dairy cattle or poultry husbandry. This limitation is applicable to those wells, developed springs, dwellings or agricultural buildings that existed on the date a notice to the surface owner of planned entry for surveying or staking as provided in section ten of this article or a notice of intent to drill a horizontal well as provided in subsection (b), section sixteen of this article was provided. whichever occurs first, and to any dwelling under construction prior to that date. This limitation may be waived by written consent of the surface owner transmitted to the department and recorded in the real property records maintained by the clerk of the county commission for the county in which such property is located. Furthermore, the well operator may be granted a variance by the secretary from these distance restrictions upon submission of a plan which identifies the sufficient measures, facilities or practices to be employed during well site construction, drilling and operations. The variance, if granted, shall include terms and conditions the department requires to ensure the safety and protection of affected persons and property. The terms and conditions may include insurance, bonding and indemnification, as well as technical requirements. (b) No well pad may be prepared or well drilled within one hundred feet measured horizontally from any perennial stream, natural or artificial lake, pond or reservoir, or a wetland, or within three hundred feet of a naturally reproducing trout stream. No well pad may be located within one thousand feet of a surface or ground water intake of a public water supply. The distance from the public water supply as identified by the department shall be measured as follows: (1) For a surface water intake on a lake or reservoir, the distance shall be measured from the boundary of the lake or reservoir. (2) For a surface water intake on a flowing stream, the distance shall be measured from a semicircular radius extending upstream of the surface water intake. (3) For a groundwater source, the distance shall be measured from the wellhead or spring. The department may, in its discretion, waive these distance restrictions upon submission of a plan identifying sufficient measures, facilities or practices to be employed during well site construction, drilling and operations to protect the waters of the state. A waiver, if granted, shall impose any permit conditions as the secretary considers necessary. (c) Notwithstanding the foregoing provisions of this section, nothing contained in this section prevents an operator from conducting the activities permitted or authorized by a Clean Water Act Section 404 permit or other approval from the United States Army Corps of Engineers within any waters of the state or within the restricted areas referenced in this section. (d) The well location restrictions set forth in this section shall not apply to any well on a multiple well pad if at least one of the wells was permitted prior to the effective date of this article. (e) The secretary shall, by December 31, 2012, report to the Legislature on the noise, light, dust and volatile organic compounds generated by the drilling of horizontal wells as they relate to the well location restrictions regarding occupied dwelling structures pursuant to this section. Upon a finding, if any, by the secretary that the well location restrictions regarding occupied dwelling structures are inadequate or otherwise require alteration to address the items



WW-6A (8-13)

OPERATOR WELL NO. Charles Jamizon MSH 810H Well Pad Name: Charles Jamison MSH

examined in the study required by this subsection, the secretary shall have the authority to propose for promulgation legislative rules establishing guidelines and procedures regarding reasonable levels of noise, light, dust and volatile organic compounds relating to drilling horizontal wells, including reasonable means of mitigating such factors, if necessary.

### Water Well Testing:

Pursuant to West Virginia Code § 22-6A-10(d), notification shall be made, with respect to surface landowners identified in subsection (b) or water purveyors identified in subdivision (5), subsection (b) of this section, of the opportunity for testing their water well. The operator shall provide an analysis to such surface landowner or water purveyor at their request.

### Water Testing Laboratories:

Pursuant to West Virginia Code § 22-6A-10(i), persons entitled to notice pursuant to subsection (b) of this section may contact the department to ascertain the names and locations of water testing laboratories in the subject area capable and qualified to test water supplies in accordance with standard accepted methods. In compiling that list of names the department shall consult with the state Bureau for Public Health and local health departments. A surface owner and water purveyor has an independent right to sample and analyze any water supply at his or her own expense. The laboratory utilized by the operator shall be approved by the agency as being certified and capable of performing sample analyses in accordance with this section.

## Rebuttable Presumption for Contamination or Deprivation of a Fresh Water Source or Supply:

W. Va. Code § 22-6A-18 requires that (b) unless rebutted by one of the defenses established in subsection (c) of this section, in any action for contamination or deprivation of a fresh water source or supply within one thousand five hundred feet of the center of the well pad for horizontal well, there is a rebuttable presumption that the drilling and the oil or gas well or either was the proximate cause of the contamination or deprivation of the fresh water source or supply. (c) In order to rebut the presumption of liability established in subsection (b) of this section, the operator must prove by a preponderance of the evidence one of the following defenses: (1) The pollution existed prior to the drilling or alteration activity as determined by a predrilling or prealteration water well test. (2) The landowner or water purveyor refused to allow the operator access to the property to conduct a predrilling or prealteration water well test. (3) The water supply is not within one thousand five hundred feet of the well. (4) The pollution occurred more than six months after completion of drilling or alteration activities. (5) The pollution occurred as the result of some cause other than the drilling or alteration activity. (d) Any operator electing to preserve its defenses under subdivision (1), subsection (c) of this section shall retain the services of an independent certified laboratory to conduct the predrilling or prealteration water well test. A copy of the results of the test shall be submitted to the department and the surface owner or water purveyor in a manner prescribed by the secretary. (e) Any operator shall replace the water supply of an owner of interest in real property who obtains all or part of that owner's supply of water for domestic, agricultural, industrial or other legitimate use from an underground or surface source with a comparable water supply where the secretary determines that the water supply has been affected by contamination, diminution or interruption proximately caused by the oil or gas operation, unless waived in writing by that owner. (f) The secretary may order the operator conducting the oil or gas operation to: (1) Provide an emergency drinking water supply within twenty-four hours; (2) Provide temporary water supply within seventy-two hours; (3) Within thirty days begin activities to establish a permanent water supply or submit a proposal to the secretary outlining the measures and timetables to be used in establishing a permanent supply. The total time in providing a permanent water supply may not exceed two years. If the operator demonstrates that providing a permanent replacement water supply cannot be completed within two years, the secretary may extend the time frame on case-by-case basis; and (4) Pay all reasonable costs incurred by the real property owner in securing a water supply. (g) A person as described in subsection (b) of this section aggrieved under the provisions of subsections (b), (e) or (f) of this section may seek relief in court... (i) Notwithstanding the denial of the operator of responsibility for the damage to the real property owner's water supply or the status of any appeal on determination of liability for the damage to the real property owner's water supply, the operator may not discontinue providing the required water service until authorized to do so by the secretary or a court of competent jurisdiction.

### Written Comment:

Pursuant to West Virginia Code § 22-6A-11(a), all persons described in subsection (b), section ten of this article may file written comments with the secretary as to the location or construction of the applicant's proposed well work within thirty days after the application is filed with the secretary. All persons described in West Virginia Code § 22-6A-10(b) may file written comments as to the location or construction of the applicant's proposed well work to the Secretary at:

Chief, Office of Oil and Gas Department of Environmental Protection 601 57<sup>th</sup> St. SE Charleston, WV 25304 (304) 926-0450

Such persons may request, at the time of submitting written comments, notice of the permit decision and a list of persons qualified to test water. NOTE: YOU ARE NOT REQUIRED TO FILE ANY COMMENT.



WW-6A (8-13)

#### Time Limits and Methods for Filing Comments.

The law requires these materials to be served on or before the date the operator files its Application. You have THIRTY (30) DAYS after the filing date to file your comments. Comments must be filed in person or received in the mail by the Chief's office by the time stated above. You may call the Chief's office to be sure of the date. Check with your postmaster to ensure adequate delivery time or to arrange special expedited handling. If you have been contacted by the well operator and you have signed a "voluntary statement of no objection" to the planned work described in these materials, then the permit may be issued at any time.

Pursuant to West Virginia Code § 22-6A-11(c)(2), Any objections of the affected coal operators and coal seam owners and lessees shall be addressed through the processes and procedures that exist under sections fifteen, seventeen and forty, article six of this chapter, as applicable and as incorporated into this article by section five of this article. The written comments filed by the parties entitled to notice under subdivisions (1), (2), (4), (5) and (6), subsection (b), section ten of this article shall be considered by the secretary in the permit issuance process, but the parties are not entitled to participate in the processes and proceedings that exist under sections fifteen, seventeen or forty, article six of this chapter, as applicable and as incorporated into this article by section five of this article.

#### **Comment Requirements**

Your comments must be in writing and include your name, address and telephone number, the well operator's name and well number and the approximate location of the proposed well site including district and county from the application. You may add other documents, such as sketches, maps or photographs to support your comments.

Disclaimer: All comments received will be placed on our web site http://www.dep.wv.gov/oil-and-gas/Horizontal-

<u>Permits/Pages/default.aspx</u> and the applicant will automatically be forwarded an email notice that such comments have been submitted. The applicant will be expected to provide a response to comments submitted by any surface owner, water purveyor or natural gas storage operator noticed within the application.

## Permit Denial or Condition

The Chief has the power to deny or condition a well work permit. Pursuant to West Virginia Code § 22-6A-8(d), the permit may not be issued or be conditioned, including conditions with respect to the location of the well and access roads prior to issuance if the director determines that:

- (1) The proposed well work will constitute a hazard to the safety of persons;
- (2) The plan for soil erosion and sediment control is not adequate or effective;
- (3) Damage would occur to publicly owned lands or resources; or
- (4) The proposed well work fails to protect fresh water sources or supplies.

A permit may also be denied under West Virginia Code § 22-6A-7(k), the secretary shall deny the issuance of a permit if the secretary determines that the applicant has committed a substantial violation of a previously issued permit for a horizontal well, including the applicable erosion and sediment control plan associated with the previously issued permit, or a substantial violation of one or more of the rules promulgated under this article, and in each instance has failed to abate or seek review of the violation within the time prescribed by the secretary pursuant to the provisions of subdivisions (1) and (2), subsection (a), section five of this article and the rules promulgated hereunder, which time may not be unreasonable.

Pursuant to West Virginia Code § 22-6A-10(g), any person entitled to submit written comments to the secretary pursuant to subsection (a), section eleven of this article, shall also be entitled to receive from the secretary a copy of the permit as issued or a copy of the order modifying or denying the permit if the person requests receipt of them as a part of the written comments submitted concerning the permit application. Such persons may request, at the time of submitting written comments, notice of the permit decision and a list of persons qualified to test water.

WW-6A (8-13)

# Notice is hereby given by:

Well Operator: SWN Production Co., LLC Telephone: 304-884-1610 Email: Brittany\_Woody@swn.com API NO. 47-051 -OPERATOR WELL NO. Charles Jamison MSH 810H Well Pad Name: Charles Jamison MSH

Address: 1300 Fort Pierpont Dr., Suite 201		
Morgantown, V	WV 26508	
Pacsimile:	304-884-1690	

# **Oil and Gas Privacy Notice:**

5	OFFICIAL SEAL
S STOLLY	Notary Public, State O' "ast Virginia
State de	ELIZABETH / Y
了阿爾斯特	ECCADETITY IT
1/1/2000	632 Winery Road
	Buckhannon, WV 26201 My Commission Expires May 06, 2023

day of October Subscribed and sworn before me this Notary Public My Commission Expires

Attachment 13

OWNER	ADDRESS	CITY_STATE_ZIP	WATERSOURCE
JAMISON CHARLES & JEAN	90 LIBERTY ST	SEVILLE, OH 44273	4

-

01/21/2022

# 



# STATE OF WEST VIRGINIA DEPARTMENT OF ENVIRONMENTAL PROTECTION, OFFICE OF OIL AND GAS NOTICE OF ENTRY FOR PLAT SURVEY

Notice Time Requirement: Notice shall be provided at least SEVEN (7) days but no more than FORTY-FIVE (45) days prior to entry Date of Notice: 4/18/2019 Date of Planned Entry: 4/25/2019

Delivery method pursuant to West Virginia Code § 22-6A-10a

PERSONAL	REGISTERE	METHOD OF DELIVERY THAT REQUIRES A
SERVICE	MAIL	RECEIPT OR SIGNATURE CONFIRMATION

Pursuant to West Virginia Code § 22-6A-10(a), Prior to filing a permit application, the operator shall provide notice of planned entry on to the surface tract to conduct any plat surveys required pursuant to this article. Such notice shall be provided at least seven days but no more than forty-five days prior to such entry to: (1) The surface owner of such tract; (2) to any owner or lessee of coal seams beneath such tract that has filed a declaration pursuant to section thirty-six, article six, chapter twenty-two of this code; and (3) any owner of minerals underlying such tract in the county tax records. The notice shall include a statement that copies of the state Erosion and Sediment Control Manual and the statutes and rules related to oil and gas exploration and production may be obtained from the Secretary, which statement shall include contact information, including the address for a web page on the Secretary's web site, to RECEIVED enable the surface owner to obtain copies from the secretary. Office of Oil and Gas

Notice is hereby provided to:

Notice is hereby provided to:	DEC 1 3 2021
SURFACE OWNER(s) Vame: Ronnie E. Evans	COAL OWNER OR LESSEE Vame: Murray Energy Atin: Mason Smith WV Department of Environmental Protection
Address: 3780 Grapevine Ridge	Address: 46336 National Road
Cameron, WV 26033	Saint Clairsville, OH 43950
Name:	
Address:	MINERAL OWNER(s)
	Name: Raymond Bentz
Name:	Address: 2724 Wyoming Ave. SW
Address:	Wyoming, MI 49519
	*please attach additional forms if necessary

#### Notice is hereby given:

Pursuant to West Virginia Code § 22-6A-10(a), notice is hereby given that the undersigned well operator is planning entry to conduct a plat survey on the tract of land as follows:

State:	West Virginia	Approx. Latitude & Longitude:	39.792731, -80.608056	
County:	Marshall	Public Road Access:	Grapevine Road CR 25/31	
District:	Liberty	Watershed:	Upper Fish Creek	
Quadrangle:	Cameron	Generally used farm name:	Charles Jamison	

Copies of the state Erosion and Sediment Control Manual and the statutes and rules related to oil and gas exploration and production may be obtained from the Secretary, at the WV Department of Environmental Protection headquarters, located at 601 57th Street, SE, Charleston, WV 25304 (304-926-0450). Copies of such documents or additional information related to horizontal drilling may be RECEIVED Office of Oil and Gas obtained from the Secretary by visiting www.dep.wv.gov/oil-and-gas/pages/default.aspx.

Email:	brittany_woody@swn.com	Facsimile:	304-884-1690	Environmental Protection
Telephone:	304-884-1610		Morgantown, WV2650B	WV Department of Environmental Protection
Notice is here Well Operator:		Address:	1300 Fort Pierpont Dr., Suite 201	DEC 1 3 2021

#### **Oil and Gas Privacy Notice:**



Notice Time Requirement: Notice shall be provided at least SEVEN (7) days but no more than FORTY-FIVE (45) days prior to entry
Date of Notice: 5/17/2018 Date of Planned Entry: 5/24/2018

Delivery method pursuant to West Virginia Code § 22-6A-10a

PERSONAL	REGISTERED	METHOD OF DELIVERY THAT REQUIRES A
SERVICE	MAIL	RECEIPT OR SIGNATURE CONFIRMATION

Pursuant to West Virginia Code § 22-6A-10(a), Prior to filing a permit application, the operator shall provide notice of planned entry on to the surface tract to conduct any plat surveys required pursuant to this article. Such notice shall be provided at least seven days but no more than forty-five days prior to such entry to: (1) The surface owner of such tract; (2) to any owner or lessee of coal seams beneath such tract that has filed a declaration pursuant to section thirty-six, article six, chapter twenty-two of this code; and (3) any owner of minerals underlying such tract in the county tax records. The notice shall include a statement that copies of the state Erosion and Sediment Control Manual and the statutes and rules related to oil and gas exploration and production may be obtained from the Secretary, which statement shall include contact information, including the address for a web page on the Secretary's web site, to enable the surface owner to obtain copies from the secretary.

Notice is hereby provided to:

SURFACE OWNER(s)	COAL OWNER OR LESSEE
Name: Charles Jamison & Jean Jamison	Name: Consolidation Coal Company Attn: Casey Saunders
Address: 90 Liberty St.	Address: 1000 Consol Energy Drive
Seville, OH 44273	Canonsburg, PA 15317
Name:	
Address:	MINERAL OWNER(s)
	Name: Nancy Bentz
Name:	Address: 12 Forest Ave
Address:	Rockville, MD 20850
	*please attach additional forms if necessary

#### Notice is hereby given:

Pursuant to West Virginia Code § 22-6A-10(a), notice is hereby given that the undersigned well operator is planning entry to conduct a plat survey on the tract of land as follows:

West Virginia	Approx. Latitude & Longitude:	39,792781, -80.608056	
Marshall	Public Road Access:	Grapevine Road CR 25/31	
Liberty	Watershed:	Upper Fish Greek	
Cameron	Generally used farm name:	Charles Jamison	
	Marshall Liberty	Mershall Public Road Access: Liberty Watershed:	Marshall         Public Road Access:         Grapevine Road CR 25/31           Liberty         Watershed:         Upper Fish Greek

Copies of the state Erosion and Sediment Control Manual and the statutes and rules related to oil and gas exploration and production may be obtained from the Secretary, at the WV Department of Environmental Protection headquarters, located at 601 57<sup>th</sup> Street, SE, Charleston, WV 25304 (304-926-0450). Copies of such documents or additional information related to horizontal drilling may heceived obtained from the Secretary by visiting www.dep.wv.gov/oil-and-gas/pages/default.aspx. Office of Oil and Gas

Notice is here	by given by:			DEC 1 3 2021
Well Operator: SWN PRODUCTION COMPANY, LLC		Address:	1300 Fort Pierpont Dr., Suite 201	
Telephone:	304-884-1610		Morgantown, WV 26508	WV Depart Protection
Email:	brittany_woody@swn.com	Facsimile:	304-884-1590	Environmenter

#### Oil and Gas Privacy Notice:



# STATE OF WEST VIRGINIA DEPARTMENT OF ENVIRONMENTAL PROTECTION, OFFICE OF OIL AND GAS NOTICE OF ENTRY FOR PLAT SURVEY

Notice Time Requirement: Notice shall be provided at least SEVEN (7) days but no more than FORTY-FIVE (45) days prior to entry
Date of Notice: 4/18/2019
Date of Planned Entry: 4/25/2019
Date of Planned Entry: 4/25/2019

Delivery method pursuant to West Virginia Code § 22-6A-10a

PERSONAL	REGISTERED	METHOD OF DELIVERY THAT REQUIRES A
SERVICE	MAIL	RECEIPT OR SIGNATURE CONFIRMATION

Pursuant to West Virginia Code § 22-6A-10(a), Prior to filing a permit application, the operator shall provide notice of planned entry on to the surface tract to conduct any plat surveys required pursuant to this article. Such notice shall be provided at least seven days but no more than forty-five days prior to such entry to: (1) The surface owner of such tract; (2) to any owner or lessee of coal seams beneath such tract that has filed a declaration pursuant to section thirty-six, article six, chapter twenty-two of this code; and (3) any owner of minerals underlying such tract in the county tax records. The notice shall include a statement that copies of the state Erosion and Sediment Control Manual and the statutes and rules related to oil and gas exploration and production may be obtained from the Secretary, which statement shall include contact information, including the address for a web page on the Secretary's web site, to enable the surface owner to obtain copies from the secretary.

Notice is hereby provided to:

SURFACE OWNER(s)	COAL OWNER OR LESSEE
Name:	Name:
dress: Address:	
Name:	
Address:	MINERAL OWNER(s)
	Name: Kriss T. Wager a/k/a Kriss T. Haren
Name:	Address: 6300 Heffner Rd
Address:	Tipp City, OH 45371
	*please attach additional forms if necessary

#### Notice is hereby given:

Pursuant to West Virginia Code § 22-6A-10(a), notice is hereby given that the undersigned well operator is planning entry to conduct a plat survey on the tract of land as follows:

State:	West Virginia	Approx. Latitude & Longitude:	39.792781, -80.608056	
County: District: Quadrangle:	Marshall	Public Road Access:	Grapevine Road CR 25/31	
	Liberty	Watershed:	Upper Fish Creek	
	Cameron	Generally used farm name:	Charles Jamison	

Copies of the state Erosion and Sediment Control Manual and the statutes and rules related to oil and gas exploration and production may be obtained from the Secretary, at the WV Department of Environmental Protection headquarters, located at 601 57<sup>th</sup> Street, SE, Charleston, WV 25304 (304-926-0450). Copies of such documents or additional information related to horizontal drilling may be obtained from the Secretary by visiting www.dep.wv.gov/oil-and-gas/pages/default.aspx.

Notice is here	by given by:			Office of Oil and Gas	
Well Operator: SWN PRODUCTION COMPANY, LLC		Address:	1300 Fort Pierpont Dr., Suite 201		
Telephone:	304-684-1610		Morgantown, WV 28508	DEC 1 3 7921	
Email:	brittany_woody@swn.com	Facsimile:	304-884-1590		
				MARIE STORE 1 19	

Environmental Protection

# Oil and Gas Privacy Notice:



# STATE OF WEST VIRGINIA DEPARTMENT OF ENVIRONMENTAL PROTECTION, OFFICE OF OIL AND GAS NOTICE OF ENTRY FOR PLAT SURVEY

Notice Time Requirement: Notice shall be provided at least SEVEN (7) days but no more than FORTY-FIVE (45) days prior to entry
Date of Notice: 4/18/2019 Date of Planned Entry: 4/25/2019

Delivery method pursuant to West Virginia Code § 22-6A-10a

PERSONAL	
SERVICE	

REGISTERED MAIL METHOD OF DELIVERY THAT REQUIRES A RECEIPT OR SIGNATURE CONFIRMATION

Pursuant to West Virginia Code § 22-6A-10(a), Prior to filing a permit application, the operator shall provide notice of planned entry on to the surface tract to conduct any plat surveys required pursuant to this article. Such notice shall be provided at least seven days but no more than forty-five days prior to such entry to: (1) The surface owner of such tract; (2) to any owner or lessee of coal seams beneath such tract that has filed a declaration pursuant to section thirty-six, article six, chapter twenty-two of this code; and (3) any owner of minerals underlying such tract in the county tax records. The notice shall include a statement that copies of the state Erosion and Sediment Control Manual and the statutes and rules related to oil and gas exploration and production may be obtained from the Secretary, which statement shall include contact information, including the address for a web page on the Secretary's web site, to enable the surface owner to obtain copies from the secretary.

Notice is hereby provided to:

□ SURFACE OWNER(s) □ COAL OWNER OR LESSEE	
Name:	Name:
Address:	Address:
Name:	
Address:	MINERAL OWNER(s)
	Name: Diane L. Peny a/k/a Diane Lynne Russell
Name:	Address: 6554 Softwind Ave. NW
Address:	North Canton, OH 44720
	*please attach additional forms if necessary

Notice is hereby given:

Pursuant to West Virginia Code § 22-6A-10(a), notice is hereby given that the undersigned well operator is planning entry to conduct a plat survey on the tract of land as follows:

State:	West Virginia	Approx. Latitude & Longitude:	39.792781, -80.608056	
County:	Marshall	Public Road Access:	Grapevine Road CR 25/31	
District:	Liberty	Watershed:	Upper Fish Creek	
Quadrangle:	Cameron	Generally used farm name:	Charles Jamison	

Copies of the state Erosion and Sediment Control Manual and the statutes and rules related to oil and gas exploration and production may be obtained from the Secretary, at the WV Department of Environmental Protection headquarters, located at 601 57<sup>th</sup> Street, SE, Charleston, WV 25304 (304-926-0450). Copies of such documents or additional information related to horizontal drilling mag/betVED obtained from the Secretary by visiting www.dep.wv.gov/oil-and-gas/pages/default.aspx. Office of Oil and Gas

Email:	brittany_woody@swn.com	Facsimile:	304-384-1690	-
Telephone:	304-884-1610		Morgantown, WV 26508	WV Department of Environmental Protection
Well Operator: SWN PRODUCTION COMPANY, LLC		Address:	1300 Fort Plerpont Dr., Suite 201	www.menarment.of
Notice is here	by given by:			DEC 1 3 ZUZI

#### Oil and Gas Privacy Notice:

The Office of Oil and Gas processes your personal information, such as name, address and telephone number, as part of our regulatory duties. Your personal information may be disclosed to other State agencies or third parties in the normal course of business or as needed to comply with statutory or regulatory requirements, including Freedom of Information Act requests. Our office will appropriately secure your personal information. If you have any questions about our use or your personal information, please contact DEP's Chief Privacy Officer at depprivacyofficer@wy.gov.



- 0 0004

4705102427 Operator Well No. Charles Jamison MSH\_

WW-6A3 (1/12)

# STATE OF WEST VIRGINIA DEPARTMENT OF ENVIRONMENTAL PROTECTION, OFFICE OF OIL AND GAS NOTICE OF ENTRY FOR PLAT SURVEY

Notice Time Requirement: Notice shall be provided at least SEVEN (7) days but no more than FORTY-FIVE (45) days prior to entry Date of Notice: 4/18/2019 Date of Planned Entry: 4/25/2019

Delivery method pursuant to West Virginia Code § 22-6A-10a

PERSONAL		
SERVICE		

REGISTERED MAIL METHOD OF DELIVERY THAT REQUIRES A RECEIPT OR SIGNATURE CONFIRMATION

Pursuant to West Virginia Code § 22-6A-10(a), Prior to filing a permit application, the operator shall provide notice of planned entry on to the surface tract to conduct any plat surveys required pursuant to this article. Such notice shall be provided at least seven days but no more than forty-five days prior to such entry to: (1) The surface owner of such tract; (2) to any owner or lessee of coal seams beneath such tract that has filed a declaration pursuant to section thirty-six, article six, chapter twenty-two of this code; and (3) any owner of minerals underlying such tract in the county tax records. The notice shall include a statement that copies of the state Erosion and Sediment Control Manual and the statutes and rules related to oil and gas exploration and production may be obtained from the Secretary, which statement shall include contact information, including the address for a web page on the Secretary's web site, to enable the surface owner to obtain copies from the secretary.

Notice is hereby provided to:

SURFACE OWNER(s)	COAL OWNER OR LESSEE
Name:	Name:
Address:	Address:
Name:	MINERAL OWNER(s)
Address:	Name: Linda L. Klag (Ik/a Linda L. Rice
Name:	Address: 2415 Coker Ave
Address:	Knoxville, TN 37917
	*please attach additional forms if necessary

Notice is hereby given:

Pursuant to West Virginia Code § 22-6A-10(a), notice is hereby given that the undersigned well operator is planning entry to conduct a plat survey on the tract of land as follows:

State:	West Virginia	Approx. Latitude & Longitude:	39.792781, -80.608056	
County:	Marshall	Public Road Access:	Grapevine Road CR 25/31	
District:	Liberty	Watershed:	Upper Fish Creek	
Quadrangle:	Cameron	Generally used farm name:	Charles Jamison	

Copies of the state Erosion and Sediment Control Manual and the statutes and rules related to oil and gas exploration and production may be obtained from the Secretary, at the WV Department of Environmental Protection headquarters, located at 601 57<sup>th</sup> Street, SE, Charleston, WV 25304 (304-926-0450). Copies of such documents or additional information related to horizontal drilling may be obtained from the Secretary by visiting www.dep.wv.gov/oil-and-gas/pages/default.aspx.

Notice is here	by given by:			RECEIVED Office of Oil and Gas
Well Operator:	SWN PRODUCTION COMPANY, LLC	Address:	1300 Fort Pierpont Dr., Suite 201	DEC 1 3 2021
Telephone:	304-884-1610		Morgantown, WV 26508	DECISION
Email:	brittany_woody@swn.com	Facsimile:	304-884-1690	WAY Department of
				Environmental Protection

#### Oil and Gas Privacy Notice:

Operator Well No. Charles Jamison MSH

WW-6A3 (1/12)

# STATE OF WEST VIRGINIA DEPARTMENT OF ENVIRONMENTAL PROTECTION, OFFICE OF OIL AND GAS NOTICE OF ENTRY FOR PLAT SURVEY

Notice Time Requirement: Notice shall be provided at least SEVEN (7) days but no more than FORTY-FIVE (45) days prior to entry Date of Notice: 4/18/2019 Date of Planned Entry: 4/25/2019

Delivery method pursuant to West Virginia Code § 22-6A-10a

PERSONAL	REGISTERED	☐ METHOD OF DELIVERY THAT REQUIRES A
SERVICE	MAIL	RECEIPT OR SIGNATURE CONFIRMATION

Pursuant to West Virginia Code § 22-6A-10(a), Prior to filing a permit application, the operator shall provide notice of planned entry on to the surface tract to conduct any plat surveys required pursuant to this article. Such notice shall be provided at least seven days but no more than forty-five days prior to such entry to: (1) The surface owner of such tract; (2) to any owner or lessee of coal seams beneath such tract that has filed a declaration pursuant to section thirty-six, article six, chapter twenty-two of this code; and (3) any owner of minerals underlying such tract in the county tax records. The notice shall include a statement that copies of the state Erosion and Sediment Control Manual and the statutes and rules related to oil and gas exploration and production may be obtained from the Secretary, which statement shall include contact information, including the address for a web page on the Secretary's web site, to enable the surface owner to obtain copies from the secretary.

Notice is hereby provided to:

□ SURFACE OWNER(s) □ COAL OWNER OR LESSEE		
Name: Name;		
Address:	Address:	
Name: Address:	MINERAL OWNER(s)	
	Name: Debra Louk	
Name:	Address: 343 Skyview Dr	
Address:	Wintersville, OH 43953	
	*please attach additional forms if necessary	

#### Notice is hereby given:

Pursuant to West Virginia Code § 22-6A-10(a), notice is hereby given that the undersigned well operator is planning entry to conduct a plat survey on the tract of land as follows:

State:	West Virginia	Approx. Latitude & Longitude:	39.792781, -80.608056	
County:	Marshall	Public Road Access:	Grapevine Road CR 25/31	
District:	Liberty	Watershed:	Upper Fish Creek	
Quadrangle:	Cameron	Generally used farm name:	Charles Jamison	_

Copies of the state Erosion and Sediment Control Manual and the statutes and rules related to oil and gas exploration and production may be obtained from the Secretary, at the WV Department of Environmental Protection headquarters, located at 601 57<sup>th</sup> Street, SE, Charleston, WV 25304 (304-926-0450). Copies of such documents or additional information related to horizontal drilling may be obtained from the Secretary by visiting <u>www.dep.wv.gov/oil-and-gas/pages/default.aspx</u>.

Eman.	brittany_woody@swn.com	Facstume.	304-884-1990	WV Departinentel Protection
Email:	Library and the second states	Facsimile:	304-884-1590	WV Department of
Telephone:	304-884-1610		Morgantown, WV 26508	-1
Well Operator:	SWN PRODUCTION COMPANY, LLC	Address:	1300 Fort Pierpont Dr., Suite 201	DEC 1 3 2021
Notice is here	hy given hy			Office of Oil and Gas

#### Oil and Gas Privacy Notice:



WW-6A3	
(1/12)	

# STATE OF WEST VIRGINIA

Dursuant to West Virginia C REGISTERED MAIL Tirginia Code § 22-6A-10(a), 1 act to conduct any plat survey porty-five days prior to such en that has filed a declaration put underlying such tract in the co rol Manual and the statutes ar	METHOD OF DELIVERY THAT F RECEIPT OR SIGNATURE CONFI Prior to filing a permit application, the operate is required pursuant to this article. Such notice try to: (1) The surface owner of such tract; (2) rsuant to section thirty-six, article six, chapter punty tax records. The notice shall include a s and rules related to oil and gas exploration and information, including the address for a web he secretary.	IRMATION or shall provide notice of e shall be provided at le ) to any owner or lesses twenty-two of this cod statement that copies of production may be obta	ast seven days e of coal seams le; and (3) any The state Erosion ained from the
REGISTERED MAIL Griginia Code § 22-6A-10(a), 1 act to conduct any plat survey only-five days prior to such en that has filed a declaration put underlying such tract in the co rol Manual and the statutes ar atement shall include contact owner to obtain copies from the rovided to:	METHOD OF DELIVERY THAT F RECEIPT OR SIGNATURE CONFI Prior to filing a permit application, the operate is required pursuant to this article. Such notice try to: (1) The surface owner of such tract; (2) rsuant to section thirty-six, article six, chapter punty tax records. The notice shall include a s and rules related to oil and gas exploration and information, including the address for a web he secretary.	IRMATION or shall provide notice of e shall be provided at le ) to any owner or lesses twenty-two of this cod statement that copies of production may be obta	ast seven days e of coal seams le; and (3) any The state Erosion ained from the
REGISTERED MAIL Griginia Code § 22-6A-10(a), 1 act to conduct any plat survey only-five days prior to such en that has filed a declaration put underlying such tract in the co rol Manual and the statutes ar atement shall include contact owner to obtain copies from the rovided to:	METHOD OF DELIVERY THAT F RECEIPT OR SIGNATURE CONFI Prior to filing a permit application, the operate is required pursuant to this article. Such notice try to: (1) The surface owner of such tract; (2) rsuant to section thirty-six, article six, chapter punty tax records. The notice shall include a s and rules related to oil and gas exploration and information, including the address for a web he secretary.	IRMATION or shall provide notice of e shall be provided at le ) to any owner or lesses twenty-two of this cod statement that copies of production may be obta	ast seven days e of coal seams le; and (3) any The state Erosion ained from the
MAIL firginia Code § 22-6A-10(a), 1 act to conduct any plat survey only-five days prior to such en that has filed a declaration put underlying such tract in the co rol Manual and the statutes ar atement shall include contact owner to obtain copies from the rovided to:	RECEIPT OR SIGNATURE CONFI Prior to filing a permit application, the operate s required pursuant to this article. Such noticative try to: (1) The surface owner of such tract; (2 rsuant to section thirty-six, article six, chapter punty tax records. The notice shall include a s and rules related to oil and gas exploration and information, including the address for a web the secretary.	IRMATION or shall provide notice of e shall be provided at le ) to any owner or lesses twenty-two of this cod statement that copies of production may be obta	ast seven days e of coal seams le; and (3) any The state Erosion ained from the
act to conduct any plat survey orty-five days prior to such en that has filed a declaration pur underlying such tract in the co- rol Manual and the statutes ar atement shall include contact owner to obtain copies from the rovided to:	s required pursuant to this article. Such notice try to: (1) The surface owner of such tract; (2 rsuant to section thirty-six, article six, chapter pounty tax records. The notice shall include a s ad rules related to oil and gas exploration and information, including the address for a web the secretary.	e shall be provided at le ) to any owner or lessee twenty-two of this cod statement that copies of production may be obta	ast seven days e of coal seams le; and (3) any The state Erosion ained from the
WNFR(s)			
(TILLIC)	COAL OWNER OR L	ESSEE	
	Name:		
	MINERAL OWNER(s	()	RECEIVED Office of Oil and Gas
		15	
	Rochester, NY 14623		DEC 1 3 2021
	*please attach additional forms if	necessary	WV Department of Environmental Protection
irginia Code § 22-6A-10(a), r tract of land as follows:			entry to conduct
		Charles Jamison	
	given: /irginia Code § 22-6A-10(a), a e tract of land as follows: //irginia nall y ron Erosion and Sediment Contro	Name:       Address:         Address:       Address:         MINERAL OWNER(s         Name:       End Thomason         Address:       288 Onitenden Way, App         Rochester, NY 14623       *please attach additional forms if n         given:       *please attach additional forms if n         given:       Approx. Latitude & Longitude         Y       Approx. Latitude & Longitude         Public Road Access:       Watershed:         Generally used farm name:       Generally used farm name:	Name:       Address:         Address:       Address:         MINERAL OWNER(s)       Name:         Name:       Ene Thomason         Address:       288 Crittenden Way, Apt 6         Rochester, NY 14623       *please attach additional forms if necessary         given:       *please attach additional forms if necessary         Wirginia       Approx. Latitude & Longitude:         asing       *public Road Access:         Watershed:       Upper Fish Creek

Notice is hereby given by:

Well Operator:	SWN PRODUCTION COMPANY, LLC	Address:	1300 Fort Pierpont Dr., Suite 201	
Telephone:	304-884-1610		Morgantown, WV 26508	
Email:	brittany_woody@swn.com	Facsimile:	304-884-1690	

# Oil and Gas Privacy Notice:

The Office of Oil and Gas processes your personal information, such as name, address and telephone number, as part of our regulatory duties. Your personal information may be disclosed to other State agencies or third parties in the normal course of business or as needed to comply with statutory or regulatory requirements, including Freedom of Information Act requests. Our office will appropriately secure your personal information. If you have any questions about our use or your personal information, please contact DEP's Chief Privacy Officer at depprivacyofficer@wv.gov.



# STATE OF WEST VIRGINIA DEPARTMENT OF ENVIRONMENTAL PROTECTION, OFFICE OF OIL AND GAS NOTICE OF ENTRY FOR PLAT SURVEY

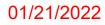
entry			vided at least SEVEN (7) days but no more tha	n FORTY-FIVE (4	5) days prior to
Date of Notic	ce: 4/10/20/9	Date of Pla	nned Entry: 4/25/2019		
Delivery met	hod pursuan	t to West Virginia C	ode § 22-6A-10a		
D PERSON	NAL E	REGISTERED	METHOD OF DELIVERY THAT RE	QUIRES A	
SERVIC	Œ	MAIL	RECEIPT OR SIGNATURE CONFIR	MATION	
on to the surfi- but no more t beneath such owner of min and Sediment Secretary, wh enable the sur	ace tract to co han forty-five tract that has t erals underlyin Control Man- ich statement rface owner to	nduct any plat survey days prior to such en filed a declaration pun ng such tract in the co ual and the statutes an shall include contact obtain copies from th	Prior to filing a permit application, the operator s required pursuant to this article. Such notice s try to: (1) The surface owner of such tract; (2) suant to section thirty-six, article six, chapter to bunty tax records. The notice shall include a st ad rules related to oil and gas exploration and p information, including the address for a web path the secretary.	shall be provided at to any owner or less wenty-two of this co atement that copies of roduction may be ob	least seven days ee of coal seams ode; and (3) any of the state Erosion otained from the
	eby provided				
	CE OWNER(s		COAL OWNER OR LE		
Name:			Name:		-
Address:					÷
Name:			<ul> <li>A state of the sta</li></ul>		7
Address:			MINERAL OWNER(s)		RECEIVED Office of Oil and Gas
			Name: Bradley Paul Hamel	Name: Bradley Paul Hamel	
Name:				Address: 25100 Vista Murietta Rd Apt 43	
Address:			Murrieta, CA 92562 *please attach additional forms if necessary		
	-		-prease attach additional forms in the	successary	WV Department of
a plat survey	Vest Virginia (	Code § 22-6A-10(a), 1 Tland as follows:	notice is hereby given that the undersigned wel		Environmental Protection
State:	West Virginia		Approx. Latitude & Longitude:	39,792781, -80,608056	
County:	Marshall		Public Road Access: Watershed:	Grapevine Road CR 25/3 Upper Fish Creek	· · · · · · · · · · · · · · · · · · ·
District:	Liberty		Generally used farm name:	Charles Jamison	
Quadrangle:	Cameron		Generally used faith fame:	Gridaries Jarmson	

may be obtained from the Secretary, at the WV Department of Environmental Protection headquarters, located at 601 57<sup>th</sup> Street, SE, Charleston, WV 25304 (304-926-0450). Copies of such documents or additional information related to horizontal drilling may be obtained from the Secretary by visiting <u>www.dep.wv.gov/oil-and-gas/pages/default.aspx</u>.

Notice is hereby given by:

Well Operator:	SWN PRODUCTION COMPANY, LLC	Address:	1300 Fort Pierpont Dr., Suite 201	
Telephone:	304-884-1610		Morgantown, WV 26503	
Email:	brittany_woody@swn.com	Facsimile:	304-884-1690	

#### **Oil and Gas Privacy Notice:**



# STATE OF WEST VIRGINIA DEPARTMENT OF ENVIRONMENTAL PROTECTION, OFFICE OF OIL AND GAS NOTICE OF ENTRY FOR PLAT SURVEY

Notice Time I entry	Requirement: Notice shall be pro	wided at least SEVEN (7) da	ys but no more that	n FORTY-FIVE (45)	days prior to
	e: 4/18/2019 Date of Pla	anned Entry: 4/25/2019			
Delivery metl	od pursuant to West Virginia C	Code § 22-6A-10a			
D PERSON	IAL REGISTERED	METHOD OF DEI	LIVERY THAT RE	QUIRES A	
SERVIC	E MAIL	RECEIPT OR SIGN	NATURE CONFIR	MATION	
on to the surfa out no more the beneath such t owner of mine and Sediment Secretary, whit	est Virginia Code § 22-6A-10(a), ce tract to conduct any plat survey an forty-five days prior to such er ract that has filed a declaration pu rals underlying such tract in the c Control Manual and the statutes a ch statement shall include contact face owner to obtain copies from t	ys required pursuant to this a ntry to: (1) The surface owne insuant to section thirty-six, a county tax records. The notic and rules related to oil and ga t information, including the a	rticle. Such notice s r of such tract; (2) t rticle six, chapter t e shall include a sta s exploration and p	shall be provided at lea to any owner or lessee wenty-two of this code atement that copies of t roduction may be obtai	st seven days of coal seams ; and (3) any he state Erosion ined from the
lotice is here	by provided to:				
□ SURFAC	E OWNER(s)	COA	L OWNER OR LE	SSEE	
Name:		Name:	Name:		
Address:		Address:	Address:		
Name:					
Address:			ERAL OWNER(s)		
Jame:		Name: An	ne Marie Strebel	/	
Name:         Address:         149 Briar           Address:         San Jose, VA 95123         San Jose, VA 95123				DECENCED	
			h additional forms if ne	cessary	RECEIVED Office of Oil and Gas
Notice is her Pursuant to W a plat survey of State:	eby given: est Virginia Code § 22-6A-10(a), on the tract of land as follows: West Virginia		ne undersigned well ude & Longitude:	l operator is planning c 39.792781, -80.608055	DEC 1 3 2021 ntry to conduct WV Department of Environmental Protection
County:	Marshall	Public Road	the state of the s	Grapevine Road CR 25/31	
District:	Liberty	Watershed:		Upper Fish Creek	
Quadrangle:	Cameron	Generally use	ed farm name:	Charles Jamison	
nay be obtain Charleston, W obtained from	state Erosion and Sediment Contro ed from the Secretary, at the WV V 25304 (304-926-0450). Copie the Secretary by visiting <u>www.de</u>	Department of Environments is of such documents or addit	al Protection headquional information r	uarters, located at 601 :	57 <sup>th</sup> Street, SE,
	eby given by:	4 33			
· · · · · · · · · · · · · · · · · · ·	SWN PRODUCTION COMPANY, LLC	Address:	1300 Fort Plerpont Dr.,		
Telephone:	304-884-1610		Morgantown, WV 26508	· · · · · · · · · · · · · · · · · · ·	

#### Oil and Gas Privacy Notice:

Email:

brittany\_woody@swn.com

The Office of Oil and Gas processes your personal information, such as name, address and telephone number, as part of our regulatory duties. Your personal information may be disclosed to other State agencies or third parties in the normal course of business or as needed to comply with statutory or regulatory requirements, including Freedom of Information Act requests. Our office will appropriately secure your personal information. If you have any questions about our use or your personal information, please contact DEP's Chief Privacy Officer at depprivacyofficer@wv.gov.

Facsimile:

304-884-1690

WW-6A3	
(1/12)	

Notice Time Requirement: Notice shall be provided at least SEVEN (7) days but no more than FORTY-FIVE (45) days pa	
entry Date of Notice: 4/18/2019	Date of Planned Entry: 4/25/2019

Delivery method pursuant to West Virginia Code § 22-6A-10a

PERSONAL
SERVICE

REGISTERED MAIL METHOD OF DELIVERY THAT REQUIRES A RECEIPT OR SIGNATURE CONFIRMATION

Pursuant to West Virginia Code § 22-6A-10(a), Prior to filing a permit application, the operator shall provide notice of planned entry on to the surface tract to conduct any plat surveys required pursuant to this article. Such notice shall be provided at least seven days but no more than forty-five days prior to such entry to: (1) The surface owner of such tract; (2) to any owner or lessee of coal seams beneath such tract that has filed a declaration pursuant to section thirty-six, article six, chapter twenty-two of this code; and (3) any owner of minerals underlying such tract in the county tax records. The notice shall include a statement that copies of the state Erosion and Sediment Control Manual and the statutes and rules related to oil and gas exploration and production may be obtained from the Secretary, which statement shall include contact information, including the address for a web page on the Secretary's web site, to enable the surface owner to obtain copies from the secretary.

#### Notice is hereby provided to:

□ SURFACE OWNER(s)	COAL OWNER OR LESSEE	
Name:	Name:	
Address:	Address:	
Name:	MINERAL OWNER(s)	
Address:	Name: Kelly Thomason	
Name:	Address: 267 Wilber Dr. NE Apt. 2	
Address:	North Canton, OH 44720	
	"please attach additional forms if necessary	

# Notice is hereby given:

Pursuant to West Virginia Code § 22-6A-10(a), notice is hereby given that the undersigned well operator is planning entry to conduct a plat survey on the tract of land as follows:

State:	West Virginia	Approx. Latitude & Longitude:	39.792781, -80.608055	
County:	Marshall	Public Road Access:	Grapevine Road CR 25/31	RECEIVED
District:	Liberty	Watershed:	Upper Fish Creek	Office of Oil and Gas
Quadrangle:	Cameron	Generally used farm name:	Charles Jamison	0 0004
	1		the second se	DEC 1 3 2021

Copies of the state Erosion and Sediment Control Manual and the statutes and rules related to oil and gas exploration and production may be obtained from the Secretary, at the WV Department of Environmental Protection headquarters, located at 601 57<sup>th</sup> Streep SEgmental Protection Charleston, WV 25304 (304-926-0450). Copies of such documents or additional information related to horizontal drilling may be obtained from the Secretary by visiting www.dep.wy.gov/oil-and-gas/pages/default.aspx.

Notice is hereby given by:

Well Operator:	SWN PRODUCTION COMPANY, LLC	Address:	1300 Fort Pierpont Dr., Suite 201	
Telephone:	304-884-1610		Morgantown, WV 26508	
Email:	brittany_woody@swn.com	Facsimile:	304-884-1690	

#### Oil and Gas Privacy Notice:



Notice Time Requirement: Notice shall be provided at least SEVEN (7) days but no more than FORTY-FIVE (45) days prior to entry Date of Notice: 4/18/2019 Date of Planned Entry: 4/25/2019

Delivery method pursuant to West Virginia Code § 22-6A-10a

PERSONAL			
SERVICE			

REGISTERED MAIL METHOD OF DELIVERY THAT REQUIRES A RECEIPT OR SIGNATURE CONFIRMATION

Pursuant to West Virginia Code § 22-6A-10(a), Prior to filing a permit application, the operator shall provide notice of planned entry on to the surface tract to conduct any plat surveys required pursuant to this article. Such notice shall be provided at least seven days but no more than forty-five days prior to such entry to: (1) The surface owner of such tract; (2) to any owner or lessee of coal seams beneath such tract that has filed a declaration pursuant to section thirty-six, article six, chapter twenty-two of this code; and (3) any owner of minerals underlying such tract in the county tax records. The notice shall include a statement that copies of the state Erosion and Sediment Control Manual and the statutes and rules related to oil and gas exploration and production may be obtained from the Secretary, which statement shall include contact information, including the address for a web page on the Secretary's web site, to enable the surface owner to obtain copies from the secretary.

#### Notice is hereby provided to:

□ SURFACE OWNER(s)	COAL OWNER OR LESSEE	
Name:	Name:	
Address:	Address:	
Name:	MINERAL OWNER(s)	
	Name: Gary Hosking	
Name:	Address: B47 Basswood Ave	
Address:	Canal Fulton, OH 44614	
	*please attach additional forms if necessary	

# Notice is hereby given:

Pursuant to West Virginia Code § 22-6A-10(a), notice is hereby given that the undersigned well operator is planning entry to conduct a plat survey on the tract of land as follows:

State:	West Virginia	Approx. Latitude & Longitude:	39.792781, -80.608056	Office of Oil and Gas
County:	Marshall	Public Road Access:	Grapevine Road CR 25/31	
District:	Liberty	Watershed:	Upper Fish Creek	DEC 1 3 2021
Quadrangle:	Cameron	Generally used farm name:	Charles Jamison	
				111111

WV Department of

Copies of the state Erosion and Sediment Control Manual and the statutes and rules related to oil and gas exploration and production may be obtained from the Secretary, at the WV Department of Environmental Protection headquarters, located at 601 57<sup>th</sup> Street, SE, Charleston, WV 25304 (304-926-0450). Copies of such documents or additional information related to horizontal drilling may be obtained from the Secretary by visiting <u>www.dep.wv.gov/oil-and-gas/pages/default.aspx</u>.

Notice is hereby given by:

Well Operator:	SWN PRODUCTION COMPANY, LLC	Address:	1300 Fort Pierpont Dr., Suite 201	
Telephone:	304-884-1610		Morganiown, WV 26508	
Email:	britteny_woody@swn.com	Facsimile:	304-884-1690	

#### Oil and Gas Privacy Notice:



Notice Time Requirement: No	tice shall be provided at least SEVEN (7) days but no more than FORTY-FIVE (45) days prior to
entry Date of Notice: 4/18/2019	Date of Planned Entry: 4/25/2019

Delivery method pursuant to West Virginia Code § 22-6A-10a

PERSONAL
SERVICE

REGISTERED MAIL METHOD OF DELIVERY THAT REQUIRES A RECEIPT OR SIGNATURE CONFIRMATION

Pursuant to West Virginia Code § 22-6A-10(a), Prior to filing a permit application, the operator shall provide notice of planned entry on to the surface tract to conduct any plat surveys required pursuant to this article. Such notice shall be provided at least seven days but no more than forty-five days prior to such entry to: (1) The surface owner of such tract; (2) to any owner or lessee of coal seams beneath such tract that has filed a declaration pursuant to section thirty-six, article six, chapter twenty-two of this code; and (3) any owner of minerals underlying such tract in the county tax records. The notice shall include a statement that copies of the state Erosion and Sediment Control Manual and the statutes and rules related to oil and gas exploration and production may be obtained from the Secretary, which statement shall include contact information, including the address for a web page on the Secretary's web site, to enable the surface owner to obtain copies from the secretary.

Notice is hereby provided to:

□ SURFACE OWNER(s)	COAL OWNER OR LESSEE	
Name:	Name:	
Address:	Address:	
Name:		
Address:	MINERAL OWNER(s)	
	Name: Black Gold Group, LTD	
Name:	Address: PO Box 85	
Address:	Stratsburg, OH 44680	
	"please attach additional forms if necessary	

# Notice is hereby given:

Pursuant to West Virginia Code § 22-6A-10(a), notice is hereby given that the undersigned well operator is planning entry to conduct a plat survey on the tract of land as follows:

State:	West Virginia	Approx. Latitude & Longitude:	39.792781, -80.608056	
County:	Marshall	Public Road Access:	Grapevine Road CR 25/31	
District:	Liberty	Watershed:	Upper Fish Creek	
Quadrangle:	Cameron	Generally used farm name:	Charles Jamison	

Copies of the state Erosion and Sediment Control Manual and the statutes and rules related to oil and gas exploration and production may be obtained from the Secretary, at the WV Department of Environmental Protection headquarters, located at 601 57<sup>th</sup> Street, SE, Charleston, WV 25304 (304-926-0450). Copies of such documents or additional information related to horizontal drilling may be celled obtained from the Secretary by visiting <u>www.dep.wv.gov/oil-and-gas/pages/default.aspx</u>.

Email:	brittany_woody@swn.com	Facsimile:	304-884-1690	
Telephone:	304-884-1610		Morgantown, WV 26508	Environmental Protection
	SWN PRODUCTION COMPANY, LLC	Address:	1300 Fort Plerpont Dr., Suite 201	WV Department of Environmental Protection
Notice is here	by given by:			DECICI

# Oil and Gas Privacy Notice:



# STATE OF WEST VIRGINIA DEPARTMENT OF ENVIRONMENTAL PROTECTION, OFFICE OF OIL AND GAS NOTICE OF ENTRY FOR PLAT SURVEY

Notice Time Requirement: N	lotice shall be provided at least SEVEN (7) days but no more than FORTY-FIVE (45) days prior to
entry	
Date of Notice: 4/18/2019	Date of Planned Entry: 4/25/2019

Delivery method pursuant to West Virginia Code § 22-6A-10a

PERSONAL	=	REGISTERED
SERVICE		MAIL

METHOD OF DELIVERY THAT REQUIRES A RECEIPT OR SIGNATURE CONFIRMATION

Pursuant to West Virginia Code § 22-6A-10(a), Prior to filing a permit application, the operator shall provide notice of planned entry on to the surface tract to conduct any plat surveys required pursuant to this article. Such notice shall be provided at least seven days but no more than forty-five days prior to such entry to: (1) The surface owner of such tract; (2) to any owner or lessee of coal seams beneath such tract that has filed a declaration pursuant to section thirty-six, article six, chapter twenty-two of this code; and (3) any owner of minerals underlying such tract in the county tax records. The notice shall include a statement that copies of the state Erosion and Sediment Control Manual and the statutes and rules related to oil and gas exploration and production may be obtained from the Secretary, which statement shall include contact information, including the address for a web page on the Secretary's web site, to enable the surface owner to obtain copies from the secretary.

#### Notice is hereby provided to:

SURFACE OWNER(s)	COAL OWNER OR LESSEE
Name:	Name:
Address:	Address:
Name:	
Address:	MINERAL OWNER(s)
	Name: Naomi Daiger
Name:	Address: 15372 Marshallville St. NW
Address:	Canal Fulton, OH 44614
	*please attach additional forms if necessary

# Notice is hereby given:

Pursuant to West Virginia Code § 22-6A-10(a), notice is hereby given that the undersigned well operator is planning entry to conduct a plat survey on the tract of land as follows:

State:	West Virginia	Approx. Latitude & Longitude:	39.792781, -80.608056	
County:	Marshall	Public Road Access:	Grapevine Road CR 25/31	
District:	Liberty	Watershed:	Upper Fish Creek	
Quadrangle:	Cameron	Generally used farm name:	Charles Jamison	

Copies of the state Erosion and Sediment Control Manual and the statutes and rules related to oil and gas exploration and production may be obtained from the Secretary, at the WV Department of Environmental Protection headquarters, located at 601 57<sup>th</sup> Street, SE, Charleston, WV 25304 (304-926-0450). Copies of such documents or additional information related to horizontal drilling master CEVED obtained from the Secretary by visiting <u>www.dep.wv.gov/oil-and-gas/pages/default.aspx</u>.

Email:	brittany_woody@swn.com	Facsimile:	304-884-1690		
Telephone:	304-884-1510		Morgantown, WV 26508	Environmental Protection	
	SWN PRODUCTION COMPANY, LLC	Address:	1300 Fort Pierpont Dr., Suite 201	wy Department of	WV Department of Environmental Protectio
Notice is here	by given by:			DEC I O LOL.	

# Oil and Gas Privacy Notice:

The Office of Oil and Gas processes your personal information, such as name, address and telephone number, as part of our regulatory duties. Your personal information may be disclosed to other State agencies or third parties in the normal course of business or as needed to comply with statutory or regulatory requirements, including Freedom of Information Act requests. Our office will appropriately secure your personal information. If you have any questions about our use or your personal information, please contact DEP's Chief Privacy Officer at depprivacyofficer@wv.gov.



DEC 1 3 2021

Notice Time Requirement: Notice shall be provided at least SEVEN (7) days but no more than FORTY-FIVE (45) days prior to entry
Date of Notice: 4/18/2019 Date of Planned Entry: 4/25/2019

Delivery method pursuant to West Virginia Code § 22-6A-10a

PERSONAL	REGISTERED	☐ METHOD OF DELIVERY THAT REQUIRES A
SERVICE	MAIL	RECEIPT OR SIGNATURE CONFIRMATION

Pursuant to West Virginia Code § 22-6A-10(a), Prior to filing a permit application, the operator shall provide notice of planned entry on to the surface tract to conduct any plat surveys required pursuant to this article. Such notice shall be provided at least seven days but no more than forty-five days prior to such entry to: (1) The surface owner of such tract; (2) to any owner or lessee of coal seams beneath such tract that has filed a declaration pursuant to section thirty-six, article six, chapter twenty-two of this code; and (3) any owner of minerals underlying such tract in the county tax records. The notice shall include a statement that copies of the state Erosion and Sediment Control Manual and the statutes and rules related to oil and gas exploration and production may be obtained from the Secretary, which statement shall include contact information, including the address for a web page on the Secretary's web site, to enable the surface owner to obtain copies from the secretary.

Notice is hereby provided to:

□ SURFACE OWNER(s)	COAL OWNER OR LESSEE	
Name:		
Address:	Address:	
Name: Address:	MINERAL OWNER(s)	
	Name: Charles J. Bruhn /	
Name:	Address: 6692 Hampton Dr.	
Address:	San Jose, CA 95120	
	*please attach additional forms if necessary	

#### Notice is hereby given:

Pursuant to West Virginia Code § 22-6A-10(a), notice is hereby given that the undersigned well operator is planning entry to conduct a plat survey on the tract of land as follows:

State:	West Virginia	Approx. Latitude & Longitude:	39.792781, -80.608056	-
County:	Marshall	Public Road Access:	Grapevine Road CR 25/31	
District:	Liberty	Watershed:	Upper Fish Creek	
Quadrangle:	Cameron	Generally used farm name:	Charles Jamison	

Copies of the state Erosion and Sediment Control Manual and the statutes and rules related to oil and gas exploration and production may be obtained from the Secretary, at the WV Department of Environmental Protection headquarters, located at 601 57<sup>th</sup> Street, SE, Charleston, WV 25304 (304-926-0450). Copies of such documents or additional information related to horizontal drilling may be obtained from the Secretary by visiting www.dep.wv.gov/oil-and-gas/pages/default.aspx. Office of Oil and Gas

 Notice is hereby given by:
 DEC 1 3 2021

 Well Operator:
 SWN PRODUCTION COMPANY, LLC
 Address:
 1300 Fort Plerpont Dr., Suite 201

 Telephone:
 304-884-1610
 Morgantown, WV 26508
 WV Department of Environmental Protection

 Email:
 brittany\_woody@swn.com
 Facsimile:
 304-884-1690

#### Oil and Gas Privacy Notice:



Date of Notic	ce: 4/18/2019 Date of Pla	anned Entry: 4/25/2019	
Delivery met	thod pursuant to West Virginia (	Code § 22-6A-10a	
PERSO SERVIC		METHOD OF DELIVERY THAT RE RECEIPT OR SIGNATURE CONFIRME AND A SIGNATURE CONFIRME METHOD OF DELIVERY THAT RE RECEIPT OF DELIVERY THAT RE RE	
on to the surf but no more t beneath such owner of min and Sediment Secretary, wh enable the sur	ace tract to conduct any plat surve han forty-five days prior to such e tract that has filed a declaration pu erals underlying such tract in the o t Control Manual and the statutes a hich statement shall include contact face owner to obtain copies from	Prior to filing a permit application, the operator ys required pursuant to this article. Such notice intry to: (1) The surface owner of such tract; (2) insuant to section thirty-six, article six, chapter t county tax records. The notice shall include a st and rules related to oil and gas exploration and p t information, including the address for a web put the secretary.	shall be provided at least seven days to any owner or lessee of coal seams wenty-two of this code; and (3) any atement that copies of the state Erosion roduction may be obtained from the
Notice is her	eby provided to:		
	CE OWNER(s)	COAL OWNER OR LE	
Name:		Name:	
Address:		Address:	
Name:			
Address:		I MINERAL OWNER(S)	
		Name: Mindy Cardinal, Vik/a Mindy M	arie Zufra
		Address: 10403 Red Rose Dr	/
Name:		Wadsworth, OH 44281	
		Inlease attach additional forms if ne	cessary
Name: Address: Notice is he	reby given:	*please attach additional forms if ne	
Name: Address: Notice is he Pursuant to W	reby given: Vest Virginia Code § 22-6A-10(a),	*please attach additional forms if ne notice is hereby given that the undersigned wel	
Name: Address: Notice is he Pursuant to Wa a plat survey	reby given:	*please attach additional forms if ne	
Name: Address: Notice is he Pursuant to W a plat survey State:	reby given: Vest Virginia Code § 22-6A-10(a), on the tract of land as follows:	*please attach additional forms if ne notice is hereby given that the undersigned wel Approx. Latitude & Longitude: Public Road Access:	operator is planning entry to conduct 39.792781, -80.508056 Grapevine Road CR 25/31
Name: Address: Notice is he Pursuant to W	reby given: Vest Virginia Code § 22-6A-10(a), on the tract of land as follows: West Virginia Marshall Uberty	*please attach additional forms if ne notice is hereby given that the undersigned wel Approx. Latitude & Longitude: Public Road Access:	l operator is planning entry to conduct 39.792781, -80.608056

may be obtained from the Secretary, at the WV Department of Environmental Protection headquarters, located at 601 57<sup>th</sup> Street, SE, Charleston, WV 25304 (304-926-0450). Copies of such documents or additional information related to horizontal drilling may be obtained from the Secretary by visiting <u>www.dep.wv.gov/oil-and-gas/pages/default.aspx</u>.

 Notice is hereby given by:
 DEC 1 3 2021

 Well Operator:
 SWN PRODUCTION COMPANY, LLC
 Address:
 1300 Fort Pierpont Dr., Suite 201
 DEC 1 3 2021

 Telephone:
 304-884-1610
 Morgantown, WV 26503
 MAX Department of

 Email:
 brittsny\_woody@swn.com
 Facsimile:
 304-884-1690
 Environmental Protection

### Oil and Gas Privacy Notice:



Notice Time Requirement: Notice shall be provided at least SEVEN (7) days but no more than FORTY-FIVE (45) days prior to entry Date of Notice: 4/19/2019 Date of Planned Entry: 4/25/2019

Delivery method pursuant to West Virginia Code § 22-6A-10a

PERSONAL	REGISTERED	METHOD OF DELIVERY THAT REQUIRES A
SERVICE	MAIL	RECEIPT OR SIGNATURE CONFIRMATION

Pursuant to West Virginia Code § 22-6A-10(a), Prior to filing a permit application, the operator shall provide notice of planned entry on to the surface tract to conduct any plat surveys required pursuant to this article. Such notice shall be provided at least seven days but no more than forty-five days prior to such entry to: (1) The surface owner of such tract; (2) to any owner or lessee of coal seams beneath such tract that has filed a declaration pursuant to section thirty-six, article six, chapter twenty-two of this code; and (3) any owner of minerals underlying such tract in the county tax records. The notice shall include a statement that copies of the state Erosion and Sediment Control Manual and the statutes and rules related to oil and gas exploration and production may be obtained from the Secretary, which statement shall include contact information, including the address for a web page on the Secretary's web site, to enable the surface owner to obtain copies from the secretary.

Notice is hereby provided to:

SURFACE OWNER(s)	COAL OWNER OR LESSEE
Name:	Name:
Address:	Address:
Name:	
Address:	MINERAL OWNER(s)
	Name: Michael Cunningham
Name:	Address: 3 Hemlock Dr
Address:	Canton, MA 02021
	*please attach additional forms if necessary

## Notice is hereby given:

Pursuant to West Virginia Code § 22-6A-10(a), notice is hereby given that the undersigned well operator is planning entry to conduct a plat survey on the tract of land as follows:

x. Latitude & Longitude: 39.792781, -80.608056	West Virginia	State:
Road Access: Grapevine Road CR 25/31	Marshall	County:
shed: Upper Fish Creek	Liberty	District:
ally used farm name: Charles Jamison	Cameron	Quadrangle:
shed: Upper Fish Creek		

Copies of the state Erosion and Sediment Control Manual and the statutes and rules related to oil and gas exploration and production may be obtained from the Secretary, at the WV Department of Environmental Protection headquarters, located at 601 57<sup>th</sup> Street, SE, Charleston, WV 25304 (304-926-0450). Copies of such documents or additional information related to horizontal drilling may be obtained from the Secretary by visiting <u>www.dep.wv.gov/oil-and-gas/pages/default.aspx</u>.

Office of Oil and Gas

Well Operator:		Address:	1300 Fort Pierpont Dr., Suite 201	DEC 1 3 2021
Telephone:	304-884-1610		Morgantown, WV 25508	DEC 10 cars
Email:	brittany_woody@swn.com	Facsimile:	304-884-1690	WV Department of
				Environmental Protection

# **Oil and Gas Privacy Notice:**

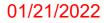


WW-6A3	
(1/12)	

entry		Home shan or prov	vided at least SEVEN (7) da	ys out no more ma	I FORTI-FILE (4	b) days prior to
Date of Notice	4/18/2019	Date of Pla	nned Entry: 4/25/2019			
		a second second second				
Delivery metho	od pursuant t	o West Virginia C	ode 3 22-0A-104			
D PERSON	AL 🔳	REGISTERED	METHOD OF DEL	IVERY THAT RE	EQUIRES A	
SERVICE		MAIL	RECEIPT OR SIGN	ATURE CONFIR	MATION	
on to the surfac but no more tha beneath such the owner of miner and Sediment C Secretary, whice enable the surfa	e tract to cond an forty-five da act that has file als underlying Control Manua th statement shace owner to o	luct any plat survey ays prior to such en ed a declaration pur such tract in the co I and the statutes ar nall include contact btain copies from th	Prior to filing a permit applie is required pursuant to this ar- try to: (1) The surface owne- rsuant to section thirty-six, a punty tax records. The notic nd rules related to oil and gas information, including the a he secretary.	rticle. Such notice s r of such tract; (2) t rticle six, chapter t e shall include a sta s exploration and p	shall be provided at to any owner or less wenty-two of this co atement that copies of roduction may be ob	least seven days ee of coal seams ode; and (3) any of the state Erosion otained from the
Notice is hereb	y provided to	2	2.7			
	COWNER(s)			LOWNER OR LE		
Name:			Name:			-0
Address:			Address:			-
						-
Address:				ERAL OWNER(s)		
Name: Barbara Jean Bruhn						
Name:			Address:	527 21st St. NW	1	
Address:				1718 h additional forms if ne		
Notice is here	hv given.				costiy	
i otico io nori	st Virginia Co		notice is hereby given that th	e undersigned well	l operator is plannin	g entry to conduct
a plat survey on	the tract of la	and as follows.	a design and the state	As a constant		
a plat survey on State:	West Mrginia	en en cargene		ude & Longitude:	39.792781, -80.608056	
a plat survey on State: <u>V</u> County: <u>1</u>	West Virginia Marshall		Public Road /		Grapevine Road CR 25/3	
a plat survey on State: <u>v</u> County: <u>r</u> District: <u>r</u>	West Virginia Marshall Liberty		Public Road / Watershed:	Access:	Grapevine Road CR 25/3 Upper Fish Creek	1
a plat survey on State: <u>V</u> County: <u>1</u> District: <u>1</u>	West Virginia Marshall Liberty		Public Road / Watershed:		Grapevine Road CR 25/3	
a plat survey on State: <u>V</u> County: <u>P</u> District: <u>I</u> Quadrangle: <u>C</u> Copies of the st nay be obtained Charleston, WV obtained from t	West Virginia Marshall Liberty Cameron ate Erosion and d from the Sec / 25304 (304- he Secretary b	nd Sediment Contro cretary, at the WV E 926-0450). Copies by visiting <u>www.dep</u>	Public Road / Watershed:	Access: d farm name: d rules related to of l Protection headquional information r	Grapevine Road CR 25/3 Upper Fish Creek Charles Jamison il and gas exploratio uarters, located at 60	n and production D1 57 <sup>th</sup> Street, SE, drilling may be
a plat survey on State: <u>V</u> County: <u>P</u> District: <u>I</u> Quadrangle: <u>C</u> Copies of the st may be obtained Charleston, WV obtained from t	West Virginia Marshall Liberty Cameron ate Erosion and d from the Sec / 25304 (304- he Secretary b eby given by:	nd Sediment Contro cretary, at the WV I 926-0450). Copies by visiting <u>www.dep</u>	Public Road / Watershed: Generally use I Manual and the statutes an Department of Environmenta s of such documents or addit p.wv.gov/oil-and-gas/pages/o	Access: d farm name: d rules related to of l Protection headqu ional information r default.aspx.	Grapevine Road CR 25/3 Upper Fish Creek Charles Jamison il and gas exploratio uarters, located at 60 elated to horizontal	n and production DI 57 <sup>th</sup> Street, SE, drilling may be RECEIVED Office of Oil and Gas
a plat survey on State: <u>V</u> County: <u>P</u> District: <u>I</u> Quadrangle: <u>C</u> Copies of the st nay be obtained Charleston, WV obtained from t Notice is here Well Operator:	West Virginia Marshall Liberty Cameron ate Erosion and d from the Sec / 25304 (304- he Secretary b eby given by: SWN PRODUCTI	nd Sediment Contro cretary, at the WV E 926-0450). Copies by visiting <u>www.dep</u>	Public Road / Watershed: Generally use	Access: d farm name: d rules related to of l Protection headqu ional information r default.aspx.	Grapevine Road CR 25/3 Upper Fish Creek Charles Jamison il and gas exploratio uarters, located at 60 elated to horizontal Suite 201	n and production 11 57 <sup>th</sup> Street, SE, drilling may be
a plat survey on State: <u>V</u> County: <u>I</u> District: <u>I</u> Quadrangle: <u>C</u> Copies of the st may be obtaine Charleston, WV	West Virginia Marshall Liberty Cameron ate Erosion and d from the Sec / 25304 (304- he Secretary b eby given by:	nd Sediment Contro cretary, at the WV E 926-0450). Copies y visiting <u>www.der</u> : ion company, LLC	Public Road / Watershed: Generally use I Manual and the statutes an Department of Environmenta s of such documents or addit p.wv.gov/oil-and-gas/pages/o	Access: d farm name: d rules related to of l Protection headqu ional information r default.aspx.	Grapevine Road CR 25/3 Upper Fish Creek Charles Jamison il and gas exploratio uarters, located at 60 elated to horizontal Suite 201	n and production DI 57 <sup>th</sup> Street, SE, drilling may be RECEIVED Office of Oil and Gas

#### Oil and Gas Privacy Notice:

The Office of Oil and Gas processes your personal information, such as name, address and telephone number, as part of our regulatory duties. Your personal information may be disclosed to other State agencies or third parties in the normal course of business or as needed to comply with statutory or regulatory requirements, including Freedom of Information Act requests. Our office will appropriately secure your personal information. If you have any questions about our use or your personal information, please contact DEP's Chief Privacy Officer at depprivacyofficer@wv.gov.



Notice Time Requirement: Notice shall be provided at least SEVEN (7) days but no more than FORTY-FIVE (45) days prior to entry Date of Notice: 4/18/2019 Date of Planned Entry: 4/25/2019

Delivery method pursuant to West Virginia Code § 22-6A-10a

PERSONAL	
SERVICE	

REGISTERED MAIL METHOD OF DELIVERY THAT REQUIRES A RECEIPT OR SIGNATURE CONFIRMATION

Pursuant to West Virginia Code § 22-6A-10(a), Prior to filing a permit application, the operator shall provide notice of planned entry on to the surface tract to conduct any plat surveys required pursuant to this article. Such notice shall be provided at least seven days but no more than forty-five days prior to such entry to: (1) The surface owner of such tract; (2) to any owner or lessee of coal seams beneath such tract that has filed a declaration pursuant to section thirty-six, article six, chapter twenty-two of this code; and (3) any owner of minerals underlying such tract in the county tax records. The notice shall include a statement that copies of the state Erosion and Sediment Control Manual and the statutes and rules related to oil and gas exploration and production may be obtained from the Secretary, which statement shall include contact information, including the address for a web page on the Secretary's web site, to enable the surface owner to obtain copies from the secretary.

Notice is hereby provided to:

SURFACE OWNER(s)	COAL OWNER OR LESSEE	
Name:	Name:	
Address:	Address:	
Name:	-	
Address:	MINERAL OWNER(s)	
	Name: Darren Gosney	
Name:	Address: 3333 Crist Rd	
Address:	Springfield, OH 45502	
	*please attach additional forms if necessary	

# Notice is hereby given:

Pursuant to West Virginia Code § 22-6A-10(a), notice is hereby given that the undersigned well operator is planning entry to conduct a plat survey on the tract of land as follows:

State:	West Virginia	Approx. Latitude & Longitude:	39.792781, -80.608056	
County:	Marshall	Public Road Access:	Grapevine Road CR 25/31	
District:	Liberty	Watershed:	Upper Fish Creek	
Quadrangle:	Cameron	Generally used farm name:	Charles Jamison	

Copies of the state Erosion and Sediment Control Manual and the statutes and rules related to oil and gas exploration and production may be obtained from the Secretary, at the WV Department of Environmental Protection headquarters, located at 601 57<sup>th</sup> Street, SE, Charleston, WV 25304 (304-926-0450). Copies of such documents or additional information related to horizontal drilling may be obtained from the Secretary by visiting <u>www.dep.wv.gov/oil-and-gas/pages/default.aspx</u>.

Email:	brittany_woody@swn.com	Facsimile:	304-884-1690	WV Department of Environmental Protection
Telephone:	304-884-1610		Morgantown, WV 26508	
Well Operator:		Address:	1300 Fort Pierpont Dr., Suite 201	DEC 1 3 2021
Notice is here	hu giyon hu			Office of Oil and Gas

# Oil and Gas Privacy Notice:



Notice Time Requirement: N	Notice shall be provided at least SEVEN (7) days but no more than FORTY-FIVE (45) days prior to
entry	
Date of Notice: 4/18/2019	Date of Planned Entry: 4/25/2019

Delivery method pursuant to West Virginia Code § 22-6A-10a

-	PERSONAL	
	SERVICE	

REGISTERED MAIL METHOD OF DELIVERY THAT REQUIRES A RECEIPT OR SIGNATURE CONFIRMATION

Pursuant to West Virginia Code § 22-6A-10(a), Prior to filing a permit application, the operator shall provide notice of planned entry on to the surface tract to conduct any plat surveys required pursuant to this article. Such notice shall be provided at least seven days but no more than forty-five days prior to such entry to: (1) The surface owner of such tract; (2) to any owner or lessee of coal seams beneath such tract that has filed a declaration pursuant to section thirty-six, article six, chapter twenty-two of this code; and (3) any owner of minerals underlying such tract in the county tax records. The notice shall include a statement that copies of the state Erosion and Sediment Control Manual and the statutes and rules related to oil and gas exploration and production may be obtained from the Secretary, which statement shall include contact information, including the address for a web page on the Secretary's web site, to enable the surface owner to obtain copies from the secretary.

Notice is hereby provided to:

□ SURFACE OWNER(s)	COAL OWNER OR LESSEE
Name:	Name:
Address:	Address:
Name:	
Address:	MINERAL OWNER(s)
	Name: Karen S. Wiley
Name:	Address: 11519 Domina ST
Address:	Richmond, TX 77406
	*please attach additional forms if necessary

### Notice is hereby given:

Pursuant to West Virginia Code § 22-6A-10(a), notice is hereby given that the undersigned well operator is planning entry to conduct a plat survey on the tract of land as follows:

State:	West Virginia	Approx. Latitude & Longitude:	39.792781, -80.608056
County:	Marshall	Public Road Access:	Grapevine Road CR 25/31
District:	Liberty	Watershed:	Upper Fish Creek
Quadrangle:	Cameron	Generally used farm name:	Charles Jamison
Quadrangle:	Cameron		

Copies of the state Erosion and Sediment Control Manual and the statutes and rules related to oil and gas exploration and production may be obtained from the Secretary, at the WV Department of Environmental Protection headquarters, located at 601 57<sup>th</sup> Street, SE, Charleston, WV 25304 (304-926-0450). Copies of such documents or additional information related to horizontal drilling may be obtained from the Secretary by visiting <u>www.dep.wv.gov/oil-and-gas/pages/default.aspx</u>.

Telephone: Email:	304-884-1610 brittany_woody@swn.com	Facsimile:	Morgantown, WV 26508 304-884-1690	What states in the of Encountration
Well Operator:	SWN PRODUCTION COMPANY, LLC	Address:	1300 Fort Pierpont Dr., Suite 201	DEC 1 3 2021
Notice is here	by given by:			Office of Cil and Gas

# Oil and Gas Privacy Notice:



Notice Time Requirement: N	lotice shall be provided at least SEVEN (7) days but no more than FORTY-FIVE (45) days prior to
entry	
Date of Notice: 4/18/2019	Date of Planned Entry: 4/25/2019

Delivery method pursuant to West Virginia Code § 22-6A-10a

D PERSO	ONAL 🔳 REGIS	STERED I METHOD OF DELIVERY THAT REQUIRES A
SERVI	CE MAIL	RECEIPT OR SIGNATURE CONFIRMATION

Pursuant to West Virginia Code § 22-6A-10(a), Prior to filing a permit application, the operator shall provide notice of planned entry on to the surface tract to conduct any plat surveys required pursuant to this article. Such notice shall be provided at least seven days but no more than forty-five days prior to such entry to: (1) The surface owner of such tract; (2) to any owner or lessee of coal seams beneath such tract that has filed a declaration pursuant to section thirty-six, article six, chapter twenty-two of this code; and (3) any owner of minerals underlying such tract in the county tax records. The notice shall include a statement that copies of the state Erosion and Sediment Control Manual and the statutes and rules related to oil and gas exploration and production may be obtained from the Secretary, which statement shall include contact information, including the address for a web page on the Secretary's web site, to enable the surface owner to obtain copies from the secretary.

#### Notice is hereby provided to:

□ SURFACE OWNER(s)	COAL OWNER OR LESSEE
Name:	Name:
Address:	Address:
Name:	
Address:	MINERAL OWNER(s)
	Name: Sharon Sue Tuersley
Name:	Address: 3250 Stillwater Ave NW
Address:	Canton, CH 44708
	*please attach additional forms if necessary

# Notice is hereby given:

Pursuant to West Virginia Code § 22-6A-10(a), notice is hereby given that the undersigned well operator is planning entry to conduct a plat survey on the tract of land as follows:

West Virginia	Approx. Latitude & Longitude:	39.792781, -80.608055
Marshall	Public Road Access:	Grapevine Road CR 25/31
Liberty	Watershed:	Upper Fish Creek
Cameron	Generally used farm name:	Charles Jamison
	Marshall Liberty	Marshall         Public Road Access:           Liberty         Watershed:

Copies of the state Erosion and Sediment Control Manual and the statutes and rules related to oil and gas exploration and production may be obtained from the Secretary, at the WV Department of Environmental Protection headquarters, located at 601 57<sup>th</sup> Street, SE, Charleston, WV 25304 (304-926-0450). Copies of such documents or additional information related to horizontal drilling may be obtained from the Secretary by visiting <u>www.dep.wv.gov/oil-and-gas/pages/default.aspx</u>.

RECEIVED Office of Oil and Gas

Well Operator:	SWN PRODUCTION COMPANY, LLC	Address:	1300 Fort Pierpont Dr., Suite 201	DEC 1 3 2021
Telephone:	304-884-1510		Morgantown, WV 26508	520 1 - 5227
Email:	brittany_woody@swn.com	Facsimile:	304-884-1690	WV Department of
				Protection

# Oil and Gas Privacy Notice:



	Requirement:	Notice shall be provi	ided at leas	t SEVEN (7) da	ys but no more tha	n FORTY-FIVE (45) da	ys prior to
entry		Date of Plan	and Fatas	4/25/2019			
Date of Noti	ce: 4/18/2019	Date of Plan	ned Entry	4/23/2013			
elivery me	thod pursuant	to West Virginia Co	de § 22-6A	a-10a			
D PERSO	NAL 🔳	REGISTERED	□ ME	THOD OF DEL	IVERY THAT RE	EQUIRES A	
SERVIC		MAIL			ATURE CONFIR		
on to the surf out no more to beneath such owner of min and Sedimen Secretary, wh	ace tract to con than forty-five of tract that has fi- nerals underlyin t Control Manu- hich statement s	duct any plat surveys days prior to such entr iled a declaration purs g such tract in the cou al and the statutes and	required p ry to: (1) The uant to sec inty tax rec d rules relation	ursuant to this ar he surface owner tion thirty-six, a ords. The notic ted to oil and gas , including the a	ticle. Such notice : r of such tract; (2) rticle six, chapter t e shall include a sta s exploration and p	shall provide notice of p shall be provided at least to any owner or lessee of wenty-two of this code; a atement that copies of the roduction may be obtain age on the Secretary's we	seven days coal seams and (3) any e state Erosion ed from the
lotice is her	eby provided t	to:					
SURFA	CE OWNER(s)			COAL	OWNER OR LE	SSEE	
lame:				Name:			
ddress:			÷	Address:			
Jame.	-	_	-				
ddress:				MINE	RAL OWNER(s)		
				Name: Gar	y Fletcher	1	
ame:				Address: 381 Jim Corbin Rd			
ddress:				Franklin, NC 2			
				*please attac	h additional forms if ne	cessary	
Pursuant to W plat survey state:	on the tract of I West Virginia	ode § 22-6A-10(a), no land as follows:	otice is here	Approx. Latit	ude & Longitude:	l operator is planning ent	ry to conduct
ounty: istrict:	Marshall			Public Road A Watershed:	ccess:	Grapevine Road CR 25/31 Upper Fish Creek	
uadrangle:	Cameron			Generally use	d farm name.	Charles Jamison	
uaurangie.	Gameron			Generally use	u tatin name.	Unenes Januach	
hay be obtain harleston, V	ned from the Se VV 25304 (304	cretary, at the WV D	epartment of such doc	of Environmenta suments or additi	l Protection headq onal information r	il and gas exploration and uarters, located at 601 57 elated to horizontal drilli	th Street, SE,
Indian de La	ushe alarm to						RECEIVED Office of Oil and Ga
	reby given by			Address:	1000 5-1 5	0.9- 001	Unice of Orland Go
elephone:		TION COMPANY, LLC	- 20	Audress:	1300 Fort Pierpont Dr.,		DEC 1 3 2021
mail:	304-884-1610 brittany woodyd			Facsimile:	Morgantown, WV 26508 304-884-1690	,	
and the state of t	DIMENTY WORKING	Change Califier		L HWOITING.			

WV Department of Environmental Protection

# Oil and Gas Privacy Notice:

brittany\_woody@swn.com

The Office of Oil and Gas processes your personal information, such as name, address and telephone number, as part of our regulatory duties. Your personal information may be disclosed to other State agencies or third parties in the normal course of business or as needed to comply with statutory or regulatory requirements, including Freedom of Information Act requests. Our office will appropriately secure your personal information. If you have any questions about our use or your personal information, please contact DEP's Chief Privacy Officer at depprivacyofficer@wv.gov.

Facsimile: 304-884-1690



Notice Time Requirement: Notice shall be provided at least SEVEN (7) days but no more than FORTY-FIVE (45) days prior to entry Date of Notice: 4/18/2019 Date of Planned Entry: 4/25/2019

Delivery method pursuant to West Virginia Code § 22-6A-10a

PERSONAL	REGISTERED	METHOD OF DELIVERY THAT REQUIRES A
SERVICE	MAIL	RECEIPT OR SIGNATURE CONFIRMATION

Pursuant to West Virginia Code § 22-6A-10(a), Prior to filing a permit application, the operator shall provide notice of planned entry on to the surface tract to conduct any plat surveys required pursuant to this article. Such notice shall be provided at least seven days but no more than forty-five days prior to such entry to: (1) The surface owner of such tract; (2) to any owner or lessee of coal seams beneath such tract that has filed a declaration pursuant to section thirty-six, article six, chapter twenty-two of this code; and (3) any owner of minerals underlying such tract in the county tax records. The notice shall include a statement that copies of the state Erosion and Sediment Control Manual and the statutes and rules related to oil and gas exploration and production may be obtained from the Secretary, which statement shall include contact information, including the address for a web page on the Secretary's web site, to enable the surface owner to obtain copies from the secretary.

#### Notice is hereby provided to:

SURFACE OWNER(s)	COAL OWNER OR LESSEE
Name:	Name:
Address:	Address:
Name:	
Address:	MINERAL OWNER(s)
	Name: Dennis Gosney
Name:	Address: 914 W. Dorothy Ln
Address:	Dayton, OH 45409
	*please attach additional forms if necessary

#### Notice is hereby given:

Pursuant to West Virginia Code § 22-6A-10(a), notice is hereby given that the undersigned well operator is planning entry to conduct a plat survey on the tract of land as follows:

State:	West Virginia	Approx. Latitude & Longitude:	39.792781, -30.608056	
County:	Marshall	Public Road Access:	Grapevine Road CR 25/31	
District:	Liberty	Watershed:	Upper Fish Creek	
Quadrangle:	Cameron	Generally used farm name:	Charles Jamison	

Copies of the state Erosion and Sediment Control Manual and the statutes and rules related to oil and gas exploration and production may be obtained from the Secretary, at the WV Department of Environmental Protection headquarters, located at 601 57th Street, SE, Charleston, WV 25304 (304-926-0450). Copies of such documents or additional information related to horizontal drilling may be obtained from the Secretary by visiting www.dep.wv.gov/oil-and-gas/pages/default.aspx.

RECEIVED Office of Oil and Gas DEC 1 3 2021 Well Operator: SWN PRODUCTION COMPANY, LLC Address: 1300 Fort Pierpont Dr., Suite 201 Morgantown, WV 26508

#### **Oil and Gas Privacy Notice:**

304-884-1610

brittany\_woody@swn.com

Notice is hereby given by:

Telephone:

Email:

The Office of Oil and Gas processes your personal information, such as name, address and telephone number, as part of our regulatory duties. Your personal information may be disclosed to other State agencies or third parties in the normal course of business or as needed to comply with statutory or regulatory requirements, including Freedom of Information Act requests. Our office will appropriately secure your personal information. If you have any questions about our use or your personal information, please contact DEP's Chief Privacy Officer at depprivacyofficer@wv.gov.

Facsimile:

304-884-1590



WAY Dopa quent of

Trolec Protec

Delivery me	thod pursuant	to West Virginia C	ode § 2	22-6A-10a		
D PERSC		REGISTERED		METHOD OF DELIVERY THAT R		
SERVIC	CE	MAIL		RECEIPT OR SIGNATURE CONFIL	RMATION	
on to the surf but no more beneath such owner of min and Sedimen Secretary, wh enable the su	face tract to cond than forty-five d tract that has fil nerals underlying at Control Manua hich statement sl urface owner to c	duct any plat survey. ays prior to such en- led a declaration pur- g such tract in the co al and the statutes an hall include contact obtain copies from the	s requi try to: suant to unty ta d rules inform	o filing a permit application, the operato red pursuant to this article. Such notice (1) The surface owner of such tract; (2) to section thirty-six, article six, chapter t ax records. The notice shall include a st is related to oil and gas exploration and p ation, including the address for a web p etary.	shall be provided at least seven days to any owner or lessee of coal seams twenty-two of this code; and (3) any atement that copies of the state Erosion production may be obtained from the	
Notice is her	reby provided to	D:				
SURFA	CE OWNER(s)			COAL OWNER OR LE	ESSEE	
Name:				Name:		
Address:			-	Address:		
Name:			1			
Address:			-	MINERAL OWNER(s)		
				Name: David Shayne Fromhant	1	
Name:			÷0	Address: 10052 Bedford Rd		
Address:			-	Spring Hill, HL 34608		
			-	*please attach additional forms if ne	ecessary	
Notice is he Pursuant to V	ereby given: West Virginia Co on the tract of la West Virginia		otice i	s hereby given that the undersigned wel Approx. Latitude & Longitude:		
	Marshall			Public Road Access:	Grapevine Road CR 25/31	
State:	Interi de servi					
	Liberty			Generally used farm name:		
State:	Ivial Silian		_	Watershed:	Upper Fish Creek Charles Jamison	

Notice is here	by given by:			Office of Oil and Gas
	SWN PRODUCTION COMPANY, LLC	Address:	1300 Fort Pierpont Dr., Suite 201	DEC 1 3 2021
Telephone:	304-884-1610		Morgantown, WV 26508	DEC 102021
Email:	brittany_woody@swn.com	Facsimile:	304-884-1690	WW Department of
				Environmental Protection

# Oil and Gas Privacy Notice:



entry Date of Notice: 4/18/2019		vided at least SEVEN (7) days but no more than FORTY-FIVE (45) days prior to nned Entry: 4/25/2019
Delivery method pursu	ant to West Virginia C	ode § 22-6A-10a
PERSONAL     SERVICE	REGISTERED MAIL	METHOD OF DELIVERY THAT REQUIRES A RECEIPT OR SIGNATURE CONFIRMATION
on to the surface tract to but no more than forty-to beneath such tract that h owner of minerals unde and Sediment Control M Secretary, which statem	o conduct any plat survey five days prior to such en has filed a declaration pur rlying such tract in the co fanual and the statutes ar ent shall include contact in to obtain copies from the	Prior to filing a permit application, the operator shall provide notice of planned entry s required pursuant to this article. Such notice shall be provided at least seven days try to: (1) The surface owner of such tract; (2) to any owner or lessee of coal seams rsuant to section thirty-six, article six, chapter twenty-two of this code; and (3) any ounty tax records. The notice shall include a statement that copies of the state Erosion and rules related to oil and gas exploration and production may be obtained from the information, including the address for a web page on the Secretary's web site, to be secretary.
Notice is nereby provid	ucu to:	
SURFACE OWNE	R(s)	COAL OWNER OR LESSEE

L SURFACE OWNER(S)	LI COAL OWNER OR LESSEE	
Name:	Name:	
Address:	Address:	
Name:		
Address:	MINERAL OWNER(s)	
	Name: James Hosking	
Name:	Address: 906 Denshire Dr. NW	
Address:	Canal Fulton, OH 44614	
	*please attach additional forms if necessary	

# Notice is hereby given:

Pursuant to West Virginia Code § 22-6A-10(a), notice is hereby given that the undersigned well operator is planning entry to conduct a plat survey on the tract of land as follows:

State:	West Virginia	Approx. Latitude & Longitude:	39.792781, -80.608056
County:	Marshall	Public Road Access:	Grapevine Road CR 25/31
District:	Liberty	Watershed:	Upper Fish Creek
Quadrangle:	Cameron	Generally used farm name:	Charles Jamison

Copies of the state Erosion and Sediment Control Manual and the statutes and rules related to oil and gas exploration and production may be obtained from the Secretary, at the WV Department of Environmental Protection headquarters, located at 601 57<sup>th</sup> Street, SE, Charleston, WV 25304 (304-926-0450). Copies of such documents or additional information related to horizontal drilling may be obtained from the Secretary by visiting <u>www.dep.wv.gov/oil-and-gas/pages/default.aspx</u>.

RECEIVED Office of Oil and Gas

Notice is here Well Operator:	by given by: SWN PRODUCTION COMPANY, LLC	Address:	1300 Fort Pierpont Dr., Suite 201	DEC 1 3 2021
Telephone:	304-884-1610		Morgantown, WV 26508	
Email:	brillany_woody@swn.com	Facsimile:	304-884-1690	WV Department of Environmental Protection

# Oil and Gas Privacy Notice:



Notice Time Requir entry	ement: Notice shall be prov	rided at least SEVEN (7) days but no more than FORTY-FIVE (45) days prior to
Date of Notice: 4/18/2	019 Date of Pla	nned Entry: 4/25/2019
Delivery method pu	rsuant to West Virginia C	ode § 22-6A-10a
D PERSONAL	REGISTERED	METHOD OF DELIVERY THAT REQUIRES A

MAIL RECEIPT OR SIGNATURE CONFIRMATION

Pursuant to West Virginia Code § 22-6A-10(a), Prior to filing a permit application, the operator shall provide notice of planned entry on to the surface tract to conduct any plat surveys required pursuant to this article. Such notice shall be provided at least seven days but no more than forty-five days prior to such entry to: (1) The surface owner of such tract; (2) to any owner or lessee of coal seams beneath such tract that has filed a declaration pursuant to section thirty-six, article six, chapter twenty-two of this code; and (3) any owner of minerals underlying such tract in the county tax records. The notice shall include a statement that copies of the state Erosion and Sediment Control Manual and the statutes and rules related to oil and gas exploration and production may be obtained from the Secretary, which statement shall include contact information, including the address for a web page on the Secretary's web site, to enable the surface owner to obtain copies from the secretary.

#### Notice is hereby provided to:

SERVICE

SURFACE OWNER(s)	COAL OWNER OR LESSEE	
Name:	Name:	
Address:	Address:	
Name:		
Address:	MINERAL OWNER(s)	
	Name: Jeffrey Todd Fromhart	
Name:	Address: 1309 Center St	
Address:	Moundsville, WV 26041	
	*please attach additional forms if necessary	

# Notice is hereby given:

Pursuant to West Virginia Code § 22-6A-10(a), notice is hereby given that the undersigned well operator is planning entry to conduct a plat survey on the tract of land as follows:

State:	West Virginia	Approx. Latitude & Longitude:	39,792781, -80.608056	
County:	Marshall	Public Road Access:	Grapevine Road CR 25/31	
District:	Liberty	Watershed:	Upper Fish Creek	
Quadrangle:	Cameron	Generally used farm name:	Charles Jamison	
Quadrangle:	Cameron	Generally used farm name:	Charles Jamison	_

Copies of the state Erosion and Sediment Control Manual and the statutes and rules related to oil and gas exploration and production may be obtained from the Secretary, at the WV Department of Environmental Protection headquarters, located at 601 57<sup>th</sup> Street, SE, Charleston, WV 25304 (304-926-0450). Copies of such documents or additional information related to horizontal drilling may be obtained from the Secretary by visiting <u>www.dep.wv.gov/oil-and-gas/pages/default.aspx</u>.

#### Notice is hereby given by:

Well Operator:	SWN PRODUCTION COMPANY, LLC	Address:	1300 Fort Pierpont Dr., Suite 201	
Telephone:	304-884-1610		Morgantown, WV 26508	
Email:	brittany_woody@swn.com	Facsimile:	304-884-1690	

#### Oil and Gas Privacy Notice:



Notice Time Requirement: Notice shall be provided at least SEVEN (7) days but no more than FORTY-FIVE (45) days prior to entry
Date of Notice: 4/18/2019
Date of Planned Entry: 4/25/2019

Delivery method pursuant to West Virginia Code § 22-6A-10a

PERSONAL	 REGISTERED	METHOD OF DELIVERY THAT REQUIRES A
SERVICE	MAIL	RECEIPT OR SIGNATURE CONFIRMATION

Pursuant to West Virginia Code § 22-6A-10(a), Prior to filing a permit application, the operator shall provide notice of planned entry on to the surface tract to conduct any plat surveys required pursuant to this article. Such notice shall be provided at least seven days but no more than forty-five days prior to such entry to: (1) The surface owner of such tract; (2) to any owner or lessee of coal seams beneath such tract that has filed a declaration pursuant to section thirty-six, article six, chapter twenty-two of this code; and (3) any owner of minerals underlying such tract in the county tax records. The notice shall include a statement that copies of the state Erosion and Sediment Control Manual and the statutes and rules related to oil and gas exploration and production may be obtained from the Secretary, which statement shall include contact information, including the address for a web page on the Secretary's web site, to enable the surface owner to obtain copies from the secretary.

Notice is hereby provided to:

SURFACE OWNER(s)	COAL OWNER OR LESSEE	
Name:	Name:	
Address:	Address:	
Name:	-	
Address:	MINERAL OWNER(s)	
	Name: Marilyn Troyer a/k/a Manlyn Hamel	
Name:	Address: 2430 Meedows Ave. NW	
Address:	Massilon, OH 44708	
	*please attach additional forms if necessary	

#### Notice is hereby given:

Pursuant to West Virginia Code § 22-6A-10(a), notice is hereby given that the undersigned well operator is planning entry to conduct a plat survey on the tract of land as follows:

West Virginia	Approx. Latitude & Longitude:	39.792781, -80.608056	
Marshall	Public Road Access:	Grapevine Road CR 25/31	
Liberty	Watershed:	Upper Fish Creek	-
Cameron	Generally used farm name:	Charles Jamison	
	Marshall Liberty	Marshall Public Road Access: Liberty Watershed:	Marshall         Public Road Access:         Grapevine Road CR 25/31           Liberty         Watershed:         Upper Fish Creek

Copies of the state Erosion and Sediment Control Manual and the statutes and rules related to oil and gas exploration and production may be obtained from the Secretary, at the WV Department of Environmental Protection headquarters, located at 601 57<sup>th</sup> Street, SE, Charleston, WV 25304 (304-926-0450). Copies of such documents or additional information related to horizontal drilling may be obtained from the Secretary by visiting www.dep.wv.gov/oil-and-gas/pages/default.aspx.

Notice is here Well Operator:		Address:	1300 Fort Pierpont Dr., Suite 201	DEC 1 3 2021
Telephone:	304-884-1610		Morgantown, WV 26508	WV Department of Environmental Protection
Email:	brittany_woody@swn.com	Facsimile:	304-884-1690	Environmentati

# **Oil and Gas Privacy Notice:**



# STATE OF WEST VIRGINIA DEPARTMENT OF ENVIRONMENTAL PROTECTION, OFFICE OF OIL AND GAS NOTICE OF ENTRY FOR PLAT SURVEY

Notice Time	Requirement: Notice shall be pro	wided at least SEVEN (7) days but no more that	n FORTY-FIVE (45) days prior to
entry	Requirement. Nonce shan of pro	rided at least out ( bir ( r) days but no more an	a voice v v v v v v v v v v v v v v v v
Date of Noti	ce: 4/18/2019 Date of Pla	anned Entry: 4/25/2019	
Delivery me	thod pursuant to West Virginia C	Code § 22-6A-10a	
D PERSO	NAL EREGISTERED	☐ METHOD OF DELIVERY THAT RE	QUIRES A
SERVIC	CE MAIL	RECEIPT OR SIGNATURE CONFIR	MATION
on to the surf but no more to beneath such owner of min and Sedimen Secretary, wh enable the su	ace tract to conduct any plat survey han forty-five days prior to such er tract that has filed a declaration pu erals underlying such tract in the co t Control Manual and the statutes a	Prior to filing a permit application, the operator ys required pursuant to this article. Such notice a htty to: (1) The surface owner of such tract; (2) arsuant to section thirty-six, article six, chapter to ounty tax records. The notice shall include a stand rules related to oil and gas exploration and p information, including the address for a web path he secretary.	shall be provided at least seven days to any owner or lessee of coal seams wenty-two of this code; and (3) any atement that copies of the state Erosion roduction may be obtained from the
	CE OWNER(s)	COAL OWNER OR LE	SSEE
		Name:	
Address:		Address:	
Name:			
Address:		MINERAL OWNER(s)	DECEIVED
Name:			Office of Oil and Gas
Address:		Canal Fulton, OH 44614	DEC 1 3 2021
		"please attach additional forms if ne	cessary DEC 1 0 2021
Notice is he Pursuant to V a plat survey	reby given; /est Virginia Code § 22-6A-10(a), on the tract of land as follows:	notice is hereby given that the undersigned wel	WV Department of Environmental Protectio operator is planning entry to conduct
State:	West Virginia	Approx. Latitude & Longitude:	39.792781, -80.608056
County:	Marshall	Public Road Access:	Grapevine Road CR 25/31
District:	Liberty	Watershed:	Upper Fish Creek
Quadrangle:	Cameron	Generally used farm name:	Charles Jamison

Copies of the state Erosion and Sediment Control Manual and the statutes and rules related to oil and gas exploration and production may be obtained from the Secretary, at the WV Department of Environmental Protection headquarters, located at 601 57th Street, SE, Charleston, WV 25304 (304-926-0450). Copies of such documents or additional information related to horizontal drilling may be obtained from the Secretary by visiting www.dep.wv.gov/oil-and-gas/pages/default.aspx.

Notice is hereby given by:

Telephone:	SWN PRODUCTION COMPANY, LLC 304-884-1610	Address:	1300 Fort Pierpont Dr., Suite 201 Morgantown, WV 26508	
Email:	brittany_woody@swn.com	Facsimile:	304-884-1690	

#### **Oil and Gas Privacy Notice:**

The Office of Oil and Gas processes your personal information, such as name, address and telephone number, as part of our regulatory duties. Your personal information may be disclosed to other State agencies or third parties in the normal course of business or as needed to comply with statutory or regulatory requirements, including Freedom of Information Act requests. Our office will appropriately secure your personal information. If you have any questions about our use or your personal information, please contact DEP's Chief Privacy Officer at depprivacyofficer@wv.gov.



Notice Time Requirement: Notice shall be provided at least SEVEN (7) days but no more than FORTY-FIVE (45) days prior to entry
Date of Notice: 4/18/2019 Date of Planned Entry: 4/25/2019

Delivery method pursuant to West Virginia Code § 22-6A-10a

PERSONAL	REGISTERED	METHOD OF DELIVERY THAT REQUIRES A
SERVICE	MAIL	RECEIPT OR SIGNATURE CONFIRMATION

Pursuant to West Virginia Code § 22-6A-10(a), Prior to filing a permit application, the operator shall provide notice of planned entry on to the surface tract to conduct any plat surveys required pursuant to this article. Such notice shall be provided at least seven days but no more than forty-five days prior to such entry to: (1) The surface owner of such tract; (2) to any owner or lessee of coal seams beneath such tract that has filed a declaration pursuant to section thirty-six, article six, chapter twenty-two of this code; and (3) any owner of minerals underlying such tract in the county tax records. The notice shall include a statement that copies of the state Erosion and Sediment Control Manual and the statutes and rules related to oil and gas exploration and production may be obtained from the Secretary, which statement shall include contact information, including the address for a web page on the Secretary's web site, to enable the surface owner to obtain copies from the secretary.

Notice is hereby provided to:

SURFACE OWNER(s)	COAL OWNER OR LESSEE	
Name:	Name:	
Address:	Address:	
Name:		
Address:	MINERAL OWNER(s)	
	Name: Joy Elaine Dunn	
Name:	Address: 2422 Oxford Down Center	
Address:	Sun City Center, FL 33573	
	*please attach additional forms if necessary	

#### Notice is hereby given:

Pursuant to West Virginia Code § 22-6A-10(a), notice is hereby given that the undersigned well operator is planning entry to conduct a plat survey on the tract of land as follows:

State:	West Virginia	Approx. Latitude & Longitude:	39.792781, -80.608056	
County:	Marshall	Public Road Access:	Grapevine Road CR 25/31	
District:	Liberty	Watershed:	Upper Fish Creek	
Quadrangle:	Cameron	Generally used farm name:	Charles Jamison	
		the second		

Copies of the state Erosion and Sediment Control Manual and the statutes and rules related to oil and gas exploration and production may be obtained from the Secretary, at the WV Department of Environmental Protection headquarters, located at 601 57<sup>th</sup> Street, SE, Charleston, WV 25304 (304-926-0450). Copies of such documents or additional information related to horizontal drilling may be obtained from the Secretary by visiting <u>www.dep.wv.gov/oil-and-gas/pages/default.aspx</u>.

RECEIVED Office of Oil and Gas

Notice is here	by given by:			DEC 1 3 2021
Well Operator:	SWN PRODUCTION COMPANY, LLC	Address:	1300 Fort Pierpont Dr., Suite 201	DEC 1 0 2021
Telephone:	304-884-1610		Morgantown, WV 25508	Department of
Email:	brittany_woody@swn.com	Facsimile:	304-884-1690	WV Department of Environmental Protection

#### Oil and Gas Privacy Notice:



# STATE OF WEST VIRGINIA DEPARTMENT OF ENVIRONMENTAL PROTECTION, OFFICE OF OIL AND GAS NOTICE OF ENTRY FOR PLAT SURVEY

Notice Time Requirement: Notice shall be provided at least SEVEN (7) days but no more than FORTY-FIVE (45) days prior to entry Date of Notice: 4/18/2019 Date of Planned Entry: 4/25/2019

Delivery method pursuant to West Virginia Code § 22-6A-10a

PERSONAL	REGISTERED	☐ METHOD OF DELIVERY THAT REQUIRES A
SERVICE	MAIL	RECEIPT OR SIGNATURE CONFIRMATION

Pursuant to West Virginia Code § 22-6A-10(a), Prior to filing a permit application, the operator shall provide notice of planned entry on to the surface tract to conduct any plat surveys required pursuant to this article. Such notice shall be provided at least seven days but no more than forty-five days prior to such entry to: (1) The surface owner of such tract; (2) to any owner or lessee of coal seams beneath such tract that has filed a declaration pursuant to section thirty-six, article six, chapter twenty-two of this code; and (3) any owner of minerals underlying such tract in the county tax records. The notice shall include a statement that copies of the state Erosion and Sediment Control Manual and the statutes and rules related to oil and gas exploration and production may be obtained from the Secretary, which statement shall include contact information, including the address for a web page on the Secretary's web site, to enable the surface owner to obtain copies from the secretary.

Notice is hereby provided to:

□ SURFACE OWNER(s)	COAL OWNER OR LESSEE	
Name:	Name:	
Address:	Address:	
Name:	-	
Address:	MINERAL OWNER(s)	
	Name: Norma Jean Hamei	
Name:	Address: 24583 Calle Magdalena	
Address:	Murrieta, CA 92562	
	*please attach additional forms if necessary	

# Notice is hereby given:

Pursuant to West Virginia Code § 22-6A-10(a), notice is hereby given that the undersigned well operator is planning entry to conduct a plat survey on the tract of land as follows:

State:	West Virginia	Approx. Latitude & Longitude:	39,792781, -80.608056	
County:	Marshall	Public Road Access:	Grapevine Road CR 25/31	
District:	Liberty	Watershed:	Upper Fish Creek	
Quadrangle:	Cameron	Generally used farm name:	Charles Jamison	_
District: Quadrangle:				

Copies of the state Erosion and Sediment Control Manual and the statutes and rules related to oil and gas exploration and production may be obtained from the Secretary, at the WV Department of Environmental Protection headquarters, located at 601 57<sup>th</sup> Street, SE, Charleston, WV 25304 (304-926-0450). Copies of such documents or additional information related to horizontal drilling may be obtained from the Secretary by visiting www.dep.wv.gov/oil-and-gas/pages/default.aspx.

Notice is hereby given by:

Well Operator:	SWN PRODUCTION COMPANY, LLC	Address:	1300 Fort Pierpont Road, Suite 201	
Telephone:	304-864-1610		Morgantown, WV 26508	
Email:	brittany_woody@swn.com	Facsimile:	304-884-1690	

#### Oil and Gas Privacy Notice:



# STATE OF WEST VIRGINIA DEPARTMENT OF ENVIRONMENTAL PROTECTION, OFFICE OF OIL AND GAS NOTICE OF ENTRY FOR PLAT SURVEY

Notice Time Requirement: Notice shall be provided at least SEVEN (7) days but no more than FORTY-FIVE (45) days prior to entry
Date of Notice: 4/18/2019
Date of Planned Entry: 4/25/2019

Delivery method pursuant to West Virginia Code § 22-6A-10a

PERSONAL	n	F
SERVICE		N

REGISTERED MAIL

# METHOD OF DELIVERY THAT REQUIRES A RECEIPT OR SIGNATURE CONFIRMATION

Pursuant to West Virginia Code § 22-6A-10(a), Prior to filing a permit application, the operator shall provide notice of planned entry on to the surface tract to conduct any plat surveys required pursuant to this article. Such notice shall be provided at least seven days but no more than forty-five days prior to such entry to: (1) The surface owner of such tract; (2) to any owner or lessee of coal seams beneath such tract that has filed a declaration pursuant to section thirty-six, article six, chapter twenty-two of this code; and (3) any owner of minerals underlying such tract in the county tax records. The notice shall include a statement that copies of the state Erosion and Sediment Control Manual and the statutes and rules related to oil and gas exploration and production may be obtained from the Secretary, which statement shall include contact information, including the address for a web page on the Secretary's web site, to enable the surface owner to obtain copies from the secretary.

Notice is hereby provided to:

□ SURFACE OWNER(s) □ COAL OWNER OR LESSEE	
Name:	Name:
Address:	Address:
Name:	
Address:	MINERAL OWNER(s)
	Name: Joyce A Wagner
Name:	Address: 8317 Chinaberry Pl.
Address:	Huber Heights, OH 45424
	*please attach additional forms if necessary

# Notice is hereby given:

Pursuant to West Virginia Code \$ 22-6A-10(a), notice is hereby given that the undersigned well operator is planning entry to conduct a plat survey on the tract of land as follows:

State:	West Virginia	Approx. Latitude & Longitude:	39.792781, -80.608055	
County:	Marshall	Public Road Access:	Grapevine Road CR 25/31	
District:	Liberty	Watershed:	Upper Fish Creek	
Quadrangle:	Cameron	Generally used farm name:	Charles Jamison	
				_

Copies of the state Erosion and Sediment Control Manual and the statutes and rules related to oil and gas exploration and production may be obtained from the Secretary, at the WV Department of Environmental Protection headquarters, located at 601 57<sup>th</sup> Street, SE, Charleston, WV 25304 (304-926-0450). Copies of such documents or additional information related to horizontal drilling may be obtained from the Secretary by visiting <u>www.dep.wv.gov/oil-and-gas/pages/default.aspx</u>.

Email:	brittany_woody@swn.com	Facsimile:	304-884-1690	WV Department of Environmental Protection
Telephone:	304-884-161D		Morgantown, WV 25508	in an and the second se
Well Operator:	SWN PRODUCTION COMPANY, LLC	Address:	1300 Fort Pierpont Dr., Suite 201	DEC 1 3 2021
Notice is here	bu given bu			Office of Oil and Clas

#### Oil and Gas Privacy Notice:



# STATE OF WEST VIRGINIA DEPARTMENT OF ENVIRONMENTAL PROTECTION, OFFICE OF OIL AND GAS NOTICE OF ENTRY FOR PLAT SURVEY

Notice Time Requirement: Notice shall be provided at least SEVEN (7) days but no more than FORTY-FIVE (45) days prior to entry
Date of Notice: 4/18/2019 Date of Planned Entry: 4/25/2019

Delivery method pursuant to West Virginia Code § 22-6A-10a

D PERSONA	L REGISTERED	METHOD OF DELIVERY THAT REQUIRES A
SERVICE	MAIL	RECEIPT OR SIGNATURE CONFIRMATION

Pursuant to West Virginia Code § 22-6A-10(a), Prior to filing a permit application, the operator shall provide notice of planned entry on to the surface tract to conduct any plat surveys required pursuant to this article. Such notice shall be provided at least seven days but no more than forty-five days prior to such entry to: (1) The surface owner of such tract; (2) to any owner or lessee of coal seams beneath such tract that has filed a declaration pursuant to section thirty-six, article six, chapter twenty-two of this code; and (3) any owner of minerals underlying such tract in the county tax records. The notice shall include a statement that copies of the state Erosion and Sediment Control Manual and the statutes and rules related to oil and gas exploration and production may be obtained from the Secretary, which statement shall include contact information, including the address for a web page on the Secretary's web site, to enable the surface owner to obtain copies from the secretary.

Notice is hereby provided to:

SURFACE OWNER(s)	COAL OWNER OR LESSEE
Name:	Name:
Address:	Address:
Name: Address:	MINERAL OWNER(s)
	Name: Douglas Gosney
Name:	Address: 231 Woodridge Dr Apt. C-204
Address:	Wintersville, OH 43953
	*please attach additional forms if necessary

Notice is hereby given:

Pursuant to West Virginia Code § 22-6A-10(a), notice is hereby given that the undersigned well operator is planning entry to conduct a plat survey on the tract of land as follows:

State:	West Virginia	Approx. Latitude & Longitude:	39,792781, -80,608056	
County:	Marshall	Public Road Access:	Grapevine Road CR 25/31	
District:	Liberty	Watershed:	Upper Fish Creek	-
Quadrangle:	Cameron	Generally used farm name:	Charles Jamison	

Copies of the state Erosion and Sediment Control Manual and the statutes and rules related to oil and gas exploration and production may be obtained from the Secretary, at the WV Department of Environmental Protection headquarters, located at 601 57<sup>th</sup> Street, SE, Charleston, WV 25304 (304-926-0450). Copies of such documents or additional information related to horizontal drilling may be EVED obtained from the Secretary by visiting www.dep.wv.gov/oil-and-gas/pages/default.aspx. Office of Oil and Gas

Email:	brittany_woody@swn.com	Facsimile:	304-884-1690	En la
Telephone:	304-884-1610		Morgantown, WV 26508	WV Department of Environmental Protection
Well Operator:	SWN PRODUCTION COMPANY, LLC	Address:	1300 Fort Pierpont Dr., Suite 201	un / Department of
Notice is here	by given by:			DEC 1 3 2021

#### Oil and Gas Privacy Notice:

The Office of Oil and Gas processes your personal information, such as name, address and telephone number, as part of our regulatory duties. Your personal information may be disclosed to other State agencies or third parties in the normal course of business or as needed to comply with statutory or regulatory requirements, including Freedom of Information Act requests. Our office will appropriately secure your personal information. If you have any questions about our use or your personal information, please contact DEP's Chief Privacy Officer at <u>depprivacyofficer@wv.gov</u>.

01/21/2022

Notice Time Requirement: Notice shall be provided at least SEVEN (7) days but no more than FORTY-FIVE (45) days prior to entry Date of Notice: 4/18/2019 Date of Planned Entry: 4/25/2019

Delivery method pursuant to West Virginia Code § 22-6A-10a

PERSONAL	1	REGISTERED	METHOD OF DELIVERY THAT REQUIRES A
SERVICE		MAIL	RECEIPT OR SIGNATURE CONFIRMATION

Pursuant to West Virginia Code § 22-6A-10(a), Prior to filing a permit application, the operator shall provide notice of planned entry on to the surface tract to conduct any plat surveys required pursuant to this article. Such notice shall be provided at least seven days but no more than forty-five days prior to such entry to: (1) The surface owner of such tract; (2) to any owner or lessee of coal seams beneath such tract that has filed a declaration pursuant to section thirty-six, article six, chapter twenty-two of this code; and (3) any owner of minerals underlying such tract in the county tax records. The notice shall include a statement that copies of the state Erosion and Sediment Control Manual and the statutes and rules related to oil and gas exploration and production may be obtained from the Secretary, which statement shall include contact information, including the address for a web page on the Secretary's web site, to enable the surface owner to obtain copies from the secretary.

Notice is hereby provided to:

□ SURFACE OWNER(s)	□ COAL OWNER OR LESSEE
Name:	Name:
Address:	Address:
Name:	
Address:	MINERAL OWNER(s) /
	Name: Sandra Sue Peklinsky
Name:	Address: 126 Grant Ave
Address:	Wheeling, WV 26003
	*please attach additional forms if necessary

#### Notice is hereby given:

Pursuant to West Virginia Code § 22-6A-10(a), notice is hereby given that the undersigned well operator is planning entry to conduct a plat survey on the tract of land as follows:

State:	West Virginia	Approx. Latitude & Longitude:	39.792781, -80.608056	
County:	Marshall	Public Road Access:	Grapevine Road CR 25/31	
District: Quadrangle:	Liberty	Watershed:	Upper Fish Creek	
	Cameron	Generally used farm name:	Charles Jamison	

Copies of the state Erosion and Sediment Control Manual and the statutes and rules related to oil and gas exploration and production may be obtained from the Secretary, at the WV Department of Environmental Protection headquarters, located at 601 57<sup>th</sup> Street, SE, Charleston, WV 25304 (304-926-0450). Copies of such documents or additional information related to horizontal drilling of the Gas obtained from the Secretary by visiting <u>www.dep.wv.gov/oil-and-gas/pages/default.aspx</u>.

Notice is here	by given by:			DEC 1 3 2021
*** ** **		Address:	1300 Fort Pierpont Dr., Suite 201	WV Department of WV Departmental Protection
Telephone:	304-884-1610		Morgantown, WV 26508	WV Departal proce
Email:	brittany_woody@swn.com	Facsimile:	304-884-1690	Environ

#### **Oil and Gas Privacy Notice:**

01/21/2022

WW-6A3
(1/12)

# STATE OF WEST VIRGINIA DEPARTMENT OF ENVIRONMENTAL PROTECTION, OFFICE OF OIL AND GAS NOTICE OF ENTRY FOR PLAT SURVEY

Notice Time entry	Requirement: Notice shal	l be provided at least SEV	'EN (7) da	ys but no more than	n FORTY-FIVE (4	15) days prior to
Date of Notic	ce: 4/18/2019 Dat	e of Planned Entry: 4/25/	2019			
Delivery met	hod pursuant to West Vir	ginia Code § 22-6A-10a				
D PERSON				IVERY THAT RE		
on to the surf but no more t beneath such owner of min and Sediment Secretary, wh enable the sur	Vest Virginia Code § 22-6A ace tract to conduct any pla han forty-five days prior to tract that has filed a declara erals underlying such tract Control Manual and the sta ich statement shall include face owner to obtain copies	t surveys required pursuan such entry to: (1) The sur ation pursuant to section the in the county tax records. atutes and rules related to contact information, inclu	nt to this an face owner nirty-six, an The notice oil and gas	ticle. Such notice s of such tract; (2) t ticle six, chapter to shall include a sta exploration and pa	hall be provided at o any owner or less venty-two of this o tement that copies roduction may be o	least seven days see of coal seams ode; and (3) any of the state Erosion btained from the
	eby provided to:					
	CE OWNER(s)			OWNER OR LES		
			Name:			-
Address:			Address:			-
Name:						-
Address:			MINE	RAL OWNER(s)	1	
				ager Enterprises, LLC		
Name:			Address:			
			Wheeling, WV			
			*please attac	additional forms if neo	essary	
	reby given: /est Virginia Code § 22-6A on the tract of land as follow West Virginia	ws:		e undersigned well 1de & Longitude:	operator is plannin 39.792781, -80.608056	g entry to conduct
County:	Marshall		lic Road A		Grapevine Road CR 25/3	1
District:	Liberty	Wa	tershed:		Upper Fish Creek	
Quadrangle:	Cameron	Ger	nerally use	d farm name:	Charles Jamison	
may be obtain	state Erosion and Sediment ned from the Secretary, at th VV 25304 (304-926-0450). In the Secretary by visiting <u>w</u>	he WV Department of Env	ironmenta	Protection headqu	arters, located at 6	01 57 <sup>th</sup> Street, SE, drilling may be RECEIVED Office of Oil and Gas
	reby given by:					DEC 1 3 2021
Well Operato		uc 4	ddress:	1300 Fort Pierpont Dr., 5	Suite 201	DECTOC
Telephone:	304-884-1510		and and the second	Morgantown, WV 26503		WAL Department of
Email:	brittany_woody@swn.com	F	acsimile:	304-884-1690		MN Department of Environment Protection

#### Oil and Gas Privacy Notice:

## STATE OF WEST VIRGINIA DEPARTMENT OF ENVIRONMENTAL PROTECTION, OFFICE OF OIL AND GAS NOTICE OF ENTRY FOR PLAT SURVEY

Notice Time Requirement: Notice	shall be provided at least SEVEN (7) days but no more than FORTY-FIVE (45) days prior to
entry Date of Notice: 4/18/2019	Date of Planned Entry: 4/25/2019

Delivery method pursuant to West Virginia Code § 22-6A-10a

PERSONAL	2	REGISTERED	METHOD OF DELIVERY THAT REQUIRES A
SERVICE		MAIL	RECEIPT OR SIGNATURE CONFIRMATION

Pursuant to West Virginia Code § 22-6A-10(a), Prior to filing a permit application, the operator shall provide notice of planned entry on to the surface tract to conduct any plat surveys required pursuant to this article. Such notice shall be provided at least seven days but no more than forty-five days prior to such entry to: (1) The surface owner of such tract; (2) to any owner or lessee of coal seams beneath such tract that has filed a declaration pursuant to section thirty-six, article six, chapter twenty-two of this code; and (3) any owner of minerals underlying such tract in the county tax records. The notice shall include a statement that copies of the state Erosion and Sediment Control Manual and the statutes and rules related to oil and gas exploration and production may be obtained from the Secretary, which statement shall include contact information, including the address for a web page on the Secretary's web site, to enable the surface owner to obtain copies from the secretary.

#### Notice is hereby provided to:

□ SURFACE OWNER(s)	COAL OWNER OR LESSEE
Name:	Name:
Address:	Address:
Name: Address:	MINERAL OWNER(s)
	Name: Summer Daun Mäller
Name:	Address: 1309 Center St
Address:	Moundsville, WV 26003
	*please attach additional forms if necessary

#### Notice is hereby given:

Pursuant to West Virginia Code § 22-6A-10(a), notice is hereby given that the undersigned well operator is planning entry to conduct a plat survey on the tract of land as follows:

State:	West Virginia	Approx. Latitude & Longitude:	39.792781, -80.608056	
County:	Marshall	Public Road Access:	Grapevine Road CR 25/31	
District:	Liberty	Watershed:	Upper Fish Creek	
Quadrangle:	Cameron	Generally used farm name:	Charles Jamison	
	land the second s			

Copies of the state Erosion and Sediment Control Manual and the statutes and rules related to oil and gas exploration and production may be obtained from the Secretary, at the WV Department of Environmental Protection headquarters, located at 601 57<sup>th</sup> Street, SE, Charleston, WV 25304 (304-926-0450). Copies of such documents or additional information related to horizontal drilling may be obtained from the Secretary by visiting <u>www.dep.wv.gov/oil-and-gas/pages/default.aspx</u>. Office of Oil and Gas

 Notice is hereby given by:
 DEC 1 3 2021

 Well Operator:
 SWN PRODUCTION COMPANY, LLC
 Address:
 1300 Fort Pierpont Dr., Suite 201

 Telephone:
 304-884-1610
 Morgantown, WV 28508
 WV Department of

 Email:
 brittany\_woody@swn.com
 Facsimile:
 304-884-1690
 Environmental Protection

#### **Oil and Gas Privacy Notice:**



## STATE OF WEST VIRGINIA DEPARTMENT OF ENVIRONMENTAL PROTECTION, OFFICE OF OIL AND GAS <u>NOTICE OF ENTRY FOR PLAT SURVEY</u>

entry		Notice shall be prov Date of Plan			ays but no more tha	in FORTY-FIVE	2 (45) days prior t	to
Delivery me	hod pursuant	to West Virginia C	ode § 22-6A-1	10a				
D PERSO	NAL 🔳	REGISTERED	D MET	HOD OF DEI	LIVERY THAT R	EOUIRES A		
SERVIC		MAIL			NATURE CONFIE			
on to the surf but no more t beneath such bowner of min and Sediment Secretary, wh enable the sur	ace tract to con han forty-five of tract that has fi erals underlying Control Manu- ich statement s face owner to o	ode § 22-6A-10(a), F duct any plat surveys lays prior to such enti- led a declaration pur g such tract in the co al and the statutes an hall include contact i obtain copies from the	s required purs ry to: (1) The suant to sectio unty tax recor- d rules related information, ir	suant to this as surface owne on thirty-six, a ds. The notic i to oil and gas	rticle. Such notice or of such tract; (2) rticle six, chapter t e shall include a st s exploration and p	shall be provided to any owner or lowenty-two of this atement that copie production may be	at least seven day essee of coal sear s code; and (3) and es of the state Ero e obtained from th	ys ms iy osion he
otice is here	eby provided t	0:						
SURFAC	E OWNER(s)			COA	L OWNER OR LE	SSEE		
Vame:				Name:				
ddress:			-	Address:				
Name:							1	
address.			-		ERAL OWNER(s)		/	
Inunai			÷		frey H. Cunningham I.	1		
ddrees.			e l'	Address: Proctor, WV 2	1947 Burch Ridge Road			
uuicss.			-	CONTRACTOR - NOT	h additional forms if ne	CASSARY		
	est Virginia Co	ode § 22-6A-10(a), n and as follows:		Approx. Latit	ude & Longitude:			luct
County:	Marshall			Public Road A	Access:	Grapevine Road CR 2	5/31	-
istrict:				Watershed:		Upper Fish Creek		
uadrangle:	Cameron		(	Generally use	d farm name:	Charles Jamison		
		10.11	Manual and t	he statutes an	d rules related to o		tion and producti	ion
Copies of the nay be obtain	ed from the Se	cretary, at the WV D	epartment of I	Environmenta nents or additi id-gas/pages/c	ll Protection headq ional information r <u>default.aspx</u> .	uarters, located at elated to horizont	al drilling may b	SE, D nd Gas
Copies of the nay be obtain Charleston, W btained from	ed from the Sec V 25304 (304 the Secretary b	cretary, at the WV D -926-0450). Copies by visiting <u>www.dep</u>	epartment of I	Environmenta nents or additi id-gas/pages/c	ll Protection headq ional information r default.aspx.	uarters, located at elated to horizont	al drilling may b	SE, D nd Gas
Copies of the nay be obtain Charleston, W btained from Votice is her	ed from the Sec V 25304 (304 the Secretary b reby given by	cretary, at the WV D -926-0450). Copies by visiting <u>www.dep</u> :	epartment of I	nents or additi id-gas/pages/c	ional information r default.aspx.	elated to horizont	office of Oli a	SE, Did Gas 2021
Copies of the nay be obtain Charleston, W btained from	ed from the Sec V 25304 (304 the Secretary b reby given by	cretary, at the WV D -926-0450). Copies by visiting <u>www.dep</u>	epartment of I	Environmenta nents or additi id-gas/pages/c Address:	l Protection headq ional information r <u>default.aspx</u> . 1300 Fort Plerpont Dr., Morgantown, WV 26508	elated to horizont	601 57th Street.	SE, Did Gas 2021

#### Oil and Gas Privacy Notice:



## STATE OF WEST VIRGINIA DEPARTMENT OF ENVIRONMENTAL PROTECTION, OFFICE OF OIL AND GAS NOTICE OF ENTRY FOR PLAT SURVEY

	1011	CE OF ENTRY FORTERT SORVER				
Notice Time Requirer entry Date of Notice: 4/18/201		vided at least SEVEN (7) days but no more than FORTY-FIVE (45) days prior to				
Delivery method purs	uant to West Virginia C	Code § 22-6A-10a				
D PERSONAL	REGISTERED	☐ METHOD OF DELIVERY THAT REQUIRES A				
SERVICE	MAIL	RECEIPT OR SIGNATURE CONFIRMATION				
on to the surface tract t but no more than forty- beneath such tract that owner of minerals under and Sediment Control I Secretary, which statem	o conduct any plat survey five days prior to such en has filed a declaration pu erlying such tract in the co Manual and the statutes an	Prior to filing a permit application, the operator shall provide notice of planned entry is required pursuant to this article. Such notice shall be provided at least seven days atry to: (1) The surface owner of such tract; (2) to any owner or lessee of coal seams rsuant to section thirty-six, article six, chapter twenty-two of this code; and (3) any bounty tax records. The notice shall include a statement that copies of the state Erosion and rules related to oil and gas exploration and production may be obtained from the information, including the address for a web page on the Secretary's web site, to the secretary.				
Notice is hereby provi	ded to:					
SURFACE OWNE	ER(s)	COAL OWNER OR LESSEE				
Address:		Address:				
Name:		/				
Address:		MINERAL OWNER(s)				
		Address: 847 Basswood Ave				
Address: 647 Basswood Ave Canal Fution, OH 44614						

"please attach additional forms if necessary

#### Notice is hereby given:

Pursuant to West Virginia Code § 22-6A-10(a), notice is hereby given that the undersigned well operator is planning entry to conduct a plat survey on the tract of land as follows:

West Virginia	Approx. Latitude & Longitude:	39,792781, -80,608056	
Marshall	Public Road Access:	Grapevine Road CR 25/31	
Liberty	Watershed:	Upper Fish Creek	
Cameron	Generally used farm name:	Charles Jamison	
	Marshall Liberty	Marshall Public Road Access: Liberty Watershed:	Marshall         Public Road Access:         Grapevine Road CR 25/31           Liberty         Watershed:         Upper Fish Creek

Copies of the state Erosion and Sediment Control Manual and the statutes and rules related to oil and gas exploration and production may be obtained from the Secretary, at the WV Department of Environmental Protection headquarters, located at 601 57<sup>th</sup> Street, SE, Charleston, WV 25304 (304-926-0450). Copies of such documents or additional information related to horizontal drilling may be obtained from the Secretary by visiting <u>www.dep.wv.gov/oil-and-gas/pages/default.aspx</u>.

Notice is here Well Operator:	by given by: SWN PRODUCTION COMPANY, LLC	Address:	1300 Fort Pierpont Dr., Suite 201	DEC 1 3 2021	
Telephone:	304-884-1610		Morgantown, WV 26508	DEC adment of	
Email:	brittany_wcody@swn.com	Facsimile:	304-884-1690	WN Depadment Jection	
		the second se		Environ	

## Oil and Gas Privacy Notice:



#### STATE OF WEST VIRGINIA DEPARTMENT OF ENVIRONMENTAL PROTECTION, OFFICE OF OIL AND GAS NOTICE OF ENTRY FOR PLAT SURVEY Notice Time Requirement: Notice shall be provided at least SEVEN (7) days but no more than FORTY-FIVE (45) days prior to entry Date of Notice: 4/18/2019 Date of Planned Entry: 4/25/2019 Delivery method pursuant to West Virginia Code § 22-6A-10a D PERSONAL REGISTERED METHOD OF DELIVERY THAT REQUIRES A RECEIPT OR SIGNATURE CONFIRMATION SERVICE MAIL. Pursuant to West Virginia Code § 22-6A-10(a), Prior to filing a permit application, the operator shall provide notice of planned entry on to the surface tract to conduct any plat surveys required pursuant to this article. Such notice shall be provided at least seven days but no more than forty-five days prior to such entry to: (1) The surface owner of such tract; (2) to any owner or lessee of coal seams beneath such tract that has filed a declaration pursuant to section thirty-six, article six, chapter twenty-two of this code; and (3) any owner of minerals underlying such tract in the county tax records. The notice shall include a statement that copies of the state Erosion and Sediment Control Manual and the statutes and rules related to oil and gas exploration and production may be obtained from the

Secretary, which statement shall include contact information, including the address for a web page on the Secretary's web site, to

Notice is hereby provided to:

enable the surface owner to obtain copies from the secretary.

□ SURFACE OWNER(s)	COAL OWNER OR LESSEE
Name:	Name:
Address:	Address:
Name:Address:	MINERAL OWNER(s)
	Name: Bryan Hosking
Name:	Address: 608 Indian Tr
Address:	Akron, OH 44314
	*please attach additional forms if necessary

#### Notice is hereby given:

Pursuant to West Virginia Code § 22-6A-10(a), notice is hereby given that the undersigned well operator is planning entry to conduct a plat survey on the tract of land as follows:

West Virginia	Approx. Latitude & Longitude:	39.792781, -80.608055	
Marshall	Public Road Access:	Grapevine Road CR 25/31	
Liberty	Watershed:	Upper Fish Creek	
Cameron	Generally used farm name:	Charles Jamison	
	Marshall Liberty	Marshall Public Road Access: Liberty Watershed:	Marshall         Public Road Access:         Grapevine Road CR 25/31           Liberty         Watershed:         Upper Fish Creek

Copies of the state Erosion and Sediment Control Manual and the statutes and rules related to oil and gas exploration and production may be obtained from the Secretary, at the WV Department of Environmental Protection headquarters, located at 601 57<sup>th</sup> Street, SE, Charleston, WV 25304 (304-926-0450). Copies of such documents or additional information related to horizontal drilling maydre obtained from the Secretary by visiting <u>www.dep.wv.gov/oil-and-gas/pages/default.aspx</u>.

by given by:			DEC 1 3 2021
SWN PRODUCTION COMPANY, LLC	Address:	1300 Fort Pierpont Dr., Suite 201	
304-884-1610		Morgantown, WV 26508	WV Department of wv Department Protection
brittany_woody@swn.com	Facsimile:	304-884-1690	Environmental
	SWN PRODUCTION COMPANY, LLC 304-884-1610	SWN PRODUCTION COMPANY, LLC Address: 304-884-1610	SWN PRODUCTION COMPANY, LLC Address: 1300 Fort Pierpont Dr., Suite 201 304-884-1610 Morgantown, WV 26508

#### **Oil and Gas Privacy Notice:**



## STATE OF WEST VIRGINIA DEPARTMENT OF ENVIRONMENTAL PROTECTION, OFFICE OF OIL AND GAS NOTICE OF ENTRY FOR PLAT SURVEY

Notice Time Requirement: Notice shall be provided at least SEVEN (7) days but no more than FORTY-FIVE (45) days prior to entry Date of Notice: 4/18/2019 Date of Planned Entry: 4/25/2019

Delivery method pursuant to West Virginia Code § 22-6A-10a

PERSONAL	REGISTERED	METHOD OF DELIVERY THAT REQUIRES A
SERVICE	MAIL	RECEIPT OR SIGNATURE CONFIRMATION

Pursuant to West Virginia Code § 22-6A-10(a), Prior to filing a permit application, the operator shall provide notice of planned entry on to the surface tract to conduct any plat surveys required pursuant to this article. Such notice shall be provided at least seven days but no more than forty-five days prior to such entry to: (1) The surface owner of such tract; (2) to any owner or lessee of coal seams beneath such tract that has filed a declaration pursuant to section thirty-six, article six, chapter twenty-two of this code; and (3) any owner of minerals underlying such tract in the county tax records. The notice shall include a statement that copies of the state Erosion and Sediment Control Manual and the statutes and rules related to oil and gas exploration and production may be obtained from the Secretary, which statement shall include contact information, including the address for a web page on the Secretary's web site, to enable the surface owner to obtain copies from the secretary.

Notice is hereby provided to:

SURFACE OWNER(s)	COAL OWNER OR LESSEE	
Name:	Name:	
Address:	Address:	
Name:	S I State of the second state	
Address:	MINERAL OWNER(s)	
	Name: Seth Thomas Holl	
Name:	Address: 4927 Charles Partin Dr	
Address:	Parrish, FL 34219	
	*please attach additional forms if necessary	

## Notice is hereby given:

Pursuant to West Virginia Code § 22-6A-10(a), notice is hereby given that the undersigned well operator is planning entry to conduct a plat survey on the tract of land as follows:

Approx. La	titude & Longitude: 39.792781, -80.608056
Public Road	Access: Grapevine Road CR 25/31
Watershed:	Upper Fish Creek
Generally u	sed farm name: Charles Jamison
	Public Road Watershed:

Copies of the state Erosion and Sediment Control Manual and the statutes and rules related to oil and gas exploration and production may be obtained from the Secretary, at the WV Department of Environmental Protection headquarters, located at 601 57<sup>th</sup> Street, SE, Charleston, WV 25304 (304-926-0450). Copies of such documents or additional information related to horizontal drilling may be obtained from the Secretary by visiting <u>www.dep.wv.gov/oil-and-gas/pages/default.aspx</u>.

RECEIVED Office of Oil and Gas

Notice is here	by given by:			Cinc.
Well Operator:	SWN PRODUCTION COMPANY, LLC	Address:	1300 Fort Pierpont Dr., Suite 201	DEC 1 3 2021
Telephone:	304-884-1610		Morgantown, WV 26508	
Email:	brittany_woody@swn.com	Facsimile:	304-884-1690	WV Department of Environmental Protection
				Enviroignettettet

#### Oil and Gas Privacy Notice:



Pursuant to W. Va. Code § 22-6A-16(b), the Notice of Intent to Drill is only required if the notice requirements of W. Va. Code § 22-6A-10(a) have NOT been met or if the Notice of Intent to Drill requirement has NOT been waived in writing by the surface owner.

Notice Time Requirement: Notice shall be provided at least TEN (10) days prior to filing a permit application.
Date of Notice: 09/22/2021
Date Permit Application Filed:

Delivery method pursuant to West Virginia Code § 22-6A-16(b)

HAND	CERTIFIED MAIL
DELIVERY	RETURN RECEIPT REQUESTED

Pursuant to W. Va. Code § 22-6A-16(b), at least ten days prior to filing a permit application, an operator shall, by certified mail return receipt requested or hand delivery, give the surface owner notice of its intent to enter upon the surface owner's land for the purpose of drilling a horizontal well: *Provided*, That notice given pursuant to subsection (a), section ten of this article satisfies the requirements of this subsection as of the date the notice was provided to the surface owner: *Provided*, *however*, That the notice requirements of this subsection may be waived in writing by the surface owner. The notice, if required, shall include the name, address, telephone number, and if available, facsimile number and electronic mail address of the operator and the operator's authorized representative.

#### Notice is hereby provided to the SURFACE OWNER(s):

Name: Charles Jamisen and Jean Jamison	Name:
Address: 90 Liberty Street Seville, OH 44273	Address:
The Children of the second second	

#### Notice is hereby given:

Pursuant to West Virginia Code § 22-6A-16(b), notice is hereby given that the undersigned well operator has an intent to enter upon the surface owner's land for the purpose of drilling a horizontal well on the tract of land as follows:

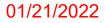
State:	West Virginia	Eastin,	g; 533,611.074
County:	Marshali	UTM NAD 83 Northi	ng: 4,404,736.676
District:	Liberty District	Public Road Access:	Grapevine Ridge Road
Quadrangle:	Cameron	Generally used farm nan	ne: Charles Jamison
Watershed:	Maggoty Run		

#### This Notice Shall Include:

Pursuant to West Virginia Code § 22-6A-16(b), this notice shall include the name, address, telephone number, and if available, facsimile number and electronic mail address of the operator and the operator's authorized representative. Additional information related to horizontal drilling may be obtained from the Secretary, at the WV Department of Environmental Protection headquarters, located at 601 57<sup>th</sup> Street, SE, Charleston, WV 25304 (304-926-0450) or by visiting www.dep.wv.gov/oil-and-gas/pages/default.aspras

Notice is hereby given by:			DEC 1 3 2021	
Well Operator:	SWN Production Company, LLC	Authorized Representative:	Justin Booth	
Address:	1300 Fort Pierpont Drive, Suite 201 Morgantown, WV 26508	Address:	1300 Fort Pierpont Drive, SMK Department of Environmental Protection	
			Morgantown, WV 26508	
Telephone:	304-884-1675	Telephone:	304-884-1675	
Email:	justin_booth@swn.com	Email:	justin_booth@swn.com	
Facsimile:		Facsimile:		

## Oil and Gas Privacy Notice:



## STATE OF WEST VIRGINIA DEPARTMENT OF ENVIRONMENTAL PROTECTION, OFFICE OF OIL AND GAS <u>NOTICE OF INTENT TO DRILL</u>

Pursuant to W. Va. Code § 22-6A-16(b), the Notice of Intent to Drill is only required if the notice requirements of W. Va. Code § 22-6A-10(a) have NOT been met or if the Notice of Intent to Drill requirement has NOT been waived in writing by the surface owner.

Notice Time Requirement: Notice shall be provided at least TEN (10) days prior to filing a permit application.
Date of Notice: 09/22/2021
Date Permit Application Filed:

Delivery method pursuant to West Virginia Code § 22-6A-16(b)

HAND	CERTIFIED MAIL
DELIVERY	RETURN RECEIPT REQUESTED

Pursuant to W. Va. Code § 22-6A-16(b), at least ten days prior to filing a permit application, an operator shall, by certified mail return receipt requested or hand delivery, give the surface owner notice of its intent to enter upon the surface owner's land for the purpose of drilling a horizontal well: *Provided*, That notice given pursuant to subsection (a), section ten of this article satisfies the requirements of this subsection as of the date the notice was provided to the surface owner: *Provided*, *however*, That the notice requirements of this subsection may be waived in writing by the surface owner. The notice, if required, shall include the name, address, telephone number, and if available, facsimile number and electronic mail address of the operator and the operator's authorized representative.

#### Notice is hereby provided to the SURFACE OWNER(s):

Name: Gail Zwick	/	Name:	
Address: 159 Edgington Lane #15	/	Address:	
Wheeling, WV 26003			
The shift for course		- the second	

## Notice is hereby given:

Pursuant to West Virginia Code § 22-6A-16(b), notice is hereby given that the undersigned well operator has an intent to enter upon the surface owner's land for the purpose of drilling a horizontal well on the tract of land as follows:

State:	West Virginia	LITALNIND RD Eastin	ng:	533,611.074	
County:	Marshall	UTM NAD 83 North	ing:	4,404,736.676	
District:	Liberty District	Public Road Access:		Grapevine Ridge Road	
Quadrangle:	Cameron	Generally used farm na	me:	Charles Jamison	
Watershed:	Maggoty Run				

#### This Notice Shall Include:

Pursuant to West Virginia Code § 22-6A-16(b), this notice shall include the name, address, telephone number, and if available, facsimile number and electronic mail address of the operator and the operator's authorized representative. Additional information related to horizontal drilling may be obtained from the Secretary, at the WV Department of Environmental Protection headquarters, located at 601 57<sup>th</sup> Street, SE, Charleston, WV 25304 (304-926-0450) or by visiting www.dep.wv.gov/oil-and-gas/pages/default.aspx.

### Notice is hereby given by:

Address: 1300	SWN Production Company, LLC	Authorized Representative:	Justin Booth 1300 Fort Pierpont Drive, Suite 20 ECEIVED Office of Oil and Gas	
	1300 Fort Pierpont Drive, Sulte 201	Address:		
	Morgantown, WV 26508		Morgantown, WV 265	508
Telephone:	304-884-1675	Telephone:	304-884-1675	DEC 1 3 2021
Email:	justin_booth@swn.com	Email:	justin_booth@swn.cc	mc
Facsimile:		Facsimile:		WV Department of Environmental Protection

## Oil and Gas Privacy Notice:



## STATE OF WEST VIRGINIA DEPARTMENT OF ENVIRONMENTAL PROTECTION, OFFICE OF OIL AND GAS <u>NOTICE OF INTENT TO DRILL</u>

Pursuant to W. Va. Code § 22-6A-16(b), the Notice of Intent to Drill is only required if the notice requirements of W. Va. Code § 22-6A-10(a) have NOT been met or if the Notice of Intent to Drill requirement has NOT been waived in writing by the surface owner.

Notice Time Requirement: Notice shall be provided at least TEN (10) days prior to filing a permit application. Date of Notice: 09/22/2021 Date Permit Application Filed:

Delivery method pursuant to West Virginia Code § 22-6A-16(b)

HAND	CERTIFIED MAIL
DELIVERY	RETURN RECEIPT REQUESTED

Pursuant to W. Va. Code § 22-6A-16(b), at least ten days prior to filing a permit application, an operator shall, by certified mail return receipt requested or hand delivery, give the surface owner notice of its intent to enter upon the surface owner's land for the purpose of drilling a horizontal well: *Provided*, That notice given pursuant to subsection (a), section ten of this article satisfies the requirements of this subsection as of the date the notice was provided to the surface owner: *Provided*, *however*. That the notice requirements of this subsection may be waived in writing by the surface owner. The notice, if required, shall include the name, address, telephone number, and if available, facsimile number and electronic mail address of the operator and the operator's authorized representative.

#### Notice is hereby provided to the SURFACE OWNER(s):

Name: Mitchell Zwick		Name:	
Address: 911 Hillcrest Drive		Address:	
St. Albans, WV 25177	. /		

#### Notice is hereby given:

Pursuant to West Virginia Code § 22-6A-16(b), notice is hereby given that the undersigned well operator has an intent to enter upon the surface owner's land for the purpose of drilling a horizontal well on the tract of land as follows:

State:	West Virginia	UTM NAD 83	Easting:	533,611.074	
County:	Marshall	UTWINAD 83	Northing:	4,404,736.676	
District:	Liberty District	Public Road Acc	ess:	Grapevine Ridge Road	
Quadrangle:	Cameron	Generally used fa	arm name:	Charles Jamison	
Watershed:	Maggoty Run				

#### This Notice Shall Include:

Pursuant to West Virginia Code § 22-6A-16(b), this notice shall include the name, address, telephone number, and if available, facsimile number and electronic mail address of the operator and the operator's authorized representative. Additional information related to horizontal drilling may be obtained from the Secretary, at the WV Department of Environmental Protection headquarters, located at 601 57<sup>th</sup> Street, SE, Charleston, WV 25304 (304-926-0450) or by visiting www.dep.wv.gov/oil-and-gas/pages/default.aspx.

## Notice is hereby given by:

Well Operator:	SWN Production Company, LLC	Authorized Representative:	Justin Booth
Address:	1300 Fort Pierpont Drive, Suite 201	Address:	1300 Fort Pierpont Drive, Suite 201
	Morgantown, WV 26508		Morgantown, WV 26508
Telephone:	304-884-1675	Telephone:	304-884-1675
Email:	justin_booth@swn.com	Email:	justin_booth@swn.com
Facsimile:		Facsimile:	

## Oil and Gas Privacy Notice:



## STATE OF WEST VIRGINIA DEPARTMENT OF ENVIRONMENTAL PROTECTION, OFFICE OF OIL AND GAS <u>NOTICE OF INTENT TO DRILL</u>

Pursuant to W. Va. Code § 22-6A-16(b), the Notice of Intent to Drill is only required if the notice requirements of W. Va. Code § 22-6A-10(a) have NOT been met or if the Notice of Intent to Drill requirement has NOT been waived in writing by the surface owner.

Notice Time Requirement: Notice shall be provided at least TEN (10) days prior to filing a permit application.
Date of Notice: 09/22/2021
Date Permit Application Filed:

Delivery method pursuant to West Virginia Code § 22-6A-16(b)

HAND	CERTIFIED MAIL	
DELIVERY	RETURN RECEIPT REQUESTED	

Pursuant to W. Va. Code § 22-6A-16(b), at least ten days prior to filing a permit application, an operator shall, by certified mail return receipt requested or hand delivery, give the surface owner notice of its intent to enter upon the surface owner's land for the purpose of drilling a horizontal well: *Provided*, That notice given pursuant to subsection (a), section ten of this article satisfies the requirements of this subsection as of the date the notice was provided to the surface owner: *Provided*, *however*. That the notice requirements of this subsection may be waived in writing by the surface owner. The notice, if required, shall include the name, address, telephone number, and if available, facsimile number and electronic mail address of the operator and the operator's authorized representative.

#### Notice is hereby provided to the SURFACE OWNER(s):

Name: Ronnie E. Evans	Name:	
Address: 3780 Grapevine Ridge	Address:	
Cameron, WV 26033		

#### Notice is hereby given:

Pursuant to West Virginia Code § 22-6A-16(b), notice is hereby given that the undersigned well operator has an intent to enter upon the surface owner's land for the purpose of drilling a horizontal well on the tract of land as follows:

State:	West Virginia	UTANAD 02	Easting:	533,611,074	
County:	Marshall	UTM NAD 83	Northing:	4,404,736.676	
District:	Liberty District	Public Road Acc	ess:	Grapevine Ridge Road	
Quadrangle:	Cameron	Generally used fa	arm name:	Charles Jamison	
Watershed:	Maggoty Run				

#### This Notice Shall Include:

Pursuant to West Virginia Code § 22-6A-16(b), this notice shall include the name, address, telephone number, and if available, facsimile number and electronic mail address of the operator and the operator's authorized representative. Additional information related to horizontal drilling may be obtained from the Secretary, at the WV Department of Environmental Protection headquarters. Net and Gas located at 601 57<sup>th</sup> Street, SE, Charleston, WV 25304 (304-926-0450) or by visiting www.dep.wv.gov/oil-and-gas/pages/defatileaspt/Dil and Gas

## Notice is hereby given by:

Well Operator:	SWN Production Company, LLC	Authorized Representative:	Justin Booth
Address:	1300 Fort Pierpont Drive, Suite 201	Address:	1300 Fort Pierpont Drive, Suite 20 Environmental Protection
	Morgantown, WV 26508		Morgantown, WV 26508
Telephone:	304-884-1675	Telephone:	304-884-1675
Email:	justin_booth@swn.com	Email:	justin_booth@swn.com
Facsimile:		Facsimile:	

## Oil and Gas Privacy Notice:

The Office of Oil and Gas processes your personal information, such as name, address and telephone number, as part of our regulatory duties. Your personal information may be disclosed to other State agencies or third parties in the normal course of business or as needed to comply with statutory or regulatory requirements, including Freedom of Information Act requests. Our office will appropriately secure your personal information. If you have any questions about our use or your personal information, please contact DEP's Chief Privacy Officer at <u>depprivacyofficer@wv.gov</u>.



DEC 1 3 2021

Notice Time Requirement: notice shall be provided no later than the filing date of permit application. Date of Notice: 09/22/2021 Date Permit Application Filed:

Delivery method pursuant to West Virginia Code § 22-6A-16(c)

1	CERTIFIED MAIL	HAND
	RETURN RECEIPT REQUESTED	DELIVERY

Pursuant to W. Va. Code § 22-6A-16(c), no later than the date for filing the permit application, an operator shall, by certified mail return receipt requested or hand delivery, give the surface owner whose land will be used for the drilling of a horizontal well notice of the planned operation. The notice required by this subsection shall include: (1) A copy of this code section; (2) The information required to be provided by subsection (b), section ten of this article to a surface owner whose land will be used in conjunction with the drilling of a horizontal well; and (3) A proposed surface use and compensation agreement containing an offer of compensation for damages to the surface affected by oil and gas operations to the extent the damages are compensable under article six-b of this chapter. (d) The notices required by this section shall be given to the surface owner at the address listed in the records of the sheriff at the time of notice.

#### Notice is hereby provided to the SURFACE OWNER(s)

(at the address listed in the records of the sheriff at the time of notice):

Name: Charles Jamison and Jean Jamison	Name:
Address: 90 Liberty Street	Address:
Seville, OH 44273	

#### Notice is hereby given:

Pursuant to West Virginia Code § 22-6A-16(c), notice is hereby given that the undersigned well operator has developed a planned operation on the surface owner's land for the purpose of drilling a horizontal well on the tract of land as follows:

State:	West Virginia	LITNANIA D 82	Easting:	533,611.074	
County:	Marshall	UTM NAD 83	Northing:	4,404,736.676	
District:	Liberty District	Public Road Acce	ess:	Grapevine Ridge Road	
Quadrangle:	Cameron	Generally used fa	rm name:	Charles Jamison	
Watershed:	Maggoly Run				

#### This Notice Shall Include:

Pursuant to West Virginia Code § 22-6A-16(c), this notice shall include: (1)A copy of this code section; (2) The information required to be provided by W. Va. Code § 22-6A-10(b) to a surface owner whose land will be used in conjunction with the drilling of a horizontal well; and (3) A proposed surface use and compensation agreement containing an offer of compensation for damages to the surface affected by oil and gas operations to the extent the damages are compensable under article six-b of this chapter. Additional information related to horizontal drilling may be obtained from the Secretary, at the WV Department of Environmental Protection headquarters, located at 601 57<sup>th</sup> Street, SE, Charleston, WV 25304 (304-926-0450) or by visiting <u>www.dep.wv.gov/oil-and-gas/pages/default.aspx</u>.

Well Operator:	SWN Production Company, LLC	Address:	1300 Fort Pierpont Drive, Suite 201	Office of Oil and Gas
Telephone:	304-884-1675		Morgantown, WV 26508	DEC 1 3 2021
Email:	justin_booth@swn.com	Facsimile:		DECIOED

#### Oil and Gas Privacy Notice:

WV Department of Environmental Protection

FORNED

Notice Time Requirement: notice shall be provided no later than the filing date of permit application. Date of Notice: 09/22/2021 Date Permit Application Filed:

Delivery method pursuant to West Virginia Code § 22-6A-16(c)

CERTIFIED MAIL	HAND
RETURN RECEIPT REQUESTED	DELIVERY

Pursuant to W. Va. Code § 22-6A-16(c), no later than the date for filing the permit application, an operator shall, by certified mail return receipt requested or hand delivery, give the surface owner whose land will be used for the drilling of a horizontal well notice of the planned operation. The notice required by this subsection shall include: (1) A copy of this code section; (2) The information required to be provided by subsection (b), section ten of this article to a surface owner whose land will be used in conjunction with the drilling of a horizontal well; and (3) A proposed surface use and compensation agreement containing an offer of compensation for damages to the surface affected by oil and gas operations to the extent the damages are compensable under article six-b of this chapter. (d) The notices required by this section shall be given to the surface owner at the address listed in the records of the sheriff at the time of notice.

## Notice is hereby provided to the SURFACE OWNER(s)

(at the address listed in the records of the sheriff at the time of notice):

Name: Ronnie E. Evans		Name:	1
Address: 3780 Grapevine Ridge		Address:	/
Cameron, WV 25033			1

#### Notice is hereby given:

Pursuant to West Virginia Code § 22-6A-16(c), notice is hereby given that the undersigned well operator has developed a planned operation on the surface owner's land for the purpose of drilling a horizontal well on the tract of land as follows:

State:	West Virginia	UTM NAD 83	Easting:	533,511.074	
County:	Marshall	UTM NAD 83	Northing:	4,404,736.676	
District:	Liberty District	Public Road Acc	ess:	Grapevine Ridge Road	
Quadrangle:	Cameron	Generally used fa	arm name:	Charles Jamison	
Watershed:	Maggoty Run			Contraction in the second	

#### This Notice Shall Include:

Pursuant to West Virginia Code § 22-6A-16(c), this notice shall include: (1)A copy of this code section; (2) The information required to be provided by W. Va. Code § 22-6A-10(b) to a surface owner whose land will be used in conjunction with the drilling of a horizontal well; and (3) A proposed surface use and compensation agreement containing an offer of compensation for damages to the surface affected by oil and gas operations to the extent the damages are compensable under article six-b of this chapter. Additional information related to horizontal drilling may be obtained from the Secretary, at the WV Department of Environmental Protection headquarters, located at 601 57<sup>th</sup> Street, SE, Charleston, WV 25304 (304-926-0450) or by visiting <u>www.dep.wv.gov/oil-and-gas/pages/default.aspx</u>.

Well Operator:	SWN Preduction Company, LLC	Address:	1300 Fort Pierpont Drive, Suite 201	Office of Oil and Gas
Telephone:	304-884-1675		Morgantown, WV 26508	DEC 1 3 2021
Email:	justin_boolh@swn.com	Facsimile:	-	WW Denartment of

Environmental Protection

## **Oil and Gas Privacy Notice:**

Notice Time Requirement: notice shall be provided no later than the filing date of permit application. Date of Notice: \_\_\_\_\_\_\_\_ Date Permit Application Filed: \_\_\_\_\_\_\_

Delivery method pursuant to West Virginia Code § 22-6A-16(c)

-	CERTIFIED MAIL	
	DETUDN DECEMPT DECLIESTED	

RETURN RECEIPT REQUESTED

HAND DELIVERY

Pursuant to W. Va. Code § 22-6A-16(c), no later than the date for filing the permit application, an operator shall, by certified mail return receipt requested or hand delivery, give the surface owner whose land will be used for the drilling of a horizontal well notice of the planned operation. The notice required by this subsection shall include: (1) A copy of this code section; (2) The information required to be provided by subsection (b), section ten of this article to a surface owner whose land will be used in conjunction with the drilling of a horizontal well; and (3) A proposed surface use and compensation agreement containing an offer of compensation for damages to the surface affected by oil and gas operations to the extent the damages are compensable under article six-b of this chapter. (d) The notices required by this section shall be given to the surface owner at the address listed in the records of the sheriff at the time of notice.

NER(s) he time of notice):	/
Name:	
Address:	
	he time of notice): Name:

### Notice is hereby given:

Pursuant to West Virginia Code § 22-6A-16(c), notice is hereby given that the undersigned well operator has developed a planned operation on the surface owner's land for the purpose of drilling a horizontal well on the tract of land as follows:

State:	West Virginia	UTM NAD 83	Easting:	533,611.074	
County:	Marshall	UTMINAD 85	Northing:	4,404,736.676	
District:	Liberty District	Public Road Acc	ess:	Grapevine Ridge Road	
Quadrangle:	Cameron	Generally used f	arm name:	Charles Jamison	
Watershed:	Maggoty Run				

#### This Notice Shall Include:

Pursuant to West Virginia Code § 22-6A-16(c), this notice shall include: (1)A copy of this code section; (2) The information required to be provided by W. Va. Code § 22-6A-10(b) to a surface owner whose land will be used in conjunction with the drilling of a horizontal well; and (3) A proposed surface use and compensation agreement containing an offer of compensation for damages to the surface affected by oil and gas operations to the extent the damages are compensable under article six-b of this chapter. Additional information related to horizontal drilling may be obtained from the Secretary, at the WV Department of Environmental Protection headquarters, located at 601 57<sup>th</sup> Street, SE, Charleston, WV 25304 (304-926-0450) or by visiting www.dep.wy.addl-and-Office of Oil and Gas

Well Operator:	SWN Production Company, LLC	Address:	1300 Fort Pierpont Drive, Suite 201	DEC 1 3 2021
Telephone:	304-884-1675		Morganlown, WV 26508	
Email:	justin_booth@swn.com	Facsimile:		WV Department of Environmental Protection

#### Oil and Gas Privacy Notice:

WW-6A5 (1/12)

## STATE OF WEST VIRGINIA DEPARTMENT OF ENVIRONMENTAL PROTECTION, OFFICE OF OIL AND GAS NOTICE OF PLANNED OPERATION

Notice Time Requirement: notice shall be provided no later than the filing date of permit application.
Date of Notice: 09/22/2021 Date Permit Application Filed:

Delivery method pursuant to West Virginia Code § 22-6A-16(c)

I	CERTIFIED MAIL	
	RETURN RECEIPT REQUESTED	

HAND DELIVERY

Pursuant to W. Va. Code § 22-6A-16(c), no later than the date for filing the permit application, an operator shall, by certified mail return receipt requested or hand delivery, give the surface owner whose land will be used for the drilling of a horizontal well notice of the planned operation. The notice required by this subsection shall include: (1) A copy of this code section; (2) The information required to be provided by subsection (b), section ten of this article to a surface owner whose land will be used in conjunction with the drilling of a horizontal well; and (3) A proposed surface use and compensation agreement containing an offer of compensation for damages to the surface affected by oil and gas operations to the extent the damages are compensable under article six-b of this chapter. (d) The notices required by this section shall be given to the surface owner at the address listed in the records of the sheriff at the time of notice.

#### Notice is hereby provided to the SURFACE OWNER(s)

(at the address listed in the records of the sheriff at th	ne time of notice):	
Name: Gail Zwick	Name:	
Address: 159 Eggington Lane #15	Address:	
Wheeling, WV 26003		

#### Notice is hereby given:

Pursuant to West Virginia Code § 22-6A-16(c), notice is hereby given that the undersigned well operator has developed a planned operation on the surface owner's land for the purpose of drilling a horizontal well on the tract of land as follows:

State:	West Virginia	LITY (NIAD 82	Easting:	533,611.074	
County:	Marshall	UTM NAD 83	Northing:	4,404,736.676	
District:	Liberty District	Public Road Acc	ess:	Grapevine Ridge Road	
Quadrangle:	Cameron	Generally used fa	arm name:	Charles Jamison	
Watershed:	Maggoty Run				

#### This Notice Shall Include:

Pursuant to West Virginia Code § 22-6A-16(c), this notice shall include: (1)A copy of this code section: (2) The information required to be provided by W. Va. Code § 22-6A-10(b) to a surface owner whose land will be used in conjunction with the drilling of a horizontal well; and (3) A proposed surface use and compensation agreement containing an offer of compensation for damages to the surface affected by oil and gas operations to the extent the damages are compensable under article six-b of this chapter. Additional information related to horizontal drilling may be obtained from the Secretary, at the WV Department of Environmental Protection headquarters, located at 601 57<sup>th</sup> Street, SE, Charleston, WV 25304 (304-926-0450) or by visiting <u>www.dep.wv.gov/oil-and-gas/pages/default.aspx</u>.

				Office of On and
Well Operator:	SWN Production Company, LLC	Address:	1300 Fort Pierpont Drive, Suite 201	NEC 1 3 2021
Telephone:	304-884-1675		Morgantown, WV 26508	DEC 1 0 2021
Email:	justin_booth@swn.com	Facsimile:		UN Department of
				WV Department of Environmental Protection

#### Oil and Gas Privacy Notice:

WW-6A5
(1/12)

Notice Time Requirement: notice shall be provided no later than the filing date of permit application. Date of Notice: 10/06/2021 \_\_\_\_\_ Date Permit Application Filed: 12/09/2022

Delivery method pursuant to West Virginia Code § 22-6A-16(c)

CERTIFIED MAIL	HAND
RETURN RECEIPT REQUESTED	DELIVERY

Pursuant to W. Va. Code § 22-6A-16(c), no later than the date for filing the permit application, an operator shall, by certified mail return receipt requested or hand delivery, give the surface owner whose land will be used for the drilling of a horizontal well notice of the planned operation. The notice required by this subsection shall include: (1) A copy of this code section; (2) The information required to be provided by subsection (b), section ten of this article to a surface owner whose land will be used in conjunction with the drilling of a horizontal well; and (3) A proposed surface use and compensation agreement containing an offer of compensation for damages to the surface affected by oil and gas operations to the extent the damages are compensable under article six-b of this chapter. (d) The notices required by this section shall be given to the surface owner at the address listed in the records of the sheriff at the time of notice.

## Notice is hereby provided to the SURFACE OWNER(s)

(at the address listed in the records of the sheriff at the time of notice):

Name: Ronnie E. Evans	Name:
Address: 3780 Grapevine Ridge	Address:
Cameron, WV 26033	

## Notice is hereby given:

Pursuant to West Virginia Code § 22-6A-16(c), notice is hereby given that the undersigned well operator has developed a planned operation on the surface owner's land for the purpose of drilling a horizontal well on the tract of land as follows:

State:	West Virginia	UTM NAD 83	Easting:	533,608.258	
County:	Marshall	UTWINAD 85	Northing:	4,404,729.827	
District:	Liberty District	Public Road Acc	cess:	Grapevine Ridge Road	
Quadrangle:	Cameron	Generally used f	àrm name:	Charles Jamison	
Watershed:	Maggoty Run				

## This Notice Shall Include:

Pursuant to West Virginia Code § 22-6A-16(c), this notice shall include: (1)A copy of this code section; (2) The information required to be provided by W. Va. Code § 22-6A-10(b) to a surface owner whose land will be used in conjunction with the drilling of a horizontal well; and (3) A proposed surface use and compensation agreement containing an offer of compensation for damages to the surface affected by oil and gas operations to the extent the damages are compensable under article six-b of this chapter. Additional information related to horizontal drilling may be obtained from the Secretary, at the WV Department of Environmental Protection headquarters, located at 601 57<sup>th</sup> Street, SE, Charleston, WV 25304 (304-926-0450) or by visiting <u>www.dep.wv.gov/oil-and-gas/pages/default.aspx</u>.

Well Operator:	SWN Production Company, LLC	Address:	1300 Fort Pierpont Drive, Suite 201
Telephone:	304-884-1675		Morgantown, WV 26508
Email:	justin_booth@swn.com	Facsimile:	

## **Oil and Gas Privacy Notice:**

#### Attachment VI Frac Additives

# 4705102427

		Attachment VI Frac Additives 4705102	the second se	
Product Name	Product Use	Chemical Name	CA5 Number	
Al-303 (U.S. Well Services)	Mixture	Ethylene glycol	107-21 1 104-55 2	
		Cinnamaldehyde	111-76 2	
		Butyl cellosolve Formic acid	64-18.6	
		Polyether	Proprietary	
		Acetophenone, thiourea, formaldehyde polymer	68527-49 1	
AP ONE (U.S. Well Services)	Breaker	Ammonium persulfate	7727-54-0	
Bactron K-139 (Champion Technologies)	Biocide	Glutaraldehyde	111-30-8	
			0000000	
		Quaternary Ammonium Compounds, Benzyl-C12-16-Alkyldimethyl, Chlorides	68424-85-1	
		Ethanol	64-17-5 67-56-1	
Bactron K-219 (Champion Technologies)	Bipcide	Methanol	07-30-1	
		Quaternary Ammonium Compounds, Benzyl-C12-16-Alkyldimethyl, Chlorides	68424-85-1	
CarboNRT	Tracer	Ceramic Proppant	66402-58-4	
EC5486A (Nalco Champion)	Scale Inhibitor	Amine Triphosphate	Proprietary	
Control (Marco champion)		Ethylene Glycol	107-21-1	
C6734A (Champion Technologies)	Biocide	Hydrogen Peroxide	7722-84-1	
		Acetic Acid	64-19-7	
		Peroxyacetic Acid	79-21-0	
cono-CI200 (SWN Well Services)	Corrosion Inhibitor	Methanol	67-56-1	
		Oxyalkylated fatty acid	68951-67-7	
		Fatty acids	61790-12-3	
		Modified thiourea polymer	68527-49-1 7732-18-5	
		Water Hydrochloric acid	7647-01-0	
		Potassium acetate	127-08-2	
		Formaldehyde	50-00-0	
copol-FEAC (SWN Well Services)	Iron Control	Acetic Acid	64-19-7	
		Citric Acid	77-92-9	
		Water	7732-18-5	
DP-51176-15 (Halliburton)	Friction Reducer	Polyacylate	Proprietary	
		Hydrotreated light petrojeum distiliate	64742-47-8	
LOJET DR900 LPP (SWN Well Services)	Friction Reducer	Distillates (petroleum) hydrotreated light	64674-47-8	
		Ethylene Glycol	107-21-1	
		Alcohols, C12-16, Exoxylated propoxylated	68213-24-1	
		Fatty Alcohols ethoxylated Water	Proprietary 7732-18-5	
LOJET DRP 1130X (SWN Well Services)	Friction Reducer	Proprietary	Proprietary	
R-76 (Halliburton)	Friction Reducer	Hydrotreated light petroleum distillate		
H-76 (Hamburton)	Friction Reducer	Inorganic Salt	Proprietary	Office or Cill and DEC 1 3 202
SYPTRON T-390 (Champion Technologies)	Scale Inhibitor	Methanol	67-56-1	Office of OVED
	a conte interioritori	Nonylphenol Ethoxylate	Proprietary	o- and
AI-150E (Halliburton)	Corrosion Inhibitor	No hazardous substance	N/A	UEC TO.
ICL (SWN Well Services)	Hydracholic Acid	Hydrochloric Acid	7647-01-0	1 3 202
		Water	7732-18-5	WVD
P-65 MC (Halliburton)	Scale Inhibitor	Organic phosphonate	Proprietary	WV Department of ronmental Protect
		Ammonium Chloride	12125-02-9	Protect
OPTI-FLEX (U.S. Well Services)	Viscos fying Agent	Distillates, petroleum, hydrotreated light	64742-47-8	
lexslick 930	Friction Reducer	Copolymer of 2-propenamide	Proprietary	
		Hydrotreated Distillate	64742-47-8	
		Sodium Chloride Alcohols, C12-16, Exoxylated	7647-14-5 68551-12-2	
		Oleic Acid Diethanolam de	93-83-4	
		Ammonium Chloride	12125-02-9	
lexslick 953	Friction Reducer	Petroleum Distillate	64742-47-8	
		Sodium Chloride	7647-14-5	
		Ammonium Chloride	12125-02-9	
		N,N-bis (2-hydroxyethyl) oleamide	93-83-4	
lexslick 957	Friction Reducer	Petroleum Distillate	64742-47-8	
		Ammonium Chloride	12125-02-9	
		Oleic Acid Diethanolamide	93-83-4	
		Alcohols, C12-16, Exoxylated Water	68551-12-2 7732-15-5	
/FRA-2000 (U.S. Well Services)	Anionic Friction Reducer	Hydrotreated light distillate (petroleum)	64742-47-8	
	sine riccon reducer	Propenoic acid, polymer with propenamide	9003-06 9	
lexaid 555 NM	Scale Inhibitor	Diethylenetriamine penta (methylene phosphonic acid)	15827-30-8	
exslick 922	no data available	Copolymer of 2-propenaminde	69418-25-4	
		Distillates (petroleum), hydotreated light	64742-47-8	
a set of the set of th		Ammonium chloride ((NH4)CI)	12125-02-9	
		Oleic Acid Diethnolamice	93-83-4	
olcide PS50A	Blocidal product	Tetrakis (hydroxymethyl) phosphonium sulphate	55565-30-8	
olcide PS50A	Blocidal product		55565-30-8 397256-50-7	
	Blocidal product	Tetrakis (hydroxymethyl) phosphonium sulphate Acrylic acid terpolymer containing carboxylate phosphonate and sulfonate		
		Tetrakis (hydroxymethyl) phosphonium sulphate Acrylic acid terpolymer containing carboxylate phosphonate and sulfonate groups	397256-50-7	
		Tetrakis (hydroxymethyl) phosphonium sulphate Acrylic acid terpolymer containing carboxylate phosphonate and sulfonate groups Hydrotreated light petroleum distillate Ethoxylated alcohol	397256-50-7 64742-47-8	
D-2950		Tetrakis (hydroxymethyl) phosphonium sulphate Acrylic acid terpolymer containing carboxylate phosphonate and sulfonate groups Hydrotreated light petroleum distillate	397256-50-7 64742-47-8 Proprietary	
Folcide PS50A .D-2950 .egend I.D-7750W VIC MX 8-4743	Friction Reducer	Tetrakis (hydroxymethyl) phosphonium sulphate Acrylic acid terpolymer containing carboxylate phosphonate and sulfonate groups Hydrotreated light petroleum distillate Ethoxylated alcohol Poly (oxy-1.2-ethanediyl) alphatridecyl-,omegahydroxy-, branched	397256-50-7 64742-47-8 Proprietary 59011-36-5	

As of 1/16/2020

4705102427



## WEST VIRGINIA DEPARTMENT OF TRANSPORTATION **Division of Highways**

1900 Kanawha Boulevard East • Building Five • Room 110 Charleston, West Virginia 25305-0430 • (304) 558-3505

D. Alan Reed, P.E. State Highway Engineer

Jimmy Wriston, P. E. Deputy Secretary/ **Deputy Commissioner** 

September 20, 2021

James A. Martin, Chief Office of Oil and Gas Department of Environmental Protection 601 57th Street, SE Charleston, WV 25304

Subject: DOH Permit for the Charles Jamison Pad, Marshall County

Charles Jamison MSH 810H Well Site

Dear Mr. Martin,

This well site will be accessed from a DOH permit #06-2018-0459 which has been issued to Southwestern Energy for access to the State Road for a well site located off Marshall County Route 25/1 SLS MP 3.501.

This operator is in compliance with §22-6A-20 of the WV Code. Operator has signed a STATEWIDE OIL AND GAS ROAD MAINTENANCE BONDING AGREEMENT and provided the required Bond. This operator is currently in compliance with the DOH OIL AND GAS POLICY dated October 1, 2018. This letter is valid for permitting purposes for one year from the date of this letter.

Very Truly Yours.

ayton

Gary K. Clayton, P.E. Regional Maintenance Engineer Central Office O&G Coordinator

RECEIVED Office of Oil and Gas

DEC 1 3 2021

W/ Department of En installed Frotection

Cc: Brittany Woody Southwestern Energy CH, OM, D-6 File

