

west virginia department of environmental protection

Office of Oil and Gas 601 57th Street, S.E. Charleston, WV 25304 (304) 926-0450 fax: (304) 926-0452

Harold D. Ward, Cabinet Secretary www.dep.wv.gov

Monday, June 13, 2022 PERMIT MODIFICATION APPROVAL Horizontal 6A / New Drill

SWN PRODUCTION COMPANY, LLC POST OFFICE BOX 12359 SPRING, TX 773914954

Re: Permit Modification Approval for DAVID REINBEAU MSH 1H

47-051-02438-00-00

Lateral Extension. Update Total Measured Depth 15019' to 28272', Horizontal Leg Length 8203.25' to 21444.81'. Updated Lease Chain.

SWN PRODUCTION COMPANY, LLC

The Office of Oil and Gas has reviewed the attached permit modification for the above referenced permit. The attached modification has been approved and well work may begin. Please be reminded that the oil and gas inspector is to be notified twenty-four (24) hours before permitted well work is commenced.

If there are any questions, please feel free to contact me at (304) 926-0450.

Operator's Well Number: DAVID REINBEAU MSH 1H

Farm Name: SHELLY A & DAVID W REINBEAU

U.S. WELL NUMBER: 47-051-02438-00-00

Horizontal 6A New Drill

Date Modification Issued: 06/13/2022

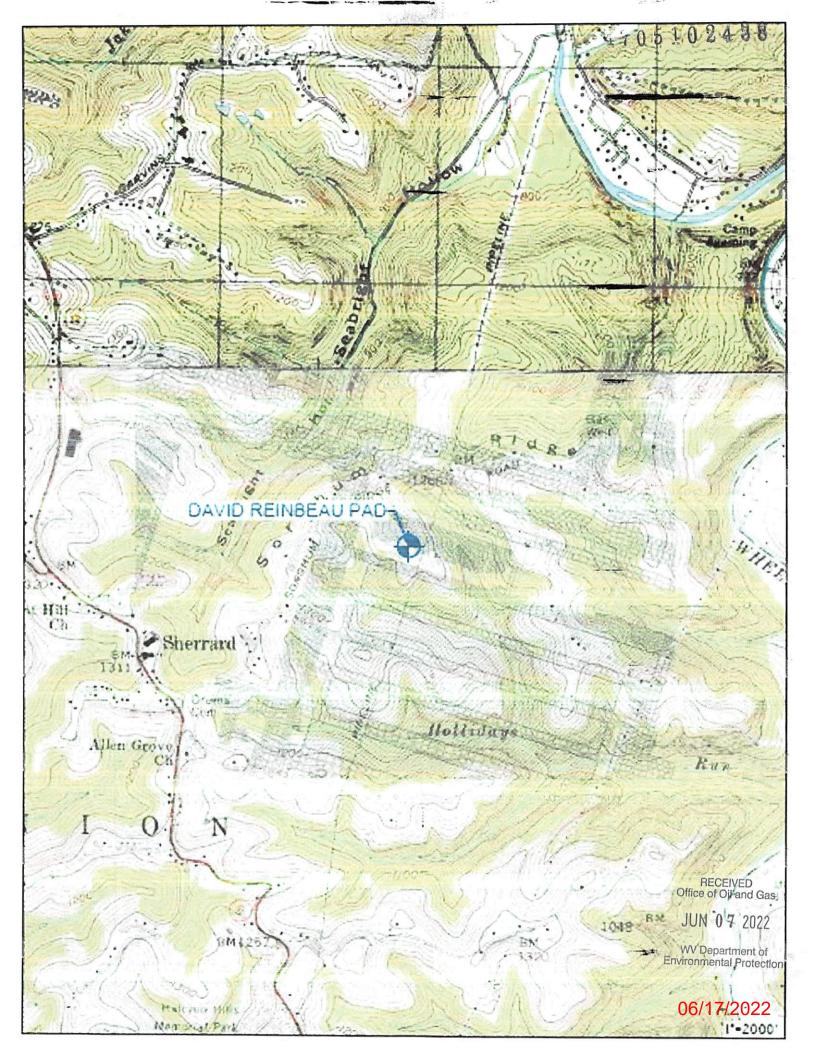
Promoting a healthy environment.

WW-6B (04/15)

API NO. 47- 051 -		
OPERATOR WEL	LNO.	David Reinbeau MSH 1H
Well Pad Name:	David	Reinbeau MSH

DEPARTMENT OF ENVIRONMENTAL PROTECTION, OFFICE OF OIL AND GAS WELL WORK PERMIT APPLICATION

1) Well Operator: SWN Produ	ction Co., LLC	494512924			486-Moundsville
1		Operator ID	County	District	Quadrangle
2) Operator's Well Number: Da	vid Reinbeau M	SH 1H Well P	ad Name: D	avid Reinbeau	ı MSH
3) Farm Name/Surface Owner:	Shelly A & David W. R	einbeau Public Ro	oad Access:	Sorghum Ridg	ge Road
4) Elevation, current ground:	1251' E	levation, propose	d post-constr	ruction: 1251'	
5) Well Type (a) Gas X Other	Oil	Un	derground S	torage	
(b)If Gas Sha	llow x	Deep			
Hor 6) Existing Pad: Yes or No Yes	izontal 🔀			Gavne Knitowski Kn	gitally signed by Gayne itowski ite: 2022.05.26 09:16:06 -04'00'
7) Proposed Target Formation(s) Target Formation- Marcellus, Up-Dip well to), Depth(s), Antic	cipated Thickness	and Expecte	ed Pressure(s): cipated Thickness- 51	', Associated Pressure- 4137
8) Proposed Total Vertical Deptl	h: 6345				
9) Formation at Total Vertical D		S			
10) Proposed Total Measured Do	epth: 28272'				
11) Proposed Horizontal Leg Le	ngth: 21444.81	1"		**************************************	
12) Approximate Fresh Water St	trata Depths:	426'			
13) Method to Determine Fresh	Water Depths:	Deepest nearby	water well		
14) Approximate Saltwater Dept	hs: 883' Salinit	y Profile			
15) Approximate Coal Seam Dep	pths: 765'				
16) Approximate Depth to Possi	ble Void (coal m	ine, karst, other):	None that	we are aware	of.
17) Does Proposed well location directly overlying or adjacent to		ms Yes	<u></u>	No X	
(a) If Yes, provide Mine Info:	Name:				
	Depth:				
	Seam:				RECEIVED Office of Oil and G
	Owner:				1
					JUN 07 202



WW-6B (04/15)

API NO. 47-051

OPERATOR WELL NO. David Reinbeau MSH 1H

Well Pad Name: David Reinbeau MSH

18)

CASING AND TUBING PROGRAM

TYPE	Size (in)	New or Used	Grade	Weight per ft. (lb/ft)	FOOTAGE: For Drilling (ft)	INTERVALS: Left in Well (ft)	CEMENT: Fill-up (Cu. Ft.)/CTS
Conductor	20"	New	J-55	94#	126'	126'	CTS
Fresh Water	13 3/8"	New	H-40	46#	506'	506'	541 sx/CTS
Coal	See	Interm	Casing				
Intermediate	9 5/8"	New	J-55	36#	2080'	2080'	982 sx/CTS
Production	6"	New	P-110	24.5#	0'	6000'	-
Production	5 1/2"	New	P 110 HP	20#	6000'	28272	Tal telland the backs between the
Liners						*************************************	

Gayne Digitally signed by Gayne Knitowski Date: 2022.05.26 09:16:27 -04'00'

TYPE	Size (in)	Wellbore Diameter (in)	Wall Thickness (in)	Burst Pressure (psi)	Anticipated Max. Internal Pressure (psi)	Cement Type	<u>Cement</u> <u>Yield</u> (cu. ft./k)
Conductor	20"	30"	0.25	2120	81	Class A	1.20/30% Excess
Fresh Water	13 3/8"	17.5"	0.380	2730	633	Class A	1.20/30% Excess
Coal	See	Interm	Casing				
Intermediate	9 5/8"	12 1/4"	0.395	3950	1768	Class A	1.19/40% Excess
Production	5 1/2"	8 3/4"-8 1/2"	0.361	14360	10500	Class A	1.19/5% Excess
Tubing							
Liners							

PACKERS

Kind:		
Sizes:		
Depths Set:		1

RECEIVED Office of Oil and Gas

JUN 07 2022

WW-6B (10/14) API NO. 47-051

OPERATOR WELL NO. David Reinbeau MSH 1H
Well Pad Name: David Reinbeau MSH

19) Describe proposed well work, including the drilling and plugging back of any pilot hole:

Drill and stimulate any potential zones between and including the Benson to Marcellus. **If we should encounter a void place basket above and below void area- balance cement to bottom of void and grout from basket to surface or run external casing packer/cementing stage tool above void interval and perform 2 stage cementing operation dependent upon depth of void. Run casing not less than 20' below void nor more than 75' below void. (*If freshwater is encountered deeper than anticipated it must be protected, set easing 50' below and ets.)

20) Describe fracturing/stimulating methods in detail, including anticipated max pressure and max rate:

Well will be perforated within the target formation and stimulated with a slurry of water, sand, and chemical additives at a high rate. This will be performed in stages with the plug and perf method along the wellbore until the entire lateral has been stimulated within the target formation. All stage plugs are then drilled out and the well is flowed back to surface. In some instances, additional toe prep may be performed by pumping additional water in the toe of the well prior to perforating and pumping Stage 1 to ensure that the toe guns/toe sleeves are fully open prior to pumping stage 1. The well is produced through surface facilities consisting of high pressure production unites, horizontal separation units, water and oil storage tanks. Max press and anticipated max rate- 12,500 psi @ 100 barrels a minute.

- 21) Total Area to be disturbed, including roads, stockpile area, pits, etc., (acres): 18.42
- 22) Area to be disturbed for well pad only, less access road (acres): 10.4
- 23) Describe centralizer placement for each casing string:

All casing strings will be ran with a centralizer at a minimum of 1 per every 3 joints of casing.

24) Describe all cement additives associated with each cement type:

See Attachment ***

25) Proposed borehole conditioning procedures:

All boreholes will be conditioned with circulation and rotation for a minimum of one bottoms up and continuing until operator is satisfied with borehole conditions.

RECEIVED Office of Oil and Gas

JUN 07 2022

WV Department of Environmental Protection

*Note: Attach additional sheets as needed.

Proposed Drilling Program Southwestern Energy Company Re-entry Rig: TBD Well: **DAVID REINBEAU MSH 1** Prospect: Marcellus Shale Field: NORTH VICTORY FIELD WET wv MARSHALL State: County: 39.9928 Latitude -80.6615 Longitude SHL: Southwestern Energ BHI: 40.0482 Latitude -80.6890 Longitude GL Elev: 1,251 ft MSL **KB Elev:** 1,277 ft MSL KB: 26 ft AGL No COAL VOID Anticipated Gas Storage Interval: 126' to 526' Air/Mist PROD TOC Lead @ 2,300 ' MD PROD TOC Tail @ 5,499 ' MD 526 ' to 2,100 ' Air/Mist **TUBULAR DETAIL** Planned Interval Casing Size Weight Grade **Casing String** 10.5# Brine Mud (in) (Min) (Min) To From 0' 126' 2,100 ' to 5,599 ' 20 94.0# J-55 Conductor Air/Mist 0' 506' Surface 13.375 48.0 # H-40 Intm/Coal 9.625 36.0# 0' 2,080 ' J-55 6,000 ' 0 ' Production 6 24.5# P-110 6,000 28,272 Production 5.5 20.0# P-110 HP CEMENT DETAIL Sacks Class Density Conductor: 19.3 151 Α Surface: 15.6 541 Α 15.6-16 Intermediate: A 982 Production: 9404 A 14.5-15.0 Air TD at 5,599 Freshwater Depth - 426 'TVD 5,599 'to 6,817 ' KOP at 5,599 'MD Coal Depth - 765 'TVD 12.5-13.5 ppg Saltwater Depth - 883 'TVD TVD - 6,345 ' TMD - 28,272 ' TD at 28,272 'MD 6,086 'TVD 6,345 ' Target Center EOB at 6,817 ' MD Onondaga 6,105 'TVD 6.817 ' to 28,272 ' SHL Onondaga 6,364 'TVD 12.5-13.9 ppg RECEIVED Created by: CR Hall on 05/24/2022

2413 EAST PIKE ST. # 112 Clarksburg, WV 26302 304-623-5851

SURFACE HOLE LOCATION (SHL): JTM (NAD83, ZONE 17, METERS): NORTHING: 4,427,015.781 EASTING: 528,901.161

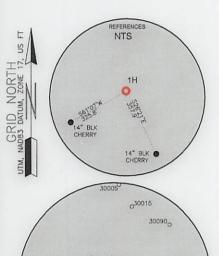
LANDING POINT (LPL): UTM (NAD83, ZONE 17, METERS): NORTHING: 4,426,969.990 EASTING: 528,663.252

BOTTOM HOLE LOCATION (BHL): UTM (NAD83, ZONE 17, METERS): NORTHING: 4,433,148.759 EASTING: 526,530.831

_			
SHL	LINE	BEARING	DISTANC
	L1	N 19'09'26" W	1,046.6

LINE	BEARING	DISTANCE	DESCRIPTION	MONUMENT
L1	N 19'09'26" W	1,046.62	SHL TO LANDMARK	FD. FENCE CORNER
L2	N 59'33'42" W	1,277.75'	SHL TO LANDMARK	FD. FENCE CORNER
LINE	BEARING	DISTANCE	CURVE LENGTH	DESCRIPTION
L3	S 79°06'20" W	794.87	1,592.45	SHL TO LP

-BOTTOM HOLE 6,241'-



NO OCCUPIED DWELLINGS > 2500 SO FT. WITHIN 625 FEET OF CENTER OF PAD.

NO AGRICULTURE BUILDINGS > 2500 SO FT. WITHIN 625 FEET OF CENTER OF PAD.

NO WATER WELLS OR DEVELOPED SPRINGS ARE WITHIN 250 FEET OF PROPOSED WELL.

NO PERENNIAL STREAMS, LAKES, PONDS, OR RESERVOIRS WITHIN 100 FEET OF THE LIMITS OF DISTURBANCE.

NO NATURALLY PRODUCING TROUT STREAM WITHIN 300 FEET OF LIMITS OF DISTURBANCE.

NO GROUND INTAKE OR PUBLIC WATER SUPPLY WITHIN 1000 FEET OF WELL PAD, LIMITS OF DISTURBANCE, E & S CONTROLS OR PUBLIC WATER SUPPLY WITHIN 1000 FEET OF WELL PAD, LIMITS OF DISTURBANCE, E & S CONTROLS OR WELL RESTRICTIONS

NOTES ON SURVEY

SURFACE AND ROYALTY OWNER INFORMATION AND THEIR BOUNDARIES SHOWN HEREON WERE PLOTTED FROM DEEDS AND/OR TAX PARCEL MAPS PROVIDED BY CLIENT AND/OR FIELD LOCATIONS. THIS PLAT DOES NOT REPRESENT A BOUNDARY SURVEY OF THE

ARCELS SHOWN HEREON. LL INSETS ARE GRID NORTH UNLESS OTHERWISE DEPICTED.

I, THE UNDERSIGNED, HEREBY CERTIFY THAT THIS PLAT IS CORRECT TO THE BEST OF MY KNOWLEDGE AND BELIEF AND SHOWS ALL THE INFORMATION REQUIRED BY LAW AND REGULATIONS ISSUED AND PRESCRIBED BY THE DEPARTMENT OF ENVIRONMENTAL PROTECTION. David I Jacks

NO. 708
STATE OF
VIRGINIA

2000 2000 0 GRAPHIC SCALE IN FEET

COMPANY: SWN Production Company, LLC

Production Company Th

(+) DENOTES LOCATION OF WELL ON UNITED STATES TOPOGRAPHIC MAPS

WVDEP OFFICE OF OIL & GAS 601 57TH STREET CHARLESTON, WV 25034 MINIMUM DEGREE OF ACCURACY:

PROVEN

PROVEN SURVEY SOURCE OF GRADE GPS

OPERATOR'S WELL #: 47 API WELL #:

051

COUNTY

02438

DEEP LIQUID INJECTION STORAGE SHALLOW X WASTE DISPOSAL GAS X PRODUCTION X ELEVATION: 1,250.9' WATERSHED: HOLLIDAYS RUN OF WHEELING CREEK (HUC-10) QUADRANGLE: MOUNDSVILLE, WV COUNTY: MARSHALL DISTRICT: UNION ACREAGE: ±50.88 SURFACE OWNER: SHELLY A. & DAVID W. REINBEAU ACREAGE: ±50.88 OIL & GAS ROYALTY OWNER: SHELLY A. & DAVID W. REINBEAU

ELEVATION: (NAVD 88, US FT)

DRILL DEEPER PLUG & ABANDON CONVERT

REDRILL FRACTURE OR STIMULATE PLUG OFF OLD FORMATION CLEAN OUT & REPLUG

OTHER CHANGE (SPECIFY)

PERFORATE NEW FORMATION T) 06/17/2022 ESTIMATED DEPTH: 6,345 TVD 28,272 TMD

TARGET FORMATION: MARCELLUS WELL OPERATOR: SWN PRODUCTION COMPANY, LLC ADDRESS: 1300 FORT PIERPONT ROAD, SUITE 200 ZIP CODE:

DESIGNATED AGENT: BRITTANY WOODY ADDRESS:

1300 FORT PIERPONT ROAD, SUITE 200

CITY: MORGANTOWN STATE: LEGEND: PROPOSED SURFACE HOLE / BOTTOM HOLE EXISTING / PRODUCING WELLHEAD LANDING POINT LOCATION EXISTING WATER WELL

EXISTING SPRING

SURVEYED BOUNDARY DRILLING UNIT - PROPOSED PATH

CITY: MORGANTOWN STATE: WV ZIP CODE: 26508 DATE: 06-02-2022 **REVISIONS:** DRAWN BY: N. MANO = 2000DRAWING NO WELL LOCATION PLAT

STATE

Z:\2022 BACKUPS\1-03-22 DJ\SWN\DAVID REINBEAU MSH\WELL PLATS\1H\FINAL\REINBEAU 1H MSH 05-26-22\REINBEAU 1H MSH WELL PLAT 5-26-22.DW(PROPERTY NUMBER 2501166044 THURSDAY JUNE 02 2022 01:47PM PAD ID 3001156592

2,614 HOLE

SURFACE

80°3730

HOLE 12,814

BOTTOM

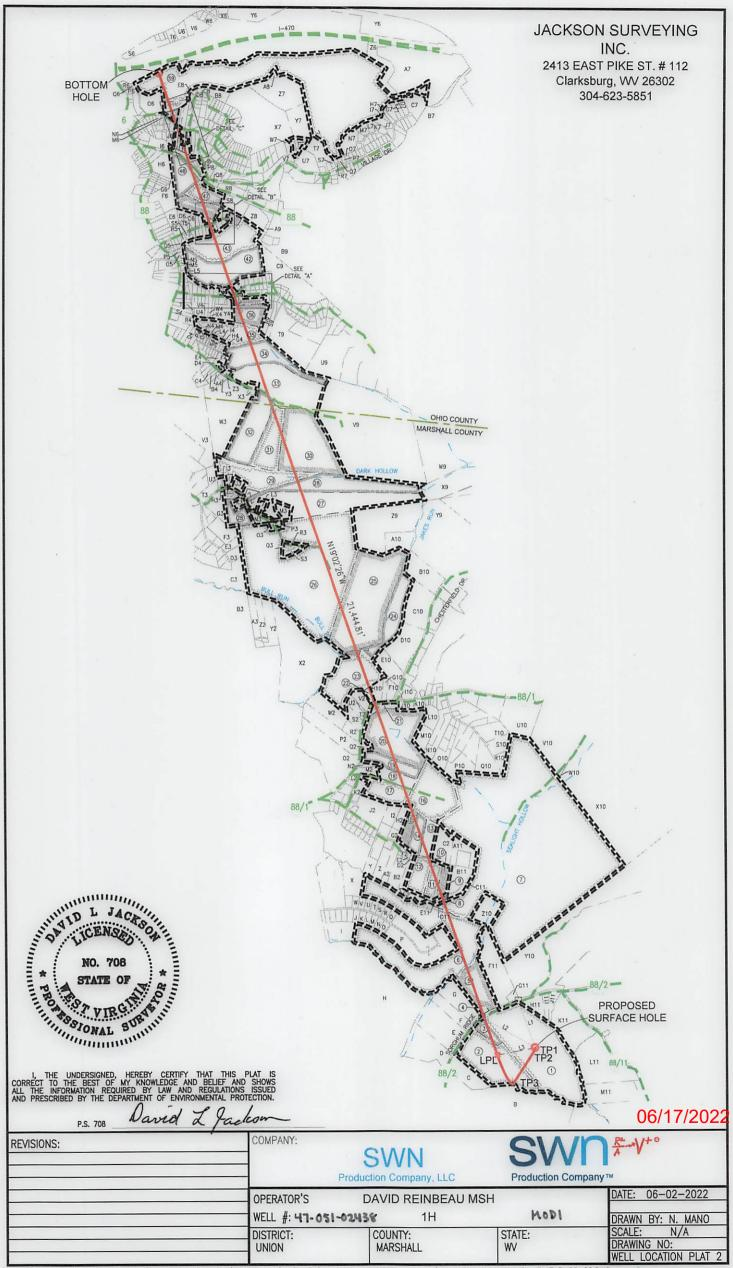
INSET

80.40,00"

Longitude:

DAVID REINBEAU MSH MODI

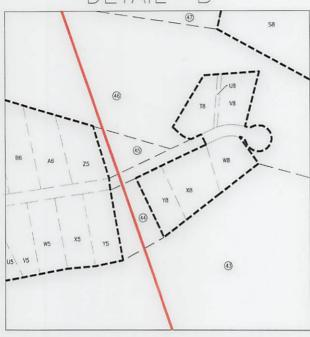
PERMIT



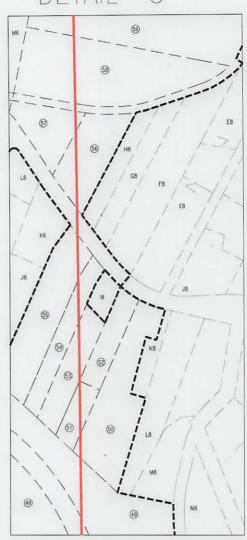
JACKSON SURVEYING INC.

2413 EAST PIKE ST. # 112 Clarksburg, WV 26302 304-623-5851

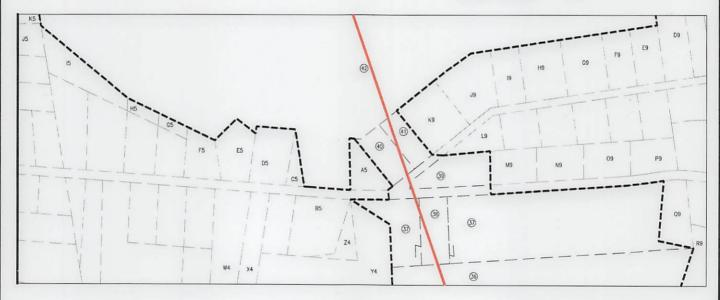
DETAIL "B"



DETAIL "C'



DETAIL "A"



I, THE UNDERSIGNED, HEREBY CERTIFY THAT THIS PLAT IS CORRECT TO THE BEST OF MY KNOWLEDGE AND BELIEF AND SHOWS ALL THE INFORMATION REQUIRED BY LAW AND REGULATIONS ISSUED AND REPORTED BY THE REPORT OF THE PROPERTY OF THE PRO

P.S. 708 David L Jackson

NO. 708
STATE OF STAT

06/17/2022

REVISIONS: COMPANY: Production Company, LLC Production Company OPERATOR'S DAVID REINBEAU MSH DATE: 06-02-2022 WELL #: 47-051-02438 MODI 1H DRAWN BY: N. MANO SCALE: N/A STATE: WV DISTRICT: COUNTY: DRAWING NO: WELL LOCATION PLAT 3 UNION MARSHALL

JACKSON SURVEYING INC.

2413 EAST PIKE ST. # 112 Clarksburg, WV 26302 304-623-5851

RACT	WELL BORE TRACTS SURFACE OWNER (S) / ROYALTY OWNER (R)	TAX PARCEL
1	REINBEAU SHELLY A & DAVID W (S/R)	13-8-29
RACT	SURFACE OWNER (S)	TAX PARCEL
2	REINBEAU SHELLY A & DAVID W (S)	13-8-27
3	BOWMAN MICHAEL ET UX (S)	13-8-28
4	ALEXANDER LORRAINE (S)	13-7-20
5	ALEXANDER LORRAINE (S)	13-7-18.1
6	WARD CYNTHIA J & DALE P (S)	13-4-23.6
7	COULUNG LOUISE S ET AL (S)	13-3-3
8	WALTON EARL RICHARD JR & BRANDICE C (S)	13-4-22.23
9	WALTON EARL RICHARD JR & BRANDICE C (S)	13-4-22.22
10	WALTON EARL RICHARD JR & BRANDICE C (S)	13-4-22.20
11	BRINKMEIER BRUCE & TAMARA (5)	13-4-22.14
12	HOFFMASTER KEVIN & CRYSTAL (S)	13-4-22.27
13	HILL CAROL LYNN & FORDYCE BRIAN W (S)	13-4-22.8
14	MANNING JOHN B & KIMBERLY R (S)	13-4-22.13
15	GAMES FRED & MARY V (S)	13-4-22.17
16	MCGUIRE PHILIP C (S)	13-4-21.4
17	MCGUIRE PHILIP C (S)	13-4-21.9
18	GARVIN CORRINE A EST (S)	13-2-101
19	GARVIN CORRINE A EST (S)	13-2-100
20	GARVIN CORRINE A EST (S)	13-2-98
21	GARVIN DOROTHY MAEEST (S)	13-2-81
22	BOWSER MARY ANNE (S)	13-2-76
23	GARVIN CORRINE A EST (S)	13-2-68
24	GARVIN CORRINE A EST (S)	13-2-38
25	POLLACK RICHARD J ET UX (5)	13-2-38.1
26	ROGERSON GEORGE C EST (S)	13-2-39
27	SEIDLER E DALE JR (S)	13-2-14.9
28	SEIDLER PATRICIA L'IRREVOCABLE TRUST (S)	13-2-14.7
29	SHIVELY JOYCE (S)	13-2-14.6
30	WOLEN JOHN & MICHELLE (5)	13-2-102.3
31	FLANIGAN JAMES JR & MELISSA S (S)	p/o 13-2-102
32	BANERYAN A & JULIE A (5)	13-2-102.2
33	RAHBAR AHMAD CREDIT SHELTER TRUST (5)	13-2-102
34	ANDREWS JANET M TRUSTEE (S)	1-RB2-32
35	SCHMIDT THOMAS (S)	1-RB2-28
36	GARVIN D CRAIG & EYDIE M (S)	1-RB2M-54.2
37	GARVIN DALE C & EYDIE (S)	1-RB2M-54.1
38	GARVIN D CRAIG & EYDIE M (S)	1-RB2M-27.1
39	JORDAN TYLER A (S)	1-RB2M-21
40	CHERRY MICHAEL D (S)	1-RB2M-2
41	MANNING ASHLEY A ELDER CHARLOTTE A (S)	1-RB2M-3
42	CONRAD JOSHUA D & TRISHA J (S)	1-RB2-27.3
43	CONRAD JOSHUA D & TRISHA J (S)	1-RB2-24
44	SOMMERS BRUCE A & ANGELA R (S)	1-RB2G-58
45	HELMICK STEVEN S & BETSY J (S)	1-RB2G-55
45	WOODVIEW LLC (S)	1-RB2-14
47	WOODVIEW LLC (S)	1-RB2-14.2
48	WOODVIEW LLC (S)	1-RB2-14.1
49	VILLAGE OF BETHLEHEM (S)	1-RB2C-83
50	HAUGHT JONATHAN L & HAUGHT WILLIAM C (S)	1-RB2C-91
51	DONAHUE ANDREW J & POLA V (S)	1-RB2C-90
52	DONAHUE ANDREW J & POLA V (S)	1-RB2C-90.1
53	HAMRICK JUSTIN E & MCMURRAY KELLY L (S)	1-RB2C-89.1
54	HAMILTON KAREN S & HAMILTON JEFFREY D ESTATE (S)	1-RB2C-88
55	UZLIK SHAWN D (S)	1-RB2C-86
56	WHITE DENISE L (S)	1-RB2C-97
57	SCHRIMP MARTHA A (S)	1-RB2C-96
58	TAYLOR JOSEPH WILLIAM (S)	1-RB2C-95
59	WHEELING PROPERTIES CO ADDI (S)	1-RB2-20

06/17/2022 COMPANY: **REVISIONS:** SWN Production Company, LLC Production Company™ DATE: 06-02-2022 OPERATOR'S DAVID REINBEAU MSH WELL #: 47-051-02438 MODI DRAWN BY: N. MANO SCALE: N/A DRAWING NO: WELL LOCATION PLAT 4 1H DISTRICT: UNION STATE: WV COUNTY: MARSHALL

JACKSON SURVEYING INC.

2413 EAST PIKE ST. # 112 Clarksburg, WV 26302 304-623-5851

TDACT	ADJOINING OWNERS TABLE	TAMPING
TRACT	SURFACE OWNER	TAX PARCEI
B	MCCOMBSJOHN A SR, THOMAS E & BETH MCCOMBSJOHN A SR, THOMAS E & BETH	13-8-11
C	REINBEAU RONALD W & FRIEDA A - LIFE	13-7-22.2
D	MCCOMBS JOHN A SR & MARILYN S	13-7-22.1
E	REINBEAU DAVID W & SHELLEY A	13-7-22.3
F	REINBEAU DAVID W & SHELLEY A	13-7-21.1
G	BOWMAN MICHAEL J & CONSTANCE G	13-7-21
Н	BOARD OF EDUCATION	13-7-17
1	BLANEY TIMOTHY O ET UX	13-4-24.5
J	WARD CYNTHIA J	13-4-23.16
K	SMITH JOANN H	13-4-23.2
L	DUNCAN ELMER E & SUSAN L	13-4-23.1
M	STAN TYLER P & CASEY K	13-4-23.5
N	OSER FREDERICK P & MALLORY A	13-4-23.10
0	OSER FREDERICK P & MALLORY A	13-4-23.15
Р	BLANEY FARMS LLC	13-4-23
Q	WARD CYNTHIA J	13-4-23.14
R	BLANEY RODNEY A	13-4-23.13
S	SZELIGO RICHARD & ASHLEY	13-4-23.8
T	SZELIGO RICHARD L JR & ASHLEY E	13-4-23.11
U	ETZEL JAMIE P & ANTHONY EVICK II	13-4-23.12
V	ETZELJAMIE P & ANTHONY EVICK II	13-4-23.7
X	FITZPATRICK BRYAN A & HEIDI A WARD CYNTHIA J & DALE P	13-4-23.4
Y	ORLOFSKE SEAN A & JENNIFER L	13-4-22.11
Z	GAMES FREDERICK LOUIS II ET UX	13-4-22.10
A2	GARRISON ASHLEY	13-4-22.12
B2	FISHER DEBRA ANN GAMES & GALEN E	13-4-22.9
C2	WEST VALUE JAMES ET AL	13-4-22
D2	FISHER GALEN E & DEBRA A	13-4-22.26
E2	FISHER DEBRA ANN GAMES & GALEN E	13-4-22.5
F2	FISHER DEBRA ANN GAMES & GALEN E	13-4-22.3
G2	GAMES MARY VIRGINIA - TOD	13-4-22.2
H2	GAMES MARY VIRGINIA - TOD	13-4-22.25
12	WEST RICHARD DJR	13-4-22.24
J2	FISHER GALEN E & DEBRA A	13-4-21
K2	HILL CHARLES S ET UX	13-4-21.7
L2	WALTERS SAMANTHA J & RICHARDS JENNIFER L	13-4-21.1
M2	GARVIN CORRINE A EST	13-2-101.2
N2	GARVIN CORRINE A EST	13-2-101.1
02	GARVIN CORRINE A EST	13-4-20
P2	GARVIN CORRINE A EST	13-2-70
Q2	GARVIN CORRINE A EST GARVIN CORRINE A EST	13-2-71
R2 S2	MUSTACHIO EMILY A & GARVIN GRANT W	13-2-72
1000	GARVIN JOHN A & KAREN L	13-2-73
T2 U2	GARVIN JOHN ARTHUR & KAREN L	13-2-74
V2	GARVIN JOHN ARTHUR & KAREN L	13-2-75
W2	GARVIN CORRINE A EST	13-2-69
X2	ST MYERS MICHAEL W	13-2-67
Y2	MEGALE GARNET JANE & VICKIE WALTERS	13-2-66.1
Z2	WALTERS VICKIE	13-2-65
A3	GREEN JAMES L	13-2-64
B3	WALTERS THOMAS C & KATRINA A	13-2-41.7
С3	TUCKER NATHAN JOSEPH & LINDSEY RENEE	13-2-42.5
D3	COOLEY CHARLES E & CAROL J	13-2-42
E3	RICHTER FAMILY TRUST	13-2-42.17
F3	BLATT JAMES E ET UX	13-2-42.7
G3	MAGERS GARY E ET UX	13-2-2.2
НЗ	SHIVELY JOYCE	13-2-14.1
13	SHIVELY JOYCE	13-2-14.5
J3	BRADCOVICH JOSEPH EARL EST	13-2-14.4
K3	NUGENT LINDA S ET AL SEIDLER NETTIE	13-2-14.8
L3	SEIDLER E DALE JR ET UX	13-2-14.3
N3	SEIDLER E DALEJR ET UX	13-2-14.2
O3	COFFIELD RONALD J	13-2-39.5
P3	COFFIELD RONALD J	13-2-39.3
Q3	SCARBRO JENNI M	13-2-39.2
R3	ROGERSON WAYNER	13-2-39.1
S3	ROGERSON WAYNER	13-2-39.4
T3	PYSH WAYNE ET UX	13-2-13.6
U3	PYSH WAYNE ET UX	13-2-13.8
V3	PASCOLI KENT A	13-2-13
W3	TURNER JASON & TIFFANY	13-2-102.1
ХЗ	BRAUNLICH EARL FRITZ & JAMIE LYNN	13-2-104
Y3	WEISNER RANDY P	1-RB2-33.3
Z3	PINTER EUGENE M & JOAN	1-RB2-33.2

	ADJOINING OWNERS TABLE	
RACT	SURFACE OWNER	TAX PARCEL
A4	PRASCIK LORI JEAN	1-RB2Q-33
B4	MULARCIK BRYAN & TIFFANY	1-RB2Q-32
C4	SHREVES HOLLIE L	1-RB2Q-31.1
D4	KNORR WILLIAM JOHN & KNORR ELIZABETH VIRGINIA	1-RB2L-81.1
E4	NEIMAN CHARLES AND MARK	1-RB2L-81
F4	ANDREWS JEREMY	1-RB2-32.1
G4	PAULEY SCOTT F & ECHEMANN CHRISTINA	1-RB2L-74
H4	YOHO PATRICK A	1-RB2L-73
14	BECK SANDRA M	1-RB2L-72
J4	TROUTEN JENNA MICHELLE	1-RB2L-71
K4	STINGLE KEVIN W; GRAY FLORA L (RT TO OCC)	1-RB2L-70
L4	WEST VIRGINIA HOUSING DEV FUND	1-RB2L-69
M4	METZ BARBARA JANE	1-RB2L-69.1
N4	METZ BARBARA J	1-RB2L-68
04	LLOYD JENNIFER L & DAVID A	1-RB2L-67
P4	VILLAGE OF BETHLEHEM	1-RB2L-66
Q4	SCHNUPP JAMES P & M A	1-RB2L-88
R4	PICKETT VALERIE & GARY B	1-RB2L-64
54	MARTIN KIMBERLEE GEORGETTE	1-RB2L-62
T4	ARMSTRONG SHELLEE JEAN	1-RB2L-57
U4	SCHMIDT THOMAS L & L E	1-RB2L-55
V4	CLEGG L	1-RB2L-54
W4	TOWNSEND CARL A	1-RB2L-50
X4	SNYDER CHRISTINE LEE	1-RB2L-50.1
Y4	GARVIN DALEC & E	1-RB2L-49.1
Z4	GARVIN DALE CRAIG & EYDIE	1-RB2L-49.3
A5	CHERRY MICHAEL D	1-RB2M-1
B5	CKJ RENTALS	1-RB2L-49.2
C5	HUTCHISON N R & J (LIFE EST) CHURCH BETH H	1-RB2L-47.1
D5	HUTCHISON N R & J (LIFEEST) CHURCH BETH H	1-RB2L-47
E5	HOWORTH HELENA A	1-RB2L-46
F5	SCOTT STEPHEN A & LINDSEY A	1-RB2L-45
G5	PAULUS ANDREWT & S A YAHN	1-RB2L-45.2
10000	BLAZIER HOWARD T JR & S L	1-RB2L-45.1
H5		1-RB2L-112
15	CLEGG AUBREI L	1-RB2L-37
J5	GARY MARK C & P S BLAZIER BRIAN T	1-RB2G-78
K5		1-RB2G-77
L5	MURAD CHRIS R & TRACY	1-RB2G-77
MS	DESANTIS JAMES P & JANE V & DESANTIS MICHAEL V	1-RB2G-75
N5	VILLAGE OF BETHLEHEM	
05	KONDRAD SCOTT F & DEVYN S	1-RB2G-74
P5	CUNNINGHAM WAYNE D & G K	1-RB2G-73
Q5	BLACK SUSAN O	1-RB2G-67
R5	FLETCHER TIM L SR	1-RB2G-66
S5	BLACK SHAUN M	1-RB2G-65
T5	BLACK SHAUN M	1-RB2G-64
U5	CCM PROPERTIES LLC	1-RB2G-63
V5	JASKO AARON M	1-RB2G-62
W5	HEUSEL LOUISE V & MATTHEW R	1-RB2G-61
X5	ALBERT JANE LEW	1-RB2G-60
Y5	WEISNER GARY	1-RB2G-59
Z5	MAZESKA CASSANDRA	1-RB2G-54
A6	CZYZEWSKI STELLA J (LIFE) WEISNER GARY A	1-RB2G-53
B6	WILBURN BRANDON M & WILBURN SHELLEY J	1-RB2G-52
C6	MARVIN JACK E	1-RB2G-51
D6	GUSSLER TROY R & SUSANNA E	1-RB2G-82
E6	WEISNER GEORGE A & JEAN - TOD	1-RB2G-46
F6	BECKETT G R & B L (LC-SLRS)	1-RB2G-35.1
G6	BETHLEHEM REALTY INC	1-RB2C-67.1
H6	GRACE EVANGELICAL TRUSTEES C/O SPENCE TIMOTHY	1-RB2C-67
16	GOMPERS THOMAS L	1-RB2C-82
J6	ANDREWS BRETT A & CHRISTINE A	1-RB2C-85.2
К6	MEREDITH CHARLES R & P L	1-RB2C-85
L6	KIRBY CHARLES R & ASHLEY M	1-RB2C-84.1
M6	ROSEMEIER WILLIAM MJR	1-RB2C-80.3
N6	JANISZEWSKI CECELIA, STANLEY M JANISZEWSKI SP;	1-RB2C-79
	JANISZEWSKI SA	
06	BOARD OF EDUCATION	1-RB2C-94
P6	BETHLEHEM UNITED PRESBYTERIAN CHURCH TRUSTEES	1-RB2C-36
Q6	PRESBYTERY OF WHEELING (SYNOD OF WV)	1-RB1Q-36
R6	SCHEHL MICHAEL A & CHRISTINA L	1-RB1Q-39
S6	DIERINGER OLIVE JANE	1-RB1-17
T6	BANDI MARY DEE	1-RB1Q-107
U6	SASEEN MARK S & ALLISON M	1-RB1-18.1
		1-RB1-18
V6	WHITEJONATHAN W & HEATHER	
W6	WEESE JEFFREY	1-RB1Q-125
X6	RAPP DAVID A & TAMMY L	1-RB1Q-127
Y6	WHEELING PROPERTIES	10-W80-1
Z6	CITY OF WHEELING	06/17/20

REVISIONS:	COMPANY:	SWN roduction Company, LLC	SWN Production Company	ReaV+0
	OPERATOR'S WELL #:41-051-0	DAVID REINBEAU MSH	MODI	DATE: 06-02-2022 DRAWN BY: N. MANO
	DISTRICT: UNION	COUNTY: MARSHALL	STATE: WV	SCALE: N/A DRAWING NO: WELL LOCATION PLAT 5

WW-6A1 (5/13)

Operator's Well No. DAVID REINBEAU MSH 1H

INFORMATION SUPPLIED UNDER WEST VIRGINIA CODE Chapter 22, Article 6A, Section 5(a)(5) IN LIEU OF FILING LEASE(S) AND OTHER CONTINUING CONTRACT(S)

Under the oath required to make the verification on page 1 of this Notice and Application, I depose and say that I am the person who signed the Notice and Application for the Applicant, and that -

- (1) the tract of land is the same tract described in this Application, partly or wholly depicted in the accompanying plat, and described in the Construction and Reclamation Plan;
- (2) the parties and recordation data (if recorded) for lease(s) or other continuing contract(s) by which the Applicant claims the right to extract, produce or market the oil or gas are as follows:

Lease Name or	Country			
Number	Grantor, Lessor, etc.	Grantee, Lessee, etc.	Royalty	Book/Page
	See Exhibit "A"			

Office of Oil and Gas
JUN 07 2022

RECEIVED

WV Department of Environmental Protection

*Co-tenancy utilization - At least 75% of the royalty owners have consented to the lawful use or development of the oil or natural gas mineral property on the tract. The interests of the remaining co-tenants will be secured pursuant to the Co-tenancy Modernization and Majority Protection Act.

Acknowledgement of Possible Permitting/Approval In Addition to the Office of Oil and Gas

The permit applicant for the proposed well work addressed in this application hereby acknowledges the possibility of the need for permits and/or approvals from local, state, or federal entities in addition to the DEP, Office of Oil and Gas, including but not limited to the following:

- WV Division of Water and Waste Management
- WV Division of Natural Resources WV Division of Highways
- U.S. Army Corps of Engineers
- U.S. Fish and Wildlife Service
- County Floodplain Coordinator

The applicant further acknowledges that any Office of Oil and Gas permit in no way overrides, replaces, or nullifies the need for other permits/approvals that may be necessary and further affirms that all needed permits/approvals should be acquired from the appropriate authority before the affected activity is initiated.

Well Operator:	SWN Production Company, LLC
By:	Bailey Brandy
Its:	Senior Landman

Page 1 of

EXHIBIT "A"

Attached to and made a part of the State of West Virginia Oil and Gas Permit Form, WW-6A1, by SWN Production Company, LLC, Operator David Reinbeau MSH 1H Marshall and Ohio Counties, West Virginia

#	TMP	LESSOR	LESSEE	ROYALTY	BK/PG	% Interest Not
	<u> </u>		1			Leased/Owned by SWI
1)	13-0008-0029-0000	Shelly A. Reinbeau and David W. Reinbeau, her husband, joint	Chesapeake Appalachia, LLC	17.00%	688/424	0.00%
		tenants, with right of survivorship	SWN Production Company, LLC		33/110	
2)	13-0008-0027-0000	Shelly A. Reinbeau and David W. Reinbeau, her husband, joint	Chesapeake Appalachia, LLC	17.00%	688/424	0.00%
		tenants, with right of survivorship	SWN Production Company, LLC		33/110	
3)	13-0008-0028-0000	James D. Gardner, a widower	TriEnergy Holdings, LLC	16.00%	709/558	0.00%
			NPAR, LLC		24/430	
			Chevron U.S.A. Inc.		756/332	
			Chesapeake Appalachia, LLC		30/532	
			SWN Production Company, LLC		33/110	
		Robert E. Gardner and Mary Gardner, his wife (1/4th interest)	TriEnergy Holdings, LLC	16.00%	717/139	
			NPAR, LLC		24/430	
			Chevron U.S.A. Inc.		756/332	
			Chesapeake Appalachia, LLC		30/532	
			SWN Production Company, LLC		33/110	
		Gloria N. McGwire and Kenneth McGwire, her husband	TriEnergy Holdings, LLC	16.00%	717/137	
			NPAR, LLC		24/430	
			Chevron U.S.A. Inc.		756/332	
			Chesapeake Appalachia, LLC		30/532	
			SWN Production Company, LLC		33/110	
		Lilo Gardner, aka Liselotte P. Gardner, a widow	TriEnergy Holdings, LLC	16.00%	717/135	
			NPAR, LLC		24/430	
			Chevron U.S.A. Inc.		756/332	
			Chesapeake Appalachia, LLC		30/532	
	13-0007-0020-0000	H. A. A. C.	SWN Production Company, LLC	AT 0001	33/110	9.000
,	15-0007-0020-0000	Hayhurst Company, a Florida Partnership	Chesapeake Appalachia, L.L.C.	17.00%	715/419	0.00%
			SWN Production Company, LLC		33/110	
5)	13-0007-0018-0001	Hayhurst Company, a Florida Partnership	Chesapeake Appalachia, L.L.C.	17.00%	715/419	0.00%
			SWN Production Company, LLC		33/110	
5)	13-0004-0023-0006	Blaney Farms, L.L.C., a West Virginia Limited Liability Company	Chesapeake Appalachia, L.L.C.	14.00%	685/543	0.00%
			SWN Production Company, LLC		33/110	
7)	13-0003-0003-0000	Orville Young L.L.C.	SWN Production Company, LLC	18.00%	868/394	0.00%
		Louise S. Coulling, a married woman dealing in her sole and	Chesapeake Appalachia, L.L.C.	18.75%	767/445	
		separate property	SWN Production Company, LLC		33/110	
		Heidi Bruhn, a married woman dealing in her sole and separate	Chesapeake Appalachia, L.L.C.	18.75%	767/455	
		property	SWN Production Company, LLC	200	33/110	
	•	Mary Schenk Hamilton and Gary P. Hamilton, wife and husband	• •	18.75%	767/466	
	•	, sensing resimination and day it i institution, while and ilustratio	SWN Production Company, LLC	10.73/0	33/110	
		Karen Schenk Sligar and Terry B. Sligar, wife and husband	• •	10 750/		
		Koren Schenk Silgar and Ferry B. Silgar, wire and nusband	Chesapeake Appalachia, L.L.C.	18.75%	768/203	RECEIVED
		Michael Company	SWN Production Company, LLC		33/110	Office of Oil and Gas
		White Horse Farm, LLC	Chesapeake Appalachia, L.L.C.	18.75%	771/373	
			SWN Production Company, LLC		33/110	JUN 07 2022

ŀ	Frank A. Bonacci, a married man dealing in his sole and separate	Chesapeake Appalachia, L.L.C.	18.75%	782/385	
	property	SWN Production Company, LLC		33/110	
	Brian F. Bonacci, a single man	Chesapeake Appalachia, L.L.C.	18.75%	782/393	
.		SWN Production Company, LLC		33/110	
8) 13-0004-0022-0023	James Riley West and Phyllis Jean West, husband and wife	Chesapeake Appalachia, L.L.C.	12.50%	676/329	0.00%
1		SWN Production Company, LLC	-2.0000	33/110	
	Fred Games and Mary Virginia Games, husband and wife	Chesapeake Appalachia, L.L.C.	12.50%	676/334	
	, ,,,,	SWN Production Company, LLC		33/110	
9) 13-0004-0022-0022	James Riley West and Phyllis Jean West, husband and wife	Chesapeake Appalachia, L.L.C.	12.50%	676/329	0.00%
	,	SWN Production Company, LLC		33/110	
1	Fred Games and Mary Virginia Games, husband and wife	Chesapeake Appalachia, L.L.C.	12.50%	676/334	
	,,,	SWN Production Company, LLC		33/110	
10) 13-0004-0022-0020	James Riley West and Phyllis Jean West, husband and wife	Chesapeake Appalachia, L.L.C.	12.50%	676/329	0.00%
'	,	SWN Production Company, LLC		33/110	
	Fred Games and Mary Virginia Games, husband and wife	Chesapeake Appalachia, L.L.C.	12.50%	676/334	
	,, ,, ,, ,, ,, ,, ,, ,	SWN Production Company, LLC		33/110	
11) 13-0004-0022-0014	James Riley West and Phyllis Jean West, husband and wife	Chesapeake Appalachia, L.L.C.	12.50%	676/329	0.00%
'	·	SWN Production Company, LLC		33/110	
	Fred Games and Mary Virginia Games, husband and wife	Chesapeake Appalachia, L.L.C.	12.50%	676/334	
	, -	SWN Production Company, LLC		33/110	
12) 13-0004-0022-0027	James Riley West and Phyllis Jean West, husband and wife	Chesapeake Appalachia, L.L.C.	12.50%	676/329	0.00%
1		SWN Production Company, LLC		33/110	
†	Fred Games and Mary Virginia Games, husband and wife	Chesapeake Appalachia, L.L.C.	12.50%	676/334	
	· -	SWN Production Company, LLC		33/110	
13) 13-0004-0022-0008	Carol Lynn Hill, single	Chesapeake Appalachia, L.L.C.	18.00%	770/630	0.00%
	•	SWN Production Company, LLC		33/110	
14) 13-0004-0022-0013	James Riley West and Phyllis Jean West, husband and wife	Chesapeake Appalachia, L.L.C.	12.50%	676/329	0.00%
1		SWN Production Company, LLC		33/110	
	Fred Games and Mary Virginia Games, husband and wife	Chesapeake Appalachia, L.L.C.	12.50%	676/334	
		SWN Production Company, LLC		33/110	
15) 13-0004-0022-0017	James Riley West and Phyllis Jean West, husband and wife	Chesapeake Appalachia, L.L.C.	12.50%	676/329	0.00%
		SWN Production Company, LLC		33/110	
	Fred Games and Mary Virginia Games, husband and wife	Chesapeake Appalachia, L.L.C.	12.50%	676/334	
,	-	SWN Production Company, LLC		33/110	
16) 13-0004-0021-0004	Philip C. McGuire and Janice R. McGuire, husband and wife	Chesapeake Appalachia, L.L.C.	18.00%	834/193	0.00%
		SWN Production Company, LLC		33/110	
17) 13-0004-0021-0009	Philip C. McGuire and Janice R. McGuire, husband and wife	Chesapeake Appalachia, L.L.C.	18.00%	834/193	0.00%
		SWN Production Company, LLC		33/110	
18) 13-0002-0101-0000	Marybeth Pollack and Richard J. Pollack, her husband	Chesapeake Appalachia, L.L.C.	18.00%	775/539	0.00%
		SWN Production Company, LLC		33/110	
19) 13-0002-0100-0000	Richard J. Pollack and Marybeth Pollack, husband and wife	Chesapeake Appalachia, L.L.C.	18.00%	777/357	RECEIVE 80%
		SWN Production Company, LLC		33/110	Office of Oil and Gas

JUN 07 2022

20) 13-0002-0098-0000	John Arthur Garvin and Karen L. Garvin, husband and wife	Chesapeake Appalachia, L.L.C.	14.00%	681/598	0.00%
		SWN Production Company, LLC		33/110	
	Calvin Carter Garvin, a married man doing business in his sole	Chesapeake Appalachia, L.L.C.	14.00%	682/118	
1	and separate property	SWN Production Company, LLC		33/110	
	Hadden Paul Garvin, Jr., single	Chesapeake Appalachia, L.L.C.	14.00%	681/119	
		SWN Production Company, LLC		33/110	
	Leila Catherine Garvin Linder, aka Catherine Linder, and Dr.	Chesapeake Appalachia, L.L.C.	18.00%	799/269	
	Steven Linder, wife and husband	SWN Production Company, LLC		33/110	
1	Heather Blackmar, a married woman dealing in her sole and	Chesapeake Appalachia, L.L.C.	18.00%	799/635	
	separate property	SWN Production Company, LLC		33/110	
I	Gary W. Garvin, single	Chesapeake Appalachia, L.L.C.	12.50%	691/646	
		SWN Production Company, LLC		33/110	
1	Philip Spencer Bowen, Jr., widower	Chesapeake Appalachia, L.L.C.	18.00%	799/641	
		SWN Production Company, LLC		33/110	
	Donald Alexander Garvin, widower	Chesapeake Appalachia, L.L.C.	18.75%	710/34	
		SWN Production Company, LLC		33/110	
21) 13-0002-0081-0000	John Arthur Garvin and Karen L. Garvin, husband and wife	Chesapeake Appalachia, L.L.C.	14.00%	681/598	0.00%
l .		SWN Production Company, LLC		33/110	
	Calvin Carter Garvin, a married man doing business in his sole	Chesapeake Appalachia, L.L.C.	14.00%	682/118	
	and separate property	SWN Production Company, LLC		33/110	
	Hadden Paul Garvin, Jr., single	Chesapeake Appalachia, L.L.C.	14.00%	681/119	
		SWN Production Company, LLC		33/110	
	Leila Catherine Garvin Linder, aka Catherine Linder, and Dr.	Chesapeake Appalachia, L.L.C.	18.00%	799/269	
	Steven Linder, wife and husband	SWN Production Company, LLC		33/110	
	Heather Blackmar, a married woman dealing in her sole and	Chesapeake Appalachia, L.L.C.	18.00%	799/635	
	separate property	SWN Production Company, LLC		33/110	
	Gary W. Garvin, single	Chesapeake Appalachia, L.L.C.	12.50%	691/646	
		SWN Production Company, LLC		33/110	
	Philip Spencer Bowen, Jr., widower	Chesapeake Appalachia, L.L.C.	18.00%	799/641	
		SWN Production Company, LLC		33/110	
	Donald Alexander Garvin, widower	Chesapeake Appalachia, L.L.C.	18.75%	710/34	
		SWN Production Company, LLC		33/110	
22) 13-0002-0076-0000	Royalty Owner	n/a	n/a	n/a	15.63%
	Mary A. Bowser, a/k/a Mary Anne Bowser, a divorced woman	SWN Production Company, LLC	18.00%	1125/140	
	and not remarried				
	Sheila L. Doyle a/k/a Sheila Doyle f/k/a Sheila Caldwell, a	SWN Production Company, LLC	17.00%	1135/614	
	divorced woman and not remarried	▼		**************************************	
23) 13-0002-0068-0000	Marybeth Pollack and Richard J. Pollack, her husband	Chesapeake Appalachia, L.L.C.	18.75%	710/49	0.00%
	• A CONTROL OF CONTROL OF THE CO	SWN Production Company, LLC		33/110	
24) 13-0002-0038-0000	Royalty Owner	n/a	n/a	n/a	23.94%
	Richard J. Pollack and Marybeth Pollack, a/k/a Mary Beth	SWN Production Company, LLC	18.00%	1099/410	
	Pollack, husband and wife				CEIVED
•	10				f Oil and Gas

JUN 07 2022

Leroy Walter Glessing, a widower and not remarried	SWN Production Company, LLC	15.00%	1111/162
David James Knudson, a married man dealing in his sole and separate property	SWN Production Company, LLC	15.00%	1111/190
Jean Marie Golde and Jim Rodney Golde, wife and husband	SWN Production Company, LLC	15.00%	1111/169
Mark Anthony Knudson and Cynthia A. Knudson, husband and wife	SWN Production Company, LLC	15.00%	1108/228
Rachel A. Dymoke, f/k/a Rachel A. Johnson, and Scott Edward Dymoke, wife and husband	SWN Production Company, LLC	15.00%	1111/183
Leah Christine Lenarz, f/k/a Leah Christine Johnson, and John Raymond Lenarz, wife and husband	SWN Production Company, LLC	15.00%	1111/176
Richard S. Kinkade and LaRene Kinkade, husband and wife	SWN Production Company, LLC	15.00%	1114/566
Gary L. Kinkade and Kathryn F. Kinkade, husband and wife	SWN Production Company, LLC	15.00%	1113/29
Michael H. Weston and JoAnna P. Weston, husband and wife	SWN Production Company, LLC	15.00%	1113/22
Candace Joan Daigle, f/k/a Candace Joan Thornberg, and Geoffrey R. Daigle, wife and husband	SWN Production Company, LLC	15.00%	1129/68
Noel Lynn Denny f/k/a Noel Lynn Glessing and James L. Denny a/k/a Jim L. Denny, wife and husband	SWN Production Company, LLC	15.00%	1131/8
Brian D. Glessing and Shari Gwen Glessing, husband and wife	SWN Production Company, LLC	15.00%	1129/647
Nell Leroy Glessing and Kathleen Ann Glessing, husband and wife	SWN Production Company, LLC	15.00%	1129/654
Nicholas Sean Meyer, a married man dealing in his sole and separate property	SWN Production Company, LLC	15.00%	1131/1
Danielle Marie Vichique, f/k/a Danielle Marie Meyer, a divorced woman and not remarried	SWN Production Company, LLC	15.00%	1133/1
Debra L. Gorman a/k/a Debra Gorman f/k/a Debra L. Schweitzer	SWN Production Company, LLC	15.00%	1131/483
Daniel Jason Meyer and Sarah B. Meyer, husband and wife	SWN Production Company, LLC	15.00%	1130/274
Susan Linda Mericle, f/k/a Susan Hutchison, f/k/a Susan Thornberg, and Jerry E. Mericle, wife and husband	SWN Production Company, LLC	15.00%	1129/675
Jeremy Ronald Wayne Meyer, a widower and not remarried	SWN Production Company, LLC	15.00%	1130/288
North Dakota Community Foundation, a North Dakota non- profit corporation	SWN Production Company, LLC	18.00%	1128/67 RECEIVED
Kimberly Marie Stone, f/k/a Kimberly Marie Meyer, a widow and not remarried	SWN Production Company, LLC	15.00%	Office of Oil and Gas
			.IUN 07 2022

JUN 07 2022

1					i
	Jane Elizabeth Swanson, f/k/a Jane Elizabeth Thomberg, and	SWN Production Company, LLC	15.00%	1129/61	
	Craig A. Swanson, wife and husband		48.004	4400/040	
	David Leroy Thornberg, a married man dealing in his sole and	SWN Production Company, LLC	15.00%	1129/640	
	separate property	L CIMAL Deaduction Common LLC	15.000/	1120/201	
	Daniel Willard Thornberg, a married man dealing in his sole and separate property	SWN Production Company, LLC	15.00%	1130/281	
		L SWAI Production Commons LLC	15 000/	1120/622	
	Robert Russell Thornberg, a married man dealing in his sole and	SWN Production Company, LLC	15.00%	1129/633	j
	separate property	CIA/AI Danduration Commun. LLC	15.000/	1120/001	i
	Sheryl Joyce Thornberg, a single woman	SWN Production Company, LLC	15.00%	1129/001	i
	Steven Lloyd Thornberg, a divorced man and not remarried	SMM Braduction Company 11 C	15.000/	1120/660	
	Steven Libya Momberg, a divorced man and not remained	SWIN Production Company, LLC	15.00%	1129/008	
25) 13-0002-0038-0001	Richard J. Pollack and Marybeth Pollack, a/k/a Mary Beth	SWN Production Company, LLC	18 00%	1000/410	0.00%
, 15 5552 5555 5551	Pollack, husband and wife	SWITT TOdaction Company, LEC	Intion Company, LLC 15.00% 1129/661 Intion Company, LLC 15.00% 1129/668 Intion Company, LLC 18.00% 1099/410 0.00% Intion, LLC 18.00% 859/386 0.00% Intion, LLC 42/100 100 100 100 100 100 100 100 100 100		
26) 13-0002-0039-0000	Irma J. Nixon, widow	TH Exploration, LLC	18 00%	859/386	0.00%
, ,	Title 3. Tillott, Wildow	•	10.0070		0.0070
		SWN Production Company, LLC		•	
	Donald G. Rogerson, Sr., widower	TH Exploration, LLC	18 00%	•	
	buildid a. Hogerson, Sr., Willower	•	18.00%	•	i
				•	i
	Norman E. Rogerson and Vena Rogerson, his wife	• •	19.000/	•	
	Norman E. Rogerson and Vena Rogerson, ins wife	TH Exploration, LLC	18.00%	•	
		· · · · · · · · · · · · · · · · · · ·		-	
	Marine B. Bernarde unidensity	* **	40.000/		1
	Wayne R. Rogerson, widower	TH Exploration, LLC	18.00%	•	i
		· ·		•	i
		SWN Production Company, LLC		•	
	Ruth M. Cook and Gerald R. Cook, her husband	TH Exploration, LLC	18.00%	•	ļ
		· · · · · · · · · · · · · · · · · · ·		•	ŀ
		SWN Production Company, LLC		•	i
1	Evelyn June Baker, aka June E. Baker, single	TH Exploration, LLC	18.00%	•	
		American Petroleum Partners Operating, LLC		•	
j		SWN Production Company, LLC		•	1
	Ronald J. Coffield and Dawn Lee Coffield, husband and wife	TH Exploration, LLC	18.00%	•	
1		American Petroleum Partners Operating, LLC		42/100	
i		SWN Production Company, LLC		45/381	i
	Thomas E. Coffield and Victoria S. Coffield, husband and wife	TH Exploration, LLC	18.00%	859/410	1
		American Petroleum Partners Operating, LLC		42/100	
1		SWN Production Company, LLC		45/381	I
]	Larry K. Coffield and Nancy Coffield, his wife	TH Exploration, LLC	18.00%	859/422	
		American Petroleum Partners Operating, LLC		42/100	j
1		SWN Production Company, LLC		45/381	RECEIVED
ŀ	Connie S. Adams, single	TH Exploration, LLC	18.00%	859/425	Office of Oil and Gas
i		American Petroleum Partners Operating, LLC		42/100	
ì		SWN Production Company, LLC		45/381	JUN 07 2022
					2011 0 1 7077

RECEIVED Office of Oil and Gas

JUN 07 2022

					·· " ,
	Nicole Owens, single	TH Exploration, LLC	18.00%	859/419	
	·	American Petroleum Partners Operating, LLC		42/100	
		SWN Production Company, LLC		45/381	
	Lucas Coffield, single	TH Exploration, LLC	18.00%	859/413	
	•	American Petroleum Partners Operating, LLC		42/100	
		SWN Production Company, LLC		45/381	
	Joshua Coffield, single	TH Exploration, LLC	18.00%	859/416	
	• •	American Petroleum Partners Operating, LLC		42/100	
		SWN Production Company, LLC		45/381	
27) 13-0002-0014-0009	Nettie Seidler, a widow	American Petroleum Partners Operating, LLC	18.00%	923/546	0.00%
'	,	SWN Production Company, LLC		45/381	
28) 13-0002-0014-0007	Patricia L. Seidler, a widow	American Petroleum Partners Operating, LLC	18.00%	915/10	0.00%
,	,	SWN Production Company, LLC	20.207.	45/381	
29) 13-0002-0014-0006	Joyce Shively and Harry Norman Shively, Jr., wife and husband	TH Exploration, LLC	19.00%	939/195	0.00%
1	, , , , , , , , , , , , , , , , , , , ,	American Petroleum Partners Operating, LLC		43/497	
		SWN Production Company, LLC		45/381	
30) 13-0002-0102-0003	Ahmad Rahbar Credit Shelter Trust	American Petroleum Partners Operating, LLC	18.75%	924/229	0.00%
,		SWN Production Company, LLC		45/381	
31) p/o 13-0002-0102-0000	Ahmad Rahbar Credit Shelter Trust	American Petroleum Partners Operating, LLC	18.75%	924/229	0.00%
, , , , , , , , , , , , , , , , , , ,	,	SWN Production Company, LLC	20070	45/381	
32) 13-0002-0102-0002	Ahmad Rahbar Credit Shelter Trust	American Petroleum Partners Operating, LLC	18.75%	924/229	0.00%
1	Thinks Hallbar Great articles Hall	SWN Production Company, LLC	20070	45/381	
33) 13-0002-0102-0000	Ahmad Rahbar Credit Shelter Trust	American Petroleum Partners Operating, LLC	18.75%	924/229	0.00%
,		SWN Production Company, LLC	20.7077	45/381	
34) 01-0RB2-0032-0000	Janet M. Andrews, Trustee of the Janet M. Andrews Irrevocable	, , , , , , , , , , , , , , , , , , ,	18.00%	931/228	0.00%
, , , , , , , , , , , , , , , , , , , ,	Trust, dated October 17, 2011	SWN Production Company, LLC	20,0070	980/572	
35) 01-0RB2-0028-0000	Gloria J. McFarland, a married woman dealing in her sole and	American Petroleum Partners Operating, LLC	18.00%	932/97	0.00%
55, 52 51152 5525 5555	separate property	SWN Production Company, LLC	20.0070	980/572	5.55.15
	Robert R. Schmidt, Jr., a married man dealing in his sole and	American Petroleum Partners Operating, LLC	18.00%	931/224	
	separate property	SWN Production Company, LLC		980/572	
	Randall B. Schmidt, single	American Petroleum Partners Operating, LLC	18.00%	931/232	
	, •	SWN Production Company, LLC		980/572	
36) 01-RB2M-0054-0002	Dale Craig Garvin, a/k/a D. Craig Garvin, and Eydie M. Garvin,	SWN Production Company, LLC	18.00%	990/603	0.00%
	a/k/a Eydie Garvin, husband and wife				
37) 01-RB2M-0054-0001	Dale Craig Garvin, a/k/a D. Craig Garvin, and Eydie M. Garvin,	SWN Production Company, LLC	18.00%	990/603	0.00%
	a/k/a Eydie Garvin, husband and wife				
38) 01-RB2M-0027-0001	Dale Craig Garvin, a/k/a D. Craig Garvin, and Eydie M. Garvin,	SWN Production Company, LLC	18.00%	990/603	0.00%
	a/k/a Eydie Garvin, husband and wife				
39) 01-RB2M-0021-0000	Cynthia A. Clark, a/k/a Cynthia Ann Clark, a married woman	SWN Production Company, LLC	18.00%	1012/553	0.00%
	dealing in her sole and separate property			4444 /	
	Gary L. Gockstetter, a/k/a Gary Louis Gockstetter, and Beverly K.	SWN Production Company, LLC	18.00%	1012/559	
(40) 04 0000 0000	Gockstetter, husband and wife		40.000	4040/240	0.000
(40) 01-RB2M-0002-0000	Michael D. Cherry, a married man dealing in his sole and	SWN Production Company, LLC	18.00%	1018/210	0.00%
J	separate property				
41) 01-RB2M-0003-0000	Ashley A. Manning and Charlotte A. Elder, as joint tenants with	SWN Production Company, LLC	18.00%	1015/532	0.00%
	right of survivorship				

42) 01-0RB2-0027-0003	Sandra L. Marshall, a married woman dealing in her sole and	American Petroleum Partners Operating, LLC	18.00%	931/236	0.00%
	separate property	SWN Production Company, LLC		980/572	
	Carol V. Sutton Ridgely, a married woman dealing in her sole and	American Petroleum Partners Operating, LLC	18.00%	931/244	
	separate property	SWN Production Company, LLC		980/572	
43) 01-0RB2-0024-0000	Sandra L. Marshall, a married woman dealing in her sole and	American Petroleum Partners Operating, LLC	18.00%	931/236	0.00%
	separate property	SWN Production Company, LLC		980/572	
l	Carol V. Sutton Ridgely, a married woman dealing in her sole and	American Petroleum Partners Operating, LLC	18.00%	931/244	
	separate property	SWN Production Company, LLC		980/572	
44) 01-RB2G-0058-0000	Bruce A. Sommers and Angela R. Sommers, husband and wife	SWN Production Company, LLC	15.00%	999/492	0.00%
45) 01-RB2G-0055-0000	Steven S. Helmick and Betsy J. Helmick, husband and wife	SWN Production Company, LLC	15.00%	1015/22	0.00%
46) 01-0RB2-0014-0000	Bounty Minerals, LLC	American Petroleum Partners Operating, LLC	20.00%	964/141	0.00%
	We the second se	SWN Production Company, LLC		980/572	
47) 01-0RB2-0014-0002	Bounty Minerals, LLC	American Petroleum Partners Operating, LLC	20.00%	964/141	0.00%
		SWN Production Company, LLC		980/572	
48) 01-0RB2-0014-0001	Bounty Minerals, LLC	American Petroleum Partners Operating, LLC	20.00%	964/141	0.00%
		SWN Production Company, LLC		980/572	
49) 01-RB2C-0083-0000	Village of Bethlehem, a municipal corporation	SWN Production Company, LLC	18.00%	1018/265	0.00%
50) 01-RB2C-0091-0000	Jonathan L. Haught, a single man, and William C. Haught, a	SWN Production Company, LLC	18.00%	1015/9	0.00%
	married man dealing in his sole and separate property				
51) 01-RB2C-0090-0000	Andrew J. Donahue and Pola V. Donahue, husband and wife	SWN Production Company, LLC	18.00%	1015/15	0.00%
53\ 04 PB36 0000 0004				1015/15	0.000/
52) 01-RB2C-0090-0001	Andrew J. Donahue and Pola V. Donahue, husband and wife	SWN Production Company, LLC	18.00%	1015/15	0.00%
53) 01-RB2C-0089-0001	Justin E. Hamrick and Kelly L. Hamrick, f/k/a Kelly L. McMurray,	SWN Production Company, LLC	18.00%	1015/46	0.00%
	husband and wife			**	
54) 01-RB2C-0088-0000	Karen S. Hamilton, a widow and not remarried	SWN Production Company, LLC	18.00%	1015/40	0.00%
55) 01-RB2C-0086-0000	Shawn D. Uzlik, a single man	SWN Production Company, LLC	18.00%	1015/28	0.00%
56) 01-RB2C-0097-0000	Denise L. Keefer, f/k/a Denise L. White, and John W. Keefer, wife	SWN Production Company, LLC	18.00%	1015/34	0.00%
571 04 0036 0006 0000	and husband		40.000	1000/151	0.000/
57) 01-RB2C-0096-0000	Martha A. Schrimp, a widow and not remarried	SWN Production Company, LLC	18.00%	1020/161	0.00%
58) 01-RB2C-0095-0000	Joseph William Taylor, single	American Petroleum Partners Operating, LLC	18.00%	935/219	0.00%
		TH Exploration, LLC		1007/363	
		SWN Production Company, LLC		1134/238	
59) 01-0RB2-0020-0000	Wheeling Properties Co., a Joint Venture	American Petroleum Partners Operating, LLC	18.00%	949/481	0.00%
	And the state of t	SWN Production Company, LLC		993/705	

RECEIVED Office of Oil and Gas

JUN 07 2022



SWN Production Company, LLC 1300 Fort Pierpont Dr, Ste 201 Morgantown, WV 26508 Tel: 304 884 1610 Fax: 304 471 2497 www.swn.com

June 6, 2022

Mr. Charles Brewer WV DEP Office of Oil & Gas 601 57th St., SE Charleston, WV 25304

RE: SWN's proposed New Well: David Reinbeau MSH 1H in Marshall County, West Virginia, Drilling under Fairmont Pike, Bethlehem Boulevard, Elm Lane, Orchard Lane, Cherry Lane, Maple Lane, Village Drive, Sorghum Ridge Road, Garvins Road, and Phylmar Drive.

Dear Mr. Brewer:

SWN Production Company, LLC ("SWN") is applying for a drilling permit for the above referenced well. The State of West Virginia has raised some concern as to SWN's right to drill under Fairmont Pike, Bethlehem Boulevard, Elm Lane, Orchard Lane, Cherry Lane, Maple Lane, Village Drive, Sorghum Ridge Road, Garvins Road, and Phylmar Drive. Please be advised that SWN has leased all mineral owners under said route as it relates to the above-referenced well and unit.

Thank you.

Sincerely,

Bailey Brougher

Senior Landman

SWN Production Company, LLC

Bailey Brougher

RECEIVED Office of Oil and Gas

JUN 07 2022





SWN Production Company, LLC 1300 Fort Pierpont Dr, Ste 201 Morgantown, WV 26508 Tet: 304 884 1610 Fax: 304 471 2497 www.swn.com

June 9, 2022

Mr. Charles Brewer Office of Oil & Gas 601 57th Street Charleston, WV 25304 Cht 0001066576 \$5000°° 6/7/22

RE: Proposed **Expedited Modification**:

David Reinbeau MSH 1H

Dear Mr. Brewer:

Enclosed please find the required documents to modify this well. There was a typo on the coal depth. This well is situated on the Reinbeau's property, in Union District, Marshall County, West Virginia.

Enclosed you will find:

-6B

-WBD

-Mylar

-6A1

If you have any questions or desire additional information, please me at 304-884-1613

Thank you.

Sincerely,

Brittany Woody

Senior Regulatory Analyst

Southwestern Energy Production Company, LLC

RECEIVED Office of Oil and Gas

JUN 07 2022





Stansberry, Wade A <wade.a.stansberry@wv.gov>

Expedited Modification Horizontal H6A Well Work Permits API: (47-051-02438)

Stansberry, Wade A <wade.a.stansberry@wv.gov>

Mon, Jun 13, 2022 at 11:50 AM

To: Brittany Woody Brittany Woody@swn.com, Liz Gee Liz Gee Liz Gee@swn.com, "Gayne J. Knitowski" Gayne J. Knitowski (and the supplementation of the <strader.c.gower@wv.gov>, Eric Buzzard <ebuzzard@marshallcountywv.org>

I have attached a copy of the newly issued well permit numbers:

47-051-02438 - DAVID REINBEAU MSH 1H

These will serve as your copy.

Thank you,

Wade A. Stansberry

Environmental Resource Specialist 3

West Virginia Department of Environmental Protection

Office of Oil & Gas

601 57th St. SE

Charleston, WV 25304

(304) 926-0499 ext. 41115

(304) 926-0452 fax

Wade.A.Stansberry@wv.gov

