

west virginia department of environmental protection

Office of Oil and Gas 601 57th Street, S.E. Charleston, WV 25304 (304) 926-0450 fax: (304) 926-0452

Austin Caperton, Cabinet Secretary www.dep.wv.gov

Friday, May 31, 2019 WELL WORK PERMIT Horizontal 6A / New Drill

NORTHEAST NATURAL ENERGY LLC 707 VIRGINIA STREET EAST STE 1200 CHARLESTON, WV 25301

Re: Permit approval for LEMLEY 5H 47-061-01843-00-00

This well work permit is evidence of permission granted to perform the specified well work at the location described on the attached pages and located on the attached plat, subject to the provisions of Chapter 22 of the West Virginia Code of 1931, as amended, and all rules and regulations promulgated thereunder, and to any additional specific conditions and provisions outlined in the pages attached hereto. Notification shall be given by the operator to the Oil and Gas Inspector at least 24 hours prior to the construction of roads, locations, and/or pits for any permitted work. In addition, the well operator shall notify the same inspector 24 hours before any actual well work is commenced and prior to running and cementing casing. Spills or emergency discharges must be promptly reported by the operator to 1-800-642-3074 and to the Oil and Gas Inspector.

Please be advised that form WR-35, Well Operators Report of Well Work is to be submitted to this office within 90 days of completion of permitted well work, as should form WR-34 Discharge Monitoring Report within 30 days of discharge of pits, if applicable. Failure to abide by all statutory and regulatory provisions governing all duties and operations hereunder may result in suspension or revocation of this permit and, in addition, may result in civil and/or criminal penalties being imposed upon the operators.

Per 35 CSR 4-5.2.g this permit will expire in two (2) years from the issue date unless permitted well work is commenced. If there are any questions, please feel free to contact me at (304) 926-0450.

James A. Martin

Chief

Operator's Well Number: LEMLEY 5H

Farm Name: CLARENCE W. LEMLEY JR.

U.S. WELL NUMBER: 47-061-01843-00-00

Horizontal 6A New Drill Date Issued: 5/31/2019

API Number: 0 6 1 0 1 8 4 3

PERMIT CONDITIONS

West Virginia Code § 22-6A-8(d) allows the Office of Oil and Gas to place specific conditions upon this permit. Permit conditions have the same effect as law. <u>Failure to adhere to the specified permit</u> conditions may result in enforcement action.

CONDITIONS

- 1. This proposed activity may require permit coverage from the United States Army Corps of Engineers (USACE). Through this permit, you are hereby being advised to consult with USACE regarding this proposed activity.
- 2. If the operator encounters an unanticipated void, or an anticipated void at an unanticipated depth, the operator shall notify the inspector within 24 hours. Modifications to the casing program may be necessary to comply with W. Va. Code § 22-6A-5a (12), which requires drilling to a minimum depth of thirty feet below the bottom of the void, and installing a minimum of twenty (20) feet of casing. Under no circumstance should the operator drill more than one hundred (100) feet below the bottom of the void or install less than twenty (20) feet of casing below the bottom of the void.
- 3. When compacting fills, each lift before compaction shall not be more than 12 inches in height, and the moisture content of the fill material shall be within limits as determined by the Standard Proctor Density test of the actual soils used in specific engineered fill, ASTM D698, Standard Test Method for Laboratory Compaction Characteristics of Soil Using Standard Effort, to achieve 95 % compaction of the optimum density. Each lift shall be tested for compaction, with a minimum of two tests per lift per acre of fill. All test results shall be maintained on site and available for review.
- 4. Operator shall install signage per § 22-6A-8g (6) (B) at all source water locations included in their approved water management plan within 24 hours of water management plan activation.
- 5. Oil and gas water supply wells will be registered with the Office of Oil and Gas and all such wells will be constructed and plugged in accordance with the standards of the Bureau for Public Health set forth in its Legislative rule entitled Water Well Regulations, 64 C.S.R. 19. Operator is to contact the Bureau of Public Health regarding permit requirements. In lieu of plugging, the operator may transfer the well to the surface owner upon agreement of the parties. All drinking water wells within fifteen hundred feet of the water supply well shall be flow tested by the operator upon request of the drinking well owner prior to operating the water supply well.
- 6. Pursuant to the requirements pertaining to the sampling of domestic water supply wells/springs the operator shall, no later than thirty (30) days after receipt of analytical data provide a written copy to the Chief and any of the users who may have requested such analyses.
- 7. 24 hours prior to the initiation of the completion process the operator shall notify the Chief or his designee.
- 8. During the completion process the operator shall monitor annular pressures and report any anomaly noticed to the chief or his designee immediately.
- 9. If any explosion or other accident causing loss of life or serious personal injury occurs in or about a well or well work on a well, the well operator or its contractor shall give notice, stating the particulars of the explosion or accident, to the oil and gas inspector and the Chief, within 24 hours of said accident.
- 10. During the casing and cementing process, in the event cement does not return to the surface, the oil and gas inspector shall be notified within 24 hours.

PERMIT CONDITIONS

11. The operator shall provide to the Office of Oil and Gas the dates of each of the following within 30 days of their occurrence: completion of construction of the well pad, commencement of drilling, cessation of drilling, completion of any other permitted well work, and completion of the well. Such notice shall be provided by sending an email to DEPOOGNotify@wv.gov.

WW-6B (04/15) API NO. 47-____
OPERATOR WELL NO. 5H

Well Pad Name: Lemiey

STATE OF WEST VIRGINIA DEPARTMENT OF ENVIRONMENTAL PROTECTION, OFFICE OF OIL AND GAS WELL WORK PERMIT APPLICATION

1) Well Operato	or: Northe	east Natural	Energy 📙	<u> </u>		Monongalia	Clay	Blacksville, WV
				Oper	ator ID	County	District	Quadrangle
2) Operator's W	Vell Numbe	r: <u>5H</u>			_ Well Pad	Name: Lemle	ey	
3) Farm Name/	Surface Ow	ner: Clarence W	Jr & Charlotte E	E Lemley	Public Road	d Access: Stat	e Route 22	2
4) Elevation, cu	irrent groun	nd: 1,560'	El	evation	, proposed p	oost-construction	on: <u>1540'</u>	
5) Well Type	(a) Gas Other	X	_ Oil		Unde	rground Storag	e	
	(b)If Gas	Shallow	X		Deep			
6) Existing Pad	· Vac or No	Horizontal	X	<u> </u>	_	MAK	4/26/	2019
7) Proposed Tar Marcellus; 8,	rget Format	tion(s), Depth	(s), Antic	ipated '	Γhickness aı			
8) Proposed To	tal Vertical	Depth: 8,20)6'					
9) Formation at			Marcellus	3			_	
10) Proposed T	otal Measu	red Depth:	14,393'					
11) Proposed H	orizontal L	eg Length: 💆	5,654'					.
12) Approxima	te Fresh Wa	ater Strata De	pths:	50', 1	,471'			
13) Method to I	Determine I	Fresh Water D	epths: [Drillers	Log from C	Offset Wells		
14) Approxima	te Saltwater	r Depths: 2,3	361'; 2,51	1'				
15) Approxima	te Coal Sea	m Depths: 5	01', 1,469	9'				
16) Approxima	te Depth to	Possible Voi	d (coal mi	ine, kar	st, other): 1	N/A		<u> </u>
17) Does Propo directly overlyi					es	No	X	
(a) If Yes, pro	vide Mine	Info: Name	:					
_		Depth	:					
		Seam:				:		DEAEWER
		Owne	r:					RECEIVED Office of Oil and Gas

APR 3 0 2019

WV Department of Environmental Protection WW-6B (04/15) 4706 101843

API NO. 47-_____- OD/3 1/20 19
OPERATOR WELL NO. 5H

Well Pad Name: Lemley

18)

CASING AND TUBING PROGRAM

TYPE	Size (in)	New or Used	Grade	Weight per ft. (lb/ft)	FOOTAGE: For Drilling (ft)	INTERVALS: Left in Well (ft)	CEMENT: Fill-up (Cu. Ft.)/CTS
Conductor	24"	New	NA	94.71	40'	40'	GTS
Fresh Water	13-3/8"	New	J-55	54.5	1,551'	1,521'	CTS
Coal							
Intermediate	9-5/8"	New	J-55	40	2,591'	2,561'	CTS
Production	5-1/2"	New	P-110	20	14,393'	14,363'	3260 cu ft.
Tubing							
Liners							

MQK 4/26/2015

TYPE	Size (in)	Wellbore Diameter (in)	<u>Wall</u> <u>Thickness</u> <u>(in)</u>	Burst Pressure (psi)	Anticipated Max. Internal Pressure (psi)	Cement Type	Cement Yield (cu. ft./k)
Conductor	24"	38"	.375"	415		4,500 psi grout	NA
Fresh Water	13-3/8"	17-1/2"	.38"	2,760	2,000	Class A	1.23
Coal							
Intermediate	9-5/8"	12-1/4"	.395"	3,950	3,000	Class A	1.3
Production	5-1/2"	8-3/4"	.361"	12,530	9,700	50:50 poz	1.21
Tubing	2-7/8"	NA	.217"	10,570	3,600	NA	NA
Liners							

PACKERS

Kind:		
Sizes:		
Depths Set:		

WW-6B	
(10/14)	

470 6513021843

API NO. 47	05/31/2019
OPERATOR WELL	NO. 5H
Well Pad Name:	Lemley

19) Describe proposed well work, including the drilling and plugging back of any pilot hole:

Drilling and completion of a horizontal Marcellus well. The well will be drilled on air to an approximate depth of 6,500 TVD/MD. The well will then be horizontally drilled on synthetic based mud from the KOP to approximately 8,206 TVD/14,393' MD along a 323° azimuth.

20) Describe fracturing/stimulating methods in detail, including anticipated max pressure and max rate:

Multi-stage / high-rate slickwater fracture treatment using various size sands as proppant. First stage will be initiated via pressurization against a burst disc ran in the production casing string or perforated with coiled tubing. Subsequent stages will be perforated with pumped down guns ran on wireline. Individual stages will be isolated with composite frac plugs. Maximum pump rate during any stage will be 110 BPM with a maximum allowable surface pressure of 9,500 PSI. Composite bridge plugs will be set at the end of the last stage to isolate the treated formation.

- 21) Total Area to be disturbed, including roads, stockpile area, pits, etc., (acres): 23.73
- 22) Area to be disturbed for well pad only, less access road (acres): 8.39

23) Describe centralizer placement for each casing string:

Surface and intermediate casing strings will have bow spring centralizers placed every third joint (~120') from the shoe joint to surface. Production casing will have rigid body centralizers placed at a minimum of every fourth joint (~160') from TD to surface.

24) Describe all cement additives associated with each cement type:

Surface string cement will be a Type 1 + Max 3% bwoc Calcium Chloride Fresh Water blend. Intermediate string cement will be a Type 1 Cement + Max 3% bwoc Calcium Chloride + Fresh Water. Production string cement will be (50:50) Poz (Fly Ash):Type I Cement with a gas migration additive.

25) Proposed borehole conditioning procedures:

Surface string will use a 25.0 bbls Gel Pill + LCM + 25 lbs Cello Flake + 20 lbs/bbl Bentonite @ 8.4 ppg & 10 bbls fresh water spacer prior to cement. Intermediate string will use a 25.0 bbls Gel Pill + LCM + 25 lbs Cello Flake + 20 lbs/bbl Bentonite @ 8.4 ppg & 10 bbls fresh water spacer prior to cement. Production string will use a 50.0 bbls SealBond 25 + 1 gal/bbl US-40 + 275 lbs/bbl Barite + 1 gal/bbl SS-2 Spacer @ 13.5 ppg prior to cement.

APR 3 0 2019

^{*}Note: Attach additional sheets as needed.



NORTHEAST NATURAL ENERGY, LLC Location: Monongalia County, WV Slot: Slot 5H Well: Lemley 5H

True vertical depths are referenced to Rig on Slot 5H (RKB)

Mean Sea Level to Ground level (At Slot: Slot 5H): -1534 feet

Measured depths are referenced to Rig on Slot 5H (RKB) Rig on Slot 5H (RKB) to Mean Sea Level: 1550 feet

Facility: Lemley Pad Plot reference wellpath is Lemley 5H PWP Ex-00

Coordinates are in feet referenced to Slot

Wellbore: Lemley 5H Wellbore: Lemley 5H PWB
Grid System: NAD83 / Lambert West Virginia SP, Northern Zone (4701), US feet
North Reference: Grid north
Scale: True distance
Depths are in feet
Created by: atenjen on 2019-03-06
Database: WA_MPL_EASTERNUS_Defn

Scale 1 inch = 1500 -3750

-3000



Easting (ft)

-2250

Lemley 5H LP Rev-1 End of 3D Arc: 8206.50ft TVD, 125.90ft N, 225.54ft E End of Tangent: 7282,80ft TVD, 322.50ft S, 365.49ft E End of Build: 6871,73ft TVD, 90.61ft S, 102.69ft E

End of Tangent : 6500.00ft TVD, 0.00ft N, 0.00ft E Tie On : 16.00ft TVD, 0.00ft N, 0.00ft E

-1500

750

5250

4500

3750

3000

2250

1500

750

0

-750

Northing

(£)

Type	Hole Size	Casing Size	Grade		GL Depth (Csg)
Conductor	28"	24"	NA		40'
Surface	17-1/2"	13-3/8"	J-55	54.5	1521'
Intermediate	12-1/4"	9-5/8"	J-55	40	2561'

Tie On: 0.00° Inc. 16.00ff MD, 16.00ft TVD, 0.00ft VS

Lemley 5H BHL Rev-1 End of Tangent : 8206.50ft TVD, 4641.76ft N, 3177.11ft W

Depth (KBTVD) Formation Geneseo 7890 7937' Tully Hamilton 80191 Upper Marcellus 8111.5' Cherry Valley 8151.5 Lower Marcellus 8156 Onondaga 82211

l End of Tangent : 0.00° Inc, 6500.00ft MD, 6500.00ft TVD, 0.00ft VS -10.00° 100ft End of Bulld : 40.45° Inc, 6904.51ft MD, 6871.73ft TVD, -134.17ft VS End of Tangent: 40.45° Inc, 7444.70ft MD, 7282.80ft TVD, -477.52ft VS

End of 3D Arc : 90.00° Inc, 8739.34ft MD, 8206.50ft TVD, -35.19ft VS Lemley 5H LP Rev-1

End of Tangent : 90.00° Inc, 14393.64ft MD, 8206.50ft TVD, 5619.11ft VS Lemley 5H BHL Rev-1

8750 5000 6250 7500 Vertical Section (ft) Scale 1 inch = 2500

3750 Azimuth 323.00° with reference 0.00 N, 0.00 E



1250

2500

3750

5000

6250

7500

CEIVED foil and

PR

ಲಾ

0

20

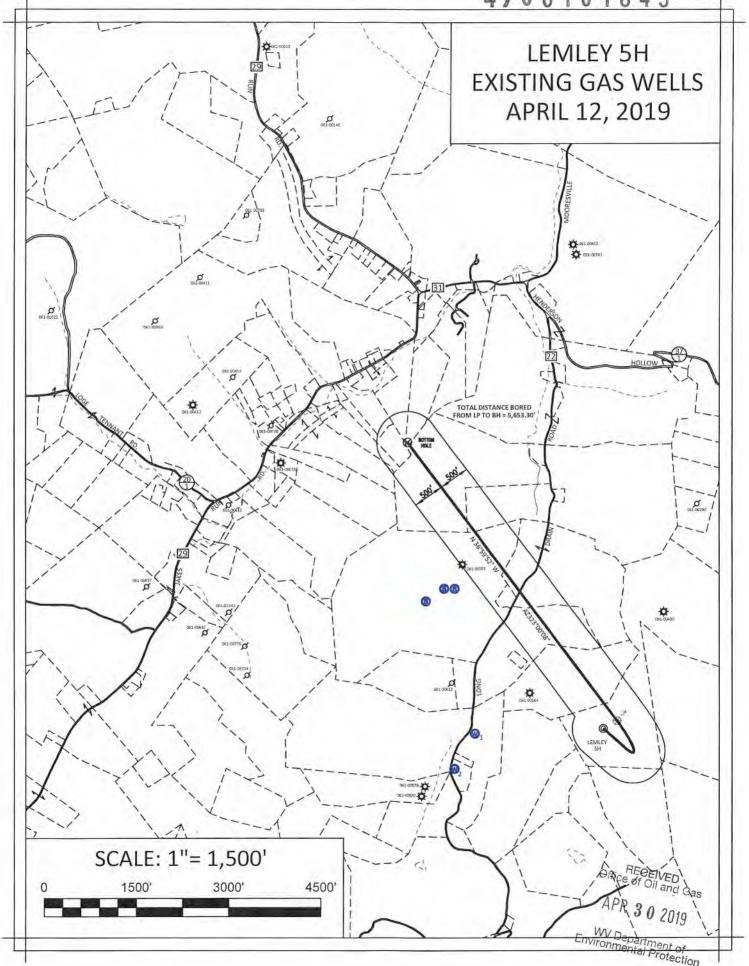
10,00°/100ft

1250

Depth

True Vertical

470610185431/2019



	Comments	NA
	DVT	NA
	TMP	4-11-49
	atitude (NAD 27) Longitude (NAD 27)	-80,145246
rea of Review	Latitude (NAD 27)	39.677962
Lemley 5H Area of Review	Operator	Kepco, Inc.
	Well Number	NA
	Well Name	RW Statler
	API Number	7-061-00707

Office of Oil and Gas
APR 3 0 2019

WV Department of Environmental Protection WW-9 (4/16)

API Number 47 -

Operator's Well No. Lemley 5H

STATE OF WEST VIRGINIA DEPARTMENT OF ENVIRONMENTAL PROTECTION OFFICE OF OIL AND GAS

FLUIDS/ CUTTINGS DISPOSAL & RECLAMATION PLAN

FLOIDS/ COTTINGS D	ISPOSAL & RECLAMATION PLAN
Operator Name Northeast Natural Energy LLC	OP Code 494498281
Watershed (HUC 10) Dunkard Creek	Quadrangle Blacksville
Do you anticipate using more than 5,000 bbls of water to co	mplete the proposed well work? Yes V No
Will a pit be used? Yes No V	
If so, please describe anticipated pit waste: NA	
Will a synthetic liner be used in the pit? Yes	No If so, what ml.? NA
Proposed Disposal Method For Treated Pit Wastes	
Land Application	
Underground Injection (UIC Pe	rmit Number
Reuse (at API Number unknown a	
Off Site Disposal (Supply form) Other (Explain	WW-9 for disposal location)
Will closed loop system be used? If so, describe: Yes, Plea	ase See Attachment "A"
Drilling medium anticipated for this well (vertical and horiz	ontal)? Air, freshwater, oil based, etc. Vertical - Air/ Curve & Horizontal - Oil Based
-If oil based, what type? Synthetic, petroleum, etc.	Synthetic Oil Based Mud
Additives to be used in drilling medium? Organophilic Clay Visco	osifiers, Lime, Unsaturated Fatty Acids, CaCl, Barite, Emulsifiers, Mica LCM, Water Loss Agents
Drill cuttings disposal method? Leave in pit, landfill, remove	ved offsite, etc. Removed Offsite - Please See Attachment "A"
-If left in pit and plan to solidify what medium will	
-Landfill or offsite name/permit number? Please S	
Permittee shall provide written notice to the Office of Oil ar West Virginia solid waste facility. The notice shall be provi where it was properly disposed.	nd Gas of any load of drill cuttings or associated waste rejected at any ded within 24 hours of rejection and the permittee shall also disclose
on August 1, 2005, by the Office of Oil and Gas of the West provisions of the permit are enforceable by law. Violation law or regulation can lead to enforcement action. I certify under penalty of law that I have person application form and all attachments thereto and that, b	and conditions of the GENERAL WATER POLLUTION PERMIT issued to Virginia Department of Environmental Protection. I understand that the is of any term or condition of the general permit and/or other applicable ally examined and am familiar with the information submitted on this assed on my inquiry of those individuals immediately responsible for its true, accurate, and complete. I am aware that there are significant sibility of fine or imprisonment.
Company Official Signature + Oll Med	Ly
Company Official (Typed Name) Hollie Medley	
Company Official Title_Regulatory Manager	210000000000000000000000000000000000000
Subscribed and sworn before me this 23rd day of Hustun Brooks My commission expires Aug. 10 2023	April, 2019 , 20 Notary Public No
My commission expires Aug. 10 2025	

4706109/38/2039

Operator's Well No. Lemley 5H

Proposed Revegetation Treatment: Acres Distur	rbed 8.36 Prevegetation pH 5	-7
Lime 2 Tons/acre or t	to correct to pH 7	
Fertilizer type 19-19-19		
Fertilizer amount 300	lbs/acre	
Mulch 2	Tons/acre	
	Seed Mixtures	
Temporary	Permanen	ţ
Seed Type lbs/acre Orchard Grass 46	Seed Type Orchard Grass	lbs/acre 46
Red Clover 8	Red Clover	8
Tetraploi Perennial Rye 16	Tetraploid Perennial Ry	re 16
	Timesthy 45 Annual Dua	15
provided). If water from the pit will be land applacreage, of the land application area.	Timothy 15 Annual Rye for land application (unless engineered plans including lied, include dimensions (L x W x D) of the pit, and dimensions	this info have been
Attach: Maps(s) of road, location, pit and proposed area provided). If water from the pit will be land appl	for land application (unless engineered plans including lied, include dimensions (L x W x D) of the pit, and dim	this info have been tensions (L x W), ar
Attach: Maps(s) of road, location, pit and proposed area provided). If water from the pit will be land applacreage, of the land application area. Photocopied section of involved 7.5' topographic	for land application (unless engineered plans including lied, include dimensions (L x W x D) of the pit, and dimensions (L x W x D) of	this info have been tensions (L x W), ar
Attach: Maps(s) of road, location, pit and proposed area provided). If water from the pit will be land applacreage, of the land application area. Photocopied section of involved 7.5' topographic	for land application (unless engineered plans including lied, include dimensions (L x W x D) of the pit, and dimensions (L x W x D) of	this info have been tensions (L x W), ar
Attach: Maps(s) of road, location, pit and proposed area provided). If water from the pit will be land applacreage, of the land application area. Photocopied section of involved 7.5' topographic	for land application (unless engineered plans including lied, include dimensions (L x W x D) of the pit, and dimensions (L x W x D) of	this info have been tensions (L x W), ar
Attach: Maps(s) of road, location, pit and proposed area provided). If water from the pit will be land applacreage, of the land application area. Photocopied section of involved 7.5' topographic	for land application (unless engineered plans including lied, include dimensions (L x W x D) of the pit, and dimensions (L x W x D) of	this info have been tensions (L x W), ar
Attach: Maps(s) of road, location, pit and proposed area provided). If water from the pit will be land applacreage, of the land application area. Photocopied section of involved 7.5' topographic	for land application (unless engineered plans including lied, include dimensions (L x W x D) of the pit, and dimensions (L x W x D) of	this info have been tensions (L x W), ar
Attach: Maps(s) of road, location, pit and proposed area provided). If water from the pit will be land applacreage, of the land application area. Photocopied section of involved 7.5' topographic	for land application (unless engineered plans including lied, include dimensions (L x W x D) of the pit, and dimensions (L x W x D) of	this info have been tensions (L x W), ar
Attach: Maps(s) of road, location, pit and proposed area provided). If water from the pit will be land applacreage, of the land application area. Photocopied section of involved 7.5' topographic	for land application (unless engineered plans including lied, include dimensions (L x W x D) of the pit, and dimensions (L x W x D) of	this info have been tensions (L x W), ar

APR 3 0 2019

Attachment A to WW-9

Northeast Natural Energy LLC ("NNE") plans to utilize a closed loop process for its drilling of the Lemley 5H well. Return flow from the well will be separated into its liquid and solid form. Liquids will be held in steel tanks and reused in the drilling and completion process or disposed of at an approved facility listed below. Solids removed from the stream will be diverted to steel half-round tanks where they will be solidified on site and taken to disposal as they are accumulated.

Lemley 5H Drill Cuttings will be taken to disposal at one or more of the following disposal/approved waste facilities, unless listed facilities are no longer approved to accept waste at time of disposal:

- Westmoreland Landfill (Tervita) Belle Vernon, PA (Permit # 100277)
- Meadowfill Landfill (Waste Management) Bridgeport, WV (Permit # SWF 103298)
- Max Environmental Yukon, PA (PAD004835146 and 301071)
- Max Environmental Bulger, PA (PAD059087072 and 301359)
- Chestnut Valley Landfill (Advanced Disposal) Export, PA (Permit # 101421)

NNE plans to reuse and recycle all flowback fluid and/or reach out to other operators in the area who may be able to reuse and recycle such fluid. However, in the event that reuse is not obtainable the fluid will be disposed of at one, or multiple, of the following disposal/approved waste facilities unless listed facilities are no longer approved to accept waste at time of disposal:

- Fairmont Brine Processing (WV NPDES #0116408)
- Green Hunter M. E. Elder 1 Disposal Well (Permit # 47-085-05151)
- Green Hunter Mason 1 Disposal Well (Permit #47-085-09721)
- Green Hunter Warren Disposal Well (Permit #34-121-2-3995)
- Green Hunter Travis Unit Disposal Well (Permit #34-121-2-4086)
- Viking Energy Corporation 20320 Disposal Well (Permit#47-039-02210)
- Ohio Oil Gathering Killbuck Disposal Well (Permit #34-075-24527)
- Ohio Oil Gathering Moran Disposal Well (Permit #34-089-24792)
- Ohio Oil Gathering Bells Run Disposal Well (Permit #34-167-29395)
- Ohio Oil Gathering Long Run Disposal Well (Permit #34-167-29658)
- Ohio Oil Gathering Newell Run Disposal Well (Permit #34-167-29685)
- Appalachian Oil Purchaser Greens Run Disposal Well (Permit #2D0732540)
- Appalachian Oil Purchaser BW#4 Disposal Well (Permit # 2D0732523)

RECEIVED Office of Oil and Gas

APR 3 0 2019

05/31/2019 4 7 0 6 1 0 1 8 4 3



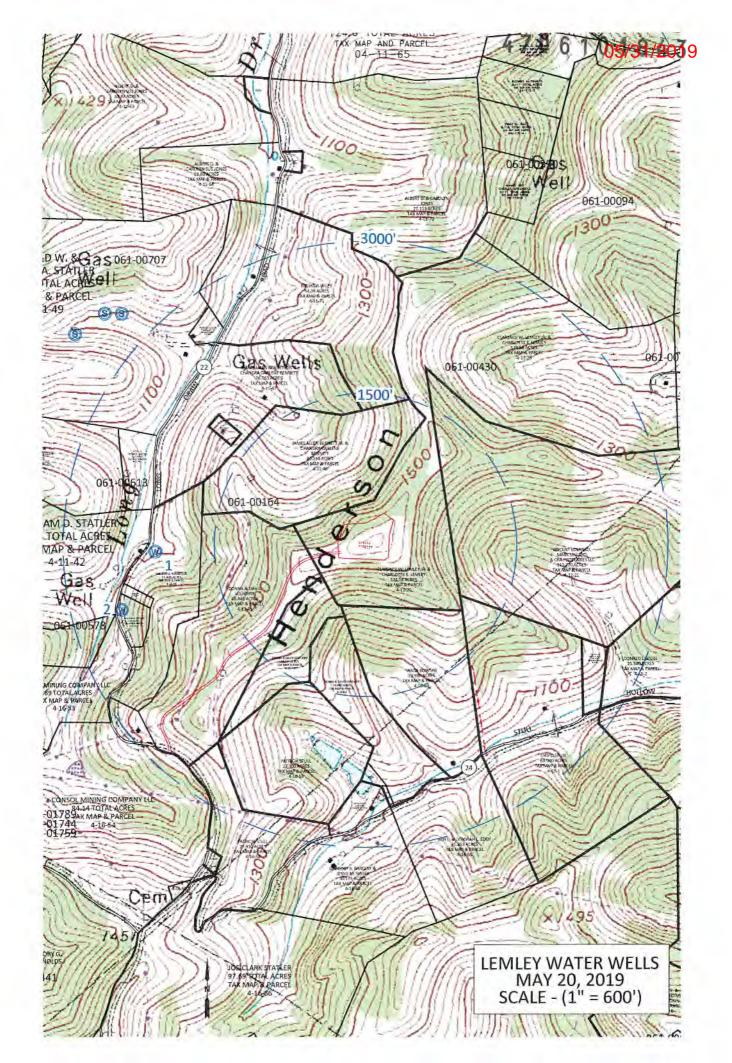
Lemley 5H SITE SAFETY PLAN

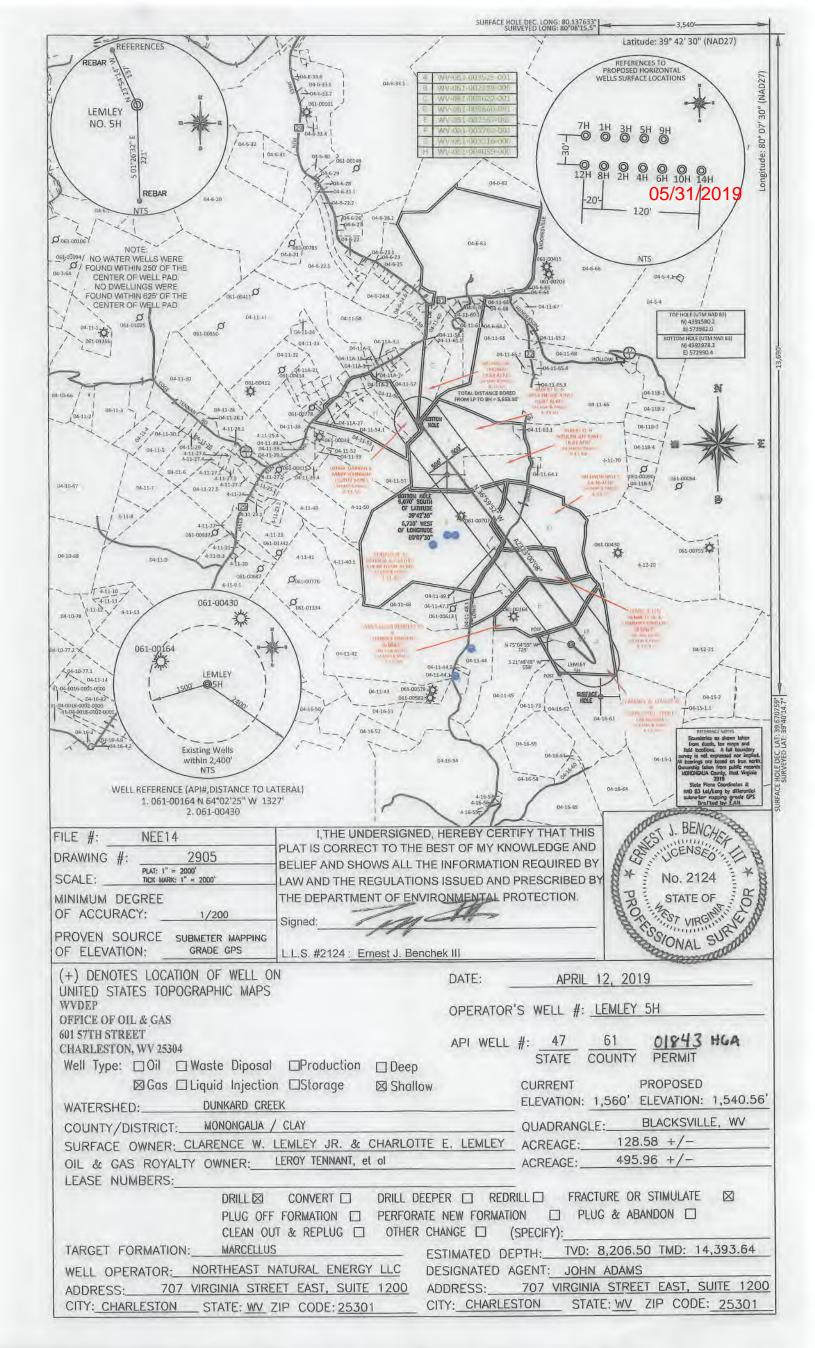
April 2019

RECEIVED Office of Oil and Gas

APR 3 0 2019

WV Department of Environmental Protection





WW-6A1 (5/13)

Operator's Well No.	Lemley 5H	
---------------------	-----------	--

INFORMATION SUPPLIED UNDER WEST VIRGINIA CODE Chapter 22, Article 6A, Section 5(a)(5) IN LIEU OF FILING LEASE(S) AND OTHER CONTINUING CONTRACT(S)

Under the oath required to make the verification on page 1 of this Notice and Application, I depose and say that I am the person who signed the Notice and Application for the Applicant, and that -

- (1) the tract of land is the same tract described in this Application, partly or wholly depicted in the accompanying plat, and described in the Construction and Reclamation Plan;
- (2) the parties and recordation data (if recorded) for lease(s) or other continuing contract(s) by which the Applicant claims the right to extract, produce or market the oil or gas are as follows:

	Name or mber	Grantor, Lessor, etc.	Grantee, Lessee, etc.	Royalty	Book/Page
Please	see	attached			

Acknowledgement of Possible Permitting/Approval In Addition to the Office of Oil and Gas

The permit applicant for the proposed well work addressed in this application hereby acknowledges the possibility of the need for permits and/or approvals from local, state, or federal entities in addition to the DEP, Office of Oil and Gas, including but not limited to the following:

- WV Division of Water and Waste Management
- WV Division of Natural Resources WV Division of Highways
- U.S. Army Corps of Engineers
- U.S. Fish and Wildlife Service
- County Floodplain Coordinator

The applicant further acknowledges that any Office of Oil and Gas permit in no way overrides, replaces, or nullifies the need for other permits/approvals that may be necessary and further affirms that all needed permits/approvals should be acquired from the appropriate authority before the affected activity is initiated.

> Well Operator: Northeast Natural Energy By:

Hollie Medley

Its: Regulatory Manager

Page Office of Oil and Gas

APR 3 0 2019

WV Department of Environmental Protection

4706101843 Operators Well No. Lemley 5H

	WW-6A1		4/00/010/0	Operators We	1- 1	
Tract	Lease Number	Grantor, Lessor, etc.	Grantee, Lessee, etc.		/386640°	9 _{Page}
A	WV-061-003525-001	TENNANT, LEROY	Northeast Natural Energy LLC	12,5% or Greater	1524	449
Α	WV-061-003525-002	LOHR, LLOYD M	Northeast Natural Energy LLC	12.5% or Greater	1526	7.4
Α	WV-061-003525-003	HICKMAN, LINDA	Northeast Natural Energy LLC	12.5% or Greater	1525	242
Α	WV-061-003525-004	MALOTT, ROSE M.	Northeast Natural Energy LLC	12.5% or Greater	1525	250
Α	WV-061-003525-007	TENNANT, SHIRLE	Northeast Natural Energy LLC	12.5% or Greater	1534	88
A	WV-061-003525-008	COSNER, SHEILA	Northeast Natural Energy LLC	12.5% or Greater	1534	86
A	WV-061-003525-009	EDDY, RONALD &	Northeast Natural Energy LLC	12.5% or Greater	1535	107
Α	WV-061-003525-010	HENDERSON, WILL	Northeast Natural Energy LLC	12.5% or Greater	1536	622
Α	WV-061-003525-011	HENDERSON, LARR	Northeast Natural Energy LLC	12.5% or Greater	1536	599
A.	WV-061-003525-012	HENDERSON, ALPH	Northeast Natural Energy LLC	12.5% or Greater	1536	535
A	WV-061-003525-013	HENDERSON, JENN	Northeast Natural Energy LLC	12.5% or Greater	1566	289
Ā	WV-061-003525-014	HENDERSON, JESS	Northeast Natural Energy LLC	12.5% or Greater	1568	430
Α	WV-061-003525-015	MCCARVER, STEPH	Northeast Natural Energy LLC	12.5% or Greater	1568	271
A	WV-061-003525-016	CHARVAT, SHAWNA	Northeast Natural Energy LLC	12.5% or Greater	1568	339
Α	WV-061-003525-017	STOUT, MARGARET	Northeast Natural Energy LLC	12.5% or Greater	1569	269
Α	WV-061-003525-018	TENNANT, DENZIL	Northeast Natural Energy LLC	12.5% or Greater	1569	244
A	WV-061-003525-019	VESELENAK, RONA	Northeast Natural Energy LLC	12.5% or Greater	1617	742
A	WV-061-003525-020	MCJESSY, JUDITH	Northeast Natural Energy LLC	12.5% or Greater	1617	744
A	WV-061-003525-021	CORE, CHARLES L	Northeast Natural Energy LLC	12.5% or Greater	1630	195
A	WV-061-003715-002	TYNER, CHRISTOP	Northeast Natural Energy LLC	12,5% or Greater	1554	828
A	WV-061-003715-003	DODD, NORA LOU	Northeast Natural Energy LLC	12,5% or Greater	1564	400
A	WV-061-003713-003 WV-061-004308-001	CORE, WILLIAM B	Northeast Natural Energy LLC	12.5% or Greater	1644	9
		JENKINS, PAULA		12.5% or Greater	1645	348
A	WV-061-004263-001		Northeast Natural Energy LLC		1571	548
A	WV-061-004264-001	MYERS, JUNE C.	Northeast Natural Energy LLC	12.5% or Greater		578
A	WV-061-004267-001	CORE, BEVERLY J	Northeast Natural Energy LLC	12.5% or Greater	1571	
В	WV-061-002339-006	STATLER, GARY	Northeast Natural Energy LLC	12.5% or Greater	1541	317
В	WV-061-002339-007	STATLER, RONALD	Northeast Natural Energy LLC	12.5% or Greater	1541	345
В	WV-061-002339-008	TENNANT, ARIETT	Northeast Natural Energy LLC	12.5% or Greater	1564	343
В	WV-051-002339-009	MCCORD, RONNIE	Northeast Natural Energy LLC	12.5% or Greater	1545	474
В	WV-061-002339-010	HOWARD, WILLA	Northeast Natural Energy LLC	12.5% or Greater	1545	476
В	WV-061-002339-011	HENDERSON, NELS	Northeast Natural Energy LLC	12.5% or Greater	1542	513
В	WV-061-002339-012	SCHIMMEL, JACQU	Northeast Natural Energy LLC	12.5% or Greater	1542	20
В	WV-061-002339-013	MCCORD, LAWRENC	Northeast Natural Energy LLC	12,5% or Greater	1542	12
В	WV-061-002339-014	CLEVENGER, DOUG	Northeast Natural Energy LLC	12.5% or Greater	1564	539
В	WV-061-002339-015	LORING, HOWARD	Northeast Natural Energy LLC	12,5% or Greater	1542	108
В	WV-061-002339-016	BRYAN, DIANA L	Northeast Natural Energy LLC	12.5% or Greater	1545	309
В	WV-061-002339-017	JACKSON, ALMA H	Northeast Natural Energy LLC	12.5% or Greater	1541	840
В	WV-061-002339-018	LEWIS, RACHEL L	Northeast Natural Energy LLC	12.5% or Greater	1566	291
В	WV-061-002339-019	CLEVENGER, LUC	Northeast Natural Energy LLC	12.5% or Greater	1541	818
В	WV-061-002339-020	STATLER, CLAREN	Northeast Natural Energy LLC	12.5% or Greater	1541	826
В	WV-061-002339-021	MYERS, DEBORAH	Northeast Natural Energy LLC	12.5% or Greater	1550	575
В	WV-061-002339-022	WALLS, DEVON	Northeast Natural Energy LLC	12.5% or Greater	1545	435
В	WV-061-002339-023	CORDER, DENNY R	Northeast Natural Energy LLC	12.5% or Greater	1545	336
В	WV-061-002339-024	CORDER, DANNY O	Northeast Natural Energy LLC	12.5% or Greater	1545	334
В	WV-061-002339-025	MARIETTA, ANGEL	Northeast Natural Energy LLC	12.5% or Greater	1545	344
В	WV-061-002339-026	TENNANT, SHEILA	Northeast Natural Energy LLC	12.5% or Greater	1545	319
В	WV-061-002339-027	ARNETT, PAMELA	Northeast Natural Energy LLC	12.5% or Greater	1545	317
В	WV-061-002339-028	VARNER, DONNA	Northeast Natural Energy LLC	12.5% or Greater	1545	480
В	WV-061-002339-029	DEVINE, JOHN	Northeast Natural Energy LLC	12.5% or Greater	1545	464
В	WV-061-002339-030	EISEMAN, JILL D	Northeast Natural Energy LLC	12,5% or Greater	1566	293
В	WV-061-002339-031	ZUCHINSKI, NORM	Northeast Natural Energy LLC	12.5% or Greater	1545	313
В	WV-061-002339-032	MOORE, AMBER G	Northeast Natural Energy LLC	12.5% or Greater	1545	802
В	WV-061-002339-033	RUSH, RICHARD W	Northeast Natural Energy LLC	12.5% or Greater	1545	462
В	WV-061-002339-034	SHRIVER, JODIE	Northeast Natural Energy LLC	12.5% or Greater	1564	537
В	WV-061-002339-035	STATLER, JAMES	Northeast Natural Energy LLC	12.5% or Greater	1556	479
В	WV-061-002339-036	MCCARTNEY, ANNA	Northeast Natural Energy LLC	12.5% or Greater	1564	390
В	WV-061-002339-037	CORDER, DARRELL	Northeast Natural Energy LLC	12.5% or Greater	1565	420
В	WV-061-002339-038	BERRY, PRUDENCE	Northeast Natural Energy LLC	12.5% or Greater	1565	507
В	WV-061-002339-039	VOITHOFER, PAUL	Northeast Natural Energy LLC	12.5% or Greater	1551	105
В	WV-061-002339-040	WHITE, LINDA LO	Northeast Natural Energy LLC	12.5% or Greater	1551	107
В	WV-061-002339-041	WALLS, DENZIL M	Northeast Natural Energy LLC	12.5% or Greater	1558	837
В	WV-061-002339-042	WALLS, DONZEL B	Northeast Natural Energy LLC	12.5% or Greater	1565	647
						825
	WV-061-002339-043	WALLS DANIELE	MULTURASE MARIETA FORGOTTA			
B B	WV-061-002339-043 WV-061-002339-044	WALLS, DANIEL E MCMAHON, MARGIE	Northeast Natural Energy LLC Northeast Natural Energy LLC	12.5% or Greater 12.5% or Greater	1567 1564	719

	WW-6A1	4.	706101843	Operators We		
Tract	Lease Number	Grantor, Lessor, etc.	Grantee, Lessee, etc.	Royalty US	/3 _{Bb} 6#U	19 _{Page}
В	WV-061-002339-046	WALLS, ELIZABET	Northeast Natural Energy LLC	12.5% or Greater	1566	61
В	WV-061-002339-047	WALLS, TABITHA	Northeast Natural Energy LLC	12.5% or Greater	1568	3
В	WV-061-002339-048	HENDERSON, WAYN	Northeast Natural Energy LLC	12.5% or Greater	1560	55
В	WV-061-002339-049	ANASTAISIADIS,	Northeast Natural Energy LLC	12.5% or Greater	1568	396
В	WV-061-002339-050	MOORE, LINDA A	Northeast Natural Energy LLC	12.5% or Greater	1582	45
В	WV-061-002339-051	O'LEARY, JESSIC	Northeast Natural Energy LLC	12.5% or Greater	1584	772
В	WV-061-002339-052	FREEMAN, BRENDA	Northeast Natural Energy LLC	12.5% or Greater	1593	442
В	WV-061-002339-053	JOHNSON, LUCILL	Northeast Natural Energy LLC	12.5% or Greater	1619	26
В	WV-061-002339-054	POLING, GARY C.	Northeast Natural Energy LLC	12.5% or Greater	1619	192
В	WV-061-002339-055	POLING, LESTER	Northeast Natural Energy LLC	12.5% or Greater	1619	201
В	WV-061-002339-056	POLING, DONALD	Northeast Natural Energy LLC	12.5% or Greater	1619	207
В	WV-061-002339-057	COX, SHERRY L	Northeast Natural Energy LLC	12.5% or Greater	1619	216
В	WV-061-002339-058	DEVINE, GILBERT	Northeast Natural Energy LLC	12.5% or Greater	1638	174
В	WV-061-002339-059	TRADER, JOSEPH	Northeast Natural Energy LLC	12.5% or Greater	1637	575
В	WV-061-002339-060	TRADER, DAVID	Northeast Natural Energy LLC	12.5% or Greater	1637	577 579
В	WV-061-002339-061	TRADER, EDWARD	Northeast Natural Energy LLC	12.5% or Greater	1637	581
В	WV-061-002339-062	COPEN, BARBARA	Northeast Natural Energy LLC	12.5% or Greater	1637 1642	805
В	WV-061-002339-063	POLING, LARRY	Northeast Natural Energy LLC	12.5% or Greater 12.5% or Greater	1643	539
В	WV-061-002339-064 WV-061-002339-065	BROOKOVER, PAUL STATLER, NELSON	Northeast Natural Energy LLC Northeast Natural Energy LLC	12.5% or Greater	1643	537
В	WV-061-002339-066	STATLER, JOSEPH	Northeast Natural Energy LLC	12.5% or Greater	1643	404
В	WV-061-002339-067	CHISLER FAMILY	Northeast Natural Energy LLC	12.5% or Greater	1643	237
В	WV-061-002339-068	STATLER, GARY A	Northeast Natural Energy LLC	12.5% or Greater	1643	176
В	WV-061-002339-069	MORRIS, LINDA S	Northeast Natural Energy LLC	12.5% or Greater	1643	174
В	WV-061-002339-070	KING, SHARON	Northeast Natural Energy LLC	12.5% or Greater	1643	172
В	WV-061-002339-071	MORRIS, ANDREW	Northeast Natural Energy LLC	12.5% or Greater	1646	535
В	WV-061-002339-072	KISNER, PHILLIP	Northeast Natural Energy LLC	12.5% or Greater	1646	544
В	WV-061-002339-073	JOHNSON, ASHLEY	Northeast Natural Energy LLC	12.5% or Greater	1646	548
В	WV-061-002339-074	TENNANT, CHA ET	Northeast Natural Energy LLC	12.5% or Greater	1643	788
В	WV-061-002339-075	STATLER, ROB ET	Northeast Natural Energy LLC	12.5% or Greater	1650	70
В	WV-061-002339-076	STATLER, JOHN R	Northeast Natural Energy LLC	12.5% or Greater	1652	272
В	WV-061-002339-077	STATLER, HAROLD	Northeast Natural Energy LLC	12.5% or Greater	1654	86
В	WV-061-002339-078	MALONE, BEVERLY	Northeast Natural Energy LLC	12.5% or Greater	1657	296
В	WV-061-002339-079	HOVATTER, ANTON	Northeast Natural Energy LLC	12.5% or Greater	1660	394
В	WV-061-002503-002	KETCHEM, JOYCE	Chesapeake Appalachia, L.L.C.	12.5% or Greater	1421	385
В	WV-061-002503-002	Chesapeake Appalachia, L.L.C.	Northeast Natural Energy LLC	12.5% or Greater	120	769
В	WV-061-002503-003	VARNER, JOY	Chesapeake Appalachia, L.L.C.	12.5% or Greater	1421	398
В	WV-061-002503-003	Chesapeake Appalachia, L.L.C.	Northeast Natural Energy LLC	12.5% or Greater	120	769
B	WV-061-002503-004	KING, CHRISTINA	Chesapeake Appalachia, L.L.C.	12.5% or Greater	1421	394
В	WV-061-002503-004	Chesapeake Appalachia, L.L.C. BANE, JANET	Northeast Natural Energy LLC	12.5% or Greater	120	769 359
ВВ	WV-061-002503-005 WV-061-002503-005	Chesapeake Appalachia, L.L.C.	Chesapeake Appalachia, L.L.C.	12.5% or Greater 12.5% or Greater	1421 120	769
В	WV-061-002303-003	ASHCRAFT, JAMES	Northeast Natural Energy LLC Northeast Natural Energy LLC	12.5% or Greater	1547	801
В	WV-061-003682-001	ASHCRAFT, RICKY	Northeast Natural Energy LLC Northeast Natural Energy LLC	12.5% or Greater	1548	262
В	WV-061-003682-003	CRANE, SHIRLEY	Northeast Natural Energy LLC	12.5% or Greater	1545	778
В	WV-061-003682-004	ASHCRAFT, DUSTI	Northeast Natural Energy LLC	12.5% or Greater	1548	258
В	WV-061-003682-005	ASHCRAFT, DAYTO	Northeast Natural Energy LLC	12.5% or Greater	1545	782
В	WV-061-003682-006	ASHCRAFT, JOHN	Northeast Natural Energy LLC	12.5% or Greater	1545	328
В	WV-061-003682-007	ASHCRAFT, CHARL	Northeast Natural Energy LLC	12.5% or Greater	1550	367
В	WV-061-003860-001	SHUMAN, INC.	Northeast Natural Energy LLC	12.5% or Greater	1551	101
В	WV-061-004155-001	NEW AUGUSTA INC	Northeast Natural Energy LLC	12.5% or Greater	1565	671
В	WV-061-004270-001	WILLIAMS, LORET	Northeast Natural Energy LLC	12.5% or Greater	1571	535
В	WV-061-004461-001	HOVATTER, DENNI	Northeast Natural Energy LLC	12.5% or Greater	1586	444
В	WV-061-004461-002	WEST VIRGINIA U	Northeast Natural Energy LLC	12.5% or Greater	1586	556
В	WV-061-004461-003	KENYON, BARB ET	Northeast Natural Energy LLC	12.5% or Greater	1588	842
В	WV-061-004461-004	HENDERSON, ALLE	Northeast Natural Energy LLC	12.5% or Greater	1588	845
В	WV-061-004461-005	HENDERSON, JERR	Northeast Natural Energy LLC	12.5% or Greater	1588	848
В	WV-061-004461-006	FLETCHER, PATRI	Northeast Natural Energy LLC	12.5% or Greater	1589	9
B B	WV-061-004461-007 WV-061-004461-008	SCHLEGEL, BONNI	Northeast Natural Energy LLC	12.5% or Greater	1589	12
В	WV-061-004461-009	ZICKEFOOSE, EDN KOVALSKY, SHIRL	Northeast Natural Energy LLC Northeast Natural Energy LLC	12.5% or Greater 12.5% or Greater	1589 1589	15 18
В	WV-061-004461-010	FRYE, CATHY	Northeast Natural Energy LLC Northeast Natural Energy LLC	12.5% or Greater	1589	21
В	WV-061-004461-011	SWENK, SALLY JO	Northeast Natural Energy LLC Northeast Natural Energy LLC	12.5% or Greater	1605	102
В	WV-061-004461-012	SCHULTZ, GEORGE	Northeast Natural Energy LLC	12.5% or Greater	1605	105
В	WV-061-004461-013	RICKS, MARY E	Northeast Natural Energy LLC	12.5% or Greater	1606	649
					_000	<u> </u>

-6 A 1		4	7	0	6	1	0	1	8

	WW-6A1	~~ ~~ ~~ ~~ ~~ ~~ ~~ ~~ ~~ ~~ ~~ ~~ ~~	706101843	Operators We		
Tract	Lease Number	Grantor, Lessor, etc.	Grantee, Lessee, etc.	Royalty US	/ <mark>ろ</mark> Blo/o採U	l 9 _{Page}
В	W V-061-004461-014	LEKSELL, DEBORA	Northeast Natural Energy LLC	12.5% or Greater	1610	468
В	WV-061-004461-015	SCHULTZ, JEFFRE	Northeast Natural Energy LLC	12.5% or Greater	1606	653
В	WV-061-004461-016	WREN, SUZANNE	Northeast Natural Energy LLC	12.5% or Greater	1606	656
В	WV-061-004461-017	WELLS, STACEY	Northeast Natural Energy LLC	12.5% or Greater	1606	669
В	WV-061-004461-018	WELLS, ROBERT S	Northeast Natural Energy LLC	12.5% or Greater	1606	672
В	WV-061-004461-020	BREWER, PATRICI	Northeast Natural Energy LLC	12.5% or Greater	1617	776
В	WV-061-004461-021	LEWIS, JAMES	Northeast Natural Energy LLC	12.5% or Greater	1617	799
В	WV-061-004461-022	LASKODY, PAMELA	Northeast Natural Energy LLC	12.5% or Greater	1617	801
В	WV-061-004461-023	SCHEUCH, JENNIF	Northeast Natural Energy LLC	12.5% or Greater	1617	803
В	WV-061-004461-024	STATLER, GREGOR	Northeast Natural Energy LLC	12.5% or Greater	1620	429
В	WV-061-004461-025	STATLER, JAMES	Northeast Natural Energy LLC	12.5% or Greater	1620	431
В	WV-061-004461-026	STATLER, MICHEL	Northeast Natural Energy LLC	12.5% or Greater	1620	433
В	WV-061-004461-027	ST A TLER, RON ET	Northeast Natural Energy LLC	12.5% or Greater	1620	435
В	WV-061-004461-028	STATLER, MARY L	Northeast Natural Energy LLC	12.5% or Greater	1630	257
В	WV-061-004461-029	HOVATTER, LINDA	Northeast Natural Energy LLC	12.5% or Greater	1638	259
В	WV-061-004461-030	STATLER, KENNET	Northeast Natural Energy LLC	12.5% or Greater	1636	281
В	WV-061-004461-031	MORRIS, GENEVIE	Northeast Natural Energy LLC	12.5% or Greater	1643	533
В	WV-061-004461-032	SMITH, KATHLEEN	Northeast Natural Energy LLC	12.5% or Greater	1637	827
В	WV-061-004461-033	MCCONAHAY, KEIT	Northeast Natural Energy LLC	12.5% or Greater	1637	829
В	WV-061-004461-034	HOPPER, DANIELL	Northeast Natural Energy LLC	12.5% or Greater	1637	831
В	WV-061-004461-035	SAYLOR, DEBORA	Northeast Natural Energy LLC	12.5% or Greater	1637	833
В	WV-061-004461-036	PATTERSON, T ET	Northeast Natural Energy LLC	12.5% or Greater	1643	726
В	WV-061-004461-037	CURTIS, MARY	Northeast Natural Energy LLC	12.5% or Greater	1641	847
В	WV-061-004461-038	FLUHARTY, DIANN	Northeast Natural Energy LLC	12.5% or Greater	1638	524
В	WV-061-004461-039	REDMAN, MARY E	Northeast Natural Energy LLC	12.5% or Greater	1638	512
В	WV-061-004461-040	STATLER, RICHAR	Northeast Natural Energy LLC	12.5% or Greater	1640	581
В	WV-061-004461-041	STATLER, ROBERT	Northeast Natural Energy LLC	12.5% or Greater	1641	350
В	WV-061-004461-042	WALTERS, MARY	Northeast Natural Energy LLC	12.5% or Greater	1641	352
В	WV-061-004461-043	LORD, LISA ETV	Northeast Natural Energy LLC	12.5% or Greater	1642	368
В	WV-061-004461-044	SHAHAN, MICHAEL	Northeast Natural Energy LLC	12.5% or Greater	1642	370
В	WV-061-004461-045	PRICHARD, JOHN	Northeast Natural Energy LLC	12.5% or Greater	1643	535
В	WV-061-004461-046	WARMAN, SHIRLEY	Northeast Natural Energy LLC	12.5% or Greater	1643	447
В	WV-061-004461-047	MOONEY, NORMA E	Northeast Natural Energy LLC	12.5% or Greater	1643	449
В	WV-061-004461-048	WARMAN, WILLIAM	Northeast Natural Energy LLC	12.5% or Greater	1643	451
В	WV-061-004461-049	PRICHARD TRUST	Northeast Natural Energy LLC	12.5% or Greater	1643	100
В	WV-061-004461-050	KERNS, LINDA S	Northeast Natural Energy LLC	12.5% or Greater	1643	10
В	WV-061-004461-051	RUSSELL, REBECC	Northeast Natural Energy LLC	12.5% or Greater	1649	760
В	WV-061-004461-052	PAULY, PAULA ET	Northeast Natural Energy LLC	12.5% or Greater	1647	427
В	WV-061-004461-053	STATLER, HELEN	Northeast Natural Energy LLC	12.5% or Greater	1647	607
В	WV-061-004461-054	KELLEY, NANCY A	Northeast Natural Energy LLC	12.5% or Greater	1647	609
В	WV-061-004461-055	BRAND, HAZEL K	Northeast Natural Energy LLC	12.5% or Greater	1647	611
В	WV-061-004461-056	LEWIS, LORETTA	Northeast Natural Energy LLC	12.5% or Greater	1647	613
В	WV-061-004461-057	LEWIS, LISA K.	Northeast Natural Energy LLC	12.5% or Greater	1647	615
В	WV-061-004461-058	LEWIS, LENA F.	Northeast Natural Energy LLC	12.5% or Greater	1647	617
В	WV-061-004461-059	PHILLIPS, R ET	Northeast Natural Energy LLC	12.5% or Greater	1647	619
В	WV-061-004461-060	HOVATTER, SHARO	Northeast Natural Energy LLC	12.5% or Greater	1649	165
В	WV-061-004461-061	EVANS, PAMELA K	Northeast Natural Energy LLC	12.5% or Greater	1647	765
В	WV-061-004461-062	STATLER, PATRIC	Northeast Natural Energy LLC	12.5% or Greater	1648	237
В	WV-061-004461-063	STATLER, JAMES	Northeast Natural Energy LLC	12.5% or Greater	1648	239
В	WV-061-004461-064	MOREHEAD, LAURA	Northeast Natural Energy LLC	12.5% or Greater	1650	171
В	WV-061-004461-065	CZAKO, LENORA A	Northeast Natural Energy LLC	12.5% or Greater	1650	173
В	WV-061-004461-066	FOLKENS, DOUGLA	Northeast Natural Energy LLC	12.5% or Greater	1650	175
В	WV-061-004461-067	WILLIS, ROLLEY	Northeast Natural Energy LLC	12.5% or Greater	1651	139
В	WV-061-004461-068	MORRIS, BARBARA	Northeast Natural Energy LLC	12.5% or Greater	1650	179
В	WV-061-004461-069	VIETS, ELLEN C	Northeast Natural Energy LLC	12.5% or Greater	1650	181
В	WV-061-004461-070	VIETS, LLOYD O	Northeast Natural Energy LLC	12.5% or Greater	1650	183
В	WV-061-004461-071	DURBIN, WILDA J	Northeast Natural Energy LLC	12.5% or Greater	1653	171
В	WV-061-004461-072	MILLER, WILMA J	Northeast Natural Energy LLC	12.5% or Greater	1654	329
В	WV-061-004461-073	MAIN, GEORGE M	Northeast Natural Energy LLC	12.5% or Greater	1653	173
В	WV-061-004461-074	ZAPPI, ALICE M	Northeast Natural Energy LLC	12.5% or Greater	1653	175
В	WV-061-004461-075	BELL, BARBARA A	Northeast Natural Energy LLC	12.5% or Greater	1653	177
В	WV-061-004461-076	TEASDALE, KYLE	Northeast Natural Energy LLC	12.5% or Greater	1653	559
В	WV-061-004461-077	TEASDALE, DANYA	Northeast Natural Energy LLC	12.5% or Greater	1653	561
В	WV-061-004461-078	MAIN, KEANITH P	Northeast Natural Energy LLC	12.5% or Greater	1653	563
В	WV-061-004461-079	BRIGGS, HARRIET	Northeast Natural Energy LLC	12.5% or Greater	1654	331

4 7 0 6 1 0 1 8 4 3 Operators Well No. Lemley 5H

	WW-6A1		4/00101843	Operators We	104/00	
Tract	Lease Number	Grantor, Lessor, etc.	Grantee, Lessee, etc.	Royalty 05	/3Bdc#U	9 Page
В	WV-061-004461-080	EASTHAM, LINDA	Northeast Natural Energy LLC	12.5% or Greater	1655	607
В	WV-061-004461-081	KELLEY, PAUL R.	Northeast Natural Energy LLC	12.5% or Greater	1655	609
В	WV-061-004535-001	HALL, CHERYL L	Northeast Natural Energy LLC	12.5% or Greater	1591	509
В	WV-061-004535-002	HALL, LUCINDA	Northeast Natural Energy LLC	12.5% or Greater	1591	520
В	WV-061-004535-003	HALL, TAMARA L	Northeast Natural Energy LLC	12.5% or Greater	1591	513
В	WV-061-005201-001	STATLER, KIMBER	Northeast Natural Energy LLC	12.5% or Greater	1628	560
В	WV-061-005201-002	BOYCE, BEVERLY	Northeast Natural Energy LLC	12.5% or Greater	1628	562
В	WV-061-005201-003	ASH, SUSAN	Northeast Natural Energy LLC	12.5% or Greater	1628	564
В	WV-061-005201-004	STATLER, DEBORA	Northeast Natural Energy LLC	12.5% or Greater	1628	566
В	WV-061-005481-001	CNX GAS COMPANY	Northeast Natural Energy LLC	12.5% or Greater	1645	152
C	WV-061-003622-001	KRIER, MARGARET	Northeast Natural Energy LLC	12.5% or Greater	1539	195
C	WV-061-003622-002	SUSKIND, MARY	Northeast Natural Energy LLC	12.5% or Greater	1539	234
C	WV-061-003622-003	WRIGHT, DONALD	Northeast Natural Energy LLC	12.5% or Greater	1539	531
C	WV-061-004642-001	GOODEN, DORIS	Northeast Natural Energy LLC	12.5% or Greater	1600	310
C	WV-061-003582-006	WV MINERALS INC	Northeast Natural Energy LLC	12.5% or Greater	1564	709
D	WV-061-003860-001	SHUMAN, INC.	Northeast Natural Energy LLC	12.5% or Greater	1551	101
E	WV-061-002367-002	JONES, ROBERT H	Chesapeake Appalachia, L.L.C.	12.5% or Greater	1404	474
E	WV-061-002367-002	Chesapeake Appalachia, L.L.C.	Northeast Natural Energy LLC	12.5% or Greater	120	769
E	WV-061-002367-004	TRADER, FLORENC	Northeast Natural Energy LLC	12.5% or Greater	1510	68
E	WV-061-002367-005	TENNANT, ARIETT	Northeast Natural Energy LLC	12.5% or Greater	1511	554
E	WV-061-002367-005	STATLER, GARY D	Northeast Natural Energy LLC	12.5% or Greater	1576	640
E	WV-061-002367-007	STATLER, RONALD	Northeast Natural Energy LLC	12.5% or Greater	1512	535
E	WV-061-002367-007	ANASTASIADIS, M	Northeast Natural Energy LLC	12.5% or Greater	1516	150
E	WV-061-002367-008	HENDERSON, WAYN	Northeast Natural Energy LLC	12.5% or Greater	1512	69:
E	WV-061-002367-003	ZUCHINSKI, NORM	Northeast Natural Energy LLC	12.5% or Greater	1516	163
E	WV-061-002367-010	DEVINE, JOHN N	Northeast Natural Energy LLC	12.5% or Greater	1517	129
E	WV-061-002367-012	TENNANT, SHEILA	Northeast Natural Energy LLC	12.5% or Greater	1517	123
E	WV-061-002367-012	ARNETT, PAMELA	Northeast Natural Energy LLC	12.5% or Greater	1516	15
E	WV-061-002367-013	SHRIVER, JODIE	Northeast Natural Energy LLC	12.5% or Greater	1517	133
			Northeast Natural Energy LLC	12.5% or Greater	1517	11
E	WV-061-002367-015 WV-061-002367-016	BERRY, PRUDENCE		12.5% or Greater	1517	32
		O'LEARY, JESSIC	Northeast Natural Energy LLC		1517	10
E	WV-061-002367-017	VARNER, DONNA	Northeast Natural Energy LLC	12.5% or Greater 12.5% or Greater	1590	131
E	WV-061-002367-018	POLING, LOUISE	Northeast Natural Energy LLC	12.5% or Greater	1518	1
E	WV-061-002367-019	JOHNSON, LUCILL	Northeast Natural Energy LLC Northeast Natural Energy LLC		1520	327
E	WV-061-002367-020	FREEMAN, BRENDA		12.5% or Greater	1520	328
E	WV-061-002367-021	KOVALSKY, SHIRL	Northeast Natural Energy LLC	12.5% or Greater 12.5% or Greater	1517	808
E	WV-061-002367-022	KENYON, BARBARA	Northeast Natural Energy LLC			
E	WV-061-002367-023	HENDERSON, IERR	Northeast Natural Energy LLC	12.5% or Greater	1517	849
E	WV-061-002367-024	MCCORD, RONNIE	Northeast Natural Energy LLC	12,5% or Greater	1523	44
E	WV-061-002367-025	HOWARD, WILLA	Northeast Natural Energy LLC	12.5% or Greater	1523	799
E	WV-061-002367-026	MCCORD, LAWRENC	Northeast Natural Energy LLC	12.5% or Greater	1524	325
E	WV-061-002367-032	CORDER, DENNY R	Northeast Natural Energy LLC	12,5% or Greater	1532	71
E	WV-061-002367-033	TENNANT, CHARLE	Northeast Natural Energy LLC	12.5% or Greater	1532	568
E	WV-061-002367-036	CORDER, DANNY O	Northeast Natural Energy LLC	12.5% or Greater	1531	86
E	WV-061-002367-037	CORDER, DARRELL	Northeast Natural Energy LLC	12.5% or Greater	1533	11:
E	WV-061-002367-039	MYERS, DEBORAH	Northeast Natural Energy LLC	12.5% or Greater	1535	97
E	WV-061-002367-040	STATLER, CLAREN	Northeast Natural Energy LLC	12.5% or Greater	1535	113
E	WV-061-002367-041	CLEVENGER, DOUG	Northeast Natural Energy LLC	12.5% or Greater	1538	26.
E	WV-061-002367-042	SCHIMMEL, JACQU	Northeast Natural Energy LLC	12.5% or Greater	1535	708
E	WV-061-002367-043	EISEMAN, JILL	Northeast Natural Energy LLC	12.5% or Greater	1535	63
E	WV-061-002367-044	EDDY, KENNETH	Northeast Natural Energy LLC	12.5% or Greater	1538	44:
E	WV-061-002367-045	EDDY, KYLE	Northeast Natural Energy LLC	12.5% or Greater	1538	288
E	WV-061-002367-046	CLEVENGER, LUCA	Northeast Natural Energy LLC	12,5% or Greater	1539	524
E	WV-061-002367-047	FORTUNE DEVELOP	Northeast Natural Energy LLC	12.5% or Greater	1561	30.
E	WV-061-002367-048	HENDERSON, NELS	Northeast Natural Energy LLC	12.5% or Greater	1545	348
E	WV-061-002367-049	LORING, HOWARD	Northeast Natural Energy LLC	12.5% or Greater	1545	330
E	WV-061-002367-050	LEWIS, RACHEL	Northeast Natural Energy LLC	12.5% or Greater	1566	683
E	WV-061-002367-051	BRYAN, DIANA L	Northeast Natural Energy LLC	12.5% or Greater	1545	346
E	WV-061-002367-052	JACKSON, ALMA	Northeast Natural Energy LLC	12.5% or Greater	1541	823
E	WV-061-002367-053	WALLS, DEVON	Northeast Natural Energy LLC	12,5% or Greater	1564	337
E	WV-061-002367-054	MARIETTA, ANGEL	Northeast Natural Energy LLC	12.5% or Greater	1566	685
E	WV-061-002367-055	CARR, NANCY P.	Northeast Natural Energy LLC	12.5% or Greater	1545	472
E	WV-061-002367-056	CARR, TRAVIS S	Northeast Natural Energy LLC	12.5% or Greater	1547	844
E	WV-061-002367-057	JUDGE, TIFFANY	Northeast Natural Energy LLC	12.5% or Greater	1545	794
Ę.	WV-061-002367-058	RUSH, RICHARD W	Northeast Natural Energy LLC	12,5% or Greater	1545	786

4706101843 Operators Well No. Lemley 5H

A I	11	a.	٨	1

	WW-6A1		7/001010	Operators We		
Tract	Lease Number	Grantor, Lessor, etc.	Grantee, Lessee, etc.	Royalty U5	/3866#U	l 9 _{Page}
E	WV-061-002367-059	MOORE, AMBER G.	Northeast Natural Energy LLC	12.5% or Greater	1545	796
E	WV-061-002367-060	MCCARTNEY, ANNA	Northeast Natural Energy LLC	12.5% or Greater	1564	386
Е	WV-061-002367-061	VOITHOFER, PAUL	Northeast Natural Energy LLC	12.5% or Greater	1551	103
Е	WV-061-002367-062	WHITE, LINDA LO	Northeast Natural Energy LLC	12.5% or Greater	1551	97
E	WV-061-002367-063	WALLS, DENZIL M	Northeast Natural Energy LLC	12.5% or Greater	1566	71
Ë	WV-061-002367-064	WALLS, DONZEL B	Northeast Natural Energy LLC	12.5% or Greater	1566	73
E	WV-061-002367-065	BENSON, CHRISTI	Northeast Natural Energy LLC	12.5% or Greater	1566	81
Е	WV-061-002367-066	MCMAHON, MARGIE	Northeast Natural Energy LLC	12.5% or Greater	1566	63
Е	WV-061-002367-067	WALLS, DANIEL E	Northeast Natural Energy LLC	12.5% or Greater	1566	35
E	WV-061-002367-068	WALLS, DELMER J	Northeast Natural Energy LLC	12.5% or Greater	1566	17
E	WV-061-002367-069	MYERS, DAVID B	Northeast Natural Energy LLC	12.5% or Greater	1565	645
E	WV-061-002367-070	WALLS, ELIZABET	Northeast Natural Energy LLC	12.5% or Greater	1566	65
E	WV-061-002367-071	WALLS, TABITHA	Northeast Natural Energy LLC	12.5% or Greater	1565	278
E	WV-061-002367-072	MOORE, LINDA A.	Northeast Natural Energy LLC	12.5% or Greater	1588	357
Е	WV-061-002367-073	HUPP, SARA S	Northeast Natural Energy LLC	12.5% or Greater	1647	21
Е	WV-061-002367-074	HUPP, MOLLY H	Northeast Natural Energy LLC	12.5% or Greater	1647	442
E	WV-061-002367-075	STATLER, ROB ET	Northeast Natural Energy LLC	12.5% or Greater	1650	72
E	WV-061-002367-076	SCHEINHOLTZ, DA	Northeast Natural Energy LLC	12.5% or Greater	1650	74
E	WV-061-004461-001	HOVATTER, DENNI	Northeast Natural Energy LLC	12.5% or Greater	1586	444
E	WV-061-004461-002	WEST VIRGINIA U	Northeast Natural Energy LLC	12.5% or Greater	1586	556
E	WV-061-004461-003	KENYON, BARB ET	Northeast Natural Energy LLC	12.5% or Greater	1588	842
<u>E</u>	WV-061-004461-004	HENDERSON, ALLE	Northeast Natural Energy LLC	12.5% or Greater	1588	845
E	WV-061-004461-005	HENDERSON, JERR	Northeast Natural Energy LLC	12.5% or Greater	1588	848
E	WV-061-004461-006	FLETCHER, PATRI	Northeast Natural Energy LLC	12.5% or Greater	1589	9 12
E	WV-061-004461-007	SCHLEGEL, BONNI	Northeast Natural Energy LLC	12.5% or Greater	1589	15
E	WV-061-004461-008	ZICKEFOOSE, EDN	Northeast Natural Energy LLC	12.5% or Greater	1589 1589	18
E E	WV-061-004461-009 WV-061-004461-010	KOVALSKY, SHIRL	Northeast Natural Energy LLC	12.5% or Greater 12.5% or Greater	1589	21
E	WV-061-004461-011	FRYE, CATHY SWENK, SALLY JO	Northeast Natural Energy LLC Northeast Natural Energy LLC	12.5% or Greater	1605	102
E	WV-061-004461-012	SCHULTZ, GEORGE	Northeast Natural Energy LLC	12.5% or Greater	1605	105
E	WV-061-004461-013	RICKS, MARY E	Northeast Natural Energy LLC	12.5% or Greater	1606	649
E	WV-061-004461-014	LEKSELL, DEBORA	Northeast Natural Energy LLC	12.5% or Greater	1610	468
E	WV-061-004461-015	SCHULTZ, JEFFRE	Northeast Natural Energy LLC	12.5% or Greater	1606	653
Ē	WV-061-004461-016	WREN, SUZANNE	Northeast Natural Energy LLC	12.5% or Greater	1606	656
E	WV-061-004461-017	WELLS, STACEY	Northeast Natural Energy LLC	12.5% or Greater	1606	669
E	WV-061-004461-018	WELLS, ROBERT S	Northeast Natural Energy LLC	12.5% or Greater	1606	672
E	WV-061-004461-020	BREWER, PATRICI	Northeast Natural Energy LLC	12.5% or Greater	1617	776
E	WV-061-004461-021	LEWIS, JAMES	Northeast Natural Energy LLC	12.5% or Greater	1617	799
E	WV-061-004461-022	LASKODY, PAMELA	Northeast Natural Energy LLC	12.5% or Greater	1617	801
E	WV-061-004461-023	SCHEUCH, JENNIF	Northeast Natural Energy LLC	12.5% or Greater	1617	803
E	WV-061-004461-024	ST A TLER, GREGOR	Northeast Natural Energy LLC	12.5% or Greater	1620	429
E	WV-061-004461-025	STATLER, JAMES	Northeast Natural Energy LLC	12.5% or Greater	1620	431
Е	WV-061-004461-026	STATLER, MICHEL	Northeast Natural Energy LLC	12.5% or Greater	1620	433
E	WV-061-004461-027	STATLER, RON ET	Northeast Natural Energy LLC	12.5% or Greater	1620	435
E	WV-061-004461-028	STATLER, MARY L	Northeast Natural Energy LLC	12.5% or Greater	1630	257
Е	WV-061-004461-029	HOVATTER, LINDA	Northeast Natural Energy LLC	12.5% or Greater	1638	259
E	WV-061-004461-030	STATLER, KENNET	Northeast Natural Energy LLC	12.5% or Greater	1636	281
E	WV-061-004461-031	MORRIS, GENEVIE	Northeast Natural Energy LLC	12.5% or Greater	1643	533
E	WV-061-004461-032	SMITH, KATHLEEN	Northeast Natural Energy LLC	12.5% or Greater	1637	827
E	WV-061-004461-033	MCCONAHAY, KEIT	Northeast Natural Energy LLC	12.5% or Greater	1637	829
<u>E</u>	WV-061-004461-034	HOPPER, DANIELL	Northeast Natural Energy LLC	12.5% or Greater	1637	831
E	WV-061-004461-035	SAYLOR, DEBORA	Northeast Natural Energy LLC	12.5% or Greater	1637	833
E	WV-061-004461-036	PATTERSON, T ET	Northeast Natural Energy LLC	12.5% or Greater	1643	726
E	WV-061-004461-037	CURTIS, MARY	Northeast Natural Energy LLC	12.5% or Greater	1641	847
E	WV-061-004461-038	FLUHARTY, DIANN	Northeast Natural Energy LLC	12.5% or Greater	1638	524
E	WV-061-004461-039	REDMAN, MARY E	Northeast Natural Energy LLC	12.5% or Greater	1638	512
E	WV-061-004461-040	STATLER ROBERT	Northeast Natural Energy LLC	12.5% or Greater	1640	581
E	WV-061-004461-041	STATLER, ROBERT	Northeast Natural Energy LLC	12.5% or Greater	1641	350
E E	WV-061-004461-042	WALTERS, MARY	Northeast Natural Energy LLC	12.5% or Greater	1641	352
E	WV-061-004461-043 WV-061-004461-044	LORD, LISA ETV	Northeast Natural Energy LLC	12.5% or Greater	1642	368
E	WV-061-004461-044	SHAHAN, MICHAEL PRICHARD, JOHN	Northeast Natural Energy LLC	12.5% or Greater	1642	370
E	WV-061-004461-046	WARMAN, SHIRLEY	Northeast Natural Energy LLC	12.5% or Greater	1643	535
E	WV-061-004461-047	MOONEY, NORMA E	Northeast Natural Energy LLC Northeast Natural Energy LLC	12.5% or Greater 12.5% or Greater	1643 1643	447 449
E	WV-061-004461-048	WARMAN, WILLIAM	Northeast Natural Energy LLC Northeast Natural Energy LLC	12.5% or Greater	1643	451
·			I THE THOUGHT ENGINE LEC	12.370 OF GTEGLEF	±0+3	T.J.1

4706101843 Operators Well No. Lemley 5H

	WW-6A1		47001010	Operators w	10 1 100	1
Tract	Lease Number	Grantor, Lessor, etc.	Grantee, Lessee, etc.	Royalty U5	/3866ZU	19 _{Page}
E	WV-061-004461-049	PRICHARD TRUST	Northeast Natural Energy LLC	12.5% or Greater	1643	100
E	WV-061-004461-050	KERNS, LINDA S	Northeast Natural Energy LLC	12.5% or Greater	1643	10
E	WV-061-004461-051	RUSSELL, REBECC	Northeast Natural Energy LLC	12.5% or Greater	1649	760
E	WV-061-004461-052	PAULY, PAULA ET	Northeast Natural Energy LLC	12.5% or Greater	1647	427
E	WV-061-004461-053	STATLER, HELEN	Northeast Natural Energy LLC	12.5% or Greater	1647	607
E	WV-061-004461-054	KELLEY, NANCY A	Northeast Natural Energy LLC	12.5% or Greater	1647	609
E	WV-061-004461-055	BRAND, HAZEL K	Northeast Natural Energy LLC	12.5% or Greater	1647	611
E	WV-061-004461-056	LEWIS, LORETTA	Northeast Natural Energy LLC	12,5% or Greater	1647	613
E.	WV-061-004461-057	LEWIS, LISA K.	Northeast Natural Energy LLC	12.5% or Greater	1647	615
E	WV-061-004461-058	LEWIS, LENA F.	Northeast Natural Energy LLC	12.5% or Greater	1647	617
E	WV-061-004461-059	PHILLIPS, R ET	Northeast Natural Energy LLC	12,5% or Greater	1647	619
E	WV-061-004461-060	HOVATTER, SHARO	Northeast Natural Energy LLC	12.5% or Greater	1649	165
E	WV-061-004461-061	EVANS, PAMELA K	Northeast Natural Energy LLC	12.5% or Greater	1647	765
E	WV-061-004461-062	STATLER, PATRIC	Northeast Natural Energy LLC	12.5% or Greater	1648	237
E	WV-061-004461-063	STATLER, JAMES	Northeast Natural Energy LLC	12.5% or Greater	1648	239
E	WV-061-004461-064	MOREHEAD, LAURA	Northeast Natural Energy LLC	12.5% or Greater	1650	171
Ē	WV-061-004461-065	CZAKO, LENORA A	Northeast Natural Energy LLC	12.5% or Greater	1650	173
Ē	WV-061-004461-066	FOLKENS, DOUGLA	Northeast Natural Energy LLC	12.5% or Greater	1650	175
E	WV-061-004461-067	WILLIS, ROLLEY		12.5% or Greater	1651	139
-			Northeast Natural Energy LLC			
E	WV-061-004461-068	MORRIS, BARBARA	Northeast Natural Energy LLC	12.5% or Greater	1650	179
E	WV-061-004461-069	VIETS, ELLEN C	Northeast Natural Energy LLC	12.5% or Greater	1650	181
E	WV-061-004461-070	VIETS, LLOYD O	Northeast Natural Energy LLC	12.5% or Greater	1650	183
E	WV-061-004461-071	DURBIN, WILDA I	Northeast Natural Energy LLC	12.5% or Greater	1653	171
E	WV-061-004461-072	MILLER, WILMA I	Northeast Natural Energy LLC	12.5% or Greater	1654	329
E	WV-061-004461-073	MAIN, GEORGE M	Northeast Natural Energy LLC	12.5% or Greater	1653	173
E	WV-061-004461-074	ZAPPI, ALICE M	Northeast Natural Energy LLC	12.5% or Greater	1653	175
E	WV-061-004461-075	BELL, BARBARA A	Northeast Natural Energy LLC	12.5% or Greater	1653	177
E	WV-061-004461-076	TEASDALE, KYLE	Northeast Natural Energy LLC	12.5% or Greater	1653	559
E	WV-061-004461-077	TEASDALE, DANYA	Northeast Natural Energy LLC	12.5% or Greater	1653	561
E	WV-061-004461-078	MAIN, KEANITH P	Northeast Natural Energy LLC	12.5% or Greater	1653	563
E	WV-061-004461-079	BRIGGS, HARRIET	Northeast Natural Energy LLC	12.5% or Greater	1654	331
E	WV-061-004461-080	EASTHAM, LINDA	Northeast Natural Energy LLC	12.5% or Greater	1655	607
E	WV-061-004461-081	KELLEY, PAUL R.	Northeast Natural Energy LLC	12,5% or Greater	1655	609
E	WV-061-004535-001	HALL, CHERYL L	Northeast Natural Energy LLC	12,5% or Greater	1591	509
E	WV-061-004535-002	HALL, LUCINDA	Northeast Natural Energy LLC	12.5% or Greater	1591	520
E	WV-061-004535-003	HALL, TAMARA L	Northeast Natural Energy LLC	12.5% or Greater	1591	513
F	WV-061-003763-001	BAUGHMAN, MARCE	Northeast Natural Energy LLC	12,5% or Greater	1545	466
F	WV-061-003763-003	STATLER, PATRIC	Northeast Natural Energy LLC	12.5% or Greater	1564	617
F	WV-061-003763-004	JOHNSON, PHYLLI	Northeast Natural Energy LLC	12.5% or Greater	1545	792
F	WV-061-003763-005	BRUNETT-SANDRID	Northeast Natural Energy LLC	12.5% or Greater	1566	747
F	WV-061-003763-006	KENNEDY, ANNA J	Northeast Natural Energy LLC	12.5% or Greater	1566	673
F	WV-061-003763-007	STOKES, NANCY	Northeast Natural Energy LLC	12.5% or Greater	1566	675
F	WV-061-003763-008	JOHNSON, ZOA R	Northeast Natural Energy LLC	12.5% or Greater	1565	426
F	WV-061-003763-009	JOHNSON, MELVIN	Northeast Natural Energy LLC	12.5% or Greater	1564	535
F	WV-061-003763-010	MCCARTY FAMILY	Northeast Natural Energy LLC	12.5% or Greater	1566	671
F	WV-061-003763-011	SHIPLEY, STEPH	Northeast Natural Energy LLC	12.5% or Greater	1564	713
F	WV-061-003763-012	AMMONS, BUDDY B	Northeast Natural Energy LLC	12.5% or Greater	1565	659
F	WV-061-003763-013	MOORE, CARL W.	Northeast Natural Energy LLC	12.5% or Greater	1565	661
F	WV-061-003763-014	HUGGINS, ROSE M	Northeast Natural Energy LLC	12.5% or Greater	1565	669
F	WV-061-003763-015	AMMONS, DELBERT	Northeast Natural Energy LLC	12.5% or Greater	1564	711
F	WV-061-003763-016	STEWART, PAULT	Northeast Natural Energy LLC	12.5% or Greater	1562	209
F	WV-061-003763-017	STEWART, EARL W	Northeast Natural Energy LLC	12.5% or Greater	1562	207
F	WV-061-003763-018	ARMSTRONG, JAME	Northeast Natural Energy LLC	12.5% or Greater	1568	71
- Æ -	WV-061-003763-019	AMMONS, RONALD	Northeast Natural Energy LLC	12.5% or Greater	1568	65
F	WV-061-003763-020	BROMHAL, BEVERL	Northeast Natural Energy LLC	12.5% or Greater	1568	97
F	WV-061-003763-021	JOHNSON, MARY L	Northeast Natural Energy LLC	12.5% or Greater	1568	20
F	WV-061-003763-022	HALL, MELVIN G.	Northeast Natural Energy LLC	12.5% or Greater	1565	299
F	WV-061-003763-023	CALTRIDER, ROSE	Northeast Natural Energy LLC	12.5% or Greater	1568	63
F	WV-061-003763-024	DARRAH, DEBBIE	Northeast Natural Energy LLC	12.5% or Greater	1568	67
F	WV-061-003763-025	HALL, DAVID JAR	Northeast Natural Energy LLC	12.5% or Greater	1568	73
F	WV-061-003763-026	JOHNSON, JAMES	Northeast Natural Energy LLC	12.5% or Greater	1568	69
F	WV-061-003763-027	JOHNSON, JOHN R	Northeast Natural Energy LLC	12.5% or Greater	1568	89
F	WV-061-003763-028	JOHNSON, JACK J	Northeast Natural Energy LLC	12.5% or Greater	1566	204
F	WV-061-003763-029	STEWART, GRANT	Northeast Natural Energy LLC	12.5% or Greater	1566	519
F	WV-061-003763-030	GASKILL, PAULIN	Northeast Natural Energy LLC	12.5% or Greater	1566	521
			10.01	LACOUTE TO THE STEEL		

4706101843

Operators Well No. Lemley 5H WW-6A1 Royalty U5/380040 9 Page Grantor, Lessor, etc. Grantee, Lessee, etc. Lease Number Tract 649 12.5% or Greater 1565 Northeast Natural Energy LLC WV-061-003763-031 TENNANT, ARIETT F 75 12.5% or Greater 1568 STATLER, RONALD Northeast Natural Energy LLC F WV-061-003763-032 Northeast Natural Energy LLC 12.5% or Greater 1564 384 STATLER, GARY D F WV-061-003763-033 12.5% or Greater 1600 161 HALL, BETTY K Northeast Natural Energy LLC F WV-061-003763-034 735 1601 SPITZNOGLGE, ALI Northeast Natural Energy LLC 12.5% or Greater F WV-061-003763-035 Northeast Natural Energy LLC 12.5% or Greater 1611 3 F WV-061-003763-036 DEMOSS, GARY L. ATKINS, GREGORY Northeast Natural Energy LLC 12.5% or Greater 1611 5 F WV-061-003763-037 12.5% or Greater 1611 7 WILLARD, WANDA Northeast Natural Energy LLC F WV-061-003763-038 9 12.5% or Greater 1611 BATSON, JACKIE Northeast Natural Energy LLC F WV-061-003763-039 Northeast Natural Energy LLC 12.5% or Greater 1611 11 WV-061-003763-040 BRIGGS, KENNETH F Northeast Natural Energy LLC 12.5% or Greater 1611 656 VARNER, DONNA F WV-061-003763-041 12.5% or Greater 1611 658 F WV-061-003763-042 RUSSELL, TERESA Northeast Natural Energy LLC 1612 254 F WV-061-003763-043 BREWER, RUBY Northeast Natural Energy LLC 12.5% or Greater Northeast Natural Energy LLC 12.5% or Greater 1614 526 F WV-061-003763-044 HEDE, WALTER F HEDE, STEVE Northeast Natural Energy LLC 12.5% or Greater 1616 363 WV-061-003763-045 ANTOL, JANET 12.5% or Greater 1615 763 F WV-061-003763-046 Northeast Natural Energy LLC 1628 325 F WV-061-003763-047 WELLS, ALDA KAT Northeast Natural Energy LLC 12.5% or Greater Northeast Natural Energy LLC 12.5% or Greater 1629 122 F WV-061-003763-048 WELLS, WILDA V. Northeast Natural Energy LLC 12.5% or Greater 1634 393 F WV-061-003763-049 COLEMAN, BETH A 12.5% or Greater 1634 396 F WV-061-003763-050 SPENCER, CORDEL Northeast Natural Energy LLC 1634 399 F WV-061-003763-051 COLLINS, VANESS Northeast Natural Energy LLC 12.5% or Greater F WV-061-003763-052 PRICE, CHAD E Northeast Natural Energy LLC 12.5% or Greater 1634 404 F WV-061-003763-053 CRAMER, MELISSA Northeast Natural Energy LLC 12.5% or Greater 1634 407 F WV-061-003763-054 RAY, MICHAEL Northeast Natural Energy LLC 12.5% or Greater 1634 410 F WV-061-003763-055 HEDE, ROBERT Northeast Natural Energy LLC 12.5% or Greater 1634 413 F WV-061-003763-056 TALBOT, BYRON J Northeast Natural Energy LLC 12.5% or Greater 1634 419 F WV-061-003763-057 TALBOT, DWIGHT Northeast Natural Energy LLC 12.5% or Greater 1634 429 WV-061-003763-058 WELLS, MARSHALL Northeast Natural Energy LLC 12.5% or Greater 1638 198 F F WV-061-003763-059 SULLIVAN, OLIVI Northeast Natural Energy LLC 12.5% or Greater 1643 790 F WV-061-003763-060 FOURNET, LELIA Northeast Natural Energy LLC 12.5% or Greater 1643 792 F WV-061-003763-061 WELLS, DAVID LE Northeast Natural Energy LLC 12.5% or Greater 135 639 F WV-061-003763-062 ADAMS, MELANIE Northeast Natural Energy LLC 12.5% or Greater 135 643 F WV-061-003763-063 **BRYAN COLLEGE** Northeast Natural Energy LLC 12.5% or Greater 135 647 F WV-061-003763-064 WELLS, ADRIAN Northeast Natural Energy LLC 12.5% or Greater 135 651 F WV-061-004453-001 STONE, LUCINDA Northeast Natural Energy LLC 12.5% or Greater 1584 817 WV-061-004453-002 F KELSEY, SHERRY Northeast Natural Energy LLC 1584 819 12.5% or Greater F WV-061-004453-003 KELSEY, KENNETH Northeast Natural Energy LLC 12.5% or Greater 1584 821 F WV-061-004453-004 BINNEY, ERIN Northeast Natural Energy LLC 12.5% or Greater 1586 552 F WV-061-004453-005 BINNEY, GAYLE Northeast Natural Energy LLC 12.5% or Greater 1586 554 F WV-061-004453-006 BINNEY, KYLE Northeast Natural Energy LLC 12.5% or Greater 1591 270 F WV-061-004927-001 BOYCE, WILLIAM Northeast Natural Energy LLC 12.5% or Greater 1613 306 F WV-061-004927-002 WALKER, STEPHAN Northeast Natural Energy LLC 12.5% or Greater 1614 49 Northeast Natural Energy LLC F WV-061-004927-003 AMMONS, DONALD 12.5% or Greater 1621 252 795 F WV-061-004927-004 MOORE, WORLEY D Northeast Natural Energy LLC 12.5% or Greater 1622 F WV-061-004950-001 TENNANT, ELIZA Northeast Natural Energy LLC 12.5% or Greater 1614 587 F WV-061-004950-002 STEWART, CARL W Northeast Natural Energy LLC 12.5% or Greater 1618 715 F WV-061-004957-001 WEST, RICHARD E Northeast Natural Energy LLC 12.5% or Greater 1614 633 F WV-061-004957-002 JOHNSON, NANCY 374 Northeast Natural Energy LLC 12.5% or Greater 1618 F WV-061-004957-003 STEWART, STEVEN Northeast Natural Energy LLC 12.5% or Greater 1649 282 F WV-061-005131-001 GANTT, LOU Northeast Natural Energy LLC 12.5% or Greater 1618 759 WV-061-003316-000

JOSEPH MCDERMOTT

CHARTIERS OIL CO.

TENNANT, OSCIE M.

MOORE, DANIEL

G

H

WV-061-004059-000

RECEIVED Office of Oil and Gas

Leasehold Chain

Leasehold Chain

12.5% or Greater

12.5% or Greater

APR 3 0 2019

WV Department of Environmental Protection

Grantor, Lessor, etc.	Grantee, Lessee, etc.	Book Type Book No. Page No.	Book No.	Page No.
Daniel Moore	Chartiers Oil Co.	Deed	52	24
Chartiers Oil Co.	Monongahela Nat. Gas Co.	Deed	110	394
Monongahela Nat. Gas Co.	Pittsburgh and WV Gas Co.	Deed	138	131
Pittsburgh and WV Gas Co.	William J. Snider	Deed	201	390
William J. Snider	Moore-Tex Oil Co.	Deed	201	406
Moore-Tex Oil Co.	J. H. McDermott Oil Co.	Deed	202	39
J. H. McDermott Oil Co. by Trustee	Consolidation Oil and Gas Co.	Deed	217	324
Consolidation Oil and Gas Co.	Dunn-Mar Oil and Gas Co.	Deed	327	341
Dunn-Mar Oil and Gas Co.	Alco Oil Co.	Deed	837	658
Alco Oil Co.	Greenridge Oil Co.	Assignment	12	651
Greenridge Oil Co.	Noumenon Corp.	Assignment	23	530
Noumenon Corp.	Mark Eddy et al	Assignment	24	85
Mark Eddy et al	Northeast Natural Energy, LLC	Assignment	128	т



47061005/31/2019

Grantor, Lessor, etc.	Grantee, Lessee, etc.	Book Type	Book No. Page No.	Page No.
Oscie M. Tennant by Sp. Comm.	Joseph H. McDermott	Deed	11	451
Joseph H. McDermott	Hope Nat. Gas Co.	Deed	136	338
Joseph H. McDermott	Hope Nat. Gas Co.	Deed	141	119
Hope Nat. Gas Co.	CNG Producing Co.	Assignment	46	626
CNG Producing Co. http://apps.sc	WV Sec. of S Merger/Na Dominion Exploration & Production Co. Change http://apps.sos.wv.gov/business/corporations/organization.aspx?org=6055	WV Sec. of State Merger/Name Change .aspx?org=6055	See WV Sec. of State Website (Link Below)	c. of State ink Below)
Dominion Exploration & Production Co. Antero Resources Appalachian Corp.	Antero Resources Appalachian Corp. Northeast Natural Energy, LLC	Assignment Assignment	102 122	797 56





April 17, 2019

WV Department of Environmental Protection Office of Oil and Gas Management 601 57th Street SE Charleston, WV 25304

Re: Lemley North (1H, 3H, 5H, 7H, and 9H)

Dear Permit Reviewer:

Please be advised that Northeast Natural Energy LLC has the right to drill, extract, and produce the minerals beneath the roads identified as Long Drain Road (22) and Jakes Run Road (29) on the enclosed survey plats.

Sincerely,

Christa A. Dotson

Supervisor - Land Operations Development

Enclosure

Office of Oil and Gas

APR 3 0 2019

Environmental Protection

Date of Notice Certification: 04/17/2019

4706101843

API No. 47-

STATE OF WEST VIRGINIA DEPARTMENT OF ENVIRONMENTAL PROTECTION, OFFICE OF OIL AND GAS NOTICE CERTIFICATION

)perator's Wel	
		1	Well Pad Name	e: _ Lemley
lotice has l	oeen given:	3.30.		War State of the S
ursuant to th	e provisions in West Virginia Code §	\$ 22-6A, the Operator has provi	ded the required	d parties with the Notice Forms lis
	tract of land as follows:			was
ate:	West Virginia		The state of the s	982,0
ounty:	Monongalia			1580.2
istrict:	Clay	Public Road Acces		e Route 22
uadrangle:	Blacksville, WV	Generally used far	m name: Lem	ley:
atershed:	Dunkard Creek			
has provide formation re- giving the quirements irginia Code this article	West Virginia Code § 22-6A-7(b), the secretary, shall be verified and set the owners of the surface described and the owners of the surface described and the owner notice of entry to surface owner n	hall contain the following infor bed in subdivisions (1), (2) an ection sixteen of this article; (ii) arvey pursuant to subsection (a of this article were waived in vender proof of and certify to the ott.	mation: (14) A d (4), subsection that the require), section ten oviting by the secretary that	certification from the operator that on (b), section ten of this article, ment was deemed satisfied as a rest of this article six-a; or (iii) the no surface owner; and Pursuant to Withe notice requirements of section certion
PLEASE CHI	CK ALL THAT APPLY			OOG OFFICE USE ONLY
l. No	TICE OF SEISMIC ACTIVITY OF	NOTICE NOT REQUIRE SEISMIC ACTIVITY WAS		L RECEITED!
		Charleston A. L. C.	CONDUCTED	NOT REQUIRED
2, NO	TICE OF ENTRY FOR PLAT SURV			1,01122000
	FICE OF ENTRY FOR PLAT SURV		Y WAS COND ED BECAUSE	UCTED ☐ RECEIVED
		YEY of ☐ NO PLAT SURVE ☐ NOTICE NOT REQUIRE NOTICE OF ENTRY FOR PI	Y WAS COND ED BECAUSE LAT SURVEY	UCTED RECEIVED RECEIVED/ NOT REQUIRED
■ 32 NO		FY or □ NO PLAT SURVE □ NOTICE NOT REQUIRE NOTICE OF ENTRY FOR PI WAS CONDUCTED OF □ WRITTEN WAIVER B	Y WAS COND ED BECAUSE LAT SURVEY	UCTED RECEIVED RECEIVED/ NOT REQUIRED
■ 3. NO	FICE OF INTENT TO DRILL or	FY or □ NO PLAT SURVE □ NOTICE NOT REQUIRE NOTICE OF ENTRY FOR PI WAS CONDUCTED OF □ WRITTEN WAIVER B	Y WAS COND ED BECAUSE LAT SURVEY	UCTED RECEIVED RECEIVED NOT REQUIRED OWNER

The Operator shall attach to this Notice Certification Form all Notice Forms and Certifications of Notice that have been provided to the required parties and/or any associated written waivers. For the Public Notice, the operator shall attach a copy of the Class II Legal Advertisement with publication date verification or the associated Affidavit of Publication. The attached Notice Forms and Certifications of Notice shall serve as proof that the required parties have been noticed as required under West Virginia Code § 22-6A. Pursuant to West Virginia Code § 22-6A-11(b), the Certification of Notice to the person may be made by affidavit of personal services the return receipt card or other postal receipt for certified mailing.

APR 3 0 2019

WV Department of Environmental Protection

Certification of Notice is hereby given:

OFFICIAL SEAL
NOTARYTSHMLPUBLIC
STATE OF WEST VIRGINIA
Kristen Brooks
Northeast Natural Energy LLC
48 Donley St., Suite 601
Morgantown, WV 26501
My Commission Expires Aug. 10. 2023

THEREFORE, I , have read and understand the notice requirements within West Virginia Code § 22-6A. I certify that as required under West Virginia Code § 22-6A, I have served the attached copies of the Notice Forms, identified above, to the required parties through personal service, by registered mail or by any method of delivery that requires a receipt or signature confirmation. I certify under penalty of law that I have personally examined and am familiar with the information submitted in this Notice Certification and all attachments, and that based on my inquiry of those individuals immediately responsible for obtaining the information, I believe that the information is true, accurate and complete. I am aware that there are significant penalties for submitting false information, including the possibility of fine and imprisonment.

Well Operator: Northeast Natural Energy LLC Address: 707 Virginia St. E, Suite 1200 Hollie Medley By: Charleston, WV 25301 Its: Facsimile: 304-241-5972 Regulatory Manager

Email: Telephone: 304-212-0422 hmedley@nne-llc.com

Subscribed and sworn before me this 23 day of April, 2019.

Notary Public

My Commission Expires

Oil and Gas Privacy Notice:

The Office of Oil and Gas processes your personal information, such as name, address and telephone number, as part of our regulatory duties. Your personal information may be disclosed to other State agencies or third parties in the normal course of business or as needed to comply with statutory or regulatory requirements, including Freedom of Information Act requests. Our office will appropriately secure your personal information. If you have any questions about our use or your personal information, please contact DEP's Chief Privacy Officer at depprivacyofficer@wv.gov.

API NO. 4**A 7 0 6 0 5 /9 1 /2 8 4 3** OPERATOR WELL NO. ^{5H} Well Pad Name: Lemley

STATE OF WEST VIRGINIA DEPARTMENT OF ENVIRONMENTAL PROTECTION, OFFICE OF OIL AND GAS NOTICE OF APPLICATION

Noti	ce Time Requirement: notice shall be provided	no later than	the filing	date of permit applic	ation.	
	of Notice: 4/17/2019 Date Permit Application ce of:	Filed: 4/29/20	119			
V	PERMIT FOR ANY WELL WORK CONSTRUCT CONSTRUCT			OR THE NDMENT OR PIT		
Deliv	very method pursuant to West Virginia Code	§ 22-6A-10(b)			
	PERSONAL			LIVERY THAT REQU NATURE CONFIRM		
regis: sedin the si sedin the s	icate of approval for the construction of an impourtered mail or by any method of delivery that requirement control plan required by section seven of this a arface of the tract on which the well is or is proposed to gas leasehold being developed by the proposed with the erosion and sediment control plan submittor or lessee, in the event the tract of land on which coal seams; (4) The owners of record of the surface work, if the surface tract is to be used for the places undment or pit as described in section nine of this a water well, spring or water supply source located de water for consumption by humans or domestic a seed well work activity is to take place. (c)(1) If most of the sheriff required to be maintained pursuant sion of this article to the contrary, notice to a lien by R. § 35-8-5.7.a requires, in part, that the operator purveyor or surface owner subject to notice and we application Notice WSSP Notice E&S PRFACE OWNER(s) (Clarence W. Jr. & Charlotte E. Lemley)	es a receipt or article, and the ed to be locate well work, if the nitted pursuant in the well prope tract or tract ment, construct article; (5) An within one than imals; and (6) ore than three to the applicant it to section eignolder is not no shall also protected as a lan Notice	signature well plated; (2) The surface to subsect to su	confirmation, copies of to each of the following cowners of record of the tract is to be used for rottion (c), section seven of edrilled is located [sic] g the oil and gas leasend regement, alteration, reparation or water purveyor hundred feet of the certator of any natural gas common or other co-ow the documents required one, chapter eleven-a of andowner, unless the lie fell Site Safety Plan ("Win section 15 of this rule)	the application, a persons: (1) The surface tract or lands or other lands of this article; (3) is known to be abld being develouir, removal or ar who is known there of the well storage field with the storage field with the storage of interests lapon the person of this code. (2) I am holder is the lay SSP") to the surface.	the erosion and the owners of record of tracts overlying the d disturbance as) The coal owner, underlain by one or uped by the proposed bandonment of any to the applicant to pad which is used to thin which the described in n described in the Notwithstanding any landowner. W. Va.
	ess: 239 Lemley Hollow			1000 Consol Energy Drive		
Nam	Core, WV 26529	_	1 COAT (Canonsburg, PA 15317 OPERATOR		_
	ess:	_	-	———		
		I	Address:			_
☑SU Nam	RFACE OWNER(s) (Road and/or Other Disturb		Z SI IDEA	CE OWNER OF WAT	ED WELL	
	e: Donald Stull et al ess: 162 Stull Hollow Road			WATER PURVEYOR		
	Core, WV 26541	1	Name:	William D. Statler		
Nam	e:	A	Address:	578 Long Drain Rd.		<u> </u>
Addr	ess:	=	T ODED 4	Core, WV 26529 TOR OF ANY NATU	DAT CAR OTTO	DACE EIELD
n SU	RFACE OWNER(s) (Impoundments or Pits)	_				
	e:		Address:			Offic RECT.
Addr	ess:	_				O OF TIVEN
	<u> </u>	*	Please at	tach additional forms is	f necessary	APR 3 0 2019
						W Department of Protection

4706101843 API NO. 47- - 05/31/2019

OPERATOR WELL NO. 5H
Well Pad Name: Lemley

Notice is hereby given:

Pursuant to West Virginia Code § 22-6A-10(b), notice is hereby given that the undersigned well operator has applied for a permit for well work or for a certificate of approval for the construction of an impoundment or pit.

This Notice Shall Include:

Pursuant to W. Va. Code § 22-6A-10(b), this notice shall include: (1) copies of the application; (2) the erosion and sediment control plan required by section seven of this article; and (3) the well plat.

Pursuant to W. Va. Code § 22-6A-10(f), this notice shall include: (1) a statement of the time limits for filing written comments; (2) who may file written comments; (3) the name and address of the secretary for the purpose of filing the comments and obtaining additional information; and (4) a statement that the persons may request, at the time of submitting written comments, notice of the permit decision and a list of persons qualified to test water.

Pursuant to W. Va. Code R. § 35-8-5.7.a, the operator shall provide the Well Site Safety Plan to the surface owner and any water purveyor or surface owner subject to notice and water testing as provided in section 15 of this rule.

Pursuant to W. Va. Code R. § 35-8-15.2.c, this notice shall: (1) contain a statement of the surface owner's and water purveyor's right to request sampling and analysis; (2) advise the surface owner and water purveyor of the rebuttable presumption for contamination or deprivation of a fresh water source or supply; advise the surface owner and water purveyor that refusal to allow the operator to conduct a pre-drilling water well test constitutes a method to rebut the presumption of liability; (3) advise the surface owner and water purveyor of his or her independent right to sample and analyze any water supply at his or her own expense; advise the surface owner and water purveyor whether or not the operator will utilize an independent laboratory to analyze any sample; and (4) advise the surface owner and or water purveyor that he or she can obtain from the Chief a list of water testing laboratories in the subject area capable of and qualified to test water supplies in accordance with standard acceptable methods.

Additional information related to horizontal drilling may be obtained from the Secretary, at the WV Department of Environmental Protection headquarters, located at 601 57th Street, SE, Charleston, WV 25304 (304-926-0450) or by visiting www.dep.wv.gov/oil-and-gas/pages/default.aspx.

Well Location Restrictions

Pursuant to W. Va. Code § 22-6A-12, Wells may not be drilled within two hundred fifty feet measured horizontally from any existing water well or developed spring used for human or domestic animal consumption. The center of well pads may not be located within six hundred twenty-five feet of an occupied dwelling structure, or a building two thousand five hundred square feet or larger used to house or shelter dairy cattle or poultry husbandry. This limitation is applicable to those wells, developed springs, dwellings or agricultural buildings that existed on the date a notice to the surface owner of planned entry for surveying or staking as provided in section ten of this article or a notice of intent to drill a horizontal well as provided in subsection (b), section sixteen of this article was provided, whichever occurs first, and to any dwelling under construction prior to that date. This limitation may be waived by written consent of the surface owner transmitted to the department and recorded in the real property records maintained by the clerk of the county commission for the county in which such property is located. Furthermore, the well operator may be granted a variance by the secretary from these distance restrictions upon submission of a plan which identifies the sufficient measures, facilities or practices to be employed during well site construction, drilling and operations. The variance, if granted, shall include terms and conditions the department requires to ensure the safety and protection of affected persons and property. The terms and conditions may include insurance, bonding and indemnification, as well as technical requirements. (b) No well pad may be prepared or well drilled within one hundred feet measured horizontally from any perennial stream, natural or artificial lake, pond or reservoir, or a wetland, or within three hundred feet of a naturally reproducing trout stream. No well pad may be located within one thousand feet of a surface or ground water intake of a public water supply. The distance from the public water supply as identified by the department shall be measured as follows: (1) For a surface water intake on a lake or reservoir, the distance shall be measured from the boundary of the lake or reservoir. (2) For a surface water intake on a flowing stream, the distance shall be measured from a semicircular radius extending upstream of the surface water intake. (3) For a groundwater source, the distance shall be measured from the wellhead or spring. The department may, in its discretion, waive these distance restrictions upon submission of a plan identifying sufficient measures, facilities or practices to be employed during well site construction, drilling and operations to protect the waters of the state. A waiver, if granted, shall impose any permit conditions as the secretary considers necessary, (c) Notwithstanding the foregoing provisions of this section, nothing contained in this section prevents an operator from conducting the activities permitted or authorized by a Clean Water Act Section 404 permit or other approval from the United States Army Corps of Engineers within any waters of the state or within the restricted areas referenced in this section. (d) The well location restrictions set forth in this section shall not apply to any well on a multiple well pad if at least one of the wells was permitted prior to the effective date of this article, (e) The secretary shall, by December 31, 2012, report to the Legislature on the noise, light, dust and volatile organic compounds generated by the drilling of horizontal wells as they relate to the well location restrictions regarding occupied dwelling structures pursuant to this section. Upon a finding, if any, by the secretary that the well location restrictions regarding occupied dwelling structures are inadequate or otherwise require alteration to address the items

4706101843
API NO. 47-___-05/31/2019
OPERATOR WELL NO. 5H_____
Well Pad Name: Lemley

examined in the study required by this subsection, the secretary shall have the authority to propose for promulgation legislative rules establishing guidelines and procedures regarding reasonable levels of noise, light, dust and volatile organic compounds relating to drilling horizontal wells, including reasonable means of mitigating such factors, if necessary.

Water Well Testing:

Pursuant to West Virginia Code § 22-6A-10(d), notification shall be made, with respect to surface landowners identified in subsection (b) or water purveyors identified in subdivision (5), subsection (b) of this section, of the opportunity for testing their water well. The operator shall provide an analysis to such surface landowner or water purveyor at their request.

Water Testing Laboratories:

Pursuant to West Virginia Code § 22-6A-10(i), persons entitled to notice pursuant to subsection (b) of this section may contact the department to ascertain the names and locations of water testing laboratories in the subject area capable and qualified to test water supplies in accordance with standard accepted methods. In compiling that list of names the department shall consult with the state Bureau for Public Health and local health departments. A surface owner and water purveyor has an independent right to sample and analyze any water supply at his or her own expense. The laboratory utilized by the operator shall be approved by the agency as being certified and capable of performing sample analyses in accordance with this section.

Rebuttable Presumption for Contamination or Deprivation of a Fresh Water Source or Supply:

W. Va. Code § 22-6A-18 requires that (b) unless rebutted by one of the defenses established in subsection (c) of this section, in any action for contamination or deprivation of a fresh water source or supply within one thousand five hundred feet of the center of the well pad for horizontal well, there is a rebuttable presumption that the drilling and the oil or gas well or either was the proximate cause of the contamination or deprivation of the fresh water source or supply. (c) In order to rebut the presumption of liability established in subsection (b) of this section, the operator must prove by a preponderance of the evidence one of the following defenses: (1) The pollution existed prior to the drilling or alteration activity as determined by a predrilling or prealteration water well test. (2) The landowner or water purveyor refused to allow the operator access to the property to conduct a predrilling or prealteration water well test. (3) The water supply is not within one thousand five hundred feet of the well. (4) The pollution occurred more than six months after completion of drilling or alteration activities. (5) The pollution occurred as the result of some cause other than the drilling or alteration activity. (d) Any operator electing to preserve its defenses under subdivision (1), subsection (c) of this section shall retain the services of an independent certified laboratory to conduct the predrilling or prealteration water well test. A copy of the results of the test shall be submitted to the department and the surface owner or water purveyor in a manner prescribed by the secretary. (e) Any operator shall replace the water supply of an owner of interest in real property who obtains all or part of that owner's supply of water for domestic, agricultural, industrial or other legitimate use from an underground or surface source with a comparable water supply where the secretary determines that the water supply has been affected by contamination, diminution or interruption proximately caused by the oil or gas operation, unless waived in writing by that owner. (f) The secretary may order the operator conducting the oil or gas operation to: (1) Provide an emergency drinking water supply within twenty-four hours; (2) Provide temporary water supply within seventy-two hours; (3) Within thirty days begin activities to establish a permanent water supply or submit a proposal to the secretary outlining the measures and timetables to be used in establishing a permanent supply. The total time in providing a permanent water supply may not exceed two years. If the operator demonstrates that providing a permanent replacement water supply cannot be completed within two years, the secretary may extend the time frame on case-by-case basis; and (4) Pay all reasonable costs incurred by the real property owner in securing a water supply. (g) A person as described in subsection (b) of this section aggrieved under the provisions of subsections (b), (e) or (f) of this section may seek relief in court... (i) Notwithstanding the denial of the operator of responsibility for the damage to the real property owner's water supply or the status of any appeal on determination of liability for the damage to the real property owner's water supply, the operator may not discontinue providing the required water service until authorized to do so by the secretary or a court of competent jurisdiction.

Written Comment:

Pursuant to West Virginia Code § 22-6A-11(a), all persons described in subsection (b), section ten of this article may file written comments with the secretary as to the location or construction of the applicant's proposed well work within thirty days after the application is filed with the secretary. All persons described in West Virginia Code § 22-6A-10(b) may file written comments as to the location or construction of the applicant's proposed well work to the Secretary at:

Chief, Office of Oil and Gas Department of Environmental Protection 601 57th St. SE Charleston, WV 25304 (304) 926-0450

Such persons may request, at the time of submitting written comments, notice of the permit decision and a list of persons qualified to test water. NOTE: YOU ARE NOT REQUIRED TO FILE ANY COMMENT.

API NO. 47-70-6 05/31/2019 3
OPERATOR WELL NO. 5H
Well Pad Name: Lemley

Time Limits and Methods for Filing Comments.

The law requires these materials to be served on or before the date the operator files its Application. You have THIRTY (30) DAYS after the filing date to file your comments. Comments must be filed in person or received in the mail by the Chief's office by the time stated above. You may call the Chief's office to be sure of the date. Check with your postmaster to ensure adequate delivery time or to arrange special expedited handling. If you have been contacted by the well operator and you have signed a "voluntary statement of no objection" to the planned work described in these materials, then the permit may be issued at any time.

Pursuant to West Virginia Code § 22-6A-11(c)(2), Any objections of the affected coal operators and coal seam owners and lessees shall be addressed through the processes and procedures that exist under sections fifteen, seventeen and forty, article six of this chapter, as applicable and as incorporated into this article by section five of this article. The written comments filed by the parties entitled to notice under subdivisions (1), (2), (4), (5) and (6), subsection (b), section ten of this article shall be considered by the secretary in the permit issuance process, but the parties are not entitled to participate in the processes and proceedings that exist under sections fifteen, seventeen or forty, article six of this chapter, as applicable and as incorporated into this article by section five of this article.

Comment Requirements

Your comments must be in writing and include your name, address and telephone number, the well operator's name and well number and the approximate location of the proposed well site including district and county from the application. You may add other documents, such as sketches, maps or photographs to support your comments.

Disclaimer: All comments received will be placed on our web site http://www.dep.wv.gov/oil-and-gas/Horizontal-Permits/Pages/default.aspx and the applicant will automatically be forwarded an email notice that such comments have been submitted. The applicant will be expected to provide a response to comments submitted by any surface owner, water purveyor or natural gas storage operator noticed within the application.

Permit Denial or Condition

The Chief has the power to deny or condition a well work permit. Pursuant to West Virginia Code § 22-6A-8(d), the permit may not be issued or be conditioned, including conditions with respect to the location of the well and access roads prior to issuance if the director determines that:

- (1) The proposed well work will constitute a hazard to the safety of persons;
- (2) The plan for soil erosion and sediment control is not adequate or effective;
- (3) Damage would occur to publicly owned lands or resources; or
- (4) The proposed well work fails to protect fresh water sources or supplies.

A permit may also be denied under West Virginia Code § 22-6A-7(k), the secretary shall deny the issuance of a permit if the secretary determines that the applicant has committed a substantial violation of a previously issued permit for a horizontal well, including the applicable erosion and sediment control plan associated with the previously issued permit, or a substantial violation of one or more of the rules promulgated under this article, and in each instance has failed to abate or seek review of the violation within the time prescribed by the secretary pursuant to the provisions of subdivisions (1) and (2), subsection (a), section five of this article and the rules promulgated hereunder, which time may not be unreasonable.

Pursuant to West Virginia Code § 22-6A-10(g), any person entitled to submit written comments to the secretary pursuant to subsection (a), section eleven of this article, shall also be entitled to receive from the secretary a copy of the permit as issued or a copy of the order modifying or denying the permit if the person requests receipt of them as a part of the written comments submitted concerning the permit application. Such persons may request, at the time of submitting written comments, notice of the permit decision and a list of persons qualified to test water.

OPERATOR WELL NO. 5H Well Pad Name: Lemley

Notice is hereby given by:

Well Operator: Northeast Natural Energy LLC

Telephone: 304-414-7060

Email: hmedley@nne-llc.com

Address: 707 Virginia St. E., Suite 1200

Charleston, WV 25301

Facsimile: 304-241-5972

Oil and Gas Privacy Notice:

The Office of Oil and Gas processes your personal information, such as name, address and telephone number, as part of our regulatory duties. Your personal information may be disclosed to other State agencies or third parties in the normal course of business or as needed to comply with statutory or regulatory requirements, including Freedom of Information Act requests. Our office will appropriately secure your personal information. If you have any questions about our use or your personal information, please contact DEP's Chief Privacy Officer at depprivacyofficer@wv.gov.

OFFICIAL SEAL
NOTARY PUBLIC
STATE OF WEST VIRGINIA
Kristen Brooks
Northeast Natural Energy LLC
48 Donley St., Suite 601
Morgantown, WV 26501
My Commission Expires Aug. 10, 2023

Notary Public

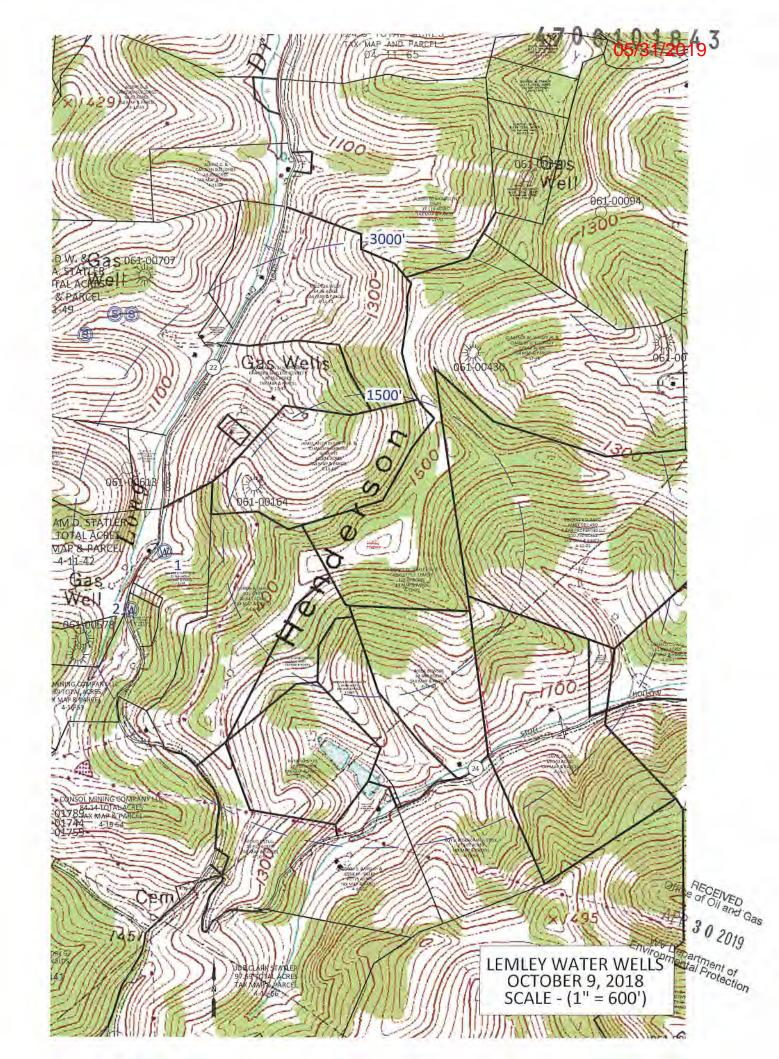
Subscribed and sworn before me this 23 day of April 2019

Kustun Brown

Notary Pub

My Commission Expires Aug 10, 2023

WV Department of Environmental Protection



WW-6A3 (1/12)

Operator	Well	No.	Lemley	

STATE OF WEST VIRGINIA DEPARTMENT OF ENVIRONMENTAL PROTECTION, OFFICE OF OIL AND GAS NOTICE OF ENTRY FOR PLAT SURVEY

	e Requirement:	Notice shall be prov	ided at least SEVEN (7) d	ays but no more that	an FORTY-FIVE (45) days prior to
entry Date of Not	ice: July 2, 2018	Date of Plan	med Entry: July 13, 2018		
Delivery me	ethod pursuant	to West Virginia Co	ode § 22-6A-10a		
☐ PERSO	NAI.	REGISTERED	☐ METHOD OF DE	LIVERY THAT RI	EOUIRES A
SERVI		MAIL	RECEIPT OR SIG		
on to the sur but no more beneath such owner of min and Sedimer Secretary, we enable the su	face tract to cond than forty-five do a tract that has fil merals underlying at Control Manua hich statement sl urface owner to co	duct any plat surveys lays prior to such ent led a declaration purs g such tract in the co al and the statutes an hall include contact in obtain copies from the	s required pursuant to this a ry to: (1) The surface owns suant to section thirty-six, unty tax records. The notion of rules related to oil and ga information, including the	rticle. Such notice er of such tract; (2) article six, chapter t ee shall include a st as exploration and p	r shall provide notice of planned entry shall be provided at least seven days to any owner or lessee of coal seams twenty-two of this code; and (3) any ratement that copies of the state Erosion production may be obtained from the age on the Secretary's web site, to
	reby provided to		□ co∧	L OWNER OR LE	ROCKE
	CE OWNER(s)				
Name: see att Address:	actied		Name: se Address:	e attached	
Name:			□ MINI	ERAL OWNER(s)	
Address:				and the second of the second of the second	
Name:			Address:	attached	
Address:	ar simulation and a sim		Address,		*
			*please atta	ch additional forms if ne	ecessary
Pursuant to V	ereby given: West Virginia Co on the tract of la West Virginia			ne undersigned wel	l operator is planning entry to conduct
County:		-113	Dublis Dand		Long Drain Road (CR 22)
District:	Clay		Watershed:	*******	Dunkard Creek
Quadrangle:	Blacksville		Generally use	ed farm name:	Lemley
may be obtai Charleston, V	ned from the Sec VV 25304 (304-	cretary, at the WV D -926-0450). Copies	epartment of Environment	al Protection headquional information r	il and gas exploration and production uarters, located at 601 57 th Street, SE, related to horizontal drilling may be
Nathantal	w.ha. al				
Well Operate	ereby given by Dr: Northeast Natura		Address:	70710-1-1-00	Co. Ha 4000
Telephone:	304.212.0422	in Energy LLC	Address:	707 Virginia Street East Charleston, WV 25301	1, Suite 1200
Email:	hmedley@nne-llc	com	Facsimile:	304.241.5972	
	Innount@inte-ile	, doin		22.181110018	
Oil and Ga	Privacy Noti	co.			

Oil and Gas Privacy Notice:

The Office of Oil and Gas processes your personal information, such as name, address and telephone number, as part of our regulatory duties. Your personal information may be disclosed to other State agencies or third parties in the normal course of business of as of oil and Gas processes your personal information may be disclosed to other State agencies or third parties in the normal course of business of as of oil and Gas processes your personal information may be disclosed to other State agencies or third parties in the normal course of business of as of oil and Gas processes your personal information, such as name, address and telephone number, as part of our regulatory duties. Your personal information may be disclosed to other State agencies or third parties in the normal course of business of as of oil and Gas processes your personal information, such as name, address and telephone number, as part of our regulatory personal information may be disclosed to other State agencies or third parties in the normal course of business of as of oil and oil and oil and oil as of oil and duties. Your personal information may be disclosed to other State agencies or third parties in the normal course of business of act of one and one appropriately secure your personal information. If you have any questions about our use or your personal information, please contacts of appropriately secure your personal information. If you have any questions about our use or your personal information, please contacts of 2019 Environmental Protection

4706101843

Ownership Type	Name	Address		:	
Surface Owner	Clarence W. Lemiey Jr. and Charlotte E. Lemiey	239 Lemley Hollow	Core	≩	26541
Coal Owner	CNX RCPC LLC	CNX Center, 1000 Consol Energy Drive	Canonsburg	PA	15317
Coal Owner	Murray American Energy Inc.	46226 National Road	St. Clairsville	동	43950
Mineral Owner	William Henderson	P.O. Box 73	Pursglove	≩	26546 /
Mineral Owner	William B. Core	626 Lakes Drive	Tahlequah	š	74464 /
Mineral Owner	Stephanie Ann McCarver	915 West Broad Street	Griffin	₽	30223 <
Mineral Owner	Sheila Cosner	19 Terrace View Drive	Morgantown	≩	26508 ~
Mineral Owner	Shawna Charvat	67 West 14th Street	Ashland	동	44805
Mineral Owner	Rose Marie Stewart Malott	2942 Little Indian Creek Road	Core	≩	~ 0/497
Mineral Owner	Ronald Lee Veselenak	61642 Patton Hollow Road	Cambridge	동	43725
Mineral Owner	Ronald L. Eddy	447 NE Canoe Park Circle	Port St. Lucie	豆	34983 /
Mineral Owner	Paula Kay Jenkins	3890 Mason Dixon Highway	Core	≩	26541
Mineral Owner	Pachira Energy, LLC	5150 North Tamiami Trail; Newgate Tower, Suite 205	Naples	13	34103 🗸
Mineral Owner	Lloyd M. Lohr	243 Haines Ridge Road	Mount Morris	ΡΑ	15349 🗸
Mineral Owner	Linda Lou Hinebaugh Hickman	P.O. Box 344	Waynesburg	ΡΑ	15370
Mineral Owner	Leroy Tennant	2960 Little Indian Creek Road	Core	≩	26541
Mineral Owner	Larry Henderson	419 Henderson Hollow Road	Core	≩	26541
Mineral Owner	Larry and Nora Lou Dodd	P.O. Box 186	Colliers	紊	26035
Mineral Owner	Keith A. Tennant	131 West First Street	Westover	_M	26501 /
Mineral Owner	June Core Myers Living Trust	332 Oakland Street	Morgantown	W	26505 -
Mineral Owner	Judith McJessy	P.O. Box 133	Buffalo	ᆼ	43722
Mineral Owner	Jesse James Henderson	5583 Treetop Court	Parma	ᆼ	44134
Mineral Owner	Jennifer Lee Henderson	67 West 14th Street	Ashland	동	44805
Mineral Owner	Christopher Allen Tyner	1810 Nichols Road	Akron	Н	44312
Mineral Owner	Charles Lawrence Core	3450 N. Commerce Street; Apt. 604	Ardmore	ķ	73401
Mineral Owner	Beverly J. Core	1159 Smokey Drain Road	Core	^	26541
Mineral Owner	Alpheus M. Henderson	260 Henderson Hollow Road	Core	γ.	26541

WW-6A4 (1/12)

STATE OF WEST VIRGINIA DEPARTMENT OF ENVIRONMENTAL PROTECTION, OFFICE OF OIL AND GAS NOTICE OF INTENT TO DRILL

Pursuant to W. Va. Code § 22-6A-16(b), the Notice of Intent to Drill is only required if the notice requirements of W. Va. Code § 22-6A-10(a) have NOT been met or if the Notice of Intent to Drill requirement has NOT been waived in writing by the surface owner.

Notice Time Date of Noti	Requirement: ice: 04/17/2019			et TEN (10) days prior to filing a Application Filed: 04/29/2019	a permit application.
Delivery me	thod pursuant	to West Virginia Co	ode § 22-6 <i>A</i>	A-16(b)	
Date of Notice Delivery me HAND DELIV Pursuant to V receipt requederilling a horofice is he Name: Address: 239 Core Notice is he Pursuant to V the surface of State: County: District: Quadrangle: Watershed:		CERTIFIED MAIL			
Date of Notice Delivery met HAND DELIVE Pursuant to Wreceipt request drilling a hortof this subsection material and if availab Notice is here Name: Clare Address: 239 Core Notice is here Pursuant to Withe surface ow State: County: District: Quadrangle: Watershed: This Notice Pursuant to With the surface ow State: County: District: Quadrangle: Watershed: This Notice Pursuant to With the surface ow State: County: District: Quadrangle: Watershed: This Notice Pursuant to With the surface ow State: County: District: Quadrangle: Watershed: This Notice Pursuant to With the surface ow State: County: District: County				STED	
Date of Notice Delivery method HAND DELIVE Pursuant to Wreceipt reques drilling a hori of this subsection may and if available Notice is her Name: Clarer Address: 239 Larer Address: 239 Larer Address: 239 Larer Address: County: District: Quadrangle: Watershed: This Notice Pursuant to Watershed: This Notice Is her Well Operator Address: Telephone: Email:	EKY	RETURN RECEIP	I REQUES	SIED	
receipt reque drilling a hor of this subsec- subsection m and if availab	ested or hand del rizontal well: Protion as of the day hay be waived in the, facsimile nu	ivery, give the surfa rovided, That notice ate the notice was pr writing by the surfa	ce owner no given purs ovided to the ce owner. ' mail addres	otice of its intent to enter upon to muant to subsection (a), section to the surface owner: <i>Provided, hor</i> . The notice, if required, shall incomes as of the operator and the operator	, an operator shall, by certified mail return the surface owner's land for the purpose of en of this article satisfies the requirements wever, That the notice requirements of this lude the name, address, telephone number, or's authorized representative.
	ence W Jr & Charlotte I		E O WILL	Name:	
	The state of the s	7	V	Address:	
The state of the s	WV 26529				
State: County: District:	wner's land for the purpose of drilli West Virginia Monongalia		g a horizor	UTM NAD 83 Easting: Northing: Public Road Access:	573982.0 4391580.2 County Route 22/Long Drain Road
	Blacksville			Generally used farm name:	Lemley
Watershed:	Dunkard Creek				
Pursuant to facsimile nur related to ho	mber and electr	Code § 22-6A-16(b) onic mail address o may be obtained fro	f the opera	tor and the operator's authoriz	ress, telephone number, and if available, sed representative. Additional information of Environmental Protection headquarters, ep.wv.gov/oil-and-gas/pages/default.aspx.
Notice is he	ereby given by	7:			
				Authorized Representative	
Address:	707 Virginia St.	The state of the s		Address:	
	Charleston, WV	/ 25301			
Telephone:	304-414-7060			Telephone:	
Email:	hmedley@nne-	·llc.com		Email:	-
Facsimile:	304-241-5972			Facsimile:	
	12.00				

Oil and Gas Privacy Notice:

The Office of Oil and Gas processes your personal information, such as name, address and telephone number, as part of our regulatory duties. Your personal information may be disclosed to other State agencies or third parties in the normal course of business or as needed to comply with statutory or regulatory requirements, including Freedom of Information Act requests. Our office will appropriately secure your personal information. If you have any questions about our use or your personal information, please on the deprivacy Officer at deprivacyofficer@wv.gov.

APR 3 0 2019

Environmental Protection

WW-6A5 (1/12)

STATE OF WEST VIRGINIA DEPARTMENT OF ENVIRONMENTAL PROTECTION, OFFICE OF OIL AND GAS NOTICE OF PLANNED OPERATION

Notice Tin Date of No	ne Requirement: notice shall be pr tice: 04/17/2019 Date F	ovided no later than the filin Permit Application Filed: _	g date of permit 4/29/2019	application.
Delivery m	nethod pursuant to West Virginia	Code § 22-6A-16(c)		
CER'	TIFIED MAIL	☐ HAND		
	URN RECEIPT REQUESTED	DELIVERY		
return receithe planned required to drilling of damages to (d) The not of notice. Notice is h (at the addri	pt requested or hand delivery, give d operation. The notice required be be provided by subsection (b), sect a horizontal well; and (3) A propo- the surface affected by oil and gas	the surface owner whose laby this subsection shall inction ten of this article to a subsed surface use and compete operations to the extent the period of the surface owner. OWNER(s)	nd will be used for lude: (1) A copy rface owner whose install a comparation agreement damages are comparat the address like	ication, an operator shall, by certified mail or the drilling of a horizontal well notice of of this code section; (2) The information se land will be used in conjunction with the nt containing an offer of compensation for pensable under article six-b of this chapter. sted in the records of the sheriff at the time
	9 Lemley Hollow	—V Addr		
Addiess. 2	o conney nonen			
C	ore, WV 26529			
Notice is h Pursuant to operation of State: County: District:	ereby given: West Virginia Code § 22-6A-16(con the surface owner's land for the West Virginia Monongalia Clay El Blacksville), notice is hereby given tha purpose of drilling a horizor UTM NAL Public Roa	the undersigned tal well on the tra 83 Easting: Northing:	well operator has developed a planned act of land as follows: 573982.0 4391580.2 County Road 22/Long Drain Rd Lemley
Notice is h Pursuant to operation of State: County: District: Quadrangle Watershed: This Notice Pursuant to to be provide to to be provide to the provide to	ereby given: West Virginia Code § 22-6A-16(con the surface owner's land for the West Virginia Monongalia Clay Elacksville Dunkard Creek West Virginia Code § 22-6A-16(con the surface with the code of the code o	purpose of drilling a horizon UTM NAD Public Roa Generally to (b) to a surface owner who se and compensation agreen the extent the damages are y be obtained from the Sec. Charleston, WV 2530-	the undersigned tal well on the transport tal well as a Easting: Northing: Access: Insed farm name: In Accept of this see land will be a compensable under the well as a compensable under tary, at the WV (304-926-0450)	act of land as follows: 573982.0 4391580.2 County Road 22/Long Drain Rd Lemley code section; (2) The information required used in conjunction with the drilling of a noffer of compensation for damages to the der article six-b of this chapter. Additional Department of Environmental Protection or by visiting www.dep.wv.gov/oil-and-
Notice is h Pursuant to operation of State: County: District: Quadrangle Watershed: This Notice Pursuant to to be provided information headquarter gas/pages/d Well Opera	ereby given: West Virginia Code § 22-6A-16(c) on the surface owner's land for the West Virginia Monongalia Clay Elacksville Dunkard Creek E Shall Include: West Virginia Code § 22-6A-16(c) ded by W. Va. Code § 22-6A-10(c) ded by W. Va. Code § 22-6A-10(c) well; and (3) A proposed surface us exceed by oil and gas operations to a related to horizontal drilling may res, located at 601 57th Street, SE, efault.aspx.), notice is hereby given that purpose of drilling a horizon UTM NAL Public Roa Generally (c), this notice shall include: (b) to a surface owner who se and compensation agreen the extent the damages are to be obtained from the Sec.	the undersigned tal well on the transport tal well as a company tal well as a compensable under tal well as a compensable under tal well (304-926-0450)	act of land as follows: 573982.0 4391580.2 County Road 22/Long Drain Rd Lemley code section; (2) The information required used in conjunction with the drilling of a n offer of compensation for damages to the der article six-b of this chapter. Additional Department of Environmental Protection or by visiting www.dep.wv.gov/oil-and-
Notice is h Pursuant to operation of State: County: District: Quadrangle Watershed: This Notice Pursuant to to be provi horizontal of surface affei information headquarter	ereby given: West Virginia Code § 22-6A-16(c) on the surface owner's land for the West Virginia Monongalia Clay Elacksville Dunkard Creek E Shall Include: West Virginia Code § 22-6A-16(c) ded by W. Va. Code § 22-6A-10(c) ded by W. Va. Code § 22-6A-10(c) well; and (3) A proposed surface us exceed by oil and gas operations to a related to horizontal drilling may res, located at 601 57th Street, SE, efault.aspx.	purpose of drilling a horizon UTM NAD Public Roa Generally to (b) to a surface owner who se and compensation agreen the extent the damages are y be obtained from the Sec. Charleston, WV 2530-	the undersigned tal well on the tra Easting: Northing: d Access: sed farm name: (1)A copy of this se land will be understood and will be understood at the WV (304-926-0450) 707 Virginia St. E., S Charleston, WV 253	act of land as follows: 573982.0 4391580.2 County Road 22/Long Drain Rd Lemley code section; (2) The information required used in conjunction with the drilling of an offer of compensation for damages to the der article six-b of this chapter. Additional Department of Environmental Protection or by visiting www.dep.wv.gov/oil-and-

Oil and Gas Privacy Notice:

The Office of Oil and Gas processes your personal information, such as name, address and telephone number, as part of our regulatory duties. Your personal information may be disclosed to other State agencies or third parties in the normal course of business or as needed to comply with statutory or regulatory requirements, including Freedom of Information Act requests. Our office will appropriately secure your personal information. If you have any questions about our use or your personal information, please contact DEP's Chief Privacy Officer at depprivacyofficer@wv.gov.



WEST VIRGINIA DEPARTMENT OF TRANSPORTATION

Division of Highways

1900 Kanawha Boulevard East • Building Five • Room 110 Charleston, West Virginia 25305-0430 • (304) 558-3505

January 30, 2019

Thomas J. Smith, P. E. Secretary of Transportation/ Commissioner of Highways

Jill M. Newman Deputy Commissioner

James A. Martin, Chief Office of Oil and Gas Department of Environmental Protection 601 57th Street, SE Charleston, WV 25304

Subject: DOH Permit for the Lemley Pad, Monongalia County

Lemley 5H

Dear Mr. Martin,

This well site will be accessed from a permit #04-2018-1373 issued to Northeast Natural Energy Corporation for access to the State Road for a well site located off of Monongalia Route 22 SLS.

The operator has signed a DISTRICT WIDE OIL AND GAS ROAD MAINTENANCE BONDING AGREEMENT and provided the required Bond. This operator is currently in compliance with the DOH OIL AND GAS POLICY revised October 1, 2018.

Very Truly Yours,

Gary K. Clayton, P.E.

Regional Maintenance Engineer Central Office O&G Coordinator

Cc: Kristen Brooks

Northeast Natural Energy Corporation

CH, OM, D-4

File

Planned Additives to be used in Fracturing Stimulations

Trade Name	Purpose	Ingredients	Cemical Abstract Service Numner (CAS#)
Water	Carrier	Water	7732-18-5
HCI, 10.1-15%	Acidizing	Hydrochloric Acid Water	732-18-5
Alpha 1427	Biocide	Alkyl Dimethyl Benzyl Ammonium Chloride (C12-16) Ethanol Glutaraldehyde Quaternary Ammonium Chloride Water	68424-85-1 64-17-5 111-30-8 7173-51-5 7732-18-5
Enzyme G-NE	Breaker	Hemicellulase Enzyme Concentrate Water	9025-56-3 7732-18-5
Cl-14	Corrosion Inhibitor	Fatty Acids Methanol Olefin Polyozyalkylenes Propargyl Alcohol	NA 67-56-1 NA NA 107-19-7
GW-3LDF	Gelling Agent	Guar Gum Petroleum Distillate Blend	9000-30-0 CBI
FRW-18	Friction Reducer	Hydrotreated Light Distillate	64742-47-8
Ferrotrol 300L	Iron Crontrol	Citric Acid	77-92-9
Sand, White, 40/70	Proppant	Cystalline Silica (Quartz)	14808-60-7
Sand, White, 100 mesh	Proppant	Cystalline Silica (Quartz)	14808-60-7
Scaletrol 720	Scale Inhibitor	Diethylene Glycol	111-46-6





LEMLEY WELL PAD SITE PLAN NORTHEAST NATURAL ENERGY

LAT./LONG: N 39.669956° W-80.139113° (APPROXIMATE CENTER OF PROJECT)



FLOOD P	LAIN CONDITIONS	
DO SITE CONSTRUCTION ACTIVITI	ES TAKE PLACE IN FLOODPLAIN:	NO
PERMIT NEEDED FROM COUNTY F	LOCOPLAN COORDINATOR:	ND
HEC-TAS STUDY COMPLETED:		NV
FLOCOPLAIN SHOWN ON DRAWIN	36:	NA
FIRM MAP NUMBER(S) FOR SITE:	54081C0075E	
ACREAGE OF CONSTRUCTION IN I	LOOCPLAIN: TO OD AC	

PROJECT CONTACTS:

OPERATOR
NORTHEAST NATURAL ENERGY LLC
49 DONLEY STREET, STC 601
MONGANITONN, WY 25501

DAVE MCDOUGAL - CIVIL ENGINEERING MAT OFFICE: (XXX 241-0752 CD.L: (XXX 941-603)

ENVIRONMENTAL:
CIVIL & ENVIRONMENTAL CONSULTANTS, INC.

GEOTECHNICAL
CIVIL & BINURORMENTAL CONSULTANTS, INC.
KOW BEHUN - PROJECT MANAGER
OPTICE DAYLOSSHEE TRANSPORT

ENGINEER/SURVEYOR
CIVIL & ENVIRONMENTAL CONSULTANTS, INC.



BLACKSVILLE USGS 7.5 QUAD 1 INCHA 1,000 FEET

0

SHEET INDEX HEET INDEX.
COVERSILET
GENERAL RATIES
GENERAL GUARNITIES
A. MASTER LEGENO
E. ENSITEM COMMITTEES
B. SIDPACH MAP
B. SITE FLAN
B. SITE FLAN
B. SITE FLAN

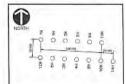
10	DEATION CO	DORDINATES		
SITE LOCATIONS	WV83-NECK	NORTH ZONE }	UTM83-17	
SITE LOCATIONS	LATITUDE	LONGITUDE	NORTHING	EASTING
MAIN ACCESS ROAD ENTRANCE	39.665146	-80.144298	4390942.597	573398.547
CENTROID OF WELL PAD	39.670940	80.137403	4301591.317	573983.769
CENTER OF CONTAINMENT TANK 1	39.671320	-80.137111	4391633.797	574008.368
CENTER OF CONTAINMENT TANK 2	39.671483	-80.136786	4391652,157	574036.099
CENTER OF CONTAINMENT TANK 3	39.671201	-80.136749	4391620.848	574039.566

GRADING VI	LUMES		
DESCRIPTION	CUT (CY)	FILL (CY)	NET (CY)
MAIN ACCESS ROAD	18 033	21.662	-3,529
WELL PAD	49,910	43.610	6,108
SPOIL-1	0	1,918	-1,918
SPOIL-2	0	553	-653
TOTAL	67,943	67,943	0
TOPSOIL / STREPPING [2006 9WELL - 17,014 C.Y.]		14,178 C.Y	

LO,D, AREAS	
DESCRIPTION	ACRES
MAIN ACCESS ROAD	9.94
WELL PAD	8.21
TOPSOIL/STRIPPING PILE 1	1.71
SPOIL PILE 1	0.45
SPOIL PILE 2	0.28
CLEARING AND GAUBBING AREA	3.19
TOTAL	23.73

MONONGALIK COUNTY, WEST VIRGINIA										
OWNER	TM-PARCEL	DEED-PAGE	TOTAL ACRES	TYPE OF DISTURBANCE	ACERAGI					
STULL BOHALD ET AL	11-45	1018-199	46.83	MAIN ACCESS ROAD	9.71					
	1 1 1			PARCEL TOTAL	9.71					
LEMLEY CLARENCE WIR & CHARLOTTE E	11-72	710/311	77.69	MAIN ACCESS ROAD	0.23					
				WELLPAD	8.21					
	11104	1		TOPSOIL/STRIPPING PILE 1	1,71					
				SPORMLE 1	0.45					
				SPOIL FILE 2	0.23					
				CLEARING AND GRUEBING AREA	3.19					
				PARCEL TOTAL	14.02					

WELL RESTRICTIONS CHECKLIST (HORIZONTAL 6A WELL)	
AT LEAST 100 FEET FROM PAD AND LOD (INCLLIDING ANY EAS CONTROL FEATURE) TO ANY PERENNIAL STREAM, LAKE, POND, RESERVOIR OR WETLAND	YES
AT LEAST NO FEET FROM PAD AND LOD (INCLUDING ANY EAS CONTROL PEATURE), TO ANY NATURALLY PRODUCING TROUT STREAM	YES
AT LEAST 1000 FROM PAD AND LOD (INCLUDING ANY EAS CONTROL FEATURE). TO ANY GROUNDWATER INTAKE OR PUBLIC WATER SURPLY:	YES
AT LEAST 200 FEET FROM AN EXISTING WATER WELL OR DEVELOPED SPRING TO WELL PENG OFFILED:	YES
AT LEAST 425 FEET FROM AN DOCUPED DWELLING STRUCTURE TO CENTER OF PAD:	YES
AT LEAST 625 FEET FROM AGRICULTUPAL BUILDINGS LARGER THAN 2500 SQUARE FEET TO THE CENTER OF THE PAID:	YES





C000

SHEET

COVERS

Civil & Bnvironmental Consultants, Inc. 600 Mmkeplace Ave. Sule 200 - Brdgeport, WV 25320 Ph. 204.933.3119 - 865.488.839 - Fax: 904.933.337

NORTHEAST NATURAL ENERGY LEMLEY WELL PAD CLAY DISTRICT MONONGALIA CO, WEST VIRGINIA

San Bas

PENNSYLVANIA PROJECT Eastern Panhandle (3) VIRGINIA MINEID: 381841A
MINE NAME: OSAGE No.
COMPANY: DONSOLIDATION Capitol VICINITY MAP WELL HEAD LAYOUTS MONONGALIA COUNTY ROAD MAP PLAN REPRODUCTION WARNING THE PLANS HAVE BETTH CREATED ON ANY DIGGY X 34°) SHEETS, FOR

THE PLANS HAVE BEEN CREATED FOR FULL COLOR PLOTTING, ANY SET OF THE PLANS THAT IS NOT PLOTTED IN FULL COLOR RENAL INDIBE CONSIDERED ADEQUATE FOR DONSTRUCTION PURPOSES.

