

west virginia department of environmental protection

Office of Oil and Gas 601 57th Street, S.E. Charleston, WV 25304 (304) 926-0450 fax: (304) 926-0452

Harold D. Ward, Cabinet Secretary www.dep.wv.gov

Tuesday, March 2, 2021 WELL WORK PERMIT Horizontal 6A / New Drill

NORTHEAST NATURAL ENERGY LLC 707 VIRGINIA STREET EAST STE 1200 CHARLESTON, WV 25301

Permit approval for BUNNER 6H Re:

47-061-01869-00-00

This well work permit is evidence of permission granted to perform the specified well work at the location described on the attached pages and located on the attached plat, subject to the provisions of Chapter 22 of the West Virginia Code of 1931, as amended, and all rules and regulations promulgated thereunder, and to any additional specific conditions and provisions outlined in the pages attached hereto. Notification shall be given by the operator to the Oil and Gas Inspector at least 24 hours prior to the construction of roads, locations, and/or pits for any permitted work. In addition, the well operator shall notify the same inspector 24 hours before any actual well work is commenced and prior to running and cementing casing. Spills or emergency discharges must be promptly reported by the operator to 1-800-642-3074 and to the Oil and Gas Inspector.

Please be advised that form WR-35, Well Operators Report of Well Work is to be submitted to this office within 90 days of completion of permitted well work, as should form WR-34 Discharge Monitoring Report within 30 days of discharge of pits, if applicable. Failure to abide by all statutory and regulatory provisions governing all duties and operations hereunder may result in suspension or revocation of this permit and, in addition, may result in civil and/or criminal penalties being imposed upon the operators.

Per 35 CSR 4-5.2.g this permit will expire in two (2) years from the issue date unless permitted well work is commenced. If there are any questions, please feel free to contact me at (304) 926-0450.

> James A. Martin Chief

Operator's Well Number: BUNNER 6H

Farm Name:

PATRICIA A. BUNNER

U.S. WELL NUMBER: Horizontal 6A

47-061-01869-00-00

Date Issued: 3/2/2021

New Drill

Promoting a healthy environment.

API Number:	
-------------	--

PERMIT CONDITIONS

West Virginia Code § 22-6A-8(d) allows the Office of Oil and Gas to place specific conditions upon this permit. Permit conditions have the same effect as law. Failure to adhere to the specified permit conditions may result in enforcement action.

CONDITIONS

- This proposed activity may require permit coverage from the United States Army Corps of Engineers
 (USACE). Through this permit, you are hereby being advised to consult with USACE regarding this proposed
 activity.
- 2. If the operator encounters an unanticipated void, or an anticipated void at an unanticipated depth, the operator shall notify the inspector within 24 hours. Modifications to the casing program may be necessary to comply with W. Va. Code § 22-6A-5a (12), which requires drilling to a minimum depth of thirty feet below the bottom of the void, and installing a minimum of twenty (20) feet of casing. Under no circumstance should the operator drill more than one hundred (100) feet below the bottom of the void or install less than twenty (20) feet of casing below the bottom of the void.
- 3. When compacting fills, each lift before compaction shall not be more than 12 inches in height, and the moisture content of the fill material shall be within limits as determined by the Standard Proctor Density test of the actual soils used in specific engineered fill, ASTM D698, Standard Test Method for Laboratory Compaction Characteristics of Soil Using Standard Effort, to achieve 95 % compaction of the optimum density. Each lift shall be tested for compaction, with a minimum of two tests per lift per acre of fill. All test results shall be maintained on site and available for review.
- 4. Operator shall install signage per § 22-6A-8g (6) (B) at all source water locations included in their approved water management plan within 24 hours of water management plan activation.
- 5. Oil and gas water supply wells will be registered with the Office of Oil and Gas and all such wells will be constructed and plugged in accordance with the standards of the Bureau for Public Health set forth in its Legislative rule entitled Water Well Regulations, 64 C.S.R. 19. Operator is to contact the Bureau of Public Health regarding permit requirements. In lieu of plugging, the operator may transfer the well to the surface owner upon agreement of the parties. All drinking water wells within fifteen hundred feet of the water supply well shall be flow tested by the operator upon request of the drinking well owner prior to operating the water supply well.
- 6. Pursuant to the requirements pertaining to the sampling of domestic water supply wells/springs the operator shall, no later than thirty (30) days after receipt of analytical data provide a written copy to the Chief and any of the users who may have requested such analyses.
- 7. 24 hours prior to the initiation of the completion process the operator shall notify the Chief or his designee.
- 8. During the completion process the operator shall monitor annular pressures and report any anomaly noticed to the chief or his designee immediately.
- 9. If any explosion or other accident causing loss of life or serious personal injury occurs in or about a well or well work on a well, the well operator or its contractor shall give notice, stating the particulars of the explosion or accident, to the oil and gas inspector and the Chief, within 24 hours of said accident.
- 10. During the casing and cementing process, in the event cement does not return to the surface, the oil and gas inspector shall be notified within 24 hours.

API Number:	

PERMIT CONDITIONS

11. The operator shall provide to the Office of Oil and Gas the dates of each of the following within 30 days of their occurrence: completion of construction of the well pad, commencement of drilling, cessation of drilling, completion of any other permitted well work, and completion of the well. Such notice shall be provided by sending an email to DEPOOGNotify@wv.gov.

WW-6B (04/15)

API NO. 47
OPERATOR WELL NO. 6H
Well Pad Name: Bunner

STATE OF WEST VIRGINIA DEPARTMENT OF ENVIRONMENTAL PROTECTION, OFFICE OF OIL AND GAS WELL WORK PERMIT APPLICATION

1) Well Operator: Northeast	: Natural Energy	494498281	Monongalia	Clay	Blacksville, WV
, <u> </u>		Operator ID	County	District	Quadrangle
2) Operator's Well Number: 6	6H	Well Pa	d Name: Bunr	er	
3) Farm Name/Surface Owner	Patricia A. Bunr	ner Public Ro	ad Access: Up	per Days F	Run Rd
4) Elevation, current ground:	1328' E	levation, proposed	post-construct	ion: 1308'	
5) Well Type (a) Gas X Other	Oil	Und	erground Stora	ge	
(b)If Gas S	hallow X	Deep			
Н	orizontal X				
6) Existing Pad: Yes or No N	0		<u>-</u>		
7) Proposed Target Formation Marcellus, 8,024' (GL), 104',		ipated Thickness	and Expected P	ressure(s):	
8) Proposed Total Vertical De	pth: 8,024'		,		
9) Formation at Total Vertical		5			
10) Proposed Total Measured	Depth: 26,335'				
l 1) Proposed Horizontal Leg I	Length: 17,682'				
12) Approximate Fresh Water	Strata Depths:	150', 1100' (GL)		
13) Method to Determine Fres	h Water Depths: _	Drillers Log from	Offset Wells		
14) Approximate Saltwater De	epths: 1500', 2180)' (GL)			
15) Approximate Coal Seam I	Depths: 416', 553',	, 814', 919' (GL)			
16) Approximate Depth to Pos	ssible Void (coal m	ine, karst, other):	none		
17) Does Proposed well location lirectly overlying or adjacent		ms Yes	No	, <u>X</u>	
(a) If Yes, provide Mine Info	o: Name:				Office of Oil and G
	Depth:				JAN 9 6 6
	Seam:				WAY 2021
	Owner:				WV Department of Environmental Protecti

WW-6B	
(04/15)	

API NO. 47-4706101869

OPERATOR WELL NO. 6H
Well Pad Name: Bunner

18)

CASING AND TUBING PROGRAM

TYPE	Size (in)	New or Used	Grade	Weight per ft. (lb/ft)	FOOTAGE: For Drilling (ft)	INTERVALS: Left in Well (ft)	CEMENT: Fill-up (Cu. Ft.)/CTS
Conductor	24	New	NA	94.7	100'	100'	113/GTS
Fresh Water	13-3/8	New	J-55	54.5	1,230'	1,200'	961/CTS
Coal							
Intermediate	9-5/8	New	J-55	36	2,530'	2,500'	864/CTS
Production	5-1/2	New	P-110	20	26,335'	26,305'	6,276
Tubing	2-7/8	New	P-110	6.5	NA	8000	NA
Liners							

Breyer Harri

TYPE	Size (in)	Wellbore Diameter (in)	Wall Thickness (in)	Burst Pressure (psi)	Anticipated Max. Internal Pressure (psi)	Cement Type	Cement Yield (cu. ft./k)
Conductor	24	28	0.375	NA	NA	Type 1	1.18
Fresh Water	13-3/8	17-1/2	0.380	2730	500	Class A	1.19
Coal							
Intermediate	9-5/8	12-3/8	0.395	3520	2800	Class A	1.19
Production	5-1/2	8-3/4 & 8-1/2	0.361	14,360	11,500 (frac)	50:50 POZ	1.07
Tubing	2-7/8	NA	0.217	13,870	NA	NA	NA
Liners							

PACKERS

Kind:	NA	
Sizes:		
Depths Set:		

Office of Oil and Gas

JAN 26 2021

Page 2 of 3W Department of Environmental Protection

WW-6B (10/14)

API NO. 47			_		**	 	 _
OPERATOR	W	ELI	. N	0.	6H	 	
Well Pad N	lan	ne:	В	ınne	r		

19) Describe proposed well work, including the drilling and plugging back of any pilot hole:

Utilize auger rig to set cellar & conductor. The conductor will be grouted with cement to surface. Mobilize top hole drilling rig. Drill surface section on air. Run surface (freshwater & coal string) casing to desired depth. The surface section will not penetrate sea level. Surface casing will be cemented to surface. Drill intermediate section on air. Run intermediate casing to desired depth. Intermediate casing will be cemented to surface. Drill on air the production section to the start of the curve (KOP). The well will be loaded with synthetic oil base drilling mud (SOBM). Demobilize top hole rig. Mobilize horizontal drilling rig. Finish drilling the production section utilizing MWD surveys and geosteering practices to maintain the wellbore in the Marcellus shale and prevent anti-collision. Production casing will be ran to TD and cement top will be inside the intermediate casing.

20) Describe fracturing/stimulating methods in detail, including anticipated max pressure and max rate:

A cement bond log will determine the top of production casing cement.

The production casing will be pressure tested. The hydraulic fracturing equipment will then open the toe sleeves and begin pumping the first stage. The plug-and-perf method will be used for the remaining stages. The max anticipated pressure during frac is 11,500psi and a max rate of 90bpm. After frac, the drillout rig will drill all plugs out of the well. Land production tubing at desired depth. Then flowback well until ready to turn in line to production facilities.

- 21) Total Area to be disturbed, including roads, stockpile area, pits, etc., (acres): 16.36
- 22) Area to be disturbed for well pad only, less access road (acres): 6.79
- 23) Describe centralizer placement for each casing string:

Surface: shoe track & every 3rd joint to surface

Intermediate: shoe track & every 3rd joint to surface

Production: Rigid bow centralizers at shoe track & every other joint in the lateral to KOP. Bow springs

Office of Oil and Gas

24) Describe all cement additives associated with each cement type:

Environmental Protection Surface string cement will be a Type 1 + Max 3% bwoc Calcium Chloride Fresh Water blend. Intermediate string cement will be a Type 1 Cement + Max 3% bwoc Calcium Chloride + Fresh Water. Production string cement will be (50:50) Poz (Fly Ash):Type I Cement with a gas migration additive.

25) Proposed borehole conditioning procedures:

Surface & intermediate on air will utilize high volumetric flow rates of air to ensure the wellbore is clean prior to TOH.

Production section will utilize synthetic oil based drilling mud to properly clean the wellbore. At TD, pump rate and rotation will be maximized and tripping will not begin until shakers flow clean. Production casing will be circulated prior to cementing to ensure a prepared wellbore for cement.

^{*}Note: Attach additional sheets as needed.



NORTHEAST NATURAL ENERGY, LLC

Location: Monongalia County, WV Field: Monongalia

Facility: Bunner Pad

Well: Bunner 6H
Wellbore: Bunner 6H PWB

1750

Pibit reference wellpath is Burner BH PWP Ex-O3

Gild System NADG3 / Lambed West Virginia SP, Northern Zurce (4701), US feet
Title verifical depths after referenced to Patterson 334 (KB)

North Reference : Gild moth:

Seals: Title distince

Patterson 334 (KB) to Main Sea Lavel: 1302 feet

Constitutes are in feet referenced to Stot

Depths are in feet

Offset verification of a control lavel (Al Stot: Stot 18): -1277 feet

Offset verification of the control lavel of a control lavel of

-3500

4706101869

Baker > Hughes

7000

Scale 1 Inch = 2500

10500

1750

8750

Casing Type	Hole Size	Casing Size	Grade	Weight	Casing Depth (GL)	Drill Depth (GL)
Conductor	28"	24"	N/A	N/A	100'	100
Surface	17.5"	13.375"	J-55	54.5	1200'	1230
Intermediate	12.25"	9.675"	J-55	36	2500'	2530'

Tie On: 0.00° Inc. 100.00ft MD, 100.00ft TVD, 0.00ft VS

KOP 1, 0,00° Inc, 4100.00ft MD, 4100.00ft TVD, 0.00ft VS 2.00° /100ft End of Build : 4.00° Inc, 4300.00ft MD, 4299.84ft TVD, 2.89ft VS

End of 3D Arc : 19.52° Inc, 5172.96ff MD, 5153.26ft TVD, -56.88ft VS

Curve KOP: 19,52° Inc, 7397,95ft MD, 7250,34ft TVD, -423,36ft VS

2500

1250

End of 3D Arc : 55.00° Inc, 8141,79ft MD, 7871,02ft TVD, -181,11ft VS

8.00°/100ft Landing Pt.: 90.00° Inc, 8652.42ft MD, 8024.00ft TVD, 287.34ft VS Bunner 6H LP Rev-1

3750

5000

6250

Vertical Section (ft) Azimuth 145.57° with reference 0.00 N, 0.00 E

g-1250

1250

2500

3750

5000

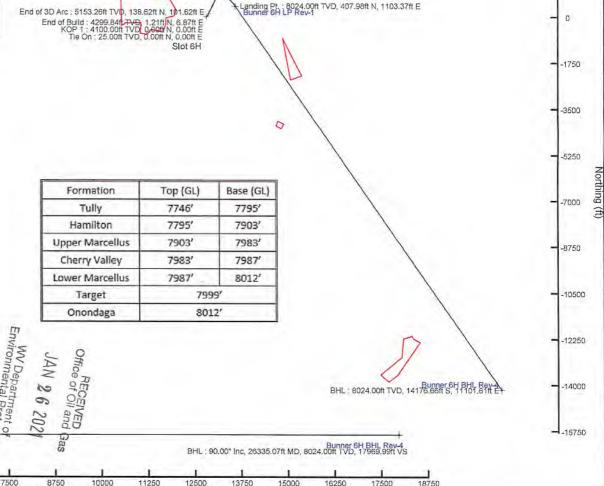
6250

7500

8750

True Vertical Depth (ft)

End of 3D Arc ; 5153.26ft TVD, 138.62ft N, 101.62ft E End of Build : 4299.84ft TAP, 1.21ft N, 6.87ft E KOP 1 ; 4100.00ft TVD, 0.00ft N, 0.00ft E Tie On : 25.00ft TVD, 0.00ft N, 0.00ft



Easting (ft)

Curve KOP: 7250,34ft TVD, 806,67ft N, 428,02ft E End of 3D Arc: 7871,02ft TVD, 746,95ft N, 769,34ft E

5250

Bunner 6H Area of Review								
API Number	Well Name	Well Number	Operator	Latitude (NAD 27)	Longitude (NAD 27)	TMP	TVD	Comments
47-061-00948	Diana J Dewitt	NA	Consolidation Coal	39.642821	-80.196096	4-20-13	NA	Plugged 5/25/1990
47-061-00947	Diana J Dewitt	NA	Consolidation Coal	39.643401	-80.193658	4-20-13	NA	NA
47-061-00931	Richard Eddy	NA	Consolidation Coal	39.641516	-80.194408	4-20-24	NA	Plugged 5/25/1990
47-061-00930	Richard Eddy	NA	Consolidation Coal	39.640501	-80.194032	4-20-24	NA	Plugged 9/13/1989
47-061-00928	Richard Eddy	NA	Consolidation Coal	39.638181	-80.192344	4-20-58.5	NA	Plugged 4/10/1990
47-061-00929	Richard Eddy	NA	Consolidation Coal	39.637311	-80.18953	4-20-24	NA	Plugged 2/13/1992
47-061-00145	Virginia L Tennant	3	Consolidation Coal	39.636795	-80.187746	4-20-23	1076	Plugged 8/11/1993
47-061-00534	Buddy Ammons	NA	Consolidation Coal	39.634701	-80.188779	4-20-59	NA	Plugged 5/1/1992
47-061-01034	Audrey Eddy	NA	Consolidation Coal	39.634846	-80.185779	4-20-62	NA	Plugged 8/26/1991

RECEIVED Office of Oil and Gas WV Department of Environmental Protection

Northeast Natural Energy LLC Mine Contingency Plan



On all wells drilled, Northeast Natural Energy LLC ("NNE") has contingency strategies in place should an unanticipated void or mine be encountered while drilling the surface section of the well. If encountered, any accumulated gases will be diverted a safe distance away from the drilling operations through the blooey line and/or flare.

All casings programs submitted to the state incorporate the use of a 24" conductor over the previously used 20" that has long been the industry standard for a typical Marcellus design. The use of 24" conductor casing allows the use of a 22" bit to ream the surface hole, and drill 50' below the void to run a string of 18-5/8" 87.50#/ft J-55 through the section when needed.

The 18-5/8" would be set 30-50' below the void with cement baskets placed directly above and below. The section of pipe below the void would be cemented using the balance method with 100% excess. The section above the void would be cemented separately by using remedial top fill techniques and 30% excess.

With the use of these string sizes and techniques, the surface and intermediate strings do not need to be altered. After a proper WOC time, the surface section of the well would continue to be drilled with a 17-1/2" bit and the 13-3/8" 54.50#/ft freshwater casing would be set at the originally permitted depth.


*The diagram below visually shows the alternative casing plan should an unanticipated void be encountered.

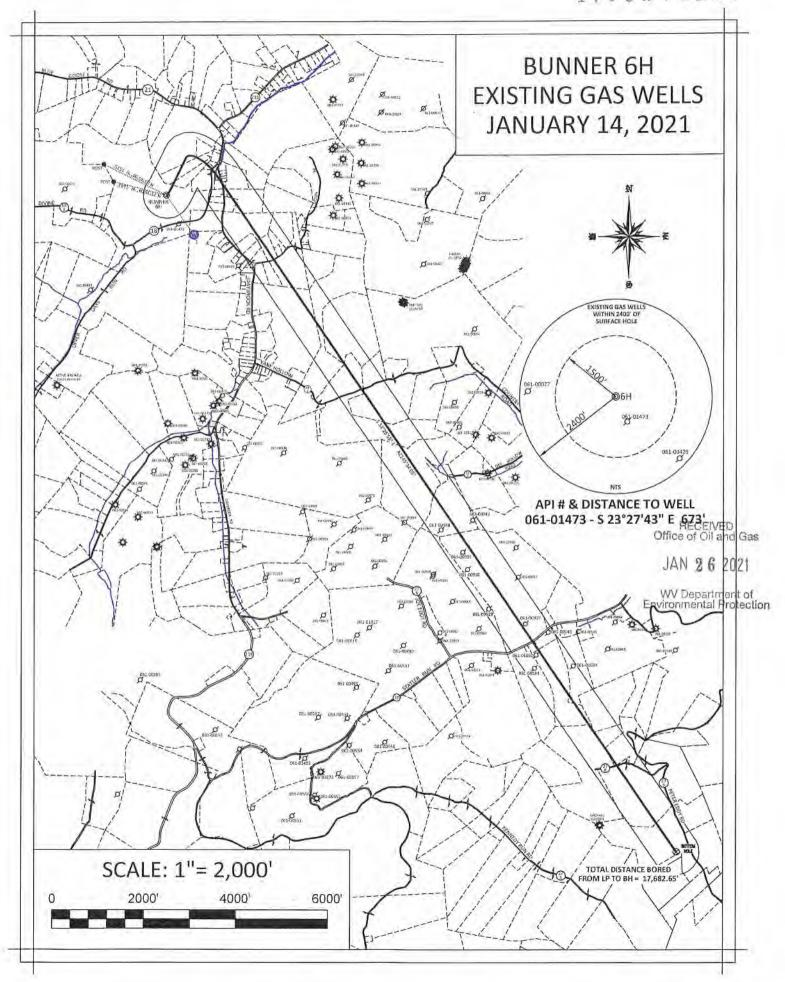
Casing Schematic w/ Mine String

24" Conductor Set 10' Below Non-Compacted Soils 22" Hole Drilled to 50' Below Void 18-5/8" 87.5#/ft. J-55 BTC Set 30'-50' Below 17-1/2" Hole Drilled, 13-3/8" 54.5#/ ft. J-55 BTC/STC Set at Originally Permitted Depth Cement-to-Surface 12 1/4" Hole Drilled, 9-5/8" 40#/ft. J-55 8RD LTC Set at Originally Permitted Depth Cement-to-Surface 8 3/4" Drilled, 5-3/2" 20#/ft. P-110 BTC Set at Originally Permitted Depth Cemented Top Minimum 200' Inside of

Intermediate Casing

Casing Schematic w/o Mine String





WW-9 (4/16)

API Number 47 -	-
Operator's Well No.	Rupper GH

STATE OF WEST VIRGINIA DEPARTMENT OF ENVIRONMENTAL PROTECTION OFFICE OF OIL AND GAS

FLUIDS/ CUTTING:	S DISPOSAL & RECLAMATION PLAN
Operator Name Northeast Natural Energy LLC	OP Code 494498281
Watershed (HUC 10) Dunkard Creek	Quadrangle Blacksville
Do you anticipate using more than 5,000 bbls of water to Will a pit be used? Yes No	o complete the proposed well work? Yes No
If so, please describe anticipated pit waste: N	IA
Will a synthetic liner be used in the pit? Yes	No If so, what ml.? NA
Proposed Disposal Method For Treated Pit Was	stes;
Land Application	
Underground Injection (UIC	Permit Number)
Reuse (at API Number unknown	
Off Site Disposal (Supply for Other (Explain	rm WW-9 for disposal location)
Ouler (Explain_	
Will closed loop system be used? If so, describe: Yes, I	Please See Attachment "A"
Drilling medium anticipated for this well (vertical and he	orizontal)? Air, freshwater, oil based, etc. Vertical - Air/ Curve & Horizontal - Oil Based
-If oil based, what type? Synthetic, petroleum,	etc. Synthetic Oil Based Mud
Additives to be used in drilling medium? Organophilic Clay	Viscosifiers, Lime, Unsaturated Fatty Acids, CaCl, Barite, Emulsifiers, Mica LCM, Water Loss Agents
Drill cuttings disposal method? Leave in pit, landfill, re-	moved offsite, etc. Removed Offsite - Please See Attachment "A"
-If left in pit and plan to solidify what medium	will be used? (cement, lime, sawdust)
-Landfill or offsite name/permit number? Pleas	se See Attachment "A"
	il and Gas of any load of drill cuttings or associated waste rejected at any ovided within 24 hours of rejection and the permittee shall also disclose
on August 1, 2005, by the Office of Oil and Gas of the W provisions of the permit are enforceable by law. Violat law or regulation can lead to enforcement action. I certify under penalty of law that I have per- application form and all attachments thereto and that	is and conditions of the GENERAL WATER POLLUTION PERMIT issued West Virginia Department of Environmental Protection. I understand that the tions of any term or condition of the general permit and/or other applicable sonally examined and am familiar with the information submitted on this t, based on my inquiry of those individuals immediately responsible for on is true, accurate, and complete. I am aware that there are significant possibility of fine or imprisonment.
Company Official Signature Holl Wes	JAN 26 2021
Company Official (Typed Name) Hollie Medley	O 2021
Company Official Title Regulatory Manager	Environmental Protection OFFICIAL SEAL NOTARY PHANTS
	OFFICIAL SEAL
Subscribed and sworn before me this 1840 day	y of December 202020 STATE OF WEST VIRGINIA Kristen Brooks Northeast Natural Energy LLC 48 Donley St., Suite 601
My commission expires August 10	Morgantown, WV 26501 My Commission Expres Aug 10, 2023

Northeast Natural E	nergy LLC	•	The state of the s	
Proposed Revegetation Treats				
		t to pH 7		
Fertilizer type 19-1		and according to		
Fertilizer amount 30	300000	lbs/acre		
Mulch 2		Tons/acre		
		Seed Mixtures		
Ter	nporary	Permanent		
Seed Type	lbs/acre	Seed Type	lbs/acre	
Orchard Grass	46	Orchard Grass	46	
Red Clover	8	Red Clover	8	
Tetraploi Perenni	al Rye 16	Tetraploid Perennial Rye	16	
Timothy 15 Annu	al Rye 15	Timothy 15 Annual Rye	15	
Maps(s) of road, location, pit provided). If water from the pacreage, of the land application	it will be land applied, incli n area.	application (unless engineered plans including this ude dimensions (L \times W \times D) of the pit, and dimensions	s info have been sions (L x W), and area in	
Maps(s) of road, location, pit provided). If water from the pacreage, of the land application photocopied section of involving the section of the land application of the l	it will be land applied, inch in area. ed 7.5' topographic sheet.	ude dimensions (L x W x D) of the pit, and dimens	sions (L x W), and area in	
Maps(s) of road, location, pit provided). If water from the paceage, of the land application of involved the provided section of involved the paceage of the land application of involved the paceage of the land application of involved the paceage of the land application of involved the paceage of the land approved by:	it will be land applied, inch in area. ed 7.5' topographic sheet.	application (unless engineered plans including this ude dimensions (L x W x D) of the pit, and dimens	sions (L x W), and area in	
Maps(s) of road, location, pit provided). If water from the paceage, of the land application of involved the paceage of the land application of involved the land approved by:	it will be land applied, inch in area. ed 7.5' topographic sheet.	ude dimensions (L x W x D) of the pit, and dimens	sions (L x W), and area in	
Maps(s) of road, location, pit provided). If water from the paceage, of the land application of involved the paceage of the land application of involved the land approved by:	it will be land applied, inch in area. ed 7.5' topographic sheet.	ude dimensions (L x W x D) of the pit, and dimens	sions (L x W), and area in	
Maps(s) of road, location, pit provided). If water from the proceeding of the land application of involved the proceeding of the land application of involved the land approved by:	it will be land applied, inch in area. ed 7.5' topographic sheet.	ude dimensions (L x W x D) of the pit, and dimens	sions (L x W), and area in	
Maps(s) of road, location, pit provided). If water from the paceage, of the land application of involved the paceage of the land application of involved the land approved by:	it will be land applied, inch in area. ed 7.5' topographic sheet.	ude dimensions (L x W x D) of the pit, and dimens	sions (L x W), and area in	
Maps(s) of road, location, pit provided). If water from the pacerage, of the land application of involve photocopied section of involve plan Approved by:	it will be land applied, inch in area. ed 7.5' topographic sheet.	ude dimensions (L x W x D) of the pit, and dimens	sions (L x W), and area in	
Maps(s) of road, location, pit provided). If water from the pacreage, of the land application of involve photocopied section of involve plan Approved by:	it will be land applied, inch in area. ed 7.5' topographic sheet.	ude dimensions (L x W x D) of the pit, and dimens	sions (L x W), and area in	
Maps(s) of road, location, pit provided). If water from the paceage, of the land application of involved the paceage of the land application of involved the land approved by:	it will be land applied, inch in area. ed 7.5' topographic sheet.	ude dimensions (L x W x D) of the pit, and dimens	sions (L x W), and area in	
Maps(s) of road, location, pit provided). If water from the paceage, of the land application of the la	it will be land applied, inchen area. ed 7.5' topographic sheet.	ude dimensions (L x W x D) of the pit, and dimens	sions (L x W), and area in	
Maps(s) of road, location, pit provided). If water from the paceage, of the land application of the la	it will be land applied, inchen area. ed 7.5' topographic sheet.	ude dimensions (L x W x D) of the pit, and dimens	sions (L x W), and area in	RECEIVEI of Oil an
provided). If water from the pacreage, of the land application of involved the pacreage of the land application of involved the packet of the land application of involved the packet of the land application of involved the land appl	it will be land applied, inchen area. ed 7.5' topographic sheet.	Date:	sions (L x W), and area in	RECEIVED of Oil and

Attachment A to WW-9

Northeast Natural Energy LLC ("NNE") plans to utilize a closed loop process for its drilling of the well. Return flow from the well will be separated into its liquid and solid form. Liquids will be held in steel tanks and reused in the drilling and completion process or disposed of at an approved facility listed below. Solids removed from the stream will be diverted to steel half-round tanks where they will be solidified on site and taken to disposal as they are accumulated.

The Drill Cuttings will be taken to disposal at one or more of the following disposal/approved waste facilities, unless listed facilities are no longer approved to accept waste at time of disposal:

- Westmoreland Landfill (Tervita) Belle Vernon, PA (Permit # 100277)
- Meadowfill Landfill (Waste Management) Bridgeport, WV (Permit # SWF 103298)
- Max Environmental Yukon, PA (PAD004835146 and 301071)
- Max Environmental Bulger, PA (PAD059087072 and 301359)
- Chestnut Valley Landfill (Advanced Disposal) Export, PA (Permit # 101421)


NNE plans to reuse and recycle all flowback fluid and/or reach out to other operators in the area who may be able to reuse and recycle such fluid. However, in the event that reuse is not obtainable the fluid will be disposed of at one, or multiple, of the following disposal/approved waste facilities unless listed facilities are no longer approved to accept waste at time of disposal:

- Fairmont Brine Processing (WV NPDES #0116408)
- Green Hunter M. E. Elder 1 Disposal Well (Permit # 47-085-05151)
- Green Hunter Mason 1 Disposal Well (Permit #47-085-09721)
- Green Hunter Warren Disposal Well (Permit #34-121-2-3995)
- Green Hunter Travis Unit Disposal Well (Permit #34-121-2-4086)
- Viking Energy Corporation 20320 Disposal Well (Permit#47-039-02210)
- Ohio Oil Gathering Killbuck Disposal Well (Permit #34-075-24527)
- Ohio Oil Gathering Moran Disposal Well (Permit #34-089-24792)
- Ohio Oil Gathering Bells Run Disposal Well (Permit #34-167-29395)
- Ohio Oil Gathering Long Run Disposal Well (Permit #34-167-29658)
- Ohio Oil Gathering Newell Run Disposal Well (Permit #34-167-29685)
- Appalachian Oil Purchaser Greens Run Disposal Well (Permit #2D0732540)
- Appalachian Oil Purchaser BW#4 Disposal Well (Permit # 2D0732523)

RECEIVED
Office of Oil and Gas

JAN 2 6 2021

WV Department of Environmental Protection



Bunner 6H Site Safety Plan

December 2020

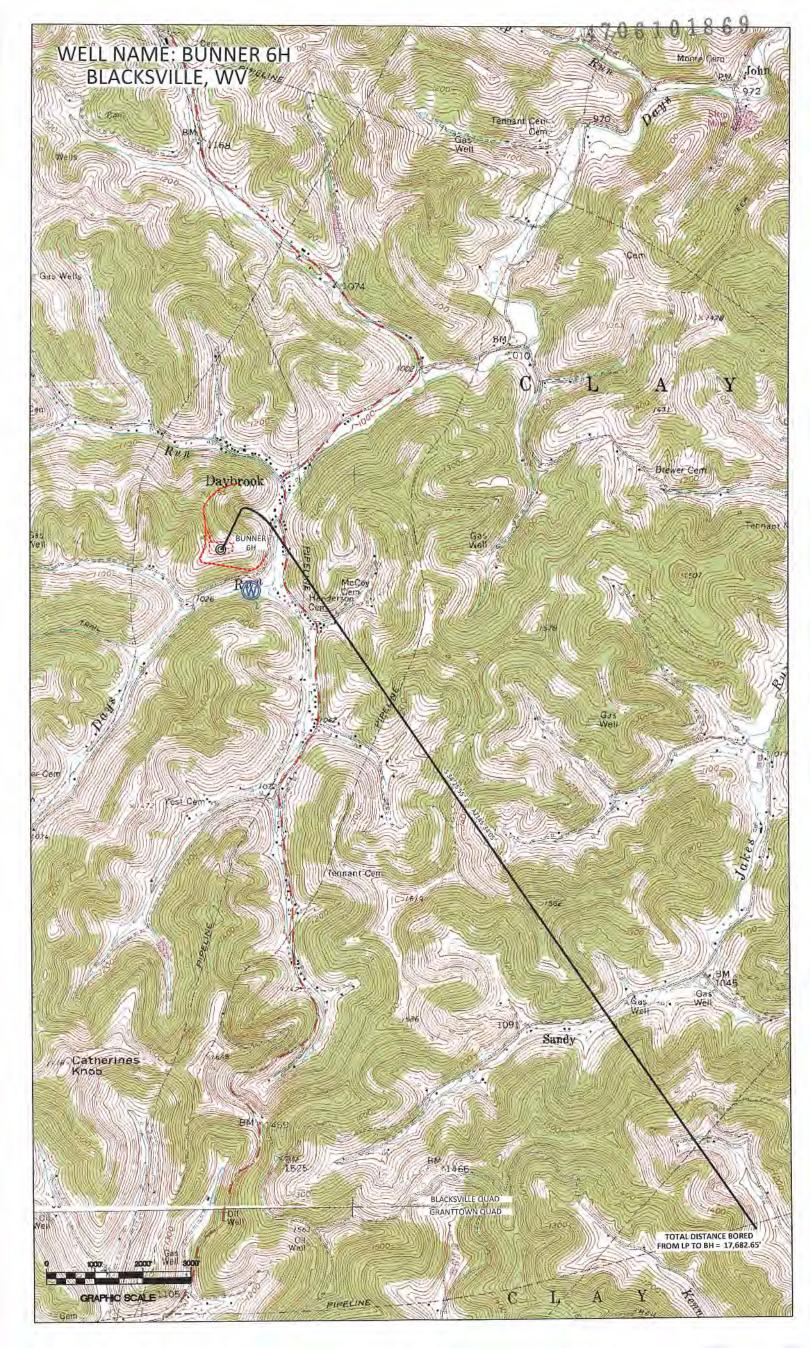
Bryan Harri 1-19:21

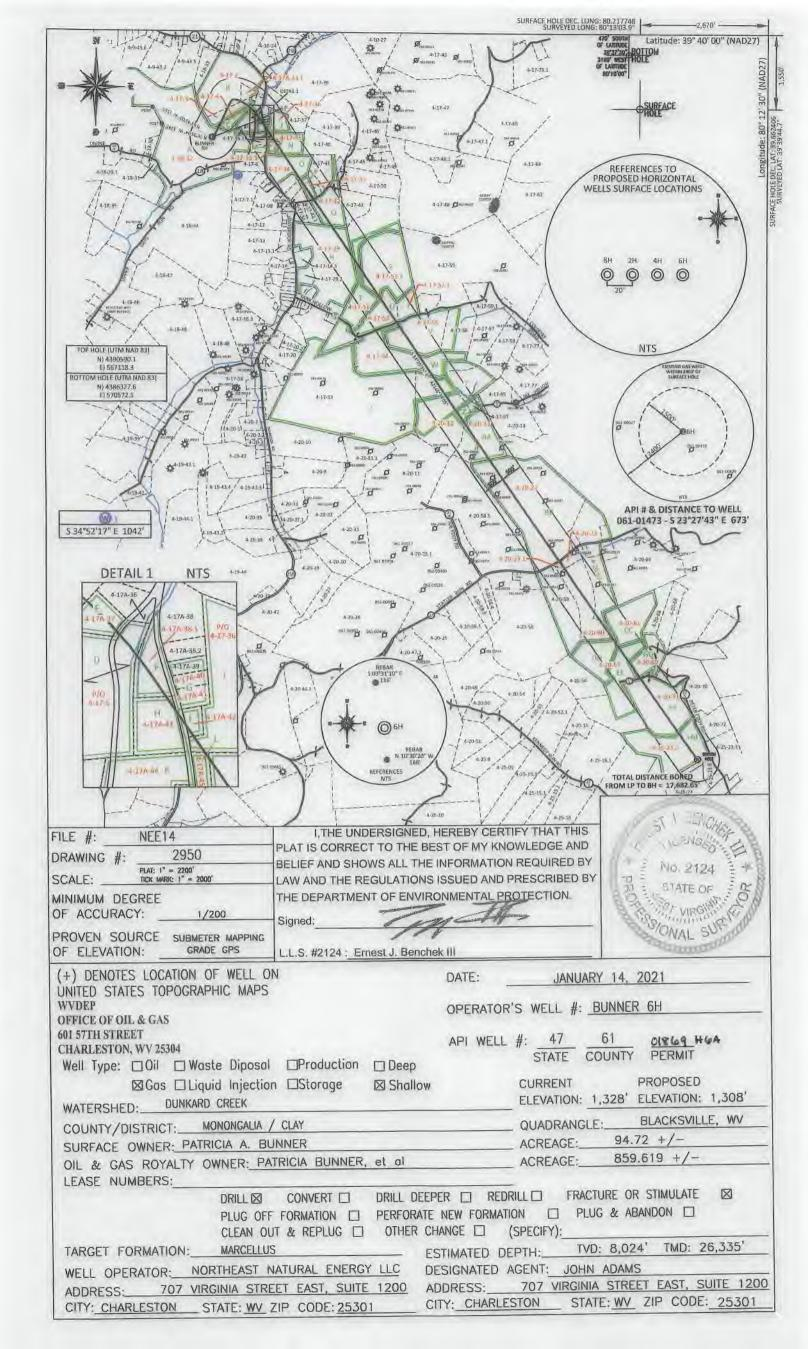
Office of Oil and Gas

JAN 26 2021

WW Department of Environmental Protection







	PROPERTY OWNER INDEX	1
4-18-32	PATRICIA A. BUNNER	1
4-17-4	DAYBROOK CHURCH OF CHRIST	7
4-17-3	ANGELA L. CHISLER	7
4-17-2	ANGELA L. CHISLER	1
4-17A-33.1	ANGELA L. CHISLER	7
4-17-36	BILLY C. & GLENNA D. OWENS	7
4-17-5	JUDITH R. SINE	7
4-17-35	CNX LAND LLC.	7
4-17-35.3	JACKIE P. GUM	7
4-17A-37	DAYBROOK CHURCH OF CHRIST	7
4-17A-38.1	EVERETT & DOROTHY BARR	7
4-17A-40	EDWARD JR. & TERESA BAEZ	
4-17A-41	EDWARD JR. & TERESA BAEZ	7
4-17A-42	EDWARD JR. & TERESA BAEZ	7
4-17A-43	EVERETT & DOROTHY BARR	7
4-17A-44	CHRISTOPHER MARK TENNANT JR.	7
4-17A-45	JANET G. MICHAEL	7
4-17-34	FREDRICK & DEBRA J. SNODGRASS AND JOSEPH R. SOLLARS	-
4-17-32	JOSEPH R. SOLLARS	7
4-17-42	RICHARD G. & NANCY WALKER	7
4-17-29	THE HERBERT W. HAMILTON ESTATE	1
4-17-51	EARNEST DAVID DILLE	1
4-17-52.1	LARRY E. & PATRICIA J. WILMOTH	1
4-17-55	GEORGE F. & PATRICIA E. MCCOY	
4-17-51.1	JOE P. & AMBER L. KAVLICK	7
4-17-52	DONALD C. & LINDA D. BEHNER	Y
4-17-54	NORMAN BARR	1
4-20-12	THE JOHN PAUL TENNANT ESTATE	-
4-20-13	DIANA JOYCE & ROBERT D DEWITT	1
4-20-24	RICHARD EDDY	-
4-20-23	JERRY LEE & NANCY DARLEN TENNANT	V
4-20-62	JARETTA G FINCH	,
4-20-23.1	ROGER D & RUBY I MOORE	1
4-20-61	WILLIAM W KNISLEY JR & RACHEL L KNISLEY	-
4-20-60	JARETTA G FINCH	1
4-20-69	WILLIAM W KNISLEY JR & RACHEL L KNISLEY	1
4-20-57	WILLIAM F MICHAEL JR	1
4-20-71	RAYMOND E & RUTH S PERKO	1
4-25-23.2	WILLIAM F. MICHAEL JR.	3

		LEASE INDEX			
1	A	WV-061-004154-001	R	WV-061-003860-001	1
1	В	WV-061-005711-001	S	WV-061-003643-001	V
V	C	WV-061-004096-000	T	WV-061-003680-002	V
V	D	WV-061-002341-000	U	WV-061-003414-006	V
V	E	WV-061-004096-000	V	WV-061-002884-017	L
v	F	WV-061-003958-000	W	WV-061-004066-001	V
V	G	WV-061-005118-000	X	WV-061-003539-003	
V	H	WV-061-003958-000	Υ	WV-061-005145-001	
1	1	WV-061-005118-000	Z.	WV-061-005317-001	1
V	J	WV-061-003849-000	AA	WV-061-004653-002	V
V	K	WV-061-004824-001	BB	WV-061-003566-001	-
1	L	WV-061-005157-033	CC	WV-061-005161-001	V
1	M	WV-061-005542-001	DD	WV-061-004348-001	
V	N	WV-061-005157-033	EE	WV-061-003749-001	-
V	0	WV-061-003893-002	FF	WV-061-004583-000	1
1	P	WV-061-005415-001	GG	WV-061-004246-001	Y
1	Q	WV-061-004192-001	НН	WV-061-003015-007	V
					_

FILE #: NEE14	DATE:JANUARY 14, 2021			
DRAWING #:2950	OPERATOR'S WELL #: BUNNER 6H			
SCALE:N/A	API WELL #: 47 61 OING HEAT			

Operator's Well No. Bunner 6H

INFORMATION SUPPLIED UNDER WEST VIRGINIA CODE Chapter 22, Article 6A, Section 5(a)(5) IN LIEU OF FILING LEASE(S) AND OTHER CONTINUING CONTRACT(S)

Under the oath required to make the verification on page 1 of this Notice and Application, I depose and say that I am the person who signed the Notice and Application for the Applicant, and that —

- (1) the tract of land is the same tract described in this Application, partly or wholly depicted in the accompanying plat, and described in the Construction and Reclamation Plan;
- (2) the parties and recordation data (if recorded) for lease(s) or other continuing contract(s) by which the Applicant claims the right to extract, produce or market the oil or gas are as follows:

Lease Name or Number

Grantor, Lessor, etc.

Grantee, Lessee, etc.

Royalty

Book/Page

See Attached

Acknowledgement of Possible Permitting/Approval In Addition to the Office of Oil and Gas

The permit applicant for the proposed well work addressed in this application hereby acknowledges the possibility of the need for permits and/or approvals from local, state, or federal entities in addition to the DEP, Office of Oil and Gas, including but not limited to the following:

Office of Oil and Gas, including but not limited to the following:

- WV Division of Water and Waste Management
- WV Division of Natural Resources WV Division of Highways
- U.S. Army Corps of Engineers
- U.S. Fish and Wildlife Service
- County Floodplain Coordinator

The applicant further acknowledges that any Office of Oil and Gas permit in no way overrides, replaces, or nullifies the need for other permits/approvals that may be necessary and further affirms that all needed permits/approvals should be acquired from the appropriate authority before the affected activity is initiated.

Well Operator: Northeast Natural Energy LLC

By:

Hollie Medley 4

Its:

Regulatory Manager

WV Department of Environmental Protection

Tract	Lease Number	Grantor, Lessor, etc.	Grantee, Lessee, etc.	Royalty	Book	Page
Α	WV-061-004154-001	Patricia Bunner	Northeast Natural Energy, LLC	12.5% or Greater	1563	435
В	WV-061-005711-001	Angela L. Chisler	EQT Production Company	12.5% or Greater	1576	416
		EQT Production Company	Northeast Natural Energy, LLC		149	643
С	WV-061-004096-000	Daybrook Church of Christ, f/k/a	Northeast Natural Energy, LLC	12.5% or Greater	1541	816
D	WV-061-002341-000	Judith Roberta Sine	Northeast Natural Energy, LLC	12.5% or Greater	1551	221
E	WV-061-004096-000	Daybrook Church of Christ, f/k/a	Northeast Natural Energy, LLC	12.5% or Greater	1566	727
F	WV-061-003958-000	Everett Barr and Dorothy Barr	Northeast Natural Energy, LLC	12.5% or Greater	1566	694
G	WV-061-005118-000	Edward Baez Jr. and Teresa Baez	Northeast Natural Energy, LLC	12.5% or Greater	1618	779
H	WV-061-003958-000	Everett Barr and Dorothy Barr	Northeast Natural Energy, LLC	12.5% or Greater	1566	694
1	WV-061-005118-000	Edward Baez Jr. and Teresa Baez	Northeast Natural Energy, LLC	12.5% or Greater	1618	779
1	WV-061-003849-000	Edward Baez Jr. and Teresa Baez	Northeast Natural Energy, LLC	12.5% or Greater	1564	272
К	WV-061-004824-001	Joseph and Amber Kavlick	Northeast Natural Energy, LLC	12.5% or Greater	1608	820
K	WV-061-004824-007	Crystal Wise Barlow, a/k/a Crystal	Northeast Natural Energy, LLC	12.5% or Greater	1652	237
K	WV-061-004824-015	David Nelson Pyles	Northeast Natural Energy, LLC	12.5% or Greater	1661	785
K	WV-061-004824-017	Jason Don Pyles	Northeast Natural Energy, LLC	12.5% or Greater	1662	818
K	WV-061-004824-019	Phyllis Elaine Pyles	Northeast Natural Energy, LLC	12.5% or Greater	1686	115
K	WV-061-004824-012	Michael Cunningham	Northeast Natural Energy, LLC	12.5% or Greater	1654	343
K	WV-061-004824-013	Christopher Cunningham	Northeast Natural Energy, LLC	12.5% or Greater	1654	345
K	WV-061-004824-026	Kelly Kubala, a/k/a Kelly Francis-	Northeast Natural Energy, LLC	12.5% or Greater	1718	440
K	WV-061-004824-024	Kimberly Shaw	Northeast Natural Energy, LLC	12.5% or Greater	1717	287
K	WV-061-004824-025	Brian Kubala	Northeast Natural Energy, LLC	12.5% or Greater	1717	289
K	WV-061-004824-023	Shari Sanders	Northeast Natural Energy, LLC	12.5% or Greater	1712	788
K	WV-061-004824-003	Joann R. Taylor	Northeast Natural Energy, LLC	12.5% or Greater	1650	220
K	WV-061-004824-008	Lynn Ann Brower	Northeast Natural Energy, LLC	12.5% or Greater	1652	239
K	WV-061-004824-006	Rodney Merle Wise	Northeast Natural Energy, LLC	12.5% or Greater	1652	235
K	WV-061-004824-014	Ronald S. Aldrich	Northeast Natural Energy, LLC	12.5% or Greater	1654	44
K	WV-061-004824-010	Victor Wise	Northeast Natural Energy, LLC	12.5% or Greater	1653	148
(D)	WV-061-005157-033	John Walter Chisler	Northeast Natural Energy, LLC	12.5% or Greater	1629	202
L	WV-061-005157-034	Dean Burton Chisler	Northeast Natural Energy, LLC	12.5% or Greater	1631	422
L	WV-061-005157-050	FloAnn Herrmann	Northeast Natural Energy, LLC	12.5% or Greater	1650	229
L.	WV-061-005157-047	Donald Jay Brocklesby and Cynthia	Northeast Natural Energy, LLC	12.5% or Greater	1647	512
	WV-061-005157-048	Daniel Paul Brocklesby and Janice	Northeast Natural Energy, LLC	12.5% or Greater	1647	514
112	WV-061-005157-054	Ronald James Breaux	Northeast Natural Energy, LLC	12.5% or Greater	1658	567
L	WV-061-005157-049	Edward Owen Evans	Northeast Natural Energy, LLC	12.5% or Greater	1647	516
1	WV-061-005157-008	Worthy Edward Fox	Northeast Natural Energy, LLC	12.5% or Greater	1621	555
L	WV-061-005157-007	Nancy P. Richter	Northeast Natural Energy, LLC	12.5% or Greater	1621	5530
-CL	WV-061-005157-013	Mildred Keck	Northeast Natural Energy, LLC	12.5% or Greater	1622	76₺≲
TIC	WV-061-005157-003	Franklin Russell Keck	Northeast Natural Energy, LLC	12.5% or Greater	1621	583 A
L	WV-061-005157-011	Avery Clarence Keck	Northeast Natural Energy, LLC	12,5% or Greater	1622	809 8
L	WV-061-005157-025	Mary L. Farrow	Northeast Natural Energy, LLC	12.5% or Greater	1623	1585
L	WV-061-005157-006	Ralph L. Bohon	Northeast Natural Energy, LLC	12.5% or Greater	1621	
L	WV-061-005157-004	Terry Ann Burns	Northeast Natural Energy, LLC	12.5% or Greater	1621	589 2021 585
	WV-061-005157-051	Virginia Hope Keck	Northeast Natural Energy, LLC	12.5% or Greater	1650	趣1

Tract	Lease Number	Grantor, Lessor, etc.	Grantee, Lessee, etc.	Royalty	Book	Page
L	WV-061-005594-006	Judith Elaine Dovel	Northeast Natural Energy, LLC	12.5% or Greater	143	283
L	WV-061-005157-061	Sue Elliott, f/k/a Sue Kerns	Northeast Natural Energy, LLC	12.5% or Greater	1673	281
L	WV-061-005594-005	Juanita Gale Chenault	Northeast Natural Energy, LLC	12.5% or Greater	143	279
L	WV-061-005157-014	Michael E. Phillips	Northeast Natural Energy, LLC	12.5% or Greater	1622	763
L	WV-061-005157-010	Linda K. Brindley	Northeast Natural Energy, LLC	12.5% or Greater	1622	805
L	WV-061-005157-024	Irene M. Douglass	Northeast Natural Energy, LLC	12.5% or Greater	1622	783
L	WV-061-005157-018	Cynthia L. Phillips	Northeast Natural Energy, LLC	12.5% or Greater	1622	771
	WV-061-005157-026	June A. May	Northeast Natural Energy, LLC	12.5% or Greater	1623	160
	WV-061-005157-023	Thomas Daniel Tanner	Northeast Natural Energy, LLC	12.5% or Greater	1622	781
	WV-061-005157-022	Shelby Gene Tanner	Northeast Natural Energy, LLC	12.5% or Greater	1622	779
	WV-061-005157-027	Goldie Opal Hughes	Northeast Natural Energy, LLC	12.5% or Greater	1627	1
1	WV-061-005157-043	Lora Lynn Humble	Northeast Natural Energy, LLC	12.5% or Greater	1647	155
<u>-</u>	WV-061-005157-042	Rachelle Mae Humble	Northeast Natural Energy, LLC	12.5% or Greater	1647	
<u>-</u>	WV-061-005157-046	Danielle M. Kerr	Northeast Natural Energy, LLC	12.5% or Greater	1647	153
<u>L</u>	WV-061-005157-044	Joshua D. Humble	Northeast Natural Energy, LLC			161
L L				12.5% or Greater	1647	157
	WV-061-005157-041	Johnny Bill Humble	Northeast Natural Energy, LLC	12.5% or Greater	1647	151
L	WV-061-005157-045	Pamela Sue Beyer	Northeast Natural Energy, LLC	12.5% or Greater	1647	159
<u>L</u>	WV-061-005594-002	Peter James Humble	Northeast Natural Energy, LLC	12.5% or Greater	1708	200
<u> </u>	WV-061-005157-040	Adrienne Jean Humble	Northeast Natural Energy, LLC	12.5% or Greater	1647	149
<u> </u>	WV-061-005157-053	Frederick David Humble	Northeast Natural Energy, LLC	12.5% or Greater	1657	339
<u>L</u>	WV-061-005157-068	Carol Kay Dillie	Northeast Natural Energy, LLC	12.5% or Greater	1683	265
<u> </u>	WV-061-005157-065	James R. Dillie	Northeast Natural Energy, LLC	12.5% or Greater	1679	282
L	WV-061-005157-066	Tina Dillie	Northeast Natural Energy, LLC	12.5% or Greater	1679	284
L	WV-061-005157-069	Lance Dillie	Northeast Natural Energy, LLC	12.5% or Greater	1683	267
L	WV-061-005594-003	Julie Hauber	Northeast Natural Energy, LLC	12.5% or Greater	143	271
L	WV-061-005157-062	Donna Z. Hillberry	Northeast Natural Energy, LLC	12.5% or Greater	1673	283
L	WV-061-005157-064	Michael A. Riggle	Northeast Natural Energy, LLC	12.5% or Greater	1679	280
L	WV-061-005157-067	Nancy Thompson, fka, Nancy	Northeast Natural Energy, LLC	12.5% or Greater	1680	595
L	WV-061-005157-060	Larry Lee Hillberry	Northeast Natural Energy, LLC	12.5% or Greater	1671	391
L	WV-061-005157-037	Ralph H. Vorhes	Northeast Natural Energy, LLC	12.5% or Greater	1637	748
L	WV-061-005157-016	Charlotte V. Schimansky	Northeast Natural Energy, LLC	12.5% or Greater	1622	767
L	WV-061-005157-002	Norma Jean Vankirk	Northeast Natural Energy, LLC	12.5% or Greater	1621	581
L	WV-061-005157-005	James Blaine Vorhes	Northeast Natural Energy, LLC	12.5% or Greater	1621	587
Ĺ	WV-061-005157-017	Edison Eugene Vorhes	Northeast Natural Energy, LLC	12.5% or Greater	1622	769
L	WV-061-005157-001	John Leroy Hunter	Northeast Natural Energy, LLC	12.5% or Greater	1621	579
L	WV-061-005157-015	David Reed Vorhes	Northeast Natural Energy, LLC	12.5% or Greater	1622	765
L	WV-061-005594-004	Melissa Lynn Cramer	Northeast Natural Energy, LLC	12.5% or Greater	143	275
L	WV-061-005594-007	Duane Robert Hunt	Northeast Natural Energy, LLC	12.5% or Greater	143	287
	WV-061-005157-035	Richard Windle Carrier, Sr.	Northeast Natural Energy, LLC	12.5% or Greater	1635	298 <u>T</u>
<u>-</u>	WV-061-005157-039	William Harold Hunt	Northeast Natural Energy, LLC	12.5% or Greater	1643	
<u>-</u>	WV-061-005157-031	Clemmie Smith	Northeast Natural Energy, LLC	12.5% or Greater		560 % 4513 X
<u> </u>	WV-061-005157-030	Jacquelyn Steiner	Northeast Natural Energy, LLC		1627	
I	WV-061-005157-030 WV-061-005157-021	Deborah Jean Tidd		12.5% or Greater	1627	
1		Michael William Ankrom	Northeast Natural Energy, LLC	12.5% or Greater	1622	117-54
1	WV-061-005157-019		Northeast Natural Energy, LLC	12.5% or Greater	1622	780
L	WV-061-005157-028	Steven Lawrence Ankrom	Northeast Natural Energy, LLC	12.5% or Greater	1627	7021 1021
L	WV-061-005157-029	Gary Robert Ankrom	Northeast Natural Energy, LLC	12.5% or Greater	1627	Ga ₂

Tract	Lease Number	Grantor, Lessor, etc.	Grantee, Lessee, etc.	Royalty	Book	Page
L	WV-061-005157-020	Mark Alan Ankrom	Northeast Natural Energy, LLC	12.5% or Greater	1622	775
1.	WV-061-005594-001	CNX Gas Company, LLC	Northeast Natural Energy, LLC	12.5% or Greater	1682	362
M	WV-061-005542-001	Jackie P. Gum	Northeast Natural Energy, LLC	12.5% or Greater	1662	29
M	WV-061-005157-033	John Walter Chisler	Northeast Natural Energy, LLC	12.5% or Greater	1629	202
M	WV-061-005157-034	Dean Burton Chisler	Northeast Natural Energy, LLC	12.5% or Greater	1631	422
M	WV-061-005157-050	FloAnn Herrmann	Northeast Natural Energy, LLC	12.5% or Greater	1650	229
M	WV-061-005157-047	Donald Jay Brocklesby and Cynthia	Northeast Natural Energy, LLC	12.5% or Greater	1647	512
M	WV-061-005157-048	Daniel Paul Brocklesby and Janice	Northeast Natural Energy, LLC	12.5% or Greater	1647	514
M	WV-061-005157-054	Ronald James Breaux	Northeast Natural Energy, LLC	12.5% or Greater	1658	567
M	WV-061-005157-049	Edward Owen Evans	Northeast Natural Energy, LLC	12.5% or Greater	1647	516
M	WV-061-005157-008	Worthy Edward Fox	Northeast Natural Energy, LLC	12.5% or Greater	1621	555
M	WV-061-005157-007	Nancy P. Richter	Northeast Natural Energy, LLC	12.5% or Greater	1621	553
M	WV-061-005157-013	Mildred Keck	Northeast Natural Energy, LLC	12.5% or Greater	1622	761
M	WV-061-005157-003	Franklin Russell Keck	Northeast Natural Energy, LLC	12.5% or Greater	1621	583
M	WV-061-005157-011	Avery Clarence Keck	Northeast Natural Energy, LLC	12.5% or Greater	1622	807
M	WV-061-005157-025	Mary L. Farrow	Northeast Natural Energy, LLC	12.5% or Greater	1623	158
M	WV-061-005157-006	Ralph L. Bohon	Northeast Natural Energy, LLC	12.5% or Greater	1621	589
M	WV-061-005157-004	Terry Ann Burns	Northeast Natural Energy, LLC	12.5% or Greater	1621	585
M	WV-061-005157-051	Virginia Hope Keck	Northeast Natural Energy, LLC	12.5% or Greater	1650	231
M	WV-061-005542-005	Judith Elaine Dovel	Northeast Natural Energy, LLC	12.5% or Greater	143	263
M	WV-061-005157-061	Sue Elliott	Northeast Natural Energy, LLC	12.5% or Greater	1673	281
M	WV-061-005542-004	Juanita Gale Chenault	Northeast Natural Energy, LLC	12.5% or Greater	143	259
M	WV-061-005157-014	Michael E. Phillips	Northeast Natural Energy, LLC	12.5% or Greater	1622	763
M	WV-061-005157-012	Mildred M. Phillips	Northeast Natural Energy, LLC	12.5% or Greater	1622	809
M	WV-061-005157-010	Līnda K. Brīndley	Northeast Natural Energy, LLC	12.5% or Greater	1622	805
М	WV-061-005157-024	Irene M. Douglass	Northeast Natural Energy, LLC	12.5% or Greater	1622	783
M	WV-061-005157-018	Cynthia L. Phillips	Northeast Natural Energy, LLC	12.5% or Greater	1622	771
M	WV-061-005157-026	June A. May	Northeast Natural Energy, LLC	12.5% or Greater	1623	160
M	WV-061-005157-023	Thomas Daniel Tanner	Northeast Natural Energy, LLC	12.5% or Greater	1622	781
М	WV-061-005157-022	Shelby Gene Tanner	Northeast Natural Energy, LLC	12.5% or Greater	1622	779
M	WV-061-005157-027	Goldie Opal Hughes	Northeast Natural Energy, LLC	12.5% or Greater	1627	1
M	WV-061-005157-043	Laura Lynn Humble	Northeast Natural Energy, LLC	12.5% or Greater	1647	
M	WV-061-005157-043	Rachelle Mae Humble	Northeast Natural Energy, LLC	12.5% or Greater	1647	155 153
M	WV-061-005157-046	Danielle M. Kerr	Northeast Natural Energy, LLC	12.5% or Greater		
M	WV-061-005157-044	Joshua D. Humble	Northeast Natural Energy, LLC	12.5% or Greater	1647 1647	161
M	WV-061-005157-044	Johnny Bill Humble	Northeast Natural Energy, LLC			157
	WV-061-005157-045			12.5% or Greater	1647	151
M	WV-061-005157-043	Pamela Sue Beyer Peter James Humble	Northeast Natural Energy, LLC	12.5% or Greater	1647	159
			Northeast Natural Energy, LLC	12.5% or Greater	1708	206
M	WV-061-005157-040	Adrienne Jean Humble	Northeast Natural Energy, LLC	12.5% or Greater	1647	149 m
M	WV-061-005157-053	Frederick David Humble	Northeast Natural Energy, LLC	12.5% or Greater	1657	339 \$ 5
M	WV-061-005157-068	Carol Kay Dillie	Northeast Natural Energy, LLC	12.5% or Greater	1683	265
M	WV-061-005157-065	James R. Dillie	Northeast Natural Energy, LLC	12.5% or Greater	1679	282 9 9
M	WV-061-005157-066	Tina Dillie	Northeast Natural Energy, LLC	12.5% or Greater	1679	204=-1
M	WV-061-005157-069	Lance Dillie	Northeast Natural Energy, LLC	12.5% or Greater	1683	2670 25 25 25 25 25 25 25 25 25 25 25 25 25
M	WV-061-005542-002	Julie Hauber	Northeast Natural Energy, LLC	12.5% or Greater	143	
M	WV-061-005157-062	Donna Z. Hillberry	Northeast Natural Energy, LLC	12.5% or Greater	1673	288

Tract	Lease Number	Grantor, Lessor, etc.	Grantee, Lessee, etc.	Royalty	Book	Page
M	WV-061-005157-064	Michael A. Riggle	Northeast Natural Energy, LLC	12.5% or Greater	1679	280
M	WV-061-005157-067	Nancy Thomspson	Northeast Natural Energy, LLC	12.5% or Greater	1680	595
M	WV-061-005157-060	Larry Lee Hillberry	Northeast Natural Energy, LLC	12.5% or Greater	1671	391
M	WV-061-005157-037	Ralph H. Vorhes	Northeast Natural Energy, LLC	12.5% or Greater	1637	748
M	WV-061-005157-016	Charlotte V. Schimansky	Northeast Natural Energy, LLC	12.5% or Greater	1622	767
M	WV-061-005157-002	Norma Jean Vankirk	Northeast Natural Energy, LLC	12.5% or Greater	1621	581
M	WV-061-005157-005	James Blaine Vorhes	Northeast Natural Energy, LLC	12.5% or Greater	1621	587
M	WV-061-005157-017	Edison Eugene Vorhes	Northeast Natural Energy, LLC	12.5% or Greater	1622	769
M	WV-061-005157-001	John Leroy Hunter	Northeast Natural Energy, LLC	12.5% or Greater	1621	579
M	WV-061-005157-015	David Reed Vorhes	Northeast Natural Energy, LLC	12.5% or Greater	1622	765
M	WV-061-005542-003	Melissa Lynn Cramer	Northeast Natural Energy, LLC	12.5% or Greater	143	255
M	WV-061-005542-006	Duane Robert Hunt	Northeast Natural Energy, LLC	12.5% or Greater	143	267
M	WV-061-005157-035	Richard Windle Carrier	Northeast Natural Energy, LLC	12.5% or Greater	1635	298
M	WV-061-005157-039	William Harold Hunt	Northeast Natural Energy, LLC	12.5% or Greater	1643	560
M	WV-061-005157-031	Clemmie Smith	Northeast Natural Energy, LLC	12.5% or Greater	1627	451
M	WV-061-005157-030	Jacquelyn Steiner	Northeast Natural Energy, LLC	12.5% or Greater	1627	449
M	WV-061-005157-021	Deborah Jean Tidd	Northeast Natural Energy, LLC	12.5% or Greater	1622	777
M	WV-061-005157-019	Michael William Ankrom	Northeast Natural Energy, LLC	12.5% or Greater	1622	773
M	WV-061-005157-028	Steven Lawrence Ankrom	Northeast Natural Energy, LLC	12.5% or Greater	1627	3
М	WV-061-005157-029	Gary Robert Ankrom	Northeast Natural Energy, LLC	12.5% or Greater	1627	5
M	WV-061-005157-020	Mark Alan Ankrom	Northeast Natural Energy, LLC	12.5% or Greater	1622	775
N	WV-061-005157-033	John Walter Chisler	Northeast Natural Energy, LLC	12.5% or Greater	1629	202
N	WV-061-005157-034	Dean Burton Chisler	Northeast Natural Energy, LLC	12.5% or Greater	1631	422
N	WV-061-005157-050	FloAnn Herrmann	Northeast Natural Energy, LLC	12.5% or Greater	1650	229
N	WV-061-005157-047	Donald Jay Brocklesby and Cynthia	Northeast Natural Energy, LLC	12.5% or Greater	1647	512
N	WV-061-005157-048	Daniel Paul Brocklesby and Janice	Northeast Natural Energy, LLC	12.5% or Greater	1647	514
N	WV-061-005157-054	Ronald James Breaux	Northeast Natural Energy, LLC	12.5% or Greater	1658	567
N	WV-061-005157-049	Edward Owen Evans	Northeast Natural Energy, LLC	12.5% or Greater	1647	516
N	WV-061-005157-008	Worthy Edward Fox, Jr.	Northeast Natural Energy, LLC	12.5% or Greater	1621	555
N	WV-061-005157-007	Nancy P. Richter	Northeast Natural Energy, LLC	12.5% or Greater	1621	553
N	WV-061-005157-013	Mildred Keck	Northeast Natural Energy, LLC	12.5% or Greater	1622	761
N	WV-061-005157-003	Franklin Russell Keck	Northeast Natural Energy, LLC	12.5% or Greater	1621	583
N	WV-061-005157-011	Avery Clarence Keck	Northeast Natural Energy, LLC	12.5% or Greater	1622	807
N	WV-061-005157-025	Mary L. Farrow	Northeast Natural Energy, LLC	12.5% or Greater	1623	158
N	WV-061-005157-006	Ralph L. Bohon	Northeast Natural Energy, LLC	12.5% or Greater	1621	589
N	WV-061-005157-004	Terry Ann Burns	Northeast Natural Energy, LLC	12.5% or Greater	1621	585
N	WV-061-005157-051	Virginia Hope Keck	Northeast Natural Energy, LLC	12.5% or Greater	1650	231
N	WV-061-005594-004	Judith Elaine Dovel	Northeast Natural Energy, LLC	12.5% or Greater	143	283
N	WV-061-005157-061	Sue Elliott, f/k/a Sue Kerns	Northeast Natural Energy, LLC	12.5% or Greater	1673	281
N	WV-061-005594-005	Juanita Gale Chenault	Northeast Natural Energy, LLC	12.5% or Greater	143	279
N	WV-061-005157-014	Michael E. Phillips	Northeast Natural Energy, LLC	12.5% or Greater	1622	763
N	WV-061-005157-010	Linda K. Brindley	Northeast Natural Energy, LLC	12.5% or Greater	1622	805
N	WV-061-005157-024	Irene M. Douglass	Northeast Natural Energy, LLC	12.5% or Greater	1622	783
N	WV-061-005157-018	Cynthia L. Phillips	Northeast Natural Energy, LLC	12.5% or Greater	1622	777
N	WV-061-005157-026	June A. May	Northeast Natural Energy, LLC	12.5% or Greater	1623	160 03 0
N	WV-061-005157-023	Thomas Daniel Tanner	Northeast Natural Energy, LLC	12.5% or Greater	1622	781 25 ~
	111111111111111111111111111111111111111	The street comments at the	Wilder America Brita Off and	20,010,010,010,01		781 CO21

Tract	Lease Number	Grantor, Lessor, etc.	Grantee, Lessee, etc.	Royalty	Book	Page
N	WV-061-005157-022	Shelby Gene Tanner	Northeast Natural Energy, LLC	12.5% or Greater	1622	779
N	WV-061-005157-027	Goldie Opal Hughes	Northeast Natural Energy, LLC	12.5% or Greater	1627	1
N	WV-061-005157-043	Laura Lynn Humble	Northeast Natural Energy, LLC	12.5% or Greater	1647	155
N	WV-061-005157-042	Rachelle Mae Humble	Northeast Natural Energy, LLC	12.5% or Greater	1647	153
N	WV-061-005157-046	Danielle M. Kerr	Northeast Natural Energy, LLC	12.5% or Greater	1647	161
N	WV-061-005157-044	Joshua D. Humble	Northeast Natural Energy, LLC	12.5% or Greater	1647	157
N	WV-061-005157-041	Johnny Bill Humble	Northeast Natural Energy, LLC	12.5% or Greater	1647	151
N	WV-061-005157-045	Pamela Sue Beyer	Northeast Natural Energy, LLC	12.5% or Greater	1647	159
N	WV-061-005594-002	Peter James Humble	Northeast Natural Energy, LLC	12.5% or Greater	1708	200
N	WV-061-005157-040	Adrienne Jean Humble	Northeast Natural Energy, LLC	12.5% or Greater	1647	149
N	WV-061-005157-053	Frederick David Humble	Northeast Natural Energy, LLC	12.5% or Greater	1657	339
N	WV-061-005157-068	Carol Kay Dillie	Northeast Natural Energy, LLC	12.5% or Greater	1683	265
N	WV-061-005157-065	James R. Dillie	Northeast Natural Energy, LLC	12.5% or Greater	1679	282
N	WV-061-005157-066	Tina Dillie	Northeast Natural Energy, LLC	12.5% or Greater	1679	284
N	WV-061-005157-069	Lance Dillie	Northeast Natural Energy, LLC	12.5% or Greater	1683	267
N	WV-061-005594-003	Julie Hauber, f/k/a Julie Dillie	Northeast Natural Energy, LLC	12.5% or Greater	143	271
N	WV-061-005157-062	Donna Z. Hillberry	Northeast Natural Energy, LLC	12.5% or Greater	1673	283
N	WV-061-005157-064	Michael A. Riggle	Northeast Natural Energy, LLC	12.5% or Greater	1679	280
N	WV-061-005157-067 N	lancy Thompson, fka Nancy Riggle	Northeast Natural Energy, LLC	12.5% or Greater	1680	595
N	WV-061-005157-060	Larry Lee Hillberry	Northeast Natural Energy, LLC	12.5% or Greater	1671	391
N	WV-061-005157-037	Ralph H. Vorhes	Northeast Natural Energy, LLC	12.5% or Greater	1637	748
N	WV-061-005157-016	Charlotte V. Schimansky	Northeast Natural Energy, LLC	12.5% or Greater	1622	767
N	WV-061-005157-002	Norma Jean Vankirk	Northeast Natural Energy, LLC	12.5% or Greater	1621	581
N	WV-061-005157-005	James Blaine Vorhes	Northeast Natural Energy, LLC	12.5% or Greater	1621	587
N	WV-061-005157-017	Edison Eugene Vorhes	Northeast Natural Energy, LLC	12.5% or Greater	1622	769
N	WV-061-005157-001	John Leroy Hunter	Northeast Natural Energy, LLC	12.5% or Greater	1621	579
N	WV-061-005157-015	David Reed Vorhes	Northeast Natural Energy, LLC	12.5% or Greater	1622	765
N	WV-061-005594-004	Melissa Lynn Cramer	Northeast Natural Energy, LLC	12.5% or Greater	143	275
N	WV-061-005594-007	Duane Robert Hunt	Northeast Natural Energy, LLC	12.5% or Greater	143	287
N	WV-061-005157-035	Richard Windle Carrier, Sr.	Northeast Natural Energy, LLC	12.5% or Greater	1635	298
N	WV-061-005157-039	William Harold Hunt	Northeast Natural Energy, LLC	12.5% or Greater	1643	560
N	WV-061-005157-031	Clemmie Smith	Northeast Natural Energy, LLC	12.5% or Greater	1627	451
N	WV-061-005157-030	Jacquelyn Steiner	Northeast Natural Energy, LLC	12.5% or Greater	1627	449
N	WV-061-005157-021	Deborah Jean Tidd	Northeast Natural Energy, LLC	12.5% or Greater	1622	777
N	WV-061-005157-019	Michael William Ankrom	Northeast Natural Energy, LLC	12.5% or Greater	1622	773
N	WV-061-005157-028	Steven Lawrence Ankrom	Northeast Natural Energy, LLC	12.5% or Greater	1627	3
N	WV-061-005157-029	Gary Robert Ankrom	Northeast Natural Energy, LLC	12.5% or Greater	1627	5
N	WV-061-005157-020	Mark Alan Ankrom	Northeast Natural Energy, LLC	12.5% or Greater	1622	775
N	WV-061-005594-001	CNX Gas Company	Northeast Natural Energy LLC	12.5% or Greater	1682	362
0	WV-061-003893-002	Anna D. Nice	Northeast Natural Energy, LLC	12.5% or Greater	1566	692 💆
0	WV-061-004843-003	Byron D. Tennant	Northeast Natural Energy, LLC	12.5% or Greater	1612	200 5
0	WV-061-005162-002	Charles Allen Tennant	Northeast Natural Energy, LLC	12.5% or Greater	1621	64030
0	WV-061-004843-002	David K Tennant	Northeast Natural Energy, LLC	12.5% or Greater	1612	17,000
0	WV-061-005339-017	Della Mae Tennant	Northeast Natural Energy, LLC	12.5% or Greater	1682	10-4
0	WV-061-005383-002	Diane Weaver Tennant	Northeast Natural Energy, LLC	12.5% or Greater	1638	346 F = 684 F >
0	WV-061-005339-002	Dianne L. Miller	Northeast Natural Energy, LLC	12.5% or Greater	1661	684 ⁻⁹ 20

Tract	Lease Number	Grantor, Lessor, etc.	Grantee, Lessee, etc.	Royalty	Book	Page
0	WV-061-005462-001	Gregory J. Miller	Northeast Natural Energy, LLC	12.5% or Greater	1643	336
0	WV-061-005339-010	James Arnold Tennant	Northeast Natural Energy, LLC	12.5% or Greater	1675	232
0	WV-061-005162-005	James Earl Reed	Northeast Natural Energy, LLC	12.5% or Greater	1630	165
0	WV-061-005339-004	Jeffrey Cole Bell	Northeast Natural Energy, LLC	12.5% or Greater	1666	135
0	WV-061-005339-012	Jennifer Sue Tennant, a/k/a	Northeast Natural Energy, LLC	12.5% or Greater	1675	236
0	WV-061-005339-009	Jimmie J. Tennant	Northeast Natural Energy, LLC	12.5% or Greater	1670	78
0	WV-061-005339-019	John E. Tennant	Northeast Natural Energy, LLC	12.5% or Greater	1682	348
0	WV-061-005339-015	Julia Ann Minervino	Northeast Natural Energy, LLC	12.5% or Greater	1680	650
0	WV-061-005383-003	Julie A. Plummer	Northeast Natural Energy, LLC	12.5% or Greater	1643	348
0	WV-061-005339-020	LaDonna Patrice Bosse	Northeast Natural Energy, LLC	12.5% or Greater	1683	275
0	WV-061-004843-001	Loretta K. Tennant Fordyce	Northeast Natural Energy, LLC	12.5% or Greater	1612	196
0	WV-061-005162-006	Luther Bearl Reed	Northeast Natural Energy, LLC	12.5% or Greater	1630	209
0	WV-061-005339-016	Marilesa W. Yost	Northeast Natural Energy, LLC	12.5% or Greater	1682	267
0	WV-061-005339-014	Marvin Lee Tennant	Northeast Natural Energy, LLC	12.5% or Greater	1680	648
0	WV-061-005356-001	Marilesa W. Yost	Northeast Natural Energy, LLC	12.5% or Greater	1636	225
0	WV-061-005339-013	Mary E. Chapman	Northeast Natural Energy, LLC	12.5% or Greater	1680	646
0	WV-061-005339-003	Richard A. Miller	Northeast Natural Energy, LLC	12.5% or Greater	1661	823
0	WV-061-005537-001	Richard Adrian Tennant	Northeast Natural Energy, LLC	12.5% or Greater	1658	710
0	WV-061-005162-001	Richard E. Miller	Northeast Natural Energy, LLC	12.5% or Greater	1621	563
0	WV-061-005162-004	Robert L. Miller	Northeast Natural Energy, LLC	12.5% or Greater	1628	553
0	WV-061-005383-001	Ruth Ellen Ammons Reed	Northeast Natural Energy, LLC	12.5% or Greater	1638	682
0	WV-061-005162-003	Sammie D. Riggs	Northeast Natural Energy, LLC	12.5% or Greater	1627	494
0	WV-061-005339-011	Sheila Marie Lawson	Northeast Natural Energy, LLC	12.5% or Greater	1675	234
0	WV-061-003893-001	Shirley Jean Tennant Simpson	Northeast Natural Energy, LLC	12.5% or Greater	1564	270
0	WV-061-005339-008	Vonda Joyce Charlton	Northeast Natural Energy, LLC	12.5% or Greater	1670	76
P	WV-061-005415-001	Kevin K. Chumney and Janet L.	Northeast Natural Energy, LLC	12.5% or Greater	1648	249
P	WV-061-004904-001	Joseph Richard Sollars	Northeast Natural Energy, LLC	12.5% or Greater	1612	419
Q	WV-061-004192-001	WV Minerals, Inc.	Northeast Natural Energy, LLC	12.5% or Greater	1567	687
R	WV-061-003860-001	Shuman, Inc.	Northeast Natural Energy, LLC	12.5% or Greater	1551	101.
R	WV-061-003769-004	Herbert E. Hamilton	Northeast Natural Energy, LLC	12.5% or Greater	1523	411
R	WV-061-003769-003	Jason P. Hamilton	Northeast Natural Energy, LLC	12.5% or Greater	1526	68
R	WV-061-003769-002	Britten E. Hamilton	Northeast Natural Energy, LLC	12.5% or Greater	1517	407
R	WV-061-003769-001	John L. Hamilton	Northeast Natural Energy, LLC	12.5% or Greater	1517	419
S	WV-061-003643-001	Gayle Moore	Northeast Natural Energy, LLC	12.5% or Greater	1538	264
S	WV-061-005328-001	John C. Jones	Northeast Natural Energy, LLC	12.5% or Greater	1635	490
S	WV-061-005328-002	Janet D. Crabtree	Northeast Natural Energy, LLC	12.5% or Greater	1635	492
S	WV-061-005328-004	Loruma B. Brokaw	Northeast Natural Energy, LLC	12.5% or Greater	1636	227
S	WV-061-005547-001	Stephen A. Jones	Northeast Natural Energy, LLC	12.5% or Greater	1565	834
S	WV-061-005328-005	Trisha McGill	Northeast Natural Energy, LLC	12.5% or Greater	1638	642
S	WV-061-005328-003	Thomas D. Jones	Northeast Natural Energy, LLC	12.5% or Greater	1636	21757
S	WV-061-003757-001	James E. Kallas	Northeast Natural Energy, LLC	12.5% or Greater	1557	492 =
S	WV-061-004072-009	Conrad Tennant Jr.	Northeast Natural Energy, LLC	12.5% or Greater	1566	733 A
S	WV-061-004072-001	James Nicholson	Northeast Natural Energy, LLC	12.5% or Greater	1565	5135
S	WV-061-004072-004	Charlotta M. Simpson	Northeast Natural Energy, LLC	12.5% or Greater	1566	121
S	WV-061-004072-007	Diana S. Walsh	Northeast Natural Energy, LLC	12.5% or Greater	1566	47-7
S	WV-061-004072-005	Joseph B. Nicholson	Northeast Natural Energy, LLC	12.5% or Greater	1565	202

Tract	Lease Number	Grantor, Lessor, etc.	Grantee, Lessee, etc.	Royalty	Book	Page
S	WV-061-004072-002	Deborah A. Haught	Northeast Natural Energy, LLC	12.5% or Greater	1565	513
S	WV-061-004072-003	Jeffrey L. Nicholson	Northeast Natural Energy, LLC	12.5% or Greater	1565	849
S	WV-061-004072-006	Linda Lee Brown	Northeast Natural Energy, LLC	12.5% or Greater	1566	333
S	WV-061-004072-008	David Nicholson	Northeast Natural Energy, LLC	12.5% or Greater	1566	696
S	WV-061-003646-002	Gary R. Filbey	Northeast Natural Energy, LLC	12.5% or Greater	1454	448
S	WV-061-003646-003	Richard L. Filbey	Northeast Natural Energy, LLC	12.5% or Greater	1550	308
S	WV-061-003646-004	Janet L. McMillen	Northeast Natural Energy, LLC	12.5% or Greater	1538	520
S	WV-061-003680-001	Charles A. Filbey	Northeast Natural Energy, LLC	12.5% or Greater	1538	294
S	WV-061-003698-006	DD Groves, f/k/a DD Roby	Northeast Natural Energy, LLC	12.5% or Greater	1712	780
S	WV-061-003698-005	KB Kibbe	Northeast Natural Energy, LLC	12.5% or Greater	1712	778
S	WV-061-003680-005	Susan L. James	Northeast Natural Energy, LLC	12.5% or Greater	1565	511
S	WV-061-003680-003	Mark Tennant	Northeast Natural Energy, LLC	12.5% or Greater	1566	735
S	WV-061-003861-002	Donald L. Miller	Northeast Natural Energy, LLC	12.5% or Greater	1564	223
S	WV-061-003861-001	Charles R. Miller	Northeast Natural Energy, LLC	12.5% or Greater	1553	124
S	WV-061-003697-002	Linda L. Barker	Northeast Natural Energy, LLC	12.5% or Greater	1564	564
S	WV-061-003697-005	Susan R. Edwards	Northeast Natural Energy, LLC	12.5% or Greater	1564	547
S	WV-061-003697-004	Robert D. Gump, Jr.	Northeast Natural Energy, LLC	12.5% or Greater	1560	123
S	WV-061-003697-006	Rhonda E. Taylor	Northeast Natural Energy, LLC	12.5% or Greater	1564	568
S	WV-061-003646-006	Brian E. Davis	Northeast Natural Energy, LLC	12.5% or Greater	1554	453
S	WV-061-003698-004	Charles B. Davis	Northeast Natural Energy, LLC	12.5% or Greater	1555	366
S	WV-061-003850-001	Shirley Marlene Hollandsworth	Northeast Natural Energy, LLC	12.5% or Greater	1563	127
S	WV-061-003646-008	WOG Minerals, LLC	Northeast Natural Energy, LLC	12.5% or Greater	1713	253
S	WV-061-003698-001	Larry Rush	Northeast Natural Energy, LLC	12.5% or Greater	1538	268
S	WV-061-003698-002	Tana D. Butler	Northeast Natural Energy, LLC	12.5% or Greater	1539	339
S	WV-061-003680-007	Todd Rupert	Northeast Natural Energy, LLC	12.5% or Greater	1641	320
S	WV-061-003747-001	Correll Cummins	Northeast Natural Energy, LLC	12.5% or Greater	1542	98
S	WV-061-003680-002	Wilma Williams	Northeast Natural Energy, LLC	12.5% or Greater	1538	408
S	WV-061-003656-005	Susan Gail Moore	Northeast Natural Energy, LLC	12.5% or Greater	1545	342
S	WV-061-003656-006	Jerry Wayne Moore	Northeast Natural Energy, LLC	12.5% or Greater	1545	340
S	WV-061-003656-004	Richard Lane Moore	Northeast Natural Energy, LLC	12.5% or Greater	1547	830
S	WV-061-003656-003	Robert Lynn Moore	Northeast Natural Energy, LLC	12.5% or Greater	1545	478
S	WV-061-004867-004	Judith Wilson	Northeast Natural Energy, LLC	12.5% or Greater	1611	233
S	WV-061-004867-002	Jacqueline C. Cowell	Northeast Natural Energy, LLC	12.5% or Greater	1611	229
S	WV-061-004867-003	Joyce A. Clark	Northeast Natural Energy, LLC	12.5% or Greater	1611	231
S	WV-061-004867-005	Jerry L. Wilson	Northeast Natural Energy, LLC	12.5% or Greater	1611	235
S	WV-061-004867-001	Jeffrey L. Wilson	Northeast Natural Energy, LLC	12.5% or Greater	1611	227
S	WV-061-004867-006	Janice K. Wilson	Northeast Natural Energy, LLC	12.5% or Greater	1611	237
S	WV-061-004867-007	James L. Wilson	Northeast Natural Energy, LLC	12.5% or Greater	1611	239
S	WV-061-003656-001	Joseph Anthony Haught	Northeast Natural Energy, LLC	12.5% or Greater	1539	47 \$ 7
S	WV-061-003656-002	Mary V. Cole	Northeast Natural Energy, LLC	12.5% or Greater	1538	
S	WV-061-003984-001	Marilyn Moore	Northeast Natural Energy, LLC	12.5% or Greater	1565	584 W O
S	WV-061-005372-001	Randall E. Dinius	Northeast Natural Energy, LLC	12.5% or Greater	1637	5990 S
S	WV-061-003934-002	Daniel G. Dinus	Northeast Natural Energy, LLC	12.5% or Greater	1566	# F C
S	WV-061-003656-009	Adrian Kyle Wells II	Northeast Natural Energy, LLC	12.5% or Greater	1562	
S	WV-061-003656-008	David Lee Wells	Northeast Natural Energy, LLC	12.5% or Greater	1562	
S	WV-061-003656-010	Lelia kimberly Wells Fournet	Northeast Natural Energy, LLC	12.5% or Greater	1566	\$70 Cas
<u> </u>	1 111 301 003030-010	Lena Kimberry Wells Fourtiet	1 Hortifeast Natural Lifelgy, LLC	12.5% Of Gleater	1 1300	<u> </u>

Tract	Lease Number	Grantor, Lessor, etc.	Grantee, Lessee, etc.	Royalty	Book	Page
S	WV-061-003656-007	Olivia Keth Wells Sullivan	Northeast Natural Energy, LLC	12.5% or Greater	1566	743
S	WV-061-003694-002	Judy Rose	Northeast Natural Energy, LLC	12.5% or Greater	1539	52
S	WV-061-003694-001	Malorie Jane Evans, f/k/a Jane	Northeast Natural Energy, LLC	12.5% or Greater	1539	39
S	WV-061-005349-001	Jo Statler	Northeast Natural Energy, LLC	12.5% or Greater	1642	170
S	WV-061-003867-001	Cliff Wilson	Northeast Natural Energy, LLC	12.5% or Greater	1566	5
S	WV-061-003698-003	Russel D. Yost	Northeast Natural Energy, LLC	12.5% or Greater	1560	266
S	WV-061-003646-001	Jack L. Yost	Northeast Natural Energy, LLC	12.5% or Greater	1536	620
S	WV-061-004867-008	Stone Hill Mineral Holdings	Northeast Natural Energy, LLC	12.5% or Greater	1702	1
T	WV-061-003680-002	Wilma Williams	Northeast Natural Energy, LLC	12.5% or Greater	1538	408
T	WV-061-003656-009	Adrian Kyle Wells II	Northeast Natural Energy, LLC	12.5% or Greater	1562	393
T	WV-061-003646-006	Brian Davis, a/k/a Brian E. Davis	Northeast Natural Energy, LLC	12.5% or Greater	1554	453
T	WV-061-003680-001	Charles A. Filbey	Northeast Natural Energy, LLC	12.5% or Greater	1538	294
T	WV-061-003698-004	Charles B. Davis a/k/a Charles	Northeast Natural Energy, LLC	12.5% or Greater	1555	366
T	WV-061-003861-001	Charles R. Miller	Northeast Natural Energy, LLC	12.5% or Greater	1553	124
T	WV-061-004072-004	Charlotta M. Simpson	Northeast Natural Energy, LLC	12.5% or Greater	1566	1
T	WV-061-003867-001	Cliff Wilson a/k/a Cliff Evan Wilson	Northeast Natural Energy, LLC	12.5% or Greater	1566	5
T	WV-061-004072-009	Conrad Tennant Jr.	Northeast Natural Energy, LLC	12.5% or Greater	1566	733
T	WV-061-003934-002	Daniel G. Dinius	Northeast Natural Energy, LLC	12.5% or Greater	1566	3
T	WV-061-003656-008	David Lee Wells	Northeast Natural Energy, LLC	12.5% or Greater	1562	395
T	WV-061-004072-008	David Nicholson	Northeast Natural Energy, LLC	12.5% or Greater	1566	696
T	WV-061-004072-002	Deborah A. Haught	Northeast Natural Energy, LLC	12.5% or Greater	1565	513
T	WV-061-004072-007	Diana S. Walsh	Northeast Natural Energy, LLC	12.5% or Greater	1566	741
T	WV-061-003861-002	Donald L. Miller	Northeast Natural Energy, LLC	12.5% or Greater	1564	223
T	WV-061-005628-001	Stone Hill Minerals Holdings, LLC	Northeast Natural Energy, LLC	12.5% or Greater	1693	230
T	WV-061-003646-002	Gary Filbey a/k/a Gary R. Filbey	Northeast Natural Energy, LLC	12.5% or Greater	1454	448
T	WV-061-003643-001	Gayle Moore	Northeast Natural Energy, LLC	12.5% or Greater	1538	264
T	WV-061-003646-001	Jack L. Yost	Northeast Natural Energy, LLC	12.5% or Greater	1536	620
T	WV-061-003757-001	James E. Kallas	Northeast Natural Energy, LLC	12.5% or Greater	1557	492
1	WV-061-004072-001	James Nicholson	Northeast Natural Energy, LLC	12.5% or Greater	1565	515
T	WV-061-005328-002	Janet D. Crabtree	Northeast Natural Energy, LLC	12.5% or Greater	1635	492
T	WV-061-003646-004	Janet L. McMillen	Northeast Natural Energy, LLC	12.5% or Greater	1538	520
T	WV-061-004072-003	Jeffrey L. Nicholson	Northeast Natural Energy, LLC	12.5% or Greater	1565	849
T	WV-061-003656-006	Jerry Wayne Moore	Northeast Natural Energy, LLC	12.5% or Greater	1545	340
T	WV-061-005349-001	Jo Statler	Northeast Natural Energy, LLC	12.5% or Greater	1642	170
T'	WV-061-005328-001	John C. Jones	Northeast Natural Energy, LLC	12.5% or Greater	1635	490
T.	WV-061-003934-001	John W. Stiegemeier	Northeast Natural Energy, LLC	12.5% or Greater	1568	105
T	WV-061-003656-001	Joseph Anthony Haught	Northeast Natural Energy, LLC	12.5% or Greater	1539	475
T	WV-061-004072-005	Joseph B. Nicholson	Northeast Natural Energy, LLC	12.5% or Greater	1565	517
T	WV-061-003694-002	Judy Rose	Northeast Natural Energy, LLC	12.5% or Greater	1539	52
J.T.	WV-061-003698-001	Larry Rush	Northeast Natural Energy, LLC	12.5% or Greater	1538	268
T	WV-061-003656-010	Lelia kimberly Wells Fournet	Northeast Natural Energy, LLC	12.5% or Greater	1566	723
T	WV-061-003697-002	Linda L. Barker	Northeast Natural Energy, LLC	12.5% or Greater	1564	564
T	WV-061-004072-006	Linda Lee Brown	Northeast Natural Energy, LLC	12.5% or Greater	1566	333 99
T	WV-061-005328-004	Loruma B. Brokaw	Northeast Natural Energy, LLC	12.5% or Greater	1636	227
T	WV-061-003747-001	Mabel Cummins	Northeast Natural Energy, LLC	12.5% or Greater	1542	98 88
T	WV-061-003694-001	Malorie Jane Evans	Northeast Natural Energy, LLC	12.5% or Greater	1539	39 00

Office of Cultury Gas

ion

Tract	Lease Number	Grantor, Lessor, etc.	Grantee, Lessee, etc.	Royalty	Book	Page
T	WV-061-003984-001	Marilyn Moore	Northeast Natural Energy, LLC	12,5% or Greater	1565	519
T	WV-061-003680-003	Mark Tennant	Northeast Natural Energy, LLC	12.5% or Greater	1566	735
T	WV-061-003656-002	Mary V. Cole	Northeast Natural Energy, LLC	12.5% or Greater	1538	584
T	WV-061-003656-007	Olivia Keth Wells Sullivan	Northeast Natural Energy, LLC	12.5% or Greater	1566	743
T	WV-061-005372-001	Randall E. Dinius	Northeast Natural Energy, LLC	12.5% or Greater	1637	593
T	WV-061-003697-006	Rhonda E. Taylor	Northeast Natural Energy, LLC	12.5% or Greater	1564	568
T	WV-061-003646-003	Richard L. Filbey	Northeast Natural Energy, LLC	12.5% or Greater	1550	308
T	WV-061-003656-004	Richard Lane Moore	Northeast Natural Energy, LLC	12.5% or Greater	1547	830
T	WV-061-004702-001	Robert C. Filbey	Northeast Natural Energy, LLC	12.5% or Greater	1605	317
T	WV-061-003697-004	Robert D. Gump	Northeast Natural Energy, LLC	12.5% or Greater	1560	123
T	WV-061-003656-003	Robert Lynn Moore	Northeast Natural Energy, LLC	12.5% or Greater	1545	478
T	WV-061-003698-003	Russle D. Yost	Northeast Natural Energy, LLC	12.5% or Greater	1560	266
T	WV-061-003850-001	Shirley Marlene Hollandsworth	Northeast Natural Energy, LLC	12.5% or Greater	1563	127
T	WV-061-005547-001	Stephen A. Jones	Northeast Natural Energy, LLC	12.5% or Greater	1662	755
T	WV-061-003656-005	Susan Gail Moore	Northeast Natural Energy, LLC	12.5% or Greater	1545	342
Т	WV-061-003680-005	Susan L. James	Northeast Natural Energy, LLC	12.5% or Greater	1565	511
T	WV-061-003697-005	Susan R. Edwards	Northeast Natural Energy, LLC	12.5% or Greater	1564	547
Ť	WV-061-003698-002	Tana Butler	Northeast Natural Energy, LLC	12.5% or Greater	1539	339
T	WV-061-005328-003	Thomas D. Jones	Northeast Natural Energy, LLC	12.5% or Greater	1636	217
T	WV-061-003680-007	Todd Rupert	Northeast Natural Energy, LLC	12.5% or Greater	1641	320
T	WV-061-005328-005	Trisha McGill	Northeast Natural Energy, LLC	12.5% or Greater	1638	642
U	WV-061-003414-006	Steven Burl Britvec	Northeast Natural Energy LLC	12.5% or Greater	1628	311
U	WV-061-003414-008	Mary Ann Raley	Northeast Natural Energy LLC	12.5% or Greater	1628	315
U	WV-061-003414-007	Barbara Kay Brookover	Northeast Natural Energy LLC	12.5% or Greater	1628	313
U	WV-061-003414-013	David Marko	Northeast Natural Energy LLC	12.5% or Greater	1517	30
U	WV-061-003414-010	Krista Burke	Northeast Natural Energy LLC	12,5% or Greater	1687	592
٧	WV-061-002884-017	George McCoy	Northeast Natural Energy LLC	12.5% or Greater	1719	796
٧	WV-061-002884-018	Patricia McCoy	Northeast Natural Energy LLC	12.5% or Greater	1721	457
W	WV-061-004066-001	William L. Tennant	Northeast Natural Energy LLC	12.5% or Greater	1563	773
W	WV-061-001756-029	Lindsay John Tennant	Northeast Natural Energy LLC	12,5% or Greater	1687	186
W	WV-061-004066-002	Jesse Thomas Tennant Jr.	Northeast Natural Energy LLC	12.5% or Greater	1563	83
W	WV-061-001756-026	Herbert Earl Hamilton	Northeast Natural Energy LLC	12,5% or Greater	1679	236
W	111 000 000 000	Susan Rose Price	Northeast Natural Energy LLC	12.5% or Greater	1397	523
W	WV-061-001756-020	David L. and Susan Rose Price	Northeast Natural Energy LLC	12.5% or Greater	1612	17
W	WV-061-005412-003	Betty Louise Tennant	Northeast Natural Energy LLC	12.5% or Greater	1643	324
W	WV-061-001756-022	Rosemary M. Saunders	Northeast Natural Energy LLC	12.5% or Greater	1675	171
W	WV-061-001756-028	Georgia Ellen Tennant a/k/a	Northeast Natural Energy LLC	12.5% or Greater	1687	184
W	WV-061-001756-021	Jesse Martin Tennant	Northeast Natural Energy LLC	12.5% or Greater	1673	272
W	WV-061-001756-027	Robert D. Kerns	Northeast Natural Energy LLC	12.5% or Greater	1681	
W	WV-061-001736-027	Brandi Rubeshaw	Northeast Natural Energy LLC	12.5% or Greater	1564	671 145 🗸
W	WV-061-005412-004	James Paul Rush	Northeast Natural Energy LLC	12.5% or Greater	1564	34 9 8
W	WV-061-003412-004 WV-061-001756-024	Nancy Joe Wilson Dille	Northeast Natural Energy LLC			77 100
W	WV-061-001756-025	Amber Lou Wilson Kavlick	Northeast Natural Energy LLC	12.5% or Greater	1678	
W	WV-061-001756-023	Amanda Jo Wilson Tennant		12.5% or Greater	1678	273
W			Northeast Natural Energy LLC	12.5% or Greater	1678	40204
W	WV-061-003969-003	Steven Burl Britvec	Northeast Natural Energy LLC	12.5% or Greater	1562	418
VV	WV-061-003969-002	Mary Ann Raley	Northeast Natural Energy LLC	12.5% or Greater	1564	48.9

Tract	Lease Number	Grantor, Lessor, etc.	Grantee, Lessee, etc.	Royalty	Book	Page
W	WV-061-003989-001	Barbara Kay Brookover	Northeast Natural Energy LLC	12.5% or Greater	1564	321
W	WV-061-003969-004	David Marko	Northeast Natural Energy LLC	12.5% or Greater	1564	545
W	WV-061-003969-001	Krista Burke	Northeast Natural Energy LLC	12.5% or Greater	1564	562
X	WV-061-003539-003	Charles Edward Bennett Jr.	Northeast Natural Energy LLC	12.5% or Greater	1538	348
X	WV-061-003539-012	Georgia Ellen Tennant a/k/a	Northeast Natural Energy LLC	12.5% or Greater	1684	434
X	WV-061-003539-004	Amy Lynn Trickett,	Northeast Natural Energy LLC	12.5% or Greater	1568	246
X	WV-061-002472-004	Daniel M. Copeland	Northeast Natural Energy LLC	12.5% or Greater	1427	190
X	WV-061-002472-002	Jimmie Dell Copeland	Northeast Natural Energy LLC	12.5% or Greater	1427	130
X	WV-061-003539-006	John Max Copeland III	Northeast Natural Energy LLC	12.5% or Greater	1641	314
X	WV-061-002472-005	Mary. L Copeland, interest of	Northeast Natural Energy LLC	12.5% or Greater	1425	682
X	WV-061-002472-001	Eileen Matteo, heir of Robert Lyle	Northeast Natural Energy LLC	12.5% or Greater	1426	117
X	WV-061-002472-001	Randolph Copeland, heir of Robert	Northeast Natural Energy LLC	12.5% or Greater	1.426	117
X	WV-061-002472-001	Nancy Copeland, heir of Robert	Northeast Natural Energy LLC	12.5% or Greater	1426	117
X	WV-061-002472-001	Mona Caskey, heir of Robert Lyle	Northeast Natural Energy LLC	12.5% or Greater	1426	117
X	WV-061-002472-001	Carissa Copeland, heir of Robert	Northeast Natural Energy LLC	12.5% or Greater	1426	117
X	WV-061-002472-001	Melissa Wilson, heir of Robert Lyle	Northeast Natural Energy LLC	12.5% or Greater	1426	117
X	WV-061-001552-020	Janie Louis Gram	Northeast Natural Energy LLC	12.5% or Greater	1635	528
X	WV-061-003539-007	Deborah S. Hayhurt	Northeast Natural Energy LLC	12.5% or Greater	1647	23
X	WV-061-001552-018	Judy Ann Heston	Northeast Natural Energy LLC	12.5% or Greater	1630	187
X	WV-061-001552-021	Denzil Ray Hibbs	Northeast Natural Energy LLC	12.5% or Greater	1647	11
X	WV-061-001552-019	Donnie Fay Hibbs	Northeast Natural Energy LLC	12.5% or Greater	1635	340
X	WV-061-001552-023	John W. Higgins	Northeast Natural Energy LLC	12.5% or Greater	1647	15
Х	WV-061-001552-012;	Paula E. Higgins	Northeast Natural Energy LLC	12.5% or Greater	1395; 1396	96; 140
X	WV-061-001552-022	Mary L. Ogawa	Northeast Natural Energy LLC	12.5% or Greater	1647	13
X	WV-061-002479-001	Ruby Jane Simpson	Northeast Natural Energy LLC	12.5% or Greater	1426	777
X	WV-061-003539-005	Joan Sinclair	Northeast Natural Energy LLC	12.5% or Greater	1641	312
X	WV-061-003539-013	Robin Delgado, heir of Jacqueline	Northeast Natural Energy LLC	12.5% or Greater	140	371
X	WV-061-003539-009	Cristy Acree, heir of Jacqueline	Northeast Natural Energy LLC	12.5% or Greater	139	448
Х	WV-061-003539-014	Brandon Stokes, heir of Jacqueline	Northeast Natural Energy LLC	12.5% or Greater	140	375
X	WV-061-003539-008	Bradley Stokes, heir of Jacqueline	Northeast Natural Energy LLC	12.5% or Greater	1671	366
X	WV-061-003539-011	Jesse Thomas Tennant Jr.	Northeast Natural Energy LLC	12.5% or Greater	1684	432
Х	WV-061-003539-010	Lindsay J. Tennant	Northeast Natural Energy LLC	12.5% or Greater	1684	430
X	WV-061-001552-017	Virginia Lee Tennant, heir of	Northeast Natural Energy LLC	12.5% or Greater	1568	248
X	WV-061-001552-024	Sarah E. Thompson	Northeast Natural Energy LLC	12.5% or Greater	1650	66
X	WV-061-005629-001	Mary Lou Verbosky	Northeast Natural Energy LLC	12.5% or Greater	1557	501
γ	WV-061-005145-001	Ruth Ann Burns	Northeast Natural Energy LLC	12.5% or Greater	1620	88
Υ	WV-061-005145-002	Nancy B. Lawler	Northeast Natural Energy LLC	12.5% or Greater	1620	90
Y	WV-061-005244-001	Burns Family General Partnership	Northeast Natural Energy LLC	12.5% or Greater	1627	534
Υ	WV-061-005244-004	Franciscan Monastery USA, Inc.	Northeast Natural Energy LLC	12.5% or Greater	1661	799 <u>m</u>
Y	WV-061-005244-006	Mike Ross, Inc.	Northeast Natural Energy LLC	12.5% or Greater	1681	729
Y	WV-061-005244-005	Waco Oil and Gas, Inc.	Northeast Natural Energy LLC	12.5% or Greater	1679	288
Υ	WV-061-005244-007	David Marko	Northeast Natural Energy LLC	12.5% or Greater	1694	6229
Υ	WV-061-002337-006	American Mineral Holdings, LLC	Northeast Natural Energy LLC	12.5% or Greater	1682	3141
Y	WV-061-002337-004	Stephen Tennant	Northeast Natural Energy LLC	12.5% or Greater	1422	
Y	WV-061-005145-008	Steven Burl Britvec	Northeast Natural Energy LLC	12.5% or Greater	1645	4650 2 2845 2
Y	WV-061-005145-009	Mary Ann Raley	Northeast Natural Energy LLC	12.5% or Greater	1645	246

Tract	Lease Number	Grantor, Lessor, etc.	Grantee, Lessee, etc.	Royalty	Book	Page
Υ	WV-061-005145-010	Barbara Kay Brookover	Northeast Natural Energy LLC	12.5% or Greater	1645	248
Y	WV-061-005145-011	Nancy Jo Wilson	Northeast Natural Energy LLC	12.5% or Greater	1652	243
Υ	WV-061-005145-012	Amber Lou Wilson	Northeast Natural Energy LLC	12.5% or Greater	1652	245
Y	WV-061-005145-013	Amanda Jo Wilson	Northeast Natural Energy LLC	12.5% or Greater	1652	247
Y	WV-061-005145-005	Krista Burke	Northeast Natural Energy LLC	12.5% or Greater	1637	746
Υ	WV-061-005145-007	Rosemary M. Saunders	Northeast Natural Energy LLC	12.5% or Greater	1643	129
Y	WV-061-002337-005	Jesse Martin Tennant	Northeast Natural Energy LLC	12.5% or Greater	1456	609
Y	WV-061-004841-001	Herbert E. Hamilton	Northeast Natural Energy LLC	12.5% or Greater	1612	189
Υ	WV-061-004784-001	Susan Price	Northeast Natural Energy LLC	12.5% or Greater	1607	634
Υ	WV-061-004784-001	David Price and Susan R. Price	Northeast Natural Energy LLC	12.5% or Greater	1607	634
Y	WV-061-002467-002	Lindsay J. Tennant	Northeast Natural Energy LLC	12.5% or Greater	1421	389
Υ	WV-061-004710-003	Brandi Rubeshaw	Northeast Natural Energy LLC	12.5% or Greater	1605	522
Υ	WV-061-004710-007	James Paul Rush	Northeast Natural Energy LLC	12.5% or Greater	1612	140
Υ	WV-061-005342-001	Robert D. Kerns	Northeast Natural Energy LLC	12.5% or Greater	1636	235
Υ	WV-061-005145-004	Virginia Tennant	Northeast Natural Energy LLC	12.5% or Greater	1628	515
Υ	WV-061-005145-003	Jane C. Vieweg	Northeast Natural Energy LLC	12.5% or Greater	1623	137
Z	WV-061-005317-001	Ronald W. Goodwin	Northeast Natural Energy LLC	12.5% or Greater	1638	639
Z	WV-061-002854-001	Donna L. Howard	Northeast Natural Energy LLC	12.5% or Greater	1425	363
Z	WV-061-003925-002	Janet R. Kerr	Northeast Natural Energy LLC	12.5% or Greater	1565	678
Z	WV-061-003925-003	David Lee Liming	Northeast Natural Energy LLC	12.5% or Greater	1564	410
Z	WV-061-003925-001	Edna Jane Tennant	Northeast Natural Energy LLC	12.5% or Greater	1566	77
AA	WV-061-004653-002	David Liming	Northeast Natural Energy LLC	12.5% or Greater	1600	598
AA	WV-061-002854-001	Donna L. Howard	Northeast Natural Energy LLC	12.5% or Greater	1425	363
AA	WV-061-004653-001	Edna J. tennant	Northeast Natural Energy LLC	12.5% or Greater	1600	596
AA	WV-061-004653-003	Janet Kerr	Northeast Natural Energy LLC	12.5% or Greater	1600	673
AA	WV-061-005316-001	Ronald W. Goodwin	Northeast Natural Energy LLC	12.5% or Greater	1638	637
AA	WV-061-005589-001	Shuman, Inc.	Northeast Natural Energy LLC	12.5% or Greater	1564	404
BB	WV-061-003566-001	HUMPHREY, CATHERINE	Northeast Natural Energy LLC	12.5% or Greater	1551	44
BB	WV-061-003925-001	TENNANT, EDNA J	Northeast Natural Energy LLC	12.5% or Greater	1566	77
BB	WV-061-003925-002	KERR, JANET R.	Northeast Natural Energy LLC	12.5% or Greater	1565	678
BB	WV-061-003925-002	LIMING, DAVID L	Northeast Natural Energy LLC	12.5% or Greater	1564	410
BB	WV-061-002854-001	HOWARD, DONNA L	Chesapeake Appalachia, L.L.C.	12.5% or Greater	1425	363
BB	WV-001-002834-001	Chesapeake Appalachia, L.L.C.	Northeast Natural Energy LLC	12.5% Of Greater	120	769
BB	WV-061-003909-001		Northeast Natural Energy LLC	12.5% or Greater	1564	
BB	WV-061-005316-001	SHUMAN, INC. GOODWIN, RONALD		12.5% or Greater	1638	404
CC	WV-061-005161-001		Northeast Natural Energy LLC Northeast Natural Energy LLC	12.5% or Greater		637
CC	WV-061-003161-001 WV-061-004246-001	LYONS, KENNETH			1621	561
CC		KNISLEY, WILLIA	Northeast Natural Energy LLC	12.5% or Greater	1569	211
	WV-061-005161-002	COLE, GARY ET	Northeast Natural Energy LLC	12.5% or Greater	1623	501
CC	WV-061-005161-003	GARBER, LORETTA	Northeast Natural Energy LLC	12.5% or Greater	1623	503
CC	WV-061-005161-004	DAVIS, DEANNA	Northeast Natural Energy LLC	12.5% or Greater	1623	505,
CC	WV-061-005161-005	LEMLEY, IDA MAR	Northeast Natural Energy LLC	12.5% or Greater	1623	507
CC	WV-061-005161-006	YELCICH, JO ANN	Northeast Natural Energy LLC	12.5% or Greater	1623	5995
CC	WV-061-005161-007	GILLES, ALEXA M	Northeast Natural Energy LLC	12.5% or Greater	1623	\$ A N
CC	WV-061-005161-008	CONKLIN, CRAIG	Northeast Natural Energy LLC	12.5% or Greater	1623	533 10 9
CC	WV-061-005161-009	CONKLIN, ROBERT	Northeast Natural Energy LLC	12.5% or Greater	1623	335 00 0
CC	WV-061-005161-010	LEMLEY, CHARLES	Northeast Natural Energy LLC	12.5% or Greater	1623	2021

Tract	Lease Number	Grantor, Lessor, etc.	Grantee, Lessee, etc.	Royalty	Book	Page
CC	WV-061-005161-011	FLEMING, CHRIST	Northeast Natural Energy LLC	12.5% or Greater	1623	539
CC	WV-061-005161-012	CONKLIN, JAMES	Northeast Natural Energy LLC	12.5% or Greater	1623	541
CC	WV-061-005161-013	CONKLIN, WILLIA	Northeast Natural Energy LLC	12.5% or Greater	1623	543
CC	WV-061-005161-014	HAUGHT, KEITH C	Northeast Natural Energy LLC	12.5% or Greater	1637	358
CC	WV-061-005161-015	SMITH, SHELLEY	Northeast Natural Energy LLC	12.5% or Greater	1627	7
CC	WV-061-005161-016	GONZALEZ, LISA	Northeast Natural Energy LLC	12.5% or Greater	1627	9
CC	WV-061-005161-017	MCCONNELL, PANS	Northeast Natural Energy LLC	12.5% or Greater	1627	11
CC	WV-061-005161-018	MATTHEWS, KENNE	Northeast Natural Energy LLC	12.5% or Greater	1630	207
CC	WV-061-005161-019	YONEY, MARY	Northeast Natural Energy LLC	12.5% or Greater	1627	22
CC	WV-061-005161-020	MATTHEWS, CHARL	Northeast Natural Energy LLC	12.5% or Greater	1627	24
CC	WV-061-005161-021	HRUTKAY, PATRIC	Northeast Natural Energy LLC	12.5% or Greater	1627	26
CC	WV-061-005161-022	MATTHEWS, CLARE	Northeast Natural Energy LLC	12.5% or Greater	1627	28
CC	WV-061-005161-023	LEMLEY, CHARLES	Northeast Natural Energy LLC	12.5% or Greater	1627	30
CC	WV-061-005161-024	LEMLEY, JENNY R	Northeast Natural Energy LLC	12.5% or Greater	1627	32
CC	WV-061-005161-025	SIMONS, MARCIA	Northeast Natural Energy LLC	12.5% or Greater	1627	34
CC	WV-061-005161-026	COLE, C BRYAN	Northeast Natural Energy LLC	12.5% or Greater	1627	36
CC	WV-061-005161-027	CONKLIN, MICHAE	Northeast Natural Energy LLC	12.5% or Greater	1627	453
CC	WV-061-005161-028	CONKLIN, WILLIA	Northeast Natural Energy LLC	12.5% or Greater	1629	217
CC	WV-061-005161-029	WILDMAN, SAUNDR	Northeast Natural Energy LLC	12.5% or Greater	1627	455
CC	WV-061-005161-030	BALTRINIC, JIM	Northeast Natural Energy LLC	12.5% or Greater	1627	488
CC	WV-061-005161-031	DAPPRICH, SUSAN	Northeast Natural Energy LLC	12.5% or Greater	1627	490
СС	WV-061-005161-032	YOST, RICHARD L	Northeast Natural Energy LLC	12.5% or Greater	1627	492
CC	WV-061-005161-033	PIENKOWSKI, NAN	Northeast Natural Energy LLC	12.5% or Greater	1634	812
CC	WV-061-005161-034	BROWN, LINDA	Northeast Natural Energy LLC	12.5% or Greater	1628	543
CC	WV-061-005161-035	BENNETT, CYNTHI	Northeast Natural Energy LLC	12.5% or Greater	1628	545
CC	WV-061-005161-036	PROHL, DOROTHY	Northeast Natural Energy LLC	12.5% or Greater	1628	557
CC	WV-061-005161-037	LEMLEY, BARBARA	Northeast Natural Energy LLC	12.5% or Greater	1628	547
CC	WV-061-005161-038	HIGGINS, DANNY	Northeast Natural Energy LLC	12.5% or Greater	1628	549
CC	WV-061-005161-039	KNIGHT, JEREMIH	Northeast Natural Energy LLC	12.5% or Greater	1628	551
CC	WV-061-005161-040	IRELAND, GARY L	Northeast Natural Energy LLC	12.5% or Greater	1629	219
CC	WV-061-005161-041	YOST, DANNY	Northeast Natural Energy LLC	12.5% or Greater	1629	239
СС	WV-061-005161-042	SEELEY, CHARLES	Northeast Natural Energy LLC	12.5% or Greater	1629	242
CC	WV-061-005161-043	OHLER, SUE	Northeast Natural Energy LLC	12.5% or Greater	1629	244
СС	WV-061-005161-044	MCCLELLAND, RIC	Northeast Natural Energy LLC	12.5% or Greater	1629	246
CC	WV-061-005161-045	TAGGART, JENNY	Northeast Natural Energy LLC	12.5% or Greater	1629	248
CC	WV-061-005161-046	HIGGINS, MICHEA	Northeast Natural Energy LLC	12.5% or Greater	1629	250
CC	WV-061-005161-047	YOST, WILLIAM	Northeast Natural Energy LLC	12.5% or Greater	1629	252
CC	WV-061-005161-048	WILSON, TAMMY	Northeast Natural Energy LLC	12.5% or Greater	1629	254
CC	WV-061-005161-049	KNIGHT, GLENN L	Northeast Natural Energy LLC	12.5% or Greater	1629	256
СС	WV-061-005161-050	BROWN, NICOLE	Northeast Natural Energy LLC	12.5% or Greater	1629	258
CC	WV-061-005161-051	SMITH, NANCY L	Northeast Natural Energy LLC	12.5% or Greater	1630	163
CC	WV-061-005161-052	MOORE, TIMOTHY	Northeast Natural Energy LLC	12.5% or Greater	1638	163 SX X
СС	WV-061-005161-053	DENNIS, HARRY	Northeast Natural Energy LLC	12.5% or Greater	1634	815 📆 🌭
CC	WV-061-005161-054	DAILEY, CONNIE	Northeast Natural Energy LLC	12.5% or Greater	1630	47 📆 😘
СС	WV-061-005161-055	STANKULA, CINDY	Northeast Natural Energy LLC	12.5% or Greater	1630	49 8 20
CC	WV-061-005161-056	ALLMON, BRUCE A	Northeast Natural Energy LLC	12.5% or Greater	1630	5189 27

Tract	Lease Number	Grantor, Lessor, etc.	Grantee, Lessee, etc.	Royalty	Book	Page
СС	WV-061-005161-057	BAXTER, DEBRA K	Northeast Natural Energy LLC	12.5% or Greater	1630	53
СС	WV-061-005161-058	YOST, DEWEY G	Northeast Natural Energy LLC	12.5% or Greater	1630	55
СС	WV-061-005161-059	LEMLEY, PERRY H	Northeast Natural Energy LLC	12.5% or Greater	1630	57
CC	WV-061-005161-060	BAKER, LISA A	Northeast Natural Energy LLC	12.5% or Greater	1630	59
CC	WV-061-005161-061	LEMLEY, MELVIN	Northeast Natural Energy LLC	12.5% or Greater	1631	425
CC	WV-061-005161-062	IRELAND, JOHN W	Northeast Natural Energy LLC	12.5% or Greater	1631	427
CC	WV-061-005161-063	MILLER, HOLLY E	Northeast Natural Energy LLC	12.5% or Greater	1631	429
CC	WV-061-005161-064	DANIELI, KAREN	Northeast Natural Energy LLC	12.5% or Greater	1631	431
CC	WV-061-005161-065	LEMLEY, VICTORA	Northeast Natural Energy LLC	12.5% or Greater	1631	433
CC	WV-061-005161-066	YONOSICK, LISSA	Northeast Natural Energy LLC	12.5% or Greater	1631	435
CC	WV-061-005161-067	HARTER, MYRA	Northeast Natural Energy LLC	12.5% or Greater	1631	751
CC	WV-061-005161-068	HURLESS, RODNEY	Northeast Natural Energy LLC	12.5% or Greater	1631	749
CC	WV-061-005161-069	HURLESS, DALE	Northeast Natural Energy LLC	12.5% or Greater	1631	815
CC	WV-061-005161-070	HIGGINS, LARRY	Northeast Natural Energy LLC	12.5% or Greater	1631	817
CC	WV-061-005161-071	MARKER, CATHY	Northeast Natural Energy LLC	12.5% or Greater	1631	819
CC	WV-061-005161-072	MILLER, BARBARA	Northeast Natural Energy LLC	12.5% or Greater	1631	821
CC	WV-061-005161-073	HURLESS, DONALD	Northeast Natural Energy LLC	12.5% or Greater	1631	823
CC	WV-061-005161-074	FELGER, RUTH A	Northeast Natural Energy LLC	12.5% or Greater	1633	503
CC	WV-061-005161-075	HAUGHT, NEAL ET	Northeast Natural Energy LLC	12.5% or Greater	1633	505
CC	WV-061-005161-076	HANSON, LARAINE	Northeast Natural Energy LLC	12.5% or Greater	1633	507
CC	WV-061-005161-077	USHER, DAKOTA R	Northeast Natural Energy LLC	12.5% or Greater	1633	509
CC	WV-061-005161-078	USHER, CRAIG S	Northeast Natural Energy LLC	12.5% or Greater	1636	130
CC	WV-061-005161-079	USHER, DANIEL A	Northeast Natural Energy LLC	12.5% or Greater	1636	132
CC	WV-061-005161-080	MOSER, KENNETH	Northeast Natural Energy LLC	12.5% or Greater	1638	402
CC	WV-061-005161-081	FAVRON, LINDA S	Northeast Natural Energy LLC	12.5% or Greater	1635	300
CC	WV-061-005161-082	TALABAC, LOUELL	Northeast Natural Energy LLC	12.5% or Greater	1635	302
CC	WV-061-005161-083	MEANS, MICHAEL	Northeast Natural Energy LLC	12.5% or Greater	1635	430
CC	WV-061-005161-084	FOX, JACK E. ET	Northeast Natural Energy LLC	12.5% or Greater	1635	432
CC	WV-061-005161-085	IRELAND, WILLIA	Northeast Natural Energy LLC	12.5% or Greater	1635	434
CC	WV-061-005161-086	LEMLEY, EDNA	Northeast Natural Energy LLC	12.5% or Greater	1635	436
CC	WV-061-005161-087	LEMLEY, RITA L	Northeast Natural Energy LLC	12.5% or Greater	1635	438
CC	WV-061-005161-088	LEMLEY, ROBERT	Northeast Natural Energy LLC	12.5% or Greater	1635	440
CC	WV-061-005161-089	WALLACE, SANDRA	Northeast Natural Energy LLC	12.5% or Greater	1636	765
CC	WV-061-005161-090	SWIGER, JUDITH	Northeast Natural Energy LLC	12.5% or Greater	1636	767
CC	WV-061-005161-091	ALLEN, RUTH ANN	Northeast Natural Energy LLC	12.5% or Greater	1637	750
CC	WV-061-005161-092	ALECUSAN, GEORG	Northeast Natural Energy LLC	12.5% or Greater	1637	752
CC	WV-061-005161-093	FOX, JAMES ALLE	Northeast Natural Energy LLC	12.5% or Greater	1637	754
CC	WV-061-005161-094	HAGEY, SARAH	Northeast Natural Energy LLC	12.5% or Greater	1637	756
CC	WV-061-005161-095	FOX, BRUCE EDWA	Northeast Natural Energy LLC	12.5% or Greater	1637	758
CC	WV-061-005161-096	MOSER, CORWIN A	Northeast Natural Energy LLC	12.5% or Greater	1642	96
CC	WV-061-005161-097	PHILLIPS, STEVE	Northeast Natural Energy LLC	12.5% or Greater	1637	760 8
CC	WV-061-005161-098	ALECUSAN, GARY	Northeast Natural Energy LLC	12.5% or Greater	1637	762 B G
CC	WV-061-005161-099	FOX, JEFFREY ET	Northeast Natural Energy LLC	12.5% or Greater	1640	472 g 0
CC	WV-061-005161-100	DUVALL, RHONDA	Northeast Natural Energy LLC	12.5% or Greater	1637	472 2 6 5 766 7 5 6 6 6 7 6 6 7 6 6 7 6 6 7 6 6 6 6
CC	WV-061-005161-101	RUSH, TERRY M	Northeast Natural Energy LLC	12.5% or Greater	1638	2021 5594 of 5684
CC	WV-061-005161-102	RUSH, JOHN E ET	Northeast Natural Energy LLC	12.5% or Greater	1638	021 56

Tract	Lease Number	Grantor, Lessor, etc.	Grantee, Lessee, etc.	Royalty	Book	Page
CC	WV-061-005161-103	RUSH, DONALD G	Northeast Natural Energy LLC	12.5% or Greater	1637	768
CC	WV-061-005161-104	LEMLEY, ROBIN E	Northeast Natural Energy LLC	12.5% or Greater	1643	151
CC	WV-061-005161-105	STAIB, DEBRA L	Northeast Natural Energy LLC	12.5% or Greater	1638	563
CC	WV-061-005161-106	MEANS, FLOYD A	Northeast Natural Energy LLC	12.5% or Greater	1638	567
CC	WV-061-005161-107	FARMER, CONNIE	Northeast Natural Energy LLC	12.5% or Greater	1638	569
СС	WV-061-005161-108	SNOOK, MICHELLE	Northeast Natural Energy LLC	12.5% or Greater	1638	574
CC	WV-061-005161-109	FOX, STEVEN D	Northeast Natural Energy LLC	12.5% or Greater	1638	573
CC	WV-061-005161-110	RUSH, ROBERT ET	Northeast Natural Energy LLC	12.5% or Greater	1638	575
СС	WV-061-005161-111	RUSH, RICHARD D	Northeast Natural Energy LLC	12.5% or Greater	1638	577
СС	WV-061-005161-112	RUSH, CHARLES	Northeast Natural Energy LLC	12.5% or Greater	1638	579
CC	WV-061-005161-113	POPA, CAROL ET	Northeast Natural Energy LLC	12.5% or Greater	1640	331
cc	WV-061-005161-114			12.5% or Greater	1640	333
CC		YOST, WANDA I	Northeast Natural Energy LLC			
	WV-061-005161-115	NEEPER, TIMOTHY	Northeast Natural Energy LLC	12.5% or Greater	1641	263
CC	WV-061-005161-116	BLACK, TERRIE	Northeast Natural Energy LLC	12.5% or Greater	1641	265
СС	WV-061-005161-117	SLIDER, DIANA L	Northeast Natural Energy LLC	12.5% or Greater	1641	267
СС	WV-061-005161-118	PETERSEN, PHYLL	Northeast Natural Energy LLC	12.5% or Greater	1641	269
cc	WV-061-005161-119	DIKUN, CRAIG A	Northeast Natural Energy LLC	12.5% or Greater	1641	271
СС	WV-061-005161-120	ROWE, JOHN	Northeast Natural Energy LLC	12.5% or Greater	1641	273
CC	WV-061-005161-121	HEDGES, CATHY J	Northeast Natural Energy LLC	12.5% or Greater	1642	176
CC	WV-061-005161-123	KRINSKY, THERES	Northeast Natural Energy LLC	12.5% or Greater	1643	153
CC	WV-061-005161-124	MOSER, DAVID W	Northeast Natural Energy LLC	12.5% or Greater	1643	155
CC	WV-061-005161-125	MOSER, ALAN ET	Northeast Natural Energy LLC	12.5% or Greater	1643	157
СС	WV-061-005161-126	USHER, JOSEPH L	Northeast Natural Energy LLC	12.5% or Greater	1643	159
СС	WV-061-005161-127	RUSH, CHRISTY L	Northeast Natural Energy LLC	12.5% or Greater	1643	161
CC	WV-061-005161-128	CUSTER, MAMIE E	Northeast Natural Energy LLC	12.5% or Greater	1646	712
CC	WV-061-005161-129	RUSH, ELEANOR R	Northeast Natural Energy LLC	12.5% or Greater	1643	163
СС	WV-061-005161-130	KENNEDY, JEFF	Northeast Natural Energy LLC	12.5% or Greater	1648	316
CC	WV-061-005161-131	RUSH, TAMMY	Northeast Natural Energy LLC	12.5% or Greater	1643	169
CC	WV-061-005161-132		Northeast Natural Energy LLC		1643	165
cc	 	RUSH, TRACY ET		12.5% or Greater		
	WV-061-005161-133	LESKO, SANDRA K	Northeast Natural Energy LLC	12.5% or Greater	1643	167
CC	WV-061-005161-134	CLARK, SUSAN ET	Northeast Natural Energy LLC	12.5% or Greater	1643	14
CC	WV-061-005161-135	GONZALEZ, PAMEL	Northeast Natural Energy LLC	12.5% or Greater	1648	318
СС	WV-061-005161-136	MOSER, ALLYSON	Northeast Natural Energy LLC	12.5% or Greater	1647	518
СС	WV-061-005161-137	ZIPPAY, PAULA D	Northeast Natural Energy LLC	12.5% or Greater	1647	520
СС	WV-061-005161-138	LEMLEY, RANDY	Northeast Natural Energy LLC	12.5% or Greater	1647	522
CC	WV-061-005161-139	FOX, RONALD ET	Northeast Natural Energy LLC	12.5% or Greater	1648	320
CC	WV-061-005161-140	HABERLEY, CORIN	Northeast Natural Energy LLC	12.5% or Greater	1648	322 💆
CC	WV-061-005161-141	PHILLIPS, CHARL	Northeast Natural Energy LLC	12.5% or Greater	1647	ے ≷ 524
СС	WV-061-005161-142	BROWNING, RICHA	Northeast Natural Energy LLC	12.5% or Greater	1647	810 B O A
CC	WV-061-005161-143	LOCKREY, LAURA	Northeast Natural Energy LLC	12.5% or Greater	1650	247 7 8 233 7 5
CC	WV-061-005161-144	YOST, PAUL ET	Northeast Natural Energy LLC	12.5% or Greater	1650	233 5 5
СС	WV-061-005161-145	MOSER, DOUGLAS	Northeast Natural Energy LLC	12.5% or Greater	1650	2352 8 2
СС	WV-061-005161-146	GRANZOTTI, TIMO	Northeast Natural Energy LLC	12.5% or Greater	1650	2352 20 21
CC	WV-061-005161-147	RUSH, CHARLES J	Northeast Natural Energy LLC	12.5% or Greater	1650	23 💆
CC	WV-061-005161-148	MOSER, STEWART	Northeast Natural Energy LLC	12.5% or Greater	1650	241
CC	WV-061-005161-149	YOST, RODNEY ET	Northeast Natural Energy LLC	12.5% or Greater	1650	243

Tract	Lease Number	Grantor, Lessor, etc.	Grantee, Lessee, etc.	Royalty	Book	Page
CC	WV-061-005161-150	HARTLINE, DANA	Northeast Natural Energy LLC	12.5% or Greater	1650	245
CC	WV-061-005161-151	MOSER, ROBERT A	Northeast Natural Energy LLC	12.5% or Greater	1652	219
CC	WV-061-005161-152	YOST TRUST	Northeast Natural Energy LLC	12.5% or Greater	1653	84
CC	WV-061-005161-153	ALEXANDER, MICH	Northeast Natural Energy LLC	12.5% or Greater	1649	284
CC	WV-061-005161-154	ALEXANDER, PHIL	Northeast Natural Energy LLC	12.5% or Greater	1657	341
CC	WV-061-005161-155	MALEY, PAMELA K	Northeast Natural Energy LLC	12,5% or Greater	1652	221
CC	WV-061-005161-156	WASKO, DENNIS	Northeast Natural Energy LLC	12.5% or Greater	1653	582
CC	WV-061-005161-157	LEMLEY, BONNIEG	Northeast Natural Energy LLC	12.5% or Greater	1654	1
CC	WV-061-005161-158	KENNEDY, JULIUS	Northeast Natural Energy LLC	12.5% or Greater	1655	524
CC	WV-061-005161-159	VODKA, THERESA	Northeast Natural Energy LLC	12.5% or Greater	1655	526
CC	WV-061-005161-160	HARMON, DONNA	Northeast Natural Energy LLC	12.5% or Greater	1655	528
CC	WV-061-005161-161	MOSER, TIMOTHY	Northeast Natural Energy LLC	12.5% or Greater	1660	614
CC	WV-061-005161-162	MATTHEWS, ROBER	Northeast Natural Energy LLC	12.5% or Greater	1657	268
CC	WV-061-005161-163	MATTHEWS, DONAL	Northeast Natural Energy LLC	12.5% or Greater	1657	270
CC	WV-061-005161-164	LAMONT, FRANK	Northeast Natural Energy LLC	12.5% or Greater	1659	653
CC	WV-061-005161-165	LAMONT, JOSEPH	Northeast Natural Energy LLC	12.5% or Greater	1660	416
CC	WV-061-005161-166	MATTHEWS, TIMOT	Northeast Natural Energy LLC	12.5% or Greater	1660	418
CC	WV-061-005161-167	MATTHEWS, JEFFR	Northeast Natural Energy LLC	12.5% or Greater	1662	820
CC	WV-061-005161-168	MATTHEWS, KEVIN	Northeast Natural Energy LLC	12.5% or Greater	1662	705
CC	WV-061-005161-169	BENYO, JULIA	Northeast Natural Energy LLC	12.5% or Greater	1666	259
CC	WV-061-005161-170	LAMONT, SALVATO	Northeast Natural Energy LLC	12.5% or Greater	1667	593
CC	WV-061-005161-172	RUSH, JOAN	Northeast Natural Energy LLC	12.5% or Greater	1671	393
CC	WV-061-005161-122	DEEM, LACAUSA A	Northeast Natural Energy LLC	12.5% or Greater	1641	87
CC	WV-061-005161-171	TITUS ESTATE	Northeast Natural Energy LLC	12.5% or Greater	138	152
CC	WV-061-005161-173	WHITE, YVETTE	Northeast Natural Energy LLC	12.5% or Greater	138	164
CC	WV-061-005161-174	KENNEDY, TIMOTH	Northeast Natural Energy LLC	12.5% or Greater	138	168
CC	WV-061-005161-175	ARNER, JOHN A	Northeast Natural Energy LLC	12.5% or Greater	138	172
DD	WV-061-004348-001	MICHAEL, WILLIAM	Northeast Natural Energy LLC	12.5% or Greater	1575	706
DD	WV-061-004348-002	KENNEDY, ASEL	Northeast Natural Energy LLC	12.5% or Greater	1588	706
EE	WV-061-003749-001	COSNER, SHEILA	Northeast Natural Energy LLC	12.5% or Greater	1554	689
EE	WV-061-003749-002	EDDY, RONALD L	Northeast Natural Energy LLC	12.5% or Greater	1558	827
EE	WV-061-004696-001	RAIKES, CHARLES	Northeast Natural Energy LLC	12.5% or Greater	1605	310
FF	WV-061-004583-000	Raymond E. Perko and Ruth S.	Northeast Natural Energy LLC	12.5% or Greater	1593	531
GG	WV-061-004246-001	William W. Knisley Jr. and Rachel L.	Northeast Natural Energy LLC	12.5% or Greater	1569	211
НН	WV-061-003015-007	MEREDITH, ALEDA	Northeast Natural Energy LLC	12.5% or Greater	1558	825
HH	WV-061-003015-012	COLOSINO, BONNIE	Northeast Natural Energy LLC	12.5% or Greater	1568	1 m
НН	WV-061-003015-022	ROGERS, DAVID L	Northeast Natural Energy LLC	12.5% or Greater	1566	100
HH	WV-061-003015-020	ROGERS, DEBRA L	Northeast Natural Energy LLC	12.5% or Greater	1559	1600 2
HH	WV-061-003015-021	HOVATTER, DONNA	Northeast Natural Energy LLC	12.5% or Greater	1559	162 8
HH	WV-061-005558-001	LEONIDAS PROPERTIES LLC	LOLA DRILLING I LLC	12.5% or Greater	1564	429
		LOLA DRILLING I LLC	RICE ENERGY		133	7520
		RICE ENERGY	EQT	*See SEC MERGER	https://www.sec.gov/Archives/edge/dat 38/000110465917068061/a17- 26468_3posasr.htm	
		EQT	Northeast Natural Energy LLC		139	668
HH	WV-061-003015-006	WALKER, JOHN	Northeast Natural Energy LLC	12.5% or Greater	1564	339

Tract	Lease Number	Grantor, Lessor, etc.	Grantee, Lessee, etc.	Royalty	Book	Page
НН	WV-061-003015-013	BARTOLINA, KAREN	Northeast Natural Energy LLC	12.5% or Greater	1552	442
НН	WV-061-003015-026	KEENER, KATHY A	Northeast Natural Energy LLC	12.5% or Greater	1552	438
НН	WV-061-003015-005	RUNION, LEWIS	Northeast Natural Energy LLC	12.5% or Greater	1564	341
НН	WV-061-003015-028	REED, LISA GAY	Northeast Natural Energy LLC	12.5% or Greater	1565	293
НН	WV-061-003015-016	WALKER, MARY	Northeast Natural Energy LLC	12.5% or Greater	1564	262
НН	WV-061-003015-029	BORN, NANCY L	Northeast Natural Energy LLC	12.5% or Greater	1567	844
НН	WV-061-003015-023	ROGERS, RANDY L	Northeast Natural Energy LLC	12.5% or Greater	1551	213
HH	WV-061-003015-017	ROGERS, RODNEY	Northeast Natural Energy LLC	12.5% or Greater	1551	211
НН	WV-061-003015-014	TENNANT, SHARON	Northeast Natural Energy LLC	12.5% or Greater	1551	205
НН	WV-061-003015-024	RODGERS, SHELIA	Northeast Natural Energy LLC	12.5% or Greater	1564	721
НН	WV-061-003015-010	WALKER, STANLEY	Northeast Natural Energy LLC	12.5% or Greater	1573	186
НН	WV-061-003015-019	BROWN, SUSAN JANE	Northeast Natural Energy LLC	12.5% or Greater	1552	349
НН	WV-061-003015-015	ANGELONE, WILDA	Northeast Natural Energy LLC	12.5% or Greater	1551	215
НН	WV-061-003015-008	WALKER, WM D JR	Northeast Natural Energy LLC	12.5% or Greater	1558	823
НН	WV-061-003015-025	ROGERS, WILLIAM	Northeast Natural Energy LLC	12.5% or Greater	1559	166
НН	WV-061-003015-011	MICHAEL, WINNIE	Northeast Natural Energy LLC	12.5% or Greater	1551	201
НН	WV-061-004125-001	MATTERN, JAMES	Northeast Natural Energy LLC	12.5% or Greater	1563	615
НН	WV-061-003015-027	TENNANT, MINERVA	Northeast Natural Energy LLC	12.5% or Greater	1551	207





January 18, 2021

WV Department of Environmental Protection Office of Oil and Gas Management 601 57th Street, SE Charleston, WV 25304

RE: Bunner 6H

Dear Permit Reviewer:

Please be advised that Northeast Natural Energy LLC has the right to drill, extract and produce the minerals beneath the roads identified as Upper Days Run Rd, Daybrook Rd., Statler Run Rd, McCoy Rd, Yank Hollow Rd., and Peter Eddy Rd.

Sincerely,

Chalres M. Dornetto

Charles Dornetto Manager – Land Operations

Enclosure



Date of Notice Certification: 01/21/2021

STATE OF WEST VIRGINIA DEPARTMENT OF ENVIRONMENTAL PROTECTION, OFFICE OF OIL AND GAS NOTICE CERTIFICATION

API No. 47-

		Operator's Well No. 6H							
		W	ell Pad Na	me: Bunner					
Pursuant to t	been given: he provisions in West Virginia Code (tract of land as follows:	§ 22-6A, the Operator has provide	ed the requ	ired parties v	vith the Notice Forms listed				
state:	West Virginia	E.	asting:	567118.3					
County:	Monongalia		_	4390590.1					
District:	Clay	Public Road Access		Upper Days Run	Rd./ CR 18				
Quadrangle:	Blacksville, WV	Generally used farm	_	Bunner					
Watershed:	Dunkard Creek								
it has providinformation in the giving the requirements Virginia Cod	the secretary, shall be verified and sold the owners of the surface described the equired by subsections (b) and (c), see surface owner notice of entry to surface oscillation (b), section sixteen of the § 22-6A-11(b), the applicant shall the have been completed by the applicant	ped in subdivisions (1), (2) and action sixteen of this article; (ii) the arrivey pursuant to subsection (a), if this article were waived in when the arrive of and certify to the section of the section	(4), subsection tenders (4), subsection tenders (4), subsection tenders (4), subsection (4), s	ction (b), securirement was n of this article surface ow	ction ten of this article, the deemed satisfied as a resul- cle six-a; or (iii) the notice wher; and Pursuant to Wes				
that the Ope	West Virginia Code § 22-6A, the Operator has properly served the require ECK ALL THAT APPLY		Notice Cer	tification	OOG OFFICE USE ONLY				
☐ 1. NO	TICE OF SEISMIC ACTIVITY or	NOTICE NOT REQUIRED SEISMIC ACTIVITY WAS C			☐ RECEIVED/ NOT REQUIRED				
■ 2. NO	TICE OF ENTRY FOR PLAT SURV	YEY or □ NO PLAT SURVEY	WAS CO	NDUCTED	RECEIVED				
■ 3. NO	TICE OF INTENT TO DRILL or	NOTICE NOT REQUIRED NOTICE OF ENTRY FOR PLAN WAS CONDUCTED or			RECEIVED/ NOT REQUIRED				
		☐ WRITTEN WAIVER BY (PLEASE ATTACH)	SURFAC	E OWNER					
■ 4. NO	TICE OF PLANNED OPERATION		Office o	CEIVED f Oil and Gas	RECEIVED				
■ 5. PU	BLIC NOTICE		JAN	2 6 2021	RECEIVED				
■ 6. NO	TICE OF APPLICATION			eartment of otal Protection	☐ RECEIVED				

Required Attachments:

The Operator shall attach to this Notice Certification Form all Notice Forms and Certifications of Notice that have been provided to the required parties and/or any associated written waivers. For the Public Notice, the operator shall attach a copy of the Class II Legal Advertisement with publication date verification or the associated Affidavit of Publication. The attached Notice Forms and Certifications of Notice shall serve as proof that the required parties have been noticed as required under West Virginia Code § 22-6A. Pursuant to West Virginia Code § 22-6A-11(b), the Certification of Notice to the person may be made by affidavit of personal service, the return receipt card or other postal receipt for certified mailing.

Certification of Notice is hereby given:

THEREFORE, I Hollie Medley , have read and understand the notice requirements within West Virginia Code § 22-6A. I certify that as required under West Virginia Code § 22-6A, I have served the attached copies of the Notice Forms, identified above, to the required parties through personal service, by registered mail or by any method of delivery that requires a receipt or signature confirmation. I certify under penalty of law that I have personally examined and am familiar with the information submitted in this Notice Certification and all attachments, and that based on my inquiry of those individuals immediately responsible for obtaining the information, I believe that the information is true, accurate and complete. I am aware that there are significant penalties for submitting false information, including the possibility of fine and imprisonment.

Well Operator: Northeast Natural Energy, LLC

Address: 707 Virginia St. E. Suite 1200

Well Operator:Northeast Natural Energy, LLCAddress:707 Virginia St, E, Suite 1200By:Hollie MedleyCharleston, WV 25301Its:Regulatory ManagerFacsimile:304-241-5972Telephone:304-241-5752Email:

NOTABFFERAL SEAL

NOTARY PUBLIC

STATE OF WEST VIRGINIA

Kristen Brooks

Northeast Natural Energy LLC

48 Donley St., Suite 601

Morgantown, WV 26501

My Commission Expires Aug. 10, 2023

Subscribed and sworn before me this 215 day of vanuary 202

___Notary Public

My Commission Expires Augu

Oil and Gas Privacy Notice:

The Office of Oil and Gas processes your personal information, such as name, address and telephone number, as part of our regulatory duties. Your personal information may be disclosed to other State agencies or third parties in the normal course of business or as needed to comply with statutory or regulatory requirements, including Freedom of Information Act requests. Our office will appropriately secure your personal information. If you have any questions about our use or your personal information, please contact DEP's Chief Privacy Officer at depprivacyofficer@wv.gov.

Office of Oil and Gas

JAN 26 2021

Environmental Protection

WW-6A (9-13)

API NO. 47-	
OPERATOR WELL NO), 6H
Well Pad Name: Bunner	

STATE OF WEST VIRGINIA DEPARTMENT OF ENVIRONMENTAL PROTECTION, OFFICE OF OIL AND GAS NOTICE OF APPLICATION

Notice Time Requirement: notice shall be provided no later than the filing date of permit application.

Date of Notice: 1/14/21 Date Permit Application Filed: _Notice of:	1/24/21
	PPROVAL FOR THE OF AN IMPOUNDMENT OR PIT
Delivery method pursuant to West Virginia Code § 22-6A-	-10(b)
	THOD OF DELIVERY THAT REQUIRES A CEIPT OR SIGNATURE CONFIRMATION
certificate of approval for the construction of an impoundment or registered mail or by any method of delivery that requires a receip sediment control plan required by section seven of this article, and the surface of the tract on which the well is or is proposed to be led oil and gas leasehold being developed by the proposed well work described in the erosion and sediment control plan submitted pure operator or lessee, in the event the tract of land on which the well more coal seams; (4) The owners of record of the surface tract or well work, if the surface tract is to be used for the placement, contimpoundment or pit as described in section nine of this article; (5) have a water well, spring or water supply source located within or provide water for consumption by humans or domestic animals; a proposed well work activity is to take place. (c)(1) If more than the subsection (b) of this section hold interests in the lands, the application of the sheriff required to be maintained pursuant to section provision of this article to the contrary, notice to a lien holder is records of the sheriff required to be maintained pursuant to section provision of this article to the contrary, notice to a lien holder is records. § 35-8-5.7.a requires, in part, that the operator shall also water purveyor or surface owner subject to notice and water testing	
☐ Application Notice ☐ WSSP Notice ☐ E&S Plan Noti ☐ SURFACE & COAL OWNER Name: Patricia A. Bunner Address: 15 Devine Road Fairview, WV 26570 Name: Address: ☐ SURFACE OWNER(s) (Road and/or Other Disturbance) Name: Address: Name: Address:	☐ COAL OWNER Name: Phoenix Energy Resources, LLC Address: 863 Quail Valley Drive Princeton, WV 24740 ☐ COAL OWNER Name: Consol Mining Company Address: 1000 Consol Energy Drive Canonsburg, PA 15317 ☐ SURFACE OWNER OF WATER WELL AND/OR WATER PURVEYOR(s) Name: Roger & Joyce Williams Trust Address: 2318 Daybrook Rd Fairview, WV 26570
□ SURFACE OWNER(s) (Impoundments or Pits) Name: Address:	OPERATOR OF ANY NATURAL GAS STORAGE FIELD Name: Address: *Please attach additional forms if necessary

OPERATOR WELL NO. 6H Well Pad Name; Bunner

Notice is hereby given:

Environment of Pursuant to West Virginia Code § 22-6A-10(b), notice is hereby given that the undersigned well operator has applied for a permit for rotection well work or for a certificate of approval for the construction of an impoundment or pit.

This Notice Shall Include:

Pursuant to W. Va. Code § 22-6A-10(b), this notice shall include: (1) copies of the application; (2) the erosion and sediment control plan required by section seven of this article; and (3) the well plat.

Pursuant to W. Va. Code § 22-6A-10(f), this notice shall include: (1) a statement of the time limits for filing written comments; (2) who may file written comments; (3) the name and address of the secretary for the purpose of filing the comments and obtaining additional information; and (4) a statement that the persons may request, at the time of submitting written comments, notice of the permit decision and a list of persons qualified to test water.

Pursuant to W. Va. Code R. § 35-8-5.7.a, the operator shall provide the Well Site Safety Plan to the surface owner and any water purveyor or surface owner subject to notice and water testing as provided in section 15 of this rule.

Pursuant to W. Va. Code R. § 35-8-15.2.c, this notice shall: (1) contain a statement of the surface owner's and water purveyor's right to request sampling and analysis; (2) advise the surface owner and water purveyor of the rebuttable presumption for contamination or deprivation of a fresh water source or supply; advise the surface owner and water purveyor that refusal to allow the operator to conduct a pre-drilling water well test constitutes a method to rebut the presumption of liability; (3) advise the surface owner and water purveyor of his or her independent right to sample and analyze any water supply at his or her own expense; advise the surface owner and water purveyor whether or not the operator will utilize an independent laboratory to analyze any sample; and (4) advise the surface owner and or water purveyor that he or she can obtain from the Chief a list of water testing laboratories in the subject area capable of and qualified to test water supplies in accordance with standard acceptable methods.

Additional information related to horizontal drilling may be obtained from the Secretary, at the WV Department of Environmental Protection headquarters, located at 601 57th Street, SE, Charleston, WV 25304 (304-926-0450) or by visiting www.dep.wv.gov/oiland-gas/pages/default.aspx.

Well Location Restrictions

Pursuant to W. Va. Code § 22-6A-12, Wells may not be drilled within two hundred fifty feet measured horizontally from any existing water well or developed spring used for human or domestic animal consumption. The center of well pads may not be located within six hundred twenty-five feet of an occupied dwelling structure, or a building two thousand five hundred square feet or larger used to house or shelter dairy cattle or poultry husbandry. This limitation is applicable to those wells, developed springs, dwellings or agricultural buildings that existed on the date a notice to the surface owner of planned entry for surveying or staking as provided in section ten of this article or a notice of intent to drill a horizontal well as provided in subsection (b), section sixteen of this article was provided, whichever occurs first, and to any dwelling under construction prior to that date. This limitation may be waived by written consent of the surface owner transmitted to the department and recorded in the real property records maintained by the clerk of the county commission for the county in which such property is located. Furthermore, the well operator may be granted a variance by the secretary from these distance restrictions upon submission of a plan which identifies the sufficient measures, facilities or practices to be employed during well site construction, drilling and operations. The variance, if granted, shall include terms and conditions the department requires to ensure the safety and protection of affected persons and property. The terms and conditions may include insurance, bonding and indemnification, as well as technical requirements. (b) No well pad may be prepared or well drilled within one hundred feet measured horizontally from any perennial stream, natural or artificial lake, pond or reservoir, or a wetland, or within three hundred feet of a naturally reproducing trout stream. No well pad may be located within one thousand feet of a surface or ground water intake of a public water supply. The distance from the public water supply as identified by the department shall be measured as follows: (1) For a surface water intake on a lake or reservoir, the distance shall be measured from the boundary of the lake or reservoir. (2) For a surface water intake on a flowing stream, the distance shall be measured from a semicircular radius extending upstream of the surface water intake. (3) For a groundwater source, the distance shall be measured from the wellhead or spring. The department may, in its discretion, waive these distance restrictions upon submission of a plan identifying sufficient measures, facilities or practices to be employed during well site construction, drilling and operations to protect the waters of the state. A waiver, if granted, shall impose any permit conditions as the secretary considers necessary. (c) Notwithstanding the foregoing provisions of this section, nothing contained in this section prevents an operator from conducting the activities permitted or authorized by a Clean Water Act Section 404 permit or other approval from the United States Army Corps of Engineers within any waters of the state or within the restricted areas referenced in this section. (d) The well location restrictions set forth in this section shall not apply to any well on a multiple well pad if at least one of the wells was permitted prior to the effective date of this article. (e) The secretary shall, by December 31, 2012, report to the Legislature on the noise, light, dust and volatile organic compounds generated by the drilling of horizontal wells as they relate to the well location restrictions regarding occupied dwelling structures pursuant to this section. Upon a finding, if any, by the secretary that the well location restrictions regarding occupied dwelling structures are inadequate or otherwise require alteration to address the items

WW-6A	
(8-13)	

4	1	7	0	6	1	0	1	8060	GECE! Of Oil	VED
API NO. 47-								.//\	_	اات Ga
OPERATOR	W S	/E	LL	NO), 6	SH		-J4N	26	2024
Well Pad Na	ıme	: <u> </u>	Bun	ner			F	WA	- 4	-027

examined in the study required by this subsection, the secretary shall have the authority to propose for promulgation legislative regarding reasonable levels of noise, light, dust and volatile organic compounds relating to drilling horizontal wells, including reasonable means of mitigating such factors, if necessary.

Water Well Testing:

Pursuant to West Virginia Code § 22-6A-10(d), notification shall be made, with respect to surface landowners identified in subsection (b) or water purveyors identified in subdivision (5), subsection (b) of this section, of the opportunity for testing their water well. The operator shall provide an analysis to such surface landowner or water purveyor at their request.

Water Testing Laboratories:

Pursuant to West Virginia Code § 22-6A-10(i), persons entitled to notice pursuant to subsection (b) of this section may contact the department to ascertain the names and locations of water testing laboratories in the subject area capable and qualified to test water supplies in accordance with standard accepted methods. In compiling that list of names the department shall consult with the state Bureau for Public Health and local health departments. A surface owner and water purveyor has an independent right to sample and analyze any water supply at his or her own expense. The laboratory utilized by the operator shall be approved by the agency as being certified and capable of performing sample analyses in accordance with this section.

Rebuttable Presumption for Contamination or Deprivation of a Fresh Water Source or Supply:

W. Va. Code § 22-6A-18 requires that (b) unless rebutted by one of the defenses established in subsection (c) of this section, in any action for contamination or deprivation of a fresh water source or supply within one thousand five hundred feet of the center of the well pad for horizontal well, there is a rebuttable presumption that the drilling and the oil or gas well or either was the proximate cause of the contamination or deprivation of the fresh water source or supply. (c) In order to rebut the presumption of liability established in subsection (b) of this section, the operator must prove by a preponderance of the evidence one of the following defenses: (1) The pollution existed prior to the drilling or alteration activity as determined by a predrilling or prealteration water well test. (2) The landowner or water purveyor refused to allow the operator access to the property to conduct a predrilling or prealteration water well test. (3) The water supply is not within one thousand five hundred feet of the well. (4) The pollution occurred more than six months after completion of drilling or alteration activities. (5) The pollution occurred as the result of some cause other than the drilling or alteration activity. (d) Any operator electing to preserve its defenses under subdivision (1), subsection (c) of this section shall retain the services of an independent certified laboratory to conduct the predrilling or prealteration water well test. A copy of the results of the test shall be submitted to the department and the surface owner or water purveyor in a manner prescribed by the secretary. (e) Any operator shall replace the water supply of an owner of interest in real property who obtains all or part of that owner's supply of water for domestic, agricultural, industrial or other legitimate use from an underground or surface source with a comparable water supply where the secretary determines that the water supply has been affected by contamination, diminution or interruption proximately caused by the oil or gas operation, unless waived in writing by that owner. (f) The secretary may order the operator conducting the oil or gas operation to: (1) Provide an emergency drinking water supply within twenty-four hours; (2) Provide temporary water supply within seventy-two hours; (3) Within thirty days begin activities to establish a permanent water supply or submit a proposal to the secretary outlining the measures and timetables to be used in establishing a permanent supply. The total time in providing a permanent water supply may not exceed two years. If the operator demonstrates that providing a permanent replacement water supply cannot be completed within two years, the secretary may extend the time frame on case-by-case basis; and (4) Pay all reasonable costs incurred by the real property owner in securing a water supply. (g) A person as described in subsection (b) of this section aggrieved under the provisions of subsections (b), (e) or (f) of this section may seek relief in court... (i) Notwithstanding the denial of the operator of responsibility for the damage to the real property owner's water supply or the status of any appeal on determination of liability for the damage to the real property owner's water supply, the operator may not discontinue providing the required water service until authorized to do so by the secretary or a court of competent jurisdiction.

Written Comment:

Pursuant to West Virginia Code § 22-6A-11(a), all persons described in subsection (b), section ten of this article may file written comments with the secretary as to the location or construction of the applicant's proposed well work within thirty days after the application is filed with the secretary. All persons described in West Virginia Code § 22-6A-10(b) may file written comments as to the location or construction of the applicant's proposed well work to the Secretary at:

Chief, Office of Oil and Gas
Department of Environmental Protection
601 57th St. SE
Charleston, WV 25304
(304) 926-0450

Such persons may request, at the time of submitting written comments, notice of the permit decision and a list of persons qualified to test water. NOTE: YOU ARE NOT REQUIRED TO FILE ANY COMMENT.

WW-6A (8-13) API NO. 47OPERATOR WELL NO. 6H
Well Pad Name: Bunner

Time Limits and Methods for Filing Comments.

The law requires these materials to be served on or before the date the operator files its Application. You have **THIRTY** (30) **DAYS** after the filing date to file your comments. Comments must be filed in person or received in the mail by the Chief's office by the time stated above. You may call the Chief's office to be sure of the date. Check with your postmaster to ensure adequate delivery time or to arrange special expedited handling. If you have been contacted by the well operator and you have signed a "voluntary statement of no objection" to the planned work described in these materials, then the permit may be issued at any time.

Pursuant to West Virginia Code § 22-6A-11(c)(2), Any objections of the affected coal operators and coal seam owners and lessees shall be addressed through the processes and procedures that exist under sections fifteen, seventeen and forty, article six of this chapter, as applicable and as incorporated into this article by section five of this article. The written comments filed by the parties entitled to notice under subdivisions (1), (2), (4), (5) and (6), subsection (b), section ten of this article shall be considered by the secretary in the permit issuance process, but the parties are not entitled to participate in the processes and proceedings that exist under sections fifteen, seventeen or forty, article six of this chapter, as applicable and as incorporated into this article by section five of this article.

Comment Requirements

Your comments must be in writing and include your name, address and telephone number, the well operator's name and well number and the approximate location of the proposed well site including district and county from the application. You may add other documents, such as sketches, maps or photographs to support your comments.

Disclaimer: All comments received will be placed on our web site http://www.dep.wv.gov/oil-and-gas/Horizontal-Permits/Pages/default.aspx and the applicant will automatically be forwarded an email notice that such comments have been submitted. The applicant will be expected to provide a response to comments submitted by any surface owner, water purveyor or natural gas storage operator noticed within the application.

Permit Denial or Condition

The Chief has the power to deny or condition a well work permit. Pursuant to West Virginia Code § 22-6A-8(d), the permit may not be issued or be conditioned, including conditions with respect to the location of the well and access roads prior to issuance if the director determines that:

- (1) The proposed well work will constitute a hazard to the safety of persons;
- (2) The plan for soil erosion and sediment control is not adequate or effective;
- (3) Damage would occur to publicly owned lands or resources; or
- (4) The proposed well work fails to protect fresh water sources or supplies.

A permit may also be denied under West Virginia Code § 22-6A-7(k), the secretary shall deny the issuance of a permit if the secretary determines that the applicant has committed a substantial violation of a previously issued permit for a horizontal well, including the applicable erosion and sediment control plan associated with the previously issued permit, or a substantial violation of one or more of the rules promulgated under this article, and in each instance has failed to abate or seek review of the violation within the time prescribed by the secretary pursuant to the provisions of subdivisions (1) and (2), subsection (a), section five of this article and the rules promulgated hereunder, which time may not be unreasonable.

Pursuant to West Virginia Code § 22-6A-10(g), any person entitled to submit written comments to the secretary pursuant to subsection (a), section eleven of this article, shall also be entitled to receive from the secretary a copy of the permit as issued or a copy of the order modifying or denying the permit if the person requests receipt of them as a part of the written comments submitted concerning the permit application. Such persons may request, at the time of submitting written comments, notice of the permit decision and a list of persons qualified to test water.



WW-6A (8-13)

4706101869 OPERATOR WELL NO. 6H Well Pad Name: Bunner

TAT .			* *		1
NO	TCO	16	hereby	given	DV.
7101	nee	10	HEL CHY	SAT CIA	N. 7 .

Well Operator: Northeast Natural Energy LLC

304-241-5752 Telephone:

Email:

Address: 707 Virginia St. E, Suite 1200

Charleston, WV 25301

Facsimile: 304-241-5972

Oil and Gas Privacy Notice:

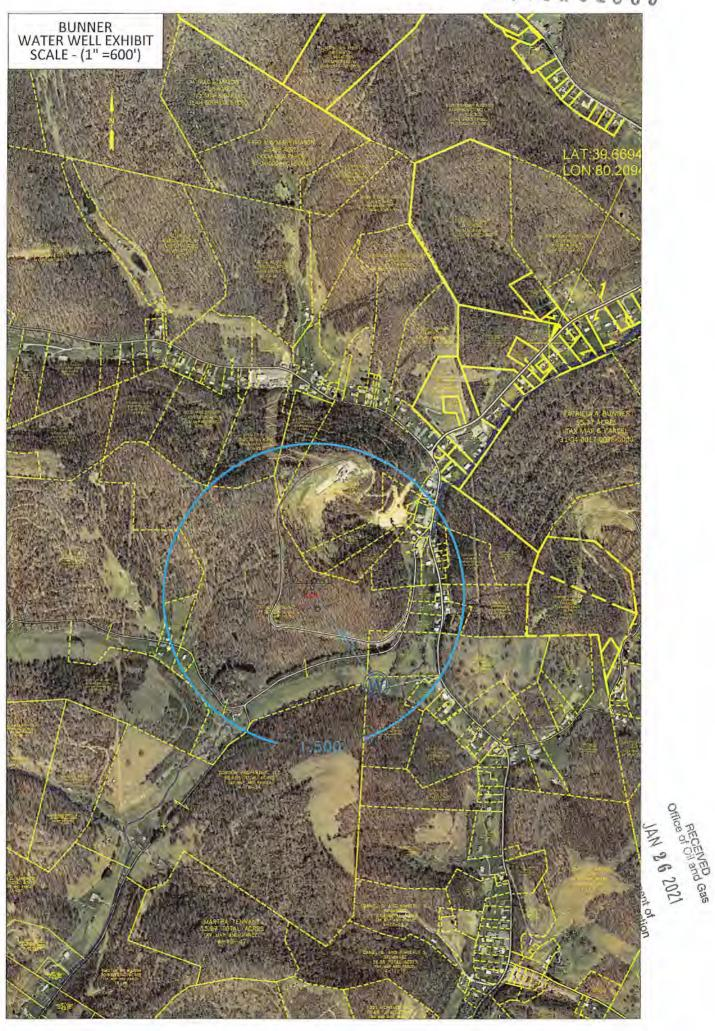
The Office of Oil and Gas processes your personal information, such as name, address and telephone number, as part of our regulatory duties. Your personal information may be disclosed to other State agencies or third parties in the normal course of business or as needed to comply with statutory or regulatory requirements, including Freedom of Information Act requests. Our office will appropriately secure your personal information, If you have any questions about our use or your personal information, please contact DEP's Chief Privacy Officer at depprivacyofficer@wv.gov.

OFFICIAL SEAL
NOTARY PUBLIC
STATE OF WEST VIRGINIA
Kristen Brooks
Northeast Natural Energy LLC
48 Donley St., Suite 601
Morgantown, WV 26501
My Commission Expires Aug. 10, 2023

Subscribed and sworn before me this 18th day of December 2020 usten Proofes Note Prices August 10, 2023

My Commission Expires

Environmental Protection



WW-6A3 (1/12) Operator Well No. Bunner Pad

STATE OF WEST VIRGINIA DEPARTMENT OF ENVIRONMENTAL PROTECTION, OFFICE OF OIL AND GAS NOTICE OF ENTRY FOR PLAT SURVEY

	Requirement	Notice shall be prov	ided at least	SEVEN (7) da	ys but no more tha	n FORTY-FIVE (4	5) days prior to
entry Date of Noti	ce: 7/25/2019	Date of Plan	nned Entry:	8/5/2019			
Delivery me	thod pursuant	to West Virginia C	ode § 22-6A	-10a			
☐ PERSO	NAL I	REGISTERED	□ мет	THOD OF DE	LIVERY THAT RE	EQUIRES A	
SERVIC		MAIL			NATURE CONFIR		
on to the surf but no more beneath such owner of mir and Sedimen Secretary, when able the su	face tract to conthan forty-five of tract that has fiverals underlying the Control Manunich statement of the Control Control face owner to the Control	ode § 22-6A-10(a), F duct any plat surveys lays prior to such ent led a declaration pur g such tract in the co al and the statutes an shall include contact in obtain copies from the	s required putry to: (1) The suant to section unty tax record d rules related information,	rsuant to this a e surface owne ion thirty-six, a ords. The noticed to oil and ga	rticle. Such notice : ir of such tract; (2) irticle six, chapter t ie shall include a st s exploration and p	shall be provided at to any owner or less wenty-two of this co atement that copies roduction may be o	least seven days see of coal seams ode; and (3) any of the state Erosion btained from the
Notice is her	eby provided	to:					
SURFA	CE OWNER(s)		1	☐ COA	L OWNER OR LE	SSEE	
Name: Patri	icia A Bunner			Name:			2
Address: 15 [Devine Rd			Address:			
-)	_			-
Name:			-	П мім	ERAL OWNER(s)		
Name:				Address:			-
Address:			4				5.00
			+	*please attac	h additional forms if ne	cessary	
Pursuant to V a plat survey State: County:	on the tract of l West Virginia Monongalia	ode § 22-6A-10(a), n and as follows:		Approx, Latit	ude & Longitude:	Dunkard Greek CR 25/2	g entry to conduct
District:				Watershed: Dunkard Creek			
Quadrangle:	Blacksville			Generally use	d farm name:	Bunner	
may be obtain Charleston, V obtained from	ned from the Se VV 25304 (304 the Secretary	nd Sediment Control coretary, at the WV D -926-0450). Copies by visiting <u>www.dep</u>	epartment of of such docu	f Environments iments or addit	d Protection headquional information r	uarters, located at 60	01 57 th Street, SE, drilling may be
	reby given by			Address:	and the fact of the second		RECEIVED Office of Oil and Gas
Well Operato Telephone:	- CAS	al Energy LLC		Audress:	707 Virginia St. E, Suite Charleston, WV 25301	1200	Office of Oil and Gas
Email:	304-241-5752			Facsimile:	Charleston, WV 25301		JAN 2 6 2021
Oil and Gas	s Privacy Not	ice:				v	WV Department of Environmental Protection

The Office of Oil and Gas processes your personal information, such as name, address and telephone number, as part of our regulatory duties. Your personal information may be disclosed to other State agencies or third parties in the normal course of business or as needed to comply with statutory or regulatory requirements, including Freedom of Information Act requests. Our office will appropriately secure your personal information. If you have any questions about our use or your personal information, please contact DEP's Chief Privacy Officer at depprivacyofficer@wv.gov.

WW-6A3 (1/12)

Operator	Well No.	Bunner Pad	

STATE OF WEST VIRGINIA DEPARTMENT OF ENVIRONMENTAL PROTECTION, OFFICE OF OIL AND GAS NOTICE OF ENTRY FOR PLAT SURVEY

		Requirement:	Notice shall be prov	ided at	least SEVEN (7) da	ys but no more than	n FORTY-FIVE (4:	5) days prior to
entr Dat	y e of Notice	2: 7/25/2019	Date of Plan	med Er	ntry: 8/5/2019			
Del	ivery meth	od pursuant	to West Virginia C	ode § 22	2-6A-10a			
П	PERSON	IAT.	REGISTERED		METHOD OF DEL	IVERY THAT RE	EOUIRES A	
	SERVICE	4.00	MAIL		RECEIPT OR SIGN			
on to but bendown and Second	o the surfa- no more the eath such to eer of mine Sediment of retary, while ole the surf	ce tract to con an forty-five of ract that has five rals underlyin Control Manu ch statement so ace owner to	code § 22-6A-10(a), Induct any plat surveys days prior to such entitled a declaration puring such tract in the colar and the statutes and shall include contact obtain copies from the	require ry to: (I suant to unty tax d rules informa	ed pursuant to this and the surface owner of section thirty-six, as records. The notice related to oil and gastion, including the a	rticle. Such notice s r of such tract; (2) t rticle six, chapter to e shall include a sta s exploration and p	shall be provided at I to any owner or lesso wenty-two of this co atement that copies of roduction may be ob	least seven days ee of coal seams de; and (3) any of the state Erosion stained from the
Not	ice is here	by provided (to:		12000			
ш	SURFAC	E OWNER(s)	P	1		L OWNER OR LE		
		ook Church of Chris	st	J	Name:			-1
Add	ress: 14 Up	per Days Run ew, WV 26570		V	Address:			+
Man	27,00.77			-	-			-
Add	recc.			-	☐ MINE	ERAL OWNER(s)		
ruc	1000.				Name	Sidile O III. Erdo)		
Nan	ne:				Address			-
					7 (441 055,			
				-	*please attac	h additional forms if neo	cessary	
Purs	suant to We at survey o		ode § 22-6A-10(a), n land as follows:	otice is		e undersigned well	l operator is planning	g entry to conduct
Cou		4 x 1 c			D. I.C. D 1		CR 25/2	
Dist		Clay			Watershed:	100035.	Dunkard Creek	
		Blacksville			Generally use	d farm name:	Bunner	
May Cha obta Not Wel	be obtained rleston, Wined from lice is her I Operator:	ed from the Set V 25304 (304 the Secretary eby given by Northeast Natur		epartme of such	ent of Environmenta documents or addit	al Protection headquional information re default.aspx.	uarters, located at 60 elated to horizontal o	1 57th Street, SE,
	phone:	304-241-5752			70	Charleston, WV 25301		
Ema	ul:				Facsimile:			WV Department of Environmental Protection
Oil	and Gas	Privacy Not	tice.					Frotection

The Office of Oil and Gas processes your personal information, such as name, address and telephone number, as part of our regulatory duties. Your personal information may be disclosed to other State agencies or third parties in the normal course of business or as needed to comply with statutory or regulatory requirements, including Freedom of Information Act requests. Our office will appropriately secure your personal information. If you have any questions about our use or your personal information, please contact DEP's Chief Privacy Officer at depprivacyofficer@wv.gov.

WW-6A3 (1/12) Operator Well No. Bunner Pad

STATE OF WEST VIRGINIA DEPARTMENT OF ENVIRONMENTAL PROTECTION, OFFICE OF OIL AND GAS NOTICE OF ENTRY FOR PLAT SURVEY

Notice Time entry	Requirement:	Notice shall be prov	ided at	least SEV	EN (7) da	ys but no more that	n FORTY-FIVE ((45) days prior to
Date of Notic	e: 7/25/2019	Date of Plan	ined Er	itry: 8/5/2	019			
Delivery met	hod pursuant t	o West Virginia Co	ode § 22	2-6A-10a				
☐ PERSO	VAL.	REGISTERED		метно	D OF DEL	JVERY THAT RE	QUIRES A	
						NATURE CONFIR		
on to the surfi- but no more t beneath such owner of min and Sediment Secretary, wh enable the sur	ace tract to cond han forty-five d tract that has fil erals underlying Control Manua ich statement sh face owner to o	and the statutes an nall include contact in btain copies from the	s require ry to: (1 suant to unty tax d rules informa	ed pursuant The sure section the records. related to tion, inclu	nt to this and face owne thirty-six, and The notice oil and gar	ticle. Such notice s r of such tract; (2) rticle six, chapter t e shall include a sta s exploration and p	shall be provided a to any owner or les wenty-two of this o atement that copies roduction may be	t least seven days see of coal seams code; and (3) any s of the state Erosion obtained from the
Notice is her	eby provided to) :			200			
SURFAC	CE OWNER(s)					L OWNER OR LE		
Name: Ange	la L Chisler			/	Name:			_/
Address: 153	Blue Goose Rd			1	Name: Address:			
	view, WV 26570		-					
Name:			-		Пат	and completely		
Address:					□ MINI	ERAL OWNER(s)		
Name					Name:	4.00		-
Name:			-31		Address:			_
Address:			-		*please attac	h additional forms if ne	cessary	_
a plat survey State: County: District: Quadrangle: Copies of the	Vest Virginia Coon the tract of la West Virginia Monongalia Clay Blacksville state Erosion ar	and as follows:	Manua	Ap Pul Wa Ge	prox. Latit blic Road A stershed: nerally use	ude & Longitude: Access: d farm name: d rules related to o	Dunkard Creek CR 25/2 Dunkard Creek Bunner il and gas explorat	ng entry to conduct
may be obtain Charleston, W obtained from	ned from the Sec VV 25304 (304) the Secretary b	eretary, at the WV E -926-0450). Copies by visiting <u>www.dep</u>	epartmoof of such	ent of Env	vironmenta its or addit	l Protection headq ional information r	uarters, located at	601 57 th Street, SE, il drilling may be
	reby given by r: Northeast Natura				Address:	707 Virginia St. E, Sulte	1200	Office of Oil and Gas
Telephone:	304-241-5752	chargy cro				Charleston, WV 25301	1479	
Email:	504-241-3132			F	acsimile:	- Timinoroni, 117, 2000		JAN 26 2021
Oil and Gas	Privacy Noti	ce:	1: 6	7.		11	Automora de	WV Department of Environmental Protection

The Office of Oil and Gas processes your personal information, such as name, address and telephone number, as part of our regulatory duties. Your personal information may be disclosed to other State agencies or third parties in the normal course of business or as needed to comply with statutory or regulatory requirements, including Freedom of Information Act requests. Our office will appropriately secure your personal information. If you have any questions about our use or your personal information, please contact DEP's Chief Privacy Officer at depprivacyofficer@wv.gov.

WW-6A4 (1/12)

Operator Well No. 6H

STATE OF WEST VIRGINIA DEPARTMENT OF ENVIRONMENTAL PROTECTION, OFFICE OF OIL AND GAS NOTICE OF INTENT TO DRILL

Pursuant to W. Va. Code § 22-6A-16(b), the Notice of Intent to Drill is only required if the notice requirements of W. Va. Code § 22-6A-10(a) have NOT been met or if the Notice of Intent to Drill requirement has NOT been waived in writing by the surface owner.

Notice Time Date of Noti		ovided at least TEN (10) days prior to filing a Date Permit Application Filed: 01/24/2021	permit application.			
Delivery me	hod pursuant to West Virginia (Code § 22-6A-16(b)				
☐ HAND	☐ CERTIFIED MAI	II.				
DELIVE		PT REQUESTED				
receipt reque drilling a hor of this subsection m	sted or hand delivery, give the surficential well: <i>Provided</i> , That notice the notice was pay be waived in writing by the surficential was pay be waived in writing by the surficential was paydential.	It ten days prior to filing a permit application, face owner notice of its intent to enter upon the given pursuant to subsection (a), section to provided to the surface owner: <i>Provided, how</i> face owner. The notice, if required, shall include mail address of the operator and the operator	he surface owner's land for the en of this article satisfies the re vever, That the notice requirem ude the name, address, telepho	purpose of equirements ents of this		
	reby provided to the SURFA					
- 1-0-1-0	cia A. Bunner	Name:				
Address: 15 D	evine Road ñew, WV 26570	Address:				
-						
		notice is hereby given that the undersigned ing a horizontal well on the tract of land as for the tract of the tract of land as for the land as for the tract of land as for the tract of land as for the				
Quadrangle:	Blacksville, WV	Generally used farm name:	Bunner			
Watershed:	Dunkard Creek					
Pursuant to 'facsimile nur related to hor	nber and electronic mail address izontal drilling may be obtained f	b), this notice shall include the name, addr of the operator and the operator's authorize from the Secretary, at the WV Department of 25304 (304-926-0450) or by visiting www.de	ed representative. Additional if Environmental Protection he	nformation adquarters,		
Notice is he	reby given by:					
	r: Northeast Natural Energy, LLC	Authorized Representative:	Hollie Medley, Regulatory Manager			
Address:	707 Virginia St. E., Suite 1200	Address:	48 Donley St., Suite 601	RECEIVED		
	Charleston, WV 25301		Morgantown, WV 26501	Office of Oil and Gas		
Telephone:	304-414-7060	Telephone:	304-212-0422	IAN Q Q ggg		
Email:		Email;	hmedley@nne-llc.com	JAN 26 2021		
Facsimile:		Facsimile:		WV Department of		
Oil and Cas	Privacy Notice:		Er	vvv Department of vironmental Protection		

The Office of Oil and Gas processes your personal information, such as name, address and telephone number, as part of our regulatory duties. Your personal information may be disclosed to other State agencies or third parties in the normal course of business or as needed to comply with statutory or regulatory requirements, including Freedom of Information Act requests. Our office will appropriately secure your personal information. If you have any questions about our use or your personal information, please contact DEP's Chief Privacy Officer at depprivacyofficer@wv.gov.

WW-6A5 (1/12)

Operator Well No. Bunner 6H

STATE OF WEST VIRGINIA DEPARTMENT OF ENVIRONMENTAL PROTECTION, OFFICE OF OIL AND GAS NOTICE OF PLANNED OPERATION

	me Requirement: notice shall be prolotice: 01/14/2021 Date Po		later than the filing plication Filed: 01/2		application.	
Delivery	method pursuant to West Virginia	Code § 2	2-6A-16(c)			
■ CEI	RTIFIED MAIL		HAND			
12.	TURN RECEIPT REQUESTED		DELIVERY			
return rec the plann required t drilling of damages t (d) The no of notice.	to W. Va. Code § 22-6A-16(c), no la eipt requested or hand delivery, give ed operation. The notice required be to be provided by subsection (b), section f a horizontal well; and (3) A propose to the surface affected by oil and gas of the surface affected by oil and gas of the surface by this section shall be thereby provided to the SURFACE	the surface y this sult on ten of sed surface operations e given to	the owner whose land bsection shall inclu- this article to a surf- ce use and compens s to the extent the da the surface owner a	I will be used for de: (1) A copy ace owner whose sation agreement amages are com	or the drilling of a horize of this code section; (2 se land will be used in co at containing an offer of pensable under article si	ontal well notice of The information onjunction with the compensation for x-b of this chapter.
(at the add	dress listed in the records of the sherif		me of notice):			
I TEMILIE.	Patricia A. Bunner 15 Devine Road	-	Name:			-
Address:	Fairview, WV 26570	_	Address	S		-
operation State; County: District; Quadrang	on the surface owner's land for the p West Virginia Monongalia Clay Blacksville, WV	urpose of	UTM NAD 8	Easting: Northing:	tet of land as follows: 567118.3 4390590.1 Upper Days Run Rd/ CR 18 Bunner	
Watershee						
Pursuant to be pro- horizontal surface af information		o) to a su e and con he extent be obtain	orface owner whose inpensation agreeme the damages are coned from the Secret	e land will be unt containing arompensable und arry, at the WV	used in conjunction with a offer of compensation der article six-b of this of Department of Enviror or by visiting www.do	the drilling of a for damages to the hapter. Additional amental Protection ep.wv.gov/oil-and- Office of Oil and Gas
Email:	304-414-7060		Facsimile:	Charleston, WV 253	01	JAN 2 6 2021
Eman,			racsimile:			ww Department of
Oil and C	as Privacy Notice:					Environmental Protection

The Office of Oil and Gas processes your personal information, such as name, address and telephone number, as part of our regulatory duties. Your personal information may be disclosed to other State agencies or third parties in the normal course of business or as needed to comply with statutory or regulatory requirements, including Freedom of Information Act requests. Our office will appropriately secure your personal information. If you have any questions about our use or your personal information, please contact DEP's Chief Privacy Officer at depprivacyofficer@wv.gov.

API NO. 47-	4	7	0	6	1	0	1	8	6	9
OPERATOR W	/ELI	LN	O.	вн						

Well Pad Name: Bunner

STATE OF WEST VIRGINIA DEPARTMENT OF ENVIRONMENTAL PROTECTION, OFFICE OF OIL AND GAS VOLUNTARY STATEMENT OF NO OBJECTION

Instructions to Persons Named on Page WW-6A

The well operator named on page WW-6A is applying for a permit from the State of West Virginia to conduct oil or gas well work. Well work permits are valid for twenty-four (24) months. Please contact the listed well operator and the Office of Oil and Gas if you do not own any interest in the listed surface tract.

Comment and Waiver Provisions

Pursuant to West Virginia Code § 22-6A-11(a), all persons described in subsection (b), section ten of this article may file written comments with the secretary as to the location or construction of the applicant's proposed well work within thirty days after the application is filed with the secretary.

Pursuant to West Virginia Code § 22-6A-8(b) No permit may be issued less than thirty days after the filing date of the application for any well work except plugging or replugging; and no permit for plugging or replugging may be issued less than five days after the filing date of the application except a permit for plugging or replugging a dry hole: *Provided*, That if the applicant certifies that all persons entitled to notice of the application under the provisions of subsection (b), section ten of this article have been served in person or by certified mail, return receipt requested, with a copy of the well work application, including the erosion and sediment control plan, if required, and the well plat, and further files written statements of no objection by all such persons, the secretary may issue the well work permit at any time.

VOLUNTARY STATEMENT OF NO OBJECTION

State:	the well plat, all for proposed well work on the trac West Virginia	TTM NAD 83 Easting:	567118.3
County:	Monongalia	Northing:	4390590.1
District:		ublic Road Access:	Upper Days Run Rd./CR 18
Quadrangle:		denerally used farm name:	Bunner
Watershed:	Dunkard Creek		
*Please checl	the box that applies	FOR EXECU	TION BY A NATURAL PERSON
*D1 1 1	ak a k as sheet and Cos	EOD EVECT	TION DU A MATTIDAT DEDCOM
	the box that applies	FOR EXECU	TION BY A NATURAL PERSON
	the box that applies CE OWNER	Signature:	
□ SURFA		Signature: Print Name:	
□ SURFA	CE OWNER (Road and/or Other Disturbance)	Signature: Print Name: Date:	
□ SURFAC	CE OWNER (Road and/or Other Disturbance) CE OWNER (Impoundments/Pits)	Signature: Print Name: Date:	TION BY A CORPORATION, ETC.
□ SURFAC	CE OWNER (Road and/or Other Disturbance)	Signature:Print Name:Date:FOR EXECU Company:	rion by a corporation, etc. noenix Energy Resource
□ SURFAG □ SURFAG □ SURFAG □ COAL C	CE OWNER (Road and/or Other Disturbance) CE OWNER (Impoundments/Pits)	Signature: Print Name: Date:	rion by a corporation, etc. huenix Enorgy Kesourc
□ SURFACE □ SURFACE □ SURFACE □ COAL C	CE OWNER (Road and/or Other Disturbance) CE OWNER (Impoundments/Pits) OWNER OR LESSEE OPERATOR	Signature:Print Name:Date:	rion by a corporation, etc. halnix Enorgy Resource
□ SURFACE □ SURFACE □ SURFACE □ COAL C	CE OWNER (Road and/or Other Disturbance) CE OWNER (Impoundments/Pits) OWNER OR LESSEE	Signature:Print Name:Date:	rion by a corporation, etc. huenix Enorgy Kesourc

Oil and Gas Privacy Notice:

The Office of Oil and Gas processes your personal information, such as name, address and telephone number, as part of our regulatory duties. Your personal information may be disclosed to other State agencies or third parties in the normal course of business or as needed to comply with statutory or regulatory requirements, including Freedom of Information Act requests. Our office will appropriately secure your personal information. If you have any questions about our use or your personal information, please contact DEP's Chief Privacy Officer at depprivacy officer@wv.gov.



WEST VIRGINIA DEPARTMENT OF TRANSPORTATION Division of Highways

1900 Kanawha Boulevard East • Building Five • Room 110 Charleston, West Virginia 25305-0430 • (304) 558-3505

April 2, 2020

Byrd E. White, III Secretary of Transportation/ Commissioner of Highways

Jimmy Wriston, P. E.
Deputy Secretary/
Deputy Commissioner

James A. Martin, Chief Office of Oil and Gas Department of Environmental Protection 601 57th Street, SE Charleston, WV 25304

Subject: DOH Permit for the Bunner Pad, Monongalia County Bunner 6H

Dear Mr. Martin,

This well site will be accessed from a DOH permit #04-2019-0982 which has been issued to Northeast Natural Energy for access to the State Road for a well site located off Monongalia County Route 18 SLS.

This operator is in compliance with §22-6A-20 of the WV Code. Operator has signed a DISTRICT WIDE OIL AND GAS ROAD MAINTENANCE BONDING AGREEMENT and provided the required Bond. This operator is currently in compliance with the DOH OIL AND GAS POLICY dated October 1, 2018.

Very Truly Yours,

Gary K. Clayton, P.E.

Regional Maintenance Engineer

Central Office O&G Coordinator

Dary K. Clayton

JAN 26 2021

RECEIVED Office of Oil and Gas

Cc: Hollie Medley

Northeast Natural Energy

CH, OM, D-6

File

WV Department of Environmental Protection

Planned Additives To Be Used In Fracturing Stimulations

Trade Name	Purpose	Ingredients	Cemical Abstract Service Numner (CAS#)
Water	Carrier	Water	7732-18-5
HCI, 10.1-15%	Acidizing	Hydrochloric Acid Water	7647-01-0 7732-18-5
Alpha 1427	Biocide	Alkyl Dimethyl Benzyl Ammonium Chloride (C12-16) Ethanol Glutaraldehyde Quaternary Ammonium Chloride Water	68424-85-1 64-17-5 111-30-8 7173-51-5 7732-18-5
Enzyme G-NE	Breaker	Hemicellulase Enzyme Concentrate Water	9025-56-3 7732-18-5
Cl-14	Corrosion Inhibitor	Fatty Acids Methanol Olefin Polyozyalkylenes Propargyl Alcohol	NA 67-56-1 NA NA 107-19-7
GW-3LDF	Gelling Agent	Guar Gum Petroleum Distillate Blend	9000-30-0 CBI
FRW-18	Friction Reducer	Hydrotreated Light Distillate	64742-47-8
Ferrotrol 300L	Iron Crontrol	Citric Acid	77-92-9
Sand, White, 40/70	Proppant	Cystalline Silica (Quartz)	14808-60-7
Sand, White, 100 mesh	Proppant	Cystalline Silica (Quartz)	14808-60-7
Scaletrol 720	Scale Inhibitor	Diethylene Glycol	111-46-6

Office of Oil and Gas

JAN 2 6 2021

WV Department of Environmental Protection



BUNNER WELL PAD SITE PLAN NORTHEAST NATURAL ENERGY

LAT./LONG: N 39.662601° W -80.217606° (APPROXIMATE CENTER OF PROJECT)

LOCAL EMERGENCY SERVICES					
	NWE	TELEPHONE NO			
AMBULANCE		011			
HOSPITAL EMBRGENCY ROOM	JAT (ROOH JARROWSM YEUR JW.)	(304) (504-4000			
FIRE DEPARTMENT		911			
POLICE DEPARTMENT		911			
POISON CONTROL CENTER	WEST VIRGINIA POISON DENTER	(800) 222-1222			

FLOOD F	LAIN CONDITIONS			
DO SITE CONSTRUCTION ACTIVITIES TAKE PLACE IN PLOCOFIAIN				
PERMIT NEEDED FROM COUNTY PUCCEPLAN COORDINATOR				
HECIRAS STUDY COMPLETED				
FLOODPLAIN SHOWN ON DRAWINGS:				
FIRM WAP NUMBER(S) FOR SITE.	54081 D0075E			
ACREAGE OF CONSTRUCTION IN	FLOCODPLAIN: CID. AC			

PROJECT CONTACTS:

OPERATOR: NORTHEAST NATURAL ENERGY LLC 48 DONLEY STREET, STE 601 WORGANTONN, RV 2001

Capitol

ENGINEER/SURVEYOR: ENIL & ENVIRONMENTAL DONSULTANTS, INC. JOSEPH D. ROBERSON, FR. - VICE PRESIDENT COPPOL GOVERNMENTS FAX DOMESTICS COLL (MA) 200-200

ENVIRONMENTAL:
CONU. B. EDWIRONMENTAL: CONSULTANTS, INC.
JACQUAYN RESTER - PRINCIPAL
6FRCP - POR 200-3119 - FRANÇON, 1955-3227 - USA | 1256 (2014)000

GEOTECHNICAL
CINIL & ENVIRONMENTAL CONSULTANTS, INC.
HOW SEMEN - PROJECT NORMER 9.
DEFDE SPRINGERS FAX (2009)202027 SELL (2007)274-1746

PENNSYLVANIA

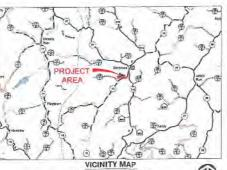
PROJECT

VIRGINIA

n Daybrook LIMITS OF DISTURBANCE PARCEL DREAK UPS - BUNNER WELL PAD (** 1.7)

LOCATION MAP BLACKSVILLE USGS 7.5' QUAD SCALE IN FEET 1,000 1 INCH = 1,000 FEET





MONONGALIA COUNTY ROAD MAR



	-
	MIN
	DO
	DO

L
YES

FUNNER, PATRICIA A.

BUNNER, PATRICIA A

28-32

37 6.1

1321 - 739

SH	HEET INDEX				
1.	COVER SHEET	10.	SITE PLAN	30	DETAILS
2.	GENERAL NOTES	13.	PROFILES AND SECTIONS	20.	DETAILS.
2	MATERIAL CLIANTITIES	17.	DYICHLES AND SECTIONS	21.	DETAILS.

2.	GENERAL NOTES		PRIOFILES AND SECTIONS		
3.	MATERIAL QUANTITIES		PRIOFILES AND SECTIONS		
4.	MASTER LEGEND	13.	PRIOFILES AND SECTIONS	22	RECLAMATION PU
50	SITE SAFETY MAP	14	PROFILES AND SECTIONS	23	RECLAMATION PL
6.	ENSTING/CONDITIONS	15	PROFILES AND SECTIONS	24	RECLAMATION FL
7.	ISOPACH MAP	16.	PROFILES AND SECTIONS		
10	SITE PLAN	17.	PROFILES AND SECTIONS		
9.	SITE PLAN	16.	DETAILS		

FÖGATION CODERDINATES WAS NOT THE PROPERTY OF						
SITE LOCATIONS	LATITUDE	LONGITUDE	NORTHING	EASTING		
MAIN ACCESS ROAD ENTRANCE	39.662097	80.214312	4390549.281	967395.897		
CENTROID OF WELL PAD	39.662601	-80.217606	4390502.828	567112.848		

GRADUG VILLI DESCRIPTION	- CUT (CY)	III I (CY)
MAIN ACCESS ROAD	14.569	1,70%
WEIL PAD	65,600	54,165
SPOIL-1		5,764
SPOIL-2		9,418
SPOA-3	2	9,533
TOTAL	90,975	50,175
macros / cratagosis with the sweet 1 1 to 5456	Y 8.78	BCY

DESCRIPTION	ACRES	Office
MAIN ACCESS BOAD	5,53	Other
WELL PAD	6.79	11
TOPSON/STRIPPING PILE 1	3.78	31
SPOIL FILT 1	0.45	
SPOILFILE 2	1.12	V
SPOIL PILE 3	3.44	Env
TOTAL	17,11	
WOODED	16,90	

	RE fice C	ÇE	NE	ond Gs
O	fice c	91 0		207
	JAN	1 6	16	202
		De	oar	men
E	NV	nm	ent	al Pro

.

WELL HEAD LAYOUTS

2 7021		onme	Ave Sur	9 855.6
ertment ital Prot	ol action	& Envir	Marketplace	h: 364,953,31
		Civi	906	

NER WELL PAD	4	
A	1967	_ ≤
TYPE OF DISTURBANCE	ACERAGE	NERGY D VIRGINIA
PARCH INFORMATION		E S
MAIN ACCESS ROAD	0.62	¥ E
FARCELTOTAL	0.02	
PARCE INFORMATION		747.15
MAIN ACCESS ROAD	4.88	ALCE
WELL PAD	6.79	E 11 E 8
TOPSCIL/STRIPPING PILE I	1.78	LAS -
SPOIL PILE 1	0.45	4 > 00
SPOIL PILE Z	1.12	2 11 20
SPORE FORE 3.	1.44	FAAA
PARCEL TOTAL	16.46	CLAS
PARCELINFORMATION		
MAIN ACCISS ROAD	0.53	Im S
PARCEL TOTAL	0.83	NORTH
TITTAL	17.11	ō Z
	7	NORTH

	SMO	HOP	185-851	1
OVER SHEET	DIAMNED.	онеокво вт.		
COVER	DECEMBER 2019	NWCHS SK		
		L.	6	



西

PLAN REPRODUCTION WARNING THE PLANS HAVE SEEN CREATED ON AND D (22" 2 347 SHITETS) FOR STRUCTIONS, REPEATO CHARMOS SCALE.

Eastern Panhandle

