

west virginia department of environmental protection

Office of Oil and Gas 601 57<sup>th</sup> Street, S.E. Charleston, WV 25304 (304) 926-0450 fax: (304) 926-0452

Harold D. Ward, Cabinet Secretary www.dep.wv.gov

Friday, September 17, 2021 WELL WORK PERMIT Horizontal 6A / New Drill

NORTHEAST NATURAL ENERGY LLC 707 VIRGINIA STREET EAST STE 1200 CHARLESTON, WV 25301

#### Re: Permit approval for MCCLELLAN 1H 47-061-01882-00-00

This well work permit is evidence of permission granted to perform the specified well work at the location described on the attached pages and located on the attached plat, subject to the provisions of Chapter 22 of the West Virginia Code of 1931, as amended, and all rules and regulations promulgated thereunder, and to any additional specific conditions and provisions outlined in the pages attached hereto. Notification shall be given by the operator to the Oil and Gas Inspector at least 24 hours prior to the construction of roads, locations, and/or pits for any permitted work. In addition, the well operator shall notify the same inspector 24 hours before any actual well work is commenced and prior to running and cementing casing. Spills or emergency discharges must be promptly reported by the operator to 1-800-642-3074 and to the Oil and Gas Inspector.

Please be advised that form WR-35, Well Operators Report of Well Work is to be submitted to this office within 90 days of completion of permitted well work, as should form WR-34 Discharge Monitoring Report within 30 days of discharge of pits, if applicable. Failure to abide by all statutory and regulatory provisions governing all duties and operations hereunder may result in suspension or revocation of this permit and, in addition, may result in civil and/or criminal penalties being imposed upon the operators.

Per 35 CSR 4-5.2.g this permit will expire in two (2) years from the issue date unless permitted well work is commenced. If there are any questions, please feel free to contact me at (304) 926-0450.

James A. Martu Chief

Operator's Well Number: MCCLELLAN 1H Farm Name: KLONDIKE REAL ESTATE PA U.S. WELL NUMBER: 47-061-01882-00-00 Horizontal 6A New Drill Date Issued: 9/17/2021

Promoting a healthy environment.

## **PERMIT CONDITIONS**

West Virginia Code § 22-6A-8(d) allows the Office of Oil and Gas to place specific conditions upon this permit. Permit conditions have the same effect as law. <u>Failure to adhere to the specified permit</u> conditions may result in enforcement action.

#### CONDITIONS

- 1. This proposed activity may require permit coverage from the United States Army Corps of Engineers (USACE). Through this permit, you are hereby being advised to consult with USACE regarding this proposed activity.
- 2. If the operator encounters an unanticipated void, or an anticipated void at an unanticipated depth, the operator shall notify the inspector within 24 hours. Modifications to the casing program may be necessary to comply with W. Va. Code § 22-6A-5a (12), which requires drilling to a minimum depth of thirty feet below the bottom of the void, and installing a minimum of twenty (20) feet of casing. Under no circumstance should the operator drill more than one hundred (100) feet below the bottom of the void or install less than twenty (20) feet of casing below the bottom of the void.
- 3. When compacting fills, each lift before compaction shall not be more than 12 inches in height, and the moisture content of the fill material shall be within limits as determined by the Standard Proctor Density test of the actual soils used in specific engineered fill, ASTM D698, Standard Test Method for Laboratory Compaction Characteristics of Soil Using Standard Effort, to achieve 95 % compaction of the optimum density. Each lift shall be tested for compaction, with a minimum of two tests per lift per acre of fill. All test results shall be maintained on site and available for review.
- 4. Operator shall install signage per § 22-6A-8g (6) (B) at all source water locations included in their approved water management plan within 24 hours of water management plan activation.
- 5. Oil and gas water supply wells will be registered with the Office of Oil and Gas and all such wells will be constructed and plugged in accordance with the standards of the Bureau for Public Health set forth in its Legislative rule entitled *Water Well Regulations*, 64 C.S.R. 19. Operator is to contact the Bureau of Public Health regarding permit requirements. In lieu of plugging, the operator may transfer the well to the surface owner upon agreement of the parties. All drinking water wells within fifteen hundred feet of the water supply well shall be flow tested by the operator upon request of the drinking well owner prior to operating the water supply well.
- 6. Pursuant to the requirements pertaining to the sampling of domestic water supply wells/springs the operator shall, no later than thirty (30) days after receipt of analytical data provide a written copy to the Chief and any of the users who may have requested such analyses.
- 7. 24 hours prior to the initiation of the completion process the operator shall notify the Chief or his designee.
- 8. During the completion process the operator shall monitor annular pressures and report any anomaly noticed to the chief or his designee immediately.
- 9. If any explosion or other accident causing loss of life or serious personal injury occurs in or about a well or well work on a well, the well operator or its contractor shall give notice, stating the particulars of the explosion or accident, to the oil and gas inspector and the Chief, within 24 hours of said accident.
- 10. During the casing and cementing process, in the event cement does not return to the surface, the oil and gas inspector shall be notified within 24 hours.

API Number:

## **PERMIT CONDITIONS**

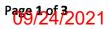
11. The operator shall provide to the Office of Oil and Gas the dates of each of the following within 30 days of their occurrence: completion of construction of the well pad, commencement of drilling, cessation of drilling, completion of any other permitted well work, and completion of the well. Such notice shall be provided by sending an email to DEPOOGNotify@wv.gov.

API NO. 47-061\_-

OPERATOR WELL NO. <u>1H</u> Well Pad Name: <u>McClellan</u>

### STATE OF WEST VIRGINIA DEPARTMENT OF ENVIRONMENTAL PROTECTION, OFFICE OF OIL AND GAS WELL WORK PERMIT APPLICATION

1) Well Operator: Northeast Nat	ural Energy LLC	494498281	Monongalia	Battelle	Mannington
· • •		Operator ID	County	District	Quadrangle
2) Operator's Well Number: 1H		Well Pac	Name: McCle	ellan	
3) Farm Name/Surface Owner:	McClellan	Public Roa	d Access: SR	15/7 (Harv	ey Run Road)
4) Elevation, current ground:	1,440' E	levation, proposed	post-construction	on: <u>1,411'</u>	
5) Well Type (a) Gas X	Oil N	A Unde	erground Storag	e <u>NA</u>	
Other <u>NA</u>					. <u> </u>
(b)If Gas Shal	llow X	Deep	NA		
Hori	izontal <u>X</u>				
6) Existing Pad: Yes or No Yes	· · · · · · · · · · · · · · · · · · ·	······	-		
7) Proposed Target Formation(s) Marcellus, 8,000', 103', 3600 P		pated Thickness a	nd Expected Pr	essure(s):	
8) Proposed Total Vertical Depth	n: 8,000'				
9) Formation at Total Vertical De		S			
10) Proposed Total Measured De	pth: 12,708'				
11) Proposed Horizontal Leg Ler	ngth: 3,942'				
12) Approximate Fresh Water St	rata Depths:	50'; 1,122'			
13) Method to Determine Fresh	Water Depths:	Drillers log from of	ffset wells		
14) Approximate Saltwater Dept	hs: <u>1,820'; 2,57</u>	'0'			
15) Approximate Coal Seam Dep	oths: 1,107'				
16) Approximate Depth to Possil	ble Void (coal m	ine, karst, other):	NA		
17) Does Proposed well location directly overlying or adjacent to		ms Yes X	No		
(a) If Yes, provide Mine Info:	Name: Marie	on County Coal C	ompany Mine		RECEIVED Office of Oil and Gas
	Depth: 1,10	7'			AUG 16 2021
	Seam: Pittsl	burgh			
	Owner: Ame	rican Consolidate	d Natural Reso	ources En	WV Department of wironmental Protection



~

OPERATOR WELL NO. 1H Well Pad Name: McClellan

18)

### CASING AND TUDING PROGRAM

TYPE	Size (in)	<u>New</u> or Used	Grade	Weight per ft. (lb/ft)	FOOTAGE: For Drilling (ft)	INTERVALS: Left in Well	<u>CEMENT:</u> <u>Fill-up</u> (Cu. Ft.)/CTS	
Conductor	24"	New	NA	94.71	100'	( <u>ft)</u> 100'	CTS	
Fresh Water	13-3/8"	New	J-55	54.5	1,440'	1,410'	CTS	
Coal					NA	NA	> Due to	Ralle
Intermediate	9-5/8"	New	J-55	36	2,710'	2,680'	CTS	
Production	5-1/2"	New	P-110	20	12,708'	12,678'	2919	
Tubing	2-7/8"	New	P-110	6.5	NA	8,500'	NA	
Liners						-		

Buyan Ham 3. 26-21

		;					
TYPE	Size (in)	<u>Wellbore</u> Diameter (in)	<u>Wall</u> Thickness (in)	<u>Burst Pressure</u> (psi)	Anticipated Max. Internal Pressure (psi)	<u>Cement</u> <u>Type</u>	<u>Cement</u> <u>Yield</u> (cu. ft./k)
Conductor	24"	32"	.375"	NA	NA	Class A	1.19
Fresh Water	13-3/8"	17 1/2"	.38"	2,730	500	Class A	1.19
Coai							
Intermediate	9-5/8"	12 3/8"	.395"	3,520	2,800	Class A	1.19
Production	5-1/2"	8 3/4"	.361"	14,360	11,500	50:50 Poz	1.16
Tubing	2-7/8"	NA	.217"	13,870	NA	NA	NA
Liners							

#### PACKERS

•

. .

Kind:			
Sizes:			
Depths Set:	 	· ·	
			BECEIVE

Office of Oil and Gas

SEP 01 2021

WV Department of Environmental Protection

Page 2 of 3

WW-6B (04/15)

Brid Print and an

OPERATOR WELL NO. <u>1H</u> Well Pad Name: McClellan

#### 19) Describe proposed well work, including the drilling and plugging back of any pilot hole:

Utilize auger rig to set cellar & conductor. The conductor will be grouted with cement to surface. Mobilize top hole drilling rig. Drill surface section on air. Run surface (freshwater & coal string) casing to desired depth. The surface section will not penetrate sea level. Surface casing will be cemented to surface. Drill intermediate section on air. Run intermediate casing to desired depth. Intermediate casing will be cemented to surface. Drill on air the production section to the start of the curve (KOP). The well will be loaded with synthetic oil base drilling mud (SOBM). Demobilize top hole rig. Mobilize horizontal drilling rig. Finish drilling the production section utilizing MWD surveys and geosteering practices to maintain the wellbore in the Marcellus shale and prevent anti-collision. Production casing will be ran to TD and cement top will be inside the intermediate casing.

### 20) Describe fracturing/stimulating methods in detail, including anticipated max pressure and max rate:

A cement bond log will determine the top of production casing cement. The production casing will be pressure tested. The hydraulic fracturing equipment will then open the toe sleeves and begin pumping the first stage. The plug-and-perf method will be used for the remaining stages. The max anticipated pressure during frac is 11,200psi and a max rate of 90bpm. After frac, the drillout rig will drill all plugs out of the well. Land production tubing at desired depth. Then flowback well until ready to turn in line to production facilities.

21) Total Area to be disturbed, including roads, stockpile area, pits, etc., (acres): N/A

22) Area to be disturbed for well pad only, less access road (acres): N/A

23) Describe centralizer placement for each casing string:

Surface: shoe track & every 3rd joint to surface Intermediate: shoe track & every 3rd joint to surface Production: Rigid bow centralizers at shoe track & every other joint in the lateral to KOP. Bow springs from KOP to surface every third joint.

24) Describe all cement additives associated with each cement type:

Surface string cement will be a Type 1 + Max 3% bwoc Calcium Chloride Fresh Water blend. Intermediate string cement will be a Type 1 Cement + Max 3% bwoc Calcium Chloride + Fresh Water. Production string cement will be (50:50) Poz (Fly Ash):Type I Cement with a gas migration additive.

25) Proposed borehole conditioning procedures:

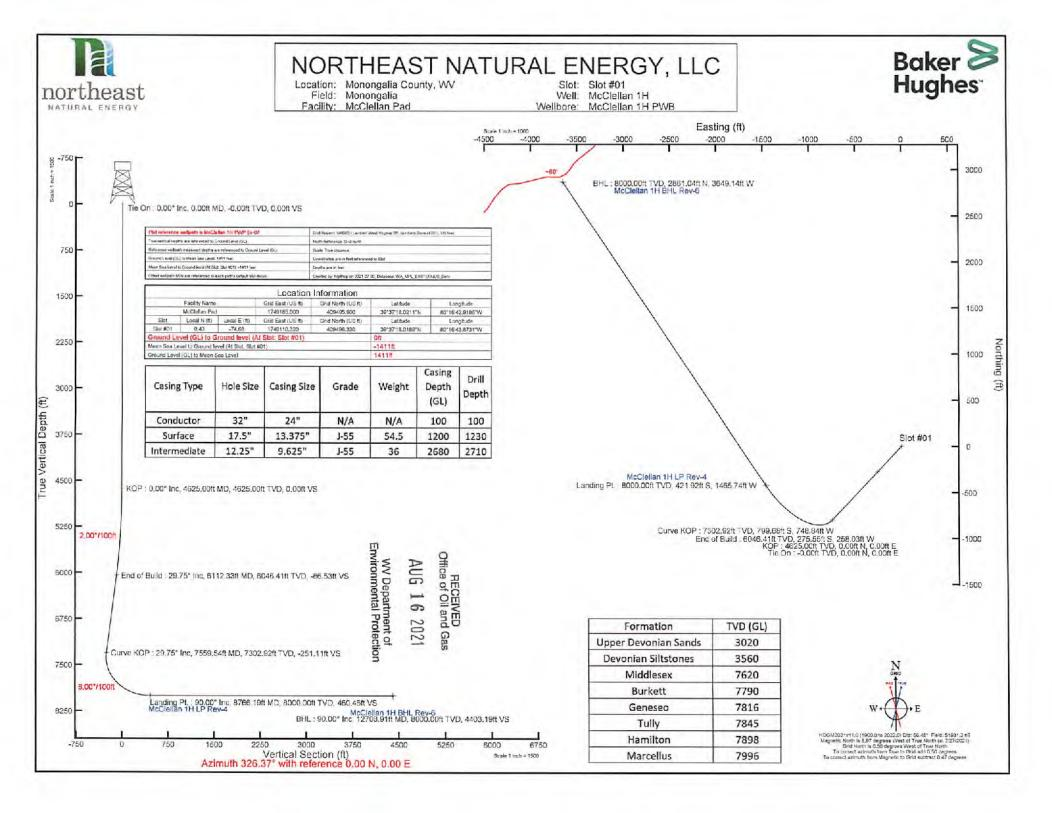
Surface & intermediate on air will utilize high volumetric flow rates of air to ensure the wellbore is clean prior to TOH.

Production section will utilize synthetic oil based drilling mud to properly clean the wellbore. At TD, pump rate and rotation will be maximized and tripping will not begin until shakers flow clean.

Production casing will be circulated prior to cementing to ensure a prepared wellbore for cement Office of Oil and Gas

AUG 16 202

\*Note: Attach additional sheets as needed.



API Number 47 -
Operator's Well

No. McClellan 1H

#### STATE OF WEST VIRGINIA DEPARTMENT OF ENVIRONMENTAL PROTECTION OFFICE OF OIL AND GAS

#### FLUIDS/ CUTTINGS DISPOSAL & RECLAMATION PLAN

Operator Name_Northeast Natural Energy LLC	OP Code _494498281
Watershed (HUC 10) Upper Monongahela	Quadrangle Mannington
Do you anticipate using more than 5,000 bbls of water to co Will a pit be used? Yes No	omplete the proposed well work? Yes 🖌 No
If so, please describe anticipated pit waste: N/A	
Will a synthetic liner be used in the pit? Yes	No If so, what ml.?N/A
Proposed Disposal Method For Treated Pit Wastes	5.
Land Application	
Underground Injection ( UIC Pe	ermit Number)
Reuse (at API Number_unknown a	at this time, TBD
Off Site Disposal (Supply form	WW-9 for disposal location)
Other (Explain	
Will closed loop system be used? If so, describe: Yes, Ple	ase See Attachment "A"

Drilling medium anticipated for this well (vertical and horizontal)? Air, freshwater, oil based, etc. Vertical - Air/ Curve & Horizontal - Oil Based

-If oil based, what type? Synthetic, petroleum, etc. Synthetic Oil Based Mud

Additives to be used in drilling medium? Organophille Clay Viscosifiers, Lime, Unsaturated Fatty Acids, CaCl, Barite, Emulsifiers, Mica LCM, Water Loss Agents

Drill cuttings disposal method? Leave in pit, landfill, removed offsite, etc. Removed Offsite - Please See Attachment "A"

-If left in pit and plan to solidify what medium will be used? (cement, lime, sawdust)

-Landfill or offsite name/permit number? Please See Attachment "A"

Permittee shall provide written notice to the Office of Oil and Gas of any load of drill cuttings or associated waste rejected at any West Virginia solid waste facility. The notice shall be provided within 24 hours of rejection and the permittee shall also disclose where it was properly disposed.

I certify that I understand and agree to the terms and conditions of the GENERAL WATER POLLUTION PERMIT issued on August 1, 2005, by the Office of Oil and Gas of the West Virginia Department of Environmental Protection. I understand that the provisions of the permit are enforceable by law. Violations of any term or condition of the general permit and/or other applicable law or regulation can lead to enforcement action.

I certify under penalty of law that I have personally examined and am familiar with the information submitted on this application form and all attachments thereto and that, based on my inquiry of those individuals immediately responsible for obtaining the information, I believe that the information is true, accurate, and complete. I am aware that there are significant penalties for submitting false information, including the possibility of fine or imprisonment.

Company Official Signature Hollimmecs	RECEIVED Office of Oil and Gas
Company Official (Typed Name) Hollie M. Medley	AUG 16 2021
Company Official Title_ Regulatory Manager	WV Department of Environmental Protection
Subscribed and sworn before me this 11th day of <u>August 2021</u> , 2 Kustun Brooks Notar	
My commission expires <u>August 10, 2023</u>	Kristen Brooks Northeast Natural Energy LLC 48 Donley St., Suite 601 09/24/202 1/V 26501 09/24/202 1/V 26501

### Northeast Natural Energy LLC

Proposed Revegetation Tre	atment: Acres Distu	rbed 28	8.9		_ Prevegetat	ion pH TBD 5-7	
Lime 2	Tons/acre or t	to correc	ct to pH _7				
Fertilizer type _19	-19-19						
Fertilizer amount_	300		lbs/acre				
Mulch 2			_Tons/acre				
			<u>Seed Mixtur</u>	<u>es</u>			
Т	Semporary				P	ermanent	
Seed Type	lbs/acre				Seed Type	lbs/acre	;
Orchard Grass	46		Or	charc	Grass	46	
Red Clover	8		Re	d Clo	ver	8	
Perennial Rye	16		Pe	rennia	al Rye	16	
Timothy 15	Annual Rye	15	Tim	othy	15	Annual Rye	15

Attach:

Maps(s) of road, location, pit and proposed area for land application (unless engineered plans including this info have been provided). If water from the pit will be land applied, include dimensions (L x W x D) of the pit, and dimensions (L x W), and area in acreage, of the land application area.

Photocopied section of involved 7.5' topographic sheet.

Plan Approved by: Dyan Hern	
Comments:	
	RECEIVED
	Office of Oil and Gas AU <b>G 16</b> 2021
Title: $\underline{Thepecker}$ Date: $\underline{8-(1-2)}$ Field Reviewed? (X)Yes ()No	WV Department of Environmental Protection



## Attachment A to WW-9

Northeast Natural Energy LLC ("NNE") plans to utilize a closed loop process for its drilling of the McClellan 1H well. Return flow from the well will be separated into its liquid and solid form. Liquids will be held in steel tanks and reused in the drilling and completion process or disposed of at an approved facility listed below. Solids removed from the stream will be diverted to steel half-round tanks where they will be solidified on site and taken to disposal as they are accumulated.

The Drill Cuttings will be taken to disposal at one or more of the following disposal/approved waste facilities, unless listed facilities are no longer approved to accept waste at time of disposal:

- Westmoreland Landfill (Tervita) Belle Vernon, PA (Permit # 100277)
- Meadowfill Landfill (Waste Management) Bridgeport, WV (Permit # SWF 103298)
- Max Environmental Yukon, PA (PAD004835146 and 301071)
- Max Environmental Bulger, PA (PAD059087072 and 301359)
- Chestnut Valley Landfill (Advanced Disposal) Export, PA (Permit # 101421)

NNE plans to reuse and recycle all flowback fluid and/or reach out to other operators in the area who may be able to reuse and recycle such fluid. However, in the event that reuse is not obtainable the fluid will be disposed of at one, or multiple, of the following disposal/approved waste facilities unless listed facilities are no longer approved to accept waste at time of disposal:

- Fairmont Brine Processing (WV NPDES #0116408)
- Green Hunter M. E. Elder 1 Disposal Well (Permit # 47-085-05151)
- Green Hunter Mason 1 Disposal Well (Permit #47-085-09721)
- Green Hunter Warren Disposal Well (Permit #34-121-2-3995)
- Green Hunter Travis Unit Disposal Well (Permit #34-121-2-4086)
- Viking Energy Corporation 20320 Disposal Well (Permit#47-039-02210)
- Ohio Oil Gathering Killbuck Disposal Well (Permit #34-075-24527)
- Ohio Oil Gathering Moran Disposal Well (Permit #34-089-24792)
- Ohio Oil Gathering Bells Run Disposal Well (Permit #34-167-29395)
- Ohio Oil Gathering Long Run Disposal Well (Permit #34-167-29658)
- Ohio Oil Gathering Newell Run Disposal Well (Permit #34-167-29685)
- Appalachian Oil Purchaser Greens Run Disposal Well (Permit #2D0732540)
- Appalachian Oil Purchaser BW#4 Disposal Well (Permit # 2D0732523)

RECEIVED Office of Oil and Gas

AUG 16 2021

WV Department of Environmental Protection

### Northeast Natural Energy LLC Mine Contingency Plan



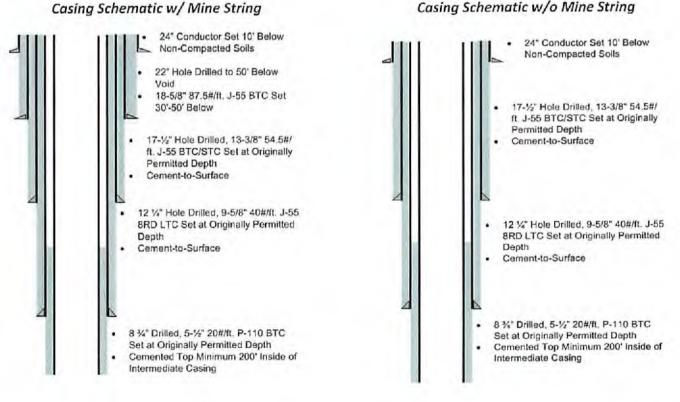
On all wells drilled, Northeast Natural Energy LLC ("NNE") has contingency strategies in place should an unanticipated void or mine be encountered while drilling the surface section of the well. If encountered, any accumulated gases will be diverted a safe distance away from the drilling operations through the blooey line and/or flare.

All casings programs submitted to the state incorporate the use of a 24" conductor over the previously used 20" that has long been the industry standard for a typical Marcellus design. The use of 24" conductor casing allows the use of a 22" bit to ream the surface hole, and drill 50' below the void to run a string of 18-5/8" 87.50#/ft J-55 through the section when needed.

The 18-5/8" would be set 30-50' below the void with cement baskets placed directly above and below. The section of pipe below the void would be cemented using the balance method with 100% excess. The section above the void would be cemented separately by using remedial top fill techniques and 30% excess.

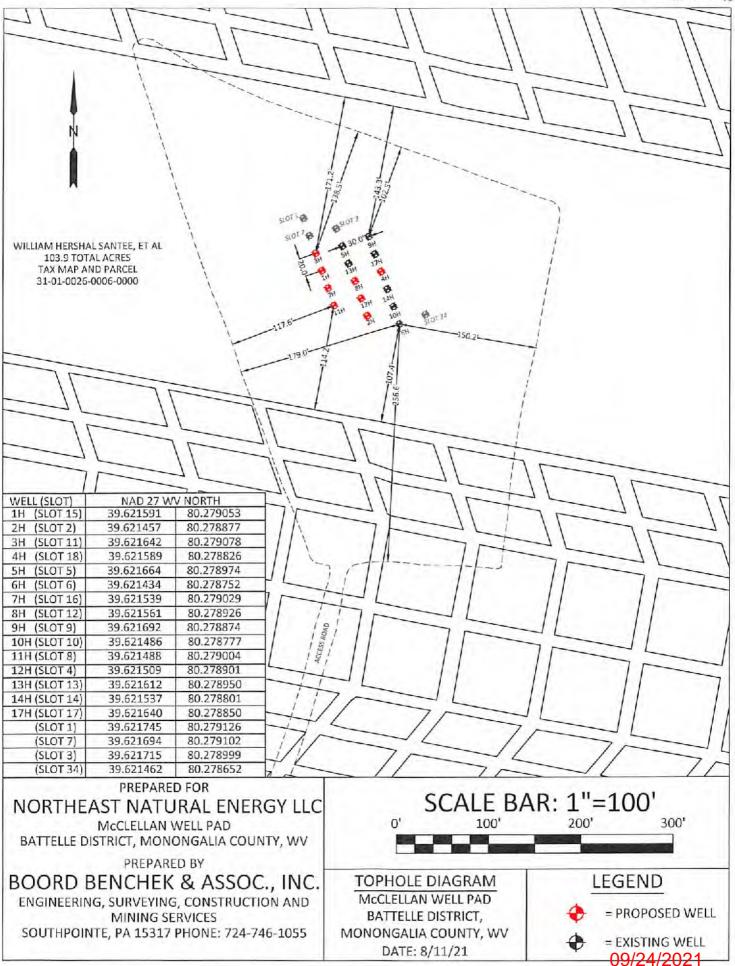
With the use of these string sizes and techniques, the surface and intermediate strings do not need to be altered. After a proper WOC time, the surface section of the well would continue to be drilled with a 17-1/2" bit and the 13-3/8" 54.50#/ft freshwater casing would be set at the originally permitted depth.

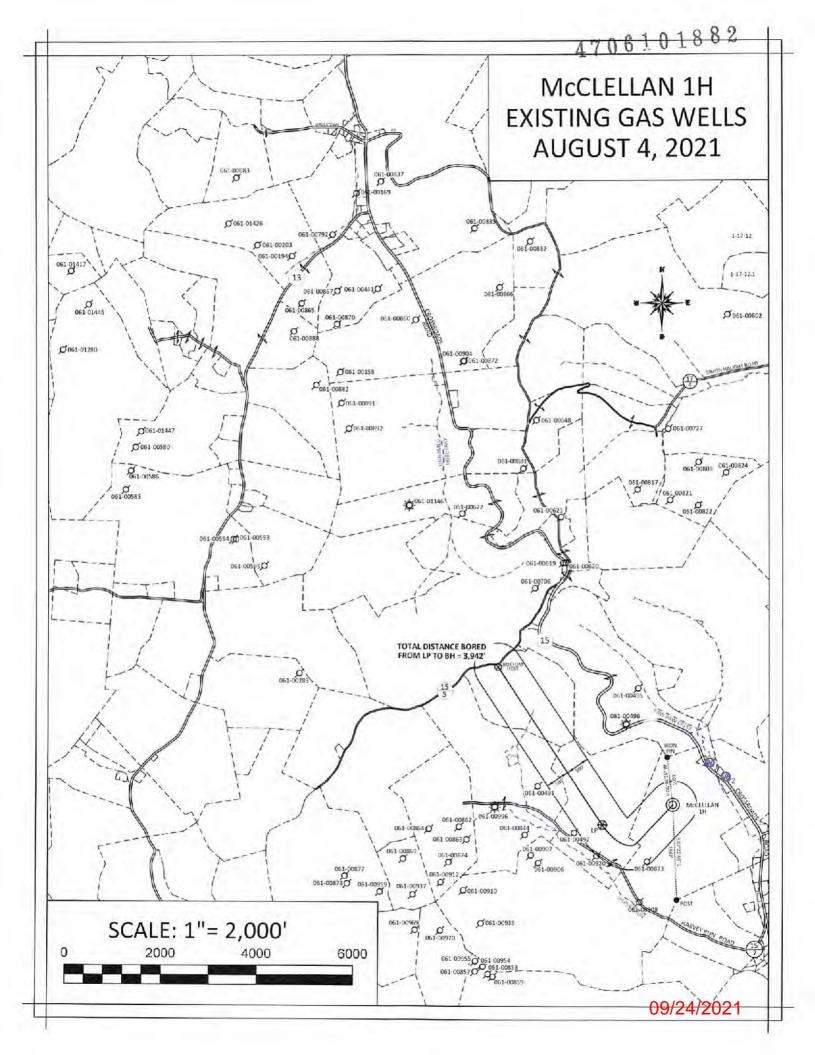
\*The diagram below visually shows the alternative casing plan should an unanticipated void be encountered.



#### Casing Schematic w/o Mine String

11/11 - IC





## McClellan 1H Area of Review

API Number	Well Name	Well Number	Operator	Latitude (NAD 27)	Longitude (NAD 27)	TMP	TVD	Comments
061-00873	Dessie Greene	NA	Consolidation Coal Co.	39.618411	-80.280736	1-26-7	NA	Plugged 9/19/1988



Dugar Huin 8-11-21

# McClellan 1H

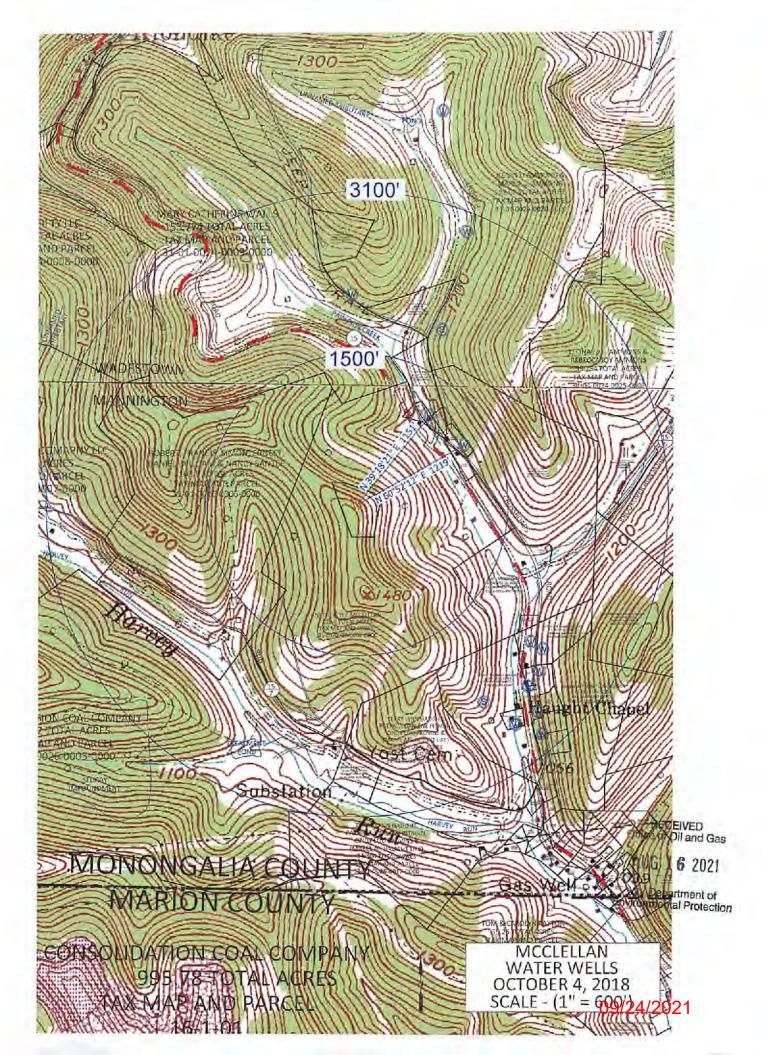
# Site Safety Plan

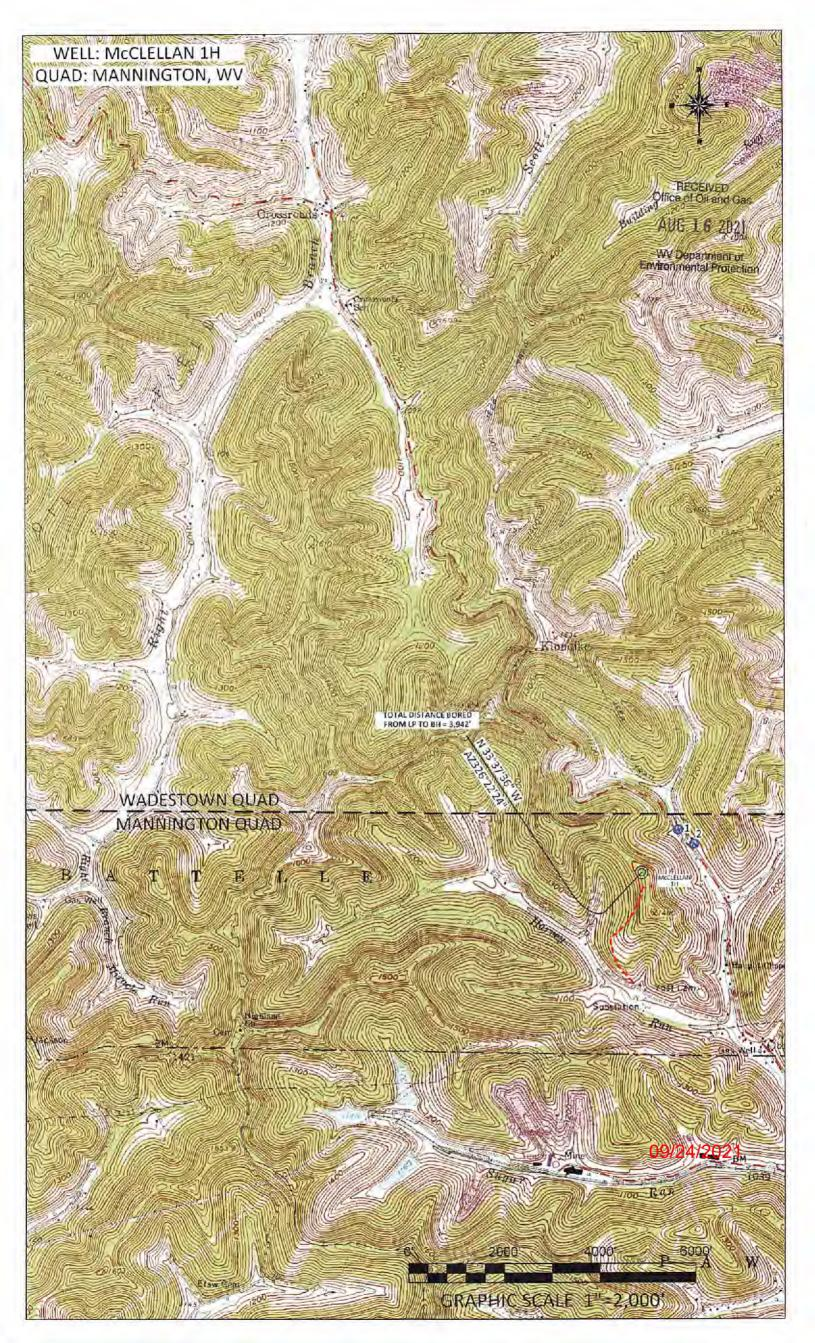
August 2021

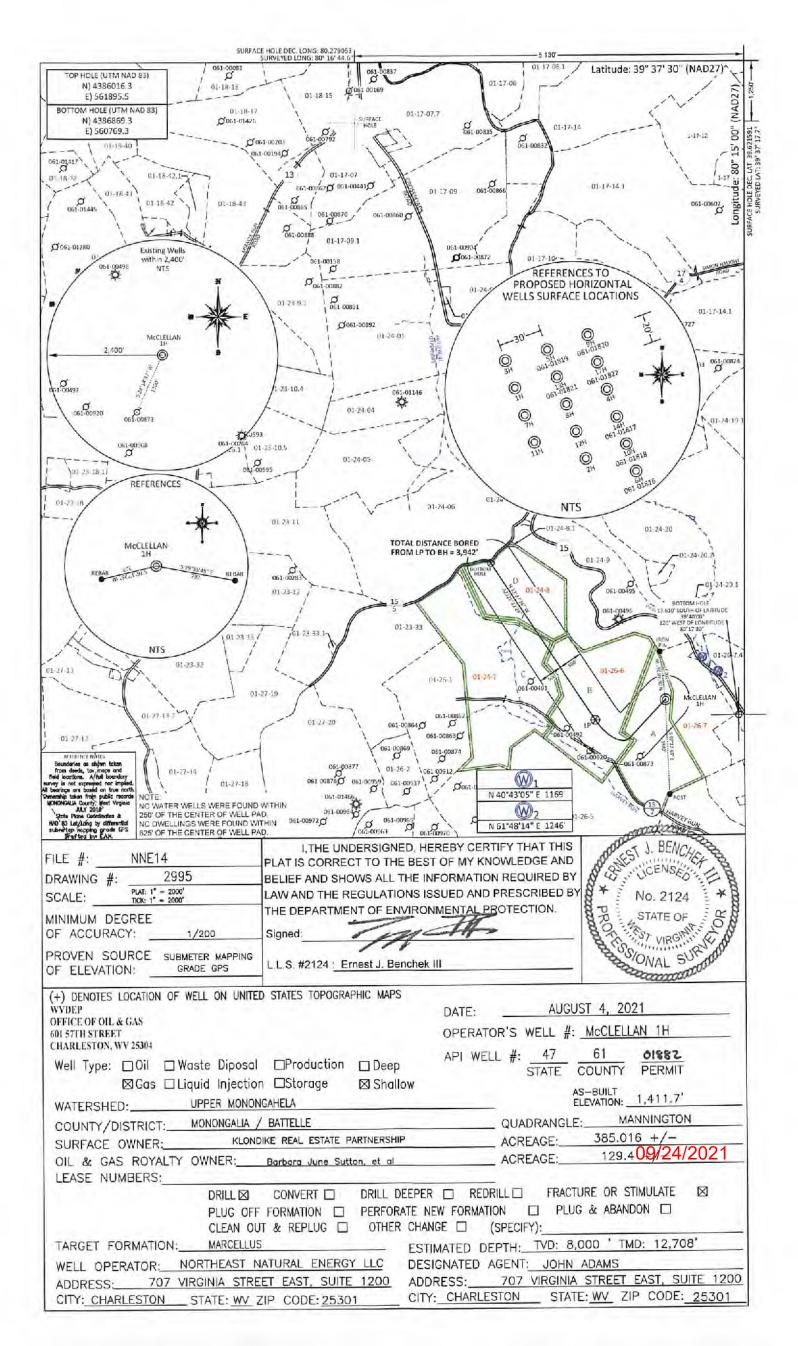
RECEIVED Office of Oil and Gas

AUG 16 2021

WV Department of Environmental Protection



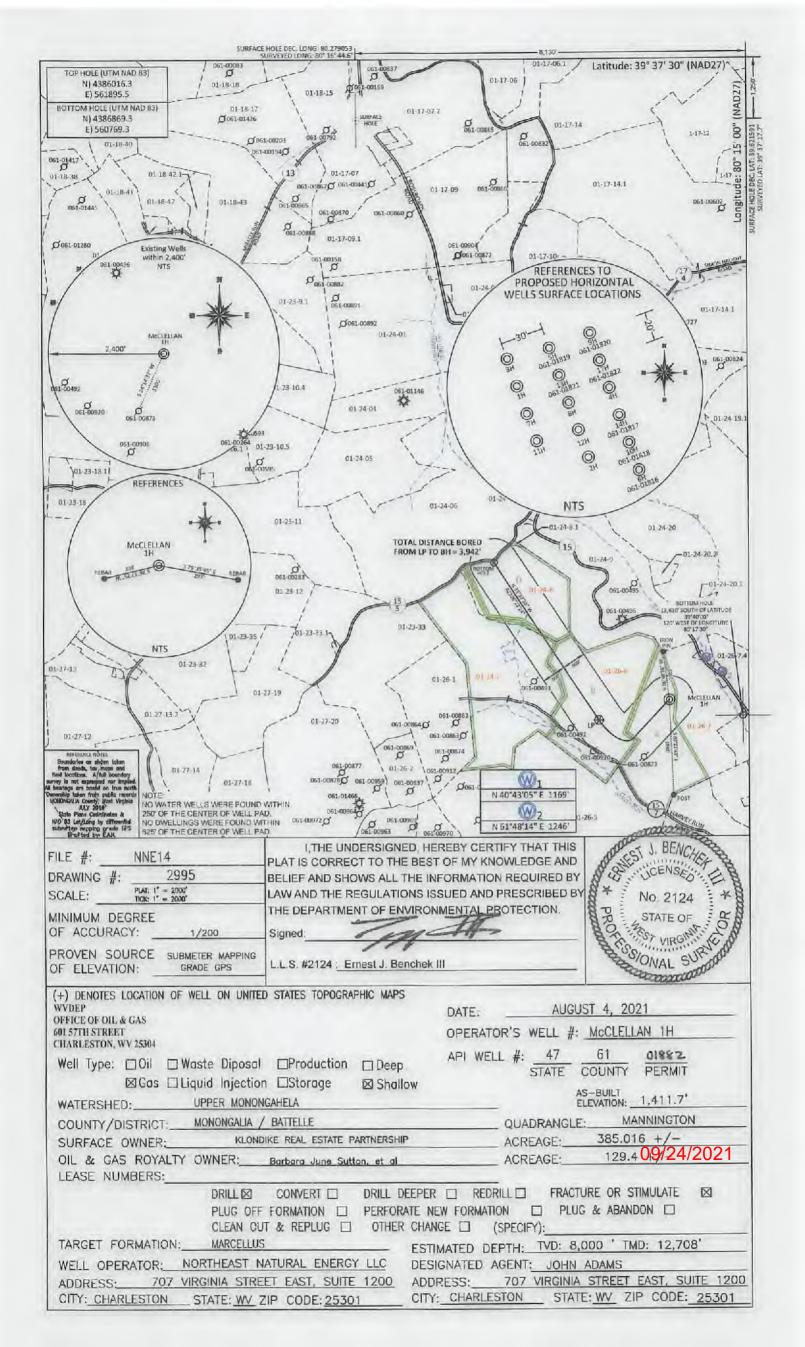




	PROPERTY OWNER INDEX
1-26-7	KLONDIKE REAL ESTATE PARTNERSHIP
1-26-6	ROBERT G SANTEE ESTATE
1-24-7	CNX LAND LLC
1-24-8	NIFTY-FIFTY LLC

	LEASE INDEX
A	WV-061-004172-011
В	WV-061-004173-066
С	WV-061-004002-005
D	WV-061-004287-038

FILE #:NEE14	DATE:AUGUST 4, 2021
DRAWING #:2995	OPERATOR'S WELL #: McCLELLAN 1H
SCALE:N/A	API WELL #: 47 61 01822 STATE COUNTY PERMIT



	PROPERTY OWNER INDEX
1-26-7	KLONDIKE REAL ESTATE PARTNERSHIP
1-26-6	ROBERT G SANTEE ESTATE
1-24-7	CNX LAND LLC
1-24-8	NIFTY-FIFTY LLC

	LEASE INDEX	
A	WV-061-004172-011	V
В	WV-061-004173-066	1
С	WV-061-004002-005	1
D	WV-061-004287-038	

FILE #:NEE14	DATE: AUGUST 4, 2021
DRAWING #:2995	OPERATOR'S WELL #: McCLELLAN 1H
SCALE:N/A	API WELL #: 47 61 01882 STATE COUNTY PERMIT

WW-6A1 (5/13) Operator's Well No. McClellan 1H

#### INFORMATION SUPPLIED UNDER WEST VIRGINIA CODE Chapter 22, Article 6A, Section 5(a)(5) IN LIEU OF FILING LEASE(S) AND OTHER CONTINUING CONTRACT(S)

Under the oath required to make the verification on page 1 of this Notice and Application, I depose and say that I am the person who signed the Notice and Application for the Applicant, and that –

- (1) the tract of land is the same tract described in this Application, partly or wholly depicted in the accompanying plat, and described in the Construction and Reclamation Plan;
- (2) the parties and recordation data (if recorded) for lease(s) or other continuing contract(s) by which the Applicant claims the right to extract, produce or market the oil or gas are as follows:

Lease Name or Number Grantor, Lessor, etc. Grantee, Lessee, etc. Royalty Book/Page

See Attached

RECEIVED Office of Oil and Gas

AUG 16 2021

#### Acknowledgement of Possible Permitting/Approval In Addition to the Office of Oil and Gas

WV Department of Environmental Protection

The permit applicant for the proposed well work addressed in this application hereby acknowledges the possibility of the need for permits and/or approvals from local, state, or federal entities in addition to the DEP, Office of Oil and Gas, including but not limited to the following:

- WV Division of Water and Waste Management
- WV Division of Natural Resources WV Division of Highways
- U.S. Army Corps of Engineers
- U.S. Fish and Wildlife Service
- County Floodplain Coordinator

The applicant further acknowledges that any Office of Oil and Gas permit in no way overrides, replaces, or nullifies the need for other permits/approvals that may be necessary and further affirms that all needed permits/approvals should be acquired from the appropriate authority before the affected activity is initiated.

Well Operator:	Northeast Natural Energy
By:	Hollie Medley Holli Mech
lts:	Regulatory Manager

Page 1 of 5

WW-6A1

Operators Well No.ERP 1H

Tract	Lease Number	Grantor, Lessor, etc.	Grantee, Lessee, etc.	Royalty	Book	Page
Α	WV-061-004172-011	Jerry D. Atwood	Northeast Natural Energy, LLC	12.5% Royalty or More	1558	137
	WV-061-004172-054	Linda Austin	Northeast Natural Energy, LLC	12.5% Royalty or More	1578	385
	WV-061-004172-068	Larry Shaun Barr	Northeast Natural Energy, LLC	12.5% Royalty or More	1581	297
	WV-061-004172-055	Michael P. Barr	Northeast Natural Energy, LLC	12.5% Royalty or More	1578	387
	WV-061-004172-061	Patrick Collin Barr	Northeast Natural Energy, LLC	12.5% Royalty or More	1579	232
	WV-061-004172-021	Danielle Sutton Blalock	Northeast Natural Energy, LLC	12.5% Royalty or More	1570	350
	WV-061-004172-028	Claudia Brown	Northeast Natural Energy, LLC	12.5% Royalty or More	1573	5
	WV-061-004172-092	Deena Brown	Northeast Natural Energy, LLC	12.5% Royalty or More	1590	331
	WV-061-004172-015	Gerold L Brown	Northeast Natural Energy, LLC	12.5% Royalty or More	1565	727
	WV-061-004172-099	Douglas E. Browning	Northeast Natural Energy, LLC	12.5% Royalty or More	1592	617
	WV 061-004172-004	Peggy Lee Burchett	Northeast Natural Energy, LLC	12.5% Royalty or More	1566	353
	WV-061-004172-013	Eleanor Carroll	Northeast Natural Energy, U.C.	12.5% Royalty or More	1565	734
	WV-061-004172-050	Lisa Deanne Picon Carroll	Northeast Natural Energy, LLC	12.5% Royalty or More	1579	229
	WV-061-004172-104	Erin Chacon	Northeast Natural Energy, LLC	12.5% Royalty or More	1595	421
	WV-061-004172-014	Patricia S. Ehristian	Northeast Natural Energy, LLC	12.5% Royalty or More	1955	729
- 1	WV-051-004172-094	Robin Cornett	Northeast Natural Energy, LLC	12.5% Royalty or More	1591	158
	WV-051-004172-051	Becki Leanne Picon Deskin	Northeast Natural Energy, UC	12.5% Royalty or More	1585	266
	WV-061-004172-039	Rodana A. Duniee	Northeast Natural Energy, LLC	12.5% Royalty or More	1655	485
	WV-051-004172-057	Debra C. Edwards	Northeast Natural Energy, LLC	12.5% Royalty or More	1550	574
	WV-051-004172-103	Mane Chacon Evanoft	Northeast Natural Energy, LLC	12.5% Royalty or More	1595	263
		John Fincke		12.5% Royalty or More		315
	WV-061-004172-072 WV-051-004172-055	Unda Sharene Picon Frankford	Northeast Natural Energy, LLC Northeast Natural Energy, LLC	12.5% Royalty of More	1581 1580	46
		Corales Garrett				
	WV-051-004172-036		Northeast Natural Energy, ILC	12.5% Royalty or More	1654	315
	WV-051-004172-023	Robert Alan Garrett	Northeast Natural Energy, LLC	12.5% Royalty or More	1570	355
	WV-061-004172-040	Ruthann Garrett	Northeast Natural Energy, LLC	12.5% Royalty or More	1655	487
	WV-051-004172-034	William David Garrett	Northeast Natural Energy, LLC	12,5% Royalty or More	1655	483
	WV-061-004172-100	Avis Anita Adkins	Northeast Natural Energy, LLC	12.5% Royalty or More	1593	672
	WV-051-004172-046	Sharon K. Gustina	Northeast Natural Energy, LLC	12,5% Royalty or More	1655	493
	WV-C61-004172-108	lames Hawk	Northeast Natural Energy, LLC	12.5% Royalty or More	1658	668
	WV-061-00/172-095	Kevin Hawk	Northeast Natural Energy, LLC	12.5% Royalty or Mare	1598	375
	WV-061-004172-105	Billie J. Hawk	Northeast Natural Energy, LLC	12.5% Royalty or More	1600	75
	WV-061-004172-098	Steven Hawk	Northeast Natural Energy, LLC	12.5% Royalty or More	1592	615
-	WV-061-004172-031	Donra Jean Kelley	Northeast Natural Energy, LLC	12.5% Royalty or More	1655	508
	WV-061-004172-031	JoAnn McClelland	Northeast Natural Energy, LLC	12,5% Royalty or More	1655	512
	WV 061-004172-031	Jerry Lee Johnson	Northeast Natural Energy, LLC	12.5% Royalty or More	1655	514
	WV-061-004172-031	James A. Johnson	Northeast Natural Energy, LLC	12.5% Royalty or More	1655	510
	WV-061-004172-035	Donna M. Engle Kelley	Northeast Natural Energy, LLC	12.5% Royalty or More	1575	290
	WV-061-004172-087	Kelly Kaeck	Northeast Natural Energy, LLC	12,5% Royalty or More	1589	230
	WV-061-004172-032	Patti L. Leasure	Northeast Natural Energy, LLC	12.5% Royalty or More	1635	479
	WV-061-004172-066	Cindy Russell Lee	Northeast Natural Energy, LLC	12.5% Royalty or More	1565	357
	WV-D61-004172-D30	Cynthia Kay Leininger	Northeast Natural Energy, LLC	12.5% Boyalty or More	1654	313
	WV-061-00-1172-008	Tamaree Beatrice Littlefiald	Northeast Natural Energy, LLC	12.5% Royalty or More	1565	375
	WV-061-004172-043	Connie Louthen	Northeast Natural Energy, LLC	12.5% Royalty or More	1655	489
	WV-061-004172-044	William Loathen Jr.	Northeast Natural Energy, LLC	12.5% Royalty or More	1655	491
	WV-061-004172-022	AMP IV, LP (Eric Carl Malmgren)	Northeast Natural Energy, LLC	12,5% Royalty or More	1570	352
	WV-061-004172-056	Joyce L. Barr Masser	Northeast Natural Energy, LLC	12.5% Royalty or More	1578	389
	WV-061-004172-007	Karen A. Palencar	Northeast Natural Energy, LLC	12.5% Royalty or More	1566	381
	WV-061-004172-059	Paula Louise Picon	Northeast Natural Energy, LLC	12.5% Royalty or More	1579	227
	WV-061-004172-018	Karen Anita Powers	Northeast Natural Energy, LLC	12.5% Royalty or More	1567	499
	WV-051-004172-052	Frances C. Richie	Northeast Natural Energy, LLC	12.5% Royalty or More	1578	375
	W/V-061-004172-005	David Manold Russell	Northeast Natural Energy, LLC	12.5% Royalty or More	1566	355
	WV-061-004172-009	fris J. Russell	Northeast Natural Energy, LLC	12.5% Royalty or More	1566	385
	WV-061-004172-016	Paulette A, Sawyel	Northeast Natural Energy, LLC	12 5% Royalty or More	1567	495
	WV-061-004172-035	Todd E. Long	Northeast Natural Energy, LLC	12.5% Royalty or More	1587	288
	WV-051-004172-033	Barbara Stover	Northeast Natural Energy, LLC	12.5% Royalty or More	1575	286
	W/V-061-004172-001	AMP IV, LP (Barbara June Sutton)	Northeast Natural Energy, LLC	12.5% Royalty or More	1560	223
	WV-061-004172-019	David Sutton	Northeast Natural Energy, LLC	12,5% Royalty or More	1570	346
	WV-061-004172-020	Douglas Donald Sutton	Northeast Natural Energy, LLC	12.5% Royalty or More	1570	348
	WV-051-004172-002	AMP IV, LP (Douglas B. Sutton)	Northeast Natural Energy, LLC	12 5% Royalty or More	1560	235
	WV-051-004172-051	Judy Sutton	Northeast Natural Energy, LLC	12.5% Royalty or More	1578	373
	WV-051-004172-003	AMP IV, LP (Stephen R. Sutton)	Northeast Natural Energy, LLC	12.5% Royalty or More	1560	237
	WV-051-004172-002	Babara Uhrig	Northeast Natural Energy, LLC	12.5% Royalty or More	1581	317
	WV-051-004172-012	Darlene W. Vornis	Northeast Natural Energy, LC	12.5% Royalty or More	1565	735
	WV-051-004172-083	Jeremy Blake Watson	Northeast Natural Energy, LLC	12.536 Royalty or More	1586	540
	WV-051-004172-102	Kevin Paul Watson	Northeast Natural Energy, LLC	12.5% Boyalty or More	1593	675
	WV-051-004172-102	Nevri radi wabun	wortheast Natural Energy, LLC	12.5% BOyalty of WIDE	1595	672

Webb         Number Status to Note:         Number Status to Note:         121         210 Network to Note         121         121 Network to Note			Grantor, Lessor, etc.	Grantee, Lessee, etc.	Royalty	Book	Paj
WYCSS 20172-00         Same Mail         Same Mange Targer, 17:         Same		WV-051-004172-010					1
WY995-00000000000000000000000000000000000		and the second se			and the second se		1
NV050-8071/901NV050-8071/901NV050-8071/901N01901 <td></td> <td></td> <td>Thomas Winland</td> <td></td> <td></td> <td></td> <td>1</td>			Thomas Winland				1
Model         Model <th< td=""><td></td><td>WV-051-004172-071</td><td>William B. Winland</td><td>Northeast Natural Energy, LLC</td><td>the second s</td><td></td><td>3</td></th<>		WV-051-004172-071	William B. Winland	Northeast Natural Energy, LLC	the second s		3
00060200378         Pails Rules         Northers Rules Rules Rules (Sec.)         Distribution         Distribution <thdistribution< th=""> <thdistribution< th=""></thdistribution<></thdistribution<>		WV-051-004172-082	Katle Yaraborough	Northeast Natural Energy, LLC	12.5% Royalty or More		2
Webster         Webster         Bandler Marin         Marines	В				12.5% Royalty or More	1607	5
W000.001.001.001         contrast theor hours         contrast theor hours         1001 <th< td=""><td></td><td></td><td></td><td></td><td></td><td></td><td>5</td></th<>							5
9000_0001300         Verball         1205         1205         1205           9000_0001300         Verball         1205         1205         1205           9000_0001300         Verball         Damina Mark Monkadama         1206         1206           9000_0001300         Verball         Damina Mark Monkadama         1206         1206           9000_0001300         Verball         Damina Mark Monkadama         1206         1206           9000_0001300         Verball         Verball         1206         1206         1206           9000_0001300         Verball         Verball         1206         1206         1206           9000_00013000         Verball         1206         1206         1206         1206         1206         1206         1206         1206         1206         1206         1206         1206         1206         1206         1206         1206         1206         1206							5
special column of the residue of the special column of the specia							3
W203.0317.30         Option Vision MAD         Springer Money         1941           W204.03017.30         Decision Vision MAD         Springer Money         1941           W204.03017.31         Annual Macon State         Springer Money         1941           W204.03017.31         Annual Macon State         Springer Money         1941           W204.03017.31         Marcin Macon State         Springer Money         1941           W204.03017.31         Marcin Macon State         Springer Money         1951           W204.03017.33         Marcin Macon State         Springer Money         1955           W204.03017.30         Marcin Macon State         Springer Money         1956           W204.03017.30         Marcin Macon State         1956         1957           W204.03017.31         Marcin Macon Marcin         1957         1957           W204.03017.33         Marcin Macon Marcin         1957         1957           W204.03017.34         Marcin Macon Marcin         1957         19							7
WV03.0017.00         Proclaw Yuser M bight         Synthesis Mark Status A Eurog, LLC         25.00 Monity Avenue, LLC         25.00 Monity					the second se		3
WV03-0017.370         Uprain Lisoure (jprin         Stripting (jpring)         Stripting							3
WV060-00112-07         Act Tables Tables         Non-energy         1.551           WV060-00117-26         Morthes Tables Tables         Non-energy         1.551           WV060-00117-26         Morthes Tables Tables         Non-energy         1.551							3
vvvd.G.S.2017.278         Myde Bant Spede         1205 Roykey or More         1205 Roykey or More         1205 Roykey or More         1206 Roykey or More         1207 Roykey or More		the second se					3
		and the second se					1
VV-06.2007.294         Dirak Lexitale         Dirak			Marianne Lee Keys				3
UV000.5001/2000         Ux Adams tensharm         10:06           UV000.5001/2000         Ummar Tark leining         12:55 Regulty, or Marc         15:55           UV000.5001/2000         Ummar Tark leining         12:55 Regulty, or Marc         15:55           UV000.5001/2000         Ummar Tark leining         12:55 Regulty, or Marc         15:55           UV000.5001/2000         Binding future         12:55 Regulty, or Marc         15:55           UV000.5001/2000         Binding future         12:55 Regulty, or Marc         15:55           UV000.5001/2000         Binding future         12:55 Regulty, or Marc         16:55           UV000.5001/2000         General Marcula future, UL         12:55 Regulty, or Marc         16:55           UV000.5001/2000         General Marcula future, UL         12:55 Regulty, or Marc         16:56           UV000.5001/2000         General Marcula future, UL         12:55 Regulty, or Marc         16:56           UV000.5001/2000         General Marcula future, UL         12:55 Regulty, or Marc         16:56           UV000.5001/2000         General Marcula future, UL         12:55 Regulty, or Marc         16:56           UV000.5001/2000         General Marcula future, UL         12:58 Regulty, or Marc         16:56           UV000.5001/2000         General Marcula future, UL		WV-061-004173-034	Coral A. Lewitzke	Northeast Natural Energy, LLC	the second se		7
WO3D-SDL/2003         Marbar Sale Manufactory         List Standbarg without         List Standbarg without         List Sale Sale Manufactory         List Sale Manufactory		WV-061-004173-014	Michael L. Lewitzke		12.5% Royalty or More	1574	3
Wv.04.00150.002         Intert premi kinner         Northwart Navourd Leropt, U.C.         13.55 korphy w Mora         1564           Wv.06 100177.503         Northwart Navourd Leropt, U.C.         13.55 korphy w Mora         1564           Wv.06 100177.503         Northwart Navourd Leropt, U.C.         13.55 korphy w Mora         1565           Wv.06 100177.503         Northwart Navourd Leropt, U.C.         13.55 korphy w Mora         1567           Wv.06 100177.503         Northwart Navourd Leropt, U.C.         13.55 korphy w Mora         13.55 k		the second design of the local design of the local second design of the loc				1636	7
Wood-00179-000         Jacob Rays Server, March Alexan Kurlan         Nechtwast Naunal Energi, LC         12.055 (sprilly or More         12.045           Woods 00178.000         Kohrid, Amerik Kurlan         Nechtwast Naunal Energi, LC         12.055 (sprilly or More         12.07           Woods 00178.000         Kohrid, Maren Kurlan         Nechtwast Naunal Energi, LC         12.055 (sprilly or More         12.07           Woods 00178.000         Jarren Kay Moret         Moret Marual Energi, LC         12.055 (sprilly or More         16.07           Woods 00179.000         Jarren Kay Moret         Moret Marual Energi, LC         12.055 (sprilly or More         16.05           Woods 00179.000         Jarren Kay Moret         Nechtwast Naunal Energi, LC         12.055 (sprilly or More         16.06           Woods 00179.000         Konteenin J. Maruk Onerwing         Nechtwast Naunal Energi, LC         12.055 (sprilly or More         16.06           Woods 00179.000         Konteenin J. Maruk Onerwing         Nochtwast Naunal Energi, LC         12.055 (sprilly or More         16.06           Woods 00179.000         Konteenin J. Maruk Onerwing         Nochtwast Naunal Energi, LC         12.055 (sprilly or More         16.06           Woods 00179.000         Konteenin J. Maruk Onerwing         Nochtwast Naunal Energi, LC         12.055 (sprilly or More         16.06           Woods		the second se				1635	75
W Ved COLT2P-00         Norma Num Finng, LLC         15 % Engling vertice         156 m           W Ved COLT2P-01         Kenn Kanner Mallme         Norma Num Bing, LLC         155 K Engling vertice         156 m           W Ved COLT2P-015         Kenn Kanner Mallme         Norma Num Bing, LLC         155 K Engling vertice         156 m           W Ved COLT2P-015         Kenn Kanner Mallme         Norma Num Bing, LLC         125 K Engling vertice         156 m           W Ved COLT2P-015         Herry Let Hanny         156 K Engling vertice         156 m         156 m           W Ved COLT2P-017         Herry Let Hanny         156 K Engling vertice         156 m         156 m           W Ved COLT2P-017         Herry Let Hanny         156 K Engling vertice         156 m         156 m           W Ved COLT2P-017         Herry Let Hanny         156 K Engling vertice         156 m         156 m           W Ved COLT2P-017         Herry Let Hanny         156 K Engling vertice         156 m         156 m           W Ved COLT2P-017         Dendit Intervity         156 K Engling vertice         156 m         156 m           W Ved COLT2P-020         Dendit Intervity         156 K Engling vertice         156 m         156 m           W Ved COLT2P-020         Dendit Intervity         156 K Engling vertice         156		I server to be the server when the server and the server server and the server s			the second	1565	20
WV-961_001279-005         SobyLumpt's beers         1327           WV-961_001279-005         Kenn kay, Wight's         1326         1326           WV-961_001279-005         Kenn kay, Wight's         1326         1326           WV-961_001279-005         Kenn kay, Wight's         1826         1326           WV-961_001279-015         Refman Matural Intergy, LLC         1256 Royly or Mare         1886           WV-961_001279-015         Refman Matural Intergy, LLC         1256 Royly or Mare         1886           WV-961_001279-015         Refman Matural Intergy, LLC         1256 Royly or Mare         1886           WV-961_001279-015         Refman Matural Intergy, LLC         1256 Royly or Mare         1886           WV-961_001279-015         Kara I. Matural         Northers I. Matural Intergy, LLC         1256 Royly or Mare         1866           WV-961_001279-015         Kara I. Matural         Northers I. Matural Intergy, LLC         1256 Royly or Mare         1867           WV-961_001279-015         Kara I. Matural         Northers I. Matural Intergy, LLC         1256 Royly or Mare         1867           WV-961_001279-015         Kara I. Matural         Northers I. Matural Intergy, LLC         1256 Royly or Mare         1867           WV-961_001279-015         Kara Mara         Northers I. Matural Intergy, LLC			and the second				B
W-081-0017/3-34.0         Versit Name Bergin, UC         12.55 Registry of Moor         5.057           W-081-0017/3-050         Versit Name Bergin, UC         12.55 Registry of Moor         5.057           W-081-0017/3-361         Versit Name         12.55 Registry of Moor         1655           W-081-0017/3-361         Versit Name         12.55 Registry of Moor         1655           W-081-0017/3-311         Advis Dormer         Registry of Moor         1665           W-081-0017/3-316         Advis Dormer         Registry of Moor         1666           W-081-0017/3-316         Advis Dormer         Registry of Moor         1666           W-081-0017/3-326         Densiti I Intervy         1666         1666           W-081-0017/3-268         Densiti I Intervy         1666         12.265 Registry of Moor         1878           W-081-0017/3-268         Densiti I Intervy         12.055 Registry of Moor         1878         12.055 Registry of Moor         1878           W-081-0017/3-268         Densiti I Intervy         12.055 Registry of Moor         1878         12.055 Registry of Moor         1878           W-081-0017/2-268         Versiti I Advistry Moor         12.055 Registry of Moor         1881         12.055 Registry of Moor         1881           W-081-0017/2-261         Versiti I Intervy<							7
W-061-00237-900         Area Kay Watter         2055 Regulty or Morae         2055           W-061-00237-900         Area Kay Watter         2055 Regulty or Morae         2055           W-061-00237-900         Regult regult Kay         2055 Regulty or Morae         2656           W-061-00237-910         Regult regult Kay         2055 Regulty or Morae         2658           W-061-00237-9216         Arky Jo Chrewe         Northiast Kaunal Ferrey, LLC         2255 Regult or Morae         1648           W-061-00237-9205         Arky Jo Chrewe         Northiast Kaunal Ferrey, LLC         2256 Regult or Morae         1649           W-061-00237-9205         Arky Jo Chrewe         1649         1649         1649           W-061-00237-9205         Arky Jo Chrewe         1649         1649         1649           W-061-00237-9205         Donaidi Linexy         1649         1649         1649         1649           W-061-00237-9217         Jeins Kaunal Ferrey, LLC         1236 Regult or Morae         1569         1649           W-061-00237-9217         Jeins Kaunal Ferrey, LLC         1236 Regult or Morae         1569           W-061-00237-9217         Jeins Kaunal Ferrey, LLC         1236 Regult or Morae         1569           W-061-00237-9217         Jeins Kaunal Ferrey, LLC         1236 Regult or		the second se					70
W. Voci 100273-007         Perty Let Bavery         1966           W. Voci 100273-101         Patty I Servey         1966           W. Vol 100273-201         Patty I Servey         1059           W. Vol 100273-213         Patty I Servey         1059           W. Vol 100273-214         Patty I Servey         1059           W. Vol 100273-215         Nord 1013 TALMUE Terry, ILC         1258 Norphy error Mode         1059           W. Vol 100273-227         Kares A. Lubby         Nord 1013 TALMUE Terry, ILC         1258 Norphy error Mode         1059           W. Vol 100273-227         Kares A. Lubby         Nord 1012 TALMUE Terry, ILC         1258 Norphy error Mode         1059           W. Vol 100273-200         Barrolf M. Harvey         Nord 1017 Servey for Mode         1059           W. Vol 1002773-200         Barrolf M. Harvey         1059         1059           W. Vol 1002773-200         Barrolf M. Harvey         1058         1059           W. Vol 1002773-200         Barrolf M. Harvey         1059         1059           W. Vol 1002773-200         Barrolf M. Harvey         1059         1059           W. Vol 1002773-200         Barrolf M. Harvey         1059         1059           W. Vol 1002773-200         Barrolf M. Marvey         1050         1050     <		and the second se		the second s			54
WV 045 00217-318         Robert boots harvay         1688           WV 045 00217-318         Anky Jo Cherwy         Northwast Natural Integry, LLC         12.5% Royally or Mode         1648           WV 045 00217-3264         Kindbarty J, Hukerson         Northwast Natural Integry, LLC         12.5% Royally or Mode         1649           WV 045 00217-264         Kindbarty J, Hukerson         Northwast Natural Integry, LLC         12.5% Royally or Mode         1597           WV 045 00217-266         Garant M, Hansvy         Northwast Natural Integry, LLC         12.5% Royally or Mode         1588           WV 045 00217-268         Bared J, Hansvy         Northwast Natural Integry, LLC         12.5% Royally or Mode         1588           WV 045 00217-3617         Leinia Status Office         Leinia Status Office         12.5% Royally or Mode         1588           WV 045 00217-3617         Leinia Status Office         Leinia Status Office         12.5% Royally or Mode         1588           WV 045 00217-3617         Leinia Status Office         Linia Status Office         12.5% Royally or Mode         1581           WV 045 00217-3617         Linia Status Office         Linia Status Office         12.5% Royally or Mode         1582           WV 045 00217-3617         Linia Status Office         Linia Status Office         12.5% Royally or Mode         1583							7
WV 041.00179_111         Putty JU Omme         1205 Rings by reform         1666           WV 041.00179_127         Kinsch J, Juberson         Northest Mauril Tengs, LC         12.55 Rings by reform         1646           WV 045.00173_07.00         Kinsch J, Juberson         Northest Mauril Tengs, LC         12.55 Rings by reform         1567           WV 045.00173_07.00         Daroff L, Harvy         Northest Mauril Tengs, LC         12.55 Royling or More         1597           WV 045.00173_07.00         Daroff L, Harvy         Northest Mauril Tengs, LC         12.55 Royling or More         1591           WV 045.00173_07.00         Barch J, Lissen Mauril Tengs, LC         12.55 Royling or More         1591           WV 045.00173_07.00         Barch J, Lissen Mauril Tengs, LC         12.55 Royling or More         1593           WV 045.00173_01.00         Inda Site bring by reform V for More         1596         1597           WV 045.00173_01.00         Inda Site bring by reform V for More         1597         1597           WV 045.00173_01.00         Rind Harvy         1597         15							7
WV-96400173-364         Kinshu, Juwieron         Northeast Mazuri Energy, LE         12.55 Repring retrieve         16.57           WV-96400173-320         Dendik Li Harvey         Northeast Mazuri Energ, LC         12.54 Souly or More         1690           WV-96400173-320         Dendik Li Harvey         Northeast Mazuri Energ, LC         12.54 Souly or More         1690           WV-96400173-388         Reseful-Should Energy         1631         1833         1833           WV-96400173-388         Reseful-Should Energy         12.55 Roady or More         1638           WV-96400173-312         Leida Stoch Hodge         1637         1537           WV-96400173-312         Leida Stoch Hodge         1637         1537           WV-96400173-312         Leida Stoch Hodge         1637         1537           WV-96400173-312         Dended Harvey         1531         1537           WV-96400173-312         Dended Harvey         1531         1537           WV-96400173-316         Dende Marvey         1537         1537           WV-96400173-316         Dended Harvey         1531         1537           WV-96400173-316         Dended Harvey         1537         1537           WV-96400173-316         Dende Marvey         1537         1537							56
9         9         9         0         12.345         0.00000         1.507         1.507           9         9         0.00401         1.1894y         0.00401         1.528		the second se					35
WV-062-004279-300         Dordf IL Harvey         1997         1997           WV-062-004279-208         Darrell M. Harvey         Northess Natural Energy LLC         12.298 Sonality or More         1898           WV-062-004279-208         Bewerly L. Stellery         Northess Natural Energy LLC         12.298 Sonality or More         1898           WV-062-004279-308         Labor Stellery         Northess Natural Energy LLC         12.298 Sonality or More         1898           WV-062-004279-318         Labor Stellery         Northess Natural Energy LLC         12.298 Sonality or More         1409           WV-062-004279-314         Pall Deudi Harvey         Northess Natural Energy LLC         12.298 Sonality ar More         1429           WV-062-004279-014         Pall Deudi Harvey         Northess Natural Energy LLC         12.298 Sonality ar More         1679           WV-062-004279-014         Pall Deudi Harvey         Northess Natural Energy LLC         12.298 Sonality ar More         1679           WV-061-004270-01         Pall Andrew         Northess Natural Energy LLC         12.298 Sonality ar More         1628           WV-061-004270-01         Pall Andrew         Northess Natural Energy LLC         12.298 Nort		the second se					32
W+-061-004177-300         Denrif M, Harvey         1881         1881           W+-061-004177-317         Ieliani Stebe DIII         12.0K Kopatter Alwer         12.0K Kopatter Alwer         12.0K Kopatter Alwer         12.0K Kopatter Alwer         13.0K           W+-061-004177-317         Ieliani Steb DIII         12.0K Kopatter Alwer         13.0K         12.0K Kopatter Alwer         13.0K           W+-061-004177-312         Deve Ribrard Larvey         12.0K Kopatter Alwer         12.2K Kopatte		and the second sec					42
WV-06104172-288         Bierdy L. Stelley, "         12.5% Severity or More         13.6%           WV-06104172-317         Leilan Stelle Dill         Audress Natural Tenegr, LLC         12.5% Severity or More         13.6%           WV-061004172-319         Luda Stele Hoage         Northeast Natural Tenegr, LLC         12.5% Severity or More         12.21           WV-061004172-329         Severit Kinner Harvey         Northeast Natural Tenegr, LLC         12.5% Severity or More         12.21           WV-061004172-318         Northeast Natural Tenegr, LLC         12.5% Severity or More         12.5%           WV-061004172-318         Northeast Natural Tenegr, LLC         12.5% Severity or More         12.5%           WV-061004172-318         Northeast Natural Tenegr, LLC         12.5% Everity or More         1615           WV-061004172-308         Karn Sac Starf Red         1615         1615           WV-061004172-301         Karn Sac Starf Red         1615         15.5% Everity or More         1615           WV-061004172-301         Karn Sac Starf Red         1615         1615         1615           WV-061004172-301         Mary Ans Stard Red         1615         1615         1615           WV-06100417-314         Mary Ans Stard Red         1615         1615         1616           WV-06100417-315 <td></td> <td>WV-061-004173-300</td> <td>Darrell M. Harvey</td> <td>Northeast Natural Energy, LLC</td> <td></td> <td></td> <td>63</td>		WV-061-004173-300	Darrell M. Harvey	Northeast Natural Energy, LLC			63
W-06100173-139         Inda Sixé Hodge         10.997           W-06100173-215         Inda Sixé Hodge         10.997           W-06100173-015         Ahl David Hanvy         12.5% Royalty Arvine         1523           W-06100173-015         Ahl David Hanvy         12.5% Royalty Arvine         1523           W-06100173-015         And Bin Hanvy         12.5% Royalty Arvine         1523           W-06100173-016         bank Monte         12.7%         12.5% Royalty Arvine         1523           W-06100173-016         bank Monte         12.7%         12.5% Royalty Arvine         1623           W-06100173-056         knen Skac Cater Red         Norheast Natural Energy, LIC         12.5% Royalty Arvine         1615           W-06100173-056         Karen Skac Cater Red         Norheast Natural Energy, LIC         12.5% Royalty Arvine         1615           W-06100173-057         Unda Krien Rise         Norheast Natural Energy, LIC         12.5% Royalty Arvine         1615           W-06100173-773         Unda Krien Sina Energy         Norheast Natural Energy, LIC         12.5% Royalty Arvine         1610           W-06100173-773         Unda Krien Sina Energy         Norheast Natural Energy, LIC         12.5% Royalty Arvine         1610           W-06100173-773         Unda Krien Sina Energy         12.5% Ro		WV-061-004173-288	Beverly L. Shelley	Northeast Natural Energy, LLC	12,5% Royalty or More		72
WV-05L004173-27         Deve Richard Anvey         12.55 Royalty or Note         12.51           WV-05L004173-016         Kin Allen Harvey         Northesst Natural Energy, LLC         12.55 Royalty or More         1573           WV-05L004173-016         Kin Allen Harvey         Northesst Natural Energy, LLC         12.55 Royalty or More         1573           WV-05L004173-016         Kin Allen Harvey         Northesst Natural Energy, LLC         12.55 Royalty or More         1625           WV-05L004173-016         Kin Allen Harvey         Northesst Natural Energy, LLC         12.55 Royalty or More         1625           WV-05L004173-010         Jopeh Junior Bigmon         Northesst Natural Energy, LLC         12.55 Royalty or More         1625           WV-05L004173-070         Jopeh Junior Bigmon         Northesst Natural Energy, LLC         12.55 Royalty or More         1625           WV-05L004173-074         Luda Kinshig         Northesst Natural Energy, LLC         12.55 Royalty or More         1610           WV-05L004173-072         Luda Marten Rise         Northesst Natural Energy, LLC         12.55 Royalty or More         1610           WV-05L004173-072         Luda Marten Rise         Northesst Natural Energy, LLC         12.55 Royalty or More         1610           WV-05L004173-018         Lunn Carnell Staller         Northesst Natural Energy, LLC         <		WV-061-004173-317	Leilani Stieb Dill	Northeast Natural Energy, LLC	12.5% Royalty or More	1536	73
Wv-06J:002173-013         Pinl David Hancyy         1235 Royally at Nore         1235 Royally at Nore         1235           Wv-06J:002173-016         Binn Bharoy         1235 Royally at Nore         1235           Wv-06J:002173-016         Binn Bharoy         1235 Royally at Nore         1235           Wv-06J:002173-016         Binn Bharoy         1235         Royally at Nore         1235           Wv-06J:002173-007         Jarph End Wolds         Northeast Natural Energy, LLC         12,555 Royally at More         1687           Wv-06J:002173-007         Jarph End Wolds         Northeast Natural Energy, LLC         12,555 Royally at More         1687           Wv-06J:002173-007         Jarph End Wolds         Northeast Natural Energy, LLC         12,555 Royally at More         1615           Wv-06J:002173-017         Linds Kharal Energy         12,555 Royally at More         1616           Wv-06J:002173-017         Linds Marlen Energy         12,555 Royally at More         1616           Wv-06J:002173-017         Linds Marlen Energy         12,555 Royally at More         1610           Wv-06J:002173-118         William Edward Energy         12,555 Royally at More         1610           Wv-06J:002173-118         William Edward Energy         12,555 Royally at More         1610           Wv-06J:002173-118 <t< td=""><td></td><td>WV-061-004173-319</td><td></td><td>Northeast Natural Energy, LLC</td><td>12.5% Royalty or More</td><td>1689</td><td>43</td></t<>		WV-061-004173-319		Northeast Natural Energy, LLC	12.5% Royalty or More	1689	43
WV-051-004173-016         Ken Allen Harvey         11:57         12:57           WV-051-004173-316         Derek Welder         Northeast Natural Energy, LLC         12:57 Royalty or More         1625           WV-051-004173-316         Derek Welder         Northeast Natural Energy, LLC         12:57 Royalty or More         1625           WV-051-004173-070         Japph Nutrior Bingmon         Northeast Natural Energy, LLC         12:55 Royalty or More         1615           WV-051-004173-071         Japph Nutrior Bingmon         Northeast Natural Energy, LLC         12:55 Royalty or More         1615           WV-051-004173-072         Ludan Kinshig         Northeast Natural Energy, LLC         12:55 Royalty or More         1610           WV-051-004173-172         Ludan Kinshig         Northeast Natural Energy, LLC         12:55 Royalty or More         1610           WV-051-004173-172         Ludan Marlene Rio         Northeast Natural Energy, LLC         12:55 Royalty or More         1610           WV-051-004173-182         Ludon Karlene Rio         Northeast Natural Energy, LLC         12:55 Royalty or More         1610           WV-051-004173-182         Ludon Karlene Rio         Northeast Natural Energy, LLC         12:55 Royalty or More         1621           WV-051-004173-182         Ludon Karlene Rio         Northeast Natural Energy, LLC         12:55 Roy		and the second sec			12.5% Royalty or More	1621	53
WV-061-004178-316         Denk Weider         Northeast Natural Energy, LLC         12.55K Royalty or Mores         1887           WV-061-004178-070         Joseph Junior Bingaron         Northeast Natural Energy, LLC         12.55K Royalty or More         2610           WV-061-004178-070         Joseph Junior Bingaron         Northeast Natural Energy, LLC         12.55K Royalty or More         2610           WV-061-004178-070         Mark Ann Stemple         Northeast Natural Energy, LLC         12.55K Royalty or More         5610           WV-061-004178-072         Lunda Kinden Ric         Northeast Natural Energy, LLC         12.55K Royalty or More         1610           WV-061-004178-073         Lunda Kinden Ric         Northeast Natural Energy, LLC         12.55K Royalty or More         1610           WV-061-004178-175         William Edward Falls         Northeast Natural Energy, LLC         12.55K Royalty or More         1610           WV-061-004178-175         William Edward Falls         Northeast Natural Energy, LLC         12.55K Royalty or More         1610           WV-061-004178-178         Lavone Marie Santee Toutsch         Royalty or More         1610           WV-061-004178-188         Lavone Marie Santee Toutsch         Royalty or More         1611           WV-061-004178-186         Lavone Marie Santee Toutsch         Royalty or More         1631							49
WW-061-00173-090         Kwen Sue Gutter Reed         Northeast Natural Energy, LLC         12.956 Royking or More         1615           WW-061-00173-070         Joget Munich Eingmen         Statural Energy, LLC         12.556 Royking or More         1615           WW-061-00173-073         Linda K. Rohnig         Northeast Natural Energy, LLC         12.556 Royking or More         1615           WW-061-00173-073         Linda Madene Rice         Northeast Natural Energy, LLC         12.556 Royking or More         1610           WW-061-00173-073         Linda Madene Rice         Northeast Natural Energy, LLC         12.556 Royking or More         1610           WW-061-00173-073         Linda Madene Rice         Northeast Natural Energy, LLC         12.556 Royking or More         1610           WW-061-00173-187         William Edward Falls         Northeast Natural Energy, LLC         12.556 Royking or More         1610           WW-061-00173-188         Lavren Kante Santes Teutsch         Northeast Natural Energy, LLC         12.556 Royking or More         16131           WW-061-00173-184         Lavren Kantes Santes Teutsch         Northeast Natural Energy, LLC         12.556 Royking or More         16131           WW-061-00173-184         Dennis Dean Berton Fr.         Northeast Natural Energy, LLC         12.556 Royking or More         16131           WW-061-00173-130							39
WW-061-00173-070         Jaspeh Junite Bingamon         Northeast Natural Energy, LLC         15.95 Boyalty or More         1610           WW-061-004173-074         Unda K. Rohrig         Northeast Natural Energy, LLC         12.55K Apalty or More         5610           WW-061-004173-073         Unda K. Rohrig         Northeast Natural Energy, LLC         12.55K Apalty or More         5610           WW-061-004173-073         Unda K. Rohrig         Northeast Natural Energy, LLC         12.55K Apalty or More         1610           WW-061-004173-072         Lunda Camel Shaler         Northeast Natural Energy, LLC         12.55K Apalty or More         1610           WW-061-004173-183         Lavonne Marie Santee Tautani         Northeast Natural Energy, LLC         12.55K Apalty or More         1631           WW-061-004173-183         Lavonne Marie Santee Tautani         Northeast Natural Energy, LLC         12.55K Apalty or More         1631           WW-061-004173-180         Lavonne Marie Santee Tautani         Northeast Natural Energy, LLC         12.55K Apalty or More         1631           WW-061-004173-180         Lavonne Santee Tautani         Northeast Natural Energy, LLC         12.55K Apalty or More         1631           WW-061-004173-180         Benton 5r.         LC         12.55K Apalty or More         1631           WW-061-004173-130         Benton Ir.					the second s		54
WW-0Eb-091274-08         Mary Ann Stemple         Northeast Natural Energy, LLC         12.5% Bayalty or More         1615           WW-061-004173-073         Linda K. Rohig         Northeast Natural Energy, LLC         12.3% Royalty or More         5610           WW-061-004173-073         Linda Minicne Rice         Northeast Natural Energy, LLC         12.3% Royalty or More         1610           WW-061-004173-073         Lunan Connal Shalter         Northeast Natural Energy, LLC         12.3% Royalty or More         1610           WW-061-004173-073         Lunan Connal Shalter         Northeast Natural Energy, LLC         12.3% Royalty or More         1610           WW-061-004173-173         Milliam Edward Fulls         Northeast Natural Energy, LLC         12.3% Royalty or More         1631           WW-061-004173-183         Lavonne Marie Santee Tautaini         Northeast Natural Energy, LLC         12.3% Royalty or More         1631           WW-061-004173-131         Dennis Dean Benton Fr.         Northeast Natural Energy, LLC         12.3% Royalty or More         1631           WW-061-004173-133         Dennis Dean Benton Fr.         Northeast Natural Energy, LLC         12.3% Royalty or More         1631           WW-061-004173-131         Dennis Dean Benton Fr.         Northeast Natural Energy, LLC         12.3% Royalty or More         1631           WW-061-004173-035 <td></td> <td></td> <td></td> <td></td> <td></td> <td>the second se</td> <td>82</td>						the second se	82
WV-061-004173-074         Unda K. Rohrig         12.5% Royalty or More         1610           WV-061-004173-072         Luda Marlene Rice         Northeast Natural Energy, LLC         12.5% Royalty or More         1610           WV-061-004173-072         Luda Marlene Rice         Northeast Natural Energy, LLC         12.5% Royalty or More         1610           WV-061-004173-072         Luda Marlene Rice         Northeast Natural Energy, LLC         12.5% Royalty or More         1640           WV-061-004173-073         Ludrone Kries Teutsch         Northeast Natural Energy, LLC         12.5% Royalty or More         1640           WV-061-004173-188         LaVrones Marie Santee Teutsch         Northeast Natural Energy, LLC         12.5% Royalty or More         1631           WV-061-004173-105         Dennis Dean Benson 5r.         Northeast Natural Energy, LLC         12.5% Royalty or More         1621           WV-061-004173-130         Stephanie Elsie Benson         Northeast Natural Energy, LLC         12.5% Royalty or More         1621           WV-061-004173-130         Stephanie Elsie Benson         Northeast Natural Energy, LLC         12.5% Royalty or More         1538           WV-061-004173-130         Betry Ann Earl         Northeast Natural Energy, LLC         12.5% Royalty or More         1593           WV-061-004173-0174         Marie Energy         12.5% Roy		and the second se					48
WV-061-004173-073         Unda Markene Rice         Northeast Natural Energy, U.C.         12.5% Royalty or Mores         1610           WV-061-004173-072         Luann Carnell Shaller         Northeast Natural Energy, U.C.         12.5% Royalty or Mores         1610           WV-061-004173-178         William Edward Fulks         Northeast Natural Energy, U.C.         12.5% Royalty or More         1640           WV-061-004173-188         Lavone Marie Santee Taulain         Northeast Natural Energy, U.C.         12.5% Royalty or More         1631           WV-061-004173-180         Lavone Ranee Santee Taulaini         Northeast Natural Energy, U.C.         12.5% Royalty or More         1637           WV-061-004173-130         Dennis Denn Benn Snr.         Northeast Natural Energy, U.C.         12.5% Royalty or More         1631           WV-061-004173-130         Dennis Denn Bennon Jr.         Northeast Natural Energy, U.C.         12.5% Royalty or More         1631           WV-061-004173-130         Berly An Earl         Mortheast Natural Energy, U.C.         12.5% Royalty or More         1631           WV-061-004173-130         Berly An Earl         Mortheast Natural Energy, U.C.         12.5% Royalty or More         1631           WV-061-004173-103         Ramona Innegene Santee Boore         Northeast Natural Energy, U.C.         12.5% Royalty or More         1563           W							56 49
WW 061 064173-077         Luan Correll Statler         Luan Correll Statler         1610         1           WW 061 064173-137         William Edward Parks         Northeast Natural Energy, LLC         12.5% Royalty or More         1640         1           WW 061 064173-138         Lavonne Marie Santee Teutsch         Northeast Natural Energy, LLC         12.5% Royalty or More         1631         1           WW 061-064173-138         Lavonne Marie Santee Teutsch         Northeast Natural Energy, LLC         12.5% Royalty or More         1637         1           WW 061-064173-130         Dennis Deam Benton 5r.         Northeast Natural Energy, LLC         12.5% Royalty or More         1631         1           WW 061-064173-130         Stephanie Elaie Benson         Northeast Natural Energy, LLC         12.5% Royalty or More         1631           WW 061-064173-130         Stephanie Elaie Benson         Northeast Natural Energy, LLC         12.5% Royalty or More         1631           WW 061-064173-038         Ramona Imagene Santee Boore         Northeast Natural Energy, LLC         12.5% Royalty or More         1531           WW 061-064173-038         Mary Willdené Gump         Northeast Natural Energy, LLC         12.5% Royalty or More         1531           WW 061-064173-038         Mary Willdené Gump         Northeast Natural Energy, LLC         12.5% Royalty or More							82
WV 061-064173-179         William Edward Fulks         Northeast Natural Energy, ILC         12.5% Royalty or More         1640           WV-061-064173-183         LaYonne Marie Santee Teutsch         Northeast Natural Energy, ILC         12.5% Royalty or More         1631           WV-061-004173-184         LaYonne Marie Santee Teutsch         Northeast Natural Energy, ILC         12.5% Royalty or More         1631           WV-061-004173-105         Dennis Dean Benson 5r.         Northeast Natural Energy, ILC         12.5% Royalty or More         1631           WV-061-004173-131         Dennis Dean Benson Ir.         Northeast Natural Energy, ILC         12.5% Royalty or More         1621           WV-061-004173-130         Stephanie Elsie Benson Ir.         Northeast Natural Energy, ILC         12.5% Royalty or More         1523           WV-061-004173-030         Barnora Imogene Santee Boore         Northeast Natural Energy, ILC         12.5% Royalty or More         1523           WV-061-004173-035         Betty Ann Eah         Northeast Natural Energy, ILC         12.5% Royalty or More         1538           WV-061-004173-015         Betty Ann Eah         Northeast Natural Energy, ILC         12.5% Royalty or More         1563           WV-061-004173-015         Betty Ann Eah         Northeast Natural Energy, ILC         12.5% Royalty or More         1563           WV-061-004					the second se		82
WV-061-004173-383         LaVone Marie Santee Teutsch         Northeast Natural Energy, LLC         12.5% Royalty or More         1631           WV-061-004173-486         Laurel Renee Santee Tautieni         Northeast Natural Energy, LLC         12.5% Royalty or More         1637           WV-061-004173-180         Dennis Dean Benson Fr.         Northeast Natural Energy, LLC         12.5% Royalty or More         1621           WV-061-004173-130         Stephanie Elsie Benson         Northeast Natural Energy, LLC         12.5% Royalty or More         1621           WV-061-004173-105         Stephanie Elsie Benson         Northeast Natural Energy, LLC         12.5% Royalty or More         1621           WV-061-004173-015         Betry Ann Earl         Northeast Natural Energy, LLC         12.5% Royalty or More         1621           WV-061-004173-015         Betry Ann Earl         Northeast Natural Energy, LLC         12.5% Royalty or More         1527           WV-061-004173-016         Mary Willidere Gump         Northeast Natural Energy, LLC         12.5% Royalty or More         1558           WV-061-004173-015         Betry Ann Egy         Mortheast Natural Energy, LLC         12.5% Royalty or More         1558           WV-061-004173-014         Elizabeth Ann Gump         Northeast Natural Energy, LLC         12.5% Royalty or More         1631           WV-061-004173-032	-		William Edward Fulks		the second se		55
WV-061-004173-186         Jaurel Renee Santee Tausiani         Northeast Natural Energy, LLC         12.5% Royalty or More         1637           WV-061-004173-105         Denis Dean Benson 5r.         Northeast Natural Energy, LLC         12.5% Royalty or More         1618           WV-061-004173-130         Denis Dean Benson 1r.         Northeast Natural Energy, LLC         12.5% Royalty or More         1621           WV-061-004173-130         Stephane Esise Benson         Northeast Natural Energy, LLC         12.5% Royalty or More         1521           WV-061-004173-039         Ramona Imagene Santee Boore         Northeast Natural Energy, LLC         12.5% Royalty or More         1593           WV-061-004173-015         Betry Ann Bart         Mortheast Natural Energy, LLC         12.5% Royalty or More         1593           WV-061-004173-039         Mamora Imagene Santee Boore         Northeast Natural Energy, LLC         12.5% Royalty or More         1597           WV-061-004173-030         Mary Willdere Gump         Northeast Natural Energy, LLC         12.5% Royalty or More         1581           WV-061-004173-037         Kathrine Louise Gump         Northeast Natural Energy, LLC         12.5% Royalty or More         1683           WV-061-004173-032         Centa Am Opma         Northeast Natural Energy, LLC         12.5% Royalty or More         1589           WV-061-004173							75
WV-061-004173-131         Dennis Dean Benson Jr.         1521           WV-061-004173-130         Stephanie Elsie Benson         Northeast Natural Energy, LLC         12.5% Royalty or More         1621           WV-061-004173-030         Ramona Imagene Sance Boole         Northeast Natural Energy, LLC         12.5% Royalty or More         1593           WV-061-004173-030         Ramona Imagene Sance Boole         Northeast Natural Energy, LLC         12.5% Royalty or More         1593           WV-061-004173-038         Ramona Imagene Sance Boole         Northeast Natural Energy, LLC         12.5% Royalty or More         1593           WV-061-004173-038         Mary Will(dene Gump         Northeast Natural Energy, LLC         12.5% Royalty or More         1588           WV-061-004173-0184         Eitabeth Ann Gump         Northeast Natural Energy, LLC         12.5% Royalty or More         1688           WV-061-004173-0184         Eitabeth Ann Gump         Northeast Natural Energy, LLC         12.5% Royalty or More         1685           WV-061-004173-028         Coneta Ann Opyde         Northeast Natural Energy, LLC         12.5% Royalty or More         1589           WV-061-004173-032         Coneta Ann Opyde         Northeast Natural Energy, LLC         12.5% Royalty or More         1589           WV-061-004173-042         Rodex Kuhm         Northeast Natural Energy, LLC			Laurel Renee Santee Tauslani				41
WV-061-0C4173-130Stephanie Elsie BenaonNortheast Natural Energy, LLC12.5% Royalty or More1621WV-061-0C4173-039Ramona Imogene Santee BooreNortheast Natural Energy, LLC12.5% Royalty or More1593WV-061-0C4173-015Betry Ann EarlNortheast Natural Energy, LLC12.5% Royalty or More1577WV-061-0C4173-018Mary Willidene GumpNortheast Natural Energy, LLC12.5% Royalty or More1568WV-061-0C4173-0184Eitzebit Ann GumpNortheast Natural Energy, LLC12.5% Royalty or More1663WV-061-0C4173-0174Katherine Louise GumpNortheast Natural Energy, LLC12.5% Royalty or More1683WV-061-0C4173-0174Katherine Louise GumpNortheast Natural Energy, LLC12.5% Royalty or More1683WV-061-0C4173-0174Katherine Louise GumpNortheast Natural Energy, LLC12.5% Royalty or More1685WV-061-0C4173-026Oneita Ann OpyckeOneita Ann Opycke16851589WV-061-0C4173-032Cary L, TulanowskiNortheast Natural Energy, LLC12.5% Royalty or More1589WV-061-0C4173-032Joey D, GillespieNortheast Natural Energy, LLC12.5% Royalty or More1593WV-061-0C4173-042Rohery KultonshNortheast Natural Energy, LLC12.5% Royalty or More1593WV-061-0C4173-032Joey D, GillespieNortheast Natural Energy, LLC12.5% Royalty or More1595WV-061-0C4173-042Rohery KultonshNortheast Natural Energy, LLC12.5% Royalty or More1595WV-061-0C4173-050Rohery Kultonsh <td></td> <td>WV-061-004173-105</td> <td>Dennis Dean Benson Sr.</td> <td>Northeast Natural Energy, LLC</td> <td>12.5% Royalty or More</td> <td>1518</td> <td>55</td>		WV-061-004173-105	Dennis Dean Benson Sr.	Northeast Natural Energy, LLC	12.5% Royalty or More	1518	55
WV 061-004173-039Ramona Imagene Santee BooreNortheast Natural Energy, LLC12.5% Royalty or More1593WV-061-004173-015Betry Ann EarlNortheast Natural Energy, LLC12.5% Royalty or More1577WV-061-004173-008Mary Willidene GumpNortheast Natural Energy, LLC12.5% Royalty or More1588WV-061-004173-018Elizabeth Ann GumpNortheast Natural Energy, LLC12.5% Royalty or More1631WV-061-004173-0174Katherine Loalse GumpNortheast Natural Energy, LLC12.5% Royalty or More1633WV-061-004173-0374Goleka Ann OpyokeNortheast Natural Energy, LLC12.5% Royalty or More1635WV-061-004173-032Cary L. TulanowskiNortheast Natural Energy, LLC12.5% Royalty or More1589WV-061-004173-032Jacy D. GillespieNortheast Natural Energy, LLC12.5% Royalty or More1593WV-061-004173-042Rodney KuhnNortheast Natural Energy, LLC12.5% Royalty or More1595WV-061-004173-050Rohert Gleon Santee, Ir.Northeast Natural Energy, LLC12.5% Royalty or More1595WV-061-004173-054Rohert Gleon Santee, Ir.Northeast Natural Energy, LLC12.5% Royalty or More1595WV-061-004173-056		WV-061-004173-131	Dennis Dean Benson Ir.	Northeast Natural Energy, LLC	12.5% Royalty of More	1621	54
WV-061-004173-015Betry Ann EarlNortheast Natural Energy, LLC12.5% Royalty or More1577WV-061-004173-008Mary Willidene GumpNortheast Natural Energy, LLC12.5% Royalty or More1568WV-061-004173-0184Elizabeth Ann GumpNortheast Natural Energy, LLC12.5% Royalty or More1631WV-061-004173-0174Katherine Louise GumpNortheast Natural Energy, LLC12.5% Royalty or More1635WV-061-004173-026Gneita Ann OpyokeNortheast Natural Energy, LLC12.5% Royalty or More1585WV-061-004173-032Cary L, TulanowskiNortheast Natural Energy, LLC12.5% Royalty or More1589WV-061-004173-042Rodney KuhnNortheast Natural Energy, LLC12.5% Royalty or More1589WV-061-004173-043Allce Beatrice MolnoshNortheast Natural Energy, LLC12.5% Royalty or More1595WV-061-004173-044Rodney KuhnNortheast Natural Energy, LLC12.5% Royalty or More1595WV-061-004173-043Allce Beatrice MolnoshNortheast Natural Energy, LLC12.5% Royalty or More1595WV-061-004173-044Rodney KuhnNortheast Natural Energy, LLC12.5% Royalty or More1595WV-061-004173-045Allce Beatrice MolnoshNortheast Natural Energy, LLC12.5% Royalty or More1595WV-061-004173-046Rohert Glaon Santee, Ir.Northeast Natural Energy, LLC12.5% Royalty or More1595WV-061-004173-046Dana Lynn EddyNortheast Natural Energy, LLC12.5% Royalty or More1595					12.5% Royalty or More	1621	54
WV-061-004173-008         Mary Willidene Gump         Northeast Natural Energy, LLC         12.5% Rayalty or More         1568           WV-061-004173-0144         Elizabeth Ann Gump         Northeast Natural Energy, LLC         12.5% Rayalty or More         1631           WV-061-004173-0174         Katherine Louise Gump         Northeast Natural Energy, LLC         12.5% Rayalty or More         1635           WV-061-004173-026         Gneita Ann Opyoke         Northeast Natural Energy, LLC         12.5% Rayalty or More         1589           WV-061-004173-032         Cary, L. Tulanowski         Northeast Natural Energy, LLC         12.5% Rayalty or More         1589           WV-061-004173-032         Cary, L. Tulanowski         Northeast Natural Energy, LLC         12.5% Rayalty or More         1589           WV-061-004173-032         Joey D. Gillespie         Northeast Natural Energy, LLC         12.5% Rayalty or More         1589           WV-061-004173-042         Rodney Kuhn         Northeast Natural Energy, LLC         12.5% Rayalty or More         1589           WV-061-004173-043         Allce Beatrice Molntosh         Northeast Natural Energy, LLC         12.5% Rayalty or More         1589           WV-061-004173-043         Allce Beatrice Molntosh         Northeast Natural Energy, LLC         12.5% Rayalty or More         1589           WV-061-004173-043 <td< td=""><td></td><td></td><td></td><td>Northeast Natural Energy, U.C.</td><td>12.5% Royalty of More</td><td>1593</td><td>67</td></td<>				Northeast Natural Energy, U.C.	12.5% Royalty of More	1593	67
WV-061-004173-0184Elizabeth Ann GumpNortheast Natural Energy, LLC12.5% Royalty or More1631WV-061-004173-0174Katherine Louise GumpNortheast Natural Energy, LLC12.5% Royalty or More1635WV-061-004173-026Gneita Ann OpyokeNortheast Natural Energy, LLC12.5% Royalty or More1585WV-061-004173-033Cary L, TulanowskiNortheast Natural Energy, LLC12.5% Royalty or More1589WV-061-004173-032Joey D. GillespieNortheast Natural Energy, LLC12.5% Royalty or More1589WV-061-004173-032Joey D. GillespieNortheast Natural Energy, LLC12.5% Royalty or More1589WV-061-004173-042Rodrey KuhnNortheast Natural Energy, LLC12.5% Royalty or More1599WV-061-004173-043Allce Beatrice MolntoshNortheast Natural Energy, LLC12.5% Royalty or More1595WV-061-004173-046Robert Glaon Santee, Ir.Northeast Natural Energy, LLC12.5% Royalty or More1600WV-061-004173-046Dana Lynn EddyNortheast Natural Energy, LLC12.5% Royalty or More1595	_						45
WV-061-004173-0174Katherine Laulse GumpNortheast Natural Energy, LLC12.5% Royalty or More1635WV-061-004173-026Onelta Ann OpyokeNortheast Natural Energy, LLC12.5% Royalty or More1585WV-061-004173-032Cary L, TulanowskiNortheast Natural Energy, LLC12.5% Royalty or More1589WV-061-004173-032Joey D. GillespieNortheast Natural Energy, LLC12.5% Royalty or More1589WV-061-004173-032Joey D. GillespieNortheast Natural Energy, LLC12.5% Royalty or More1589WV-061-004173-042Rodney KuhnNortheast Natural Energy, LLC12.5% Royalty or More1595WV-061-004173-043Alice Beatrice MolntoshNortheast Natural Energy, LLC12.5% Royalty or More1600WV-061-004173-046Dana Lynn EddyNortheast Natural Energy, LLC12.5% Royalty or More1600							44
WV-061-004173-026         Concits Ann Opyoke         Northeast Natural Energy, LLC         12.5% Royalty or More         1585           WV-061-004173-032         Cary L. Tulanowski         Northeast Natural Energy, LLC         12.5% Royalty or More         1589           WV-061-004173-032         Joey D. Gillespie         Northeast Natural Energy, LLC         12.5% Royalty or More         1589           WV-061-004173-042         Rodney Klum         Northeast Natural Energy, LLC         12.5% Royalty or More         1599           WV-061-004173-042         Rodney Klum         Northeast Natural Energy, LLC         12.5% Royalty or More         1595           WV-061-004173-043         Allce Beatrice Molntosh         Northeast Natural Energy, LLC         12.5% Royalty or More         1595           WV-061-004173-050         Rohert Gleon Santee, Ir.         Northeast Natural Energy, LLC         12.5% Royalty or More         1600           WV-061-004173-050         Rohert Gleon Santee, Ir.         Northeast Natural Energy, LLC         12.5% Royalty or More         1600           WV-061-004173-046         Diana Lynn Eddy         Northeast Natural Energy, LLC         12.5% Royalty or More         1595							76
WV-061-004173-033         Cary L. Tulanowski         Northeast Natural Energy, ILC         12.5% Royalty or More         1589           WV-061-004173-032         Joey D. Gillespie         Northeast Natural Energy, ILC         12.5% Royalty or More         1589           WV-061-004173-042         Rodney Kuhn         Northeast Natural Energy, ILC         12.5% Royalty or More         1595           WV-061-004173-043         Alice Beatrice Molntosh         Northeast Natural Energy, ILC         12.5% Royalty or More         1595           WV-061-004173-043         Alice Beatrice Molntosh         Northeast Natural Energy, ILC         12.5% Royalty or More         1595           WV-061-004173-050         Robert Glaon Santee, Ir.         Northeast Natural Energy, ILC         12.5% Royalty or More         1600           WV-061-004173-046         Diana Lynn Eddy         Northeast Natural Energy, ILC         12.5% Royalty or More         1595							36
WV-061-00/173-032         Joey D. Gillespie         Northeast Natural Energy, LLC         12.5% Royalty on More         1599           WV-061-0041/3-042         Rodney Kuhn         Northeast Natural Energy, LLC         12.5% Royalty on More         1595           WV-061-004173-043         Alice Beatrice Molntosh         Northeast Natural Energy, LLC         12.5% Royalty on More         1595           WV-061-004173-043         Alice Beatrice Molntosh         Northeast Natural Energy, LLC         12.5% Royalty on More         1595           WV-061-004173-050         Robert Gleon Santee, Ir.         Northeast Natural Energy, LLC         12.5% Royalty on More         1600           WV-061-004173-046         Diana Lynn Eddy         Northeast Natural Energy, LLC         12.5% Royalty on More         1595							17
WV-061-004173-042         Rodney Kuhn         Northeast Natural Energy, LLC         12.5% Royalty or More         1595           WV-061-004173-043         Alice Beatrice Molitosh         Northeast Natural Energy, LLC         12.5% Royalty or More         1595           WV-061-004173-043         Alice Beatrice Molitosh         Northeast Natural Energy, LLC         12.5% Royalty or More         1595           WV-061-004173-050         Robert Gleon Santee, Ir.         Northeast Natural Energy, LLC         12.5% Royalty or More         1600           WV-061-004173-046         Diana Lynn Eddy         Northeast Natural Energy, LLC         12.5% Royalty or More         1595							17
WV-061-004173-043         Allce Beatrice Mointosh         Northeast Natural Energy, LLC         12.5% Royalty or More         1595           WV-061-004173-050         Röbert Gleon Santee, Ir.         Northeast Natural Energy, LLC         12.5% Royalty or More         1600           WV-061-004173-046         Diana Lynn Eddy         Northeast Natural Energy, LLC         12.5% Royalty or More         1595		and the second se					16
WV-061-004173-050         Robert Gleon Santee, Ir.         Northeast Natural Energy, LLC         12.5% Royality or More         1600           WV-061-004173-046         Diana Lynn Eddy         Northeast Natural Energy, LLC         12.5% Royality or More         1595							42
WV-061-004173-046 Diana Lynn Eddy Northeast Natural Energy, LLC 12.5% Royality or More 1595							42
					the second se		43
		WV-061-004173-041	Steven Earl Santee	Northeast Natural Energy, LC	12.5% Royalty or More	1593	42

Tract	Lease Number	Grantor, Lessor, etc.	Grantee, Lessee, etc.	Royalty	Book	Page
	WV-061-004173-044	Jason Paul Santee	Northeast Natural Energy, LLC	12.5% Royalty or More	1595	427
	WV-061-004173-028	Sharon K. Houghton	Northeast Natural Energy, LLC	12.5% Royalty or More	1587	292
	WV-061-004173-031	Bennett Edward Haught	Northeast Natural Energy, LLC	12.5% Royalty or More	1589	237
	WV-061-004173-027	Robert Gay Santee	Northeast Natural Energy, LLC	12.5% Royalty or More	1579	290
	WV-061-004173-018	Toby John Williams	Northeast Natural Energy, LLC	12.5% Royalty or More	1579	242
	WV-061-004173-018	Jarred Tyler Williams	Northeast Natural Energy, LLC	12.5% Royalty or More	1579	242
	WV-061-004173-024	Edwin Lee Wright	Northeast Natural Energy, LLC	12.5% Royalty or More	1581	319
	WV-061-004173-017	Daniel Ray Wright	Northeast Natural Energy, LLC	12.5% Royalty or More	1579	240
	WV-061-004173-053	William Mark Wright	Northeast Natural Energy, LLC	12.5% Royalty or More	1600	575
	WV-061-004173-048	Mary Alice Sturm Seth R. Sturm	Northeast Natural Energy, LLC Northeast Natural Energy, LLC	12.5% Royalty or More	1597	387
	WV-061-004173-047 WV-061-004173-054	David W. Haught, Jr.,		12.5% Royalty or More	1597	385
	WV-061-004173-034	Joseph Bradley Haught	Northeast Natural Energy, LLC Northeast Natural Energy, LLC	12.5% Royalty or More 12.5% Royalty or More	1602	21
	WV-061-004173-040	Bonnie Lou Young Friend	Northeast Natural Energy, LLC	12.5% Royalty or More	1591 1593	660
	WV-061-004173-189	Vernon Wayne Santee	Northeast Natural Energy, LLC	12.5% Royalty of More	1637	<u>419</u> 54
	WV-061-004173-210	Beverly Jane Santee Clutter	Northeast Natural Energy, LLC	12.5% Royalty or More	1636	729
	WV-061-004173-297	Donna Marie O'Brien	Northeast Natural Energy, LLC	12.5% Royalty or More	1683	628
	WV-061-004173-270	Donald L. Dawley	Northeast Natural Energy, LLC	12.5% Royalty or More	1622	274
	WV-061-004173-188	Dorene Larkey	Northeast Natural Energy, LLC	12.5% Royalty or More	1637	52
	WV-061-004173-181	Nancy Elizabeth Dawley	Northeast Natural Energy, LLC	12.5% Royalty or More	1631	758
	WV-061-004173-293	John Alan Santee	Northeast Natural Energy, LLC	12.5% Royalty or More	1683	622
	Wv-061-004173-229	James Michael Ryder	Northeast Natural Energy, LLC	12.5% Royalty or More	1637	684
	WV-061-004173-228	Patrick Barry Ryder	Northeast Natural Energy, LLC	12.5% Royalty or More	1637	682
	WV-061-004173-263	Jeffrey Lee Ryder	Northeast Natural Energy, LLC	12.5% Royalty or More	1648	337
	WV-061-004173-289	Jeanne Rush Santee	Northeast Natural Energy, LLC	12.5% Royalty or More	1683	548
	WV-061-004173-298	Elaine B. Santee	Northeast Natural Energy, LLC	12.5% Royalty or More	1683	630
	WV-061-004173-203	Beverly A. Hammerstrom	Northeast Natural Energy, LLC	12.5% Royalty or More	1636	715
	WV-061-004173-195	Pamela M. Melaragno	Northeast Natural Energy, LLC	12.5% Royalty or More	1636	112
	WV-061-004173-290	Paul Lenny Moore	Northeast Natural Energy, LLC	12.5% Royalty or More	1683	550
	WV-061-004173-313	Dane Allen Moore	Northeast Natural Energy, LLC	12.5% Royalty or More	1687	543
	WV-061-004173-187 WV-061-004173-204	Theima Maxine Webb	Northeast Natural Energy, LLC	12.5% Royalty or More	1637	50
	WV-061-004173-287	Barry L. Gifford	Northeast Natural Energy, LLC Northeast Natural Energy, LLC	12.5% Royalty or More 12.5% Royalty or More	1636	717
	WV-061-004173-285	Keith Gifford	Northeast Natural Energy, LLC	12.5% Royalty of More	1681 1681	719 715
	WV-061-004173-286	Christa Gifford Thompson	Northeast Natural Energy, LLC	12.5% Royalty or More	1681	713
	WV-061-004173-012	Herbert Dale Becker	Northeast Natural Energy, LLC	12.5% Royalty or More	1573	7
	Wv-061-004173-009	Robert L. Ruckle (life-estate); Caroline S. Ruckle (remainder); Kathryn P. Mann (remainder); James R. Ruckle (remainder)	Northeast Natural Energy, LLC	12.5% Royalty or More	1575	240
	WV-061-004173-283	James M. Hinerman	Northeast Natural Energy, LLC	12.5% Royalty or More	1680	589
	WV-061-004173-281	Larry Keith Hinerman	Northeast Natural Energy, LLC	12.5% Royalty or More	1680	585
	WV-061-004173-231	Peggy J. Moravec	Northeast Natural Energy, LLC	12.5% Royalty or More	1637	688
	WV-061-004173-282	Dennis Ray Hinerman	Northeast Natural Energy, LLC	12.5% Royalty or More	1680	587
	WV-061-004173-294	Betty Lou Doak	Northeast Natural Energy, LLC	12.5% Royalty or More	1683	624
	WV-061-004173-205	David L. Hinerman	Northeast Natural Energy, LLC	12.5% Royalty or More	1636	719
	WV-061-004173-296	Glenn Robert Hinerman	Northeast Natural Energy, LLC	12.5% Royalty or More	1683	636
	WV-061-004173-279	Kay Danna	Northeast Natural Energy, LLC	12.5% Royalty or More	1680	619
	WV-061-004173-280	Krissie Brownlee	Northeast Natural Energy, LLC	12.5% Royalty or More	1680	583
	WV-061-004173-206	Sandra Ann Hinerman		12.5% Royalty or More	1636	721
	WV-061-004173-292	Jodie A. Hinerman Shrontz Michael Scott Hinerman	Northeast Natural Energy, LLC	12.5% Royalty or More	1683	620
	WV-061-004173-291 WV-061-004173-207	Janet Marlene Stewart Hinerman	Northeast Natural Energy, LLC Northeast Natural Energy, LLC	12.5% Royalty or More	1683	618
		Vestiake Energy Partners LLC		12.5% Royalty or More	1636	723
		Robert Ray Hinerman	Northeast Natural Energy, LLC Northeast Natural Energy, LLC	12.5% Royalty or More 12.5% Royalty or More	1680	591
	WV-061-004173-308	Marsha Ann Delaney	Northeast Natural Energy, LLC	12.5% Royalty or More	1685 1684	3 848
	WV-061-004173-309	Lori Lea Hinerman Harvey	Northeast Natural Energy, LLC	12.5% Royalty or More	1684	848
	WV-061-004173-299	John Marvin Hinerman	Northeast Natural Energy, LLC	12.5% Royalty or More	1683	632
	WV-061-004173-004	Sharon Louise Goodwin	Northeast Natural Energy, LLC	12.5% Royalty or More	1565	449
	WV-061-004173-005	Roberta A. MacCallum	Northeast Natural Energy, LLC	12.5% Royalty or More	1565	428
	WV-061-004173-007	Richard C. Weils	Northeast Natural Energy, LLC	12.5% Royalty or More	1565	765
	WV-061-004173-158	Dwight Jr "Bud" Brininger	Northeast Natural Energy, LLC	12.5% Royalty or More	1626	29
	WV-061-004173-157	Lori Clark	Northeast Natural Energy, LLC	12.5% Royalty or More	1626	27
	WV-061-004173-035	Betty Lou Rice	Northeast Natural Energy, LLC	12.5% Royalty or More	1589	525
	WV-061-004173-150			12.5% Royalty or More	1626	15
	WV-061-004173-029			12.5% Royalty or More	1587	368
	WV-061-004173-019	Stella Ann Morford		12.5% Royalty or More	1580	50
	WV-061-004173-176			12.5% Royalty or More	1635	373
	WV-061-004173-166	Rebecca L. Santee	Northeast Natural Energy, LLC	12.5% Royalty or More	1628	221

Tract	Lease Number	Grantor, Lessor, etc.	Grantee, Lessee, etc.	Royalty	Book	Page
	WV-051-004173-120	Renee Elenn Santee Holmes	Northeast Natural Energy, LLC	12.5% Royalty or More	1620	479
	WV-051-004173-124	Suzetta Mary Santee Taylor	Northeast Natural Energy, LLC	12.5% Royalty or More	1621	535
	WV-051-004173-137	Tomie Dee Santee	Northeast Natural Energy, LLC	12.5% Royalty or More	1622	539
	WV-051-004173-165	Thomas Daniel Santee II	Northeast Natural Energy, LLC	12.5% Royalty or More	1628	219
	WV-051-004173-154	Stephen Michael Santee	Northeast Natural Energy, LLC	12.5% Royalty or More	1593	421
	WV-051-004173-037	Family Tree Corporation	Northeast Natural Energy, LLC	12.5% Royalty or More	1591	658
	WV-051-004173-101	Katherine Jane Santee Huffman	Northeast Natural Energy, LLC	12.5% Royalty or More	1617	795
	WV-051-004173-049	Vera Jean Slater	Northeast Natural Energy, LLC	12.5% Royalty or More	1600	17
	WV-051-004173-171	Betty Anderson Santee	Northeast Natural Energy, LLC	12.5% Royalty or More	1530	5
	WV-061-004173-162	Sean Evan Thomas	Northeast Natural Energy, LLC	12.5% Royalty or More	1528	345
	WV-051-004173-077	John Dylan Swope	Northeast Natural Energy, LLC	12.5% Royalty or More	1512	841
	WV-061-004173-149	Terri Swope-Shussler	Northeast Natural Energy, LLC	12.5% Royalty or More	1626	13
	WV-061-004173-133	Molly C. Swope Villanueva	Northeast Natural Energy, LLC	12.5% Royalty or More	1622	523
	WV-051-004173-058	Marsha Favey	Northeast Natural Energy, LLC	12.5% Royalty or More	1604	102
	WV-061-004173-061	Mary Jean Lolatte	Northeast Natural Energy, LLC	12.5% Royalty or More	1604	102
	WV-061-004173-059	Odie Deron Kendrick III	Northeast Natural Energy, LLC	12.5% Royalty or More	1604	104
	WV-061-004173-060	Billy Paul Kendrick	Northeast Natural Energy, LLC	12.5% Royalty or More	1604	104
	WV-061-004173-011	Edna Jeanette Webb	Northeast Natural Energy, LC	12.5% Royalty or More	1571	37
	WV-061-004173-321	Sandy Skartsiaris	Northeast Natural Energy, LLC	12.5% Royalty or More	1694	643
	WV-061-004173-324	Steven Griffigen	Northeast Natural Energy, LLC	12.5% Royalty or More	1725	725
	WV-061-004173-194	Kenneth Griffipen	Northeast Natural Energy, LLC	12.5% Royalty or More	1636	110
	WV-061-004173-193	Ronald Grifficen	Northeast Natural Energy, LLC	12.5% Royalty or More	1635	108
	WV-061-004173-182	Debra L. Santee	Northeast Natural Energy, LLC	12.5% Royalty or More	1635	760
ć	WV-061-004002-005	Alderson Broaddus College	Northeast Natural Energy, LLC	12.5% Royalty or More	1651	780
	WV-051-004022-008	Elizabeth W. Brey	Northeast Natural Energy, LLC	12.5% Royalty or More	1617	557
	WV-061-004022-006	Mildred Charlotte Toothman Greene	Northeast Natural Energy, LLC	12.5% Royalty or More	1622	280
	WV-061-004022-009	Suzanne Johnson	Northeast Natural Energy, LLC	12.5% Royalty or More	1688	559
	WV-061-004022-016	Alvcemarie McClellan	Northeast Natural Energy, LLC	12.5% Royalty or More	1696	68
	WV-061-004022-018	Julie Rush	Northeast Natural Energy, LLC	12.5% Royalty or More	1696	72
	WV-061-004022-015	Michele D. Moore	Northeast Natural Energy, LLC	12.5% Royalty or More	1696	813
	WV-061-004022-017	Christopher G. McClellan	Northeast Natural Energy, LLC	12.5% Royalty or More	1696	70
	WV-051-004022-010	John D. Melius	Northeast Natural Energy, LLC	12.5% Royalty or More	1589	427
	WV-051-004022-004	Marilesa Yost (Mary C. Walls interest)	Northeast Natural Energy, LLC	12.5% Royalty or More	1591	427
	WV-051-004022-013	Samuel F. Welty	Northeast Natural Energy, LLC	12.5% Royalty or More	1693	200
	WV-051-004022-012	Wendy Welty-Fetsko	Northeast Natural Energy, LLC	12.5% Royalty or More	1693	
	WV-061-004022-007	James W. Woodhouse	Northeast Natural Energy, LLC	12.5% Royalty or More	1688	198 555
	WV-061-004022-011	Thomas C. Woodhouse	Northeast Natural Energy, LLC	12.5% Royalty or More	1589	429
	WV-061-004022-014	Calantha Anne Yost	Northeast Natural Energy, LLC	12.5% Royalty or More		
D	WV-061-004287-038	Gary Lee Eddy	Northeast Natural Energy, LLC		1693	202
D	WV-061-004287-038	Donna Eddy	Northeast Natural Energy, LLC Northeast Natural Energy, LLC	12.5% Royalty or More	1608	830
	WV-061-004287-037 WV-061-004287-001	Catherine Franks		12.5% Royalty or More	1608	828
			Northeast Natural Energy, LLC	12.5% Royalty or More	1572	36
	WV-051-004287-022	Shirley Miller	Northeast Natural Energy, LLC	12.5% Royalty or More	1580	137
	WV-061-004287-020	Marlene Smalley Judith Emrich	Northeast Natural Energy, LLC	12.5% Royalty or More	1578	409
	WV-051-004938-003		Northeast Natural Energy, LLC	12.5% Royalty or More	1614	59
	WV-051-004938-001	Sharon Newton	Northeast Natural Energy, LLC	12.5% Royalty or More	1614	55
	WV-051-004938-002	Michael Toothman	Northeast Natural Energy, LLC	12.5% Royalty or More	1614	57
	WV-051-004287-024	Turner Family Trust	Northeast Natural Energy, LLC	12.5% Royalty or More	1580	72



August 3, 2021

WV Department of Environmental Protection Office of Oil and Gas Management 601 57<sup>th</sup> Street, SE Charleston, West Virginia 25304

V

RE: McClellan 1H, 3H, 7H, 11H

Dear Permit Reviewer:

Please be advised that Northeast Natural Energy LLC has the right to drill, extract and produce the minerals beneath the road identified as Harvey Run Rd (SR 15/7) on the enclosed survey plats.

Sincerely,

Charles Dornetto

Charles Dornetto Manager – Land Operations

Enclosure

RECEIVED Office of Oil and Gas

AUG 16 2021

WV Department of Environmental Protection

#### STATE OF WEST VIRGINIA DEPARTMENT OF ENVIRONMENTAL PROTECTION, OFFICE OF OIL AND GAS RECEIVED NOTICE CERTIFICATION AUG 16 2021

Date of N	otice Certification: 08/06/2021		API No. 4		ALL AND ALL ALL ALL ALL ALL ALL ALL ALL ALL AL
COV 25 8 7 8 7			Operator	's Well No. 1H	WV Department of
			Well Pad	Name: McCiellan	Environmental Protection
Notice ha	as been given:				
Pursuant t	o the provisions in West Virginia Code	§ 22-6A, the Operator has pro	ovided the re	equired parties with	the Notice Forms listed
below for	the tract of land as follows:				
State:	West Virginia	UTM NAD 83	Easting:	561895.5	

County:	Monongalia	UIM NAD 83 Northing:	4386016.3
District:	Battelle	Public Road Access:	SR 15/7 (Harvey Run Road)
Quadrangle:	Mannington	Generally used farm name:	McClellan
Watershed:	Upper Monongahata	and the second s	

Pursuant to West Virginia Code § 22-6A-7(b), every permit application filed under this section shall be on a form as may be prescribed by the secretary, shall be verified and shall contain the following information: (14) A certification from the operator that (i) it has provided the owners of the surface described in subdivisions (1), (2) and (4), subsection (b), section ten of this article, the information required by subsections (b) and (c), section sixteen of this article; (ii) that the requirement was deemed satisfied as a result of giving the surface owner notice of entry to survey pursuant to subsection (a), section ten of this article six-a; or (iii) the notice requirements of subsection (b), section sixteen of this article were waived in writing by the surface owner; and Pursuant to West Virginia Code § 22-6A-11(b), the applicant shall tender proof of and certify to the secretary that the notice requirements of subsection ten of this article have been completed by the applicant.

OOG OFFICE USE
ONLY
RECEIVED/ NOT REQUIRED
RECEIVED
RECEIVED/ NOT REQUIRED
RECEIVED
RECEIVED
□ RECEIVED

#### **Required Attachments:**

The Operator shall attach to this Notice Certification Form all Notice Forms and Certifications of Notice that have been provided to the required parties and/or any associated written waivers. For the Public Notice, the operator shall attach a copy of the Class II Legal Advertisement with publication date verification or the associated Affidavit of Publication. The attached Notice Forms and Certifications of Notice shall serve as proof that the required parties have been noticed as required under West Virginia Code § 22-6A. Pursuant to West Virginia Code § 22-6A-11(b), the Certification of Notice to the person may be made by affidavit of personal service, the return receipt card or other postal receipt for certified mailing.



WW-6AC (1/12)

#### Certification of Notice is hereby given:

THEREFORE, I HOUSE Medley , have read and understand the notice requirements within West Virginia Code § 22-6A. I certify that as required under West Virginia Code § 22-6A, I have served the attached copies of the Notice Forms, identified above, to the required parties through personal service, by registered mail or by any method of delivery that requires a receipt or signature confirmation. I certify under penalty of law that I have personally examined and am familiar with the information submitted in this Notice Certification and all attachments, and that based on my inquiry of those individuals immediately responsible for obtaining the information, I believe that the information is true, accurate and complete. I am aware that there are significant penalties for submitting false information, including the possibility of fine and imprisonment. +000 :  $\sim$ 

Well Operator:	Northeast Natural Energy LLC	Address:	707 Virginia St. E, Suite 1200		
By: Hollie Medley Its: Regulatory Manager			Charleston, WV 26501		
		Facsimile:	304-241-5972		
Telephone:	304-212-0422	Email:	hmedley@nne-llc.com		
	NOT NOT ARY PUBLIC STATE OF WEST VIRGINIA Kristen Brooks Northeast Natural Energy LLC 48 Donley St., Suite 601 Morgantown, WV 26501 My Commission Expires Aug 10 2023	Subscribed and swo KA My Commission E	prn, before me this 11 H day of <u>Aug. 2021</u> . <u>Wten Brook</u> Notary Public pires <u>Aug. 10, 2023</u>		

Oil and Gas Privacy Notice:

The Office of Oil and Gas processes your personal information, such as name, address and telephone number, as part of our regulatory duties. Your personal information may be disclosed to other State agencies or third parties in the normal course of business or as needed to comply with statutory or regulatory requirements, including Freedom of Information Act requests. Our office will appropriately secure your personal information. If you have any questions about our use or your personal information, please contact DEP's Chief Privacy Officer at depprivacyofficer@wv.gov.

RECEIVED Office of Oil and Gas

AUG 1 6 2021

WV Department of Environmental Protection WW-6A (9-13)

API NO. 47			
OPERATOR WI	ELL NO.	1H	
Well Pad Name:	McClellan		

#### STATE OF WEST VIRGINIA

#### DEPARTMENT OF ENVIRONMENTAL PROTECTION, OFFICE OF OIL AND GAS NOTICE OF APPLICATION

Notice Time Requirement: notice shall be provided no later than the filing date of permit application.

Date of Notice:	8/4/2021	Date Permit Application Filed: 8/	14/2021

Notice	of:
--------	-----

PERMIT FOR ANY		CERTIFICATE OF APPROVAL FOR THE
	WELL WORK	CONSTRUCTION OF AN IMPOUNDMENT OR PIT

Delivery method pursuant to West Virginia Code § 22-6A-10(b)

PERSONAL	REGISTERED	METHOD OF DELIVERY THAT REQUIRES A
SERVICE	MAIL	RECEIPT OR SIGNATURE CONFIRMATION

Pursuant to W. Va. Code § 22-6A-10(b) no later than the filing date of the application, the applicant for a permit for any well work or for a certificate of approval for the construction of an impoundment or pit as required by this article shall deliver, by personal service or by registered mail or by any method of delivery that requires a receipt or signature confirmation, copies of the application, the erosion and sediment control plan required by section seven of this article, and the well plat to each of the following persons: (1) The owners of record of the surface of the tract on which the well is or is proposed to be located; (2) The owners of record of the surface tract or tracts overlying the oil and gas leasehold being developed by the proposed well work, if the surface tract is to be used for roads or other land disturbance as described in the erosion and sediment control plan submitted pursuant to subsection (c), section seven of this article; (3) The coal owner, operator or lessee, in the event the tract of land on which the well proposed to be drilled is located [sic] is known to be underlain by one or more coal seams; (4) The owners of record of the surface tract or tracts overlying the oil and gas leasehold being developed by the proposed well work, if the surface tract is to be used for the placement, construction, enlargement, alteration, repair, removal or abandonment of any impoundment or pit as described in section nine of this article; (5) Any surface owner or water purveyor who is known to the applicant to have a water well, spring or water supply source located within one thousand five hundred feet of the center of the well pad which is used to provide water for consumption by humans or domestic animals; and (6) The operator of any natural gas storage field within which the proposed well work activity is to take place. (c)(1) If more than three tenants in common or other co-owners of interests described in subsection (b) of this section hold interests in the lands, the applicant may serve the documents required upon the person described in the records of the sheriff required to be maintained pursuant to section eight, article one, chapter eleven-a of this code. (2) Notwithstanding any provision of this article to the contrary, notice to a lien holder is not notice to a landowner, unless the lien holder is the landowner. W. Va. Code R. § 35-8-5.7.a requires, in part, that the operator shall also provide the Well Site Safety Plan ("WSSP") to the surface owner and any water purveyor or surface owner subject to notice and water testing as provided in section 15 of this rule.

Application Notice WSSP Notice E&S Plan Notice Well Plat Notice is hereby provided to:

SURFACE OWNER(s) Name: see attached	COAL OWNER OR LESSEE Name: see attached	RECEIVED Office of Oil and Gas
Address:	Address:	_ AUG 16 2021
Name:	COAL OPERATOR	WV Department of
Address:	Name: see attached	Environmental Protection
	Address:	_
SURFACE OWNER(s) (Road and/or Other Disturbance)		_
Name: see attached	SURFACE OWNER OF WATER WELL	
Address:	AND/OR WATER PURVEYOR(s)	
	Name: see attached	
Name:	Address:	_
Address:		
	OPERATOR OF ANY NATURAL GAS STO	RAGE FIELD
URFACE OWNER(s) (Impoundments or Pits)	Name:	
Name:	Address:	
Address:		
	*Please attach additional forms if necessary	_

RECEIVED Office of Oil and Gas

WW-6A (8-13)

AUG 1 6 2021

API NO. 47-OPERATOR WELL NO. 1H Well Pad Name: McGtellan

#### Notice is hereby given:

#### WV Department of Environmental Protection

Pursuant to West Virginia Code § 22-6A-10(b), notice is hereby given that the undersigned well operator has applied for a permit for well work or for a certificate of approval for the construction of an impoundment or pit.

#### This Notice Shall Include:

Pursuant to W. Va. Code § 22-6A-10(b), this notice shall include: (1) copies of the application; (2) the erosion and sediment control plan required by section seven of this article; and (3) the well plat.

Pursuant to W. Va. Code § 22-6A-10(f), this notice shall include: (1) a statement of the time limits for filing written comments; (2) who may file written comments; (3) the name and address of the secretary for the purpose of filing the comments and obtaining additional information; and (4) a statement that the persons may request, at the time of submitting written comments, notice of the permit decision and a list of persons qualified to test water.

Pursuant to W. Va. Code R. § 35-8-5.7.a, the operator shall provide the Well Site Safety Plan to the surface owner and any water purveyor or surface owner subject to notice and water testing as provided in section 15 of this rule.

Pursuant to W. Va. Code R. § 35-8-15.2.c, this notice shall: (1) contain a statement of the surface owner's and water purveyor's right to request sampling and analysis: (2) advise the surface owner and water purveyor of the rebuttable presumption for contamination or deprivation of a fresh water source or supply; advise the surface owner and water purveyor that refusal to allow the operator to conduct a pre-drilling water well test constitutes a method to rebut the presumption of liability; (3) advise the surface owner and water purveyor of his or her independent right to sample and analyze any water supply at his or her own expense; advise the surface owner and water purveyor whether or not the operator will utilize an independent laboratory to analyze any sample; and (4) advise the surface owner and or water purveyor that he or she can obtain from the Chief'a list of water testing laboratories in the subject area capable of and qualified to test water supplies in accordance with standard acceptable methods.

Additional information related to horizontal drilling may be obtained from the Secretary, at the WV Department of Environmental Protection headquarters, located at 601 57<sup>th</sup> Street, SE, Charleston, WV 25304 (304-926-0450) or by visiting <u>www.dep.wv.gov/oil-</u> and-gas/pages/default.aspx.

#### Well Location Restrictions

Pursuant to W. Va. Code § 22-6A-12, Wells may not be drilled within two hundred fifty feet measured horizontally from any existing water well or developed spring used for human or domestic animal consumption. The center of well pads may not be located within six hundred twenty-five feet of an occupied dwelling structure, or a building two thousand five hundred square feet or larger used to house or shelter dairy cattle or poultry husbandry. This limitation is applicable to those wells, developed springs, dwellings or agricultural buildings that existed on the date a notice to the surface owner of planned entry for surveying or staking as provided in section ten of this article or a notice of intent to drill a horizontal well as provided in subsection (b), section sixteen of this article was provided, whichever occurs first, and to any dwelling under construction prior to that date. This limitation may be waived by written consent of the surface owner transmitted to the department and recorded in the real property records maintained by the clerk of the county commission for the county in which such property is located. Furthermore, the well operator may be granted a variance by the secretary from these distance restrictions upon submission of a plan which identifies the sufficient measures, facilities or practices to be employed during well site construction, drilling and operations. The variance, if granted, shall include terms and conditions the department requires to ensure the safety and protection of affected persons and property. The terms and conditions may include insurance, bonding and indemnification, as well as technical requirements. (b) No well pad may be prepared or well drilled within one hundred feet measured horizontally from any perennial stream, natural or artificial lake, pond or reservoir, or a wetland, or within three hundred feet of a naturally reproducing trout stream. No well pad may be located within one thousand feet of a surface or ground water intake of a public water supply. The distance from the public water supply as identified by the department shall be measured as follows: (1) For a surface water intake on a lake or reservoir, the distance shall be measured from the boundary of the lake or reservoir. (2) For a surface water intake on a flowing stream, the distance shall be measured from a semicircular radius extending upstream of the surface water intake. (3) For a groundwater source, the distance shall be measured from the wellhead or spring. The department may. in its discretion, waive these distance restrictions upon submission of a plan identifying sufficient measures, facilities or practices to be employed during well site construction, drilling and operations to protect the waters of the state. A waiver, if granted, shall impose any permit conditions as the secretary considers necessary. (c) Notwithstanding the foregoing provisions of this section, nothing contained in this section prevents an operator from conducting the activities permitted or authorized by a Clean Water Act Section 404 permit or other approval from the United States Army Corps of Engineers within any waters of the state or within the restricted areas referenced in this section. (d) The well location restrictions set forth in this section shall not apply to any well on a multiple well pad if at least one of the wells was permitted prior to the effective date of this article. (c) The secretary shall, by December 31, 2012, report to the Legislature on the noise, light, dust and volatile organic compounds generated by the drilling of horizontal wells as they relate to the well location restrictions regarding occupied dwelling structures pursuant to this section. Upon a finding, if any, by the secretary that the well location restrictions regarding occupied dwelling structures are inadequate or otherwise require alteration to address the items



WW-6A (8-13) RECEIVED Office of Oil and Gas

API NO. 47-\_\_\_

AUG 16 2021 OPE

OPERATOR WELL NO. 1H Well Pad Name: McClellan

examined in the study required by this subsection, the secretary shal MA Department of to propose for promulgation legislative rules establishing guidelines and procedures regarding reasonable levels of MOREA lightedian and volatile organic compounds relating to drilling horizontal wells, including reasonable means of mitigating such factors, if necessary.

#### Water Well Testing:

Pursuant to West Virginia Code § 22-6A-10(d), notification shall be made, with respect to surface landowners identified in subsection (b) or water purveyors identified in subdivision (5), subsection (b) of this section, of the opportunity for testing their water well. The operator shall provide an analysis to such surface landowner or water purveyor at their request.

#### Water Testing Laboratories:

Pursuant to West Virginia Code § 22-6A-10(i), persons entitled to notice pursuant to subsection (b) of this section may contact the department to ascertain the names and locations of water testing laboratories in the subject area capable and qualified to test water supplies in accordance with standard accepted methods. In compiling that list of names the department shall consult with the state Bureau for Public Health and local health departments. A surface owner and water purveyor has an independent right to sample and analyze any water supply at his or her own expense. The laboratory utilized by the operator shall be approved by the agency as being certified and capable of performing sample analyses in accordance with this section.

#### Rebuttable Presumption for Contamination or Deprivation of a Fresh Water Source or Supply:

W. Va. Code § 22-6A-18 requires that (b) unless rebutted by one of the defenses established in subsection (c) of this section, in any action for contamination or deprivation of a fresh water source or supply within one thousand five hundred feet of the center of the well pad for horizontal well, there is a rebuttable presumption that the drilling and the oil or gas well or either was the proximate cause of the contamination or deprivation of the fresh water source or supply. (c) In order to rebut the presumption of liability established in subsection (b) of this section, the operator must prove by a preponderance of the evidence one of the following defenses: (1) The pollution existed prior to the drilling or alteration activity as determined by a predrilling or prealteration water well test. (2) The landowner or water purveyor refused to allow the operator access to the property to conduct a predrilling or prealteration water well test. (3) The water supply is not within one thousand five hundred feet of the well. (4) The pollution occurred more than six months after completion of drilling or alteration activities. (5) The pollution occurred as the result of some cause other than the drilling or alteration activity. (d) Any operator electing to preserve its defenses under subdivision (1), subsection (c) of this section shall retain the services of an independent certified laboratory to conduct the predrilling or prealteration water well test. A copy of the results of the test shall be submitted to the department and the surface owner or water purveyor in a manner prescribed by the secretary. (e) Any operator shall replace the water supply of an owner of interest in real property who obtains all or part of that owner's supply of water for domestic, agricultural, industrial or other legitimate use from an underground or surface source with a comparable water supply where the secretary determines that the water supply has been affected by contamination, diminution or interruption proximately caused by the oil or gas operation, unless waived in writing by that owner. (f) The secretary may order the operator conducting the oil or gas operation to: (1) Provide an emergency drinking water supply within twenty-four hours; (2) Provide temporary water supply within seventy-two hours; (3) Within thirty days begin activities to establish a permanent water supply or submit a proposal to the secretary outlining the measures and timetables to be used in establishing a permanent supply. The total time in providing a permanent water supply may not exceed two years. If the operator demonstrates that providing a permanent replacement water supply cannot be completed within two years, the secretary may extend the time frame on case-by-case basis; and (4) Pay all reasonable costs incurred by the real property owner in securing a water supply. (g) A person as described in subsection (b) of this section aggrieved under the provisions of subsections (b), (e) or (f) of this section may seek relief in court... (i) Notwithstanding the denial of the operator of responsibility for the damage to the real property owner's water supply or the status of any appeal on determination of liability for the damage to the real property owner's water supply, the operator may not discontinue providing the required water service until authorized to do so by the secretary or a court of competent jurisdiction.

#### Written Comment:

Pursuant to West Virginia Code § 22-6A-11(a), all persons described in subsection (b), section ten of this article may file written comments with the secretary as to the location or construction of the applicant's proposed well work within thirty days after the application is filed with the secretary. All persons described in West Virginia Code § 22-6A-10(b) may file written comments as to the location or construction of the applicant's proposed well work to the Secretary at:

Chief, Office of Oil and Gas Department of Environmental Protection 601 57<sup>th</sup> St. SE Charleston, WV 25304 (304) 926-0450

Such persons may request, at the time of submitting written comments, notice of the permit decision and a list of persons qualified to test water. NOTE: YOU ARE NOT REQUIRED TO FILE ANY COMMENT.



WW-6A (8-13) API NO. 47- -OPERATOR WELL NO. 1H Well Pad Name: McClellarr

#### Time Limits and Methods for Filing Comments.

The law requires these materials to be served on or before the date the operator files its Application. You have **THIRTY (30) DAYS** after the filing date to file your comments. Comments must be filed in person or received in the mail by the Chief's office by the time stated above. You may call the Chief's office to be sure of the date. Check with your postmaster to ensure adequate delivery time or to arrange special expedited handling. If you have been contacted by the well operator and you have signed a "voluntary statement of no objection" to the planned work described in these materials, then the permit may be issued at any time.

Pursuant to West Virginia Code § 22-6A-11(c)(2), Any objections of the affected coal operators and coal seam owners and lessees shall be addressed through the processes and procedures that exist under sections fifteen, seventeen and forty, article six of this chapter, as applicable and as incorporated into this article by section five of this article. The written comments filed by the parties entitled to notice under subdivisions (1), (2), (4), (5) and (6), subsection (b), section ten of this article shall be considered by the secretary in the permit issuance process, but the parties are not entitled to participate in the processes and proceedings that exist under sections fifteen, seventeen or forty, article six of this chapter, as applicable and as incorporated into this article by section five of this article.

#### **Comment Requirements**

Your comments must be in writing and include your name, address and telephone number, the well operator's name and well number and the approximate location of the proposed well site including district and county from the application. You may add other documents, such as sketches, maps or photographs to support your comments.

Disclaimer: All comments received will be placed on our web site http://www.dep.wv.gov/oil-and-gas/Horizontal-

<u>Permits/Pages/default.aspx</u> and the applicant will automatically be forwarded an email notice that such comments have been submitted. The applicant will be expected to provide a response to comments submitted by any surface owner, water purveyor or natural gas storage operator noticed within the application.

#### Permit Denial or Condition

The Chief has the power to deny or condition a well work permit. Pursuant to West Virginia Code § 22-6A-8(d), the permit may not be issued or be conditioned, including conditions with respect to the location of the well and access roads prior to issuance if the director determines that:

- (1) The proposed well work will constitute a hazard to the safety of persons;
- (2) The plan for soil erosion and sediment control is not adequate or effective;
- (3) Damage would occur to publicly owned lands or resources; or
- (4) The proposed well work fails to protect fresh water sources or supplies.

A permit may also be denied under West Virginia Code § 22-6A-7(k), the secretary shall deny the issuance of a permit if the secretary determines that the applicant has committed a substantial violation of a previously issued permit for a horizontal well, including the applicable erosion and sediment control plan associated with the previously issued permit, or a substantial violation of one or more of the rules promulgated under this article, and in each instance has failed to abate or seek review of the violation within the time prescribed by the secretary pursuant to the provisions of subdivisions (1) and (2), subsection (a), section five of this article and the rules promulgated hereunder, which time may not be unreasonable.

Pursuant to West Virginia Code § 22-6A-10(g), any person entitled to submit written comments to the secretary pursuant to subsection (a), section eleven of this article, shall also be entitled to receive from the secretary a copy of the permit as issued or a copy of the order modifying or denying the permit if the person requests receipt of them as a part of the written comments submitted concerning the permit application. Such persons may request, at the time of submitting written comments, notice of the permit decision and a list of persons qualified to test water.

RECEIVED Office of Oil and Gas

AUG 1 6 2021

WV Department of Environmental Protection

WW-6A (8-13) API NO. 47- OPERATOR WELL NO. 1H
Well Pad Name: McClellan

#### Notice is hereby given by:

 tor: Northeast Natural Energy LLC 304-212-0422	
lley@nne-llc.com	

Address: 70	707 Virginia Street E, Suite 1200			
Charleston, W	V 25301			
Facsimile:	304-241-5972			

#### **Oil and Gas Privacy Notice:**

The Office of Oil and Gas processes your personal information, such as name, address and telephone number, as part of our regulatory duties. Your personal information may be disclosed to other State agencies or third parties in the normal course of business or as needed to comply with statutory or regulatory requirements, including Freedom of Information Act requests. Our office will appropriately secure your personal information. If you have any questions about our use or your personal information, please contact DEP's Chief Privacy Officer at <u>depprivacyofficer@wv.gov</u>.

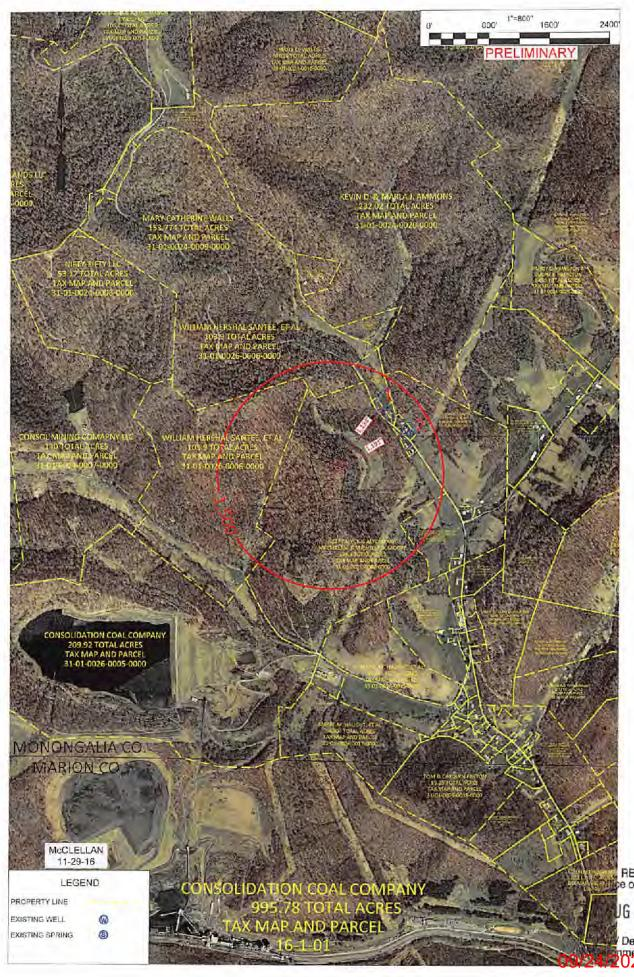
address =	OFFICIAL SEAL =
E WEST	NOTARY PUBLIC E
II Shan I	
三都有效	STATE OF WEST VIRGINIA Kristen Brooks
E A L L L Road in	Northeast Natural Energy LLC =
	48 Donley St., Suite 601
E Will Front &	Morgantown, WV 26501 Ξ
= Courses	My Commission Expires Aug. 10, 2023
Ennonnin	Ξ

Linh	1
Subscribed and sworn before me this High day of	149051,2021
Kristen Brook	Notary Public
My Commission Expires Aug. 10, 2023	<u> </u>

RECEIVED Office of Oil and Gas

AUG 1 6 2021

WV Department of Environmental Protection



RECEIVED

UG 16 2021

Department of

### McClellan 1H

#### Surface Owner(s):

Klondike Real Estate Partnership 107 2<sup>nd</sup> Avenue Columbia, TN 38401

### Surface Owner(s) - Road and/or Other Disturbance:

Klondike Real Estate Partnership 107 2<sup>nd</sup> Avenue Columbia, TN 38401

#### Coal Owner(s) or Lessee(s):

Murray Energy Corporation & Consolidation Coal Company 46226 National Road St. Clairsville, OH 43950

PT Power LLC PO Box 605 Milton, WV 25541

#### Coal Operator(s)

Murray Energy Corporation & Consolidation Coal Company 46226 National Road St. Clairsville, OH 43950

#### Surface Owner of Water Well and/or Water Purveyor(s)

Mary C. Walls 26 Log Cabin Lane Bridgeport, WV 26330

Mildred T. Greene 3161 Crossroads Road Fairview, WV 26570 RECEIVED Office of Oil and Gas

AUG 16 2021

WV Department of Environmental Protection

#### STATE OF WEST VIRGINIA DEPARTMENT OF ENVIRONMENTAL PROTECTION, OFFICE OF OIL AND GAS NOTICE OF ENTRY FOR PLAT SURVEY

Notice Time entry	Requirement:	Notice shall be prov	vided at least SEVEN (7) d	ays but no more than	FORTY-FIV	E (45) days prior to
Date of Noti	ce: 6/8/2016	Date of Plan	nned Entry: <u>6/15/2016</u>			RECEIVED Office of Oil and Gas
Delivery me	thod pursuant	to West Virginia C	ode § 22-6A-10a			AUG 16 2021
		DECIRTERED		IVEDV THAT DE	OLIDES A	AUG 10 2021
D PERSO SERVIC		REGISTERED MAIL	METHOD OF DE RECEIPT OR SIG	NATURE CONFIRI		WV Department of Environmental Protection
on to the surf but no more to beneath such owner of min and Sediment Secretary, wh enable the su	ace tract to cond han forty-five d tract that has fil erals underlying t Control Manua tich statement sl	duct any plat survey: lays prior to such en- led a declaration pur- g such tract in the co al and the statutes an hall include contact obtain copies from the	Prior to filing a permit appl s required pursuant to this a try to: (1) The surface own suant to section thirty-six, ounty tax records. The noti id rules related to oil and gainformation, including the secretary.	article. Such notice size of such tract; (2) to article six, chapter tw se shall include a sta as exploration and pr	hall be provided o any owner or venty-two of thi tement that cop oduction may b	d at least seven days lessee of coal seams is code; and (3) any ies of the state Erosion e obtained from the
	CE OWNER(s)			L OWNER OR LES	SSEE	
Name: see atta						
					-	
Name:				Seles and Subserve		
Address:				ERAL OWNER(s)		
Nama			Name: se	e attached		
Address:			_ Address:			
Address				ch additional forms if nec	essary	-
Notice is he Pursuant to V a plat survey State:		ode § 22-6A-10(a), n and as follows:	otice is hereby given that t Approx. Lati	ne undersigned well tude & Longitude:	operator is plan 39.6216, -80.2786	ning entry to conduct
County:	Monongalia		Public Road	Access:	SR 15/7 (Harvey Ru	n Road)
District:	Battelle		Watershed:		Upper Monongahela	River
Quadrangle:	Mannington		Generally us	ed farm name:	McClellan	
may be obtain Charleston, V	ned from the Sec VV 25304 (304-	cretary, at the WV D -926-0450). Copies	Manual and the statutes and Department of Environment of such documents or addi wv.gov/oil-and-gas/pages.	al Protection headqu tional information re	arters, located a	tt 601 57th Street, SE,
Notice is he	reby given by					
Well Operato			Address:	707 Virginia Street East,	Suite 1200	
Telephone:	(304) 212-0422			Charleston, WV 25301		
Email:	hmedley@nne-lld	com	Facsimile:	(304) 241-5972		

#### Oil and Gas Privacy Notice:

The Office of Oil and Gas processes your personal information, such as name, address and telephone number, as part of our regulatory duties. Your personal information may be disclosed to other State agencies or third parties in the normal course of business or as needed to comply with statutory or regulatory requirements, including Freedom of Information Act requests. Our office will appropriately secure your personal information. If you have any questions about our use or your personal information, please contact DEP's Chief Privacy Officer at <u>depprivacyofficer@wv.gov</u>.



## McClellan Pad

#### Surface Owner - Drill Site/Access Road

Nettiealyce McClellan and Michelle D. Moord 113 Poplar Street Dickson, TN 37055

Alycemarie McClellan 3601 N. Highland Ave. Tampa, FL 33603

#### Mineral Owner

Barbara June Sutton 2228 Decature Road Wilmington, DE 19810

Stephen R. Sutton and Douglas B. Sutton 591 Henderson Road Bel Air, MD 21204

Eric Carl Malmgren 228 1<sup>st</sup> Ave Estell Manor, NJ 08319

#### Coal Owner

Consol Mining Company LLC CNX Center 1000 Consol Energy Drive Canonsburg, PA 15317

Murray Energy Corporation 46226 National Road St. Clairsville, OH 43950 RECEIVED Office of Oil and Gas

AUG 16 2021

WV Department of Environmental Protection

Operator Well No. McClellan 1H

WW-6A4 (1/12)

### STATE OF WEST VIRGINIA DEPARTMENT OF ENVIRONMENTAL PROTECTION, OFFICE OF OIL AND GAS <u>NOTICE OF INTENT TO DRILL</u>

Pursuant to W. Va. Code § 22-6A-16(b), the Notice of Intent to Drill is only required if the notice requirements of W. Va. Code § 22-6A-10(a) have NOT been met or if the Notice of Intent to Drill requirement has NOT been waived in writing by the surface owner.

Notice Time Requirement: Notice shall be provided at least TEN (10) days prior to filing a permit application. Date of Notice: 08/04/2021 Date Permit Application Filed: 08/14/2021

Delivery method pursuant to West Virginia Code § 22-6A-16(b)

HAND	1	CERTIFIED MAIL
DELIVERY		RETURN RECEIPT REQUESTED

Pursuant to W. Va. Code § 22-6A-16(b), at least ten days prior to filing a permit application, an operator shall, by certified mail return receipt requested or hand delivery, give the surface owner notice of its intent to enter upon the surface owner's land for the purpose of drilling a horizontal well: *Provided*, That notice given pursuant to subsection (a), section ten of this article satisfies the requirements of this subsection as of the date the notice was provided to the surface owner: *Provided*, *however*, That the notice requirements of this subsection may be waived in writing by the surface owner. The notice, if required, shall include the name, address, telephone number, and if available, facsimile number and electronic mail address of the operator and the operator's authorized representative.

#### Notice is hereby provided to the SURFACE OWNER(s):

Name: Klondike Real Estate Partnership	Name:
Address: 107 2nd Ave.	Address:
Columbia, TN 38401	

#### Notice is hereby given:

Pursuant to West Virginia Code § 22-6A-16(b), notice is hereby given that the undersigned well operator has an intent to enter upon the surface owner's land for the purpose of drilling a horizontal well on the tract of land as follows:

State:	West Virginia	UTM NAD 83 E	asting:	561895.5	
County:	Monongalia	UTMINAD 83 N	orthing:	4386016.3	
District:	Battelle	Public Road Access	:	SR 15/7 (Harvey Run Road)	
Quadrangle:	Mannington	Generally used farm	name:	McClellan	
Watershed:	Upper Monongahela			Contract and the second	

#### This Notice Shall Include:

Pursuant to West Virginia Code § 22-6A-16(b), this notice shall include the name, address, telephone number, and if available, facsimile number and electronic mail address of the operator and the operator's authorized representative. Additional information related to horizontal drilling may be obtained from the Secretary, at the WV Department of Environmental Protection headquarters, located at 601 57<sup>th</sup> Street, SE, Charleston, WV 25304 (304-926-0450) or by visiting www.dep.wv.gov/oil-and-gas/pages/default.aspx.

#### Notice is hereby given by:

Well Operator:	Northeast Natural Energy LLC	Authorized Representative:	Holly Medley, Regulatory Ma	inager
Address:	707 Virginia Street E., Suite 1200	Address:	48 Donley Street, Suite 601	DECENTER
	Charleston, WV 25301		Morgantown, WV 26501	RECEIVED Office of Oil and Gas
Telephone:	304-414-7060	Telephone:	304-212-0422	
Email:	hmedley@nne-llc.com	Email:	hmedley@nne-llc.com	AUG 16 2021
Facsimile:	304-414-7061	Facsimile:	304-241-5972	
				WV Department of

Environmental Protection

#### Oil and Gas Privacy Notice:

The Office of Oil and Gas processes your personal information, such as name, address and telephone number, as part of our regulatory duties. Your personal information may be disclosed to other State agencies or third parties in the normal course of business or as needed to comply with statutory or regulatory requirements, including Freedom of Information Act requests. Our office will appropriately secure your personal information. If you have any questions about our use or your personal information, please contact DEP's Chief Privacy Officer at <u>depprivacyofficer@wv.gov</u>.



#### STATE OF WEST VIRGINIA DEPARTMENT OF ENVIRONMENTAL PROTECTION, OFFICE OF OIL AND GAS NOTICE OF PLANNED OPERATION

Notice Time Requirement: notice shall be provided no later than the filing date of permit application. RECEIVED Date of Notice: 08/04/2021 Date Permit Application Filed: 08/14/2021 Office of Oil and Gas AUG 16 2021 Delivery method pursuant to West Virginia Code § 22-6A-16(c) HAND CERTIFIED MAIL

RETURN	RECEIPT	REQUESTED

DELIVERY

WV Department of Environmental Protection

Pursuant to W. Va. Code § 22-6A-16(c), no later than the date for filing the permit application, an operator shall, by certified mail return receipt requested or hand delivery, give the surface owner whose land will be used for the drilling of a horizontal well notice of the planned operation. The notice required by this subsection shall include: (1) A copy of this code section; (2) The information required to be provided by subsection (b), section ten of this article to a surface owner whose land will be used in conjunction with the drilling of a horizontal well; and (3) A proposed surface use and compensation agreement containing an offer of compensation for damages to the surface affected by oil and gas operations to the extent the damages are compensable under article six-b of this chapter. (d) The notices required by this section shall be given to the surface owner at the address listed in the records of the sheriff at the time of notice.

#### Notice is hereby provided to the SURFACE OWNER(s)

(at the address listed in the records of the sheriff at the time of notice):

Name:	Klondike Real Estate Partnership		Name:	
Address:	107 2nd Ave.		Address:	
	Columbia, TN 38401	2		
		-		

#### Notice is hereby given:

Pursuant to West Virginia Code § 22-6A-16(c), notice is hereby given that the undersigned well operator has developed a planned operation on the surface owner's land for the purpose of drilling a horizontal well on the tract of land as follows:

State:	West Virginia	LITANIAD B2 Eas	ting:	561895,5	-
County:	Monongalia	<ul> <li>UTM NAD 83 Nor</li> </ul>	thing:	4386016.3	
District:	Battelle	Public Road Access:		SR 15/7 (Harvey Run Road)	
Quadrangle:	Mannington	Generally used farm r	name:	McClellan	
Watershed:	Upper Monongahela				

#### This Notice Shall Include:

Pursuant to West Virginia Code § 22-6A-16(c), this notice shall include: (1)A copy of this code section; (2) The information required to be provided by W. Va. Code § 22-6A-10(b) to a surface owner whose land will be used in conjunction with the drilling of a horizontal well; and (3) A proposed surface use and compensation agreement containing an offer of compensation for damages to the surface affected by oil and gas operations to the extent the damages are compensable under article six-b of this chapter. Additional information related to horizontal drilling may be obtained from the Secretary, at the WV Department of Environmental Protection headquarters, located at 601 57th Street, SE, Charleston, WV 25304 (304-926-0450) or by visiting www.dep.wv.gov/oil-andgas/pages/default.aspx.

Well Operator:	Northeast Natural Energy LLC	Address:	707 Virginia Street East, Suite 1200	
Telephone:	304-212-0422		Charleston, WV 25301	
Email:	hmedley@nne-lic.com	Facsimile:	304-241-5972	

#### **Oil and Gas Privacy Notice:**

The Office of Oil and Gas processes your personal information, such as name, address and telephone number, as part of our regulatory duties. Your personal information may be disclosed to other State agencies or third parties in the normal course of business or as needed to comply with statutory or regulatory requirements, including Freedom of Information Act requests. Our office will appropriately secure your personal information. If you have any questions about our use or your personal information, please contact DEP's Chief Privacy Officer at depprivacyofficer@wv.gov.

## STATE OF WEST VIRGINIA DEPARTMENT OF ENVIRONMENTAL PROTECTION, OFFICE OF OIL AND GAS VOLUNTARY STATEMENT OF NO OBJECTION

#### Instructions to Persons Named on Page WW-6A

The well operator named on page WW-6A is applying for a permit from the State of West Virginia to conduct oil or gas well work. Well work permits are valid for twenty-four (24) months. Please contact the listed well operator and the Office of Oil and Gas if you do not own any interest in the listed surface tract.

#### **Comment and Waiver Provisions**

Pursuant to West Virginia Code § 22-6A-11(a), all persons described in subsection (b), section ten of this article may file written comments with the secretary as to the location or construction of the applicant's proposed well work within thirty days after the application is filed with the secretary.

Pursuant to West Virginia Code § 22-6A-8(b) No permit may be issued less than thirty days after the filing date of the application for any well work except plugging or replugging; and no permit for plugging or replugging may be issued less than five days after the filing date of the application except a permit for plugging or replugging a dry hole: *Provided*, That if the applicant certifies that all persons entitled to notice of the application under the provisions of subsection (b), section ten of this article have been served in person or by certified mail, return receipt requested, with a copy of the well work application, including the erosion and sediment control plan, if required, and the well plat, and further files written statements of no objection by all such persons, the secretary may issue the well work permit at any time.

### **VOLUNTARY STATEMENT OF NO OBJECTION**

I, Steve Bair	, hereby state that I have read	the Instructions to	o Persons Na	med on Page WW-6A and the associated
provisions list	ed above, and that I have received copies of a			
	attachments consisting of pages one (1) through			
required, and	the well plat, all for proposed well work on the	tract of land as fol	lows:	
State:	West Virginia	UTM NAD 83	Easting:	561895.5
County:	Monongalia	UTMINAD 85	Northing:	4386016.3
District:	Battelle	Public Road Acc	ess:	SR 15/7 (Harvey Run Rd)
Quadrangle:	Mannington	Generally used f	arm name:	McClellan
Watershed:	Upper Monongahela			

I further state that I have no objection to the planned work described in these materials, and I have no objection to a permit being issued on those materials.

*Please check the box that applies	FOR EXECUTION BY A NATURAL PERSON
SURFACE OWNER	Signature:
□ SURFACE OWNER (Road and/or Other Disturbance)	Print Name: Date:
□ SURFACE OWNER (Impoundments/Pits)	FOR EXECUTION BY A CORPORATION, ETC.
COAL OWNER OR LESSEE	Company: American Consolidated Natural Resources
COAL OPERATOR	By: Steve Bair Its: Coal. Oil and Gas Relations Manager
WATER PURVEYOR	Signature: Mile Date: 08/24/2021
OPERATOR OF ANY NATURAL GAS STORAGE FIELD	Date: 08/24/2021

#### **Oil and Gas Privacy Notice:**

The Office of Oil and Gas processes your personal information, such as name, address and telephone number, as part of our regulatory duties. Your personal information may be disclosed to other State agencies or third parties in the normal course of business or as needed to comply with statutory or regulatory requirements, including Freedom of Information Act requests. Our office will appropriately secure your personal information. If you have any questions about our use or your personal information, please contact DEP's Chief Privacy Officer at depprivacyofficer@wv.gov.





## WEST VIRGINIA DEPARTMENT OF TRANSPORTATION **Division of Highways**

1900 Kanawha Boulevard East • Building Five • Room 110 Charleston, West Virginia 25305-0430 • (304) 558-3505

Byrd E. White, III Secretary of Transportation/ **Commissioner of Highways** 

Jimmy Wriston, P. E. Deputy Secretary/ **Deputy Commissioner** 

July 1, 202)

James A. Martin, Chief Office of Oil and Gas Department of Environmental Protection 601 57th Street, SE Charleston, WV 25304

RECEIVED Office of Oil and Gas

AUG 16 2021

WV Department of

Environmental Protection

Subject: DOH Permit for the McClellan Pad, Monongalia County McClellan 1H Well Site

Dear Mr. Martin,

This well site will be accessed from a DOH permit #04-2016-0674 which has been issued to Northeast Natural Energy LLC for access to the State Road for a well site located off Monongalia County Route 15/7 SLS MP 0.564.

This operator is in compliance with §22-6A-20 of the WV Code. Operator has signed a DISTRICT WIDE OIL AND GAS ROAD MAINTENANCE BONDING AGREEMENT and provided the required Bond. This operator is currently in compliance with the DOH OIL AND GAS POLICY dated October 1, 2018. This letter is valid for permitting purposes for one year from the date of this letter.

Very Truly Yours,

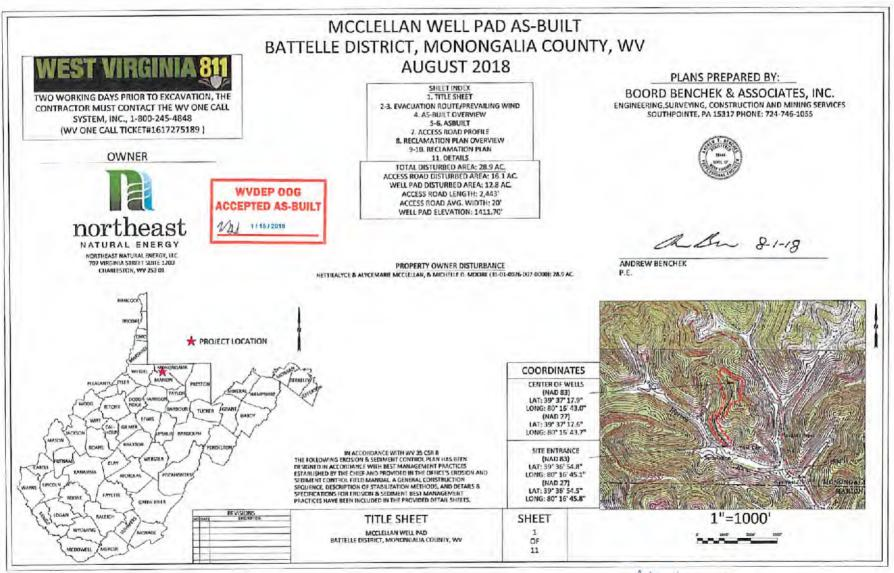
Jary K. Clayton

Gary K. Clayton, P.E. **Regional Maintenance Engineer** Central Office O&G Coordinator

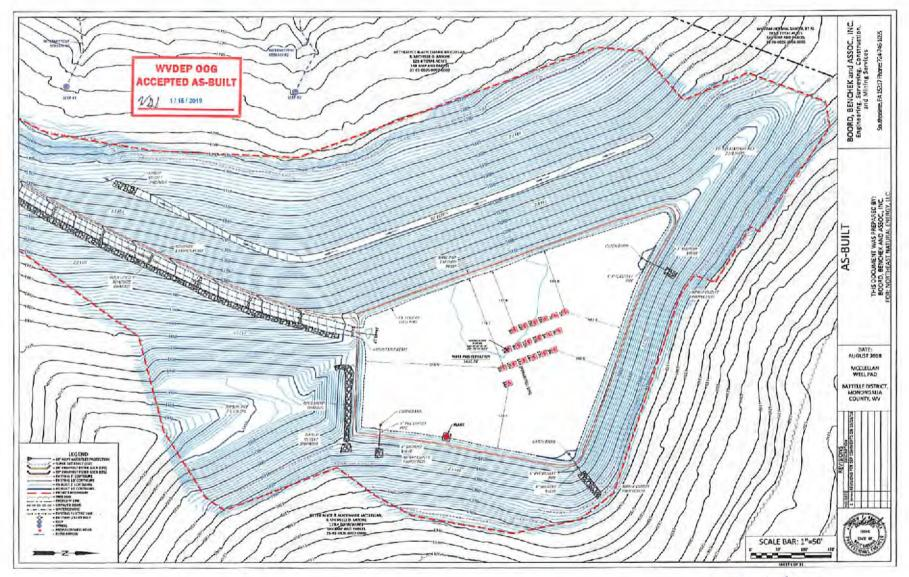
Kristen Brooks Cc: Northeast Natural Energy CH, OM, D-4 File

## Planned Additives To Be Used In Fracturing Stimulations

Trade Name	Purpose	Ingredients	Cemical Abstract Service Numner (CAS#)
Water	Carrier	Water	7732-18-5
HCI, 10.1-15%	Acidizing	Hydrochloric Acid Water	7647-01-0 7732-18-5
Alpha 1427	Biocide	Alkyl Dimethyl Benzyl Ammonium Chloride (C12-16) Ethanol Glutaraldehyde Quaternary Ammonium Chloride Water	68424-85-1 64-17-5 111-30-8 7173-51-5 7732-18-5
Enzyme G-NE	Breaker	Hemicellulase Enzyme Concentrate Water	9025-56-3 7732-18-5
CI-14	Corrosion Inhibitor	Fatty Acids Methanol Olefin Polyozyalkylenes Propargyl Alcohol	NA 67-56-1 NA NA 107-19-7
GW-3LDF	Gelling Agent	Guar Gum Petroleum Distillate Blend	9000-30-0 CBI
FRW-18	Friction Reducer	Hydrotreated Light Distillate	64742-47-8
Ferrotrol 300L	Iron Crontrol	Citric Acid	77-92-9
Sand, White, 40/70	Proppant	Cystalline Silica (Quartz)	14808-60-7
Sand, White, 100 mesh	Proppant	Cystalline Silica (Quartz)	14808-60-7
Scaletrol 720	Scale Inhibitor	Diethylene Glycol	111-46-6



HOK 1/14/2019



MOK 1/14/2019

