

#### west virginia department of environmental protection

Office of Oil and Gas 601 57th Street, S.E. Charleston, WV 25304 (304) 926-0450 fax: (304) 926-0452

Harold D. Ward, Cabinet Secretary www.dep.wv.gov

Friday, September 17, 2021 WELL WORK PERMIT Horizontal 6A / New Drill

NORTHEAST NATURAL ENERGY LLC 707 VIRGINIA STREET EAST STE 1200 CHARLESTON, WV 25301

Re: Permit approval for MCCLELLAN 8H 47-061-01887-00-00

This well work permit is evidence of permission granted to perform the specified well work at the location described on the attached pages and located on the attached plat, subject to the provisions of Chapter 22 of the West Virginia Code of 1931, as amended, and all rules and regulations promulgated thereunder, and to any additional specific conditions and provisions outlined in the pages attached hereto. Notification shall be given by the operator to the Oil and Gas Inspector at least 24 hours prior to the construction of roads, locations, and/or pits for any permitted work. In addition, the well operator shall notify the same inspector 24 hours before any actual well work is commenced and prior to running and cementing casing. Spills or emergency discharges must be promptly reported by the operator to 1-800-642-3074 and to the Oil and Gas Inspector.

Please be advised that form WR-35, Well Operators Report of Well Work is to be submitted to this office within 90 days of completion of permitted well work, as should form WR-34 Discharge Monitoring Report within 30 days of discharge of pits, if applicable. Failure to abide by all statutory and regulatory provisions governing all duties and operations hereunder may result in suspension or revocation of this permit and, in addition, may result in civil and/or criminal penalties being imposed upon the operators.

Per 35 CSR 4-5.2.g this permit will expire in two (2) years from the issue date unless permitted well work is commenced. If there are any questions, please feel free to contact me at (304) 926-0450.

James A. Martin

Operator's Well Number: MCCLELLAN 8H

Farm Name: KLONDIKE REAL ESTATE P

U.S. WELL NUMBER: 47-061-01887-00-00

Horizontal 6A New Drill Date Issued: 9/17/2021

### **PERMIT CONDITIONS**

West Virginia Code § 22-6A-8(d) allows the Office of Oil and Gas to place specific conditions upon this permit. Permit conditions have the same effect as law. Failure to adhere to the specified permit conditions may result in enforcement action.

### **CONDITIONS**

- This proposed activity may require permit coverage from the United States Army Corps of Engineers
  (USACE). Through this permit, you are hereby being advised to consult with USACE regarding this proposed
  activity.
- 2. If the operator encounters an unanticipated void, or an anticipated void at an unanticipated depth, the operator shall notify the inspector within 24 hours. Modifications to the casing program may be necessary to comply with W. Va. Code § 22-6A-5a (12), which requires drilling to a minimum depth of thirty feet below the bottom of the void, and installing a minimum of twenty (20) feet of casing. Under no circumstance should the operator drill more than one hundred (100) feet below the bottom of the void or install less than twenty (20) feet of casing below the bottom of the void.
- 3. When compacting fills, each lift before compaction shall not be more than 12 inches in height, and the moisture content of the fill material shall be within limits as determined by the Standard Proctor Density test of the actual soils used in specific engineered fill, ASTM D698, Standard Test Method for Laboratory Compaction Characteristics of Soil Using Standard Effort, to achieve 95 % compaction of the optimum density. Each lift shall be tested for compaction, with a minimum of two tests per lift per acre of fill. All test results shall be maintained on site and available for review.
- 4. Operator shall install signage per § 22-6A-8g (6) (B) at all source water locations included in their approved water management plan within 24 hours of water management plan activation.
- 5. Oil and gas water supply wells will be registered with the Office of Oil and Gas and all such wells will be constructed and plugged in accordance with the standards of the Bureau for Public Health set forth in its Legislative rule entitled Water Well Regulations, 64 C.S.R. 19. Operator is to contact the Bureau of Public Health regarding permit requirements. In lieu of plugging, the operator may transfer the well to the surface owner upon agreement of the parties. All drinking water wells within fifteen hundred feet of the water supply well shall be flow tested by the operator upon request of the drinking well owner prior to operating the water supply well.
- 6. Pursuant to the requirements pertaining to the sampling of domestic water supply wells/springs the operator shall, no later than thirty (30) days after receipt of analytical data provide a written copy to the Chief and any of the users who may have requested such analyses.
- 7. 24 hours prior to the initiation of the completion process the operator shall notify the Chief or his designee.
- 8. During the completion process the operator shall monitor annular pressures and report any anomaly noticed to the chief or his designee immediately.
- 9. If any explosion or other accident causing loss of life or serious personal injury occurs in or about a well or well work on a well, the well operator or its contractor shall give notice, stating the particulars of the explosion or accident, to the oil and gas inspector and the Chief, within 24 hours of said accident.
- 10. During the casing and cementing process, in the event cement does not return to the surface, the oil and gas inspector shall be notified within 24 hours.

API Number:	

### **PERMIT CONDITIONS**

11. The operator shall provide to the Office of Oil and Gas the dates of each of the following within 30 days of their occurrence: completion of construction of the well pad, commencement of drilling, cessation of drilling, completion of any other permitted well work, and completion of the well. Such notice shall be provided by sending an email to DEPOOGNotify@wv.gov.

WW-6B (04/15)

API NO. 47	061	01887	
OPERAT	OR WELL	NO.	8H
Well Pa	d Name:	McClel	lan

## STATE OF WEST VIRGINIA DEPARTMENT OF ENVIRONMENTAL PROTECTION, OFFICE OF OIL AND GAS WELL WORK PERMIT APPLICATION

1) Well Operator:	Northeast	Natural Energy	LLC	494498281	Monongali	a Battelle	Mannington
•		-		Operator ID	County	District	Quadrangle
2) Operator's We	ll Number:	8H		Well l	Pad Name: Mc	Clellan	
3) Farm Name/Su	ırface Owne	er: McClellar	1	Public R	Road Access: S	R 15/7 (Har	vey Run Road)
4) Elevation, curr	ent ground:	1,412'	E	levation, propos	ed post-constru	ction: Existi	ng
5) Well Type (a	a) Gas $\frac{X}{X}$	<del></del>	Oil <u>N</u>	<b>Α</b> υ	nderground Sto	rage NA	
C	other N	Α					
(1	b)If Gas	Shallow >	<u> </u>	Deep	NA		_
	]	Horizontal >	<u> </u>				
6) Existing Pad: \	Yes or No	Yes					
7) Proposed Targ Marcellus, 8,00			), Antio	cipated Thicknes	s and Expected	Pressure(s):	
8) Proposed Total	l Vertical D	epth: 8,000'			<u>-</u>		
9) Formation at T			arcellu	\$			
10) Proposed Tot	al Measured	l Depth: 19	,069'				
11) Proposed Hor	rizontal Leg	Length: 10	,156'				
12) Approximate	Fresh Wate	r Strata Deptl	ns:	50'; 1,122'			
13) Method to De	etermine Fre	sh Water Dep	oths:	Drillers log fron	n offset wells		
14) Approximate	Saltwater D	Depths: 1,826	0'; 2,57	70'			
15) Approximate	Coal Seam	Depths: 1,10	07'				
16) Approximate	Depth to Po	ossible Void (	coal m	ine, karst, other	): NA		
17) Does Propose directly overlying				yes X	1	No	
(a) If Yes, provi	ide Mine Int	fo: Name:	Mari	on County Coa	l Company Mi	ne	RECEIVED Office of Oil and Gas
( ) == == <b>, p</b>		Depth:	1,10	7'			SEP 01 2021
		Seam:	Pitts	burgh	<del>-</del>		WV Department of Environmental Protection
		Owner:	Ame	rican Consolida	ated Natural R	esources	Totection

ΔDI	MO	47-	061		0188
MPI	NO.	4/-	001	-	0100

Well Pad Name: McClellan

### 18)

### CASING AND TUBING PROGRAM

TYPE	ei	New		Walnut non A	POOTA CE. Ec.	INTERVALS:	CEMENT:
	( <u>in)</u>	or Used	Cirade	(Ib/ft)	Drilling (ft)	Lett in Well (ft)	Cu. Ft.)/CTS
Conductor	24"	New	NA	94.71	100'	100'	CTS
Fresh Water	13-3/8"	New	J-55	54.5	1,440'	1,410'	CTS
Coal					NA	NA	> Redrock Cover
Intermediate	9-5/8"	New	J-55	36	2,710'	2,680'	CTS
Production	5-1/2"	New	P-110	20	19,069'	19,039'	4518
Tubing	2-7/8"	New	P-110	6.5	NA	8,500'	NA
Liners	144		1				
	1			4.00			

Buyon Horin

TYPE	Size (in)	Wellbore Diameter (in)	Wall Thickness	Burst Pressure (psi)	Anticipated Max. Internal	Cement Type	Cement Yield
Conductor	24"	32"	.375"	NA	NA	Class A	1.19
Fresh Water	13-3/8"	17 1/2"	.38"	2,730	500	Class A	1.19
Coal							
Intermediate	9-5/8"	12 3/8"	395"	3 520	2 800	Class A	1 19
Production	5-1/2"	8 3/4"	.361"	14,360	11,500	50:50 Poz	1.16
Tubing	2-7/8"	NA	.217"	13,870	NA	NA	NA
Liners							

### **PACKERS**

Kind:	4)	
Sizes:		
Depths Set:		

RECEIVED Office of Oil and Gas

SEP 01 2021

WV Department of Environmental Protection

Page 2 of 3

WW-6B (10/14)

API NO. 474 071 0 6 1 0 1 8 8 7
OPERATOR WELL NO. 8H
Well Pad Name: McClellan

19) Describe proposed well work, including the drilling and plugging back of any pilot hole:

Utilize auger rig to set cellar & conductor. The conductor will be grouted with cement to surface.

Mobilize top hole drilling rig. Drill surface section on air. Run surface (freshwater & coal string) casing to desired depth. The surface section will not penetrate sea level. Surface casing will be cemented to surface. Drill intermediate section on air. Run intermediate casing to desired depth. Intermediate casing will be cemented to surface. Drill on air the production section to the start of the curve (KOP). The well will be loaded with synthetic oil base drilling mud (SOBM). Demobilize top hole rig. Mobilize horizontal drilling rig. Finish drilling the production section utilizing MWD surveys and geosteering practices to maintain the wellbore in the Marcellus shale and prevent anti-collision. Production casing will be ran to TD and cement top will be inside the intermediate casing.

20) Describe fracturing/stimulating methods in detail, including anticipated max pressure and max rate:

A cement bond log will determine the top of production casing cement.

The production casing will be pressure tested. The hydraulic fracturing equipment will then open the toe sleeves and begin pumping the first stage. The plug-and-perf method will be used for the remaining stages. The max anticipated pressure during frac is 11,200psi and a max rate of 90bpm. After frac, the drillout rig will drill all plugs out of the well. Land production tubing at desired depth. Then flowback well until ready to turn in line to production facilities.

21) Total Area to be disturbed, including roads, stockpile area, pits, etc., (acres): N/A

RECEIVED
Office of Oil and Gas

22) Area to be disturbed for well pad only, less access road (acres): N/A

AUG 16 2021

23) Describe centralizer placement for each casing string:

WV Department of Environmental Protection

Surface: shoe track & every 3rd joint to surface

Intermediate: shoe track & every 3rd joint to surface

Production: Rigid bow centralizers at shoe track & every other joint in the lateral to KOP. Bow springs

from KOP to surface every third joint.

24) Describe all cement additives associated with each cement type:

Surface string cement will be a Type 1 + Max 3% bwoc Calcium Chloride Fresh Water blend. Intermediate string cement will be a Type 1 Cement + Max 3% bwoc Calcium Chloride + Fresh Water. Production string cement will be (50:50) Poz (Fly Ash):Type I Cement with a gas migration additive.

25) Proposed borehole conditioning procedures:

Surface & intermediate on air will utilize high volumetric flow rates of air to ensure the wellbore is clean prior to TOH.

Production section will utilize synthetic oil based drilling mud to properly clean the wellbore. At TD, pump rate and rotation will be maximized and tripping will not begin until shakers flow clean. Production casing will be circulated prior to cementing to ensure a prepared wellbore for cement.

<sup>\*</sup>Note: Attach additional sheets as needed.

### Northeast Natural Energy LLC Mine Contingency Plan



09/24/2021

On all wells drilled, Northeast Natural Energy LLC ("NNE") has contingency strategies in place should an unanticipated void or mine be encountered while drilling the surface section of the well. If encountered, any accumulated gases will be diverted a safe distance away from the drilling operations through the blooey line and/or flare.

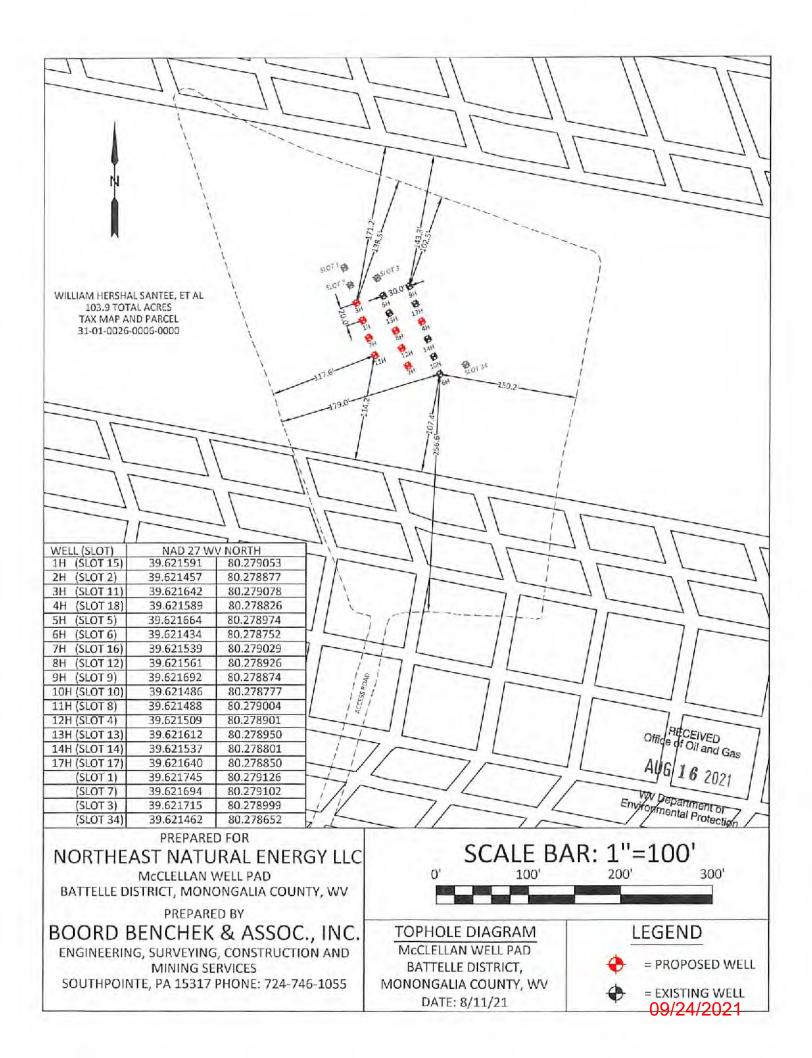
All casings programs submitted to the state incorporate the use of a 24" conductor over the previously used 20" that has long been the industry standard for a typical Marcellus design. The use of 24" conductor casing allows the use of a 22" bit to ream the surface hole, and drill 50' below the void to run a string of 18-5/8" 87.50#/ft J-55 through the section when needed.

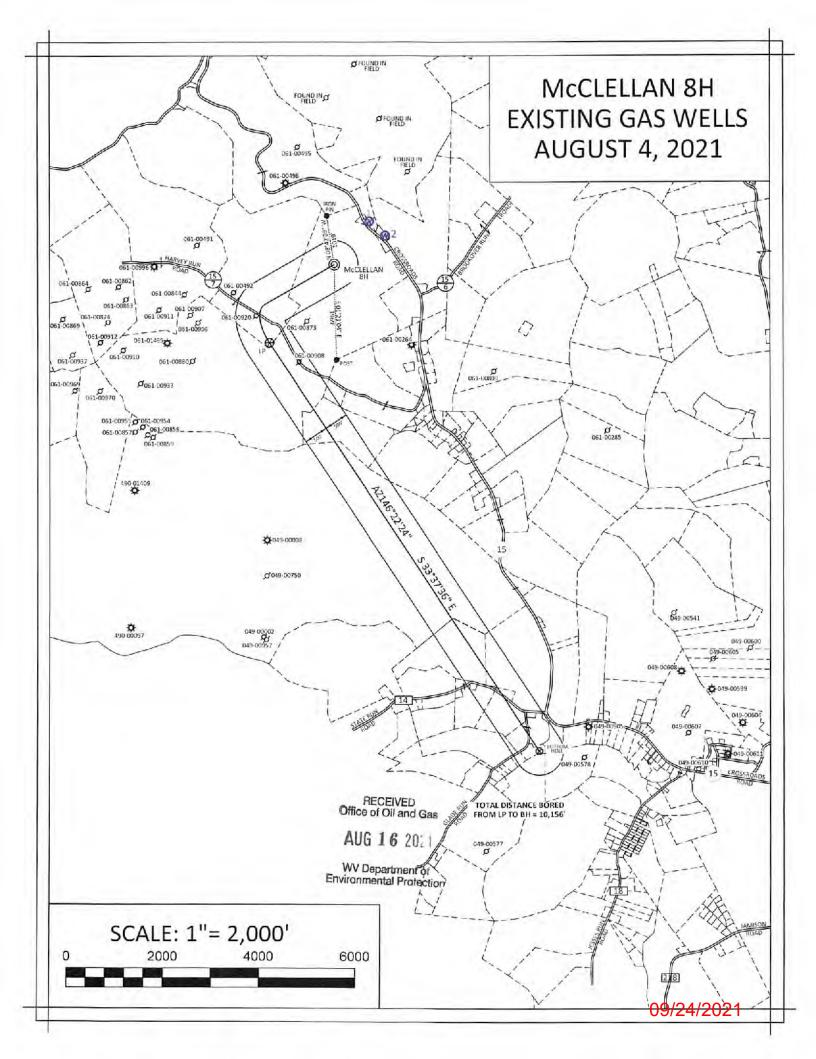
The 18-5/8" would be set 30-50' below the void with cement baskets placed directly above and below. The section of pipe below the void would be cemented using the balance method with 100% excess. The section above the void would be cemented separately by using remedial top fill techniques and 30% excess.

With the use of these string sizes and techniques, the surface and intermediate strings do not need to be altered. After a proper WOC time, the surface section of the well would continue to be drilled with a 17-1/2" bit and the 13-3/8" 54.50#/ft freshwater casing would be set at the originally permitted depth.

\*The diagram below visually shows the alternative casing plan should an unanticipated void be encountered.

#### Casing Schematic w/o Mine String Casing Schematic w/ Mine String 24" Conductor Set 10' Below 24" Conductor Set 10' Below Non-Compacted Soils Non-Compacted Soils 22" Hole Drilled to 50' Below 18-5/8" 87.5#/ft. J-55 BTC Set 30'-50' Below 17-1/2" Hole Drilled, 13-3/8" 54.5#/ ft. J-55 BTC/STC Set at Originally Permitted Depth 17-1/2" Hole Drilled, 13-3/8" 54.5#/ Cement-to-Surface ft. J-55 BTC/STC Set at Originally Permitted Depth Cement-to-Surface 12 1/4" Hole Drilled, 9-5/8" 40#/ft, J-55 **BRD LTC Set at Originally Permitted** 12 1/2" Hole Drilled, 9-5/8" 40#/ft. J-55 Depth 8RD LTC Set at Originally Permitted Cement-to-Surface Depth Cement-to-Surface 8 3/4" Drilled, 5-1/4" 20#/ft. P-110 BTC 8 1/4" Drilled, 5-1/4" 20#/ft. P-110 BTC Set at Originally Permitted Depth Set at Originally Permitted Depth Cemented Top Minimum 200' Inside of Cemented Top Minimum 200' Inside of Intermediate Casing Intermediate Casing RECEIVED Office of Oil and Gas AUG 16 2021 11/11 - IC WV Department of Environmental Protection





### McCLELLAN 8H AREA OF REVIEW

API Number	Well Name	Well Number	Operator	Latitude (NAD 83)	Longitude (NAD 83)	TMP	TVD	Comments
061-00920	Ruth Santee	7	Consolidation Coal Co.	39.618701	80.284486	1-26-6	3021'	Plugged 8/7/1989
061-00908	Consol Coal Co	NA	Consolidation Coal Co.	39.616091	80.281298	1-26-5	NA	Plugged 5/5/1989

RECEIVED Office of Oil and Gas

API Number 47 -	
Operator's Well No.	McClellan 8H

### STATE OF WEST VIRGINIA DEPARTMENT OF ENVIRONMENTAL PROTECTION OFFICE OF OIL AND GAS

### FLUIDS/ CUTTINGS DISPOSAL & RECLAMATION PLAN

Operator Name Northeast Natural Energy LLC OP Code 494498281	
Watershed (HUC 10) Upper Monongahela Quadrangle Mannington	
Do you anticipate using more than 5,000 bbls of water to complete the proposed well work? Yes V No	
Will a pit be used? Yes No ✓	
If so, please describe anticipated pit waste: N/A	
Will a synthetic liner be used in the pit? Yes No If so, what ml.? N/A	
Proposed Disposal Method For Treated Pit Wastes:	
Land Application	
Underground Injection ( UIC Permit Number)	
Reuse (at API Number unknown at this time, TBD	
Off Site Disposal (Supply form WW-9 for disposal location) Other (Explain	
Was Flagos San Attanhmant "A"	
Will closed loop system be used? If so, describe: Yes, Please See Attachment "A"	
Drilling medium anticipated for this well (vertical and horizontal)? Air, freshwater, oil based, etc. Vertical Air Curve & Horizontal - Oil Based	
-If oil based, what type? Synthetic, petroleum, etc. Synthetic Oil Based Mud	
Additives to be used in drilling medium? Organophillo Clay Viscosifiers, Lime, Unsaturated Fatty Acids, CaCl, Barite, Emusifiers, Mica LCM, Water Loss Agents	
Drill cuttings disposal method? Leave in pit, landfill, removed offsite, etc. Removed Offsite - Please See Attachment "A"	
-If left in pit and plan to solidify what medium will be used? (cement, lime, sawdust)	
-Landfill or offsite name/permit number? Please See Attachment "A"	
Permittee shall provide written notice to the Office of Oil and Gas of any load of drill cuttings or associated waste rejected at any West Virginia solid waste facility. The notice shall be provided within 24 hours of rejection and the permittee shall also disclose where it was properly disposed.	
I certify that I understand and agree to the terms and conditions of the GENERAL WATER POLLUTION PERMIT issued on August 1, 2005, by the Office of Oil and Gas of the West Virginia Department of Environmental Protection. I understand that the provisions of the permit are enforceable by law. Violations of any term or condition of the general permit and/or other applicable law or regulation can lead to enforcement action.  I certify under penalty of law that I have personally examined and am familiar with the information submitted on this application form and all attachments thereto and that, based on my inquiry of those individuals immediately responsible for obtaining the information, I believe that the information is true, accurate, and complete. I am aware that there are significant penalties for submitting false information, including the possibility of fine or imprisonment.  RECEIVED Office of Oil and Gas	
Company Official Signature + COL: Weck	
Company Official (Typed Name) Hollie M. Medley  WV Department of	
Company Official Title Regulatory Manager Environmental Protection	
Subscribed and sworn before me this 114h day of August 2021, 20  Cofficial SEAL NOTARY PUBLIC STATE OF WEST VIRGINIA Kristen Brooks  Notary Public STATE OF WEST VIRGINIA Kristen Brooks  Northeast Natural Energy LI 48 Donley St., Suite 601  My Commission expires August 10, 2023  My Commission Engines Aug. 10, 2	.C = 1023 = 11111

	atment: Acres Distu	rbed 28.9		_ Prevegetati	on pH TBD 5-7	
Lime 2	Tons/acre or t	to correct to pH	7			
Fertilizer type 19	)-19-19					
Fertilizer amount_	300	lbs/a	ıcre			
Mulch 2		Tons/acre	e			
		Seed N	<u> Mixtures</u>			
ר	Temporary			P	ermanent	
Seed Type	lbs/acre			Seed Type	lbs/acre	e
Orchard Grass	46		Orchard	Grass	46	
Red Clover	8		Red Clo	ver	8	
Perennial Rye	16		Perennia	al Rye	16	
Timothy 15	Annual Rye	15	Timothy	15	Annual Rye	15
Photocopied section of invo	olved 7.5' topographi					
Plan Approved by: \$\sqrt{\lambda}_*	upan Amin					
Plan Approved by:	yan Aun'					
Plan Approved by:	yan Ami					
Plan Approved by:	yan Ami					
Plan Approved by:	ym Aun					
Plan Approved by:	ym Aun					RE
Plan Approved by:	yan Aun					RE: Office of
Comments:						REC Office of AUG
Plan Approved by:				-//-21		REC Office of AUG WV Deg Environme

### Attachment A to WW-9

Northeast Natural Energy LLC ("NNE") plans to utilize a closed loop process for its drilling of the McClellan 8H well. Return flow from the well will be separated into its liquid and solid form. Liquids will be held in steel tanks and reused in the drilling and completion process or disposed of at an approved facility listed below. Solids removed from the stream will be diverted to steel half-round tanks where they will be solidified on site and taken to disposal as they are accumulated.

The Drill Cuttings will be taken to disposal at one or more of the following disposal/approved waste facilities, unless listed facilities are no longer approved to accept waste at time of disposal:

- Westmoreland Landfill (Tervita) Belle Vernon, PA (Permit # 100277)
- Meadowfill Landfill (Waste Management) Bridgeport, WV (Permit # SWF 103298)
- Max Environmental Yukon, PA (PAD004835146 and 301071)
- Max Environmental Bulger, PA (PAD059087072 and 301359)
- Chestnut Valley Landfill (Advanced Disposal) Export, PA (Permit # 101421)

NNE plans to reuse and recycle all flowback fluid and/or reach out to other operators in the area who may be able to reuse and recycle such fluid. However, in the event that reuse is not obtainable the fluid will be disposed of at one, or multiple, of the following disposal/approved waste facilities unless listed facilities are no longer approved to accept waste at time of disposal:

- Fairmont Brine Processing (WV NPDES #0116408)
- Green Hunter M. E. Elder 1 Disposal Well (Permit # 47-085-05151)
- Green Hunter Mason 1 Disposal Well (Permit #47-085-09721)
- Green Hunter Warren Disposal Well (Permit #34-121-2-3995)
- Green Hunter Travis Unit Disposal Well (Permit #34-121-2-4086)
- Viking Energy Corporation 20320 Disposal Well (Permit#47-039-02210)
- Ohio Oil Gathering Killbuck Disposal Well (Permit #34-075-24527)
- Ohio Oil Gathering Moran Disposal Well (Permit #34-089-24792)
- Ohio Oil Gathering Bells Run Disposal Well (Permit #34-167-29395)
- Ohio Oil Gathering Long Run Disposal Well (Permit #34-167-29658)
- Ohio Oil Gathering Newell Run Disposal Well (Permit #34-167-29685)
- Appalachian Oil Purchaser Greens Run Disposal Well (Permit #2D0732540)
- Appalachian Oil Purchaser BW#4 Disposal Well (Permit # 2D0732523)

RECEIVED
Office of Oil and Gas

AUG 16 2021

WV Department of Environmental Protection



Buyer Ham 8-11-21

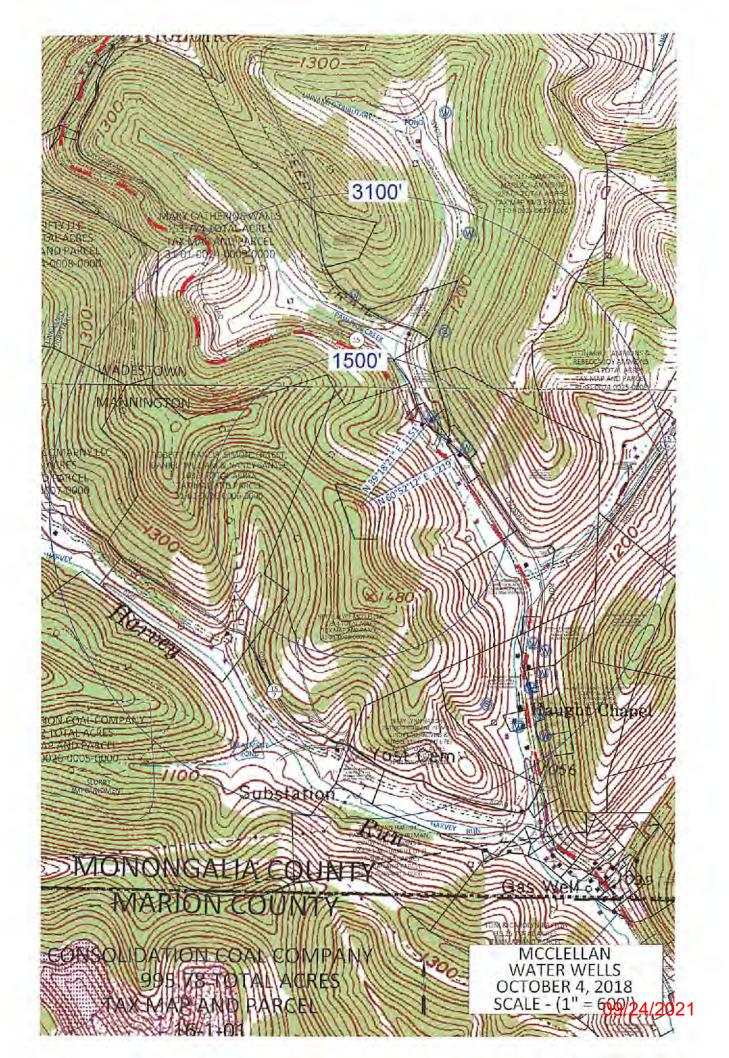
## McClellan 8H Site Safety Plan

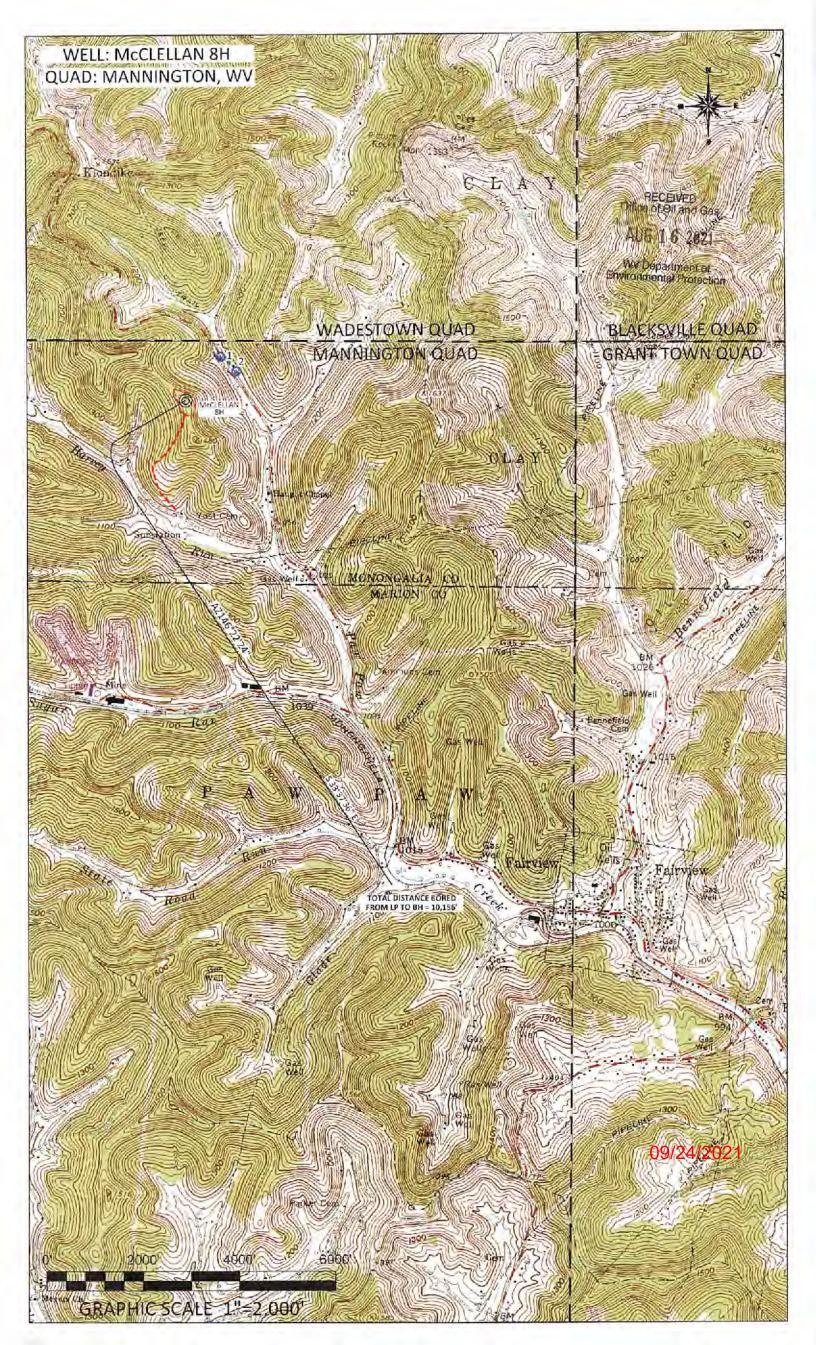
August 2021

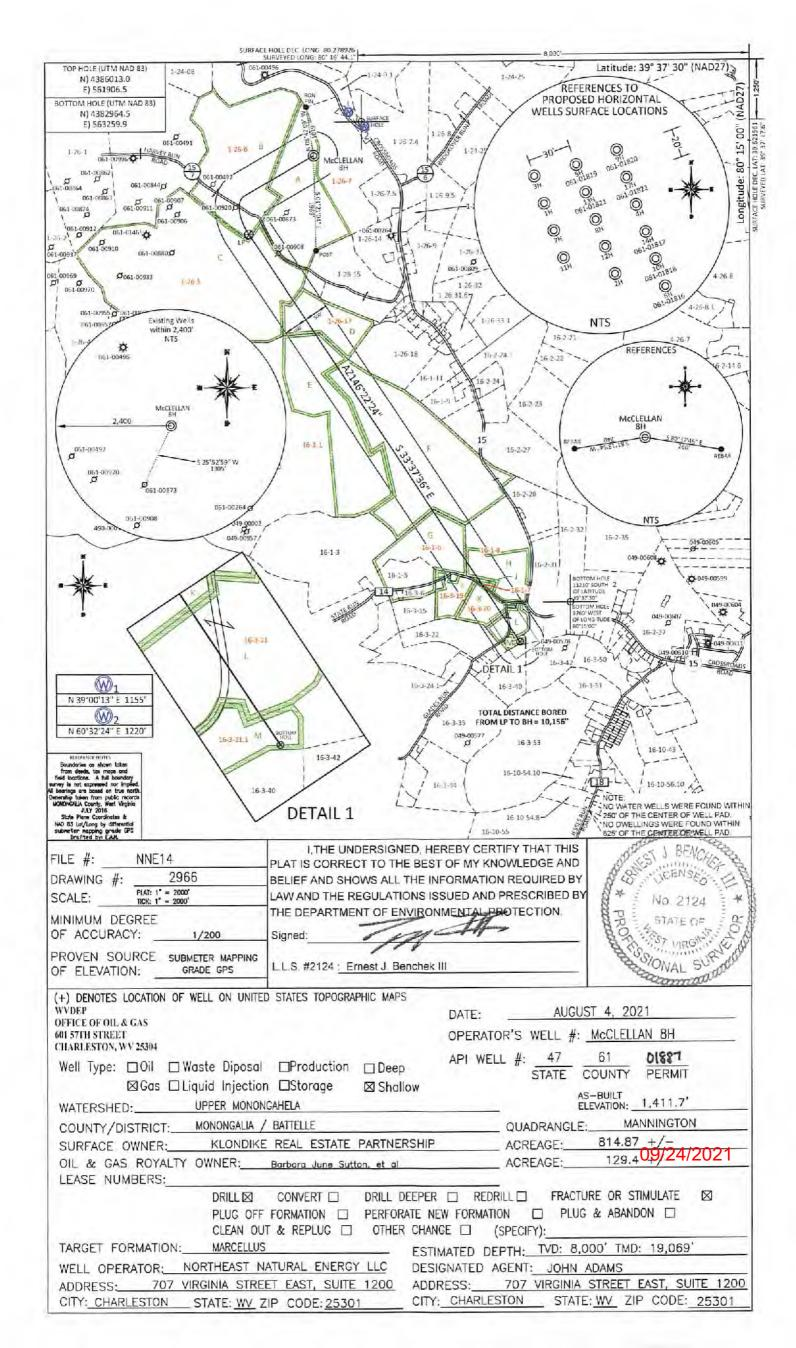
RECEIVED
Office of Oil and Gas

AUG 16 2021

WV Department of Environmental Protection





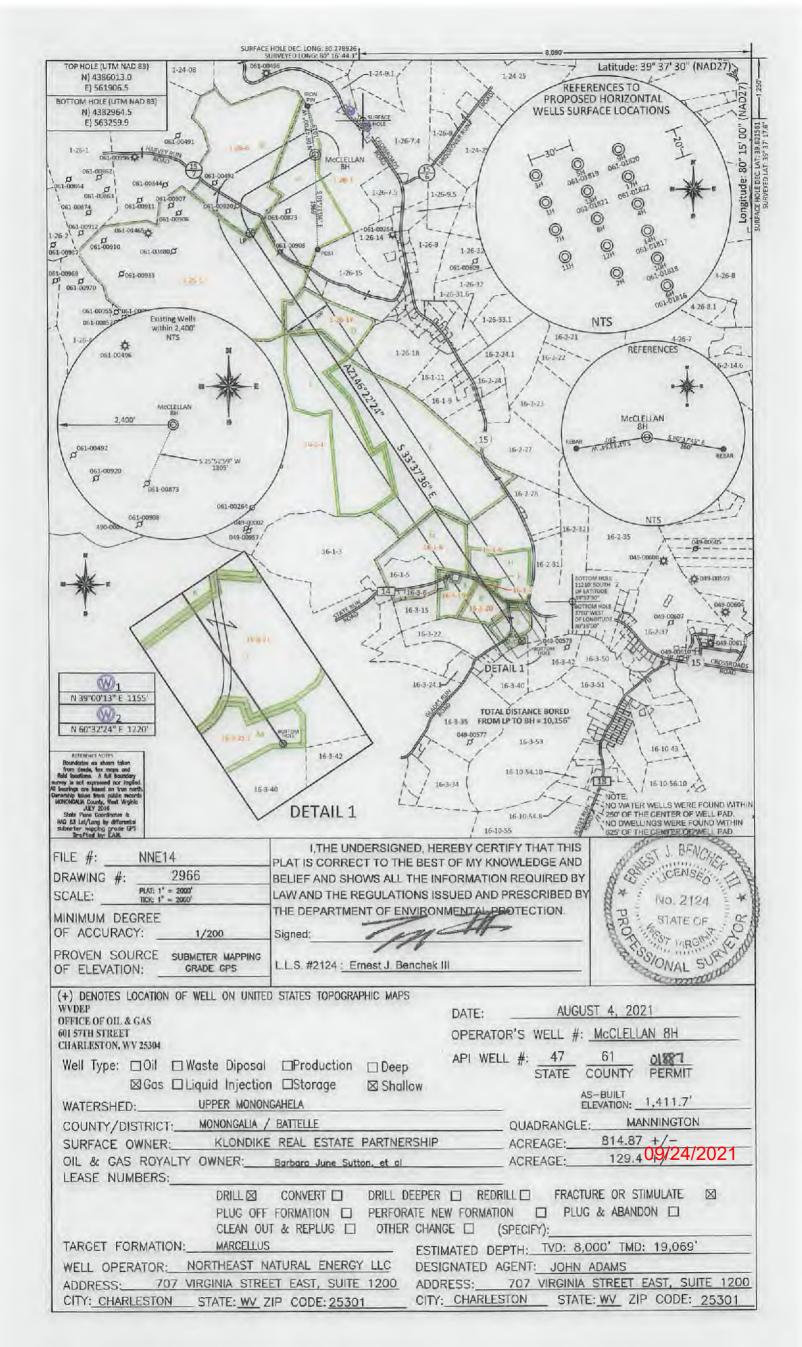


	PROPERTY OWNER INDEX
1-26-7	KLONDIKE REAL ESTATE PARTNERSHIP
1-26-6	RUTH E. SANTEE ET AL
1-26-5	CONSOL MINING COMPANY LLC
1-26-17	KELSI L. & PRESTON K. WILSON
16-1-1	CONSOLIDATION COAL COMPANY
16-1-6	IVA M. TUTTLE
16-1-8	CONSOLIDATION COAL COMPANY
16-3-19	AARON L. SKINNER
16-1-7	JOHN & SAVANNA SPENCER
16-3-20	PROPERTY OWNER NOT AVAILABLE
16-3-21	GARY L. & RUTH A. MOORE
6-3-21.1	SHIRLEY L. MOORE
3-19 -1-7 3-20 -3-21	AARON L. SKINNER JOHN & SAVANNA SPENCER PROPERTY OWNER NOT AVAILABLE GARY L. & RUTH A. MOORE

	LEASE INDEX		
Α	WV-061-004172-011	1	WV-049-005151-006
В	WV-061-004173-066	J	WV-049-005600-005
C	WV-061-005769-001	K	WV-049-005618-001
D	WV-061-004560-050	L	WV-049-005273-000
E	WV-049-004839-001	M	WV-049-005320-000
F	WV-049-004839-001		
G	WV-061-000146-001		
Н	WV-049-005482-001		

### 09/24/2021

FILE #:	NEE14	DATE: AUGUST 4, 2021
DRAWING #:	2966	OPERATOR'S WELL #: McCLELLAN 8H
SCALE:	N/A	API WELL #: 47 61 01987 PERMIT



	PROPERTY OWNER INDEX
1-26-7	KLONDIKE REAL ESTATE PARTNERSHIP
1-26-6	RUTH E. SANTEE ET AL
1-26-5	CONSOL MINING COMPANY LLC
1-26-17	KELSI L. & PRESTON K. WILSON
16-1-1	CONSOLIDATION COAL COMPANY
16-1-6	IVA M. TUTTLE
16-1-8	CONSOLIDATION COAL COMPANY
16-3-19	AARON L. SKINNER
16-1-7	JOHN & SAVANNA SPENCER
16-3-20	PROPERTY OWNER NOT AVAILABLE
16-3-21	GARY L. & RUTH A. MOORE
16-3-21.1	SHIRLEY L. MOORE

	LEASE INDEX		
A	WV-061-004172-011	1	WV-049-005151-006
В	WV-061-004173-066	1	WV-049-005600-005
C	WV-061-005769-001	K	WV-049-005618-001
D	WV-061-004560-050	L	WV-049-005273-000
E	WV-049-004839-001	M	WV-049-005320-000
F	WV-049-004839-001		
G	WV-061-000146-001		
H	WV-049-005482-001		

### 09/24/2021

FILE #: NEE14	DATE: AUGUST 4, 2021
DRAWING #:2966	OPERATOR'S WELL #: McCLELLAN 8H
SCALE:N/A	API WELL #: 47 61 COUNTY PERMIT

### INFORMATION SUPPLIED UNDER WEST VIRGINIA CODE Chapter 22, Article 6A, Section 5(a)(5) IN LIEU OF FILING LEASE(S) AND OTHER CONTINUING CONTRACT(S)

Under the oath required to make the verification on page 1 of this Notice and Application, I depose and say that I am the person who signed the Notice and Application for the Applicant, and that —

- (1) the tract of land is the same tract described in this Application, partly or wholly depicted in the accompanying plat, and described in the Construction and Reclamation Plan;
- (2) the parties and recordation data (if recorded) for lease(s) or other continuing contract(s) by which the Applicant claims the right to extract, produce or market the oil or gas are as follows:

ease Name or			4.004	4
Number	Grantor, Lessor, etc.	Grantee, Lessee, etc.	Royalty	Book/Page

See Attached

RECEIVED Office of Oil and Gas

AUG 1 6 2021

WV Department of Environmental Protection

### Acknowledgement of Possible Permitting/Approval In Addition to the Office of Oil and Gas

The permit applicant for the proposed well work addressed in this application hereby acknowledges the possibility of the need for permits and/or approvals from local, state, or federal entities in addition to the DEP, Office of Oil and Gas, including but not limited to the following:

- WV Division of Water and Waste Management
- WV Division of Natural Resources WV Division of Highways
- U.S. Army Corps of Engineers
- U.S. Fish and Wildlife Service
- · County Floodplain Coordinator

The applicant further acknowledges that any Office of Oil and Gas permit in no way overrides, replaces, or nullifies the need for other permits/approvals that may be necessary and further affirms that all needed permits/approvals should be acquired from the appropriate authority before the affected activity is initiated.

Well Operator: Northeast Natural Energy

By: Hollie Medley +000 · Operator:

Its: Regulatory Manager

Page 1 of 9

ract	Lease Number	Grantor, Lessor, etc.	Grantee, Lessee, etc.	Royalty	Book	Pag
A	WV-061-004172-011	Terry D. Atwood	Northeast Natural Energy, LLC	12,5% Royalty or More	1558	13
_	WV-061-004172-054	Linda Austin	Northeast Natural Energy, LLC	12,5% Royalty or More	1578	38
	WV-051-004172-058	Larry Snaun Barr	Northeast Natural Energy, LLC	12,5% Royalty or More	1581	25
	WV-061-004172-055	Michael P. Barr	Northeast Natural Energy, LLC	12,5% Royalty or More	1578	38
	WV-061-004172-051	Patrick Colin Barr	Northeast Natural Energy, LLC	12.5% Royalty or More	1579	25
	WV-051-004172-021	Danielle Sutton Blaiock	Northeast Natural Energy, LLC	12.5% Royalty or More	1570	35
	WV-061-004172-028	Claudia Brown	Northeast Natural Energy, LLC	12.5% Royalty or More	1573	
	WV-061-004172-092	Deena Brown	Northeast Natural Energy, LLC	12.5% Royalty or More	1590	33
	WV-051-004172-015	Gerold L. Brown	Northeast Natural Energy, LLC	12.5% Royalty or More	1565	7
	WV-061-004172-099	Douglas E. Browning	Northeast Natural Energy, LUC	12.5% Royalty or More	1592	- 5
	WV-051-004172-004	Peggy Lee Burthett	Northeast Natural Energy, LLC	12.5% Royalty or More	1566	3
	WV-061-004172-013	Eleanor Carroll	Northeast Natural Energy, LLC	12.5% Royalty or More	1565	7.
	WV-051-004172-050	Lisa Deanne Picon Carroll	Northeast Natural Energy, LLC	12.5% Royalty or More	1579	2
	WV-961-004172-104	Erin Chacon	Northeast Natural Energy, LLC	12.5% Royalty or More	1595	4
	WV-061-004172-014	Patricia S. Christian	Northeast Natural Energy, LLC	12.5% Royalty or More	1565	7
	WV-051-004172-094	Robin Cornett (CTO and see note)	Northeast Natural Energy, LLC	12,5% Royalty or More	1591	1
	WV-051-004172-081	Beckî Leanne Picon Deskin	Northeast Natural Energy, LLC	12.5% Royalty or More	1585	2
	WV-061-004172-039	Rodana A. Dunfee	Northeast Natural Energy, LLC	12.5% Royalty or More	1655	4
	WV-061-004172-057	Debra C. Bowards	Northeast Natural Energy, LLC	12.5% Royalty or More	1580	5
	WV-061-004172-103	Marie Cracon Evanoff	Northeast Natural Energy, LLC	12.5% Royalty or More	1595	2
	WV-061-004172-072	John Fincke	Northeast Natural Energy, LCC	12.5% Royalty or More	1581	2
	WV-061-004172-055	Linda Sharene Picon Frankford				
	WV-051-004172-036	Coralee Garrett	Northeast Natural Energy, LLC	12.5% Royalty or More	1580	
	WV-051-004172-023	Robert Alan Sarrett	Northeast Natural Energy, LLC	12,5% Royalty or More	1654	3
	WV-051-004172-040	Ruthann Garrett	Northeast Natural Energy, LLC	12.5% Royalty or More	1570	3
_			Northeast Natural Energy, LLC	12.5% Royalty or More	1655	- 4
_	WV-051-004172-034	William David Garrett	Northeast Natural Energy, LUC	12.5% Royalty or More	1655	4
	WV-051-004172-100	Avis Anita Adkins	Northeast Natural Energy, LLC	12.5% Royalty of More	1593	- 6
	WV-051-004172-045	Sharon K. Gustina	Northcast Natural Energy, L.C.	12.5% Royalty or More	2655	4
	WV-051-004172-108	James Hawk	Northcast Natural Energy, LLC	12.5% Royalty or More	1658	6
	WV-051-004172-095	Kevin Hawk	Northeast Natural Energy, LLC	12.5% Royalty or More	1598	- 3
	WV-051-004172-105	Bille J. Hawk	Northeast Natural Energy, LLC	12.5% Reyalty or Mare	1600	1
	WV-051-004172-098	Steven Hawk	Northeast Natural Energy, LLC	12.5% Raya ty or Mare	1592	6
	WV-061-004172-031	Donna Jean Kelley	Northeast Natural Energy, LLC	12,5% Rayalty or More	1655	5
	WV-061-004172-031	John McClelland	Northeast Natural Energy, LLC	12,5% Royalty or More	2655	5
	WV-061-004172-031	Jerry Lee Johnson	Northeast Natural Energy, LLC	12.5% Royalty or More	1655	5
	WV-061-004172-031	James A. Johnson	Northeast Natural Energy, LLC	12.5% Royalty or More	1655	5
	WV-061-004172-035	Donna M. Engle Kelley	Northeast Natural Energy, LLC	12,5% Roys ty or More	1575	2
	WV-061-004172-087	Ke ly Kueck	Northeast Natural Energy, LLC	12,5% Royalty or More	1589	- 2
	WV-061-004172-032	Patt) _ Leasure	Northeast Natural Energy, LLC	12.5% Royalty or More	1655	4
	WV-061-004172-006	Cindy Russell Lee	Northeast Natural Energy, LLC	12.5% Royalty or More	1566	3
	WV-061-004172-030	Cyntha Kay Leininger	Northeast Natural Energy, LLC	12.5% Royalty or More	1654	3
	WV-061-004172-008	Tamaree Beatrice Littlefield	Northeast Natural Energy, LLC	12.5% Royalty or More	1566	9
	WV-061-004172-043	Connie Louthen	Northeast Natural Energy, LLC	12,5% Royalty or More	1655	- 4
	WV-061-004172-044	William Loathen Jr.	Northeast Natural Energy, LLC	12.5% Royalty or More	1655	- 4
	WV-061-004172-022	AMP IV, LP (Cric Carl Malmgren)	Northeast Natural Energy, LLC	12.5% Royalty or More	1570	
	WV-051-004172-055	loyce L. Barr Masser	Northeast Natural Energy, LLC	12.5% Royalty or More	1578	3
	WV-061-004172-007	Kacen A Palencar	Northeast Natural Energy, LLC	12.5% Royalty or More	1566	3
	WV-061-004172-059	Faula Louise Picon				
	WV-061-004172-018	Karen Anita Powers	Northeast Natural Energy, LLC Northeast Natural Energy, LLC	12.5% Royalty or More	1579	2
	WV-061-004172-018	Frances C. Richie		12.5% Royalty or More	1567	4
		FACE - CALC - OT 1 - OT	Northeast Natural Energy, LLC	12.5% Royalty or More	1578	3
	WV-051-004172-005	David Harold Russell	Northeast Natural Energy, LLC	12.5% Royalty or More	1566	3
	WV-061-004172-009	Iris J. Russell	Northeast Natural Energy, LLC	12.5% Royalty or More	1566	
	WV-C61-004172-015	Paulette A. Sawvel	Northeast Natural Energy, LLC	12.5% Royalty or More	1567	
	WV-061-004172-085	Todd E. Long	Northeast Natural Energy, LLC	12.5% Rayalty or More	1587	7
	WV-051-004172-033	Barbara Stover	Northeast Natural Energy, LLC	12.5% Royalty or More	1575	7
_	WV-061-004172-001	AMP IV, LP (Barbara June Sutton)	Northeast Natural Energy, LLC	12.5% Royalty or More	1560	2
	WV-061-004172-019	David Sutton	Northeast Natural Energy, LLC	12.5% Royalty or More	1570	
	WV-061-004172-020	Douglas Donald Sutton	Northeast Natural Energy, LLC	12.5% Royalty or More	1570	.3
	WV-061-004172-002	AMP IV, LP (Douglas B. Sutton)	Northeast Natura Energy, LLC	12,5% Royalty or More	1560	- 2
	WV-051-004172-051	Judy Sutton	Northeast Natural Energy, LLC	12,5% Royalty or More	1578	3
	WV-051-004172-003	AMP IV. LP (Stephen R. Sutton)	Northeast Natural Energy, LLC	12.5% Royalty or More	1560	1 2
	WV-061-004172-002	Babara Uhrig	Northeast Natural Energy, LLC	12.5% Royalty or More	1581	111111111111111111111111111111111111111
	MARKET MERCEN AND	Darlene W. Vorhis	Northeast Natural Energy, LLC	12.5% Royalty or More	1565	7
	WV-061-004172-012	Darrene vv. Vornis	Tree ineast pattilla cherio.	TE 33 TOVALLY ET MILITE	7303	

ct	Lease Number	Grantor, Lessor, etc.	Grantee, Lessee, etc.	Royalty	Book	Pagi
	WV-061-004172-102	Kevin Paul Watson	Northeast Natural Energy, LLC	12.5% Royalty or More	1593	675
_	WV-061-004172-010	Depra S. Wells	Northeast Natural Energy, LLC	12.556 Royalty or More	1568	135
	WV-061-004172-047	Charles A. Winland	Northeast Natural Energy, LLC	12.5% Royalty or More	1577	41
	WV-061-004172-048	Thomas Winland	Northeast Natural Energy, LLC	12.5% Royalty or More	1577	43
	WV-061-004172-071	William B. Winland	Northeast Natural Energy, LLC	12.5% Royalty or More	1581	31
	WV-061-004172-082	Katle Yaraborough	Northeast Natural Energy, LLC	12.5% Royalty or More	1585	26
	WV-061-004173-066	Jeffrey Martin	Northeast Natural Energy, LLC	12.5% Royalty or More	1607	58
	WV-061-004173-065	Phillip Martin	Northeast Natural Energy, LLC	12.5% Royalty or More	1607	57
	WV-061-004173-067	Jennifer Martin	Northeast Natural Energy, LLC	12.5% Royalty or More	1607	58
	WV-061-004173-001	Susan Elaine Irving	Northeast Natural Energy, LLC	12.5% Royalty or More	1566	38
	WV-061-004173-006	Michael David Irving	Northeast Natural Energy, LLC	12.5% Royalty or More	1565	71
	WV-061-004173-003	Scott Ryan Irving	Northeast Natural Energy, LLC	12,5% Royalty or More	1565	38
	Wv-051-004173-301	Michelle Cosette Mikels La Comb	Northeast Natural Energy, LLC	12,5% Royalty or More	1686	- 6
	WV-061-004173-266	Cherisse Marie Mikels Gomez	Northeast Natural Energy, LLC	12.5% Royalty or More	1548	3
	WV-061-004173-190	Theodore Vincent Mikels Ir.	Northeast Natural Energy, LLC	12,5% Royalty or More	1637	
	WV-061-004173-315	Troy Scott Mikels	Northeast Natural Energy, LLC	12.5% Royalty or More	1687	5
	WV-061-004173-178	Damain Lawrence Eppele	Northeast Natural Energy, LLC	12.5% Royalty or More	1631	3
	WV-061-004173-177	Lea Nizhoni Eppele	Northeast Natural Energy, LLC	12.5% Royalty of More	1631	3
_	WV-061-004173-278	Kayle Nanah Eppele	Northeast Natural Energy, LLC	12.5% Royalty or More	1665	35
	WV-061-004173-068	Marianne Lee Keys				_
_		Coral A. Lewitzke	Northcast Natural Energy, LLC	12,5% Royalty or More	1609	3
	WV-061-004173-034		Northeast Natural Energy, LLC	12.5% Royalty or More	1589	7
_	WV-061-004173-014	Michael L. Lewitzke	Northeast Natural Energy, LLC	12.5% Royalty or More	1574	39
	WV-061-004173-209	Eva Marie Breshears	Northeast Natural Energy, LLC	12.5% Royalty or More	1635	7
	WV-061-004173-208	Barbara Sue Blessing	Northeast Natural Energy, LLC	12,5% Royalty or More	1636	7
	WV-061-004173-002	James Frank Harvey	Northeast Natural Energy, LLC	12.5% Royalty or More	1565	2
	WV-061-004173-306	Daniel Ray Harvey	Northeast Natural Energy, LLC	12.5% Royalty or More	1684	8
	WV-061-004173-303	Rhonda Ranee Mathes	Northeast Natural Energy, LLC	12.5% Royalty or More	1686	
	WV-061-004173-305	Robyn Lynette Smith	Northeast Natural Energy, LLC.	12.5% Royalty or More	1637	7
	WV-061-004173-314	Ryan Lynn Smith	Northeast Natural Energy, LLC	12.5% Royalty or More	1687	5
	WV-051-004173-305	Karen Kay Wright	Northeast Natural Energy, LLC	12.5% Royalty or More	1686	7
	WV-051-004173-307	Jerry Lee Harvey	Northeast Natural Energy, LLG	12.5% Royalty or More	1686	7
	WV-061-004173-318	Robert Lewis Harvey	Northeast Natural Energy, LLC	12.5% Royalty or More	1688	5
	WV-061-004173-311	Patty Jo Cheney	Northeast Natural Energy, LLC	12.5% Royalty or More	1686	
	WV-051-094173-264	Kimberly J. Mulverson	Northeast Natural Energy, LLC	12.5% Royalty or More	1648	3
	WV-051-004173-276	Karen J. Busby	Northeast Natural Energy, LLC	12.5% Royalty or More	1657	3
	WV-051-004173-320	Donald H. Hervey	Northeast Natural Energy, LLC	12.5% Royalty or More	1689	4
	WV-051-004173-300	Darrell M. Harvey	Northeast Natural Energy, LLC	12.5% Royalty or More	1683	6
	WV-051-004173-288	Beverly L. Shelley	Northeast Natural Energy, LLC	12.5% Royalty or More	1681	7
	WV-051-004173-317	Leilani Stieb Dill	Northeast Natural Energy, LLC	12.5% Royalty or More	1636	7
	WV-051-004173-319	Linda Stieb Hodge		The state of the s		
	WV-051-004173-127	Steve Richard Harvey	Northeast Natural Energy, LLC	12.5% Royalty or More	1689	4
	WV-051-004173-013	Phil David Harvey	Northeast Natural Energy, LLC	12.5% Royalty or More	1621	. 5
_			Northeast Natural Energy, LLC	12.5% Royalty or More	1573	4
_	WV-051-004173-016	Ken Allen Harvey	Northeast Natural Energy, LLC	12.5% Royalty or More	1578	3
_	WV-051-004173-316	Derek Weider	Northeast Natural Energy, LLC	12.5% Royalty or More	1687	5
_	WV-051-004173-090	Karen Sue Carter Reed	Northeast Natural Energy, LLC	12.5% Royalty or More	1615	- 8
	WV-051-004173-070	Jospeh Junior Bingamon	Northeast Natural Energy, LLC	12.5% Royalty or More	1510	- 4
_	WV-051-004173-088	Mary Ann Stemple	Northeast Natural Energy, LLC	12.5% Royalty or More	1515	- 6
	WV-051-004173-074	Linda K. Rohrig	Northeast Natural Energy, LLC	12.5% Royalty or More	1510	- 4
	WV-051-004173-073	Linda Marlene Rice	Northeast Natural Energy, LLC	12.5% Royalty or More	1510	8
	WV-051-004173-072	Luann Cornell Shaller	Northeast Natural Energy, LLC	12.5% Royalty or More	1510	8
	WV-051-004173-179	William Edward Fulks	Northeast Natural Energy, LLC	12,5% Royalty or More	1540	2
	WV-051-004173-183	LaVonne Marie Santee Teutsch	Northeast Natural Energy, LLC	12.5% Royalty or More	1631	7
	WV-051-004173-186	Laure: Renee Santee Tausiani	Northeast Natural Energy, LLC	12.5% Royalty or More	1637	
	WV-051-004173-105	Dennis Dean Benson Sr.	Northeast Natural Energy, LLC	12 5% Royalty or More	1618	- 4
	WV-051-004173-131	Dennis Cean Benson Ir.	Northeast Natural Energy, LLC	12 5% Royalty or More	1621	-
	WV-051-004173-130	Stephanie Elsie Benson	Northeast Natura Energy, LLC	12.5% Royalty or More	1621	
	WV-051-004173-039	Ramona Imogene Santee Boore	Northeast Natural Energy, LLC	12.5% Royalty or More	1593	6
	WV-051-004173-015	Betty Ann Farl	Northeast Natural Energy, LLC	12.5% Royalty or More	1577	-
	WV-051-004173-008	Mary Willidene Gump				_
	WV-051-004173-0184	Elizabeth Ann Gump	Northeast Natural Energy, LLC	12.5% Royalty or More	1568	4
			Northeast Natural Energy, LLC	12.5% Royalty or More	1631	7
_	WV-061-004173-0174	Katherine Louise Gump	Northeast Natural Energy, LLC	12.5% Royalty or More	1635	- 3
	WV-051-004173-026	Oneita Ann Opyoke	Northeast Natural Energy, LLC	12.5% Royalty or More	1585	1
	WV-051-004173-033	Gary L. Tulanowski	Northeast Natural Energy, LLC	12.5% Royal ty or More	1589	1
	WV-051-004173-032	Joey D. Gillespie	Northeast Natural Energy, LLC	12.5% Roya ty or More	1589	1
	WV-052-004173-042	Rodney Kuhn	Northeast Natural Energy, LLC	12,5% Royalty or More	1595	- 4
	WV-051-004173-043	Alice Beatrice Mointosh	Northeast Natural Energy, LLC	12.5% Royalty or More	1595	4

Tract	Lease Number	Grantor, Lessor, etc.	Grantee, Lessee, etc.	Royalty	Book	Page
-	WV-061-004173-050	Robert Glenn Santee, Jr.	Northeast Natural Energy, LLC	12.5% Royalty or More	1600	573
	WV-061-004173-046	Diana Lynn Eddy	Northeast Natural Energy, LLC	12.5% Royalty or More	1595	431
	WV-061-004173-041	Steven Earl Santee	Northeast Natural Energy, LLC	12.5% Royalty or More	1593	421
	WV-061-004173-045	Richard Harvey Santee	Northeast Natural Energy, LLC	12.5% Royalty or More	1595	429
	WV-061-004173-044	Jason Paul Santee	Northeast Natural Energy, LLC	12.5% Royalty or More	1595	427
	WV-061-004173-028	Sharon K. Houghton	Northeast Natural Energy, LLC	12.5% Royalty or More	1587	292
	WV-061-004173-031	Bennett Edward Haught	Northeast Natural Energy, LLC	12.5% Royalty or More	1589	237
	WV-061-004173-027	Robert Gay Santee	Northeast Natural Energy, LLC	12.5% Royalty or More	1579	290
<u> </u>	WV-061-004173-018	Toby John Williams	Northeast Natural Energy, LLC	12.5% Royalty or More	1579	242
	WV-061-004173-018	Jarred Tyler Williams	Northeast Natural Energy, LLC	12.5% Royalty or More	1579	242
	WV-061-004173-024	Edwin Lee Wright	Northeast Natural Energy, LLC	12.5% Royalty or More	1581	319
	WV-061-004173-017 WV-061-004173-053	Daniel Ray Wright William Mark Wright	Northeast Natural Energy, LLC Northeast Natural Energy, LLC	12.5% Royalty or More 12.5% Royalty or More	1579	240 575
	WV-061-004173-048	Mary Alice Sturm	Northeast Natural Energy, LLC	12.5% Royalty or More	1600 1597	387
	WV-061-004173-047	Seth R. Sturm	Northeast Natural Energy, LLC	12.5% Royalty or More	1597	385
	WV-061-004173-054	David W. Haught, Jr.,	Northeast Natural Energy, LLC	12.5% Royalty or More	1602	21
	WV-061-004173-038	Joseph Bradley Haught	Northeast Natural Energy, LLC	12.5% Royalty or More	1591	660
	WV-061-004173-040	Bonnie Lou Young Friend	Northeast Natural Energy, LLC	12.5% Royalty or More	1593	419
	WV-061-004173-189	Vernon Wayne Santee	Northeast Natural Energy, LLC	12.5% Royalty or More	1637	54
	WV-061-004173-210	Beverly Jane Santee Clutter	Northeast Natural Energy, LLC	12.5% Royalty or More	1636	729
	WV-061-004173-297	Donna Marie O'Brien	Northeast Natural Energy, LLC	12.5% Royalty or More	1683	628
	WV-061-004173-270	Donald L. Dawley	Northeast Natural Energy, LLC	12.5% Royalty or More	1622	274
	WV-061-004173-188	Dorene Larkey	Northeast Natural Energy, LLC	12.5% Royalty or More	1637	52
	WV-061-004173-181	Nancy Elizabeth Dawley	Northeast Natural Energy, LLC	12.5% Royalty or More	1631	758
	WV-061-004173-293	John Alan Santee	Northeast Natural Energy, LLC	12.5% Royalty or More	1683	622
	Wv-061-004173-229	James Michael Ryder	Northeast Natural Energy, LLC	12.5% Royalty or More	1637	684
	WV-061-004173-228	Patrick Barry Ryder	Northeast Natural Energy, LLC	12.5% Royalty or More	1637	682
	WV-061-004173-263	Jeffrey Lee Ryder	Northeast Natural Energy, LLC	12.5% Royalty or More	1648	337
	WV-061-004173-289	Jeanne Rush Santee	Northeast Natural Energy, LLC	12.5% Royalty or More	1683	548
_	WV-061-004173-298 WV-061-004173-203	Elaine B. Santee  Beverly A. Hammerstrom	Northeast Natural Energy, LLC	12.5% Royalty or More	1683	630
-	WV-061-004173-195	Pamela M. Melaragno	Northeast Natural Energy, LLC Northeast Natural Energy, LLC	12.5% Royalty or More 12.5% Royalty or More	1636	715
	WV-061-004173-290	Paul Lenny Moore	Northeast Natural Energy, LLC	12.5% Royalty or More	1636 1683	112 550
	WV-061-004173-313	Dane Allen Moore	Northeast Natural Energy, LLC	12.5% Royalty or More	1687	543
	WV-061-004173-187	Thelma Maxine Webb	Northeast Natural Energy, LLC	12.5% Royalty or More	1637	50
	WV-061-004173-204	Shelley A. Showers	Northeast Natural Energy, LLC	12.5% Royalty or More	1636	717
	WV-061-004173-287	Barry L. Gifford	Northeast Natural Energy, LLC	12.5% Royalty or More	1681	719
	WV-061-004173-285	Keith Gifford	Northeast Natural Energy, LLC	12.5% Royalty or More	1681	715
	WV-061-004173-286	Christa Gifford Thompson	Northeast Natural Energy, LLC	12.5% Royalty or More	1681	717
	WV-061-004173-012	Herbert Dale Becker	Northeast Natural Energy, LLC	12.5% Royalty or More	1573	7
	Wv-061-004173-009	Robert L. Ruckle (life-estate); Caroline S. Ruckle (remainder); Kathryn P. Mann (remainder); James R. Ruckle (remainder)	Northeast Natural Energy, LLC	12.5% Royalty or More	1575	240
	WV-061-004173-283	James M. Hinerman	Northeast Natural Energy, LLC	12.5% Royalty or More	1680	589
	WV-061-004173-281	Larry Keith Hinerman	Northeast Natural Energy, LLC	12.5% Royalty or More	1680	585
<del></del>	WV-061-004173-231	Peggy J. Moravec	Northeast Natural Energy, LLC	12.5% Royalty or More	1637	688
	WV-061-004173-282	Dennis Ray Hinerman	Northeast Natural Energy, LLC	12.5% Royalty or More	1680	587
	WV-061-004173-294 WV-061-004173-205	Betty Lou Doak David L. Hinerman	Northeast Natural Energy, LLC	12.5% Royalty or More	1683	624
<del>   </del>	WV-061-004173-205	Glenn Robert Hinerman	Northeast Natural Energy, LLC Northeast Natural Energy, LLC	12.5% Royalty or More	1636 1683	719 636
	WV-061-004173-295	Donna L. Bogo	Northeast Natural Energy, LLC	12.5% Royalty or More 12.5% Royalty or More	1683	626
<del></del>	WV-061-004173-295	Rhonda Bogo	Northeast Natural Energy, LLC	12.5% Royalty or More	1683	626
	WV-061-004173-279	Kay Danna	Northeast Natural Energy, LLC	12.5% Royalty or More	1680	619
	WV-061-004173-280	Krissie Brownlee	Northeast Natural Energy, LLC	12.5% Royalty or More	1680	583
	WV-061-004173-206	Sandra Ann Hinerman	Northeast Natural Energy, LLC	12.5% Royalty or More	1636	721
	WV-061-004173-292	Jodie A. Hinerman Shrontz	Northeast Natural Energy, LLC	12.5% Royalty or More	1683	620
	WV-061-004173-291	Michael Scott Hinerman	Northeast Natural Energy, LLC	12.5% Royalty or More	1683	618
	WV-061-004173-207	Janet Marlene Stewart Hinerman	Northeast Natural Energy, LLC	12.5% Royalty or More	1636	723
	WV-061-004173-284	Westlake Energy Partners LLC	Northeast Natural Energy, LLC	12.5% Royalty or More	1680	591
	WV-061-004173-310	Robert Ray Hinerman	Northeast Natural Energy, LLC	12.5% Royalty or More	1685	3
<del></del>	WV-061-004173-308	Marsha Ann Delaney	Northeast Natural Energy, LLC	12.5% Royalty or More	1684	848
	WV-061-004173-309	Lori Lea Hinerman Harvey	Northeast Natural Energy, LLC	12.5% Royalty or More	1685	11
<del></del>	WV-061-004173-299	John Marvin Hinerman	Northeast Natural Energy, LLC	12.5% Royalty or More	1683	632
	WV-061-004173-004	Sharon Louise Goodwin	Northeast Natural Energy, LLC	12.5% Royalty or More	1565	449
<del></del>	WV-061-004173-005	Roberta A. MacCallum	Northeast Natural Energy, LLC	12.5% Royalty or More	1565	428
	WV-061-004173-007 WV-061-004173-158	Richard C. Wells  Dwight Jr "Bud" Brininger	Northeast Natural Energy, LLC	12.5% Royalty or More	1565	765
	WV-061-004173-158	Lori Clark	Northeast Natural Energy, LLC	12.5% Royalty or More	1626	29
<u> </u>	11. 002 004210-201	Part and the	Northeast Natural Energy, LLC	12.5% Royalty or More	1626	27

Tract	Lease Number	Grantor, Lessor, etc.	Grantee, Lessee, etc.	Royalty	Book	Pag
	WV-051-004173-035	Betty Lou Rice	Northeast Natural Energy, LLC	12.5% Royalty or More	1589	525
	WV-061-004173-150	Terry W. Keeney	Northeast Natural Energy, LLC	12,5% Royalty or More	1628	15
	WV-051-004173-029	Betty L. Carr Brininger	Northeast Natural Energy, LLC	12.5% Royalty or More	1587	368
	WV-061-004173-019	Stella Ann Morford	Northeast Natural Energy, LLC	12.5% Royalty or More	1580	50
	WV-051-004173-176	Audrey Ann Santee Beighey	Northeast Natural Energy, LLC	12.5% Royalty or More	1635	37
	WV-051-004173-156	Rebecca L. Santee	Northeast Natural Energy, LLC	12.5% Royalty or More	1628	22
	WV-061-004173-120	Kenee Slenn Santee	Northeast Natural Energy, LLC	12.5% Royalty of More	1637	48
	WV-051-004173-124	Suzetta Mary Santee Taylor	Northeast Natural Energy, LLC	12.5% Royalty or More	1615	77
	WV-051-004173-157	Tomie Dee Santes	Northeast Natural Energy, LLC	12.5% Royalty or More	1622	53
	WV-051-004173-155	Thomas Daniel Santee II	Northeast Natural Energy, LLC	12.5% Royalty or More	1628	21
	WV-051-004173-154	Stephen Michael Santee	Northeast Natural Energy, LLC	12,5% Royalty or More	1593	42
	WV-061-004173-037	Family Tree Corporation	Northeast Natural Energy, LLC	12,5% Royalty or More	1591	65
	WV-061-004173-101	Kathering Jang Santee Huffman	Northeast Natural Energy, LLC	12,5% Royalty or More	1617	79
	WV-061-004173-049	Vera Jean Slater	Northeast Natural Energy, LLC	12,5% Royalty or More	1600	1
	WV-051-004173-171	Betty Anderson Santee	Northeast Natural Energy, LLC	12.5% Royalty or More	1630	- 2
	WV-051-004173-162	Sean Evan Triomas	Northeast Natural Energy, LUC	12.5% Royalty or More	1628	34
	WV-061-004173-077	John Dylan Swope	Northeast Natural Energy, LLC		1612	84
	WV-061-0041/3-149	Fern Swope-Shussler	Northeast Natural Energy, LLC	12.5% Royalty or More		-
	WV-051-004173-133	Molly C. Swope Villanueva		12,596 Royalty or More	1526	1
	WV-061-004173-058	Marsha Pavey	Northeast Natural Energy, LLC	12 5% Royalty or More	1522	57
	WV-051-004173-058		Northeast Natural Energy, LLC	12 596 Royalty or More	1604	10
	WV-051-004173-051	Mary Jean Lolatre Odio Passe Kondrish III	Northeast Natural Energy, LLC	12 5% Royalty or More	1804	16
		Odie Deron Kendrick III	No: theast Natural Energy, LLC	12.5% Royalty or More	1504	10
	WV-051-004173-060	Billy Paul Kendrick	Northeast Natural Energy, LLC	12.5% Royalty or More	1504	16
	WV-061-004173-011	Edna Jeanette Webb	No theast Natural Energy, LLC	12.5% Royalty or More	1571	3
	WV-C61-C04173-321	Sandy Skartsian's	Northeast Natural Energy, LLC	12.5% Royalty or More	1694	6
	WV-061-004173-194	Kenneth Grifficen	Northeast Natural Energy, LLC	12.5% Royalty or More	1536	13
	WV-061-004173-193	Ronald Grifficen	Northeast Natural Energy, LLC	12.5% Royalty or More	1536	10
	WV-061-004173-182	Debra L. Santee	Northeast Natural Energy, LLC	12.5% Royalty or More	1531	76
C	WV-061-005769-001	Equinor USA Onshore Properties, Inc.	Northeast Natural Energy, LLC	12.5% Royalty or More	1738	80
D	WV-061-004560-050 *	Carlssa Michelle Allen	Nortneast Natural Energy, LLC	12.5% Royalty or More	1500	4
	WV-061-004560-046	Melissa C. Allen	Northeast Natural Energy, LLC	12.5% Royalty or More	1597	57
	WV-061-C04522-044	Brandon Dale Austin	Northeast Natural Energy, LLC	12.5% Royalty or More	1595	27
	WV-061-004522-022	Darren Lee Austin	Northeast Natura Energy, LLC	12.5% Royalty or More	1591	2
	WV-061-005110-011	Thomas L. Austin	Northeast Natura Energy, LLC	12.5% Royalty or More	1629	1
	WV-061-004560-020	Roger Keith Ballard	Northeast Natural Energy, LLC	12.5% Royalty of More	1594	36
	WV-061-004560-009	Rosemary Brown Ballard	Northeast Natural Energy, LLC	12.5% Royalty or More	1594	
	WV-061-004560-032	Shirley Ann Ballard	Northnast Natural Energy, LLC	12.596 Royalty or More	1596	7:
	WV-061-004560-018	Anna Lee Bane	Northeast Natural Energy, U.C.	12 596 Royalty or More	1594	39
	WV-061-004560-008	Imogene Louise Bane	Northeast Natural Energy, I.C.	12 5% Royalty or More	1594	1
	WV-061-004560-047	Paul Denver Bane	Northeast Natural Energy, LLC			_
	WV-061-004560-036	Rodney Keith Bane		12.5% Royalty or More	1597	5
	WV-061-004782-001	Thomas Rhey Barnard	Northeast Natural Energy, LLC	12.5% Royalty or More	1596	7-
	WV-061-005160-001	David Wayne Barr	Northeast Natural Energy, LLC	12.5% Royalty or More	1607	21
_			Northeast Natural Energy, LLC	12.5% Royalty or More	1621	5
_	WV-061-004542-009	Nancy L. Beauvais	Northeast Natural Energy, LLC	12.5% Royalty or More	1721	3
	WV-061-004459-004	Barbara Joann Bowers	Northeast Natural Energy, LLC	12,5% Royalty or More	1586	.51
	WV-061-004970-001	Michael Joseph Bowers	Northeast Natural Energy, LLC	12,5% Royalty or More	1614	6
	WV-061-004522-019	Stephen Franklin Bowers	Northeast Natural Energy, LLC	12,5% Royalty or More	1591	5.
	WV-061-005109-028	Derrel Alexander Brame Jr.	Northeast Natural Energy, LLC	12.5% Royalty or More	1654	6
	WV-061-005661-005	Susan Brinegar	Northeast Natural Energy, LLC	12,5% Royalty or More	1708	- 2
	WV-061-005110-009	Lori Lynn Browning	Northeast Natural Energy, 11 C	12,5% Royalty or More	2711	- 4
	WV-061-005178-001	Edith Lorne Mayhew Edith Burns	Northeast Natural Energy, LLC	12,5% Royalty or More	1630	2
	WV-061-004560-041	Roxana Cahilli	Northeast Natural Energy, LLC	12.5% Royalty or More	1595	5
	WV-061-005110-008	Kathy Bernice Herman Chesney	Northeast Natural Energy, LLC	12.5% Royalty or More	1627	- 4
	WV-061-005506-001	Phyllis I. Chianpina	Northeast Natural Energy, LLC	12,5% Royalty or More	1652	1
	WV-061-004771-011	Vickie J. Childress	Northeast Natural Energy, LLC	12.5% Royalty or More	1693	2
	WV-061-004522-043	Marilyn Sue Chisler f/k/a Marilyn Sue Mason	Northeast Natural Energy, LLC	12.5% Royalty or More	1621	6
	WV-061-004850-009	Kerri Lvn Clark	Northeast Natural Energy, LLC	12.5% Royalty or More	1635	3
	WV-061-005109-034	Brian Keith Clark	Northeast Natural Energy, LLC	12.5% Royalty or More	1655	5
	WV-061-004850-017	Cheryl Lee Clark	Northeast Natural Energy, LLC	12.5% Royalty or More	1655	6
	WV-061-004560-011	Kimperly Dawn Huggins Coker	Northeast Natural Energy, LLC	12.5% Royalty or More		_
	WV-061-004560-030	Dara Jan Lough Cottrell	Northeast Natural Energy, LLC		1594	1
	WV-061-004596-003	David R, Cross		12.5% Royalty or More	1596	7
	WV-061-004560-043		Northeast Natural Energy, LLC	12.5% Royalty or More	1597	-
	WV-061-004560-044	Farold J. Coss and Jean C. Cross, trustees of the Harold James and Jean C. Cross Revocable Trust	Northeast Natural Energy, LLC	12.5% Royalty or More	1597	5
		Howard Jack Cross	Northeast Natural Energy, LLC	12.5% Royalty or More	1,597	.5
	WV-061-004542-008	Carol Jean Culver	Northeast Natural Energy, LLC	12,5% Royalty or More	1721	3
	WV-061-004542-007	Donna Jean Culver	Northeast Natural Energy, LLC	12.5% Royalty or More	1719	7

Tract	Lease Number	Grantor, Lessor, etc.	Grantee, Lessee, etc.	Royalty	Book	Page
	WV-061-004850-003	Benjamin A. Cumberledge	Northeast Natural Energy, LLC	12.5% Royalty or More	1620	27
	WV-061-004560-033	Michele D. Daley	Northeast Natural Energy, LLC	12.5% Royalty or More	1596	736
	WV-061-005109-026	James Edward Dean	Northeast Natural Energy, LLC	12.5% Royalty or More	1637	742
	WV-061-004629-004	Mary Ann Dierolf	Northeast Natural Energy, LLC	12.5% Royalty or More	1602	274
	WV-061-005275-002	Deborah Jean Dorsey	Northeast Natural Energy, LLC	12.5% Royalty or More	1629	288
	WV-061-004470-006	Barbara J. Dovico	Northeast Natural Energy, LLC	12.5% Royalty or More	1596	594
	WV-061-004629-003	Kate Drobek a/k/a Martha Katherine Barnard Drobek	Northeast Natural Energy, LLC	12.5% Royalty or More	1604	367
	WV-061-005110-009	Krystal Lark Dunbar	Northeast Natural Energy, LLC	12.5% Royalty or More	1628	481
	WV-061-005109-031	Terry Lynn Cross Finster	Northeast Natural Energy, LLC	12.5% Royalty or More	1655	518
	WV-061-005224-001	Betty Lou Fluharty	Northeast Natural Energy, LLC	12.5% Royalty or More	1627	86
	WV-061-005223-003	Janice Sue Fluharty	Northeast Natural Energy, LLC	12.5% Royalty or More	1623	582
	WV-061-004522-005	Debra L. Frazier	Northeast Natural Energy, LLC	12.5% Royalty or More	1589	825
	WV-061-004560-017	Daniel Drew Funari	Northeast Natural Energy, LLC	12.5% Royalty or More	1594	357
	WV-061-004560-028	Jamie S. Funari	Northeast Natural Energy, LLC	12.5% Royalty or More	1596	604
	WV-061-004560-029	Michelle Dawn Funari	Northeast Natural Energy, LLC	12.5% Royalty or More	1596	728
	WV-061-004560-027	Timothy Michael Funari	Northeast Natural Energy, LLC	12.5% Royalty or More	1596	602
	WV-061-004522-054	Anita Kay Furfari	Northeast Natural Energy, LLC	12.5% Royalty or More	1591	694
	WV-061-004560-045	Lisa D. Lough Slaby Gibson	Northeast Natural Energy, LLC	12.5% Royalty or More	1597	572
<del> </del>	WV-061-004560-048	Carol Jean Cross Goddard	Northeast Natural Energy, LLC	12.5% Royalty or More	1598	415
<del> </del>	WV-061-004522-032	Patricia Good	Northeast Natural Energy, LLC	12.5% Royalty or More	1593	707
<del></del>	WV-061-005110-012	Rodana D. Hermann Gorman	Northeast Natural Energy, LLC	12.5% Royalty or More	1631	283
<del></del> -	WV-061-004771-010	Debbie L. Goss	Northeast Natural Energy, LLC	12.5% Royalty or More	1693	210
<del></del>	WV-061-004560-023	Isaac Gray	Northeast Natural Energy, LLC	12.5% Royalty or More	1594	369
<del></del>	WV-061-005110-014	Toni Lindsey Greene	Northeast Natural Energy, LLC	12.5% Royalty or More	1631	457
<b></b>	WV-061-004480-006	Virginia Marie Griffin	Northeast Natural Energy, LLC	12.5% Royalty or More	1586	628
<del></del>	WV-061-004522-014	Dottle Lou Gump	Northeast Natural Energy, LLC	12.5% Royalty or More	1590	359
	WV-061-004542-004	David Steven Handy	Northeast Natural Energy, LLC	12.5% Royalty or More	1694	645
	WV-061-005110-017	David Ray Haught	Northeast Natural Energy, LLC	12.5% Royalty or More	1648	300
	WV-061-005110-015	Marilyn Haught	Northeast Natural Energy, LLC	12.5% Royalty or More	1638	553
	WV-061-005501-001	Rachel Haught	Northeast Natural Energy, LLC	12.5% Royalty or More	1650	393
	WV-061-004610-001	Betty Henderson	Northeast Natural Energy, LLC	12.5% Royalty or More	1597	134
	WV-061-005110-005 WV-061-005110-004	Eugene J. Hermann Jr.	Northeast Natural Energy, LLC	12.5% Royalty or More	1621	634
	WV-061-005110-004	Linda D. Hermann	Northeast Natural Energy, LLC	12.5% Royalty or More	1621	632
<del></del>	WV-061-005110-010	Maryjean Herman Paul John Hermann	Northeast Natural Energy, LLC	12.5% Royalty or More	1628	483
	WV-061-004480-002	Kathryn M, Holcomb	Northeast Natural Energy, LLC	12.5% Royalty or More	1628	479
	WV-061-005109-023	Donna L. Holly	Northeast Natural Energy, LLC	12.5% Royalty or More	1585	254
	WV-061-005509-001	Margaret Victoria Hook	Northeast Natural Energy, LLC	12.5% Royalty or More	1648	43
	WV-061-004850-015	Earlene Hostutler	Northeast Natural Energy, LLC Northeast Natural Energy, LLC	12.5% Royalty or More	1653	197
•	WV-061-005109-030	Diane Annette Cross Edgerton Hough		12.5% Royalty or More	1655	622
	WV-061-004522-015	Alan L. Howard	Northeast Natural Energy, LLC Northeast Natural Energy, LLC	12.5% Royalty or More	1655	516
	WV-061-004522-016	Bradley K. Howard	Northeast Natural Energy, LLC	12.5% Royalty or More	1591	549
	WV-061-004522-017	Brian K. Howard	Northeast Natural Energy, LLC	12.5% Royalty or More 12.5% Royalty or More	1591 1591	551 553
	WV-061-004522-024	Carol Howard	Northeast Natural Energy, LLC	<del> </del>		
	WV-061-004522-018	Mark D. Howard	Northeast Natural Energy, LLC	12.5% Royalty or More 12.5% Royalty or More	1591 1591	744 555
	WV-061-004542-003	Deanne Lemley Hudson	Northeast Natural Energy, LLC	12.5% Royalty or More	1693	208
	WV-061-004560-001	Dennis L. Hudson	Northeast Natural Energy, LLC	12.5% Royalty or More	1591	721
	WV-061-004560-016	Nancy E. Hudson	Northeast Natural Energy, LLC	12.5% Royalty or More	1594	355
	WV-061-004560-021	Robin M. Hudson Chelko Ramussen	Northeast Natural Energy, LLC	12.5% Royalty or More	1594	365
	WV-061-004771-009	Steve Nels Lennarston	Northeast Natural Energy, LLC	12.5% Royalty or More	1640	611
	WV-061-004771-008	Cynthia Maria Lennarston Dalen	Northeast Natural Energy, LLC	12.5% Royalty or More	1640	609
	WV-061-004970-002	Walter Kevin Huffman	Northeast Natural Energy, LLC	12.5% Royalty or More	1709	631
	WV-061-005227-001	Randali Craig Hurt	Northeast Natural Energy, LLC	12.5% Royalty or More	1633	399
	WV-061-005110-001	Kathy Hypes	Northeast Natural Energy, LLC	12.5% Royalty or More	1618	452
-	WV-061-004596-004	Dike Jenkins	Northeast Natural Energy, LLC	12.5% Royalty or More	1597	597
	WV-061-004560-019	Renald Lewis Jeslosky	Northeast Natural Energy, LLC	12.5% Royalty or More	1594	361
	WV-061-004560-022	Gloria Jean Martin Johnson	Northeast Natural Energy, LLC	12.5% Royalty or More	1594	367
	WV-061-005509-002	Jessica N. Johnson	Northeast Natural Energy, LLC	12.5% Royalty or More	1657	428
	WV-061-004560-007	Sandra F. Johnson	Northeast Natural Energy, LLC	12.5% Royalty or More	1594	3
	WV-061-004480-009	Linda Jane Jones	Northeast Natural Energy, LLC	12.5% Royalty or More	1593	380
	WV-061-004522-052	Nancy A. Kallas	Northeast Natural Energy, LLC	12.5% Royalty or More	1600	275
	WV-061-004560-025	Ernest Myron Kemp	Northeast Natural Energy, LLC	12.5% Royalty or More	1594	373
	WV-061-004560-024	Timmy Lee Kemp	Northeast Natural Energy, LLC	12.5% Royalty or More	1594	371
	WV-061-005175-004	Karl Von Krotzer	Northeast Natural Energy, LLC	12.5% Royalty or More	1653	154
	177-001-003173-004					
	WV-061-004542-005	Yolanda Krotzer Davis	Northeast Natural Energy, LLC	12.5% Royalty or More	1711	566

Tract	Lease Number	Grantor, Lessor, etc.	Grantee, Lessee, etc.	Royalty	Book	Page
	WV-061-004850-011	Usa Marie LaBier Grant	Northeast Natural Energy, LLC	12.5% Royalty or More	1643	556
	WV-061-004560-005	Sharon C. Ballard Lane	Northeast Natural Energy, LLC	12.5% Royalty or More	1593	848
	WV-061-005109-016	Donald Steve Lemley	Northeast Natural Energy, LLC	12.5% Royalty or More	1629	182
	WV-061-004522-029	Regina Cheryl Linville Kindler	Northeast Natural Energy, LLC	12.5% Royalty or More	1591	732
<del></del> -	WV-061-005109-021	Terry Lipperd	Northeast Natural Energy, LLC	12.5% Royalty or More	1636	255
	WV-061-005109-032	Kathy Lee Roberts Longwell	Northeast Natural Energy, LLC	12.5% Royalty or More	1655	520
	WV-061-004560-031 WV-061-004629-005	Dana J. Lough Cynthia G. Lowther	Northeast Natural Energy, LLC	12.5% Royalty or More	1596	732
	WV-061-004629-006	Deborah K. Lowther	Northeast Natural Energy, LLC Northeast Natural Energy, LLC	12.5% Royalty or More 12.5% Royalty or More	1608 1608	24 26
	WV-061-005176-001	Shannon Lowther	Northeast Natural Energy, LLC	12.5% Royalty or More	1621	758
	WV-061-005175-005	Lauren Lynn Haught Luckert	Northeast Natural Energy, LLC	12.5% Royalty or More	1653	156
	WV-061-005109-024	Tracie E. Lowrance Marron	Northeast Natural Energy, LLC	12.5% Royalty or More	1647	806
	WV-061-004522-020	Gregory C. Mason	Northeast Natural Energy, LLC	12.5% Royalty or More	1591	559
	WV-061-004522-006	Terrance Walter Mason a/k/a Terrance W. Mason	Northeast Natural Energy, LLC	12.5% Royalty or More	1589	827
	WV-061-004522-021	Zachary L. Mason	Northeast Natural Energy, LLC	12.5% Royalty or More	1591	561
	WV-061-005178-002	Annetta A. Mayhew Mathews	Northeast Natural Energy, LLC	12.5% Royalty or More	1636	179
<del>_</del>	WV-061-005296-001	Marvin Miller Mayhew	Northeast Natural Energy, LLC	12.5% Royalty or More	1630	394
	WV-061-004850-014	Paula McBride	Northeast Natural Energy, LLC	12.5% Royalty or More	1654	58
	WV-061-005109-033	Paul Henry McBride Jr.	Northeast Natural Energy, LLC	12.5% Royalty or More	1654	62
	WV-061-004522-055 WV-061-005109-015	Larry Dean McCollough Kimberly McCollough	Northeast Natural Energy, LLC	12.5% Royalty or More	1612	116
	WV-061-004596-002	Suzanne Irene Cross McConnell	Northeast Natural Energy, LLC Northeast Natural Energy, LLC	12.5% Royalty or More 12.5% Royalty or More	1629 1596	180 831
	WV-061-005110-002	Lori Herman Mendiola	Northeast Natural Energy, LLC	12.5% Royalty or More	1621	628
	WV-061-004629-001	Juanita May Merico	Northeast Natural Energy, LLC	12.5% Royalty or More	1597	607
	WV-061-004542-002	Donna C. Miller	Northeast Natural Energy, LLC	12.5% Royalty or More	1629	136
	WV-061-004909-001	Judi L. Mills	Northeast Natural Energy, LLC	12.5% Royalty or More	1613	272
	WV-061-004522-047	Sandy L. Moore	Northeast Natural Energy, LLC	12.5% Royalty or More	1595	464
	WV-061-005110-006	Tammarra L. Uhren Mordecki	Northeast Natural Energy, LLC	12.5% Royalty or More	1627	416
	WV-061-004850-001	Howard R. Morris	Northeast Natural Energy, LLC	12.5% Royalty or More	1611	391
<del></del>	WV-051-005110-003	Larry Brent Morris	Northeast Natural Energy, LLC	12.5% Royalty or More	1621	630
	WV-061-004850-016	Judith Ann Munkittrick	Northeast Natural Energy, LLC	12.5% Royalty or More	1657	337
	WV-061-004850-004	Deborah M. Murray	Northeast Natural Energy, LLC	12.5% Royalty or More	1620	29
	WV-061-004522-040 WV-061-004542-001	Diane Marie Myers Yolanda Leann Newbraugh Mason	Northeast Natural Energy, LLC	12.5% Royalty or More	1593	382
	WV-061-005112-001	Tara Lynn Owens	Northeast Natural Energy, LLC Northeast Natural Energy, LLC	12.5% Royalty or More 12.5% Royalty or More	1611 1618	375 454
	WV-061-004560-035	Keliy Ann Hayes Ozias	Northeast Natural Energy, LLC	12.5% Royalty or More	1596	740
	WV-061-004577-001	Gordon E. Park	Northeast Natural Energy, LLC	12.5% Royalty or More	1594	96
	WV-061-004522-035	Paulette Park	Northeast Natural Energy, LLC	12.5% Royalty or More	1593	709
	WV-061-004850-013	Brenda Patterson	Northeast Natural Energy, LLC	12.5% Royalty or More	1653	565
	WV-061-004560-038	Beth Alicia Taylor Perchuk	Northeast Natural Energy, LLC	12.5% Royalty or More	1597	215
	WV-061-005223-001	Judy Ann Pethel	Northeast Natural Energy, LLC	12.5% Royalty or More	1623	578
	WV-061-004522-037	Pamela Sue Poling	Northeast Natural Energy, LLC	12.5% Royalty or More	1593	493
	WV-061-004850-012	Eric Postlewait	Northeast Natural Energy, LLC	12.5% Royalty or More	1653	152
	WV-061-004522-012	Connie J. Pyles	Northeast Natural Energy, LLC	12.5% Royalty or More	1590	355
	WV-061-005109-035 WV-061-004459-002	John Eric Pyles	Northeast Natural Energy, LLC	12.5% Royalty or More	1713	522
	WV-061-004439-002 WV-061-004522-013	Earl W. Pyles Richard D. Pyles	Northeast Natural Energy, LLC Northeast Natural Energy, LLC	12.5% Royalty or More	1584 1590	833 357
	WV-061-004522-003	Jimmy Wayne Redmond	Northeast Natural Energy, LLC	12.5% Royalty or More 12.5% Royalty or More	1590	727
	WV-061-004459-003	Linda D. Redmond	Northeast Natural Energy, LLC	12.5% Royalty or More	1586	504
	WV-061-004522-004	Wendy Lou Redmond Yeater	Northeast Natural Energy, LLC	12.5% Royalty or More	1589	729
	WV-061-004560-034	Constance Sue Robb	Northeast Natural Energy, LLC	12.5% Royalty or More	1596	738
	WV-051-004522-007	Sheila K. Robbins	Northeast Natural Energy, LLC	12.5% Royalty or More	1598	731
	WV-061-005275-001	Larry Allen Rogers	Northeast Natural Energy, LLC	12.5% Royalty or More	1629	286
	WV-061-005275-004	Lyle Eugene Rogers Jr.	Northeast Natural Energy, LLC	12.5% Royalty or More	1629	292
	WV-061-005275-005	Mark D. Rogers	Northeast Natural Energy, LLC	12.5% Royalty or More	1629	294
	WV-061-005275-006	Michael Wayne Rogers	Northeast Natural Energy, LLC	12.5% Royalty or More	1629	296
	WV-061-005275-003	Shawn Eugene Rogers	Northeast Natural Energy, LLC	12.5% Royalty or More	1629	290
	WV-061-005105-002 WV-061-004522-036	Sharon Jean Rogers-Moody  Beth Ann Stiles Bouse	Northeast Natural Energy, LLC	12.5% Royalty or More	1629	178
	WV-061-004522-036 WV-061-004560-042	Beth Ann Stiles Rouse Glenn E. Rowland	Northeast Natural Energy, LLC Northeast Natural Energy, LLC	12.5% Royalty or More	1593 1597	496
	WV-061-004522-031	Josephine Stiles Rush	Northeast Natural Energy, LLC	12.5% Royalty or More 12.5% Royalty or More	1597	566 705
	WV-061-005109-001	Seth A. Rush	Northeast Natural Energy, LLC	12.5% Royalty or More	1618	448
	WV-061-005109-002	Shari Rush	Northeast Natural Energy, LLC	12.5% Royalty or More	1618	450
	WV-061-004850-005	Patricia A. Salvatore	Northeast Natural Energy, LLC	12.5% Royalty or More	1620	31
	WV-061-005307-001	Ricky Lee Satterfield	Northeast Natural Energy, LLC	12.5% Royalty or More	1681	511
		Rosalea V. Shores	Northeast Natural Energy, LLC	12.5% Royalty or More	1597	

Tract	Lease Number	Grantor, Lessor, etc.	Grantee, Lessee, etc.	Royalty	Book	Page
	WV-061-005661-001	LeeAnn Shmiloff	Northeast Natural Energy, LLC	12.5% Royalty or More	1708	208
	WV-061-005175-002	Linda Kay Haught Sipe	Northeast Natural Energy, LLC	12.5% Royalty or More	1645	250
	WV-061-004522-039	Gina Lou Smith	Northeast Natural Energy, LLC	12.5% Royalty or More	1593	502
	WV-061-004522-038	Clark Donley Stiles	Northeast Natural Energy, LLC	12.5% Royalty or More	1593	500
	WV-061-004522-030	John Donley Stiles	Northeast Natural Energy, LLC	12.5% Royalty or More	1593	703
_	WV-061-004522-027	Margaret Anne Stiles	Northeast Natural Energy, LLC	12.5% Royalty or More	1591	692
	WV-061-004480-004	Jason Eric Straight	Northeast Natural Energy, LLC	12.5% Royalty or More	1586	512
	WV-061-004459-005	Jimmy Douglas Straight	Northeast Natural Energy, LLC	12.5% Royalty or More	1586	508
	WV-061-004480-005 WV-061-004560-037	Jimmy Douglas Straight, II Linda Kaye Supplee	Northeast Natural Energy, LLC	12.5% Royalty or More	1586	550
	WV-061-004522-050	Connie C. Sutton	Northeast Natural Energy, LLC Northeast Natural Energy, LLC	12.5% Royalty or More 12.5% Royalty or More	1596 1596	835 598
	WV-061-005109-017	Charles Michael Swisher	Northeast Natural Energy, LLC	12.5% Royalty or More	1629	184
	WV-061-005109-019	Douglas Allan Swisher	Northeast Natural Energy, LLC	12.5% Royalty or More	1631	281
	WV-061-004905-001	Francis Gregory Swisher	Northeast Natural Energy, LLC	12.5% Royalty or More	1618	340
	WV-061-004560-039	Anthony Scott Taylor	Northeast Natural Energy, LLC	12.5% Royalty or More	1597	217
	WV-061-004560-040	Marcy Annette Taylor	Northeast Natural Energy, LLC	12.5% Royalty or More	1597	219
	WV-061-004522-025	Albert George Tennant	Northeast Natural Energy, LLC	12.5% Royalty or More	1591	688
	WV-061-004480-008	Bernard R. Tennant	Northeast Natural Energy, LLC	12.5% Royalty or More	1591	545
	WV-061-004560-002	Billy Ray Tennant	Northeast Natural Energy, LLC	12.5% Royalty or More	1592	556
	WV-061-004480-008	Daniel Ray Tennant	Northeast Natural Energy, LLC	12.5% Royalty or More	1585	256
	WV-061-004560-012 WV-061-004560-004	James David Tennant Jimmy Randall Tennant	Northeast Natural Energy, LLC	12.5% Royalty or More	1594	72
<del></del>	WV-061-004560-051	Joseph Blaine Tennant, Jr	Northeast Natural Energy, LLC	12.5% Royalty or More	1592	560
	WV-061-005108-001	Mark Douglas Tennant	Northeast Natural Energy, LLC Northeast Natural Energy, LLC	12.5% Royalty or More 12.5% Royalty or More	1605 1618	694 446
	WV-061-004545-006	Merna Jean Tennant	Northeast Natural Energy, LLC	12.5% Royalty or More	1591	775
	WV-061-004522-051	Nellie G. Tennant	Northeast Natural Energy, LLC	12.5% Royalty or More	1599	106
	WV-061-004560-003	Pamela Kay Tennant	Northeast Natural Energy, LLC	12.5% Royalty or More	1592	558
	WV-061-004560-010	Pamela Lane Tennant	Northeast Natural Energy, LLC	12.5% Royalty or More	1594	9
	WV-061-004560-013	Patricia Jane Tennant	Northeast Natural Energy, LLC	12.5% Royalty or More	1594	74
	WV-061-005268-001	Randal William Tennant	Northeast Natural Energy, LLC	12.5% Royalty or More	1628	672
	WV-061-005223-002	Richard Allen Tennant	Northeast Natural Energy, LLC	12.5% Royalty or More	1623	580
	WV-061-005188-001	Robert K. Tennant	Northeast Natural Energy, LLC	12.5% Royalty or More	1621	770
	WV-061-004560-052 WV-061-004593-002	Robert W. Tennant  Ronald L. Tennant	Northeast Natural Energy, LLC	12.5% Royalty or More	1605	696
	WV-061-004555-001	Sadie Ice Tennant	Northeast Natural Energy, LLC Northeast Natural Energy, LLC	12.5% Royalty or More	1607	612
	WV-061-004480-001	Simon Andrew Tennant, II	Northeast Natural Energy, LLC	12.5% Royalty or More 12.5% Royalty or More	1600 1585	604 252
	WV-061-004480-007	Stacey Horn f/k/a Stacey McEvoy Tennant	Northeast Natural Energy, LLC	12.5% Royalty or More	1589	189
	WV-061-004833-001	William H. Tennant	Northeast Natural Energy, LLC	12.5% Royalty or More	1610	479
	WV-061-005175-003	Carol Haught Tidwell	Northeast Natural Energy, LLC	12.5% Royalty or More	1645	252
	WV-061-005169-001	Wilda Lough Tidwell	Northeast Natural Energy, LLC	12.5% Royalty or More	1621	644
	WV-061-004805-001	Kathleen Ann Toothman	Northeast Natural Energy, LLC	12.5% Royalty or More	1613	120
	WV-061-005110-013	Teddy Kyle Toothman	Northeast Natural Energy, LLC	12.5% Royalty or More	1631	455
	WV-061-005509-003	Harry Lyle Trussell Jr.	Northeast Natural Energy, LLC	12.5% Royalty or More	1662	733
	WV-061-005110-009	Jack R. Tuttle	Northeast Natural Energy, LLC	12.5% Royalty or More	1628	481
<del></del> -	WV-061-005110-009	Kirk R. Tuttle	Northeast Natural Energy, LLC	12.5% Royalty or More	1628	481
<del>-</del> · · · · ·	WV-061-005110-009 WV-061-004522-026	Christopher Mark Tuttle Frank Donley Vassalo	Northeast Natural Energy, LLC	12.5% Royalty or More	1628	481
	WV-051-004522-046	James Jay Vassalo	Northeast Natural Energy, LLC Northeast Natural Energy, LLC	12.5% Royalty or More 12.5% Royalty or More	1591 1595	690 275
<del></del>	WV-061-004850-002	Nancy Vincent State Vessallo	Northeast Natural Energy, LLC	12.5% Royalty or More	1618	352
	WV-051-005109-025	Terry M. Watkins	Northeast Natural Energy, LLC	12.5% Royalty or More	1647	808
		Barbara Jo Wilkison	Northeast Natural Energy, LLC	12.5% Royalty or More	1599	220
	WV-061-004459-001	Juanita D. Willard	Northeast Natural Energy, LLC	12.5% Royalty or More	1584	831
	WV-061-005175-001	Jeffrey Dewayne Williams	Northeast Natural Energy, LLC	12.5% Royalty or More	1621	756
	WV-061-004596-005	Kenneth D. Williams	Northeast Natural Energy, LLC	12.5% Royalty or More	1606	62
	WV-061-005263-001	Cheryl Diana Morris Wilson	Northeast Natural Energy, LLC	12.5% Royalty or More	1628	666
<del></del>	WV-061-005661-002	Christopher B. Wilson	Northeast Natural Energy, LLC	12.5% Royalty or More	1708	210
	WV-061-005661-004	Deken Wilson  Iris Marie Ballard Wilson	Northeast Natural Energy, LLC	12.5% Royalty or More	1708	214
	WV-061-004560-006 WV-061-005661-003	Justin Wilson	Northeast Natural Energy, LLC	12.5% Royalty or More	1594	1 222
	WV-061-003661-003	Marvin Keith Wilson	Northeast Natural Energy, LLC Northeast Natural Energy, LLC	12.5% Royalty or More 12.5% Royalty or More	1708	212
	WV-061-004503-002	Gary L. Wilson and Marsha Cathern Wilson, JTROS	Northeast Natural Energy, LLC Northeast Natural Energy, LLC	12.5% Royalty or More	1607 1600	272 277
<del></del>	WV-061-004542-006	Arden Lee Culver	Northeast Natural Energy, LLC	12.5% Royalty or More	1719	805
	WV-061-004522-049	Robert Lee Yost	Northeast Natural Energy, LLC	12.5% Royalty or More	1596	596
	WV-061-004604-001	Twyla Wright	Northeast Natural Energy, LLC	12.5% Royalty or More	1596	767
E	WV-049-004839-001		Northeast Natural Energy, LLC	12.5% Royalty or More	1226	927
		CSX Transportation	Northeast Natural Energy, LLC	12.5% Royalty or More	1226	927

-	Lease Number	Grantor, Lessor, etc.	Grantee, Lessee, etc.	Royalty	Book	Pa
G	WV-061-000146-001 >-	XTO Energy, Inc.	Northeast Natural Energy, LLC	12.5% Royalty or More	1282	2
Н	WV-049-005482-001 *	CNX Gas Company, LLC	Northeast Natural Energy, LLC	12.5% Royalty or More	1238	3
1	WV-049-005151-006	Teddy kyle Tuttle	Northeast Natural Energy, LLC	12.5% Royalty or More	1228	4
	WV-049-005151-008	Norma Hood	Northeast Natural Energy, LLC	12.5% Royalty or More	1228	2
	WV-C49-005151-002	Reger Tuttle	Northeast Natural Energy, LLC	12.5% Royalty or More	1227	1.5
	WV-Q49-005151-004	William Tuttle	Northeast Natural Energy, LLC	12.5% Royalty or More	1227	
	WV-049-005151-005	Nancy Tuttle	Northeast Natural Energy, LLC	12,5% Royalty or More	1227	1
	WV-049-005151-001	Judy Tuttle	Northeast Natural Energy, LLC	12.5% Royalty or More	1227	
	WV-043-005151-007	Kathy Tuttle	Northeast Natural Energy, LLC	12.5% Royalty or More	1228	7 9
	WV-049-005151-011	Sheila Kinty	Northeast Natural Energy, LLC	12.5% Reyalty or More	1233	1
	WV-049-005151-012	Debra Erdie	Northeast Natural Energy, LLC	12.5% Royalty or More	1234	
	WV-049-005151-003	Delina Less	Northeast Natural Energy, LLC	12.5% Royalty or More	1227	-
	WV-049-005151-014	Patricia Ann Floyd	Northeast Natural Energy, LLC	12.5% Royalty or More	1234	- 3
	WV-049-005151-010	Chester Lee Michael	Northeast Natural Energy, LLC	12.5% Royalty or More	1232	
	WV-049-005151-016	Paul Huffman	Northeast Natural Energy, LLC	12.5% Royalty or More	1242	1
	WV-049-005151-013	Shiriey Jean Tennant Simpson	Northeast Natural Energy, LLC	12.5% Royalty or More	1234	-3
1	WV-049-005600-005	Sandy Anderson	Northeast Natural Energy, LLC	12.5% Royalty or More	1257	
	WV-049-005321-028	Donald P. Betman	Northeast Natural Energy, LLC		1239	1
	WV-049-005321-025	Kimberly D. Cain		12.5% Royalty or More		-
	WV-049-005321-002	Luella R. Conaway	Northeast Natural Energy, LLC	12.5% Royalty or More	1238	- 1
	WV-049-005600-004	Crystal Renne Grady	Northeast Natural Energy, LLC	12.5% Royalty or More	1234	- 3
	WV-049-005600-004	Heather L Hay	Northeast Natural Energy, LLC	12.5% Royalty or More	1257	- 3
			Northeast Natural Energy, LLC	12,5% Royalty or More	1257	-
	WV-049-005321-030	Kimperly Lee	Northeast Natural Energy, LLC	12,5% Royalty or More	1256	
	WV-049-005321-032	Kitty Moore	Northeast Natural Energy, LLC	12.5% Royalty or More	1258	
	WV-049-005321-031	Bruce Lee	Northeast Natural Energy, LLC	12,5% Royalty or More	1266	
	WV-049-005600-003	Billie J. McCall	Northeast Natural Energy, LUC	12.5% Royalty or More	1257	
	WV-049-005321-033	Nancy Parmiey	Northeast Natural Energy, LLC	12,5% Royalty or More	17.59	1
	WV-049-005321-001	Joseph Parrish Jr.	Northeast Natural Energy, LLC	12.5% Boyalty or More	1233	
	WV-049-005371-003	Barbara L. Yost	Northeast Natural Energy, LLC	12.5% Royalty or More	1324	- 3
	WV-049-005600-001	John Robert Wright	Northeast Natural Energy, LLC	12.5% Royalty or More	1256	1-3
	WV-049-005600-002	Michael I. Wright	Northeast Natural Energy, LLC	12.5% Royalty or More	1256	- 3
	WV-049-005321-027	Lynn Franklin Wright	Northeast Natural Energy, LLC	12.5% Royalty or More	1239	- 3
K	WV-049-005618-001	Jennifried B. McNeal	Northeast Natural Energy, LLC	12.5% Royalty or More	1252	1
	WV-049-005618-003	P.:Joel Snider	Northeast Natural Energy, LLC	12.5% Royalty or More	1258	1
	WV-049-005618-002	Leigh Anne Cunningham	Northeast Natural Energy, LLC	12.5% Royalty or More	1258	1
	WV-049-005505-010	David Toethman	Northeast Natural Energy, LLC	12.5% Royalty or More	1254	1000
	WV-049-005505-008	Cathy Boy en	Northeast Natural Energy, LLC	12.5% Royalty or More	1254	= 2
	WV-049-005505-009	Bernagetta Fleernan	Northeast Natural Energy, LLC	12.5% Royalty or More	1254	
	WV-049-005505-011	Sandra Pazdric	Northeast Natural Energy, LLC	12.5% Royalty or More	1256	
	WV-049-005505-012	James Alcon Wiley	Northeast Natural Energy, LLC	12.5% Royalty or More	1261	
	WV-049-005465-034	Donald P. Betman	Northeast Natural Energy, LLC	12.5% Royalty or More	1261	1
	WV-049-005465-005	James M. Simons	Northeast Natural Energy, LLC	12.5% Royalty or More	1238	
	WV-049-005465-006	Stephen Russell Simons	Northeast Natural Energy, LLC	12.5% Royalty or More	1238	
	WV-049-005600-006	Heather L. Hay	Northeast Natural Energy, LLC	12.5% Royalty or More	1257	
- 13	WV-049-005600-001	John Robert Wright	Northeast Natural Energy, LLC	12.5% Royalty or More	1256	_
	WV-D49-005600-002	Michael J. Wright (	Northeast Natural Energy, LLC		1256	
	WV-049-005465-033	Kimberly B. Cain		12.5% Royalty or More		-
	WV-049-005465-009	Lynn Franklin Wright	Northeast Natural Energy, LLC	12.5% Royalty or More	1255	
	WV-049-005600-003	Billie J. McCall	Northeast Natural Energy, LuC	12.5% Royalty or More	1239	
	WV-049-C05465-038		Northeast Natural Energy, LLC	12,5% Roya ty or More	1257	
		Nancy Parmiey (	Northeast Natural Energy, LLC	12.5% Roya ty or More	1265	
	WV-049-005465-035	Kimperly Lee	Northeast Natural Energy, LLC	12,5% Roya ty or More	1262	-
	WV-049-005465-037	Kitty Mocre	Northeast Natural Energy, LLC	12.5% Royalty or More	1262	-
	WV-049-005465-035	Bruce Lee	Northeast Natural Energy, LLC	12.5% Royalty or More	1262	
	WV-049-005600 005	Sancy Anderson	Northeast Natural Energy, LLC	12.5% Royalty or More	1257	-
	WV-049-005600-004	Crystal Renne Grady	Northeast Natural Energy, LLC	12.5% Royalty or More	1257	
	WV-049-005465-031	Luella R. Conaway	Northeast Natural Energy, LLC	12.5% Royalty or More	1253	
	WV-049-005465-032	Joseph Parrish Jr.	Northeast Natural Energy, LLC	12.5% Royalty or More	1254	100
	WV-049-005465-010	Barbara L. Yost	Northeast Natural Energy, LLC	12.5% Royalty or More	1239	1
L	WV-049-005273-000	Gary L. Moore and Ruth A. Moore	Northeast Natural Energy, LLC	12.5% Royalty or More	1231	
M	WV-049-005320-000	Shirley Lou Brookover	Northeast Natural Energy, LLC	12.5% Royalty or More	1233	



August 3, 2021

WV Department of Environmental Protection Office of Oil and Gas Management 601 57<sup>th</sup> Street, SE Charleston, West Virginia 25304

RE: McClellan 2H, 4H, 8H, and 12H

Dear Permit Reviewer:

Please be advised that Northeast Natural Energy LLC has the right to drill, extract and produce the minerals beneath the roads identified as Crossroads Rd., State Run Rd (SR 14), Glades Run Rd., and Harvey Run Rd (SR 15/7) on the enclosed survey plats.

Sincerely,

Charles Dornetto

Charles Dornetto

Manager - Land Operations

Enclosure

Office of Oil and Gas

AUG 16 2021

WV Department of Environmental Protection

WW-6AC (1/12)

RECEIVED
Office of Oil and Gas

# STATE OF WEST VIRGINIA AUG 1 6 2021 DEPARTMENT OF ENVIRONMENTAL PROTECTION, OFFICE OF OIL AND GAS NOTICE CERTIFICATION WV Department of Environmental Protection

Date of Notic	e Certification: 08/05/2021			7- i Well No. <sup>8H</sup> Name: McClellan
	ocen given: e provisions in West Virginia Code § tract of land as follows:	22-6A, the Operator has pro		quired parties with the Notice Forms listed
State:	West Virginia	TIPES EXTATS DO	Easting:	581906,5
County:	Monongalia	UTM NAD 83	Northing:	4386013.0
	Battelle	Public Road Acc	ager.	SR 15/7 (Harvey Run Road)
District:	Danene	Linnie Mouti Mei	PD39-	Six 19/ (Flore) Figure Cont.
District: Quadrangle:	Mannington	Generally used		McClellan

Pursuant to West Virginia Code § 22-6A-7(b), every permit application filed under this section shall be on a form as may be prescribed by the secretary, shall be verified and shall contain the following information: (14) A certification from the operator that (i) it has provided the owners of the surface described in subdivisions (1), (2) and (4), subsection (b), section ten of this article, the information required by subsections (b) and (c), section sixteen of this article; (ii) that the requirement was deemed satisfied as a result of giving the surface owner notice of entry to survey pursuant to subsection (a), section ten of this article six-a; or (iii) the notice requirements of subsection (b), section sixteen of this article were waived in writing by the surface owner; and Pursuant to West Virginia Code § 22-6A-11(b), the applicant shall tender proof of and certify to the secretary that the notice requirements of section ten of this article have been completed by the applicant.

that the Operator has properly served the required	rator has attached proof to this Notice Certification parties with the following:	OOG OFFICE USE
*PLEASE CHECK ALL THAT APPLY		ONLY
	■ NOTICE NOT REQUIRED BECAUSE NO SEISMIC ACTIVITY WAS CONDUCTED	RECEIVED/
2. NOTICE OF ENTRY FOR PLAT SURVE	Y or NO PLAT SURVEY WAS CONDUCTED	☐ RECEIVED
	☐ NOTICE NOT REQUIRED BECAUSE NOTICE OF ENTRY FOR PLAT SURVEY WAS CONDUCTED or	RECEIVED/ NOT REQUIRED
	☐ WRITTEN WAIVER BY SURFACE OWNER (PLEASE ATTACH)	
4. NOTICE OF PLANNED OPERATION		☐ RECEIVED
5. PUBLIC NOTICE		☐ RECEIVED
■ 6. NOTICE OF APPLICATION		☐ RECEIVED

### Required Attachments:

The Operator shall attach to this Notice Certification Form all Notice Forms and Certifications of Notice that have been provided to the required parties and/or any associated written waivers. For the Public Notice, the operator shall attach a copy of the Class II Legal Advertisement with publication date verification or the associated Affidavit of Publication. The attached Notice Forms and Certifications of Notice shall serve as proof that the required parties have been noticed as required under West Virginia Code § 22-6A. Pursuant to West Virginia Code § 22-6A-11(b), the Certification of Notice to the person may be made by affidavit of personal service, the return receipt card or other postal receipt for certified mailing.

### Certification of Notice is hereby given:


THEREFORE, I Hollie Wedley, have read and understand the notice requirements within West Virginia Code § 22-6A. I certify that as required under West Virginia Code § 22-6A, I have served the attached copies of the Notice Forms, identified above, to the required parties through personal service, by registered mail or by any method of delivery that requires a receipt or signature confirmation. I certify under penalty of law that I have personally examined and am familiar with the information submitted in this Notice Certification and all attachments, and that based on my inquiry of those individuals immediately responsible for obtaining the information, I believe that the information is true, accurate and complete. I am aware that there are significant penalties for submitting false information, including the possibility of fine and imprisonment.

 Well Operator:
 Northeast Natural Energy LLC
 Address:
 707 Virginia St. E, Suite 1200

 By:
 Hollie Medley
 Charleston, WV 26501

 Its:
 Regulatory Manager
 Facsimile:
 304-241-5972

 Telephone:
 304-212-0422
 Email:
 hmedley@nne-llc.com



Subscribed and sworn before me this 114 day of August 2.021

My Commission Expires August 10, 2023

Oil and Gas Privacy Notice:

The Office of Oil and Gas processes your personal information, such as name, address and telephone number, as part of our regulatory duties. Your personal information may be disclosed to other State agencies or third parties in the normal course of business or as needed to comply with statutory or regulatory requirements, including Freedom of Information Act requests. Our office will appropriately secure your personal information. If you have any questions about our use or your personal information, please contact DEP's Chief Privacy Officer at depprivacyofficer@wv.gov.

WW-6A (9-13)

API NO. 47	
OPERATOR WELL NO.	8H
Well Pad Name: McClellan	

## STATE OF WEST VIRGINIA DEPARTMENT OF ENVIRONMENTAL PROTECTION, OFFICE OF OIL AND GAS NOTICE OF APPLICATION

Notice Time Requirement: notice shall be provided no later than the filing date of permit application. RECEIVED Date of Notice: 8/4/2021 Date Permit Application Filed: 8/14/2021 Office of Oil and Gas Notice of: AUG 16 2021 PERMIT FOR ANY CERTIFICATE OF APPROVAL FOR THE WV Department of WELL WORK CONSTRUCTION OF AN IMPOUNDMENT OR PIT Environmental Protection Delivery method pursuant to West Virginia Code § 22-6A-10(b) REGISTERED METHOD OF DELIVERY THAT REOUIRES A PERSONAL SERVICE MAIL RECEIPT OR SIGNATURE CONFIRMATION Pursuant to W. Va. Code § 22-6A-10(b) no later than the filing date of the application, the applicant for a permit for any well work or for a certificate of approval for the construction of an impoundment or pit as required by this article shall deliver, by personal service or by registered mail or by any method of delivery that requires a receipt or signature confirmation, copies of the application, the erosion and sediment control plan required by section seven of this article, and the well plat to each of the following persons: (1) The owners of record of the surface of the tract on which the well is or is proposed to be located; (2) The owners of record of the surface tract or tracts overlying the oil and gas leasehold being developed by the proposed well work, if the surface tract is to be used for roads or other land disturbance as described in the erosion and sediment control plan submitted pursuant to subsection (c), section seven of this article; (3) The coal owner, operator or lessee, in the event the tract of land on which the well proposed to be drilled is located [sic] is known to be underlain by one or more coal seams; (4) The owners of record of the surface tract or tracts overlying the oil and gas leasehold being developed by the proposed well work, if the surface tract is to be used for the placement, construction, enlargement, alteration, repair, removal or abandonment of any impoundment or pit as described in section nine of this article; (5) Any surface owner or water purveyor who is known to the applicant to have a water well, spring or water supply source located within one thousand five hundred feet of the center of the well pad which is used to provide water for consumption by humans or domestic animals; and (6) The operator of any natural gas storage field within which the proposed well work activity is to take place. (c)(1) If more than three tenants in common or other co-owners of interests described in subsection (b) of this section hold interests in the lands, the applicant may serve the documents required upon the person described in the records of the sheriff required to be maintained pursuant to section eight, article one, chapter eleven-a of this code. (2) Notwithstanding any provision of this article to the contrary, notice to a lien holder is not notice to a landowner, unless the lien holder is the landowner. W. Va. Code R. § 35-8-5.7.a requires, in part, that the operator shall also provide the Well Site Safety Plan ("WSSP") to the surface owner and any water purveyor or surface owner subject to notice and water testing as provided in section 15 of this rule. ☑ Application Notice ☑ WSSP Notice ☑ E&S Plan Notice ☑ Well Plat Notice is hereby provided to: F SURFACE OWNER(s) 77 COAL OWNER OR LESSEE Name: see attached Name: see attached Address: Address: COAL OPERATOR Name: Address: Name: see attached Address: [7] SURFACE OWNER(s) (Road and/or Other Disturbance) Name: see attached \_\_\_\_\_ IT SURFACE OWNER OF WATER WELL Address: AND/OR WATER PURVEYOR(s) Name: see attached Name: Address: Address: ☐ OPERATOR OF ANY NATURAL GAS STORAGE FIELD ☐ SURFACE OWNER(s) (Impoundments or Pits) Name: \_\_\_\_\_ Name: Address: Address: \*Please attach additional forms if necessary

WW-6A (8-13) RECEIVED
Office of Oil and Gas

AUG 1 6 2021

API NO. 47OPERATOR WELL NO. 8H
Well Pad Name: McClellan

WV Department of Environmental Protection

Notice is hereby given;

Pursuant to West Virginia Code § 22-6A-10(b), notice is hereby given that the undersigned well operator has applied for a permit for well work or for a certificate of approval for the construction of an impoundment or pit.

#### This Notice Shall Include:

Pursuant to W. Va. Code § 22-6A-10(b), this notice shall include: (1) copies of the application: (2) the crosion and sediment control plan required by section seven of this article; and (3) the well plat.

Pursuant to W. Va. Code § 22-6A-10(f), this notice shall include: (1) a statement of the time limits for filing written comments; (2) who may file written comments; (3) the name and address of the secretary for the purpose of filing the comments and obtaining additional information; and (4) a statement that the persons may request, at the time of submitting written comments, notice of the permit decision and a list of persons qualified to test water.

Pursuant to W. Va. Code R. § 35-8-5.7.a, the operator shall provide the Well Site Safety Plan to the surface owner and any water purveyor or surface owner subject to notice and water testing as provided in section 15 of this rule.

Pursuant to W. Va. Code R. § 35-8-15.2.c, this notice shall: (1) contain a statement of the surface owner's and water purveyor's right to request sampling and analysis; (2) advise the surface owner and water purveyor of the rebuttable presumption for contamination or deprivation of a fresh water source or supply; advise the surface owner and water purveyor that refusal to allow the operator to conduct a pre-drilling water well test constitutes a method to rebut the presumption of liability; (3) advise the surface owner and water purveyor of his or her independent right to sample and analyze any water supply at his or her own expense; advise the surface owner and water purveyor whether or not the operator will utilize an independent laboratory to analyze any sample; and (4) advise the surface owner and or water purveyor that he or she can obtain from the Chief a list of water testing laboratories in the subject area capable of and qualified to test water supplies in accordance with standard acceptable methods.

Additional information related to horizontal drilling may be obtained from the Secretary, at the WV Department of Unvironmental Protection headquarters, located at 601 57<sup>th</sup> Street, SE, Charleston, WV 25304 (304-926-0450) or by visiting <a href="https://www.dep.wv.gov/oil-and-gas/pages/default.aspx">www.dep.wv.gov/oil-and-gas/pages/default.aspx</a>.

### Well Location Restrictions

Pursuant to W. Va. Code § 22-6A-12, Wells may not be drilled within two hundred fifty feet measured horizontally from any existing water well or developed spring used for human or domestic animal consumption. The center of well pads may not be located within six hundred twenty-five feet of an occupied dwelling structure, or a building two thousand five hundred square feet or larger used to house or shelter dairy cattle or poultry husbandry. This limitation is applicable to those wells, developed springs, dwellings or agricultural buildings that existed on the date a notice to the surface owner of planned entry for surveying or staking as provided in section ten of this article or a notice of intent to drill a horizontal well as provided in subsection (b), section sixteen of this article was provided, whichever occurs first, and to any dwelling under construction prior to that date. This limitation may be waived by written consent of the surface owner transmitted to the department and recorded in the real property records maintained by the clerk of the county commission for the county in which such property is located. Furthermore, the well operator may be granted a variance by the secretary from these distance restrictions upon submission of a plan which identifies the sufficient measures, facilities or practices to be employed during well site construction, drilling and operations. The variance, if granted, shall include terms and conditions the department requires to ensure the safety and protection of affected persons and property. The terms and conditions may include insurance, bonding and indemnification, as well as technical requirements. (b) No well pad may be prepared or well drilled within one hundred feet measured horizontally from any perennial stream, natural or artificial lake, pond or reservoir, or a wetland, or within three hundred feet of a naturally reproducing trout stream. No well pad may be located within one thousand feet of a surface or ground water intake of a public water supply. The distance from the public water supply as identified by the department shall be measured as follows: (1) For a surface water intake on a lake or reservoir, the distance shall be measured from the boundary of the lake or reservoir. (2) For a surface water intake on a flowing stream, the distance shall be measured from a semicircular radius extending upstream of the surface water intake. (3) For a groundwater source, the distance shall be measured from the wellhead or spring. The department may, in its discretion, waive these distance restrictions upon submission of a plan identifying sufficient measures, facilities or practices to be employed during well site construction, drilling and operations to protect the waters of the state. A waiver, if granted, shall impose any permit conditions as the secretary considers necessary. (c) Notwithstanding the foregoing provisions of this section, nothing contained in this section prevents an operator from conducting the activities permitted or authorized by a Clean Water Act Section 404 permit or other approval from the United States Army Corps of Engineers within any waters of the state or within the restricted areas referenced in this section. (d) The well location restrictions set forth in this section shall not apply to any well on a multiple well pad if at least one of the wells was permitted prior to the effective date of this article. (e) The secretary shall, by December 31, 2012, report to the Legislature on the noise, light, dust and volatile organic compounds generated by the drilling of horizontal wells as they relate to the well location restrictions regarding occupied dwelling structures pursuant to this section. Upon a finding, if any, by the secretary that the well location restrictions regarding occupied dwelling structures are inadequate or otherwise require alteration to address the items

### RECEIVED Office of Oil and Gas

WW-6A (8-13)

AUG 16 2021

API NO. 47-OPERATOR WELL NO. 8H

Well Pad Name: McClellan

WV Department of examined in the study required by this subsection, the secretary shall metal free tackprity to propose for promulgation legislative rules establishing guidelines and procedures regarding reasonable levels of noise, light, dust and volatile organic compounds relating to drilling horizontal wells, including reasonable means of mitigating such factors, if necessary.

#### Water Well Testing:

Pursuant to West Virginia Code § 22-6A-10(d), notification shall be made, with respect to surface landowners identified in subsection (b) or water purveyors identified in subdivision (5), subsection (b) of this section, of the opportunity for testing their water well. The operator shall provide an analysis to such surface landowner or water purveyor at their request.

#### Water Testing Laboratories:

Pursuant to West Virginia Code & 22-6A-10(i), persons entitled to notice pursuant to subsection (b) of this section may contact the department to ascertain the names and locations of water testing laboratories in the subject area capable and qualified to test water supplies in accordance with standard accepted methods. In compiling that list of names the department shall consult with the state Bureau for Public Health and local health departments. A surface owner and water purveyor has an independent right to sample and analyze any water supply at his or her own expense. The laboratory utilized by the operator shall be approved by the agency as being certified and capable of performing sample analyses in accordance with this section.

### Rebuttable Presumption for Contamination or Deprivation of a Fresh Water Source or Supply:

W. Va. Code § 22-6A-18 requires that (b) unless rebutted by one of the defenses established in subsection (c) of this section, in any action for contamination or deprivation of a fresh water source or supply within one thousand five hundred feet of the center of the well pad for horizontal well, there is a rebuttable presumption that the drilling and the oil or gas well or either was the proximate cause of the contamination or deprivation of the fresh water source or supply. (c) In order to rebut the presumption of liability established in subsection (b) of this section, the operator must prove by a preponderance of the evidence one of the following defenses: (1) The pollution existed prior to the drilling or alteration activity as determined by a predrilling or prealteration water well test. (2) The landowner or water purveyor refused to allow the operator access to the property to conduct a predrilling or prealteration water well test. (3) The water supply is not within one thousand five hundred feet of the well. (4) The pollution occurred more than six months after completion of drilling or alteration activities. (5) The pollution occurred as the result of some cause other than the drilling or alteration activity. (d) Any operator electing to preserve its defenses under subdivision (1), subsection (c) of this section shall retain the services of an independent certified laboratory to conduct the predrilling or prealteration water well test. A copy of the results of the test shall be submitted to the department and the surface owner or water purveyor in a manner prescribed by the secretary. (e) Any operator shall replace the water supply of an owner of interest in real property who obtains all or part of that owner's supply of water for domestic, agricultural, industrial or other legitimate use from an underground or surface source with a comparable water supply where the secretary determines that the water supply has been affected by contamination, diminution or interruption proximately caused by the oil or gas operation, unless waived in writing by that owner. (f) The secretary may order the operator conducting the oil or gas operation to: (1) Provide an emergency drinking water supply within twenty-four hours; (2) Provide temporary water supply within seventy-two hours; (3) Within thirty days begin activities to establish a permanent water supply or submit a proposal to the secretary outlining the measures and timetables to be used in establishing a permanent supply. The total time in providing a permanent water supply may not exceed two years. If the operator demonstrates that providing a permanent replacement water supply cannot be completed within two years, the secretary may extend the time frame on case-by-case basis; and (4) Pay all reasonable costs incurred by the real property owner in securing a water supply. (g) A person as described in subsection (b) of this section aggrieved under the provisions of subsections (b), (e) or (f) of this section may seek relief in court... (i) Notwithstanding the denial of the operator of responsibility for the damage to the real property owner's water supply or the status of any appeal on determination of liability for the damage to the real property owner's water supply, the operator may not discontinue providing the required water service until authorized to do so by the secretary or a court of competent jurisdiction.

#### Written Comment:

Pursuant to West Virginia Code § 22-6A-11(a), all persons described in subsection (b), section ten of this article may file written comments with the secretary as to the location or construction of the applicant's proposed well work within thirty days after the application is filed with the secretary. All persons described in West Virginia Code § 22-6A-10(b) may file written comments as to the location or construction of the applicant's proposed well work to the Secretary at:

Chief, Office of Oil and Gas Department of Environmental Protection 601 57th St. SE Charleston, WV 25304 (304) 926-0450

Such persons may request, at the time of submitting written comments, notice of the permit decision and a list of persons qualified to test water. NOTE: YOU ARE NOT REQUIRED TO FILE ANY COMMENT.

WW-6A (8-13) API NO. 47-\_

OPERATOR WELL NO. 8H
Well Pad Name: McClellan

Time Limits and Methods for Filing Comments.

The law requires these materials to be served on or before the date the operator files its Application. You have THIRTY (30) DAYS after the filing date to file your comments. Comments must be filed in person or received in the mail by the Chief's office by the time stated above. You may call the Chief's office to be sure of the date. Check with your postmaster to ensure adequate delivery time or to arrange special expedited handling. If you have been contacted by the well operator and you have signed a "voluntary statement of no objection" to the planned work described in these materials, then the permit may be issued at any time.

Pursuant to West Virginia Code § 22-6A-11(c)(2), Any objections of the affected coal operators and coal scam owners and lessees shall be addressed through the processes and procedures that exist under sections fifteen, seventeen and forty, article six of this chapter, as applicable and as incorporated into this article by section five of this article. The written comments filed by the parties entitled to notice under subdivisions (1), (2), (4), (5) and (6), subsection (b), section ten of this article shall be considered by the secretary in the permit issuance process, but the parties are not entitled to participate in the processes and proceedings that exist under sections fifteen, seventeen or forty, article six of this chapter, as applicable and as incorporated into this article by section five of this article

**Comment Requirements** 

Your comments must be in writing and include your name, address and telephone number, the well operator's name and well number and the approximate location of the proposed well site including district and county from the application. You may add other documents, such as sketches, maps or photographs to support your comments.

Disclaimer: All comments received will be placed on our web site <a href="http://www.dep.wv.gov/oil-and-gas/Horizontal-Permits/Pages/default.aspx">http://www.dep.wv.gov/oil-and-gas/Horizontal-Permits/Pages/default.aspx</a> and the applicant will automatically be forwarded an email notice that such comments have been submitted. The applicant will be expected to provide a response to comments submitted by any surface owner, water purveyor or natural gas storage operator noticed within the application.

#### Permit Denial or Condition

The Chief has the power to deny or condition a well work permit. Pursuant to West Virginia Code § 22-6A-8(d), the permit may not be issued or be conditioned, including conditions with respect to the location of the well and access roads prior to issuance if the director determines that:

- (1) The proposed well work will constitute a hazard to the safety of persons;
- (2) The plan for soil erosion and sediment control is not adequate or effective;
- (3) Damage would occur to publicly owned lands or resources; or
- (4) The proposed well work fails to protect fresh water sources or supplies.

A permit may also be denied under West Virginia Code § 22-6A-7(k), the secretary shall deny the issuance of a permit if the secretary determines that the applicant has committed a substantial violation of a previously issued permit for a horizontal well, including the applicable erosion and sediment control plan associated with the previously issued permit, or a substantial violation of one or more of the rules promulgated under this article, and in each instance has failed to abate or seek review of the violation within the time prescribed by the secretary pursuant to the provisions of subdivisions (1) and (2), subsection (a), section five of this article and the rules promulgated hereunder, which time may not be unreasonable.

Pursuant to West Virginia Code § 22-6A-10(g), any person entitled to submit written comments to the secretary pursuant to subsection (a), section eleven of this article, shall also be entitled to receive from the secretary a copy of the permit as issued or a copy of the order modifying or denying the permit if the person requests receipt of them as a part of the written comments submitted concerning the permit application. Such persons may request, at the time of submitting written comments, notice of the permit decision and a list of persons qualified to test water.

\*\*RECEIVED\*\* Gas\*\*

AUG 1 6 2021

WV Department of Environmental Protection WW-6A (8-13)

API NO. 47-OPERATOR WELL NO. 8H Well Pad Name: McClellan

Notice is hereby given by:

Well Operator: Northeast Natural Energy LLC

Telephone: 304-212-0422 Email: hmedley@nne-llc.com Address: 707 Virginia Street E, Suite 1200

Facsimile: 304-241-5972

Charleston, WV 25301

Oil and Gas Privacy Notice:

The Office of Oil and Gas processes your personal information, such as name, address and telephone number, as part of our regulatory duties. Your personal information may be disclosed to other State agencies or third parties in the normal course of business or as needed to comply with statutory or regulatory requirements, including Freedom of Information Act requests. Our office will appropriately secure your personal information. If you have any questions about our use or your personal information, please contact DEP's Chief Privacy Officer at depprivacyofficer@wv.gov.

OFFICIAL SEAL
NOTARY PUBLIC
STATE OF WEST VIRGINIA
Kristen Brooks
Northeast Natural Energy LLC
48 Donley St., Suite 601
Morgantown, WV 26501
My Commission Expires Aug. 10, 2023 OFFICIAL SEAL
NOTARY PUBLIC
STATE OF WEST VIRGINIA
Kristen Brooks
Northeast Natural Energy LLC
48 Donley St., Suite 601
Morgantown, WV 26501
My Commission Expires Aug. 10, 2023

Subscribed and sworn before me this HM day of August 2021

HOUSE Public

My Commission Expires Aug. 10, 2023

RECEIVED Office of Oil and Gas

AUG 1 6 2021

WV Department of **Environmental Protection** 



#### **Surface Owner(s):**

Klondike Real Estate Partnership √ 107 2<sup>nd</sup> Avenue Columbia, TN 38401

#### **Surface Owner(s) – Road and/or Other Disturbance:**

Klondike Real Estate Partnership 107 2<sup>nd</sup> Avenue Columbia, TN 38401

#### Coal Owner(s) or Lessee(s):

Murray Energy Corporation & Consolidation Coal Company 46226 National Road St. Clairsville, OH 43950

PT Power LLC PO Box 605 Milton, WV 25541

#### Coal Operator(s)

Murray Energy Corporation & Consolidation Coal Company 46226 National Road St. Clairsville, OH 43950

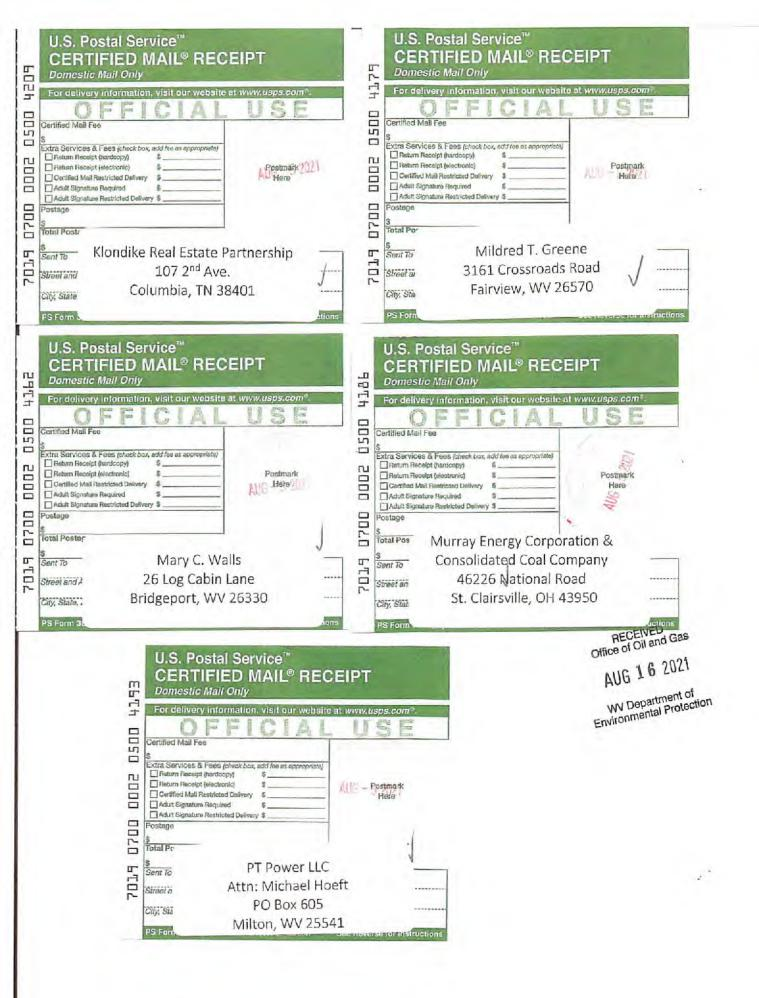
#### Surface Owner of Water Well and/or Water Purveyor(s)

Mary C. Walls 26 Log Cabin Lane Bridgeport, WV 26330

Mildred T. Greene V 3161 Crossroads Road Fairview, WV 26570 RECEIVED
Office of Oil and Gas

AUG 16 2021

WV Department of Environmental Protection



WW-6A3 (1/12)

# STATE OF WEST VIRGINIA DEPARTMENT OF ENVIRONMENTAL PROTECTION, OFFICE OF OIL AND GAS NOTICE OF ENTRY FOR PLAT SURVEY

	Requirement:	Notice shall be prov	ided at least SEVEN (7) da	ys but no more that	n FORTY-FIVE	(45) days prior to	
entry  Date of Notic	e: 6/8/2016	Date of Plan	ned Entry: 6/15/2016				
Delivery met	hod pursuant	to West Virginia C	ode § 22-6A-10a				
☐ PERSON	IAI 🔳	REGISTERED	☐ METHOD OF DEL	IVERY THAT RE	FOLURES A		
SERVICE		MAIL	RECEIPT OR SIGN				
on to the surfa but no more the beneath such to owner of mine and Sediment	ce tract to cond nan forty-five d ract that has fil erals underlying Control Manua	duct any plat survey lays prior to such en- led a declaration pur g such tract in the co al and the statutes an	rior to filing a permit applic required pursuant to this a ry to: (1) The surface owne suant to section thirty-six, a anty tax records. The notic d rules related to oil and ga	rticle. Such notice s r of such tract; (2) t rticle six, chapter t e shall include a sta s exploration and p	shall be provided to any owner or le wenty-two of this atement that copie troduction may be	at least seven days essee of coal seams code; and (3) any es of the state Erosion obtained from the	
		hall include contact obtain copies from th	nformation, including the a e secretary.	ddress for a web pa	age on the Secreta	RECEIVED	
Notice is here	by provided t	0:				Office of Oil and Gas	
SUDEAC	E OWNER(s)		■ COA	L OWNER OR LE	9999	AUG 1 6 2021	
Name: see altac					JULE	WV Department of	
Name: see attached Address:			Address:	Address:			
Name:						_	
Address:			■ MINI	ERAL OWNER(s)			
			Name: see				
Name:			Address:				
Address:				h additional forms if ne	cessary	=	
a plat survey o State:	est Virginia Co on the tract of la West Virginia	ode § 22-6A-10(a), r and as follows:		ude & Longitude:	39.6216, -80.2786		
County:	Monongalia		Public Road A	Access:	SR 15/7 (Harvey Run Road)		
District: Quadrangle:	Battelle Mannington		7.574.57.77.75.44.7	Watershed: Generally used farm name:		Upper Mcnongahela River  McClellan	
Copies of the may be obtain Charleston, W	state Erosion a ed from the Se V 25304 (304	cretary, at the WV I -926-0450). Copies	Manual and the statutes an epartment of Environmenta of such documents or addit wv.gov/oil-and-gas/pages/o	d rules related to oi il Protection headquional information re	il and gas explora uarters, located at	601 57th Street, SE,	
	eby given by		Address:	707 Virginia Street East	, Suite 1200		
Notice is her			Address:	707 Virginia Street East Charleston, WV 25301	, Suite 1200		

#### Oil and Gas Privacy Notice:

The Office of Oil and Gas processes your personal information, such as name, address and telephone number, as part of our regulatory duties. Your personal information may be disclosed to other State agencies or third parties in the normal course of business or as needed to comply with statutory or regulatory requirements, including Freedom of Information Act requests. Our office will appropriately secure your personal information. If you have any questions about our use or your personal information, please contact DEP's Chief Privacy Officer at <a href="mailto:deprivacyofficer@wv.gov">deprivacyofficer@wv.gov</a>.

#### **McClellan Pad**

#### Surface Owner - Drill Site/Access Road

Nettiealyce McClellan and Michelle D. Moore 113 Poplar Street Dickson, TN 37055

Alycemarie McClellan 3601 N. Highland Ave Tampa, FL 33603

#### Mineral Owner

Barbara June Sutton √ 2228 Decature Road Wilmington, DE 19810

Stephen R. Sutton and Douglas B. Sutton 591 Henderson Road Bel Air, MD 21204

Eric Carl Malmgren 228 1<sup>st</sup> Ave J Estell Manor, NJ 08319

#### Coal Owner

Consol Mining Company LLC CNX Center 1000 Consol Energy Drive Canonsburg, PA 15317

Murray Energy Corporation 46226 National Road St. Clairsville, OH 43950 RECEIVED
Office of Oil and Gas

AUG 16 2021

WV Department of Environmental Protection

## STATE OF WEST VIRGINIA DEPARTMENT OF ENVIRONMENTAL PROTECTION, OFFICE OF OIL AND GAS NOTICE OF INTENT TO DRILL

Pursuant to W. Va. Code § 22-6A-16(b), the Notice of Intent to Drill is only required if the notice requirements of W. Va. Code § 22-6A-10(a) have NOT been met or if the Notice of Intent to Drill requirement has NOT been waived in writing by the surface owner.

Date of Noti		all be provided at least TEN (10) days prior to filing a  Date Permit Application Filed: 08/14/2021	permit application. RECEIVED Office of Oil and Gas
Delivery me	hod pursuant to West V	irginia Code § 22-6A-16(b)	AUG 16 2021
☐ HAND DELIVE	WV Department of Environmental Protection		
receipt reque drilling a hor of this subsec- subsection m and if availab Notice is he	sted or hand delivery, give izontal well: <i>Provided</i> , T tion as of the date the noti ay be waived in writing by le, facsimile number and e reby provided to the S	), at least ten days prior to filing a permit application, the surface owner notice of its intent to enter upon that notice given pursuant to subsection (a), section to ice was provided to the surface owner: <i>Provided, how the surface owner</i> . The notice, if required, shall include the company of the operator and the operator and the operator turns of the owner.	ne surface owner's land for the purpose of on of this article satisfies the requirements vever, That the notice requirements of this ude the name, address, telephone number,
	ike Real Estate Partnership	Name:	
Address: 107	2nd Ave.	Address:	
Colu	mbia, TN 38401		
the surface of State: County: District:	West Virginia  Monongalia  Battelle	c of drilling a horizontal well on the tract of land as fo  UTM NAD 83 Easting: Northing: Public Road Access:	10WS; 561906.5 4386013.0
Quadrangle:	TV - V V	Generally used farm name:	SR 15/7 (Harvey Run Road)
Quadrangic.	Mannington	Senerally direct farm mante.	SR 15/7 (Harvey Run Road) McClellan
Watershed:	Upper Monongahela	Generally also fall mains.	
Watershed: This Notice Pursuant to facsimile nur related to ho	Upper Monongahela  Shall Include: West Virginia Code § 22 hber and electronic mail izontal drilling may be ob	-6A-16(b), this notice shall include the name, addreaddress of the operator and the operator's authorize brained from the Secretary, at the WV Department of the NV 25304 (304-926-0450) or by visiting www.de	ess, telephone number, and if available, and representative. Additional information f Environmental Protection headquarters,
Watershed: This Notice Pursuant to facsimile nur related to hos located at 60 Notice is he	Upper Monongahela  Shall Include: West Virginia Code § 22 hber and electronic mail izontal drilling may be of 57th Street, SE, Charlesto reby given by:	-6A-16(b), this notice shall include the name, address of the operator and the operator's authorize brained from the Secretary, at the WV Department of the WV 25304 (304-926-0450) or by visiting www.de	ess, telephone number, and if available, and representative. Additional information f Environmental Protection headquarters,
Watershed: This Notice Pursuant to facsimile nur related to hoo located at 60  Notice is he Well Operate	Shall Include: West Virginia Code § 22 hber and electronic mail izontal drilling may be ob 57th Street, SE, Charlesto	-6A-16(b), this notice shall include the name, address of the operator and the operator's authorized stained from the Secretary, at the WV Department of the NV 25304 (304-926-0450) or by visiting <a href="https://www.decaptrocommons.org/www.decap&lt;/td&gt;&lt;td&gt;ess, telephone number, and if available, and representative. Additional information f Environmental Protection headquarters,&lt;/td&gt;&lt;/tr&gt;&lt;tr&gt;&lt;td&gt;Watershed: This Notice Pursuant to facsimile nur related to hoo located at 60  Notice is he Well Operate&lt;/td&gt;&lt;td&gt;Upper Monongahela  Shall Include: West Virginia Code § 22 hber and electronic mail izontal drilling may be of 57th Street, SE, Charlesto reby given by:&lt;/td&gt;&lt;td&gt;-6A-16(b), this notice shall include the name, addraddress of the operator and the operator's authorize brained from the Secretary, at the WV Department of the NV 25304 (304-926-0450) or by visiting &lt;a href=" https:="" td="" www.de<="" www.decaper.com=""><td>ess, telephone number, and if available, and representative. Additional information f Environmental Protection headquarters, p.wv.gov/oil-and-gas/pages/default.aspx.</td></a>	ess, telephone number, and if available, and representative. Additional information f Environmental Protection headquarters, p.wv.gov/oil-and-gas/pages/default.aspx.
Watershed: This Notice Pursuant to facsimile nur related to hoo located at 60  Notice is he Well Operate	Upper Monongahela  Shall Include: West Virginia Code § 22 aber and electronic mail izontal drilling may be ob 57th Street, SE, Charlesto reby given by: T: Northeast Natural Energy LL	-6A-16(b), this notice shall include the name, addraddress of the operator and the operator's authorize brained from the Secretary, at the WV Department of the NV 25304 (304-926-0450) or by visiting <a href="https://www.decaper.com/www.de&lt;/td&gt;&lt;td&gt;ess, telephone number, and if available, ed representative. Additional information f Environmental Protection headquarters, ep.wv.gov/oil-and-gas/pages/default.aspx.  Holly Medley, Regulatory Manager&lt;/td&gt;&lt;/tr&gt;&lt;tr&gt;&lt;td&gt;Watershed: This Notice Pursuant to facsimile nur related to hos located at 60  Notice is he Well Operate Address: Telephone:&lt;/td&gt;&lt;td&gt;Upper Monongahela  Shall Include: West Virginia Code § 22 aber and electronic mail izontal drilling may be ob 57th Street, SE, Charlesto reby given by: Northeast Natural Energy LLC 707 Virginia Street E., Suite 1&lt;/td&gt;&lt;td&gt;-6A-16(b), this notice shall include the name, addraddress of the operator and the operator's authorize brained from the Secretary, at the WV Department of the NV 25304 (304-926-0450) or by visiting &lt;a href=" https:="" td="" www.de<="" www.decaper.com=""><td>ess, telephone number, and if available, and representative. Additional information f Environmental Protection headquarters, p.wv.gov/oil-and-gas/pages/default.aspx.  Holly Medley, Regulatory Manager 48 Donley Street, Suite 601</td></a>	ess, telephone number, and if available, and representative. Additional information f Environmental Protection headquarters, p.wv.gov/oil-and-gas/pages/default.aspx.  Holly Medley, Regulatory Manager 48 Donley Street, Suite 601
Watershed: This Notice Pursuant to facsimile nur related to hos located at 60 Notice is he Well Operate Address:	Upper Monongahela  Shall Include: West Virginia Code § 22 nber and electronic mail izontal drilling may be ob 57th Street, SE, Charlesto reby given by: The Northeast Natural Energy LLC 707 Virginia Street E., Suite 1 Charleston, WV 25301	-6A-16(b), this notice shall include the name, address of the operator and the operator's authorize brained from the Secretary, at the WV Department of the NV 25304 (304-926-0450) or by visiting	

#### Oil and Gas Privacy Notice:

The Office of Oil and Gas processes your personal information, such as name, address and telephone number, as part of our regulatory duties. Your personal information may be disclosed to other State agencies or third parties in the normal course of business or as needed to comply with statutory or regulatory requirements, including Freedom of Information Act requests. Our office will appropriately secure your personal information. If you have any questions about our use or your personal information, please contact DEP's Chief Privacy Officer at <a href="mailto:deprivacyofficer@wv.gov">deprivacyofficer@wv.gov</a>.

Operator Well No. McClellan 8H

WW-6A5 (1/12)

# STATE OF WEST VIRGINIA DEPARTMENT OF ENVIRONMENTAL PROTECTION, OFFICE OF OIL AND GAS NOTICE OF PLANNED OPERATION

Notice T Date of	Time Ro Notice:	equirement: notice shall be p 08/04/2021 Date	rovided no Permit Ap	later than the filing plication Filed: 08/	date of permit	application.
Deliver	y metho	od pursuant to West Virgini	a Code § 2	2-6A-16(c)		
■ CI	RTIE	ED MAIL	П	HAND		
		RECEIPT REQUESTED	-	DELIVERY		
return re the plan required drilling damages	ned ope to be p of a ho s to the	equested or hand delivery, giveration. The notice required rovided by subsection (b), secrizontal well; and (3) A proposurface affected by oil and ga	e the surfa by this su ction ten of bosed surfa s operation	ce owner whose land bsection shall inclu this article to a surf ce use and compens s to the extent the da	d will be used for de: (1) A copy face owner whose sation agreement amages are com	cation, an operator shall, by certified mail or the drilling of a horizontal well notice of of this code section; (2) The information se land will be used in conjunction with the at containing an offer of compensation for pensable under article six-b of this chapter. sted in the records of the sheriff at the time
of notice						RECEIVED Office of Oil and Gas
	ddress I	y provided to the SURFACI isted in the records of the she Real Estate Partnership				AUG 1 6 2021
Address			4	Addres	s:	WV Department of
		a, TN 38401				Environmental Protection
	n on th	st Virginia Code § 22-6A-16() e surface owner's land for the Vest Virginia Monongalia Battelle Mannington		f drilling a horizonta  UTM NAD 8  Public Road	d well on the tra Easting: Northing:	well operator has developed a planned act of land as follows: 561906.5 4386013.0 SR 15/7 (Harvey Run Road)
Watersh	_	pper Monongahela		_		
Pursuant to be pr horizont surface a informat	t to Westovided al well; affected ion relations, lo	by W. Va. Code § 22-6A-10 and (3) A proposed surface of by oil and gas operations to ated to horizontal drilling material at 601 57 <sup>th</sup> Street, SE	O(b) to a subset and control the extent ty be obtain	urface owner whose inpensation agreeme the damages are coned from the Secret	e land will be unt containing are ompensable und tary, at the WV	code section; (2) The information required used in conjunction with the drilling of a noffer of compensation for damages to the ler article six-b of this chapter. Additional Department of Environmental Protection or by visiting

#### Oil and Gas Privacy Notice:

The Office of Oil and Gas processes your personal information, such as name, address and telephone number, as part of our regulatory duties. Your personal information may be disclosed to other State agencies or third parties in the normal course of business or as needed to comply with statutory or regulatory requirements, including Freedom of Information Act requests. Our office will appropriately secure your personal information. If you have any questions about our use or your personal information, please contact DEP's Chief Privacy Officer at <a href="mailto:deprivacyofficer@wv.gov">deprivacyofficer@wv.gov</a>.

I Steve Bair

API NO. 47- 061 - 01883, 01885, 01887, 01889
OPERATOR WELL NO. 2H, 4H, 8H, 12H
Well Pad Name: McClellan

### STATE OF WEST VIRGINIA DEPARTMENT OF ENVIRONMENTAL PROTECTION, OFFICE OF OIL AND GAS

### VOLUNTARY STATEMENT OF NO OBJECTION

Instructions to Persons Named on Page WW-6A

The well operator named on page WW-6A is applying for a permit from the State of West Virginia to conduct oil or gas well work. Well work permits are valid for twenty-four (24) months. Please contact the listed well operator and the Office of Oil and Gas if you do not own any interest in the listed surface tract.

#### **Comment and Waiver Provisions**

Pursuant to West Virginia Code § 22-6A-11(a), all persons described in subsection (b), section ten of this article may file written comments with the secretary as to the location or construction of the applicant's proposed well work within thirty days after the application is filed with the secretary.

Pursuant to West Virginia Code § 22-6A-8(b) No permit may be issued less than thirty days after the filing date of the application for any well work except plugging or replugging; and no permit for plugging or replugging may be issued less than five days after the filing date of the application except a permit for plugging or replugging a dry hole: *Provided*, That if the applicant certifies that all persons entitled to notice of the application under the provisions of subsection (b), section ten of this article have been served in person or by certified mail, return receipt requested, with a copy of the well work application, including the erosion and sediment control plan, if required, and the well plat, and further files written statements of no objection by all such persons, the secretary may issue the well work permit at any time.

#### VOLUNTARY STATEMENT OF NO OBJECTION

, hereby state that I have read the Instructions to Persons Named on Page WW-6A and the associated

WW-6A and	ted above, and that I have received copies of attachments consisting of pages one (I) thr the well plat, all for proposed well work on the	ough	_, including			
State:	West Virginia	Easting		561910 8		
County:	Monongalia	UTM NAD 83	Northing:	4386001.6		
District:	Battelle	Public Road Access: Generally used farm name:		SR 15/7 (Harvey Run Rd)		
Quadrangle:	Mannington			McClellan		
Watershed:	Upper Monongahela					
issued on thos	that I have no objection to the planned work de materials.  the box that applies			I have no objection to a permit being  ION BY A NATURAL PERSON		
I lease check	the oox that applies	FU	FOR EXECUTION BY A NATURAL PERSON			
☐ SURFACE OWNER			Signature:			
☐ SURFACE OWNER (Road and/or Other Disturbance)			Print Name:			
			Date:			
☐ SURFAC	E OWNER (Impoundments/Pits)					
			FOR EXECUTION BY A CORPORATION, ETC.			
■ COAL OWNER OR LESSEE			Company: American Consolidated Natural Resources			
■ COAL OPERATOR			By: Steve Bair Its: Coal, Oil and Gas Relations Manager			
<ul> <li>□ WATER PURVEYOR</li> <li>□ OPERATOR OF ANY NATURAL GAS STORAGE FIELD</li> </ul>			Signature:			

#### Oil and Gas Privacy Notice:

The Office of Oil and Gas processes your personal information, such as name, address and telephone number, as part of our regulatory duties. Your personal information may be disclosed to other State agencies or third parties in the normal course of business or as needed to comply with statutory or regulatory requirements, including Freedom of Information Act requests. Our office will appropriately secure your personal information. If you have any questions about our use or your personal information, please contact DEP's Chief Privacy Officer at <a href="mailto:depprivacyofficer@wv.gov">depprivacyofficer@wv.gov</a>.



#### WEST VIRGINIA DEPARTMENT OF TRANSPORTATION

**Division of Highways** 

1900 Kanawha Boulevard East • Building Five • Room 110 Charleston, West Virginia 25305-0430 • (304) 558-3505

Jimmy Wriston, P. E. Deputy Secretary/ Deputy Commissioner

July 1, 2021

James A. Martin, Chief Office of Oil and Gas Department of Environmental Protection 601 57<sup>th</sup> Street, SE Charleston, WV 25304

Subject: DOH Permit for the McClellan Pad, Monongalia County McClellan 8H Well Site RECEIVED
Office of Oil and Gas

AUG 1 6 2021

WV Department of Environmental Protection

Dear Mr. Martin,

Byrd E. White, III

Secretary of Transportation/ Commissioner of Highways

This well site will be accessed from a DOH permit #04-2016-0674 which has been issued to Northeast Natural Energy LLC for access to the State Road for a well site located off Monongalia County Route 15/7 SLS MP 0.564.

This operator is in compliance with §22-6A-20 of the WV Code. Operator has signed a DISTRICT WIDE OIL AND GAS ROAD MAINTENANCE BONDING AGREEMENT and provided the required Bond. This operator is currently in compliance with the DOH OIL AND GAS POLICY dated October 1, 2018. This letter is valid for permitting purposes for one year from the date of this letter.

Very Truly Yours,

Gary K. Clayton, P.E.

Day K. Clayton

Regional Maintenance Engineer Central Office O&G Coordinator

Cc: Kristen Brooks

Northeast Natural Energy

CH, OM, D-4

File

### **Planned Additives To Be Used In Fracturing Stimulations**

Trade Name	Purpose	Ingredients	Cemical Abstract Service Numner (CAS#)
Water	Carrier	Water	7732-18-5
HCI, 10.1-15%	Acidizing	Hydrochloric Acid Water	7647-01-0 7732-18-5
Alpha 1427	Biocide	Alkyl Dimethyl Benzyl Ammonium Chloride (C12-16) Ethanol Glutaraldehyde Quaternary Ammonium Chloride Water	68424-85-1 64-17-5 111-30-8 7173-51-5 7732-18-5
Enzyme G-NE	Breaker	Hemicellulase Enzyme Concentrate Water	9025-56-3 7732-18-5
Cl-14	Corrosion Inhibitor	Fatty Acids Methanol Olefin Polyozyalkylenes Propargyl Alcohol	NA 67-56-1 NA NA 107-19-7
GW-3LDF	Gelling Agent	Guar Gum Petroleum Distillate Blend	9000-30-0 CBI
FRW-18	Friction Reducer	Hydrotreated Light Distillate	64742-47-8
Ferrotrol 300L	Iron Crontrol	Citric Acid	77-92-9
Sand, White, 40/70	Proppant	Cystalline Silica (Quartz)	14808-60-7
Sand, White, 100 mesh	Proppant	Cystalline Silica (Quartz)	14808-60-7
Scaletrol 720	Scale Inhibitor	Diethylene Glycol	111-46-6

WV Department of Environmental Protection

#### MCCLELLAN WELL PAD AS-BUILT BATTELLE DISTRICT, MONONGALIA COUNTY, WV **AUGUST 2018**



TWO WORKING DAYS PRIOR TO EXCAVATION, THE CONTRACTOR MUST CONTACT THE WV ONE CALL SYSTEM, INC., 1-800-245-4848 (WV ONE CALL TICKET#1617275189)

#### **OWNER**



NATURAL ENERGY

NORTHEAST NATURAL ENERGY, LLC 707 VIRGINIA STREET SUITE 1200 CHARLESTON, WV 253 01

**WVDEP OOG** ACCEPTED AS-BUILT VAI 1/15/2019

SHEET INDEX

1. TITLE SHEET 2-3. EVACUATION ROUTE/PREVAILING WIND 4. AS-BUILT OVERVIEW 5-6. ASBUILT

7. ACCESS ROAD PROFILE 8. RECLAMATION PLAN OVERVIEW 9-10. RECLAMATION PLAN

11. DETAILS

TOTAL DISTURBED AREA: 28.9 AC. ACCESS ROAD DISTURBED AREA: 16.1 AC. WELL PAD DISTURBED AREA: 12.8 AC. ACCESS ROAD LENGTH: 2,443' ACCESS ROAD AVG. WIDTH: 20' WELL PAD ELEVATION: 1411.70'

#### PLANS PREPARED BY:

#### BOORD BENCHEK & ASSOCIATES, INC.

ENGINEERING, SURVEYING, CONSTRUCTION AND MINING SERVICES SOUTHPOINTE, PA 15317 PHONE: 724-746-1055

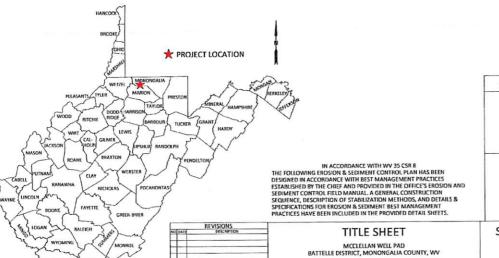


M Du 8-1-18

ANDREW BENCHEK

#### PROPERTY OWNER DISTURBANCE

NETTIEALYCE & ALYCEMARIE MCCLELLAN, & MICHELLE D. MOORE (31-01-0026-007-0000): 28.9 AC.



#### COORDINATES CENTER OF WELLS

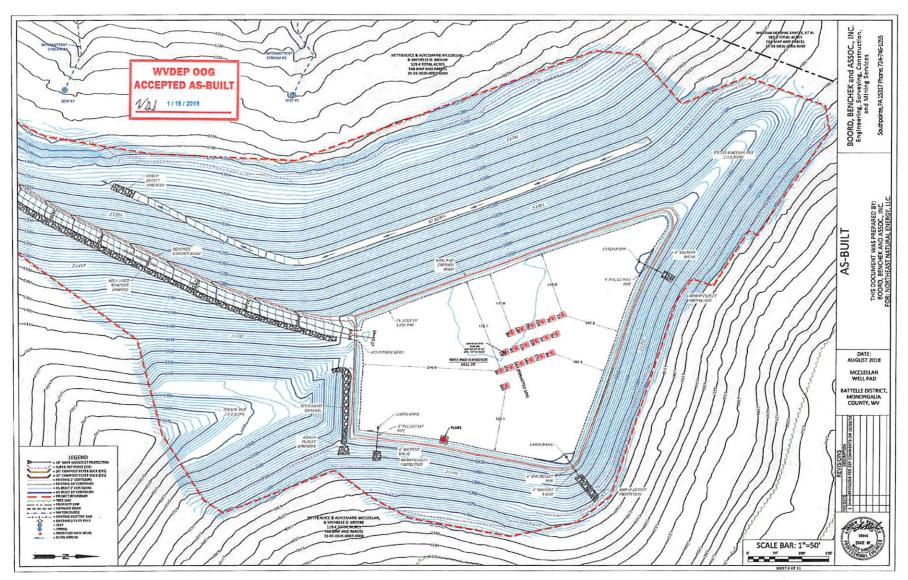
(NAD 83) LAT: 39° 37' 17.9" LONG: 80° 16' 43.0" (NAD 27) LAT: 39° 37' 17.6" LONG: 80° 16' 43.7"

SITE ENTRANCE (NAD 83) LAT: 39° 36' 54.8" LONG: 80° 16' 45.1" (NAD 27) LAT: 39° 36' 54.5" LONG: 80° 16' 45.8"

SHEET

OF 11





MOK 1/14/2019

