

west virginia department of environmental protection

Office of Oil and Gas 601 57th Street, S.E. Charleston, WV 25304 (304) 926-0450 fax: (304) 926-0452

Harold D. Ward, Cabinet Secretary www.dep.wv.gov

Wednesday, October 27, 2021 WELL WORK PERMIT Horizontal 6A / New Drill

NORTHEAST NATURAL ENERGY LLC 707 VIRGINIA STREET EAST STE 1200 CHARLESTON, WV 25301

Permit approval for PHOENIX 10H Re:

47-061-01891-00-00

This well work permit is evidence of permission granted to perform the specified well work at the location described on the attached pages and located on the attached plat, subject to the provisions of Chapter 22 of the West Virginia Code of 1931, as amended, and all rules and regulations promulgated thereunder, and to any additional specific conditions and provisions outlined in the pages attached hereto. Notification shall be given by the operator to the Oil and Gas Inspector at least 24 hours prior to the construction of roads, locations, and/or pits for any permitted work. In addition, the well operator shall notify the same inspector 24 hours before any actual well work is commenced and prior to running and cementing casing. Spills or emergency discharges must be promptly reported by the operator to 1-800-642-3074 and to the Oil and Gas Inspector.

Please be advised that form WR-35, Well Operators Report of Well Work is to be submitted to this office within 90 days of completion of permitted well work, as should form WR-34 Discharge Monitoring Report within 30 days of discharge of pits, if applicable. Failure to abide by all statutory and regulatory provisions governing all duties and operations hereunder may result in suspension or revocation of this permit and, in addition, may result in civil and/or criminal penalties being imposed upon the operators.

Per 35 CSR 4-5.2.g this permit will expire in two (2) years from the issue date unless permitted well work is commenced. If there are any questions, please feel free to contact me at (304) 926-0450.

James A. Martin

Operator's Well Number: PHOENIX 101

Farm Name: CHARLES WENDELL MOORE

U.S. WELL NUMBER: 47-061-01891-00-00

Horizontal 6A New Drill Date Issued: 10/27/2021

API Number: 47-061-01891

PERMIT CONDITIONS

West Virginia Code § 22-6A-8(d) allows the Office of Oil and Gas to place specific conditions upon this permit. Permit conditions have the same effect as law. Failure to adhere to the specified permit conditions may result in enforcement action.

CONDITIONS

- 1. This proposed activity may require permit coverage from the United States Army Corps of Engineers (USACE). Through this permit, you are hereby being advised to consult with USACE regarding this proposed activity.
- 2. If the operator encounters an unanticipated void, or an anticipated void at an unanticipated depth, the operator shall notify the inspector within 24 hours. Modifications to the casing program may be necessary to comply with W. Va. Code § 22-6A-5a (12), which requires drilling to a minimum depth of thirty feet below the bottom of the void, and installing a minimum of twenty (20) feet of casing. Under no circumstance should the operator drill more than one hundred (100) feet below the bottom of the void or install less than twenty (20) feet of casing below the bottom of the void.
- 3. When compacting fills, each lift before compaction shall not be more than 12 inches in height, and the moisture content of the fill material shall be within limits as determined by the Standard Proctor Density test of the actual soils used in specific engineered fill, ASTM D698, Standard Test Method for Laboratory Compaction Characteristics of Soil Using Standard Effort, to achieve 95 % compaction of the optimum density. Each lift shall be tested for compaction, with a minimum of two tests per lift per acre of fill. All test results shall be maintained on site and available for review.
- 4. Operator shall install signage per § 22-6A-8g (6) (B) at all source water locations included in their approved water management plan within 24 hours of water management plan activation.
- 5. Oil and gas water supply wells will be registered with the Office of Oil and Gas and all such wells will be constructed and plugged in accordance with the standards of the Bureau for Public Health set forth in its Legislative rule entitled Water Well Regulations, 64 C.S.R. 19. Operator is to contact the Bureau of Public Health regarding permit requirements. In lieu of plugging, the operator may transfer the well to the surface owner upon agreement of the parties. All drinking water wells within fifteen hundred feet of the water supply well shall be flow tested by the operator upon request of the drinking well owner prior to operating the water supply well.
- 6. Pursuant to the requirements pertaining to the sampling of domestic water supply wells/springs the operator shall, no later than thirty (30) days after receipt of analytical data provide a written copy to the Chief and any of the users who may have requested such analyses.
- 7. 24 hours prior to the initiation of the completion process the operator shall notify the Chief or his designee.
- 8. During the completion process the operator shall monitor annular pressures and report any anomaly noticed to the chief or his designee immediately.
- 9. If any explosion or other accident causing loss of life or serious personal injury occurs in or about a well or well work on a well, the well operator or its contractor shall give notice, stating the particulars of the explosion or accident, to the oil and gas inspector and the Chief, within 24 hours of said accident.
- 10. During the casing and cementing process, in the event cement does not return to the surface, the oil and gas inspector shall be notified within 24 hours.

API	Number:	
API	Number:	

PERMIT CONDITIONS

4706101891

11. The operator shall provide to the Office of Oil and Gas the dates of each of the following within 30 days of their occurrence: completion of construction of the well pad, commencement of drilling, cessation of drilling, completion of any other permitted well work, and completion of the well. Such notice shall be provided by sending an email to DEPOOGNotify@wv.gov.

WW-6B (04/15)

API NO. 47	
OPERATOR WELL	NO. 10H
Well Pad Name: 1	Phoenix

STATE OF WEST VIRGINIA DEPARTMENT OF ENVIRONMENTAL PROTECTION, OFFICE OF OIL AND GAS WELL WORK PERMIT APPLICATION

1) Well Operator:	Northeast N	latural Ener	gу	494498281	Monongalia	Battelle	Wadestown
•				Operator ID	County	District	Quadrangle
2) Operator's Well	Number: 10	H		Well Pad	Name: Phoe	nix	
3) Farm Name/Sur	face Owner:	Charles Wendell Moore	& Frank	M. Chister Public Roa	d Access: Gra	veyard Hill	/Route 15/2
4) Elevation, curre	nt ground:	1,538'	_ El	evation, proposed	post-construction	on: 1,503'	
,	Gas X	Oi	1	Unde	erground Storag	ge	
	her						
(b)		Illow $\frac{X}{X}$		Deep			
6) Eviatina Dade V		rizontal X					
6) Existing Pad: Yo		\ D \ (1 \ \)		•			
/) Proposed Target Marcellus, 8,200			Antic	ipated Thickness a	nd Expected Pi	essure(s):	
8) Proposed Total	Vertical Dept	h: <u>8,200'</u>					
9) Formation at To	tal Vertical D	epth: Marc	ellus	·			
10) Proposed Total	Measured De	epth: 28,66	30'				
11) Proposed Horiz	zontal Leg Le	ngth: 19,33	33'				
12) Approximate F	resh Water S	trata Depths:		1,238'			
13) Method to Dete	ermine Fresh	Water Depth	s: [Orillers Log from (Offset Wells		
14) Approximate S	altwater Dept	ths: 2,222'					
15) Approximate C	Coal Seam De	pths: 1,250'				,	
16) Approximate D	epth to Possi	ble Void (coa	al mi	ine, karst, other):	NA		
17) Does Proposed directly overlying o				ms Yes X active/	non-producing No		
(a) If Yes, provide	e Mine Info:	Name: F	ede	ral #2			RECEIVED Office of Oil and Gas
		Depth: 1	,250)'			
		Seam: F	Pittsb	ourgh			SEP 2 2 2021
		Owner: F	hoe	nix Federal No 2	Mining, LLC	Env	WV Department of ironmental Protection

OPERATOR WELL NO. 10H

Well Pad Name: Phoenix -

18)

CASING AND TUBING PROGRAM

TYPE	Size (in)	New or Used	Grade	Weight per ft. (lb/ft)	FOOTAGE: For Drilling (ft)	INTERVALS: Left in Well (ft)	CEMENT: Fill-up (Cu. Ft.)/CTS
Conductor	24	New	NA	94.71	100'	100'	CTS
Fresh Water	13-3/8	New	J-55	54.5	1,500'	1,470'	CTS
Coal			177				
Intermediate	9-5/8	New	J-55	36	2,760'	2,730'	CTS
Production	5-1/2	New	P-110	20	28,660'	28,630'	6878
Tubing	2-7/8	New	P-110	6.5	NA	8,500'	NA
Liners							

** Freshwater casing set to 1,470' due to Red Rock formation

Buyar Hum 9-15-21

TYPE	Size (in)	Wellbore Diameter (in)	Wall Thickness (in)	Burst Pressure (psi)	Anticipated Max. Internal Pressure (psi)	Cement Type	Cement Yield (cu. ft./k)
Conductor	24	28	0.375	NA	NA	Class A	1.19
Fresh Water	13-3/8	17-1/2	0.380	2730	500	Class A	1.19
Coal							
Intermediate	9-5/8	12-3/8	0.395	3520	2,800	Class A	1.19
Production	5-1/2	8-3/4	0.361	14,360	11,500	50:50 POZ	1.16
Tubing	2-7/8	NA	0.217	13,870	NA	NA	NA
Liners							

PACKERS

Kind:	
Sizes:	RECEIVED Office of Oil and Gas
Depths Set:	SEP 2 2 2021

WV Department of Environmental Protection WW-6B (10/14)

API NO. 474 7 0 6 1 0 1 8 9 1

OPERATOR WELL NO. 10H Well Pad Name: Phoenix

19) Describe proposed well work, including the drilling and plugging back of any pilot hole:

Utilize auger rig to set cellar & conductor. The conductor will be grouted with cement to surface.

Mobilize top hole drilling rig. Drill surface section on air. Run surface (freshwater & coal string) casing to desired depth. The surface section will not penetrate sea level. Surface casing will be cemented to surface. Drill intermediate section on air. Run intermediate casing to desired depth. Intermediate casing will be cemented to surface. Drill on air the production section to the start of the curve (KOP). The well will be loaded with synthetic oil base drilling mud (SOBM). Demobilize top hole rig. Mobilize horizontal drilling rig. Finish drilling the production section utilizing MWD surveys and geosteering practices to maintain the wellbore in the Marcellus shale and prevent anti-collision. Production casing will be ran to TD and cement top will be inside the intermediate casing.

20) Describe fracturing/stimulating methods in detail, including anticipated max pressure and max rate:

A cement bond log will determine the top of production casing cement.

The production casing will be pressure tested. The hydraulic fracturing equipment will then open the toe sleeves and begin pumping the first stage. The plug-and-perf method will be used for the remaining stages. The max anticipated pressure during frac is 11,200psi and a max rate of 90bpm. After frac, the drillout rig will drill all plugs out of the well. Land production tubing at desired depth. Then flowback well until ready to turn in line to production facilities.

21) Total Area to be disturbed, including roads, stockpile area, pits, etc., (acres): 72.29

RECEIVED
Office of Oil and Gas

22) Area to be disturbed for well pad only, less access road (acres): 31.65

SEP 2 2 2021

23) Describe centralizer placement for each casing string:

WV Department of Environmental Protection

Surface: shoe track & every 3rd joint to surface Intermediate: shoe track & every 3rd joint to surface

Production: Rigid bow centralizers at shoe track & every other joint in the lateral to KOP. Bow springs

from KOP to surface every third joint.

24) Describe all cement additives associated with each cement type:

Surface string cement will be a Type 1 + Max 3% bwoc Calcium Chloride Fresh Water blend. Intermediate string cement will be a Type 1 Cement + Max 3% bwoc Calcium Chloride + Fresh Water. Production string cement will be (50:50) Poz (Fly Ash):Type I Cement with a gas migration additive.

25) Proposed borehole conditioning procedures:

Surface & intermediate on air will utilize high volumetric flow rates of air to ensure the wellbore is clean prior to TOH.

Production section will utilize synthetic oil based drilling mud to properly clean the wellbore. At TD, pump rate and rotation will be maximized and tripping will not begin until shakers flow clean. Production casing will be circulated prior to cementing to ensure a prepared wellbore for cement.

^{*}Note: Attach additional sheets as needed.



NORTHEAST NATURAL ENERGY, LLC

Location: Monongalia County, WV Field: Monongalia

Facility: Phoenix Pad


Slot: Slot 10 Well: Phoenix 10H

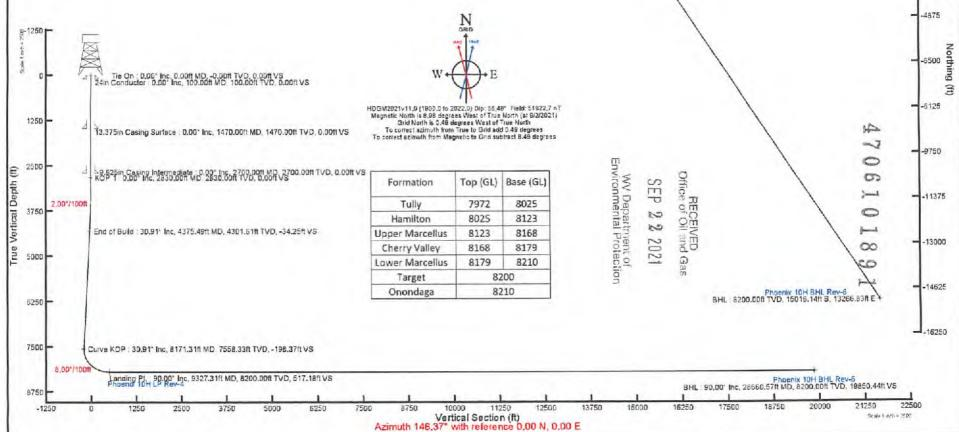
Wellbore: Phoenix 10H PWB



			Location	Information		
	Earthy Name		Ona East july to	(Note House (UF II)	Lettude	Longituse
	Photos Pad		1751051.066	415515.540	39*36'36 55+FW	80'10'19 2414'W
Stat	Lot M to (TT)	LEVALE (T)	Dog cap (UST)	One equity (bit ti)	Lattude	Longitude
Sist 10	014	71.59	4151123.566	418617.630	20*98*28.57 FT'N.	80" 11" E.0262" W
Ground Li	wel (Gc.) to G	round level b	M. SM. 1. SM. 1. 1. 1.		0.0	
wiren Can L	evel to Drowns is	VALUET SILE SILE	101		475 B2 T	
CHICAG LEVE	I TOLY to Utean is	en Level			1F02M	

Casing Type	Hale Size	Casing	Grade	Weight	Casing Depth	Drill Depth
		Size		1.0	(GL)	(GL)
Conductor	28"	24"	N/A	N/A	100	100
Surface	17.5"	13.375"	1-55	54.5	1470	1500
Intermediate	12.375"	9.625"	1-55	35	2730	2760



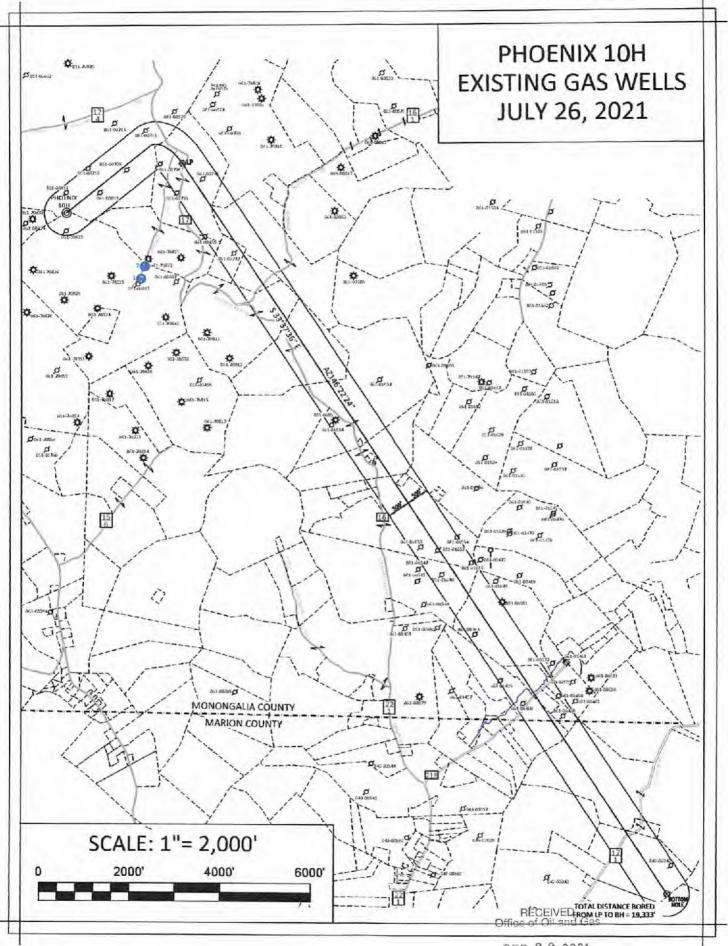


*****			Phoenix 10H A	rea of Revi	ew			.*
API Number	Well Name	Well Number	Operator	Latitude (NAD 27)	Longitude (NAD 27)	TMP	TVD	Comments
47-061-00089	NA	NA	NA	39.6289	-80.250737	4-19-14	NA	Plugged 3/14/2012
47-061-00498	John Myers	25	East Resources Inc.	39.639876	-80.261085	1-24-18	3490	Plugged 3/14/2014
47-061-00708	Denny Tennant	2	Eastern Associated / Peabody Coal Company	39.643981	-80.267242	1-17-14.1	3389	Plugged 12/3/1982
47-061-00710	Denny Tennant	EACC-F2-294	Eastern Associated / Peabody Coal Company	39.646301	-80.265742	1-17-14.1	NA	Plugged 3/9/1987
47-061-00723	Jimmy Walker	12	Eastern Associated / Peabody Coal Company	39.642531	-80.263303	4-24-17	NA	Plugged 6/25/1986
47-061-00726	Mary Walker &Garnet Brookover	NA	Eastern Associated / Peabody Coal Company	39.644271	-80.264616	4-24-17	NA	Plugged 7/30/1983
47-061-00746	Mary Walker & Garnet Brookover	21	Eastern Associated / Peabody Coal Company	39.643401	-80.26124	4-24-17	3261	Plugged 7/9/1984
47-061-00747	Sylvia O. Wilson	NA NA	Eastern Associated / Peabody Coal Company	39.638906	-80.258801	4-19-9	NA	NA
47-061-00811	Haught & Walker	16	Eastern Associated / Peabody Coal Company	39.642531	-80.271931	1-17-14.1	NA	Plugged 5/7/1986
47-061-00812	Denny Tennant	3	Eastern Associated / Peabody Coal Company	39.642531	-80.269305	1-17-14.1	NA	Plugged 6/2/1986
47-061-00823	Haught & Walker	15	Eastern Associated / Peabody Coal Company	39.640211	-80.27193	1-24-19.1	3337	Plugged 1/12/1987
47-061-01634	Penny Quickle	1	Eastern Associated / Peabody Coal Company	39.628653	-80.250644	4-19-14	3162	Plugged 3/14/2012
47-061-01648	Kathy Ice	NA NA	Eastern Associated / Peabody Coal Company	39.61959	-80.242312	4-26-10.3	NA	Plugged 9/14/2012
47-061-01652	Clarence Payton	NA NA	Eastern Associated / Peabody Coal Company	39.621249	-80.24399	4-26-11	NA	Plugged 4/1/2013
47-061-01653	Clarence Payton	NA	Eastern Associated / Peabody Coal Company	39.621063	-80.242644	4-26-11	NA	Plugged 2/22/2013
47-061-01654	Clarence Payton	F2-S39	Eastern Associated / Peabody Coal Company	39.621854	-80.241167	4-26-11	NA	Plugged 3/26/2013
47-061-00715	Wheeling Dollar Savings & Trust	EACC-F2-294	Eastern Associated / Peabody Coal Company	39.646301	-80.265742	1-17-14.1	NA	Plugged 3/29/1983
47-061-01655	Clarence Payton	F2-S40	Eastern Associated / Peabody Coal Company	39.620319	-80.240004	4-26-11	NA	Plugged 3/7/2013
47-061-00460	Albert & Terry Conaway	3	HG Energy, LLC	39.611102	-80.232699	4-26-33	3231	Plugged 9/29/2013
47-061-00468	Judy K Hamilton et al	3	Hefner, G. B., & Associates, Inc	39.631221	-80.261426	4-26-40	NA	Plugged 3/13/1997
47-061-01499	Franklin Conaway	7	East Resources, Inc.	39.613184	-80.237657	4-26-40	NA	Plugged 6/10/2005
47-061-00464	Bruce & Cecil Curfman	11	East Resources inc et al	39.614032	-80.239866	4-26-14	NA	Plugged 5/26/2005

RECEIVED Office of Oil and Gas

SEP 2 2 2021

WV Department of Environmental Protection 10/29/2021



SEP 2 2 2021

Northeast Natural Energy LLC Mine Contingency Plan



On all wells drilled, Northeast Natural Energy LLC ("NNE") has contingency strategies in place should an unanticipated void or mine be encountered while drilling the surface section of the well. If encountered, any accumulated gases will be diverted a safe distance away from the drilling operations through the blooey line and/or flare.

All casings programs submitted to the state incorporate the use of a 24" conductor over the previously used 20" that has long been the industry standard for a typical Marcellus design. The use of 24" conductor casing allows the use of a 22" bit to ream the surface hole, and drill 50' below the void to run a string of 18-5/8" 87.50#/ft J-55 through the section when needed.

The 18-5/8" would be set 30-50' below the void with cement baskets placed directly above and below. The section of pipe below the void would be cemented using the balance method with 100% excess. The section above the void would be cemented separately by using remedial top fill techniques and 30% excess.

With the use of these string sizes and techniques, the surface and intermediate strings do not need to be altered. After a proper WOC time, the surface section of the well would continue to be drilled with a 17-1/2" bit and the 13-3/8" 54.50#/ft freshwater casing would be set at the originally permitted depth.

*The diagram below visually shows the alternative casing plan should an unanticipated void be encountered.

Casing Schematic w/ Mine String

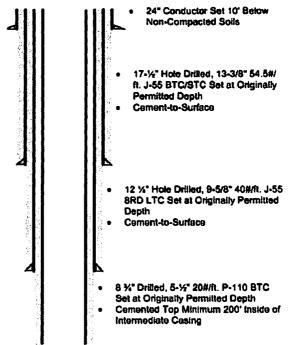
24° Conductor Set 10' Below Non-Compected Soils • 22° Hole Drilled to 50' Below

- Void 18-5/8" 87.5#/ft. J-55 BTC Set
- 17-½" Hole Drilled, 13-3/8" 54.5#/ ft. J-55 BTC/STC Set at Originally
- Permitted Depth
 Cement-to-Surface

30'-50' Below

- 12 %" Hole Drilled, 9-5/8" 40#/ft. J-55 8RD LTC Set at Originally Permitted Depth
- Cement-to-Surface
- 8 1/4" Drilled, 5-1/2" 20#/ft. P-110 BTC Set at Originally Permitted Depth
- Cemented Top Minimum 200' inside of Intermediate Casing

Casing Schematic w/o Mine String



RECEIVED
Office of Oil and Gas

11/11 - IC

SEP 2 2 2021

WW-9 (4/16)

4	7	0	6	1	0	1	8	9	1	
parties.	- 11	44	-	20	107	entra	100	8./	1	

API Number 47 -

Operator's Well No. Phoenix 10H

STATE OF WEST VIRGINIA DEPARTMENT OF ENVIRONMENTAL PROTECTION OFFICE OF OIL AND GAS

ELLIDS/CUTTINGS DISPOSAL & RUCLAMATION PLAN

Operator Name Northeast Natural Energy LLC	OP Code 494498281
Watershed (HUC 10) Dunkard Creek	Quadrangle Wadestown
Do you anticipate using more than 5,000 bbls of water to Will a pit be used? Yes No	
If so, please describe anticipated pit waste: NA	
Will a synthetic liner be used in the pit? Yes	No If so, what ml.? NA
Proposed Disposal Method For Treated Pit Wast	es:
Land Application Underground Injection (UIC 1 Reuse (at API Number unknown	
Off Site Disposal (Supply form Other (Explain	n WW-9 for disposal location) SEP 2 2 2021
	WV Department of Environmental Protection
Will closed loop system be used? If so, describe: Yes, P	lease See Attachment "A"
Drilling medium anticipated for this well (vertical and ho	rizontal)? Air, freshwater, oil based, etc. Vertical - Air/ Curve & Horizontal - Oil Based
-If oil based, what type? Synthetic, petroleum, e	tc. Synthetic Oil Based Mud
Additives to be used in drilling medium? Organophilic Clay V	iscosifiers, Lime, Unsaturated Fatty Acids, CaCl, Barite, Emulsifiers, Mica LCM, Water Loss Agents
Drill cuttings disposal method? Leave in pit, landfill, rem	noved offsite, etc. Removed Offsite - Please See Attachment "A"
-If left in pit and plan to solidify what medium w	rill be used? (cement, lime, sawdust)
-Landfill or offsite name/permit number? Please	See Attachment "A"
	and Gas of any load of drill cuttings or associated waste rejected at any vided within 24 hours of rejection and the permittee shall also disclose
on August 1, 2005, by the Office of Oil and Gas of the We provisions of the permit are enforceable by law. Violatic law or regulation can lead to enforcement action. I certify under penalty of law that I have personapplication form and all attachments thereto and that,	and conditions of the GENERAL WATER POLLUTION PERMIT issued est Virginia Department of Environmental Protection. I understand that the ons of any term or condition of the general permit and/or other applicable onally examined and am familiar with the information submitted on this based on my inquiry of those individuals immediately responsible for its true, accurate, and complete. I am aware that there are significant
Company Official Signature Holl: Mc	
110000	
Company Official Signature Holl: Mc	
Company Official Signature Hollie Medley Company Official (Typed Name) Hollie Medley	
Company Official Signature + Company Official (Typed Name) Hollie Medley Company Official Title Regulatory Manager	

Operator's Well No. Phoenix 10H

Dronged Devegatation Treatme	70	20	
	ent: Acres Disturbed 72		
	Tons/acre or to correct	t to pH 7	
Fertilizer type 19-19-	-19		
Fertilizer amount 300		lbs/acre	
Mulch_2		Tons/acre	
		Seed Mixtures	
Temp	oorary	Permanent	
Seed Type Orchard Grass	lbs/acre 46	Seed Type Orchard Grass	lbs/acre 46
Red Clover	8	Red Clover	8
TetraploidPerennial	Rye 16	Tetraploid Perennial Rye	16
Timothy 15 Annua	Rye 15	Timothy 15 Annual Rye	15
provided). If water from the pit acreage, of the land application	will be land applied, incluarea.	application (unless engineered plans including the ude dimensions (L \times W \times D) of the pit, and dimensions (L \times D) of the pit, and	is info have been asions (L x W), and
Maps(s) of road, location, pit an provided). If water from the pit acreage, of the land application Photocopied section of involved	will be land applied, incharea. 17.5' topographic sheet.	ude dimensions (L x W x D) of the pit, and dimer	nsions (L x W), and
Maps(s) of road, location, pit an provided). If water from the pit	will be land applied, incharea. 17.5' topographic sheet.	application (unless engineered plans including th ude dimensions (L x W x D) of the pit, and dimen	nsions (L x W), and
Maps(s) of road, location, pit an provided). If water from the pit acreage, of the land application Photocopied section of involved Plan Approved by:	will be land applied, incharea. 17.5' topographic sheet.	ude dimensions (L x W x D) of the pit, and dimer	nsions (L x W), and
Maps(s) of road, location, pit an provided). If water from the pit acreage, of the land application Photocopied section of involved Plan Approved by:	will be land applied, incharea. 17.5' topographic sheet.	ude dimensions (L x W x D) of the pit, and dimer	RECEIVED Ce of Oil and Gas
Maps(s) of road, location, pit an provided). If water from the pit acreage, of the land application Photocopied section of involved	will be land applied, incharea. 17.5' topographic sheet.	ude dimensions (L x W x D) of the pit, and dimer	profiveD
Maps(s) of road, location, pit an provided). If water from the pit acreage, of the land application Photocopied section of involved Plan Approved by:	will be land applied, incharea. 17.5' topographic sheet.	ude dimensions (L x W x D) of the pit, and dimer	RECEIVED Ce of Oil and Gas
Maps(s) of road, location, pit an provided). If water from the pit acreage, of the land application Photocopied section of involved Plan Approved by:	will be land applied, incharea. 17.5' topographic sheet.	ude dimensions (L x W x D) of the pit, and dimer	RECEIVED Gas
Maps(s) of road, location, pit an provided). If water from the pit acreage, of the land application Photocopied section of involved Plan Approved by:	will be land applied, incharea. 17.5' topographic sheet.	ude dimensions (L x W x D) of the pit, and dimer	RECEIVED Gas
Maps(s) of road, location, pit an provided). If water from the pit acreage, of the land application Photocopied section of involved Plan Approved by:	will be land applied, incharea. 17.5' topographic sheet.	ude dimensions (L x W x D) of the pit, and dimer	RECEIVED Gas

Attachment A to WW-9

Northeast Natural Energy LLC ("NNE") plans to utilize a closed loop process for its drilling of the well. Return flow from the well will be separated into its liquid and solid form. Liquids will be held in steel tanks and reused in the drilling and completion process or disposed of at an approved facility listed below. Solids removed from the stream will be diverted to steel half-round tanks where they will be solidified on site and taken to disposal as they are accumulated.

The Cuttings will be taken to disposal at one or more of the following disposal/approved waste facilities, unless listed facilities are no longer approved to accept waste at time of disposal:

- Westmoreland Landfill (Tervita) Belle Vernon, PA (Permit # 100277)
- Meadowfill Landfill (Waste Management) Bridgeport, WV (Permit # SWF 103298)
- Max Environmental Yukon, PA (PAD004835146 and 301071)
- Max Environmental Bulger, PA (PAD059087072 and 301359)
- Chestnut Valley Landfill (Advanced Disposal) Export, PA (Permit # 101421)

NNE plans to reuse and recycle all flowback fluid and/or reach out to other operators in the area who may be able to reuse and recycle such fluid. However, in the event that reuse is not obtainable the fluid will be disposed of at one, or multiple, of the following disposal/approved waste facilities unless listed facilities are no longer approved to accept waste at time of disposal:

- Fairmont Brine Processing (WV NPDES #0116408)
- Green Hunter M. E. Elder 1 Disposal Well (Permit # 47-085-05151)
- Green Hunter Mason 1 Disposal Well (Permit #47-085-09721)
- Green Hunter Warren Disposal Well (Permit #34-121-2-3995)
- Green Hunter Travis Unit Disposal Well (Permit #34-121-2-4086)
- Viking Energy Corporation 20320 Disposal Well (Permit#47-039-02210)
- Ohio Oil Gathering Killbuck Disposal Well (Permit #34-075-24527)
- Ohio Oil Gathering Moran Disposal Well (Permit #34-089-24792)
- Ohio Oil Gathering Bells Run Disposal Well (Permit #34-167-29395)
- Ohio Oil Gathering Long Run Disposal Well (Permit #34-167-29658)
- Ohio Oil Gathering Newell Run Disposal Well (Permit #34-167-29685)
- Appalachian Oil Purchaser Greens Run Disposal Well (Permit #2D0732540)
- Appalachian Oil Purchaser BW#4 Disposal Well (Permit # 2D0732523)

RECEIVED
Office of Oil and Gas

SEP 2 2 2021

WV Department of Environmental Protection

4706101891



Buyen Harri 9-15-21


Phoenix 10H Site Safety Plan

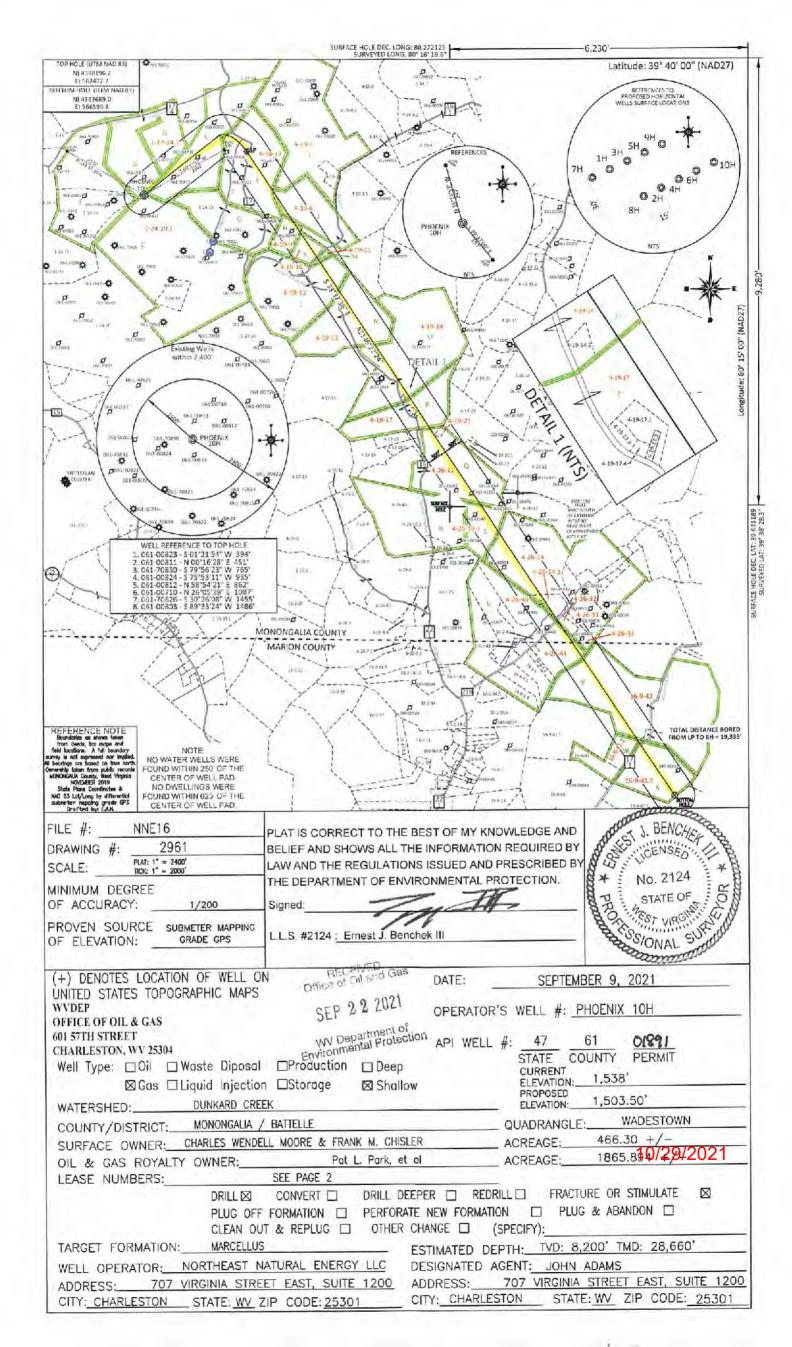
September 2021

RECEIVED Office of Oil and Gas

SEP 2 2 2021

WV Department of Environmental Protection





	PROPERTY OWNER INDEX
1-17-14.1	FRANK M. CHISLER
4-24-17	DAVID A POLING
4-19-12	EDITH L DARRAH
4-19-14	PENNY S QUICKLE
4-19-9	M BRITTON M EST
4-19-8	CHARLES W MOORE, JASON & KIRSTON (LIFE)
4-19-11	EVA, AARON & ALLISON MOORE (LIFE - KENDALL L MOORE
4-19-14	PENNY S QUICKLE
4-26-11	CAROLYN S PAYTON
4-19-13	DOUGLAS L & DEBRA DARRAH
4-19-17	LEWIS M MAXWELL II & SHERRY E MAXWELL
1-24-19.1	CHARLES WENDEL MOORE
4-19-21	TUTTLE CEMETERY
4-26-10.3	WILLIAM R & KATHY L ICE
4-26-14	ELLEN M CURFMAN
4-19-10	ARTHUR EUGENE BRITTON
4-26-14.1	DAVID BRANDON & CHASITY NICOLE WILLIAMS
4-26-40	LUELLA R CONAWAY
4-26-32	ERNEST E & HILERI GORBEY
4-26-31	ERNEST E & HILERI D GORBEY
4-26-33	ERNEST E & HILERI D GORBEY
4-26-41	THOMAS ALLEN KEANE JR & JUDITH LOUISE KEANE
4-19-1	SCOTTIE GLEN & KATHLEEN WILSON TRUST
16-9-42	JAMES P & URSULA A MCDONALD
16-9-41.2	JEFFREY J & SANDRA J MOORE
16-9-41.3	ROYAL E & ELIZABETH J MOORE
4-19-17	LEWIS M MAXWELL II & SHERRY E MAXWELL

RECEIVED Office of Oil and Gas

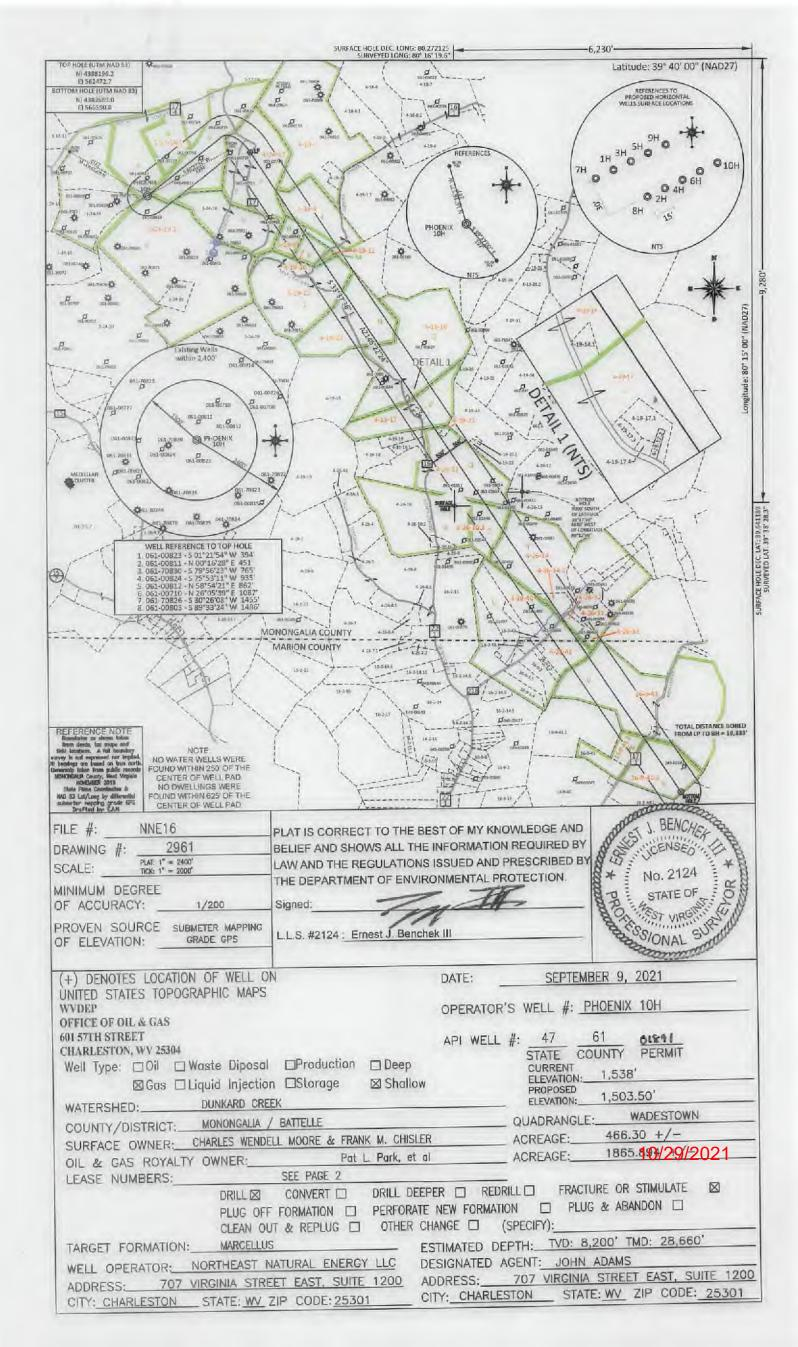
SEP 2 2 2021

WV Department of Environmental Protection

	LEASE INDEX		
Α	WV-061-004079-001	M	WV-061-005330-002
В	WV-061-004079-001	N	WV-061-001941-031
C	WV-061-003767-004	0	WV-061-000146-001-LOI
D	WV-061-004463-001	P	WV-061-001422-002
E	WV-061-004076-010	Q	WV-061-004846-030
F	WV-061-005687-001	R	WV-061-005699-002
G	WV-061-005687-001	S	WV-061-000146-001-LOI
Н	WV-061-004565-023	T	WV-061-000146-001-LOI
1	WV-061-005607-002	U	WV-061-000146-001-LOI
1	WV-061-002965-006	V	WV-061-000146-001-LOI
K	WV-061-005770-001	W	WV-061-000146-001-LOI
L	WV-061-001730-004	X	WV-061-000146-001-LOI

10/29/2021

FILE #: NEE14	DATE: SEPTEMBER 9, 2021
DRAWING #:2961	OPERATOR'S WELL #: PHOENIX 10H
SCALE:N/A	API WELL #: 47 61 0(89)
	STATE COUNTY PERMIT



	PROPERTY OWNER INDEX
1-17-14.1	FRANK M. CHISLER
4-24-17	DAVID A POLING
4-19-12	EDITH L DARRAH
4-19-14	PENNY'S QUICKLE
4-19-9	M BRITTON M EST
4-19-8	CHARLES W MOORE, JASON & KIRSTON (LIFE)
4-19-11	EVA, AARON & ALLISON MOORE (LIFE - KENDALL L MOORE
4-19-14	PENNY'S QUICKLE
4-26-11	CAROLYN S PAYTON
4-19-13	DOUGLAS L & DEBRA DARRAH
4-19-17	LEWIS M MAXWELL II & SHERRY E MAXWELL
1-24-19.1	CHARLES WENDEL MOORE
4-19-21	TUTTLE CEMETERY
4-26-10.3	WILLIAM R & KATHY L ICE
4-26-14	ELLEN M CURFMAN
4-19-10	ARTHUR EUGENE BRITTON
4-26-14.1	DAVID BRANDON & CHASITY NICOLE WILLIAMS
4-26-40	LUELLA R CONAWAY
4-26-32	ERNEST E & HILERI GORBEY
4-26-31	ERNEST E & HILERI D GORBEY
4-26-33	ERNEST E & HILERI D GORBEY
4-26-41	THOMAS ALLEN KEANE JR & JUDITH LOUISE KEANE
4-19-1	SCOTTIE GLEN & KATHLEEN WILSON TRUST
16-9-42	. JAMES P & URSULA A MCDONALD
16-9-41.2	JEFFREY J & SANDRA J MOORE
16-9-41.3	ROYAL E & ELIZABETH J MOORE
4-19-17	LEWIS M MAXWELL II & SHERRY E MAXWELL

	LEASE INDEX		
A	WV-061-004079-001	M	WV-061-005330-002
В	WV-061-004079-001	N	WV-061-001941-031
C	WV-061-003767-004	0	WV-061-000146-001-LOI
D	WV-061-004463-001	P	WV-061-001422-002
E	WV-061-004076-010	Q	WV-061-004846-030
F	WV-061-005687-001	R	WV-061-005699-002
G	WV-061-005687-001	S	WV-061-000146-001-LOI
Н	WV-061-004565-023	T	WV-061-000146-001-LOI
-1	WV-061-005607-002	U	WV-061-000146-001-LOI
J	WV-061-002965-006	V	WV-061-000146-001-LOI
K	WV-061-005770-001	W	WV-061-000146-001-LOI
L	WV-061-001730-004	X	WV-061-000146-001-LOI

10/29/2021

FILE #:NEE14	DATE: SEPTEMBER 9, 2021		
DRAWING #:2961	OPERATOR'S WELL #: PHOENIX 10H		
SCALE:N/A	API WELL #: 47 61 01891 STATE COUNTY PERMIT		

WW-6A1 (5/13)

Operator's Well No.	Phoenix 10H
---------------------	-------------

INFORMATION SUPPLIED UNDER WEST VIRGINIA CODE Chapter 22, Article 6A, Section 5(a)(5) IN LIEU OF FILING LEASE(S) AND OTHER CONTINUING CONTRACT(S)

Under the oath required to make the verification on page 1 of this Notice and Application, I depose and say that I am the person who signed the Notice and Application for the Applicant, and that –

- (1) the tract of land is the same tract described in this Application, partly or wholly depicted in the accompanying plat, and described in the Construction and Reclamation Plan;
- (2) the parties and recordation data (if recorded) for lease(s) or other continuing contract(s) by which the Applicant claims the right to extract, produce or market the oil or gas are as follows:

Lease Name or
Number Grantor, Lessor, etc. Grantee, Lessec, etc. Royalty Book/Page

See attached

Office of Oil and Gas

SEP 2 2 2021

WV Department of Environmental Protection

Acknowledgement of Possible Permitting/Approval In Addition to the Office of Oil and Gas

The permit applicant for the proposed well work addressed in this application hereby acknowledges the possibility of the need for permits and/or approvals from local, state, or federal entities in addition to the DEP, Office of Oil and Gas, including but not limited to the following:

- WV Division of Water and Waste Management
- WV Division of Natural Resources WV Division of Highways
- U.S. Army Corps of Engineers
- U.S. Fish and Wildlife Service
- County Floodplain Coordinator

The applicant further acknowledges that any Office of Oil and Gas permit in no way overrides, replaces, or nullifies the need for other permits/approvals that may be necessary and further affirms that all needed permits/approvals should be acquired from the appropriate authority before the affected activity is initiated.

Well Operator: Northeast Natural Energy, LLC

By: Hollie Medley

Its: Regulatory Manager

Page 1 of

Tract	Lease Number	Grantor, Lessor, etc.	Grantee, Lessee, etc.	Royalty	Book	Page
A	WV-061-004079-001	Pat L. Park	Northeast Natural Energy, LLC	12.5% or Greater	1566	164
Α	WV-061-004446-002	Richard Nichols	Northeast Natural Energy, LLC	12.5% or Greater	1582	359
Α	WV-061-004446-001	John Nichols	Northeast Natural Energy, LLC	12.5% or Greater	1581	357
Α	WV-061-004446-003	Harold Tinker	Northeast Natural Energy, LLC	12.5% or Greater	1581	362
Α	WV-061-004079-002	Gordon E. Park, a/k/a Gordon Park	Northeast Natural Energy, LLC	12.5% or Greater	1565	582
A	WV-061-004079-003	Paulette Park	Northeast Natural Energy, LLC	12.5% or Greater	1566	162
A	WV-061-003767-004	ERP Federal Mining Complex, LLC	Northeast Natural Energy, LLC	12.5% or Greater	1564	86
В	WV-061-004079-001	Pat L. Park	Northeast Natural Energy, LLC	12.5% or Greater	1566	164
В	WV-061-004446-002	Richard Nichols	Northeast Natural Energy, LLC	12.5% or Greater	1582	359
В	WV-061-004446-001	John Nichols	Northeast Natural Energy, LLC	12.5% or Greater	1581	357
В	WV-061-004446-003	Harold Tinker	Northeast Natural Energy, LLC	12.5% or Greater	1581	362
В	WV-061-004079-002	Gordon E. Park	Northeast Natural Energy, LLC	12.5% or Greater	1565	582
В	WV-061-004079-003	Paulette Park	Northeast Natural Energy, LLC	12.5% or Greater	1566	162
В	WV-061-003767-004	ERP Federal Mining Complex, LLC	Northeast Natural Energy, LLC	12.5% or Greater	1564	86
C	WV-061-003767-004	ERP Federal Mining Complex, LLC	Northeast Natural Energy, LLC	12.5% or Greater	1564	86
D	WV-061-004463-001	Patricia A. Haught	Northeast Natural Energy LLC	12.5% or Greater	1585	207
D	WV-061-004463-006	Regina Sue White	Northeast Natural Energy LLC	12.5% or Greater	1589	799
D	WV-061-004463-014	Belva York	Northeast Natural Energy LLC	12.5% or Greater	1589	833
D	WV-061-004463-010	Gary K. Moore and Janice Moore	Northeast Natural Energy LLC	12.5% or Greater	1589	829
D	WV-061-004463-012	Eric R. Moore and Connie L. Moore	Northeast Natural Energy LLC	12.5% or Greater	1589	809
D	WV-061-004463-009	Karen Breedlove	Northeast Natural Energy LLC	12.5% or Greater	1589	805
D	WV-061-004463-007	Kathy Sue Breedlove	Northeast Natural Energy LLC	12.5% or Greater	1589	801
D	WV-061-004463-021	Robert C. Moore	Northeast Natural Energy LLC	12.5% or Greater	1591	288
D	WV-061-004463-008	William K. Moore	Northeast Natural Energy LLC	12.5% or Greater	1589	803
D	WV-061-004463-011	Shirley Foster	Northeast Natural Energy LLC	12.5% or Greater	1589	807
D	WV-061-004463-013	Jackie Cotter	Northeast Natural Energy LLC	12.5% or Greater	1589	831
D	WV-061-004463-015	Ronald J. Haught	Northeast Natural Energy LLC	12.5% or Greater	1590	343
D	WV-061-004463-004	Dāvid M. Haught	Northeast Natural Energy LLC	12.5% or Greater	1588	434
D	WV-061-004463-017	Stanley L. Haught	Northeast Natural Energy LLC	12.5% or Greater	1591	280
D	WV-061-004463-003	Stanley L. Haught Warren P. Haught Connie S. Leary	Northeast Natural Energy LLC	12.5% or Greater	1588	432
D	WV-061-004463-005	Connie S. Leary	Northeast Natural Energy LLC	12.5% or Greater	1588	436
D	WV-061-004463-016	Robert N. Tennant	Northeast Natural Energy LLC	12.5% or Greater	1590	345
D	WV-061-004463-018	20 Louella K. Woods	Northeast Natural Energy LLC	12.5% or Greater	1591	282
D	WV-061-004463-020	Belletta Kasha Haught	Northeast Natural Energy LLC	12.5% or Greater	1591	286
D	WV-061-004463-019	Dale Haught	Northeast Natural Energy LLC	12.5% or Greater	1591	284
D	WV-061-004463-022	Patricia L. Haught	Northeast Natural Energy LLC	12.5% or Greater	1591	543
D	WV-061-004463-024	Lena R. Hendershot	Northeast Natural Energy LLC	12.5% or Greater	1602	29
D	WV-061-005188-001	Robert K. Tennant	Northeast Natural Energy LLC	12.5% or Greater	1621	770
E	WV-061-004076-010	Elizabeth C. Kiser	Northeast Natural Energy, LLC	12.5% or Greater	1565	197
E	WV-061-004076-007	John Roy Post	Northeast Natural Energy, LLC	12.5% or Greater	1566	176

Tract	Lease Number	Grantor, Lessor, etc.	Grantee, Lessee, etc.	Royalty	Book	Page
E	WV-061-004076-012	Robert Lee Post	Northeast Natural Energy, LLC	12,5% or Greater	1565	191
E	WV-061-004076-002	Martha Susan Post	Northeast Natural Energy, LLC	12.5% or Greater	1562	745
E	WV-061-004076-005	Mara Post Nichols	Northeast Natural Energy, LLC	12.5% or Greater	1566	533
E	WV-061-004076-009	Joshua Post	Northeast Natural Energy, LLC	12.5% or Greater	1565	193
E	WV-061-004076-011	Jennifer Clare Bottoni	Northeast Natural Energy, LLC	12.5% or Greater	1565	588
E	WV-061-004076-013	Tori Birch	Northeast Natural Energy, LLC	12.5% or Greater	1568	509
E	WV-061-004076-006	Seth Pirmann	Northeast Natural Energy, LLC	12.5% or Greater	1563	188
E	WV-061-004076-008	Stacy Pirmann	Northeast Natural Energy, LLC	12.5% or Greater	1565	195
E	WV-061-004076-001	Sadie Pirmann Werley	Northeast Natural Energy, LLC	12.5% or Greater	1562	743
E	WV-061-004076-004	Jamie Lyn Pirmann	Northeast Natural Energy, LLC	12.5% or Greater	1562	741
E	WV-061-004076-003	Addisville Reformed Church	Northeast Natural Energy, LLC	12.5% or Greater	1562	747
F	WV-061-005687-001	Lynda Reeves Williams	Northeast Natural Energy, LLC	12.5% or Greater	1719	699
F	WV-061-005743-001	Donald G. Tennant, II	Northeast Natural Energy, LLC	12.5% or Greater	1728	713
F	WV-061-005687-003	Craig A. Dintaman	Northeast Natural Energy, LLC	12.5% or Greater	1730	359
G	WV-061-005687-001	Lynda Reeves Williams	Northeast Natural Energy, LLC	12.5% or Greater	1719	699
G	WV-061-005743-001	Donald G. Tennant, II	Northeast Natural Energy, LLC	12.5% or Greater	1728	713
G	WV-061-005687-003	Craig A. Dintaman	Northeast Natural Energy, LLC	12.5% or Greater	1730	359
н	WV-061-004565-023	Brian Britton	Northeast Natural Energy, LLC	12.5% or Greater	1608	652
H	WV-061-004565-024	Brenda Chappell	Northeast Natural Energy, LLC	12.5% or Greater	1608	654
H	WV-061-005443-020	Anita A. Landis	Northeast Natural Energy, LLC	12.5% or Greater	1678	695
Н	WV-061-004565-021	DyAnn E. Lind Arnold	Northeast Natural Energy, LLC	12.5% or Greater	1604	848
H	WV-061-004565-019	William Joseph Arnold	Northeast Natural Energy, LLC	12.5% or Greater	1601	496
Н	WV-061-005443-022	Christopher Stoltz	Northeast Natural Energy, LLC	12.5% or Greater	1690	290
H	WV-061-005443-021	Michael L. Stoltz	Northeast Natural Energy, LLC	12.5% or Greater	1683	309
н	WV-061-004565-001	Susan K. Gump	Northeast Natural Energy, LLC	12.5% or Greater	1592	562
н	WV-051-005443-019	James D. Gump and Wendy Gump	Northeast Natural Energy, LLC	12.5% or Greater	1673	317
H	WV-061-004565-025	Robert N. Gump and Janet Gump	Northeast Natural Energy, LLC	12.5% or Greater	1608	656
Н	WV-061-005443-008	Heidi A. Boehm and Joseph Boehm	Northeast Natural Energy, LLC	12.5% or Greater	1673	315
Н	WV-061-004565-013	Timothy L. Gump	Northeast Natural Energy, LLC	12.5% or Greater	1598	736
Н	WV-061-004565-007	Nancy M. Henry and Eric Henry	Northeast Natural Energy, LLC	12.5% or Greater	1595	476
Н	WV-061-004565-009	Mary Lawlis	Northeast Natural Energy, LLC	12.5% or Greater	1599	108 ⊭≥
н	WV-061-004565-031	ry Katrina Bosworth	Northeast Natural Energy, LLC	12.5% or Greater	1615	577 ~2
н	WV-061-004565-032	Thomas Lawlis	Northeast Natural Energy, LLC	12.5% or Greater	1631	400
Н	WV-061-004565-027	Joseph Edward Lawlis	Northeast Natural Energy, LLC	12.5% or Greater	1612	270 00
Н	WV-061-004565-026	2 OF Dianne Fox	Northeast Natural Energy, LLC	12.5% or Greater	1611	33 1-1
Н	WV-061-004565-011	Jack Richard Lawlis	Northeast Natural Energy, LLC	12.5% or Greater	1598	757
Н	WV-061-004565-010	20 Alice Phillips	Northeast Natural Energy, LLC	12.5% or Greater	1598	732
H	WV-061-004565-012	Mary Jane Thralls	Northeast Natural Energy, LLC	12.5% or Greater	1598	734 00
н	WV-061-004565-014	Francis E. Markley	Northeast Natural Energy, LLC	12.5% or Greater	1599	110 🞾
н	WV-061-004565-020	Carolyn G. Jones	Northeast Natural Energy, LLC	12.5% or Greater	1602	242 →
Н	WV-061-004565-015	Donna Jones and Graham Hill	Northeast Natural Energy, LLC	12.5% or Greater	1600	281
Н	WV-061-004565-018	Sheridan G. Haught	Northeast Natural Energy, LLC	12,5% or Greater	1600	51

Tract	Lease Number	Grantor, Lessor, etc.	Grantee, Lessee, etc.	Royalty	Book	Page
Н	WV-061-004565-016	Trey W. Haught	Northeast Natural Energy, LLC	12.5% or Greater	1600	47
H	WV-061-004565-017	Tristan A. Haught	Northeast Natural Energy, LLC	12.5% or Greater	1600	49
H	WV-061-004565-029	Arnett B. Anderson	Northeast Natural Energy, LLC	12.5% or Greater	1613	32
Н	WV-061-004565-030	Allen S. Anderson	Northeast Natural Energy, LLC	12.5% or Greater	1613	454
Н	WV-061-005443-016	John R. Anderson	Northeast Natural Energy, LLC	12.5% or Greater	1666	185
Н	WV-061-004565-028	David Gary Emery	Northeast Natural Energy, LLC	12.5% or Greater	1611	674
Н	WV-061-005443-015	James Kyle Emery	Northeast Natural Energy, LLC	12.5% or Greater	1666	183
Н	WV-061-004660-001	Margaret Diane Toothman Fine	Northeast Natural Energy, LLC	12.5% or Greater	1600	57
Н	WV-061-004660-004	Gail Jones Lively	Northeast Natural Energy, LLC	12.5% or Greater	1606	484
Н	WV-061-004660-004	Max Wayne Bouillet	Northeast Natural Energy, LLC	12.5% or Greater	1606	482
H	WV-061-004660-003	Teddy Kyle Toothman	Northeast Natural Energy, LLC	12.5% or Greater	1605	152
Н	WV-061-004660-002	Bob Ellis Edens	Northeast Natural Energy, LLC	12.5% or Greater	1602	254
Н	WV-061-004565-004	Delores D. Johnson	Northeast Natural Energy, LLC	12.5% or Greater	1593	521
Н	WV-061-004565-005	Elsie Dickerson	Northeast Natural Energy, LLC	12.5% or Greater	1593	523
Н	WV-061-004565-003	John Britton	Northeast Natural Energy, LLC	12.5% or Greater	1593	519
Н	WV-061-005443-017	Edward Britton a/k/a Edward R. Britton	Northeast Natural Energy, LLC	12.5% or Greater	1671	288
H	WV-061-005443-018	Shirley M. Britton	Northeast Natural Energy, LLC	12.5% or Greater	1647	139
Н	WV-061-005443-003	Barbara Thaynes	Northeast Natural Energy, LLC	12.5% or Greater	1645	324
Н	WV-061-005443-002	Nial T. Britton	Northeast Natural Energy, LLC	12.5% or Greater	1645	322
Н	WV-061-005443-010	Timothy I. Britton	Northeast Natural Energy, LLC	12.5% or Greater	1647	135
Н	WV-061-005443-001	Sherlyn J. Enderlain	Northeast Natural Energy, LLC	12.5% or Greater	1643	444
Н	WV-061-005443-006	Diana K. Hanshaw	Northeast Natural Energy, LLC	12.5% or Greater	1647	128
Н	WV-061-005443-009	Berniece L. Kis	Northeast Natural Energy, LLC	12.5% or Greater	1647	133
H	WV-061-005443-005	Mark A. Britton	Northeast Natural Energy, LLC	12.5% or Greater	1645	328
H	WV-061-005443-013	Michael A. Bragg	Northeast Natural Energy, LLC	12.5% or Greater	1648	49
Н	WV-061-005443-004	Joseph Cornwell	Northeast Natural Energy, LLC	12.5% or Greater	1645	326
Н	WV-061-005443-014	Jenny E. Sizemore	Northeast Natural Energy, LLC	12.5% or Greater	1661	841
H	WV-061-005443-011	Jared Britton	Northeast Natural Energy, LLC	12.5% or Greater	1647	137
H	WV-061-005443-012	Judi Marie Evans	Northeast Natural Energy, LLC	12.5% or Greater	1648	47
H	WV-061-005443-007	Patricia L. Jastrzab f/k/a Patricia L. Young	Northeast Natural Energy, LLC	12.5% or Greater	1647	131
Н	WV-061-005770-001	Equinor USA Onshore Properties	Northeast Natural Energy, LLC	12.5% or Greater	1738	798
Н	WV-061-004971-048	Eileen M. Flynt	Northeast Natural Energy, LLC	12.5% or Greater	1627	391
H	WV-061-004971-049	Kathleen Louise Taylor	Northeast Natural Energy, LLC	12.5% or Greater	1628	466
Н	WV-061-004378-025	ញ Wallace R. Bever	Northeast Natural Energy, LLC	12.5% or Greater	1628	226
H	WV-061-004378-038	E S Q Laura Rose Brown	Northeast Natural Energy, LLC	12.5% or Greater	1679	260
H		Marilyn Bean Knight	Northeast Natural Energy, LLC	12.5% or Greater	1621	591
Н	WV-061-004378-018	Patricia Ann Knight	Northeast Natural Energy, LLC	12.5% or Greater	1621	551
Н	WV-061-004971-079	David Forrest Knight	Northeast Natural Energy, LLC	12.5% or Greater	1636	251
Н	WV-061-004378-024	Martha Jean Mitchell	Northeast Natural Energy, LLC	12.5% or Greater	1627	284 €
Н	WV-061-004378-020	Charles Ralston Banister	Northeast Natural Energy, LLC	12.5% or Greater	1622	551
Н	WV-061-004971-059	Mary K. Frisch	Northeast Natural Energy, LLC	12.5% or Greater	1628	468
Н	WV-061-004971-064	David Morgan Bannister	Northeast Natural Energy, LLC	12.5% or Greater	1628	477

Tract	Lease Number	Grantor, Lessor, etc.	Grantee, Lessee, etc.	Royalty	Book	Page
Н	WV-061-004378-021	Marjorie Ann Turley	Northeast Natural Energy, LLC	12.5% or Greater	1627	278
Н	WV-061-004378-023	John Evan Northeimer	Northeast Natural Energy, LLC	12.5% or Greater	1627	282
H	WV-061-004378-022	William W. Northeimer	Northeast Natural Energy, LLC	12.5% or Greater	1627	280
Н	WV-061-004378-006	John F. Miller	Northeast Natural Energy, LLC	12.5% or Greater	1591	169
Н	WV-061-004378-009	Hope M. Miller	Northeast Natural Energy, LLC	12.5% or Greater	1593	427
H	WV-061-004378-010	Scott Miller	Northeast Natural Energy, LLC	12.5% or Greater	1595	437
H	WV-061-004378-008	Kevin A. Miller	Northeast Natural Energy, LLC	12.5% or Greater	1593	685
Н	WV-061-004378-005	Eva G. O'Neill	Northeast Natural Energy, LLC	12.5% or Greater	1591	167
Η	WV-061-004378-016	Dawn Marie Gerth	Northeast Natural Energy, LLC	12.5% or Greater	1607	590
Н	WV-061-004378-015	Keith Atwood	Northeast Natural Energy, LLC	12.5% or Greater	1602	77
Н	WV-061-004378-012	Joyce Eife	Northeast Natural Energy, LLC	12.5% or Greater	1598	714
Н	WV-061-004378-017	Nicholas J. Gerhardt	Northeast Natural Energy, LLC	12.5% or Greater	1614	424
Н	WV-061-004378-007	Phoebe A. Hough	Northeast Natural Energy, LLC	12.5% or Greater	1591	173
Н	WV-061-004379-014	Thomas Judson Ashcraft	Northeast Natural Energy, LLC	12.5% or Greater	1598	755
Н	WV-061-004378-013	Nancy Ashcraft	Northeast Natural Energy, LLC	12.5% or Greater	1598	718
Н	WV-061-004378-011	Martha Sanchez	Northeast Natural Energy, LLC	12.5% or Greater	1598	712
Н	WV-061-004378-003	Janeanne Allen	Northeast Natural Energy, LLC	12.5% or Greater	1586	500
Н	WV-061-004378-004	John C. Rhineberger	Northeast Natural Energy, LLC	12.5% or Greater	1588	573
Н	WV-061-004971-044	Douglas E. Browning	Northeast Natural Energy, LLC	12.5% or Greater	1622	803
H	WV-061-004971-023	Frances C. Richie	Northeast Natural Energy, LLC	12.5% or Greater	1618	739
Н	WV-061-004971-021	Patrick C. Barr	Northeast Natural Energy, LLC	12.5% or Greater	1618	735
Н	WV-061-004971-015	Michael P. Barr	Northeast Natural Energy, LLC	12.5% or Greater	1618	725
Н	WV-061-004971-014	Larry S. Barr	Northeast Natural Energy, LLC	12.5% or Greater	1618	723
Н	WV-061-004971 - 063	Kevin P. Watson	Northeast Natural Energy, LLC	12.5% or Greater	1628	474
Н	WV-061-004971-060	Jeremy B. Watson	Northeast Natural Energy, LLC	12.5% or Greater	1628	470
Н	WV-061-004971-019	Joyce L. Masser	Northeast Natural Energy, LLC	12.5% or Greater	1618	731
Н	WV-061-004971-031	Lisa Carroll	Northeast Natural Energy, LLC	12.5% or Greater	1621	215
Н	WV-061-004971-026	Linda S. Frankford	Northeast Natural Energy, LLC	12.5% or Greater	1620	45
Н	WV-061-004971-074	Becki L. Deskin	Northeast Natural Energy, LLC	12.5% or Greater	1633	501
Н	WV-061-004971-022	Paula L. Picon	Northeast Natural Energy, LLC	12.5% or Greater	1618	737
Н	WV-061-004971-012	Linda Austin	Northeast Natural Energy, LLC	12.5% or Greater	1618	719 🗪
Н	WV-061-004971-050	m James Alan Williams	Northeast Natural Energy, LLC	12.5% or Greater	1627	385
Н	WV-061-004971-050	ਤੋਂ ≥ CO Q Joyce Williams	Northeast Natural Energy, LLC	12.5% or Greater	1627	385 O
Н	WV-061-004971-051	Joyce Williams Jack Williams	Northeast Natural Energy, LLC	12.5% or Greater	1627	387 🔀
Н	WV-061-004971-025	ច្ចេច្ច 🔊 ្មញ្ញី Jennifer Williams	Northeast Natural Energy, LLC	12.5% or Greater	1620	43
Н	WV-061-004971-024	Jaye Ann Williams	Northeast Natural Energy, LLC	12.5% or Greater	1618	741
Н	WV-061-004971-076	Patrick K. Myers	Northeast Natural Energy, LLC	12.5% or Greater	1635	426
Н	WV-061-004971-082	<u>ଜୁଣ୍ଟ ଅ</u> Keith A. Myers	Northeast Natural Energy, LLC	12.5% or Greater	1637	736
Н	WV-061-004971-061	S Larry R. Moore	Northeast Natural Energy, LLC	12.5% or Greater	1628	472 ├─
Н	WV-061-004971-080	Eleanor J. Carroll	Northeast Natural Energy, LLC	12.5% or Greater	1636	253
Н	WV-061-004971-081	Claudia Brown	Northeast Natural Energy, LLC	12.5% or Greater	1637	734
Н	WV-061-004971-045	Rhonda Bailey	Northeast Natural Energy, LLC	12.5% or Greater	1623	495

Tract	Lease Number	Grantor, Lessor, etc.	Grantee, Lessee, etc.	Royalty	Book	Page
Н	WV-061-004971-065	Deena Brown	Northeast Natural Energy, LLC	12.5% or Greater	1629	150
Н	WV-061-004971-070	Garold L. Brown	Northeast Natural Energy, LLC	12.5% or Greater	1631	447
H	WV-061-004971-017	Ora Kay Yarbrough	Northeast Natural Energy, LLC	12.5% or Greater	1618	727
Н	WV-061-004971-007	Debra S. Wells	Northeast Natural Energy, LLC	12.5% or Greater	1616	222
Н	WV-061-004971-066	Patricia S. Christian	Northeast Natural Energy, LLC	12.5% or Greater	1629	152
Н	WV-061-004971-027	Paulette A. Sawvel	Northeast Natural Energy, LLC	12.5% or Greater	1620	58
Н	WV-061-004971-052	Darlene W. Vorhies	Northeast Natural Energy, LLC	12.5% or Greater	1627	389
Н	WV-061-004971-046	Jerry Atwood	Northeast Natural Energy, LLC	12.5% or Greater	1627	74
Н	WV-061-004971-084	Julie K. Kime	Northeast Natural Energy, LLC	12.5% or Greater	1637	738
Н	WV-061-004971-034	Celia Harman	Northeast Natural Energy, LLC	12.5% or Greater	1621	624
Н	WV-061-004971-083	Steven Hawk	Northeast Natural Energy, LLC	12.5% or Greater	1638	546
Н	WV-061-004971-085	Kelley Kueck	Northeast Natural Energy, LLC	12.5% or Greater	1640	327
Н	WV-061-004378-030	Billie J. Hodges	Northeast Natural Energy, LLC	12.5% or Greater	1661	773
Н	WV-061-005284-001	James B. Hawk	Northeast Natural Energy, LLC	12.5% or Greater	1629	308
Н	WV-061-004378-041	Kevin Hawk	Northeast Natural Energy, LLC	12.5% or Greater	1691	774
Н	WV-061-004971-008	Barbara Uhrig	Northeast Natural Energy, LLC	12.5% or Greater	1618	376
Н	WV-061-004971-042	Rhonda Henry	Northeast Natural Energy, LLC	12.5% or Greater	1622	799
Н	WV-061-004971-043	Robin Cornett	Northeast Natural Energy, LLC	12.5% or Greater	1622	801
Н	WV-061-004378-043	Cindy Russell Lee	Northeast Natural Energy, LLC	12.5% or Greater	1689	439
Н	WV-061-004971-029	Karen A. Palencar	Northeast Natural Energy, LLC	12.5% or Greater	1620	62
Н	WV-061-004378-027	David Harold Russell	Northeast Natural Energy, LLC	12.5% or Greater	1652	213
Н	WV-061-004378-042	Peggy Lee Burchett	Northeast Natural Energy, LLC	12.5% or Greater	1689	437
Н	WV-061-004971-072	Tamaree Beatrice Littlefield	Northeast Natural Energy, LLC	12.5% or Greater	1631	451
Н	WV-061-005500-034	Belinda Michele Gilpin	Northeast Natural Energy, LLC	12.5% or Greater	1687	605
Н	WV-061-004971-020	John Fincke	Northeast Natural Energy, LLC	12.5% or Greater	1618	733
Н	WV-061-004971-018	Debra C. Edwards	Northeast Natural Energy, LLC	12.5% or Greater	1618	729
Н	WV-061-004971-004	Iris J. Russell	Northeast Natural Energy, LLC	12.5% or Greater	1616	184
Н	WV-061-004971-005	William D. Garrett	Northeast Natural Energy, LLC	12.5% or Greater	1616	186
_ н	WV-061-004971-013	Barbara A. Stover	Northeast Natural Energy, LLC	12.5% or Greater	1618	721
Н	WV-061-004971-002	Robert A. Garrett	Northeast Natural Energy, LLC	12.5% or Greater	1616	180
Н	WV-061-004378-035	Todd E. Long	Northeast Natural Energy, LLC	12.5% or Greater	1673	366
Н	WV-061-004971-001	Cynthia K. Leininger	Northeast Natural Energy, LLC	12.5% or Greater	1615	633
Н	WV-061-004971-006		Northeast Natural Energy, LLC	12.5% or Greater	1616	220 🧲
Н		≶ ∽ Charles A. Winland	Northeast Natural Energy, LLC	12.5% or Greater	1689	441 🙃
Н	WV-061-004971-028	🖫 🖰 👸 Thomas L. Winland	Northeast Natural Energy, LLC	12.5% or Greater	1620	60 }
Н	WV-061-005443-023	William B. Winland Coralee Garrett	Northeast Natural Energy, LLC	12.5% or Greater	1690	292
Н	WV-061-004971-003	Coralee Garrett	Northeast Natural Energy, LLC	12.5% or Greater	1616	182
н	WV-061-004971-010	Rodona A. Dunfee	Northeast Natural Energy, LLC	12.5% or Greater	1618	380 🕱
<u>H</u>	WV-061-004971-047	Patti L. Leasrue	Northeast Natural Energy, LLC	12.5% or Greater	1627	76 tc
Н	WV-061-004971-009	Sharon K. Gustina	Northeast Natural Energy, LLC	12.5% or Greater	1618	378
Н	WV-061-004378-039	Joshua K. "Kenney" Irwin	Northeast Natural Energy, LLC	12.5% or Greater	1687	198
Н	WV-061-004971-071	Maria Evanoff	Northeast Natural Energy, LLC	12.5% or Greater	1631	449

Tract	Lease Number	Grantor, Lessor, etc.	Grantee, Lessee, etc.	Royalty	Book	Page
H	WV-061-004971-068	Erin Chacon	Northeast Natural Energy, LLC	12.5% or Greater	1631	279
H	WV-061-004378-028	William D. Louthen	Northeast Natural Energy, LLC	12.5% or Greater	1660	410
Н	WV-061-004378-028	Constance "Brenner" Louthen	Northeast Natural Energy, LLC	12.5% or Greater	1660	410
H	WV-061-004378-026	Ruth A. Garrett	Northeast Natural Energy, LLC	12.5% or Greater	1650	153
H	WV-061-004971-077	Donna M. Engle a/k/a Donna M. Kelly	Northeast Natural Energy, LLC	12.5% or Greater	1635	428
Н	WV-061-004378-034	Maxine G, Morton	Northeast Natural Energy, LLC	12.5% or Greater	1671	298
Н	WV-061-004378-033	Karen Anita Powers	Northeast Natural Energy, LLC	12.5% or Greater	1671	296
H	WV-061-004378-032	Douglas Sutton	Northeast Natural Energy, LLC	12.5% or Greater	1161	777
H	WV-061-004378-036	Danielle Blalock	Northeast Natural Energy, LLC	12.5% or Greater	1673	358
H	WV-061-004378-029	Barbara June Sutton	Northeast Natural Energy, LLC	12.5% or Greater	1650	412
19	WV-061-004378-031	Stephen R. Sutton	Northeast Natural Energy, LLC	12.5% or Greater	1661	775
H	WV-061-004378-032	Douglas B. Sutton	Northeast Natural Energy, LLC	12.5% or Greater	1661	777
H	WV-061-004481-001	The Burns Family General Partnership	Northeast Natural Energy, LLC	12.5% or Greater	1585	473
H	WV-061-004378-002	Ruth Ann Burns	Northeast Natural Energy, LLC	12.5% or Greater	1578	445
Н	WV-061-004378-001	Nancy Lawler	Northeast Natural Energy, LLC	12.5% or Greater	1578	444
1	WV-061-005607-002	Kathleen Wilson	Northeast Natural Energy, LLC	12.5% or Greater	1687	243
1	WV-061-005607-003	Ryan S. Wilson	Northeast Natural Energy, LLC	12.5% or Greater	1687	245
	WV-061-005607-001	Alan W. Wilson	Northeast Natural Energy, LLC	12.5% or Greater	1687	241
İ	WV-061-005607-004	Michael G. Wilson	Northeast Natural Energy, LLC	12.5% or Greater	1687	247
J	WV-061-002965-006	Charles W. Moore	Northeast Natural Energy, LLC	12.5% or Greater	1523	809
1	WV-061-002965-007	Jason T. Moore	Northeast Natural Energy, LLC	12.5% or Greater	1523	730
J	WV-061-002965-004	Eric R. Finch	Northeast Natural Energy, LLC	12.5% or Greater	1524	336
1	WV-061-002965-008	Levi Finch	Northeast Natural Energy, LLC	12.5% or Greater	1681	1693
K	WV-061-005770-001	Equinor USA Onshore Properties, Inc.	Northeast Natural Energy, LLC	12.5% or Greater	1738	798
K	WV-061-004971-048	Eileen M. Flynt	Northeast Natural Energy, LLC	12.5% or Greater	1627	391
K	WV-061-004971-049	Kathleen Louise Taylor	Northeast Natural Energy, LLC	12.5% or Greater	1628	466
К	WV-061-004378-025	Wallace R. Bever	Northeast Natural Energy, LLC	12.5% or Greater	1628	226
K	WV-061-004378-038	Laura Rose Brown	Northeast Natural Energy, LLC	12.5% or Greater	1679	260
K	WV-061-004378-019	Marilyn Bean Knight	Northeast Natural Energy, LLC	12.5% or Greater	1621	591
K	WV-061-004378-018	Patricia Ann Knight	Northeast Natural Energy, LLC	12.5% or Greater	1621	551
K	WV-061-004971-079	David Forrest Knight	Northeast Natural Energy, LLC	12.5% or Greater	1636	251
K	WV-061-004378-024	Martha Jean Mitchell	Northeast Natural Energy, LLC	12,5% or Greater	1627	284
K	WV-061-004378-020	Charles Ralston Banister	Northeast Natural Energy, LLC	12.5% or Greater	1622	551
K	WV-061-004971-059	Mary K. Frisch	Northeast Natural Energy, LLC	12.5% or Greater	1628	468
K	WV-061-004971-064	David Morgan Bannister	Northeast Natural Energy, LLC	12.5% or Greater	1628	477
K	WV-061-004378-021	Marjorie Ann Turley	Northeast Natural Energy, LLC	12.5% or Greater	1627	278
K	WV-061-004378-023	John Evan Northeimer	Northeast Natural Energy, LLC	12.5% or Greater	1627	282
(WV-061-004378-022	William W. Northeimer	Northeast Natural Energy, LLC	12.5% or Greater	1627	280
K	WV-061-004378-006	Ze Ze John F. Miller	Northeast Natural Energy, LLC	12.5% or Greater	1591	169
K	WV-061-004378-009	Hope M. Miller	Northeast Natural Energy, LLC	12.5% or Greater	1593	427
K	WV-061-004378-010	Scott Miller	Northeast Natural Energy, LLC	12.5% or Greater	1595	437
K	WV-061-004378-008	Kevin A. Miller	Northeast Natural Energy, LLC	12.5% or Greater	1593	685

Tract	Lease Number	Grantor, Lessor, etc.	Grantee, Lessee, etc.	Royalty	Book	Page
K	WV-061-004378-005	Eva G. O'Neill	Northeast Natural Energy, LLC	12.5% or Greater	1591	167
K	WV-061-004378-016	Dawn Marie Gerth	Northeast Natural Energy, LLC	12.5% or Greater	1607	590
K	WV-061-004378-015	Keith Atwood	Northeast Natural Energy, LLC	12.5% or Greater	1602	77
K	WV-061-004378-012	Joyce Eife	Northeast Natural Energy, LLC	12.5% or Greater	1598	714
K	WV-061-004378-017	Nicholas J. Gerhardt	Northeast Natural Energy, LLC	12.5% or Greater	1614	424
K	WV-061-004378-007	Phoebe A. Hough	Northeast Natural Energy, LLC	12.5% or Greater	1591	173
K	WV-061-004379-014	Thomas Judson Ashcraft	Northeast Natural Energy, LLC	12.5% or Greater	1598	755
K	WV-061-004378-013	Nancy Ashcraft	Northeast Natural Energy, LLC	12.5% or Greater	1598	718
K	WV-061-004378-011	Martha Sanchez	Northeast Natural Energy, LLC	12.5% or Greater	1598	712
K	WV-061-004378-003	Janeanne Allen	Northeast Natural Energy, LLC	12.5% or Greater	1586	500
K	WV-061-004378-004	John C. Rhineberger	Northeast Natural Energy, LLC	12.5% or Greater	1588	573
K	WV-061-004971-044	Douglas E. Browning	Northeast Natural Energy, LLC	12.5% or Greater	1622	803
К	WV-061-004971-023	Frances C. Richie	Northeast Natural Energy, LLC	12.5% or Greater	1618	739
K	WV-061-004971-021	Patrick C. Barr	Northeast Natural Energy, LLC	12.5% or Greater	1618	735
K	WV-061-004971-015	Michael P. Barr	Northeast Natural Energy, LLC	12.5% or Greater	1618	725
K	WV-061-004971-014	Larry S. Barr	Northeast Natural Energy, LLC	12.5% or Greater	1618	723
K	WV-061-004971-063	Kevin P. Watson	Northeast Natural Energy, LLC	12.5% or Greater	1628	474
К	WV-061-004971-060	Jeremy B. Watson	Northeast Natural Energy, LLC	12.5% or Greater	1628	470
K	WV-061-004971-019	Joyce L. Masser	Northeast Natural Energy, LLC	12.5% or Greater	1618	731
K	WV-061-004971-031	Lisa Carroll	Northeast Natural Energy, LLC	12.5% or Greater	1621	215
K	WV-061-004971-026	Linda S. Frankford	Northeast Natural Energy, LLC	12.5% or Greater	1620	45
К	WV-061-004971-074	Becki L. Deskin	Northeast Natural Energy, LLC	12.5% or Greater	1633	501
К	WV-061-004971-022	Paula L. Picon	Northeast Natural Energy, LLC	12.5% or Greater	1618	737
К	WV-061-004971-012	Linda Austin	Northeast Natural Energy, LLC	12.5% or Greater	1618	719
К	WV-061-004971-050	James Alan Williams	Northeast Natural Energy, LLC	12.5% or Greater	1627	385
К	WV-061-004971-050	Joyce Williams	Northeast Natural Energy, LLC	12.5% or Greater	1627	385
К	WV-061-004971-051	Jack Williams	Northeast Natural Energy, LLC	12.5% or Greater	1627	387
К	WV-061-004971-025	Jennifer Williams	Northeast Natural Energy, LLC	12.5% or Greater	1620	43
K	WV-061-004971-024	Jaye Ann Williams	Northeast Natural Energy, LLC	12.5% or Greater	1618	741
К	WV-061-004971-076	Patrick K. Myers	Northeast Natural Energy, LLC	12.5% or Greater	1635	426
K	WV-061-004971-082	Keith A. Myers	Northeast Natural Energy, LLC	12.5% or Greater	1637	736
K	WV-061-004971-061	Larry R. Moore	Northeast Natural Energy, LLC	12.5% or Greater	1628	472
К	WV-061-004971-080	Larry R. Moore SEP SEBENOR J. Carroll Claudia Brown Claudia Brown Claudia Brown	Northeast Natural Energy, LLC	12.5% or Greater	1636	253
К	WV-061-004971-081	파	Northeast Natural Energy, LLC	12.5% or Greater	1637	734
К	WV-061-004971-045	Rhonda Bailey	Northeast Natural Energy, LLC	12.5% or Greater	1623	495
К	WV-061-004971-065	Pro 2 and Deena Brown	Northeast Natural Energy, LLC	12.5% or Greater	1629	150
K	WV-061-004971-070	Garold I Brown	Northeast Natural Energy, LLC	12.5% or Greater	1631	447
К	WV-061-004971-017	Ora Kay Yarbrough	Northeast Natural Energy, LLC	12.5% or Greater	1618	727
K	WV-061-004971-007	Debra S. Wells	Northeast Natural Energy, LLC	12.5% or Greater	1616	222
К	WV-061-004971-066	Patricia S. Christian	Northeast Natural Energy, LLC	12.5% or Greater	1629	152
К	WV-061-004971-027	Paulette A. Sawvel	Northeast Natural Energy, LLC	12.5% or Greater	1620	58
К	WV-061-004971-052	Darlene W. Vorhies	Northeast Natural Energy, LLC	12.5% or Greater	1627	389

Tract	Lease Number	Grantor, Lessor, etc.	Grantee, Lessee, etc.	Royalty	Book	Page
K	WV-061-004971-046	Jerry Atwood	Northeast Natural Energy, LLC	12.5% or Greater	1627	74
K	WV-061-004971-084	Julie K. Kime	Northeast Natural Energy, LLC	12.5% or Greater	1637	738
K	WV-061-004971-034	Celia Harman	Northeast Natural Energy, LLC	12.5% or Greater	1621	624
K	WV-061-004971-083	Steven Hawk	Northeast Natural Energy, LLC	12.5% or Greater	1638	546
K	WV-061-004971-085	Kelley Kueck	Northeast Natural Energy, LLC	12.5% or Greater	1640	327
K	WV-061-004378-030	Billie J. Hodges	Northeast Natural Energy, LLC	12.5% or Greater	1661	773
К	WV-061-005284-001	James B. Hawk	Northeast Natural Energy, LLC	12.5% or Greater	1629	308
K	WV-061-004378-041	Kevin Hawk	Northeast Natural Energy, LLC	12.5% or Greater	1691	774
K	WV-061-004971-008	Barbara Uhrig	Northeast Natural Energy, LLC	12.5% or Greater	1618	376
K	WV-061-004971-042	Rhonda Henry	Northeast Natural Energy, LLC	12.5% or Greater	1622	799
К	WV-061-004971-043	Robin Cornett	Northeast Natural Energy, LLC	12.5% or Greater	1622	801
K	WV-061-004378-043	Cindy Russell Lee	Northeast Natural Energy, LLC	12.5% or Greater	1689	439
К	WV-061-004971-029	Karen A. Palencar	Northeast Natural Energy, LLC	12.5% or Greater	1620	62
К	WV-061-004378-027	David Harold Russell	Northeast Natural Energy, LLC	12.5% or Greater	1652	213
К	WV-061-004378-042	Peggy Lee Burchett	Northeast Natural Energy, LLC	12.5% or Greater	1689	437
K	WV-061-004971-072	Tamaree Beatrice Littlefield	Northeast Natural Energy, LLC	12.5% or Greater	1631	451
К	WV-061-005500-034	Belinda Michele Gilpin	Northeast Natural Energy, LLC	12.5% or Greater	1687	605
K	WV-061-004971-020	John Fincke	Northeast Natural Energy, LLC	12.5% or Greater	1618	733
К	WV-061-004971-018	Debra C. Edwards	Northeast Natural Energy, LLC	12.5% or Greater	1618	729
K	WV-061-004971-004	Iris J. Russell	Northeast Natural Energy, LLC	12.5% or Greater	1616	184
K	WV-061-004971-005	William D. Garrett	Northeast Natural Energy, LLC	12.5% or Greater	1616	186
К	WV-061-004971-013	Barbara A. Stover	Northeast Natural Energy, LLC	12.5% or Greater	1618	721
K	WV-061-004971-002	Robert A. Garrett	Northeast Natural Energy, LLC	12.5% or Greater	1616	180
К	WV-061-004378-035	Todd E. Long	Northeast Natural Energy, LLC	12.5% or Greater	1673	366
К	WV-061-004971-001	Cynthia K. Leininger	Northeast Natural Energy, LLC	12.5% or Greater	1615	633
К	WV-061-004971-006	Dorothy Mae Johnson	Northeast Natural Energy, LLC	12.5% or Greater	1616	220
K	WV-061-004378-044	Charles A. Winland	Northeast Natural Energy, LLC	12.5% or Greater	1689	441
К	WV-061-004971-028	Thomas L. Winland	Northeast Natural Energy, LLC	12.5% or Greater	1620	60
K	WV-061-004282-002	William B. Winland	Northeast Natural Energy, LLC	12.5% or Greater	1690	236
К	WV-061-004971-003	Coralee Garrett	Northeast Natural Energy, LLC	12.5% or Greater	1616	182
K	WV-061-004971-010 및		Northeast Natural Energy, LLC	12.5% or Greater	1618	380
К		Patti L. Leasrue	Northeast Natural Energy, LLC	12.5% or Greater	1627	76
K	WV-061-004971-009	CI TI PTI Channel Continu	Northeast Natural Energy, LLC	12.5% or Greater	1618	378
K		Joshua K. "Kenney" Irwin	Northeast Natural Energy, LLC	12.5% or Greater	1687	ـــر 198
K		Maria Evanoff	Northeast Natural Energy, LLC	12.5% or Greater	1631	449
К	WV-061-004971-068	Erin Chacon	Northeast Natural Energy, LLC	12.5% or Greater	1631	ىــو 279
K	WV-061-004378-028	្សី William D. Louthen	Northeast Natural Energy, LLC	12.5% or Greater	1660	410 \infty
K	WV-061-004378-028	Constance "Brenner" Louthen	Northeast Natural Energy, LLC	12.5% or Greater	1660	410 🦙
К	WV-061-004378-026	Ruth A. Garrett	Northeast Natural Energy, LLC	12.5% or Greater	1650	153
К	WV-061-004971-077	Donna M. Engle	Northeast Natural Energy, LLC	12.5% or Greater	1635	428
K	WV-061-004378-034	Maxine G. Morton	Northeast Natural Energy, LLC	12.5% or Greater	1671	298
<u> </u>	WV-061-004378-033	Karen Anita Powers	Northeast Natural Energy, LLC	12.5% or Greater	1671	296

Tract	Lease Number	Grantor, Lessor, etc.	Grantee, Lessee, etc.	Royalty	Book	Page
K.	WV-061-004378-032	Douglas Sutton	Northeast Natural Energy, LLC	12.5% or Greater	1161	777
K	WV-061-004378-036	Danielle Blalock	Northeast Natural Energy, LLC	12.5% or Greater	1673	368
K	WV-061-004378-029	Barbara June Sutton	Northeast Natural Energy, LLC	12.5% or Greater	1660	412
K	WV-061-004378-031	Stephen R. Sutton	Northeast Natural Energy, LLC	12,5% or Greater	1661	775
K	WV-061-004378-032	Douglas B. Sutton	Northeast Natural Energy, LLC	12.5% or Greater	1661	777
K	WV-061-004481-001	The Burns Family General Partnership	Northeast Natural Energy, LLC	12.5% or Greater	1585	473
K	WV-061-004378-002	Ruth Ann Burns	Northeast Natural Energy, LLC	12.5% or Greater	1578	446
K	WV-061-004378-001	Nancy Lawler	Northeast Natural Energy, LLC	12.5% or Greater	1578	444
L	WV 061-001730-004	Edith Louise Darrah	Northeast Natural Energy LLC	12.5% or Greater	1643	786
L	WV-061-004258-002	Billy Carl Haught	Northeast Natural Energy LLC	12.5% or Greater	1570	721
L	WV-061-004258-001	Kenneth L. Haught	Northeast Natural Energy LLC	12.5% or Greater	1585	173
M	WV-061-005330-002	Karson Z. Moore	Northeast Natural Energy, LLC	12.5% or Greater	1635	502
M	WV-061-005330-001	Kiriston D. Moore	Northeast Natural Energy, LLC	12.5% or Greater	1635	500
M	WV-061-005770-001	Equinor USA Onshore Properties	Northeast Natural Energy, LLC	12.5% or Greater	1738	798
M	WV-061-004971-048	Eileen M. Flynt	Northeast Natural Energy, LLC	12.5% or Greater	1627	391
M	WV-061-004971-049	Kathleen Louise Taylor	Northeast Natural Energy, LLC	12.5% or Greater	1628	466
M	WV-061-004378-025	Wallace R. Bever	Northeast Natural Energy, LLC	12.5% or Greater	1628	226
M	WV-061-004378-038	Laura Rose Brown	Northeast Natural Energy, LLC	12.5% or Greater	1679	260
M	WV-061-004378-019	Marilyn Bean Knight	Northeast Natural Energy, LLC	12.5% or Greater	1621	591
V	WV-061-004378-018	Patricia Ann Knight	Northeast Natural Energy, LLC	12.5% or Greater	1621	551
M	WV-061-004971-079	David Forrest Knight	Northeast Natural Energy, LLC	12.5% or Greater	1636	251
M	WV-061-004378-024	Martha Jean Mitchell	Northeast Natural Energy, LLC	12.5% or Greater	1627	284
M	WV-061-004378-020	Charles Ralston Banister	Northeast Natural Energy, LLC	12.5% or Greater	1622	511
М	WV-061-004971-059	Mary K. Frisch	Northeast Natural Energy, LLC	12.5% or Greater	1628	468
M	WV-061-004971-064	David Morgan Bannister	Northeast Natural Energy, LLC	12,5% or Greater	1528	477
M	WV-061-004378-021	Marjorie Ann Turley	Northeast Natural Energy, LLC	12.5% or Greater	1527	278
М	WV-061-004378-023	John Evan Northeimer	Northeast Natural Energy, LLC	12.5% or Greater	1627	282
M	WV-061-004378-022	William W. Northeimer	Northeast Natural Energy, LLC	12.5% or Greater	1627	280
VI	WV-061-004378-006	John F. Miller	Northeast Natural Energy, LLC	12.5% or Greater	1591	169
M	WV-061-004378-009	Hope M. Miller	Northeast Natural Energy, LLC	12.5% or Greater	1593	427
И	WV-061-004378-010	Scott Miller	Northeast Natural Energy, LLC	12.5% or Greater	1595	437
M	WV-061-004378-008	Y Kevin A. Miller	Northeast Natural Energy, LLC	12.5% or Greater	1593	685
И	WV-061-004378-012	35 co 3 tuo C nihaili	Northeast Natural Energy, LLC	12.5% or Greater	1591	167
М	WV-061-004378-016	Dawn Marie Gerth	Northeast Natural Energy, LLC	12.5% or Greater	1607	590
И	WV-061-004378-015		Northeast Natural Energy, LLC	12.5% or Greater	1602	77
M	WV-061-004378-012	No Com Keith Atwood See See See See See See See See See Se	Northeast Natural Energy, LLC	12.5% or Greater	1598	714
M	WV-061-004378-017	Nicholas J. Gerhardt	Northeast Natural Energy, LLC	12.5% or Greater	1614	424
u l	WV-061-004378-007	Phoebe A. Hough	Northeast Natural Energy, LLC	12.5% or Greater	1591	173
VI.	WV-061-004379-014	3 Thomas Judson Ashcraft	Northeast Natural Energy, LLC	12.5% or Greater	1598	755
v I	WV-061-004378-013	Nancy Ashcraft	Northeast Natural Energy, LLC	12.5% or Greater	1598	718
M	WV-061-004378-011	Martha Sanchez	Northeast Natural Energy, LLC	12.5% or Greater	1598	712
M	WV-061-004378-003	Janeanne Allen	Northeast Natural Energy, LLC	12.5% or Greater	1586	500

Tract	Lease Number	Grantor, Lessor, etc.	Grantee, Lessee, etc.	Royalty	Book	Page
М	WV-061-004378-004	John C. Rhineberger	Northeast Natural Energy, LLC	12.5% or Greater	1588	573
М	WV-061-004971-044	Douglas E. Browning	Northeast Natural Energy, LLC	12.5% or Greater	1622	803
М	WV-061-004971-023	Frances C. Richie	Northeast Natural Energy, LLC	12.5% or Greater	1618	739
M	WV-061-004971-021	Patrick C. Barr	Northeast Natural Energy, LLC	12.5% or Greater	1618	735
М	WV-061-004971-015	Michael P. Barr	Northeast Natural Energy, LLC	12.5% or Greater	1618	725
M	WV-061-004971-014	Larry S. Barr	Northeast Natural Energy, LLC	12.5% or Greater	1618	723
M	WV-061-004971-063	Kevin P. Watson	Northeast Natural Energy, LLC	12.5% or Greater	1628	474
М	WV-061-004971-060	Jeremy B. Watson	Northeast Natural Energy, LLC	12.5% or Greater	1628	470
М	WV-061-004971-019	Joyce L. Masser	Northeast Natural Energy, LLC	12.5% or Greater	1618	731
М	WV-061-004971-031	Lisa Carroll	Northeast Natural Energy, LLC	12.5% or Greater	1621	215
М	WV-061-004971-026	Linda S. Frankford	Northeast Natural Energy, LLC	12.5% or Greater	1620	45
М	WV-061-004971-074	Becki L. Deskin	Northeast Natural Energy, LLC	12.5% or Greater	1633	501
М	WV-061-004971-022	Paula L. Picon	Northeast Natural Energy, LLC	12.5% or Greater	1618	737
М	WV-061-004971-012	Linda Austin	Northeast Natural Energy, LLC	12.5% or Greater	1618	719
М	WV-061-004971-050	James Alan Williams	Northeast Natural Energy, LLC	12.5% or Greater	1627	385
М	WV-061-004971-050	Joyce Williams	Northeast Natural Energy, LLC	12.5% or Greater	1627	385
М	WV-061-004971-051	Jack Williams	Northeast Natural Energy, LLC	12.5% or Greater	1627	387
М	WV-061-004971-025	Jennifer Williams	Northeast Natural Energy, LLC	12.5% or Greater	1620	43
М	WV-061-004971-024	Jaye Ann Williams	Northeast Natural Energy, LLC	12.5% or Greater	1618	741
М	WV-061-004971-076	Patrick K. Myers	Northeast Natural Energy, LLC	12.5% or Greater	1635	426
М	WV-061-004971-082	Keith A. Myers	Northeast Natural Energy, LLC	12.5% or Greater	1637	736
М	WV-061-004971-061	Larry R. Moore	Northeast Natural Energy, LLC	12.5% or Greater	1628	472
М	WV-061-004971-080	Eleanor J. Carroll	Northeast Natural Energy, LLC	12.5% or Greater	1636	253
М	WV-061-004971-081	Claudia Brown	Northeast Natural Energy, LLC	12.5% or Greater	1637	734
М	WV-061-004971-045	Rhonda Bailey	Northeast Natural Energy, LLC	12.5% or Greater	1623	495
М	WV-061-004971-065	Deena Brown	Northeast Natural Energy, LLC	12.5% or Greater	1629	150
М	WV-061-004971-070	Garold L. Brown	Northeast Natural Energy, LLC	12.5% or Greater	1631	447
М	WV-061-004971-017	Ora Kay Yarbrough	Northeast Natural Energy, LLC	12.5% or Greater	1618	727
М	WV-061-004971-066	Patricia S. Christian	Northeast Natural Energy, LLC	12.5% or Greater	1629	152
М	WV-061-004971-027	Paulette A. Sawvel	Northeast Natural Energy, LLC	12.5% or Greater	1620	58
М	WV-061-004971-052	Darlene W. Vorhies	Northeast Natural Energy, LLC	12.5% or Greater	1627	389
М	WV-061-004971-046	まき Serry Atwood	Northeast Natural Energy, LLC	12.5% or Greater	1627	74
М	WV-061-004971-084	3D TO OTI Julio K Kimo	Northeast Natural Energy, LLC	12.5% or Greater	1637	74 738
М	WV-061-004971-034	name 20 offi Gelia Harman	Northeast Natural Energy, LLC	12.5% or Greater	1621	624
М	WV-061-004971-083	Pro 2 grid Steven Hawk	Northeast Natural Energy, LLC	12.5% or Greater	1638	546
М	WV-061-004971-085	On Control of Control	Northeast Natural Energy, LLC	12.5% or Greater	1640	327
М	WV-061-004378-030	Billie J. Hodges	Northeast Natural Energy, LLC	12.5% or Greater	1661	773
М	WV-061-005284-001	James B. Hawk	Northeast Natural Energy, LLC	12.5% or Greater	1629	308
М	WV-061-004378-041	Kevin Hawk	Northeast Natural Energy, LLC	12.5% or Greater	1691	774
М	WV-061-004971-008	Barbara Uhrig	Northeast Natural Energy, LLC	12.5% or Greater	1618	376
М	WV-061-004971-042	Rhonda Henry	Northeast Natural Energy, LLC	12.5% or Greater	1622	799
М	WV-061-004971-043	Robin Cornett	Northeast Natural Energy, LLC	12.5% or Greater	1622	801

Tract	Lease Number	Grantor, Lessor, etc.	Grantee, Lessee, etc.	Royalty	Book	Page	
М	WV-061-004378-043	Cindy Russell Lee	Northeast Natural Energy, LLC	12.5% or Greater	1689	439	
M	WV-061-004971-029	Karen A. Palencar	Northeast Natural Energy, LLC	12.5% or Greater	1620	62	
M	WV-061-004378-027	David Harold Russell	Northeast Natural Energy, LLC	12.5% or Greater	1652	213	
M	WV-061-004378-042	Peggy Lee Burchett	Northeast Natural Energy, LLC	12.5% or Greater	1689	437	
M	WV-061-004971-072	Tamaree Beatrice Littlefield	Northeast Natural Energy, LLC	12.5% or Greater	1631	451	
M	WV-061-004378-040	Belinda Michele Gilpin	Northeast Natural Energy, LLC	12.5% or Greater	1687	555	
M	WV-061-004971-020	John Fincke	Northeast Natural Energy, LLC	12.5% or Greater	1618	733	
M	WV-061-004971-018	Debra C. Edwards	Northeast Natural Energy, LLC	12.5% or Greater	1618	729	
M	WV-061-004971-004	Iris J. Russell	Northeast Natural Energy, LLC	12.5% or Greater	1616	184	
M	WV-061-004971-005	William D. Garrett	Northeast Natural Energy, LLC	12.5% or Greater	1616	186	
M	WV-061-004971-013	Barbara A. Stover	Northeast Natural Energy, LLC	12.5% or Greater	1618	721	
M	WV-051-004971-002	Robert A. Garrett	Northeast Natural Energy, LLC	12.5% or Greater	1616	180	
M	WV-061-004378-035	Todd E. Long	Northeast Natural Energy, LLC	12.5% or Greater	1673	366	
M	WV-061-004971-001	Cynthia K. Leininger	Northeast Natural Energy, LLC	12.5% or Greater	1615	633	
M	WV-061-004971-006	Dorothy Mae Johnson	Northeast Natural Energy, LLC	12.5% or Greater	1616	220	
M	WV-061-004378-044	Charles A. Winland	Northeast Natural Energy, LLC	12.5% or Greater	1689	441	
M	WV-061-004971-028	Thomas L. Winland	Northeast Natural Energy, LLC	12.5% or Greater	1620	60	
M	WV-061-005330-003	William B. Winland	Northeast Natural Energy, LLC	12.5% or Greater	1690	286	
M	WV-061-004971-003	Coralee Garrett	Northeast Natural Energy, LLC	12.5% or Greater	1616	182	-1
M	WV-061-004971-010	Rodona A. Dunfee	Northeast Natural Energy, LLC	12.5% or Greater	1618	380	
M	WV-061-004971-047	Patti L. Leasrue	Northeast Natural Energy, LLC	12.5% or Greater	1627	76	
M	WV-061-004971-009	Sharon K, Gustina	Northeast Natural Energy, LLC	12.5% or Greater	1618	378	
M	WV-061-004378-039	Joshua K. "Kenney" Irwin	Northeast Natural Energy, LLC	12.5% or Greater	1687	198	
M	WV-061-004971-071	Maria Evanoff	Northeast Natural Energy, LLC	12.5% or Greater	1631	449	
M	WV-061-004971-068	Erin Chacon	Northeast Natural Energy, LLC	12.5% or Greater	1531	279	
M	WV-061-004378-028	William D. Louthen	Northeast Natural Energy, LLC	12.5% or Greater	1660	410	
M	WV-061-004378-028	Constance "Brenner" Louthen	Northeast Natural Energy, LLC	12.5% or Greater	1660	410	
M	WV-061-004378-026	Ruth A. Garrett	Northeast Natural Energy, LLC	12.5% or Greater	1650	153	
M	WV-061-004971-077	Donna M. Engle	Northeast Natural Energy, LLC	12.5% or Greater	1635	428	1
M	WV-061-004378-034	′≲ ∽ ໘ Maxine G. Morton	Northeast Natural Energy, LLC	12.5% or Greater	1671	298	
M	WV-061-004378-033	Maxine G. Morton Karen Anita Powers	Northeast Natural Energy, LLC	12.5% or Greater	1671	296	C
M	WV-061-004378-032	Douglas Sutton Danielle Blalock	Northeast Natural Energy, LLC	12.5% or Greater	1161	777	0
M	WV-061-004378-036		Northeast Natural Energy, LLC	12.5% or Greater	1673	368	1
M	WV-061-004378-029	Barbara June Sutton	Northeast Natural Energy, LLC	12.5% or Greater	1660	412	C
M	WV-061-004378-031	Stephen R. Sutton	Northeast Natural Energy, LLC	12.5% or Greater	1661	775	
M	WV-051-004378-032	Douglas B. Sutton	Northeast Natural Energy, LLC	12.5% or Greater	1661	777	00
M	WV-051-004481-001	The Burns Family General Partnership	Northeast Natural Energy, LLC	12.5% or Greater	1585	473	0
М	WV-061-004378-002	Ruth Ann Burns	Northeast Natural Energy, LLC	12.5% or Greater	1578	446	1
M	WV-061-004378-001	Nancy Lawler	Northeast Natural Energy, LLC	12.5% or Greater	1578	444	
N	WV-061-001941-031	Wallace A. Saunders	Northeast Natural Energy, LLC	12.5% or Greater	1666	169	
N	WV-061-001941-030	Donnally Miller	Northeast Natural Energy, LLC	12.5% or Greater	1662	779	
N	WV-061-001941-027	Carol Franklin	Northeast Natural Energy, LLC	12.5% or Greater	1643	738	

Tract	Lease Number	Grantor, Lessor, etc.	Grantee, Lessee, etc.	Royalty	Book	Page
N	WV-061-001941-026	Laura E. Miller	Northeast Natural Energy, LLC	12.5% or Greater	1642	809
N	WV-061-001941-028	Ruth Miller Roberts	Northeast Natural Energy, LLC	12.5% or Greater	1642	813
N	WV-061-001941-023	Helen Fortney Fultz	Northeast Natural Energy, LLC	12.5% or Greater	1631	318
N	WV-061-001941-013	Mabel G. Meyers	Northeast Natural Energy, LLC	12,5% or Greater	1607	450
N	WV-061-001941-019	Frieda C. McCaskill	Northeast Natural Energy, LLC	12.5% or Greater	1607	737
N	WV-061-001941-020	Mark D. Gregory	Northeast Natural Energy, LLC	12.5% or Greater	1607	739
N	WV-061-001941-021	Charles B. Gregory	Northeast Natural Energy, LLC	12.5% or Greater	1607	741
N	WV-061-001941-011	Norma Kay Gregory	Northeast Natural Energy, LLC	12.5% or Greater	1607	446
N	WV-061-001941-012	Wilbur G. Gregory	Northeast Natural Energy, LLC	12.5% or Greater	1607	448
N	WV-061-001941-029	Patricial Ann Jones	Northeast Natural Energy, LLC	12.5% or Greater	1653	169
N	WV-061-001941-017	Howard Keith Williams	Northeast Natural Energy, LLC	12.5% or Greater	1607	733
N	WV-061-001941-018	Scott Kahoon	Northeast Natural Energy, LLC	12.5% or Greater	1607	735
N	WV-061-001941-015	Susan Stephens	Northeast Natural Energy, LLC.	12.5% or Greater	1607	454
N	WV-061-004973-005	Carl Kahoon	Northeast Natural Energy, LLC	12.5% or Greater	1685	30
N	WV-061-004973-002	Carey Kahoon Maynard	Northeast Natural Energy, LLC	12.5% or Greater	1680	593
N	WV-061-004973-003	Erica Kahoon Ledford	Northeast Natural Energy, LLC	12.5% or Greater	1683	649
N	WV-061-004973-004	Lisa Kahoon Vine	Northeast Natural Energy, LLC	12.5% or Greater	1683	263
N	WV-061-001941-009	Karen Noreen Harris	Northeast Natural Energy, LLC	12.5% or Greater	1607	440
N	WV-061-001941-016	George Lloyd Cheripko	Northeast Natural Energy, LLC	12.5% or Greater	1607	731
N	WV-061-001941-014	Roger Franklin Williams	Northeast Natural Energy, LLC	12.5% or Greater	1607	452
N	WV-061-001941-010	Mary H. Williams	Northeast Natural Energy, LLC	12.5% or Greater	1607	444
N	WV-061-001941-001	Madeline Doris Darrah	Northeast Natural Energy, LLC	12.5% or Greater	1391	763
N	WV-061-001941-002	量量 ・ る音 Edith Louise Darrah	Northeast Natural Energy, LLC	12.5% or Greater	1396	110
N	WV-061-001941-034	Douglas L. Darrah	Northeast Natural Energy, LLC	12.5% or Greater	1675	177
N	WV-061-001941-022	명 2 월급 Randy G. Darrah	Northeast Natural Energy, LLC	12.5% or Greater	1611	652
N	WV-061-001941-007	7 Timothy Allen Darrah	Northeast Natural Energy, LLC	12.5% or Greater	1398	279
N	WV-061-001941-005	Ellen Pearl Bolyard	Northeast Natural Energy, LLC	12.5% or Greater	1395	179
N	WV-061-001941-005	Pachira Energy, LLC	Northeast Natural Energy, LLC	12.5% or Greater	1395	179
N	WV-061-001941-008	Thomas LeRoy Eddy	Northeast Natural Energy, LLC	12.5% or Greater	1607	438
()	WV-061-000146-001-LOI	Penny Quickle, a/k/a Penny Suzan Quickle	EQT Production Corp	12.5% or Greater	1509	573
		EQT Production Corp	Northeast Natural Energy, LLC		1747	314
P	WV-051-001422-002	Deep Rock Mineral Group, LLC	Northeast Natural Energy, LLC	12.5% or Greater	1575	384
	WV-061-001422-005	H & M Land and Mineral, Inc.	Northeast Natural Energy, LLC	12.5% or Greater	1684	424
	WV-051-001422-004	Brendan J. McCarthy	Northeast Natural Energy, LLC	12.5% or Greater	1678	580
Q	WV-061-004846-030	Sheila K. Anderson	Northeast Natural Energy, LLC	12.5% or Greater	1637	234
Q	WV-061-004846-012	Ruth Ann Burns	Northeast Natural Energy, LLC	12.5% or Greater	1618	322
Q	WV-061-004846-002	The Burns Family General Partnership	Northeast Natural Energy, LLC	12.5% or Greater	1612	391
Q	WV-061-004846-025	Jason Keefover	Northeast Natural Energy, LLC	12.5% or Greater	1628	446
Q	WV-061-004846-024	Sheri Orr	Northeast Natural Energy, LLC	12.5% or Greater	1628	443
Q	WV-061-004846-017	Nora S. Corra	Northeast Natural Energy, LLC	12.5% or Greater	1620	7
Q	WV-061-004846-015	Darrell Conaway	Northeast Natural Energy, LLC	12.5% or Greater	1618	328
Q	WV-051-004846-016	Dwight Conaway	Northeast Natural Energy, LLC	12.5% or Greater	1618	330

Tract	Lease Number	Grantor, Lessor, etc.	Grantee, Lessee, etc.	Royalty	Book	Page
Q	WV-061-004846-014	John Conaway	Northeast Natural Energy, LLC	12.5% or Greater	1618	326
Q	WV-061-004846-051	Juanita L. Hennen	Northeast Natural Energy, LLC	12.5% or Greater	1647	490
Q	WV-061-004846-083	Patty Ann Darnell Zientara	Northeast Natural Energy, LLC	12.5% or Greater	1687	574
Q	WV-061-004846-070	Christopher Louis Darnell	Northeast Natural Energy, LLC	12.5% or Greater	1652	241
Q	WV-061-004846-075	Julie Christine Stengel	Northeast Natural Energy, LLC	12.5% or Greater	1653	580
Q	WV-061-004846-061	Kimberly Darlene Morrison Griffin	Northeast Natural Energy, LLC	12.5% or Greater	1650	205
Q	WV-061-004846-060	Charles Michael Morrison	Northeast Natural Energy, LLC	12.5% or Greater	1650	195
Q	WV-061-004846-057	Candace Ann Morrison Bunner	Northeast Natural Energy, LLC	12.5% or Greater	1650	189
Q	WV-061-004846-065	Tawnya Michelle Morrison Royce	Northeast Natural Energy, LLC	12.5% or Greater	1650	203
Q	WV-061-004846-066	Tamera Richelle Morrison	Northeast Natural Energy, LLC	12.5% or Greater	1649	280
Q	WV-061-004846-060	Charles Arthur Morrison	Northeast Natural Energy, LLC	12.5% or Greater	1650	195
Q	WV-061-004846-063	John Mac Morrison	Northeast Natural Energy, LLC	12.5% or Greater	1650	199
Q	WV-061-004846-056	Elizabeth Ann Morrison Ayers May	Northeast Natural Energy, LLC	12.5% or Greater	1650	187
Q	WV-061-004846-062	David Mitchell Morrison	Northeast Natural Energy, LLC	12.5% or Greater	1650	197
Q	WV-061-004846-058	Barbara Joan Morrison Russell	Northeast Natural Energy, LLC	12.5% or Greater	1650	191
Q	WV-061-004846-074	Betty T. Grant	Northeast Natural Energy, LLC	12.5% or Greater	1653	575
Q	WV-061-004846-078	Paula Rae Morrison Whatley Nunes	Northeast Natural Energy, LLC	12.5% or Greater	1654	56
Q	WV-061-004846-077	Michael Paul Morrison	Northeast Natural Energy, LLC	12.5% or Greater	1654	54
Q	WV-061-004846-080	Deborah Lynn Watson Gubert	Northeast Natural Energy, LLC	12.5% or Greater	1658	630
Q	WV-061-004846-073	Linda Lee Canaday Schultz	Northeast Natural Energy, LLC	12.5% or Greater	1654	50
Q	WV-061-004846-068	Holly Lea King Swartz	Northeast Natural Energy, LLC	12.5% or Greater	1652	165
Q	WV-061-004846-072	Kelly Ann King Boggia	Northeast Natural Energy, LLC	12.5% or Greater	1654	48
Q	WV-061-004846-076	Kristal Dee King Tarkenton	Northeast Natural Energy, LLC	12.5% or Greater	1654	52
Q	WV-061-004846-081	Joan Cusaac Carpenter	Northeast Natural Energy, LLC	12.5% or Greater	1658	648
Q	WV-061-004846-071	Lois Ann Swisher Carpenter	Northeast Natural Energy, LLC	12.5% or Greater	1653	150
Q	WV-061-004846-067	Judy Kay Carpenter Roberts	Northeast Natural Energy, LLC	12.5% or Greater	1652	163
Q	WV-061-004846-053	John William Sharp, Jr.	Northeast Natural Energy, LLC	12.5% or Greater	1647	494
Q	WV-061-004846-040	Rose Dale Haught	Northeast Natural Energy, LLC	12.5% or Greater	1640	617
Q	WV-061-004846-047	Richard E. Wolfe	Northeast Natural Energy, LLC	12.5% or Greater	1643	546
Q	WV-061-004846-046	ੂੇ ≤ ਊ ਰੈ Constance Sue Dabbs	Northeast Natural Energy, LLC	12.5% or Greater	1643	544
Q	WV-061-004846-045	Michael Andrew Chaffin	Northeast Natural Energy, LLC	12.5% or Greater	1643	542
Q	WV-061-004846-055	Melody Karol Coehoon	Northeast Natural Energy, LLC	12.5% or Greater	1347	498
Q	WV-061-004846-048		Northeast Natural Energy, LLC	12.5% or Greater	1643	548
Q	WV-061-004846-049	ကြဲမျှား လူ ardella Louise Cottrill	Northeast Natural Energy, LLC	12.5% or Greater	1643	550
Q	WV-061-004846-037	ရှိ Norma Jean Brown	Northeast Natural Energy, LLC	12.5% or Greater	1637	730
Q	WV-061-004846-032	Jimmy Michael McHenry	Northeast Natural Energy, LLC	12.5% or Greater	1636	791
Q	WV-061-004846-079	Robert Wayne McHenry, Sr.	Northeast Natural Energy, LLC	12.5% or Greater	1655	619
Q	WV-061-004846-054	Kimberly Kay McHenry	Northeast Natural Energy, LLC	12.5% or Greater	1647	496
Q	WV-061-003976-022	Kenny Ray McHenry	Northeast Natural Energy, LLC	12.5% or Greater	1655	593
Q	WV-061-004846-031	Rachelle A. Brown	Northeast Natural Energy, LLC	12.5% or Greater	1636	789
Q	WV-061-004846-036	Robert Junior Brown, III	Northeast Natural Energy, LLC	12.5% or Greater	1636	799
Q	WV-061-004546-033	Angela Brown	Northeast Natural Energy, LLC	12.5% or Greater	1636	793

^	WW-001-000146-001-E01	Royal E. Moore and Elizabeth Jo Ann Moore	EQT Production Corp	12.5% or Greater	1126	934
X	WV-061-000146-001-LOI	Jeffrey John Moore & Sandra Jean Moore	EQT Production Corp	12.5% or Greater	1149	29
W	WV-061-000146-001-LOI	Tennant et al	T.J Vandergrift	12.5% or Greater	See Lease	
V	WV-061-000146-001-LOI WV-061-000146-001-LOI	P.B. Amos Lease	South Penn Oil Company	12.5% or Greater	See Lease	
U		Andrew Conaway	T.M. Jackson & Co.	12.5% or Greater	See Lease	
5 T	WV-061-000146-001-LOI WV-061-000146-001-LOI	Andrew Conaway	T.M. Jackson & Co.	12.5% or Greater	See Lease	
	WV-061-005699-003	Collingwood Appalachian Minerals III, LLC.	Northeast Natural Energy, LLC	12.5% or Greater	1743	474
R		Collingwood Appalachian Minerals I, LLC	Northeast Natural Energy, LLC	12.5% or Greater	1743	472
Q R	WV-061-004846-018 WV-061-005699-002	Lisa Shuman Zweifel	Northeast Natural Energy, LLC	12.5% or Greater	1620	9
Q	WV-061-004846-026	Sarah H. Scurlock	Northeast Natural Energy, LLC	12.5% or Greater	1631	269
Q O	WV-061-004846-038	Kenneth D. Cameron	Northeast Natural Energy, LLC	12.5% or Greater	1638	540
Q	WV-061-004846-022	Pielaing H. Yost, III	Northeast Natural Energy, LLC	12.5% or Greater	1627	365
Q	WV-061-004846-019 T	Linda D. Yoder Fielding H. Yost, III	Northeast Natural Energy, LLC	12.5% or Greater	1620	11
Q	WV-061-004846-010	Viaigatet Ellett Wilson	Northeast Natural Energy, LLC	12.5% or Greater	1618	318
Q	WV-061-004846-023 3 7	Timothy Paul Williams	Northeast Natural Energy, LLC	12.5% or Greater	1628	441
Q	WV-061-004846-0075	Say 5: Williams David Marshall Williams	Northeast Natural Energy, LLC	12.5% or Greater	1615	498
Q	WV-061-004846-008	Gary S. Williams	Northeast Natural Energy, LLC	12.5% or Greater	1616	136
Q	WV-061-004846-082	John Swiger	Northeast Natural Energy, LLC	12.5% or Greater	1673	370
Q.	WV-061-003915-005	James Swiger	Northeast Natural Energy, LLC	12.5% or Greater	1560	258
Q	WV-061-004846-020	Mary F. Snyder & William N. Snyder	Northeast Natural Energy, LLC	12.5% or Greater	1622	600
Q	WV-061-004846-021	Clarence Dean Sharp	Northeast Natural Energy, LLC	12.5% or Greater	1623	121
Q	WV-061-004846-039	Aaron Shuman	Northeast Natural Energy, LLC	12.5% or Greater	1640	615
Q	WV-061-003915-008	Judith J. Radcliff	Northeast Natural Energy, LLC	12.5% or Greater	1559	125
Q	WV-061-004846-009	Robert Jennings Michael	Northeast Natural Energy, LLC	12.5% or Greater	1518	629
Q	WV-061-004846-011	Nancy B. Lawler	Northeast Natural Energy, LLC	12.5% or Greater	1618	708
Q.	WV-061-004846-052	Debra Ann Bentine Hunt	Northeast Natural Energy, LLC	12.5% or Greater	1647	436
Q	WV-061-004846-006	Vanessa Mae Hunt Sawyer	Northeast Natural Energy, LLC	12.5% or Greater	1614	561
Q	WV-061-004846-005	Diana Lynn Hunt Moresea	Northeast Natural Energy, LLC	12.5% or Greater	1614	559
Q	WV-061-003976-021	Charlotte A. Britto	Northeast Natural Energy, LLC	12.5% or Greater	1638	508
Q	WV-061-004846-004	Donald W. Hines, Jr.	Northeast Natural Energy, LLC	12.5% or Greater	1613	152
Q	WV-061-004846013	Suzan Jane Hood	Northeast Natural Energy, LLC	12.5% or Greater	1618	321
Q	WV-061-004846-069	Heather Watson Cogar	Northeast Natural Energy, LLC	12.5% or Greater	1652	157
Q	WV-061-004846-042	Tedd Edward LeBlond	Northeast Natural Energy, LLC	12.5% or Greater	1640	621
Q	WV-061-004846-041	Vickie Lynn Blanchard	Northeast Natural Energy, LLC	12.5% or Greater	1640	619
Q	WV-061-004846-043	Janet Kay Rinehard	Northeast Natural Energy, LLC	12.5% or Greater	1640	623
Q	WV-061-004846-064	Shane Bradley LeBlond	Northeast Natural Energy, LLC	12.5% or Greater	1650	201
Q	WV-061-004846-050	Ronald LeBlond	Northeast Natural Energy, LLC	12.5% or Greater	1643	552
			1			

Grantee, Lessee, etc.

Northeast Natural Energy, LLC

Northeast Natural Energy, LLC

Royalty

12.5% or Greater

12.5% or Greater

Book

1635

1636

Page

795

797

Tract

Q

Q

Lease Number

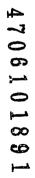
WV-061-004846-034

WV-061-004846-035

Grantor, Lessor, etc.

Ashlee R. McHenry

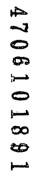
Gretchen E. Brown





Grantor, Lessor, etc.	Grantee, Lessee, etc.	Book Type	Book	Page
Andrew Conaway	T.M. Jackson & Co.	Deed	26	362
T.M. Jackson & Co.	South Penn Oil Company	Deed	30	174
	South Penn Natural Gas			
South Penn Oil Company	Company	Deed	304	457
South Penn Natural Gas Company	 	Deed	580	311
South Penn Oil Company	Pennzoil Company	Misc	50	573
1	Pennzoil Products			
Pennzoil Company	Company	Assignment	23	280
	Pennzoil Exploration and			
Pennzoil Products Company	Production	Misc	53	69
Pennzenergy Exploration and	Devon Energy	Certificate on		
Production	Production, LP	Incoporation	53	317
Devon Energy Production, LP	East Resources, Inc.	Deed	1207	146
East Resources, Inc.	HG Energy, LLC	Assignment	110	500
HG Energy, LLC	American Energy - Marcellus, LLC	Assignment	123	43
	Ascent Resources -	.,		
American Energy - Marcellus, LLC	Marcellus, LLC	Misc	122	85
	EQT Production			
Ascent Resources - Marcellus, LLC	Company	Assignment	132	166
EQT Production Company	Northeast Natural Energy, LLC	Deed	1289	340

WV Department of Environmental Protection





Grantor, Lessor, etc.	Grantee, Lessee, etc.	Book Type	Book	Page
Andrew Conaway	T.M. Jackson & Co.	Deed	26	362
T.M. Jackson & Co.	South Penn Oil Company	Deed	30	174
South Penn Oil Company	South Penn Natural Gas Company	Deed	304	457
South Penn Natural Gas Company	South Penn Oil Company	Deed	580	311
South Penn Oil Company	Pennzoil Company	Misc	50	573
Pennzoil Company	Pennzoil Products Company	Assignment	23	280
Pennzoil Products Company	Pennzoil Exploration and Production	Misc	53	69
Pennzenergy Exploration and Production	Devon Energy Production, LP	Certificate on Incoporation	53	317
Devon Energy Production, LP	East Resources, Inc.	Deed	1207	146
East Resources, Inc.	HG Energy, LLC	Assignment	110	500
HG Energy, LLC	American Energy - Marcellus, LLC	Assignment	123	43
American Energy - Marcellus, LLC	Ascent Resources - Marcellus, LLC	Misc	122	85
Ascent Resources - Marcellus, LLC	EQT Production Company	Assignment	132	166
EQT Production Company	Northeast Natural Energy, LLC	Deed	1289	340





Grantor, Lessor, etc.	Grantee, Lessee, etc.	Book Type	Book	Page
P. B Amos	South Penn Oil Company Deed		51	107
South Penn Oil Company	South Penn Natural Gas Deed		353	201
South Penn Natural Gas	South Penn Oil Company Deed		616	343
South Penn Oil Company	Pennzoil Company	WV Secretary of State	* 7/31	/1963
Pennzoil Company	Pennzoil Products Company	Assignment	11	349
Pennzoil Products Company	Pennzoil Exploration and Prodcution Company	Deed	949	854
Pennzoil Exploration and Prodcution Company	PennzEnergy Exploration and Production Compnay	WV Secretary of State	*3/3/1999	
PennzEnergy Exploration and Production Compnay	Devon Energy Production Company	WV Secretary of State	*10/25	5/2000
Devon Energy Production Company	East Resources, Inc.	Deed	965	371
East Resources, Inc.	HG Energy, LLC	Assignment	40	825
East Resources, Inc. & HG Energy, LLC	Amercian Energy - Marcellus, LLC	Assignment	47	692
Amercian Energy - Marcellus, LLC	an Energy - Marcellus, Ascent Resources - Marcellus, Certificate on Merge		67	847
Ascent Resources - Marcellus, LLC	EQT Production Company	Assignment	52	99
EQT Production Company	Northeast Natural Energy, LLC	Deed	1289	340



Grantor, Lessor, etc.	Grantee, Lessee, etc.	Book Type	Book	Page
R.D. Tennant & Elzena Tennant	T.J. Vandergrift	Deed 46		233
T.J. Vandergrift	J.I. Buchanan Deed		46	239
J.I. Buchanan	Jacob J. Vandergrift & W.J. Young	Deed	46.5	575
Jacob J. Vandergrift	W.J. Young	Deed	49	358
W.J. Young	South Penn Oil Company	Deed	49	367
South Penn Oil Company	South Penn Natural Gas Company	Deed	353	201
South Penn Natural Gas Company	Pennzoil Company	Certificate Book	50	573
Pennzoil Company	Pennzoil United , Inc.	Deed	726	74
Pennzoil Products Company	Pennzoil Exploration and Prodcution Company	Deed	949	854
Pennzoil Exploration and Prodcution Company	PennzEnergy Exploration and Production Compnay	WV Secretary of State		*3/3/1999
PennzEnergy Exploration and Production Compnay	Devon Energy Production Company	WV Secretary of State		*10/25/20 00
Devon Energy Production Company	East Resources, Inc.	Deed	965	371
East Resources, Inc.	HG Energy, LLC	Assignme 40		825
East Resources, Inc. & HG Energy, LLC	Amercian Energy - Marcellus, LLC	Assignme nt	47	692
Amercian Energy - Marcellus, LLC	Ascent Resources - Marcellus, LLC	Merger	68	43
Ascent Resources - Marcellus, LLC	EQT Production Company	Assignme nt	52	99
EQT Production Company	Northeast Natural Energy, LLC	Deed	1289	340





September 14, 2021

WV Department of Environmental Protection Office of Oil and Gas Management 601 57th Street, SE Charleston, WV 25304

RE: Phoenix South

Dear Permit Reviewer:

Please be advised that Northeast Natural Energy LLC has the right to drill, extract and produce the minerals beneath Coley Toothman Rd., Miracle Run Rd (16), Rush Run Rd. (17/1), Daybrook Rd. (22/1), Wendell Lane, and Route 218 as identified on the included plats.

Sincerely

Charles Dornetto

Manager - Land Operations

RECEIVED Office of Oil and Gas

SEP 2 2 2021

Date of Notice Certification: 09/15/2021

STATE OF WEST VIRGINIA DEPARTMENT OF ENVIRONMENTAL PROTECTION, OFFICE OF OIL AND GAS NOTICE CERTIFICATION

API No. 47-

			•	ı	Operator's	Well No. 10H		
			Name: Phoenix					
Noti	ce has l	oeen given:						
Pursi	uant to th	e provisions in West Virginia Co	de § 2	2-6A, the Operator has prov	ided the red	quired parties v	vith the Notice Forms listed	
belov	w for the	tract of land as follows:		•		-		
State	:	West Virginia		UTM NAD 83	Easting:	562472.7		
Cour		Monongalia			Northing:	4388196.2 Graveyard Hill/Route 15/2		
Distr		Battelle		Public Road Acce				
Quadrangle:		Wadestown	Generally used fa	Generally used farm name:		Phoenix		
Wate	ershed:	Dunkard Creek						
preso it had infor of gi requi Virgi	ribed by s providemation r ving the irements inia Code	West Virginia Code § 22-6A-7(lefthe secretary, shall be verified an ed the owners of the surface desequired by subsections (b) and (c) surface owner notice of entry to of subsection (b), section sixtee e § 22-6A-11(b), the applicant shall have been completed by the appli	nd shal scribed), secti o surve en of thal	Il contain the following info d in subdivisions (1), (2) are ion sixteen of this article; (ii ey pursuant to subsection (in his article were waived in	rmation: (1- nd (4), subs) that the re a), section writing by	4) A certificati section (b), see quirement was ten of this artithe surface ov	on from the operator that (i) ction ten of this article, the deemed satisfied as a result cle six-a; or (iii) the notice wher; and Pursuant to West	
that	the Ope	West Virginia Code § 22-6A, the rator has properly served the requect ALL THAT APPLY	Opera uired p	ator has attached proof to the parties with the following:	nis Notice C	ertification	OOG OFFICE USE	
, FL	EASE CHI	ECK ALL THAT APPLY					ONLY	
	1. NO	FICE OF SEISMIC ACTIVITY		NOTICE NOT REQUIR SEISMIC ACTIVITY WAS			RECEIVED/ NOT REQUIRED	
▣	2. NO	ΓΙCE OF ENTRY FOR PLAT SU	JRVE	Y or □ NO PLAT SURVE	EY WAS C	ONDUCTED	☑ RECEIVED	
▣	3. NO	FICE OF INTENT TO DRILL	N	NOTICE NOT REQUIR NOTICE OF ENTRY FOR F WAS CONDUCTED or			RECEIVED/ NOT REQUIRED	
			[□ WRITTEN WAIVER E (PLEASE ATTACH)	BY SURFA	CE OWNER		
▣	4. NO	ΓΙCE OF PLANNED OPERATIC	NC				☑ RECEIVED	
	5. PUE	BLIC NOTICE					RECEIVED	
	6. NO	TICE OF APPLICATION					RECEIVED	

Required Attachments:

The Operator shall attach to this Notice Certification Form all Notice Forms and Certifications of Notice that have been provided to the required parties and/or any associated written waivers. For the Public Notice, the operator shall attach a copy of the Class II Legal Advertisement with publication date verification or the associated Affidavit of Publication. The attached Notice Forms and Certifications of Notice shall serve as proof that the required parties have been noticed as required under West Virginia Code § 22-6A. Pursuant to West Virginia Code § 22-6A-11(b), the Certification of Notice to the person may be made by affidavit of personal service, the return receipt card or other postal receipt for certified mailing.

RECEIVED Office of Oil and Gas



Certification of Notice is hereby given:

THEREFORE, I Hollie Medley have read and understand the notice requirements within West Virginia Code § 22-6A. I certify that as required under West Virginia Code § 22-6A, I have served the attached copies of the Notice Forms, identified above, to the required parties through personal service, by registered mail or by any method of delivery that requires a receipt or signature confirmation. I certify under penalty of law that I have personally examined and am familiar with the information submitted in this Notice Certification and all attachments, and that based on my inquiry of those individuals immediately responsible for obtaining the information, I believe that the information is true, accurate and complete. I am aware that there are significant penalties for submitting false information, including the possibility of fine and imprisonment.


 Well Operator:
 Northeast Natural Energy, LLC
 Address:
 707 Virginia St. E., Suite 1200

 By:
 Hollie Medley
 Charleston, WV 25301

 Its:
 Regulatory Manager
 Facsimile:
 304-241-5972

 Telephone:
 304-241-5752
 Email:
 hmedley@nne-llc.com

4000: Ma



Subscribed and sworn before me this 15th day of September 202,

isten Prooles Notary Public

My Commission Expires Aug. 10, 2023

Oil and Gas Privacy Notice:

The Office of Oil and Gas processes your personal information, such as name, address and telephone number, as part of our regulatory duties. Your personal information may be disclosed to other State agencies or third parties in the normal course of business or as needed to comply with statutory or regulatory requirements, including Freedom of Information Act requests. Our office will appropriately secure your personal information. If you have any questions about our use or your personal information, please contact DEP's Chief Privacy Officer at depprivacyofficer@wv.gov.

RECEIVED Office of Oil and Gas

SEP 2 2 2021

4706101891

API NO. 47-____OPERATOR WELL NO. 10H
Well Pad Name: Phoenix

STATE OF WEST VIRGINIA DEPARTMENT OF ENVIRONMENTAL PROTECTION, OFFICE OF OIL AND GAS NOTICE OF APPLICATION

Notice Time Requirement: notice shall be provided no later the	an the thing date of permit application.
Date of Notice: <u>9/10/2</u> / Date Permit Application Filed: <u>9</u> Notice of:	<u> 20 2</u>
PERMIT FOR ANY WELL WORK CONSTRUCTION OF	PROVAL FOR THE AN IMPOUNDMENT OR PIT
Delivery method pursuant to West Virginia Code § 22-6A-10	0 (b)
	OD OF DELIVERY THAT REQUIRES A SIPT OR SIGNATURE CONFIRMATION
registered mail or by any method of delivery that requires a receipt sediment control plan required by section seven of this article, and the surface of the tract on which the well is or is proposed to be locoil and gas leasehold being developed by the proposed well work, it described in the erosion and sediment control plan submitted pursu operator or lessee, in the event the tract of land on which the well particle work, if the surface tract is to be used for the placement, const impoundment or pit as described in section nine of this article; (5) have a water well, spring or water supply source located within one provide water for consumption by humans or domestic animals; an proposed well work activity is to take place. (c)(1) If more than thresubsection (b) of this section hold interests in the lands, the applicance of the sheriff required to be maintained pursuant to section provision of this article to the contrary, notice to a lien holder is not	ant may serve the documents required upon the person described in the eight, article one, chapter eleven-a of this code. (2) Notwithstanding any t notice to a landowner, unless the lien holder is the landowner. W. Va. provide the Well Site Safety Plan ("WSSP") to the surface owner and any as a provided in section 15 of this rule.
☐ SURFACE OWNER(s)	COAL OWNER OR LESSEE
Name: see attached	Name: see attached
Address:	Address:
Name:Address:	COAL OPERATOR Name: Address:
SURFACE OWNER(s) (Road and/or Other Disturbance)	11001000
Name: see attached	SURFACE OWNER OF WATER WELL
Address:	AND/OR WATER PURVEYOR(s)
Tadioss.	3.7
Name:	Name: see attached Address:
Address:	
	OPERATOR OF ANY NATURAL GAS STORAGE FIELD
SURFACE OWNER(s) (Impoundments or Pits)	Name:
Name:	Address:
Address:	RECEIVED Office of Oil and Gas
	*Please attach additional forms if necessary
	SEP 2 2 2021

SEP 2 2 2021

API NO. 47-	
OPERATOR WELL NO	10H
Well Pad Name: Phoonix	

Notice is hereby given:

Pursuant to West Virginia Code § 22-6A-10(b), notice is hereby given that the undersigned well operator has applied for a permit for well work or for a certificate of approval for the construction of an impoundment or pit.

This Notice Shall Include:

Pursuant to W. Va. Code § 22-6A-10(b), this notice shall include: (1) copies of the application; (2) the crossion and sediment control plan required by section seven of this article; and (3) the well plat.

Pursuant to W. Va. Code § 22-6A-10(f), this notice shall include: (1) a statement of the time limits for filing written comments; (2) who may file written comments; (3) the name and address of the secretary for the purpose of filing the comments and obtaining additional information; and (4) a statement that the persons may request, at the time of submitting written comments, notice of the permit decision and a list of persons qualified to test water.

Pursuant to W. Va. Code R. § 35-8-5.7:a, the operator shall provide the Well Site Safety Plan to the surface owner and any water purveyor or surface owner subject to notice and water testing as provided in section 15 of this rule.

Pursuant to W. Va. Code R. § 35-8-15.2.c, this notice shall: (1) contain a statement of the surface owner's and water purveyor's right to request sampling and analysis; (2) advise the surface owner and water purveyor of the rebuttable presumption for contamination or deprivation of a fresh water source or supply; advise the surface owner and water purveyor that refusal to allow the operator to conduct a pre-drilling water well test constitutes a method to rebut the presumption of liability; (3) advise the surface owner and water purveyor of his or her independent right to sample and analyze any water supply at his or her own expense; advise the surface owner and water purveyor whether or not the operator will utilize an independent laboratory to analyze any sample; and (4) advise the surface owner and or water purveyor that he or she can obtain from the Chief a list of water testing laboratories in the subject area capable of and qualified to test water supplies in accordance with standard acceptable methods.

Additional information related to horizontal drilling may be obtained from the Secretary, at the WV Department of Environmental Protection headquarters, located at 601 57th Street, SE, Charleston, WV 25304 (304-926-0450) or by visiting www.dep.wv.gov/oil-and-gas/pages/default.aspx.

Well Location Restrictions

Pursuant to W. Va. Code § 22-6A-12. Wells may not be drilled within two hundred fifty feet measured horizontally from any existing water well or developed spring used for human or domestic animal consumption. The center of well pads may not be located within six hundred twenty-five feet of an occupied dwelling structure, or a building two thousand five hundred square feet or larger used to house or shelter dairy cattle or poultry husbandry. This limitation is applicable to those wells, developed springs, dwellings or agricultural buildings that existed on the date a notice to the surface owner of planned entry for surveying or staking as provided in section ten of this article or a notice of intent to drill a horizontal well as provided in subsection (b), section sixteen of this article was provided. whichever occurs first, and to any dwelling under construction prior to that date. This limitation may be waived by written consent of the surface owner transmitted to the department and recorded in the real property records maintained by the clerk of the county commission for the county in which such property is located. Furthermore, the well operator may be granted a variance by the secretary from these distance restrictions upon submission of a plan which identifies the sufficient measures, facilities or practices to be employed during well site construction, drilling and operations. The variance, if granted, shall include terms and conditions the department requires to ensure the safety and protection of affected persons and property. The terms and conditions may include insurance, bonding and indemnification, as well as technical requirements. (b) No well pad may be prepared or well drilled within one hundred feet measured horizontally from any perennial stream, natural or artificial lake, pond or reservoir, or a wetland, or within three hundred feet of a naturally reproducing trout stream. No well pad may be located within one thousand feet of a surface or ground water intake of a public water supply. The distance from the public water supply as identified by the department shall be measured as follows: (1) For a surface water intake on a lake or reservoir, the distance shall be measured from the boundary of the lake or reservoir. (2) For a surface water intake on a flowing stream, the distance shall be measured from a semicircular radius extending upstream of the surface water intake. (3) For a groundwater source, the distance shall be measured from the wellhead or spring. The department may, in its discretion, waive these distance restrictions upon submission of a plan identifying sufficient measures, facilities or practices to be employed during well site construction, drilling and operations to protect the waters of the state. A waiver, if granted, shall impose any permit conditions as the secretary considers necessary. (c) Notwithstanding the foregoing provisions of this section, nothing contained in this section prevents an operator from conducting the activities permitted or authorized by a Clean Water Act Section 404 permit or other approval from the United States Army Corps of Engineers within any waters of the state or within the restricted areas referenced in this section. (d) The well location restrictions set forth in this section shall not apply to any well on a multiple well pad if at least one of the wells was permitted prior to the effective date of this article. (c) The secretary shall, by December 31, 2012, report to the Legislature on the noise, light, dust and volatile organic compounds generated by the drilling of horizontal wells as they relate to the well location restrictions regarding occupied dwelling structures pursuant to this section. Upon a finding, if any, by the secretary that the well location restrictions regarding occupied dwelling structures are inadequate or otherwise require alteration to address the items

API NO. 47	
OPERATOR WELL NO. 10H	
Well Pad Name: Phoenix	

examined in the study required by this subsection, the secretary shall have the authority to propose for promulgation legislative rules establishing guidelines and procedures regarding reasonable levels of noise, light, dust and volatile organic compounds relating to drilling horizontal wells, including reasonable means of mitigating such factors, if necessary.

Water Well Testing:

Pursuant to West Virginia Code § 22-6A-10(d), notification shall be made, with respect to surface landowners identified in subsection (b) or water purveyors identified in subdivision (5), subsection (b) of this section, of the opportunity for testing their water well. The operator shall provide an analysis to such surface landowner or water purveyor at their request.

Water Testing Laboratories:

Pursuant to West Virginia Code § 22-6A-10(i), persons entitled to notice pursuant to subsection (b) of this section may contact the department to ascertain the names and locations of water testing laboratories in the subject area capable and qualified to test water supplies in accordance with standard accepted methods. In compiling that list of names the department shall consult with the state Bureau for Public Health and local health departments. A surface owner and water purveyor has an independent right to sample and analyze any water supply at his or her own expense. The laboratory utilized by the operator shall be approved by the agency as being certified and capable of performing sample analyses in accordance with this section.

Rebuttable Presumption for Contamination or Deprivation of a Fresh Water Source or Supply:

W. Va. Code § 22-6A-18 requires that (b) unless rebutted by one of the defenses established in subsection (c) of this section, in any action for contamination or deprivation of a fresh water source or supply within one thousand five hundred feet of the center of the well pad for horizontal well, there is a rebuttable presumption that the drilling and the oil or gas well or either was the proximate cause of the contamination or deprivation of the fresh water source or supply. (c) In order to rebut the presumption of liability established in subsection (b) of this section, the operator must prove by a preponderance of the evidence one of the following defenses: (1) The pollution existed prior to the drilling or alteration activity as determined by a predrilling or prealteration water well test. (2) The landowner or water purveyor refused to allow the operator access to the property to conduct a predrilling or prealteration water well test. (3) The water supply is not within one thousand five hundred feet of the well. (4) The pollution occurred more than six months after completion of drilling or alteration activities. (5) The pollution occurred as the result of some cause other than the drilling or alteration activity. (d) Any operator electing to preserve its defenses under subdivision (1), subsection (c) of this section shall retain the services of an independent certified laboratory to conduct the predrilling or prealteration water well test. A copy of the results of the test shall be submitted to the department and the surface owner or water purveyor in a manner prescribed by the secretary. (e) Any operator shall replace the water supply of an owner of interest in real property who obtains all or part of that owner's supply of water for domestic, agricultural, industrial or other legitimate use from an underground or surface source with a comparable water supply where the secretary determines that the water supply has been affected by contamination, diminution or interruption proximately caused by the oil or gas operation, unless waived in writing by that owner. (f) The secretary may order the operator conducting the oil or gas operation to: (1) Provide an emergency drinking water supply within twenty-four hours; (2) Provide temporary water supply within seventy-two hours; (3) Within thirty days begin activities to establish a permanent water supply or submit a proposal to the secretary outlining the measures and timetables to be used in establishing a permanent supply. The total time in providing a permanent water supply may not exceed two years. If the operator demonstrates that providing a permanent replacement water supply cannot be completed within two years, the secretary may extend the time frame on case-by-case basis; and (4) Pay all reasonable costs incurred by the real property owner in securing a water supply. (g) A person as described in subsection (b) of this section aggrieved under the provisions of subsections (b), (e) or (f) of this section may seek relief in court... (i) Notwithstanding the denial of the operator of responsibility for the damage to the real property owner's water supply or the status of any appeal on determination of liability for the damage to the real property owner's water supply, the operator may not discontinue providing the required water service until authorized to do so by the secretary or a court of competent jurisdiction.

Written Comment:

Pursuant to West Virginia Code § 22-6A-11(a), all persons described in subsection (b), section ten of this article may file written comments with the secretary as to the location or construction of the applicant's proposed well work within thirty days after the application is filed with the secretary. All persons described in West Virginia Code § 22-6A-10(b) may file written comments as to the location or construction of the applicant's proposed well work to the Secretary at:

Chief, Office of Oil and Gas
Department of Environmental Protection
601 57th St. SE
Charleston, WV 25304
(304) 926-0450

RECEIVED
Office of Oil and Gas

SEP 2 2 2021

WV Department of Environmental Protection

Such persons may request, at the time of submitting written comments, notice of the permit decision and a list of persons qualified to test water. NOTE: YOU ARE NOT REQUIRED TO FILE ANY COMMENT.

API NO. 47-OPERATOR WELL NO. 10H Well Pad Name: Phoenix

Time Limits and Methods for Filing Comments.

The law requires these materials to be served on or before the date the operator files its Application. You have THIRTY (30) DAYS after the filing date to file your comments. Comments must be filed in person or received in the mail by the Chief's office by the time stated above. You may call the Chief's office to be sure of the date. Check with your postmaster to ensure adequate delivery time or to arrange special expedited handling. If you have been contacted by the well operator and you have signed a "voluntary statement of no objection" to the planned work described in these materials, then the permit may be issued at any time.

Pursuant to West Virginia Code § 22-6A-11(c)(2), Any objections of the affected coal operators and coal seam owners and lessees shall be addressed through the processes and procedures that exist under sections fifteen, seventeen and forty, article six of this chapter, as applicable and as incorporated into this article by section five of this article. The written comments filed by the parties entitled to notice under subdivisions (1), (2), (4), (5) and (6), subsection (b), section ten of this article shall be considered by the secretary in the permit issuance process, but the parties are not entitled to participate in the processes and proceedings that exist under sections fifteen, seventeen or forty, article six of this chapter, as applicable and as incorporated into this article by section five of this article.

Comment Requirements

Your comments must be in writing and include your name, address and telephone number, the well operator's name and well number and the approximate location of the proposed well site including district and county from the application. You may add other documents, such as sketches, maps or photographs to support your comments.

Disclaimer: All comments received will be placed on our web site http://www.dep.wv.gov/oil-and-gas/Horizontal-Permits/Pages/default.aspx and the applicant will automatically be forwarded an email notice that such comments have been submitted. The applicant will be expected to provide a response to comments submitted by any surface owner, water purveyor or natural gas storage operator noticed within the application.

Permit Denial or Condition

The Chief has the power to deny or condition a well work permit. Pursuant to West Virginia Code § 22-6A-8(d), the permit may not be issued or be conditioned, including conditions with respect to the location of the well and access roads prior to issuance if the director determines that:

- (1) The proposed well work will constitute a hazard to the safety of persons;
- (2) The plan for soil erosion and sediment control is not adequate or effective;
- (3) Damage would occur to publicly owned lands or resources; or
- (4) The proposed well work fails to protect fresh water sources or supplies.

A permit may also be denied under West Virginia Code § 22-6A-7(k), the secretary shall deny the issuance of a permit if the secretary determines that the applicant has committed a substantial violation of a previously issued permit for a horizontal well, including the applicable erosion and sediment control plan associated with the previously issued permit, or a substantial violation of one or more of the rules promulgated under this article, and in each instance has failed to abate or seek review of the violation within the time prescribed by the secretary pursuant to the provisions of subdivisions (1) and (2), subsection (a), section five of this article and the rules promulgated hereunder, which time may not be unreasonable.

Pursuant to West Virginia Code § 22-6A-10(g), any person entitled to submit written comments to the secretary pursuant to subsection (a), section eleven of this article, shall also be entitled to receive from the secretary a copy of the permit as issued or a copy of the order modifying or denying the permit if the person requests receipt of them as a part of the written comments submitted concerning the permit application. Such persons may request, at the time of submitting written comments, notice of the permit decision and a list of persons qualified to test water.

RECEIVED Office of Oil and Gas

SEP 2 2 2021

4706101891

OPERATOR WELL NO. 10H

Well Pad Name: Phoenix

Notice is hereby given by:

Well Operator: Northeast Natural Energy LLC

304-241-5752 Telephone: Email: hmedley@nne-llc.com

Address: 707 Virginia St. E., Suite 1200

Charleston, WV 25301

Facsimile: 304-241-5972

Oil and Gas Privacy Notice:

The Office of Oil and Gas processes your personal information, such as name, address and telephone number, as part of our regulatory duties. Your personal information may be disclosed to other State agencies or third parties in the normal course of business or as needed to comply with statutory or regulatory requirements, including Freedom of Information Act requests. Our office will appropriately secure your personal information. If you have any guestions about our use or your personal information, please contact DEP's Chief Privacy Officer at depprivacyofficer@wv.gov.

OFFICIAL SEAL
NOTARY PUBLIC
STATE OF WEST VIRGINIA
Kristen Brooks
Northeast Natural Energy LLC
48 Donley St., Suite 601
Morgantown, WV 26501
My Commission Expires Aug. 10, 2023

Subscribed and sworn before me this 9th day of September 12021

Kuttu Brooks

Notary Public

My Commission Expires Aug. 10, 2023

RECEIVED
Office of Oil and Gas

SEP 2 2 2021

WW-6A Attachment

Phoenix 10H

SURFACE OWNER(s)

Charles Wendell Moore 243 Wendell Lane Fairview, WV 26570

Franklin M. Chisler 1651 Days Run Rd. Fairview, WV 26570

Phoenix Energy Resources, LLC a.k.a. Phoenix Federal No 2 Mining, LLC 863 Quail Valley Drive Princeton, WV 24740

SURFACE OWNERS(s) (Road and/or Other Disturbances) /

Hilda J. Donaldson 15 Aviator Way Fairmont, WV 26554

Mary Walls 26 Log Cabin Lane Bridgeport, WV 26330

Kevin Ammons 3388 Crossroads Rd. Fairview, WV 26570

Elizabeth Ann Durr & Randy L Durr 11 Jordan Lane Morgantown, WV 26501

SURFACE OWNER OF WATER WELL AND/OR WATER PURVEYOR

Charles Wendell Moore 243 Wendell Lane Fairview, WV 26570

COAL OWNER OR LESSEE

Phoenix Energy Resources, LLC a.k.a. Phoenix Federal No 2 Mining, LLC 863 Quail Valley Drive Princeton, WV 24740

DECLARATION OF OIL AND GAS NOTICE

Consolidation Coal Company c/o Leatherwood Inc. 1000 Consol Energy Drive Canonsburg, PA 15317

> RECEIVED Office of Oil and Gas

> > SEP 2 2 2021



STATE OF WEST VIRGINIA DEPARTMENT OF ENVIRONMENTAL PROTECTION, OFFICE OF OIL AND GAS NOTICE OF ENTRY FOR PLAT SURVEY

	ime Require	ment:	Notice shall be prov	ided at least SE	VEN (7) day	ys but no more than	n FORTY-FIVE (45) days prior to
entry Date of	Notice: 5/21/20)	Date of Plan	nned Entry: 5/20	3/20		
Delivery	method pur	suant l	to West Virginia C	ode § 22-6A-10	a ·		
☐ PE	RSONAL		REGISTERED	☐ METH	DD OF DEL	IVERY THAT RE	EOUIRES A
	RVICE	1.23	MAIL.			NATURE CONFIR	
on to the but no m beneath owner o and Sedi Secretar enable th	surface tract fore than forty such tract that f minerals un- iment Control y, which state he surface ow	to cond y-five d t has fil derlying Manual ment sl mer to c	duct any plat survey ays prior to such en led a declaration pur g such tract in the co all and the statutes ar hall include contact obtain copies from the	s required pursu try to: (1) The st suant to section bunty tax records ad rules related to information, inc	ant to this and arface owner thirty-six, and the notice of oil and gas	rticle. Such notice s r of such tract; (2) rticle six, chapter t e shall include a sta s exploration and p	shall provide notice of planned entry shall be provided at least seven days to any owner or lessee of coal seams wenty-two of this code; and (3) any atement that copies of the state Erosion roduction may be obtained from the age on the Secretary's web site, to
Notice is	hereby pro	vided to	0:				
	RFACE OWN				□ COA	L OWNER OR LE	SSEE
Name: 5	See Attached	1 10 10		200			
Address				-	Address:		
Name:				-			
Address						ERAL OWNER(s)	
VT.					Name.		
Name:				-	Address:		
Addiess					*please attac	h additional forms if ne	cessary
Pursuant a plat su State: County: District: Quadrant Copies of	West Virg Mononga Battelle Wadeston of the state En	ginia Co act of la ginia lia	and as follows:	A Programme A Prog	pprox. Latitublic Road / atershed: enerally use	ude & Longitude: Access: d farm name: d rules related to o	I operator is planning entry to conduct 39.641344, -80.271934 CR 15 Dunkard Creek Phoenix il and gas exploration and production parters, located at 601 57th Street, SE,
Charlest obtained	on, WV 2530	04 (304 cretary l	-926-0450). Copies by visiting <u>www.der</u>	of such docume	ents or addit	ional information r	elated to horizontal drilling may be
Well Op		ast Natura			Address:		
Telepho	ne: 304-4	14-7060				707 Virginia St. E, Suite	1200 Charleston, WV 25301
Email:					Facsimile:	304-241-5972	
Oil and	Gas Privac	y Noti	ice:				

The Office of Oil and Gas processes your personal information, such as name, address and telephone number, as part of our regulatory duties. Your personal information may be disclosed to other State agencies or third parties in the normal course of business or as needed to comply with statutory or regulatory requirements, including Freedom of Information Act requests. Our office will appropriately secure your personal information. If you have any questions about our use or your personal information, please contact DEP's Chief Privacy Officer at depprivacyofficer@wv.gov.

RECEIVED Office of Oil and Gas



WW-6A3 Attachment

Phoenix Pad

SURFACE OWNER(s)

Kevin Ammons 3388 Crossroads Rd. Fairview, WV 26570

Phoenix Energy Resources, LLC a.k.a. Phoenix Federal No 2 Mining, LLC 863 Quail Valley Drive Princeton, WV 24740

Charles Wendell Moore 243 Wendell Lane Fairview, WV 26570

Franklin M. Chisler 1651 Days Run Rd. Fairview, WV 26570

Mary Walls 26 Log Cabin Lane Bridgeport, WV 26330

Hilda J. Donaldson 12 Klondike Lane Fairview, WV 26570

Elizabeth Ann Durr & Randy L Durr 11 Jordan Lane Morgantown, WV 26501

John Raymond Myers & Jennifer Hornsby-Myers 1953 Miracle Run Rd. Fairview, WV 26570

STATE OF WEST VIRGINIA DEPARTMENT OF ENVIRONMENTAL PROTECTION, OFFICE OF OIL AND GAS NOTICE OF INTENT TO DRILL

Pursuant to W. Va. Code § 22-6A-16(b), the Notice of Intent to Drill is only required if the notice requirements of W. Va. Code § 22-6A-10(a) have NOT been met or if the Notice of Intent to Drill requirement has NOT been waived in writing by the surface owner.

Notice Time Date of Noti	Requirement: 1 ce: 09/10/2021	Notice shall be provided Date I	d at least TEN (10) days prior to filing a Permit Application Filed: 09/20/2021	permit application.
Delivery me	thod pursuant t	o West Virginia Code	§ 22-6A-16(b)	
☐ HAND		CERTIFIED MAIL		
DELLVI	ERY	RETURN RECEIPT R	EQUESTED	
receipt reque drilling a hor of this subsec- subsection m	ested or hand del rizontal well: Pro- etion as of the da aay be waived in	ivery, give the surface of rovided. That notice give ate the notice was provi- writing by the surface of	owner notice of its intent to enter upon the ven pursuant to subsection (a), section to ded to the surface owner: <i>Provided</i> , how	an operator shall, by certified mail return he surface owner's land for the purpose of an of this article satisfies the requirements over, That the notice requirements of this aude the name, address, telephone number, or's authorized representative.
		to the SURFACE (The state of the s	
Name: see atta Address:	acned		Name: Address:	
Address:			Address.	
State:	West Virginia	the purpose of drilling a	horizontal well on the tract of land as for UTM NAD 83 Easting:	562472.7
County:	Monongalia		Northing:	4388196.2
District:	Battelle		Public Road Access:	Graveyard Hill/Route 15/2
Quadrangle:	Wadestown		Generally used farm name;	Phoenix
Watershed:	Dunkard Creek			
Pursuant to facsimile nu related to ho	mber and electr	Code § 22-6A-16(b), the conic mail address of the may be obtained from	ne operator and the operator's authorize the Secretary, at the WV Department of	ress, telephone number, and if available, ed representative. Additional information of Environmental Protection headquarters, ep.wv.gov/oil-and-gas/pages/default.aspx.
	ereby given by		4.4-2.42	
Well Operate			Authorized Representative:	
Address:	707 Virginia St.		Address:	48 Donley St., Suite 601
	Charleston, WV	/ 25301		Morgantown, WV 26501
Telephone:	304-414-7060		Telephone:	304-241-5752
Email:			Email:	hmedley@nne-lic.com
Facsimile:	304-414-7061		Facsimile:	304-241-5972
Oil and Ca	. Dadaman Mad			

Oil and Gas Privacy Notice:

The Office of Oil and Gas processes your personal information, such as name, address and telephone number, as part of our regulatory duties. Your personal information may be disclosed to other State agencies or third parties in the normal course of business or as needed to comply with statutory or regulatory requirements, including Freedom of Information Act requests. Our office will appropriately secure your personal information. If you have any questions about our use or your personal information, please contact DEP's Chief Privacy Officer at depprivacyofficer@wv.gov.

RECEIVED Office of Oil and Gas

SEP 2 2 2021 10/29/2021 WV Department of Environmental Protection

lef4

WW-6A4 Attachment

SURFACE OWNER(s)

Charles Wendell Moore 243 Wendell Lane Fairview, WV 26570

Franklin M. Chisler 1651 Days Run Rd. Fairview, WV 26570

Phoenix Energy Resources, LLC a.k.a. Phoenix Federal No 2 Mining, LLC 863 Quail Valley Drive Princeton, WV 24740

Hilda J. Donaldson 15 Aviator Way Fairmont, WV 26554

Mary Walls 26 Log Cabin Lane Bridgeport, WV 26330

Kevin Ammons 3388 Crossroads Rd. Fairview, WV 26570

Elizabeth Ann Durr & Randy L Dyrr 11 Jordan Lane Morgantown, WV 26501

> RECEIVED Office of Oil and Gas

SEP 2 2 2021

WV Department of Environmental Protection

10/29/2021

STATE OF WEST VIRGINIA DEPARTMENT OF ENVIRONMENTAL PROTECTION, OFFICE OF OIL AND GAS NOTICE OF PLANNED OPERATION

Date of Notic	Requirement: notice shall b		plication Filed: 09/20/		application.
Delivery met	hod pursuant to West Virg	inia Code § 2	2-6A-16(c)		
■ CERTII	FIED MAIL	П	HAND		
- Control of the cont	RN RECEIPT REQUESTED		DELIVERY		
eturn receipt the planned of equired to be drilling of a l damages to th d) The notice of notice. Notice is her	requested or hand delivery, soperation. The notice require provided by subsection (b), horizontal well; and (3) A pie surface affected by oil and es required by this section sheeby provided to the SURFA	give the surfaced by this su section ten of roposed surfa gas operation all be given to	ce owner whose land of this article to a surfaction shall include this article to a surfaction of the extent the danger of the surface owner at the surface	will be used for e: (1) A copy ce owner whos ution agreement mages are comp	cation, an operator shall, by certified mail or the drilling of a horizontal well notice of of this code section; (2) The information are land will be used in conjunction with the at containing an offer of compensation for pensable under article six-b of this chapter, sted in the records of the sheriff at the time
at the addres	s listed in the records of the s	heriff at the t			
			Name:		
Name: See alta	ched				
Address:	eby given:		Address:		
Notice is her Pursuant to Woperation on State: County: District: Quadrangle:	eby given: /est Virginia Code § 22-6A-1 the surface owner's land for West Virginia Monongalia Battelle Wadestown	6(c), notice is the purpose o	Address:	e undersigned vell on the tra Easting: Northing:	well operator has developed a planned act of land as follows: 562472.7 4388196.2 Graveyard Hill/Route 15/2 Phoenix
Notice is her Pursuant to W operation on State: County: District: Quadrangle: Watershed: Pursuant to W o be provide norizontal we surface affect	eby given: //est Virginia Code § 22-6A-1 the surface owner's land for West Virginia Monongalia Battelle Wadestown Dunkard Creek Shall Include: //est Virginia Code § 22-6A- ed by W. Va. Code § 22-6A- ed by G. Va. Code § 22-6A- ed by oil and gas operations elated to horizontal drilling located at 601 57 th Street,	16(c), this not 1-10(b) to a see use and constitute to the exten may be obtain	Address: s hereby given that the f drilling a horizontal UTM NAD 83 Public Road A Generally used tice shall include: (1)A urface owner whose mpensation agreement t the damages are contined from the Secretar	e undersigned well on the tra Easting: Northing: ccess: d farm name: A copy of this land will be a tontaining an impensable underly, at the WV	set of land as follows: 562472.7 4388196.2 Graveyard Hill/Route 15/2
Notice is her Pursuant to Woperation on State: County: District: Quadrangle: Watershed: This Notice Soursuant to Woo be provided in the provi	eby given: //est Virginia Code § 22-6A-1 the surface owner's land for West Virginia Monongalia Battelle Wadestown Dunkard Creek Shall Include: //est Virginia Code § 22-6A-2 d by W. Va. Code § 22-6A-2 d by W. Va. Code § 22-6A-3 d by oil and gas operations elated to horizontal drilling located at 601 57th Street, iault.aspx.	16(c), this not 1-10(b) to a see use and constitute to the exten may be obtain	Address: s hereby given that the f drilling a horizontal UTM NAD 83 Public Road A Generally used tice shall include: (1)A urface owner whose mpensation agreement t the damages are con ined from the Secretar eston, WV 25304 (3)	e undersigned well on the tra Easting: Northing: ccess: d farm name: A copy of this land will be a tontaining an impensable underly, at the WV	act of land as follows: 562472.7 4388196.2 Graveyard Hill/Route 15/2 Phoenix code section; (2) The information required used in conjunction with the drilling of a coffer of compensation for damages to the ler article six-b of this chapter. Additional Department of Environmental Protection or by visiting www.dep.wv.gov/oil-and-
Notice is her Pursuant to W operation on State: County: District: Quadrangle: Watershed: Pursuant to W o be provide norizontal we ourface affect information r neadquarters,	eby given: //est Virginia Code § 22-6A-1 the surface owner's land for West Virginia Monongalia Battelle Wadestown Dunkard Creek Shall Include: //est Virginia Code § 22-6A-2 d by W. Va. Code § 22-6A-2 d by W. Va. Code § 22-6A-3 d by oil and gas operations elated to horizontal drilling located at 601 57th Street, iault.aspx.	16(c), this not 1-10(b) to a see use and constitute to the exten may be obtain	Address: s hereby given that the f drilling a horizontal UTM NAD 83 Public Road A Generally used tice shall include: (1) A urface owner whose mpensation agreement the damages are confined from the Secretarieston, WV 25304 (3) Address:	e undersigned well on the tra Easting: Northing: ccess: d farm name: A copy of this land will be a tontaining an impensable underly, at the WV 304-926-0450)	act of land as follows: 562472.7 4338196.2 Graveyard Hill/Route 15/2 Phoenix code section; (2) The information required used in conjunction with the drilling of a coffer of compensation for damages to the ler article six-b of this chapter. Additional Department of Environmental Protection or by visiting www.dep.wv.gov/oil-and-suite 1200

Oil and Gas Privacy Notice:

The Office of Oil and Gas processes your personal information, such as name, address and telephone number, as part of our regulatory duties. Your personal information may be disclosed to other State agencies or third parties in the normal course of business or as needed to comply with statutory or regulatory requirements, including Freedom of Information Act requests. Our office will appropriately secure your personal information. If you have any questions about our use or your personal information, please contact DEP's Chief Privacy Officer at deprivacvofficer@wv.gov.

RECEIVED Office of Oil and Gas

SEP 2 2 2021



UA'S

WW-6A5 Attachment

Phoenix Pad

SURFACE OWNER(s)

Kevin Ammons 3388 Crossroads Rd. Fairview, WV 26570

Phoenix Energy Resources, LLC a.k.a. Phoenix Federal No 2 Mining, LLC 863 Quail Valley Drive Princeton, WV 24740

Charles Wendell Moore 243 Wendell Lane Fairview, WV 26570

Franklin M. Chisler 1651 Days Run Rd. Fairview, WV 26570

Mary Walls 26 Log Cabin Lane Bridgeport, WV 26330

Hilda J. Donaldson 12 Klondike Lane Fairview, WV 26570

Elizabeth Ann Durr & Randy L Durr 11 Jordan Lane Morgantown, WV 26501

> RECEIVED Office of Oil and Gas

SEP 2 2 2021



WEST VIRGINIA DEPARTMENT OF TRANSPORTATION

Division of Highways

1900 Kanawha Boulevard East • Building Five • Room 110 Charleston, West Virginia 25305-0430 • (304) 558-3505

August 19, 2020

Byrd E. White, III Secretary of Transportation/ Commissioner of Highways

> Jimmy Wriston, P. E. Deputy Secretary/ Deputy Commissioner

James A. Martin, Chief Office of Oil and Gas Department of Environmental Protection 601 57th Street, SE Charleston, WV 25304

Subject: DOH Permit for the Phoenix Pad, Monongalia County Phoenix 10H Well Site

Dear Mr. Martin,

This well site will be accessed from a DOH permit #04-2020-0564 which has been issued to Northeast Natural Energy for access to the State Road for a well site located off Monongalia County Route 15/2 SLS MP 0.058.

This operator is in compliance with §22-6A-20 of the WV Code. Operator has signed a STATEWIDE OIL AND GAS ROAD MAINTENANCE BONDING AGREEMENT and provided the required Bond. This operator is currently in compliance with the DOH OIL AND GAS POLICY dated October 1, 2018.

Very Truly Yours,

Gary K. Clayton, P.E.

Regional Maintenance Engineer Central Office O&G Coordinator

acy K. Clayton

Cc: Hollie Medley

Northeast Natural Energy

CH, OM, D-4

File

RECEIVED Office of Oil and Gas

SEP 2 2 2021

WV Department of Environmental Protection

10/29/2021

Planned Additives To Be Used In Fracturing Stimulations

Trade Name	Purpose	Ingredients	Cemical Abstract Service Numner (CAS#)
Water	Carrier	Water	7732-18-5
HCI, 10.1-15%	Acidizing	Hydrochloric Acid Water	7647-01-0 7732-18-5
Alpha 1427	Biocide	Alkyl Dimethyl Benzyl Ammonium Chloride (C12-16) Ethanol Glutaraldehyde Quaternary Ammonium Chloride Water	68424-85-1 64-17-5 111-30-8 7173-51-5 7732-18-5
Enzyme G-NE	Breaker	Hemicellulase Enzyme Concentrate Water	9025-56-3 7732-18-5
Cl-14	Corrosion Inhibitor	Fatty Acids Methanol Olefin Polyozyalkylenes Propargyl Alcohol	NA 67-56-1 NA NA 107-19-7
GW-3LDF	Gelling Agent	Guar Gum Petroleum Distillate Blend	9000-30-0 CBI
FRW-18	Friction Reducer	Hydrotreated Light Distillate	64742-47-8
Ferrotrol 300L	Iron Crontrol	Citric Acid	77-92-9
Sand, White, 40/70	Proppant	Cystalline Silica (Quartz)	14808-60-7
Sand, White, 100 mesh	Proppant	Cystalline Silica (Quartz)	14808-60-7
Scaletrol 720	Scale Inhibitor	Diethylene Glycol	111-46-6

PHOENIX WELL PAD BATTELLE DISTRICT, MONONGALIA COUNTY, WV AUGUST 2020



TWO WORKING DAYS PRIOR TO EXCAVATION, THE CONTRACTOR MUST CONTACT THE WV ONE CALL SYSTEM, INC., 1-800-245-4848 (WV ONE CALL TICKET #2015627602)

OWNER



707 VIRGINIA STREET SUITE 1200

CHARLESTON, WV 25301

APPROVED WVDEP OOG 7/2/1 9/9/2020

SHEET INDEX 1. TITLE SHEET

2-3. EVACUATION ROUTE/PREVAILING WIND 4. E&S CONTROL LAYOUT OVERVIEW 5-11, E&S CONTROL LAYOUT 12, E&S CONTROL AND SITE PLAN OVERVIEW 13-19. E&S CONTROL AND SITE PLAN 20. WELL PAD AND AST PAD CROSS-SECTIONS 20A, EXCESS MATERIAL STOCKPILE AREA CROSS-SECTIONS 21, UNDER DRAIN PROFILES

22-23. ACCESS ROAD AND AST ACCESS ROAD 24-31. ACCESS ROAD CROSS-SECTIONS

31A, AST ACCESS ROAD CROSS-SECTIONS 32-35. DETAILS 36. RECLAMATION PLAN OVERVIEW 37-43. RECLAMATION PLAN

TOTAL LIMITS OF DISTURBANCE: 72.79 AC. ACCESS ROAD DISTURBANCE AREA: 31.86 AC. WELL PAD DISTURBANCE AREA: 31.65 AC. AST PAD AND ACCESS ROAD DISTURBANCE AREA: 9.28 AC.

PLANS PREPARED BY:

BOORD BENCHEK & ASSOCIATES, INC. ENGINEERING, SURVEYING, CONSTRUCTION AND MINING SERVICES SOUTHPOINTE, PA 15317 PHONE: 724-746-1055



ANDREW BENCHEK P.E.

PROPERTY PROJECT BOUNDARY ACREAGE

IDHN L & HILDA DONALDSON (TAX MAP AND PARCEL 1-24-12): 3.59 AC. MARY C. WALLS (TAX MAP AND PARCEL 1-74-15): 11.07 AC.
REVIN D. & MAPLA J. AMMONS [TAX MAP AND PARCEL 1-74-20]: 8.34 AC. ELPABETH ANN WILSON & RANDY LEE DURR (TAK MAP AND PARCEL 1-24-16): 5.82 AC. CHARLES WENDELL MOORE (TAX MAP AND PARCEL 1-24-19.1): 10.75 AC. FRANKLIN M. CHISLER (TAX MAP AND PARCEL 1-17-14-1): 30.25 AC. PHOENIX ENERGY RESOURCES LLC: 2.89 AC.



GREEN BRIER

LOGAN

MCDOWELL

MEHCER

IN ACCORDANCE WITH WV 35 CSR 8 THE FOLLOWING EROSION & SEDIMENT CONTROL PLAN HAS BEEN DESIGNED IN ACCORDANCE WITH BEST MANAGEMENT PRACTICES ESTABLISHED BY THE CHIEF AND PROVIDED IN THE DEFICE'S EBOSION AND SEDIMENT CONTROL FIELD MANUAL, A GENERAL CONSTRUCTION SEQUENCE, DESCRIPTION OF STABILIZATION METHODS, AND DETAILS & SPECIFICATIONS FOR EROSION & SEDIMENT BEST MANAGEMENT PRACTICES HAVE BEEN INCLUDED IN THE PROVIDED DETAIL SHEETS

TITLE SHEET

PHOENIX WELL PAD BATTELLE DISTRICT, MONONGALIA COUNTY, WV

COORDINATES

CENTER OF WELL PAD (NAD 83) LAT: 39" 38' 29.00" LONG: 80" 16' 18.49" (NAD 27) LAT: 39" 38' 28.71" LONG: 80" 16" 19.22"

SITE ENTRANCE (NAD 83) LAT: 39" 38" D5.18" LONG: 80" 17' 12.01" (NAD 27) LAT: 39" 38" 04.89" LONG: 80° 17' 12.73"

SHEET

OF

43





