

west virginia department of environmental protection

Office of Oil and Gas 601 57th Street, S.E. Charleston, WV 25304 (304) 926-0450 fax: (304) 926-0452

Harold D. Ward, Cabinet Secretary www.dep.wv.gov

Friday, September 20, 2024 WELL WORK PERMIT Horizontal 6A / New Drill

NORTHEAST NATURAL ENERGY LLC 707 VIRGINIA STREET EAST STE 1200 CHARLESTON, WV 25301

Re: Permit approval for BUNNER 15H 47-061-01966-00-00

This well work permit is evidence of permission granted to perform the specified well work at the location described on the attached pages and located on the attached plat, subject to the provisions of Chapter 22 of the West Virginia Code of 1931, as amended, and all rules and regulations promulgated thereunder, and to any additional specific conditions and provisions outlined in the pages attached hereto. Notification shall be given by the operator to the Oil and Gas Inspector at least 24 hours prior to the construction of roads, locations, and/or pits for any permitted work. In addition, the well operator shall notify the same inspector 24 hours before any actual well work is commenced and prior to running and cementing casing. Spills or emergency discharges must be promptly reported by the operator to 1-800-642-3074 and to the Oil and Gas Inspector.

Please be advised that form WR-35, Well Operators Report of Well Work is to be submitted to this office within 90 days of completion of permitted well work, as should form WR-34 Discharge Monitoring Report within 30 days of discharge of pits, if applicable. Failure to abide by all statutory and regulatory provisions governing all duties and operations hereunder may result in suspension or revocation of this permit and, in addition, may result in civil and/or criminal penalties being imposed upon the operators.

Per 35 CSR 4-5.2.g this permit will expire in two (2) years from the issue date unless permitted well work is commenced. If there are any questions, please feel free to contact me at (304) 926-0450.

James A. Martin Chief

Operator's Well Number: BUNNER 15H Farm Name: PATRICIA A. BUNNER U.S. WELL NUMBER: 47-061-01966-00-00 Horizontal 6A New Drill Date Issued: 9/20/2024

Promoting a healthy environment.

PERMIT CONDITIONS

West Virginia Code § 22-6A-8(d) allows the Office of Oil and Gas to place specific conditions upon this permit. Permit conditions have the same effect as law. <u>Failure to adhere to the specified permit conditions may result in enforcement action.</u>

CONDITIONS

- 1. This proposed activity may require permit coverage from the United States Army Corps of Engineers (USACE). Through this permit, you are hereby being advised to consult with USACE regarding this proposed activity.
- 2. If the operator encounters an unanticipated void, or an anticipated void at an unanticipated depth, the operator shall notify the inspector within 24 hours. Modifications to the casing program may be necessary to comply with W. Va. Code § 22-6A-5a (12), which requires drilling to a minimum depth of thirty feet below the bottom of the void, and installing a minimum of twenty (20) feet of casing. Under no circumstance should the operator drill more than one hundred (100) feet below the bottom of the void or install less than twenty (20) feet of casing below the bottom of the void.
- 3. When compacting fills, each lift before compaction shall not be more than 12 inches in height, and the moisture content of the fill material shall be within limits as determined by the Standard Proctor Density test of the actual soils used in specific engineered fill, ASTM D698, Standard Test Method for Laboratory Compaction Characteristics of Soil Using Standard Effort, to achieve 95 % compaction of the optimum density. Each lift shall be tested for compaction, with a minimum of two tests per lift per acre of fill. All test results shall be maintained on site and available for review.
- 4. Operator shall install signage per § 22-6A-8g (6) (B) at all source water locations included in their approved water management plan within 24 hours of water management plan activation.
- 5. Oil and gas water supply wells will be registered with the Office of Oil and Gas and all such wells will be constructed and plugged in accordance with the standards of the Bureau for Public Health set forth in its Legislative rule entitled *Water Well Regulations*, 64 C.S.R. 19. Operator is to contact the Bureau of Public Health regarding permit requirements. In lieu of plugging, the operator may transfer the well to the surface owner upon agreement of the parties. All drinking water wells within fifteen hundred feet of the water supply well shall be flow tested by the operator upon request of the drinking well owner prior to operating the water supply well.
- 6. Pursuant to the requirements pertaining to the sampling of domestic water supply wells/springs the operator shall, no later than thirty (30) days after receipt of analytical data provide a written copy to the Chief and any of the users who may have requested such analyses.
- 7. Notification shall be given by the operator to the Oil and Gas Inspector at least 24 hours prior to the construction of roads, locations and/or pits for any permitted work. In addition, the well operator shall notify the same inspector 24 hours before any actual well work is commenced and prior to running and cementing casing. Also, 24 hours prior to the initiation of the completion process the operator shall notify the Chief or his designee.
- 8. During the completion process the operator shall monitor annular pressures and report any anomaly noticed to the chief or his designee immediately.
- 9. If any explosion or other accident causing loss of life or serious personal injury occurs in or about a well or well work on a well, the well operator or its contractor shall give notice, stating the particulars of the explosion or accident, to the oil and gas inspector and the Chief, within 24 hours of said accident.
- 10. During the casing and cementing process, in the event cement does not return to the surface, the oil and gas inspector shall be notified within 24 hours.
- 11. The operator shall provide to the Office of Oil and Gas the dates of each of the following within 30 days of their occurrence: completion of construction of the well pad, commencement of drilling, cessation of drilling, completion of any other permitted well work, and completion of the well. Such notice shall be provided by sending an email to DEPOOGNotify@wv.gov.



47.06101966 API NO. 47-061 OPERATOR WELL NO. 15H

1

Well Pad Name: Bunner

STATE OF WEST VIRGINIA DEPARTMENT OF ENVIRONMENTAL PROTECTION, OFFICE OF OIL AND GAS WELL WORK PERMIT APPLICATION

1) Well Operator: Northeast	Natural Energy	494498281	Monongalia Clay	,
2) Operator's Well Number: 15	5Н /	Operator ID Well Pac	County Dist Name: Bunner	rict Quadrangle
3) Farm Name/Surface Owner:		/	d Access: Upper Da	ays Run Rd
 4) Elevation, current ground: 5) Well Type (a) Gas X 	NA El		post-construction: 1 erground Storage	308'
	allow X	Deep		
6) Existing Pad: Yes or No <u>Nc</u>				
7) Proposed Target Formation(s Marcellus, 8,027' (GL), 104', 4		ipated Thickness a	nd Expected Pressur	e(s):
8) Proposed Total Vertical Dep				
9) Formation at Total Vertical I	Depth: Marcellus	5		
10) Proposed Total Measured D	Depth: 25,785'	/		
11) Proposed Horizontal Leg L	ength: 16,116'	/		
12) Approximate Fresh Water S	Strata Depths:	1,150'		
13) Method to Determine Fresh14) Approximate Saltwater Dep		Drillers Log from (Offset Wells Bunn	er 6H (4706101869)
15) Approximate Coal Seam De	epths: 865'			
16) Approximate Depth to Poss	ible Void (coal mi	ine, karst, other): <u>r</u>	none	
17) Does Proposed well location directly overlying or adjacent to		ms Yes	NoX	
(a) If Yes, provide Mine Info:	Name:			RECEIVED
	Depth:			Office of Oil and Gas
	Seam:			AUG 19 2024
	Owner:	Berner Berner		WV Department of Environmental Protection
		/		
	Knitowski, Inspector	ly signed by Knitowski, tor 2024.07.30 15 -04'00'		Page 1 of 3 09/20/2024

WW-6B (04/15)

OPERATOR WELL NO. 15H Well Pad Name: Bunner

18)

CASING AND TUBING PROGRAM

TYPE	Size (in)	<u>New</u> <u>or</u> <u>Used</u>	Grade	<u>Weight per ft.</u> (lb/ft)	<u>FOOTAGE: For</u> <u>Drilling (ft)</u>	INTERVALS: Left in Well (ft)	CEMENT: Fill-up (Cu. Ft.)/CTS
Conductor	24	New	NA	94.7	100'	100' 🦯	113/GTS
Fresh Water	13-3/8	New	J-55	54.5	1,290'	1,260' 🦯	CTS /
Coal							
Intermediate	9-5/8	New	J-55	36	2,570'	2,540' /	CTS
Production	5-1/2	New	P-110	20	25,785'	25,755'	6,213
Tubing	2-7/8	New	P-110	6.5	NA	8000	NA
Liners							



Digitally signed by Gayne Knitowski, Inspector Date: 2024.07.30 09:08:45 -04'00'

ТҮРЕ	Size (in)	<u>Wellbore</u> <u>Diameter (in)</u>	<u>Wall</u> <u>Thickness</u> <u>(in)</u>	Burst Pressure (psi)	Anticipated Max. Internal Pressure (psi)	<u>Cement</u> <u>Type</u>	<u>Cement</u> <u>Yield</u> (cu. ft./k)
Conductor	24	28	0.375	NA	NA	Type 1	/ 1.18
Fresh Water	13-3/8	17-1/2	0.380	2730	500	Class A or L	1.19
Coal							
Intermediate	9-5/8	12-3/8	0.395	3520	2800	Class A or L	1.19
Production	5-1/2	8-3/4 & 8-1/2	0.361	14,360	11,500 (frac)	50:50 POZ	1.07
Tubing	2-7/8	NA	0.217	13,870	NA	NA	NA
Liners							

PACKERS

Kind:	NA	
Sizes:		RECEIVED Office of Oil and Gas
Depths Set:		AUG 19 2024
CONG IN		MA/Der I

WV Department of Environmental Protection



WW-6B (10/14)

OPERATOR WELL NO. 15H Well Pad Name: Bunner

19) Describe proposed well work, including the drilling and plugging back of any pilot hole:

Utilize auger rig to set cellar & conductor. The conductor will be grouted with cement to surface. Mobilize top hole drilling rig. Drill surface section on air. Run surface (freshwater & coal string) casing to desired depth. The surface section will not penetrate sea level. Surface casing will be cemented to surface. Drill intermediate section on air. Run intermediate casing to desired depth. Intermediate casing will be cemented to surface. Drill on air the production section to the start of the curve (KOP). The well will be loaded with synthetic oil base drilling mud (SOBM). Demobilize top hole rig. Mobilize horizontal drilling rig. Finish drilling the production section utilizing MWD surveys and geosteering practices to maintain the wellbore in the Marcellus shale and prevent anti-collision. Production casing will be ran to TD and cement top will be inside the intermediate casing.

20) Describe fracturing/stimulating methods in detail, including anticipated max pressure and max rate:

A cement bond log will determine the top of production casing cement. The production casing will be pressure tested. The hydraulic fracturing equipment will then open the toe sleeves and begin pumping the first stage. The plug-and-perf method will be used for the remaining stages. The max anticipated pressure during frac is 11,500psi and a max rate of 90bpm. After frac, the drillout rig will drill all plugs out of the well. Land production tubing at desired depth. Then flowback well until ready to turn in line to production facilities.

21) Total Area to be disturbed, including roads, stockpile area, pits, etc., (acres): 16.36 (built)

22) Area to be disturbed for well pad only, less access road (acres): 6.79

23) Describe centralizer placement for each casing string:

Surface: shoe track & every 3rd joint to surface Intermediate: shoe track & every 3rd joint to surface Production: Rigid bow centralizers at shoe track & every other joint in the lateral to KOP. Bow springs from KOP to surface every third joint.

24) Describe all cement additives associated with each cement type:

Surface string cement will be a Type 1 + Max 3% bwoc Calcium Chloride Fresh Water blend. Intermediate string cement will be a Type 1 Cement + Max 3% bwoc Calcium Chloride + Fresh Water. Production string cement will be (50:50) Poz (Fly Ash):Type I Cement with a gas migration additive.

25) Proposed borehole conditioning procedures:

Surface & intermediate on air will utilize high volumetric flow rates of air to ensure the wellbore is clean prior to TOH.

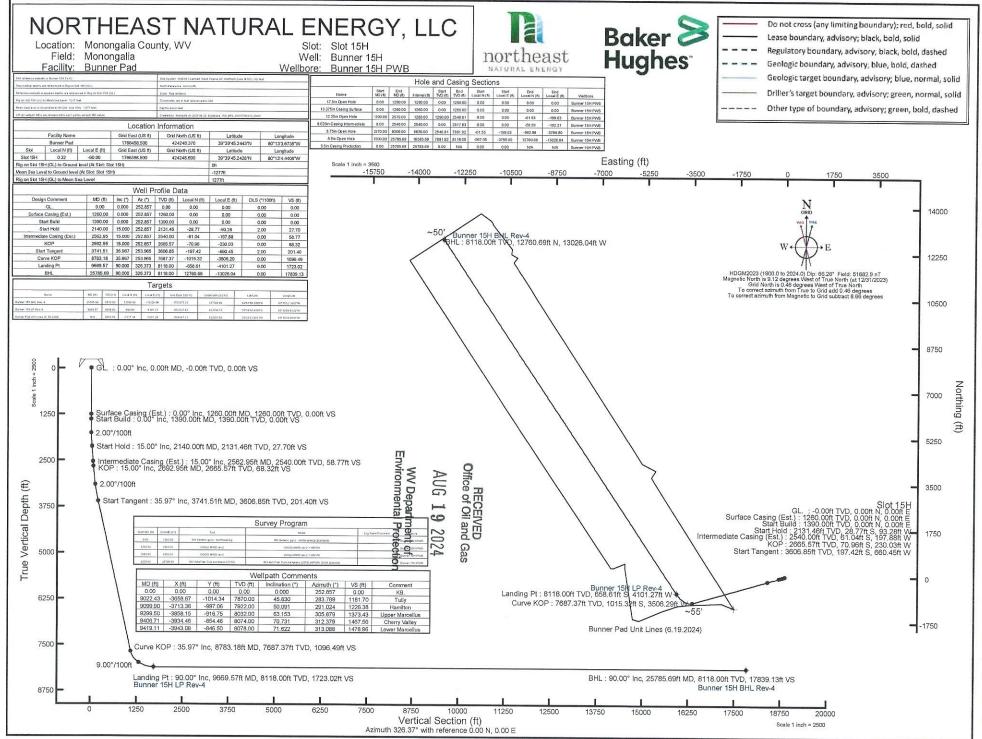
Production section will utilize synthetic oil based drilling mud to properly clean the wellbore. At TD, pump rate and rotation will be maximized and tripping will not begin until shakers flow clean. Production casing will be circulated prior to cementing to ensure a prepared wellbore for cement.

Office of Oil and Gas

*Note: Attach additional sheets as needed.

AUG 19 2024

WV Department of Page 3 of 3 Environmental Protection 09/20/2024



OD

WW	/-9
(4/1	6)

(4/16) API Number 47 Operator's Well No. Bunner 15H STATE OF WEST VIRGINIA DEPARTMENT OF ENVIRONMENTAL PROTECTION OFFICE OF OIL AND GAS
FLUIDS/ CUTTINGS DISPOSAL & RECLAMATION PLAN
Operator Name_Northeast Natural Energy LLC OP Code 494498281
Watershed (HUC 10) Dunkard Creek Quadrangle Blacksville
Do you anticipate using more than 5,000 bbls of water to complete the proposed well work? Yes No No Will a pit be used? Yes No Vo
If so, please describe anticipated pit waste:NA
Will a synthetic liner be used in the pit? Yes No If so, what ml.? NA
Proposed Disposal Method For Treated Pit Wastes:
Land Application Underground Injection (UIC Permit Number) Reuse (at API Number
Will closed loop system be used? If so, describe:Yes, Please See Attachment "A"
Drilling medium anticipated for this well (vertical and horizontal)? Air, freshwater, oil based, etc
-If oil based, what type? Synthetic, petroleum, etc. Synthetic Oil Based Mud
Additives to be used in drilling medium? Organophilic Clay Viscosifiers, Lime, Unsaturated Fatty Acids, CaCl, Barite, Emulsifiers, Mica LCM, Water Loss Agents
Drill cuttings disposal method? Leave in pit, landfill, removed offsite, etcRemoved Offsite - Please See Attachment "A"
-If left in pit and plan to solidify what medium will be used? (cement, lime, sawdust)
-Landfill or offsite name/permit number?Please See Attachment "A"

Permittee shall provide written notice to the Office of Oil and Gas of any load of drill cuttings or associated waste rejected at any West Virginia solid waste facility. The notice shall be provided within 24 hours of rejection and the permittee shall also disclose where it was properly disposed.

I certify that I understand and agree to the terms and conditions of the GENERAL WATER POLLUTION PERMIT issued on August 1, 2005, by the Office of Oil and Gas of the West Virginia Department of Environmental Protection. I understand that the provisions of the permit are enforceable by law. Violations of any term or condition of the general permit and/or other applicable law or regulation can lead to enforcement action.

I certify under penalty of law that I have personally examined and am familiar with the information submitted on this application form and all attachments thereto and that, based on my inquiry of those individuals immediately responsible for obtaining the information, I believe that the information is true, accurate, and complete. I am aware that there are significant penalties for submitting false information, including the possibility of fine or imprisonment. RECEIVED

Company Official Signature 4000 mecs	Office of Oil and Gas
Company Official (Typed Name) Hollie Medley	AUG 19 2024
Company Official Title_ Regulatory Manager	WV Department of

Environmental Protection

Subscribed and sworn before me this 22nd day of July, 2024 Knoth Brooks My commission expires Aug 10, 2028	, 20 _ Notary Public	OFFICIAL SEAL NOTARY PUBLIC STATE OF WEST VIRGINIA Kristen Brooks Northeast Natural Energy LLC 48 Donley St. Suite 601 Morgantown, WV 26501 My Commission Expires Aug. 10, 20
O		09/20/2024

Form	WW-9

	Operator's Well No.	Bunner 15H		
Northeast Natural Energy LLC				
Proposed Revegetation Treatment: Acres Disturbed17.1	Prevegetation pH5-7			
Lime Tons/acre or to correct to	o pH _7			
Fertilizer type _19-19-19				
Fertilizer amount 300	lbs/acre			
Mulch To	ons/acre			
	Seed Mixtures			
Temporary	Permanent			
Seed Type lbs/acre	Seed Type	lbs/acre		
Orchard Grass 46	Orchard Grass	46		
Red Clover8Red Clover8				
Tetraploi Perennial Rye 16	Tetraploid Perennial Rye	16		
Timothy 15 Annual Rye 15 Timothy 15 Annual Rye 15				

Attach:

Maps(s) of road, location, pit and proposed area for land application (unless engineered plans including this info have been provided). If water from the pit will be land applied, include dimensions ($L \times W \times D$) of the pit, and dimensions ($L \times W$), and area in acreage, of the land application area.

Photocopied section of involved 7.5' topographic sheet.

Plan Approved	Gayne Knitowski Inspector		/			
Comments:						
•						
						······································
						RECEIVED Office of Oil and Gas
				e gellem Hitt - 11 H		AUG 19 2024
Title:Insp	pector			Date:	7-30-2024	WV Department of Environmental Protection
Field Reviewe	d? (X) Yes	() No		



Bunner Site Safety Plan

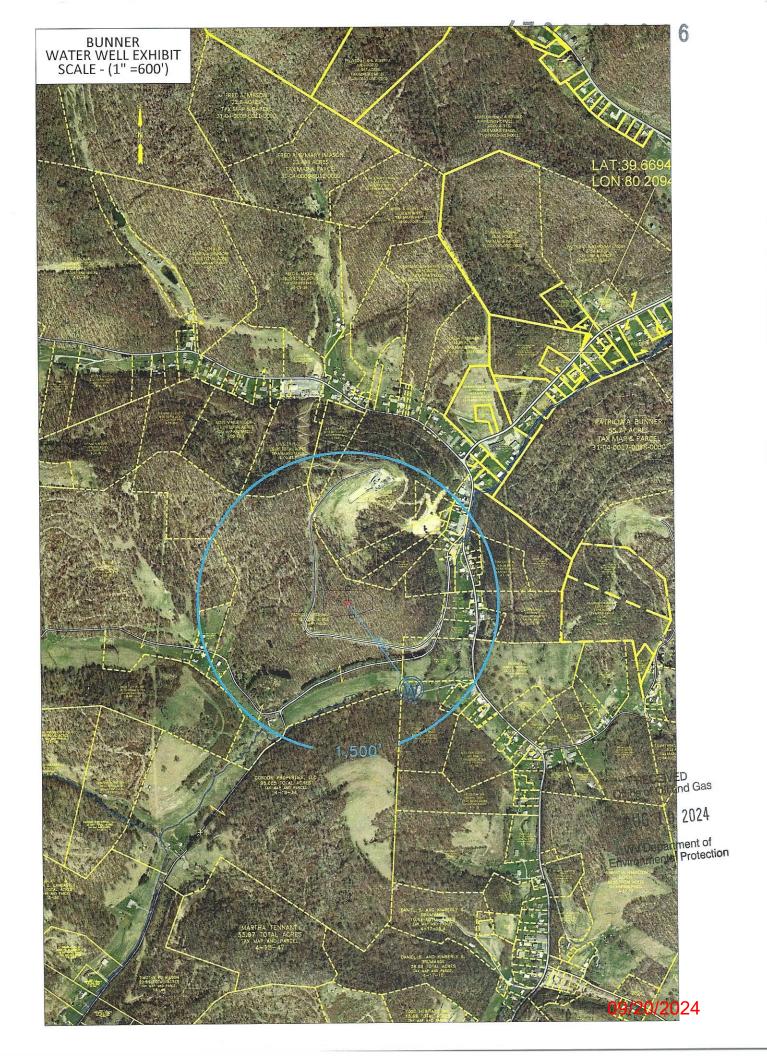
2024

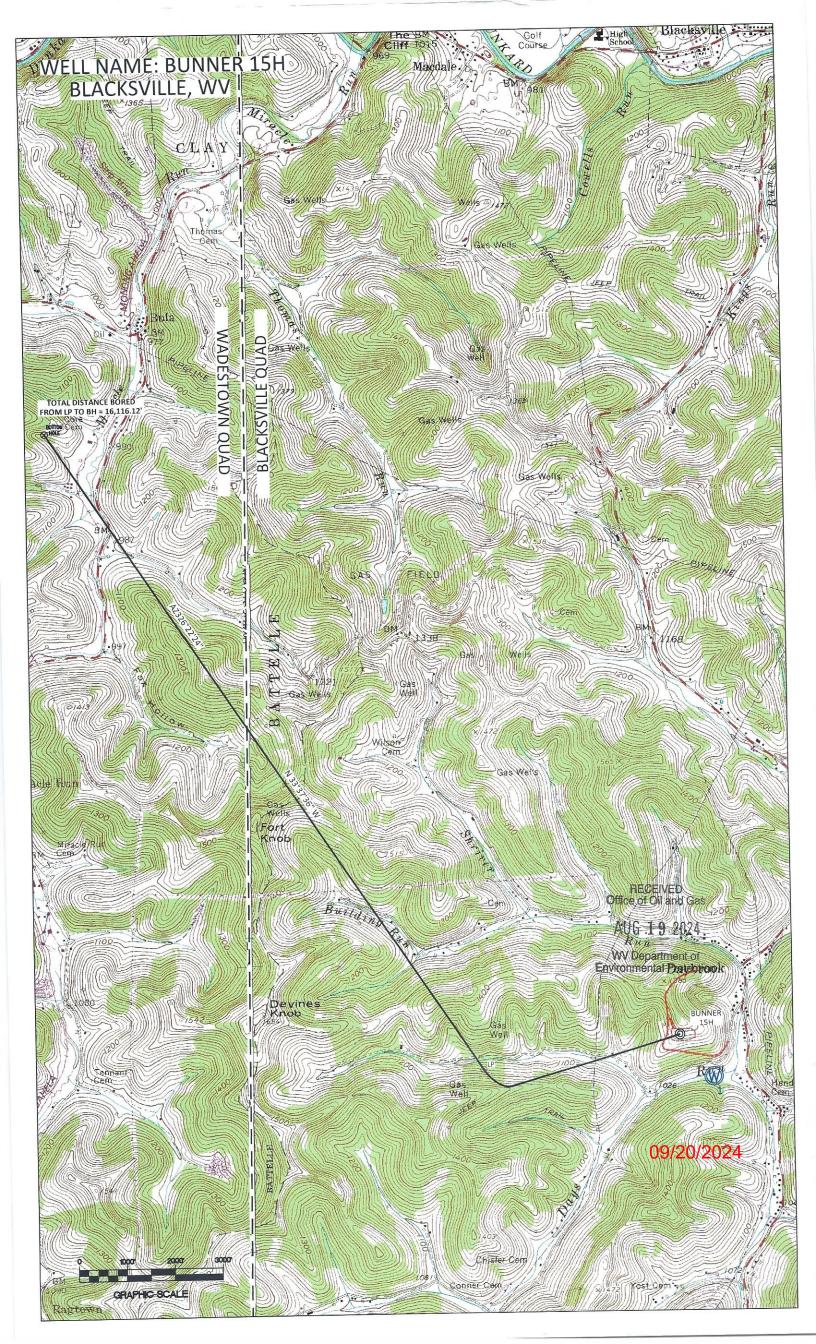
Gayne Knitowski, Digitally signed by Gayne Knitowski, Inspector Inspector Date: 2024.07.30 09:13:54 -04'00'


> RECEIVED Office of Oil and Gas

AUG 19 2024

WV Department of Environmental Protection







	PROPERTY OWNER INDEX
1-7-55	BRUCE & KAREN W HAUGHT
1-7-55.1	PENNSYLVANIA LINES LLC
1-7-55.5	DAVID R & CRYSTAL J SPEARS
1-7-56.1	RICHARD E SHRIVER
1-7-56.2	PENNSYLVANIA LINES LLC
1-14-30	FOX JOHN TRUST FOR BONNIE HUMBERTSON
1-15-1.3	WAYNE & SHEILA BLATT
1-15-1.4	GARY ROBBINS
1-15-2.1	GARY E ROBBINS
1-15-3	SHUMAN INC
1-15-4	STANDARD LAND CO LLC & ARKANSAS ENERGY PARTNERS LLC
1 15 0	ERP FEDERAL MINING COMPLEX LLC
1-15-6	IEFFREY & JODIE SHRIVER
4-9-19.1	JEFFREY & JODIE SHRIVER
4-9-19.2	EVERETT D WILSON, DOTTIE REESMAN & CINDY DONALDSON
4-9-23	HAMPTON D COTTRELL
	RICHARD & SANDY FRANCIS
4-9-27 4-9-27.1	RICHARD & SANDY FRANCIS
	BRADFORD A WILSON; CATHY DEMASI; TERRY MATTERN
4-9-28	PAULA & MATTHEW MCCLAIN
4-9-29	EDWARD BAEZ JR
4-9-29.1	MICHAEL RANDOLF AMMONS (LIFE TREVOR
4-9-29.2	RANDOLPH AMMONS & KAYLA CAROLINE HAYES)
4-9-29.3	JESSE A AMMONS (LIFE-VIOLET)
4-18-18	PRUDENCE G BERRY TERESA TENNANT
4-18-18.1	GILBERT DONALD BERRY
4-18-19	CHARLES R MAYS
4-18-20	JERRY WILSON; JUDITH WILSON JEFREY; WILSON
4-18-20	JANICE K WILSON; JAMES L WILSON, ET AL
4-18-22	MARK MYERS
4-18-23	CARMEL G BROOKOVER JR
4-18-24	DONNA JO & WEBSTER M VARNER
4-18-27	DONNA JO & WEBSTER M VARNER
4-18-29	GILBERT DONALD BERRY (LIFE-ROBERT E BERRY SR)
4-18-29.1	BILLY VON DEVINE
4-18-30	PRUDENCE G BERRY
4-18-32	PATRICIA A BUNNER

	LEASE INDEX		
Α	WV-061-004154-001	Ν	WV-061-005811-017
В	WV-061-005378-013	0	WV-061-005792-009
С	WV-061-005966-001	Р	WV-061-006209-001
D	WV-061-005639-001	Q	WV-061-000209-001-ACT
E	WV-061-005917-001	R	WV-061-005893-001
F	WV-061-005890-001	S	WV-061-006061-002
G	WV-061-005935-006	Т	WV-061-505825-001
Н	WV-061-006254-004	U	WV-061-505825-001
1	WV-061-005931-001	V	WV-061-505825-001
J	WV-061-005403-015	W	WV-061-004400-001
К	WV-061-005826-001	Х	WV-061-005844-001
L	WV-061-006359-002		
M	WV-061-006362-013		

FILE #:NEE14	DATE: JULY 18, 2024
DRAWING #:4049	OPERATOR'S WELL #: BUNNER 15H
SCALE:N/A	API WELL #: 47 61 61 PERMIT

WW-6A1 (5/13)

Operator's Well No. Bunner 15H

INFORMATION SUPPLIED UNDER WEST VIRGINIA CODE Chapter 22, Article 6A, Section 5(a)(5) IN LIEU OF FILING LEASE(S) AND OTHER CONTINUING CONTRACT(S)

Under the oath required to make the verification on page 1 of this Notice and Application, I depose and say that I am the person who signed the Notice and Application for the Applicant, and that -

- (1) the tract of land is the same tract described in this Application, partly or wholly depicted in the accompanying plat, and described in the Construction and Reclamation Plan;
- (2) the parties and recordation data (if recorded) for lease(s) or other continuing contract(s) by which the Applicant claims the right to extract, produce or market the oil or gas are as follows:

Lease Name or Royalty Book/Page Grantee, Lessee, etc. Grantor, Lessor, etc. Number

See attached

Acknowledgement of Possible Permitting/Approval In Addition to the Office of Oil and Gas

The permit applicant for the proposed well work addressed in this application hereby acknowledges the possibility of the need for permits and/or approvals from local, state, or federal entities in addition to the DEP, Office of Oil and Gas, including but not limited to the following:

- WV Division of Water and Waste Management .
- WV Division of Natural Resources WV Division of Highways .
- U.S. Army Corps of Engineers •
- U.S. Fish and Wildlife Service .
- County Floodplain Coordinator

AUG 19 2024

RECEIVED Office of Oil and Gas

WV Department of

The applicant further acknowledges that any Office of Oil and Gas permit in no way overrides, replaces, or nullifies the need for other permits/approvals that may be necessary and further affirms that all needed permits/approvals should be acquired from the appropriate authority before the affected activity is initiated.

Well Operator:	Northeast Natural Energy	
By:	Hollie Medley Ali med	X
Its:	Regulatory Manager)

Page 1 of 5

WW-6A1 Operators Well No. Bunner NORTHWEST 15H

Tract	Lease Number	Grantor, Lessor, etc.	Grantee, Lessee, etc.	Royalty	Book	Page
	WV-061-004154-001	Patricia Bunner	Northeast Natural Energy, LLC	12.5% or Greater	1563	435
AB	WV-061-005378-013	Darby Lynn McDonald	Northeast Natural Energy, LLC	12.5% or Greater	1688	581
В	WV-061-005378-002	Eleanor K. Kosienski	Northeast Natural Energy, LLC	12.5% or Greater	1638	666
В	WV-061-005361-001	Gary W. Spragg	Northeast Natural Energy, LLC	12.5% or Greater	1637	60
В	WV-061-005361-013	John T. Stanley	Northeast Natural Energy, LLC	12.5% or Greater	1660	358
B	WV-061-005378-006	Lois Evelyn Holder	Northeast Natural Energy, LLC	12.5% or Greater	1666	143
B	WV-061-005361-014	Lois Smith	Northeast Natural Energy, LLC	12.5% or Greater	1662	743
B	WV-061-005361-012	Martha Wilcox	Northeast Natural Energy, LLC	12.5% or Greater	1647	816
B	WV-061-005378-011	Micah Riggenbach	Northeast Natural Energy, LLC	12.5% or Greater	1673	297
B	WV-061-005378-012	Patricia Ann Virgili	Northeast Natural Energy, LLC	12.5% or Greater	1679	290
B	WV-061-005378-004	Paul Stebelton,	Northeast Natural Energy, LLC	12.5% or Greater	1664	727
B	WV-061-005361-016	Prudence G. Berry	Northeast Natural Energy, LLC	12.5% or Greater	1725	737
B	WV-061-005378-010	Rachel Asbury	Northeast Natural Energy, LLC	12.5% or Greater	1673	295
B	WV-061-005378-008	Rebekah Stebelton	Northeast Natural Energy, LLC	12.5% or Greater	1666	147
B	WV-061-005378-007	Sarah Brandt	Northeast Natural Energy, LLC	12.5% or Greater	1666	145
B	WV-061-005378-009	Shelba Stebelton Roach	Northeast Natural Energy, LLC	12.5% or Greater	1666	149
В	WV-061-005378-003	Shirley Ann Blalock	Northeast Natural Energy, LLC	12.5% or Greater	1664	725
В	WV-061-005378-005	Terry Spivey	Northeast Natural Energy, LLC	12.5% or Greater	1666	141
C	WV-061-005966-001	Shelba Jean Roach	Northeast Natural Energy, LLC	12.5% or Greater	1779	117
D	WV-061-005639-001	Billy Von Devine	Northeast Natural Energy, LLC	12.5% or Greater	1697	764
E	WV-061-005917-001	Billy Von Devine	Northeast Natural Energy, LLC	12.5% or Greater	1781	541
F	WV-061-005890-001	Ridgetop Appalachia LLC	Northeast Natural Energy, LLC	12.5% or Greater	1775	558
F	WV-061-005826-001	Equinor USA Onshore Properties Inc	Northeast Natural Energy, LLC	12.5% or Greater	1761	150
G	WV-061-005935-006	Stephen A. Tennant	Northeast Natural Energy, LLC	12.5% or Greater	1793	402
Н	WV-061-006254-004	Glibert Donald Berry	EQT Production Company	12.5% or Greater	1508	669
/	WV 001 000201 001	EQT Production Company	Northeast Natural Energy, LLC	Assignment Book	161	198
	WV-061-005931-001	Prudence Gail Berry	Northeast Natural Energy, LLC	12.5% or Greater	1775	496
	WV-061-005403-0	Richard N. Wilson	Northeast Natural Energy, LLC	12.5% or Greater	1795	329
	WV-061-005403-025		Northeast Natural Energy, LLC	12.5% or Greater	1805	125
J	WV-061-005403-0	Amelia Ellen Wilson	Northeast Natural Energy, LLC	12.5% or Greater	1794	620
J	WV-061-005403-0	Allen K. Moore	Northeast Natural Energy, LLC	12.5% or Greater	1794	618
J	WV-061-005403-0	Ken R. Moore	Northeast Natural Energy, LLC	12.5% or Greater	1795	327
J	WV-061-005403-0170	Contraction in the second seco	Northeast Natural Energy, LLC	12.5% or Greater	1795	325
	WV-061-005403-099	\sim Ω Cathy Demasi	Northeast Natural Energy, LLC	12.5% or Greater	1637	145
J	WV-061-005403-070	Terry Mattern	Northeast Natural Energy, LLC	12.5% or Greater	1797	336
	WV-061-005403-018	Bradford A. Wilson	Northeast Natural Energy, LLC	12.5% or Greater	1797	35
	WV-061-005403-023	Bonnie Sue Morris	Northeast Natural Energy, LLC	12.5% or Greater	1979	37
J	WV-061-005403-021	Kathleen Wilson	Northeast Natural Energy, LLC	12.5% or Greater	1795	65
	WV-061-005403-002	Freddie W. Tennant	Northeast Natural Energy, LLC	12.5% or Greater	1641	807
K	WV-061-005826-001	Equinor USA Onshore Properties Inc.	Northeast Natural Energy, LLC	12.5% or Greater	1761	150
K	WV-061-005890-001	Ridgetop Appalachia LLC	Northeast Natural Energy, LLC	12.5% or Greater	1775	534
	WV-061-006359-002	Steven W. Tuttle	Northeast Natural Energy, LLC	12.5% or Greater	1825	317

Tract	Lease Number	Grantor, Lessor, etc.	Grantee, Lessee, etc.	Royalty	Book	Page
L	WV-061-006363-002	Susan M. Ash	Northeast Natural Energy, LLC	12.5% or Greater	1812	362
L	WV-061-006363-003	Beverly Boyce	Northeast Natural Energy, LLC	12.5% or Greater	1812	364
M	WV-061-006362-013	Judith J. Radcliff	Northeast Natural Energy, LLC	12.5% or Greater	1812	322
M	WV-061-006362-014	Dollie Sumpter	Northeast Natural Energy, LLC	12.5% or Greater	1812	324
M	WV-061-006362-016	Mary Masters	Northeast Natural Energy, LLC	12.5% or Greater	1812	348
М	WV-061-006362-012	Bonnie Curtis	Northeast Natural Energy, LLC	12.5% or Greater	1812	348
М	WV-061-006362-017	Robert Lee Lloyd	Northeast Natural Energy, LLC	12.5% or Greater	1812	350
М	WV-061-006362-015	John Michael Lloyd	Northeast Natural Energy, LLC	12.5% or Greater	1812	326
М	WV-061-006362-020	Mark Bradley Tennant	Northeast Natural Energy, LLC	12.5% or Greater	1812	359
М	WV-061-006359-002	Steven W. Tuttle	Northeast Natural Energy, LLC	12.5% or Greater	1825	317
M	WV-061-006362-004	Cheryl Diane Gregerson	Northeast Natural Energy, LLC	12.5% or Greater	1812	318
M	WV-061-006362-019	Sharon Lynn Margevicius	Northeast Natural Energy, LLC	12.5% or Greater	1812	352
M	WV-061-006362-001	Peggy Bultema	Northeast Natural Energy, LLC	12.5% or Greater	1809	845
M	WV-061-006362-011	Kristin VanSolkema	Northeast Natural Energy, LLC	12.5% or Greater	1810	691
M	WV-061-006362-002	Tammy J. Freedman	Northeast Natural Energy, LLC	12.5% or Greater	1810	675
М	WV-061-006363-002	Susan M. Ash	Northeast Natural Energy, LLC	12.5% or Greater	1812	362
М	WV-061-006363-003	Beverly Boyce	Northeast Natural Energy, LLC	12.5% or Greater	1812	364
M	WV-061-006362-007	Janet Villarreal	Northeast Natural Energy, LLC	12.5% or Greater	1810	687
M	WV-061-006362-009	Chester A. Shuman Jr.	Northeast Natural Energy, LLC	12.5% or Greater	1810	705
M	WV-061-006362-006	James W. Shuman	Northeast Natural Energy, LLC	12.5% or Greater	1810	700
М	WV-061-006362-005	David L. Shuman	Northeast Natural Energy, LLC	12.5% or Greater	1810	695
M	WV-061-006393-001	Barbara P. Palmer	Northeast Natural Energy, LLC	12.5% or Greater	1816	421
M	WV-061-006362-008	Sylvia J. Tuttle	Northeast Natural Energy, LLC	12.5% or Greater	1810	683
M	WV-061-006362-010	Barbara Moore Pettit	Northeast Natural Energy, LLC	12.5% or Greater	1810	679
N	WV-061-005811-017	Ridgetop Royalties LLC	Northeast Natural Energy, LLC	12.5% or Greater	1809	819
N	WV-061-005811-013	Judy L. Johnson-Ward	Northeast Natural Energy, LLC	12.5% or Greater	1805	163
N	WV-061-005811-015	Cassie Humphries	Northeast Natural Energy, LLC	12.5% or Greater	1806	360
N	WV-061-005811-016	Abby Beattie	Northeast Natural Energy, LLC	12.5% or Greater	1806	358
N	WV-061-006085-004	Pandora Sue Simmons	Northeast Natural Energy, LLC	12.5% or Greater	1795	190
N	WV-061-006085-005	Charlotte R. Hamilton	Northeast Natural Energy, LLC	12.5% or Greater	1797	81
N	WV-061-006085-003	Jennifer L. Wright	Northeast Natural Energy, LLC	12.5% or Greater	1795	279
N	WV-061-006085-001	Lance L. Wilson	Northeast Natural Energy, LLC	12.5% or Greater	1793	452
N	WV-061-006085-002	Robert Jeff Wilson	Northeast Natural Energy, LLC	12.5% or Greater	1795	281
N	WV-061-006101-001	P&P Fujimo LLC	Northeast Natural Energy, LLC	12.5% or Greater	1773	497
N	WV-061-005811-011	Janine L. Bradley	Northeast Natural Energy, LLC	12.5% or Greater	1795	188
N	WV-061-005992-003	Brian K. Wilson	Northeast Natural Energy, LLC	12.5% or Greater	1788	589
N	WV-061-005811-00 8 9	Gary L. Wilson	Northeast Natural Energy, LLC	12.5% or Greater	1788	573
~ N	WV-061-005811-0105	\leq Warren E. Barth	Northeast Natural Energy, LLC	12.5% or Greater	1795	186
N	WV-061-005811-01& →		Northeast Natural Energy, LLC	12.5% or Greater	1807	567
N	WV-061-005992-00	Christopher Wilson	Northeast Natural Energy, LLC	12.5% or Greater	1793	430
N	WV-061-005992-003	Steven Wilson	Northeast Natural Energy, LLC	12.5% or Greater	1789	332
N	WV-061-005992-001	Susan Rockwell	Northeast Natural Energy, LLC	12.5% or Greater	1785	190
N	WV-061-005992-010	LeeAnn Shumiloff	Northeast Natural Energy, LLC	12.5% or Greater	1793	456
N	WV-061-005811-019	Traci Jean Stewart Poffenberger	Northeast Natural Energy, LLC	12.5% or Greater	1809	821
N	WV-061-005992-005	Deken Wilson	Northeast Natural Energy, LLC	12.5% or Greater	1789	478

Tract	Lease Number	Grantor, Lessor, etc.	Grantee, Lessee, etc.	Royalty	Book	Page
N	WV-061-005992-006	Justin Wilson	Northeast Natural Energy, LLC	12.5% or Greater	1789	480
N	WV-061-005992-002	Marcia Lea Wllson Began	Northeast Natural Energy, LLC	12.5% or Greater	1785	192
N	WV-061-005811-012	Catherine Faye May	Northeast Natural Energy, LLC	12.5% or Greater	1789	656
N	WV-061-006097-001	Sharon Marie Flann	Northeast Natural Energy, LLC	12.5% or Greater	1793	483
N	WV-061-005992-008	Amber Cubberley	Northeast Natural Energy, LLC	12.5% or Greater	1793	432
N	WV-061-005811-007	Tiffany Thomas	Northeast Natural Energy, LLC	12.5% or Greater	1785	167
N	WV-061-005811-006	Christin Browning	Northeast Natural Energy, LLC	12.5% or Greater	1785	165
N	WV-061-005811-008	Zachary Dawson	Northeast Natural Energy, LLC	12.5% or Greater	1788	554
N	WV-061-005996-001	Everett Dean Wilson	Northeast Natural Energy, LLC	12.5% or Greater	1785	200
N	WV-061-006077-001	Cindy L. Donaldson	Northeast Natural Energy, LLC	12.5% or Greater	1789	417
N	WV-061-005811-005	Caroline G. Wilson	Northeast Natural Energy, LLC	12.5% or Greater	1785	160
N	WV-061-005811-004	Wayne L. Wilson	Northeast Natural Energy, LLC	12.5% or Greater	1781	516
N	WV-061-005973-001	Hampton Cottrell	Northeast Natural Energy, LLC	12.5% or Greater	1781	581
0	WV-061-005792-009	Loretta Jo Moore	Northeast Natural Energy, LLC	12.5% or Greater	1821	357
0	WV-061-005992-002	Marcia Lea WIIson Began	Northeast Natural Energy, LLC	12.5% or Greater	1785	192
0	WV-061-004823-023	Freddie Carl Baker Jr.	Northeast Natural Energy, LLC	12.5% or Greater	1616	128
0	WV-061-004823-010	Deanna Jean Powell	Northeast Natural Energy, LLC	12.5% or Greater	1613	138
0	WV-061-004823-007	Catherine Faye May	Northeast Natural Energy, LLC	12.5% or Greater	1611	799
0	WV-061-004823-016	Jay Richard Johnson	Northeast Natural Energy, LLC	12.5% or Greater	1614	557
0	WV-061-004823-020	Judy L. Johnson-Ward	Northeast Natural Energy, LLC	12.5% or Greater	1615	494
0	WV-061-004823-002	Carney D. Hamilton	Northeast Natural Energy, LLC	12.5% or Greater	1608	818
0	WV-061-004823-001	Jennifer L. Wright	Northeast Natural Energy, LLC	12.5% or Greater	1608	816
0	WV-061-004823-008	Lance L. Wilson	Northeast Natural Energy, LLC	12.5% or Greater	1613	134
0	WV-061-004823-021	Robert Jeff Wilson	Northeast Natural Energy, LLC	12.5% or Greater	1615	496
0	WV-061-006101-001	P&P Fujimo, LLC	Northeast Natural Energy, LLC	12.5% or Greater	1795	27
0	WV-061-004823-012	Eric Bryce Eberhart	Northeast Natural Energy, LLC	12.5% or Greater	1613	142
0	WV-061-004823-019	Alexander Marcus Cohen	Northeast Natural Energy, LLC	12.5% or Greater	1615	471
0	WV-061-004823-025	Janine L. Bradley	Northeast Natural Energy, LLC	12.5% or Greater	1618	303
0	WV-061-004823-015	Judy Diane Rose	Northeast Natural Energy, LLC	12.5% or Greater	1614	481
0	WV-061-004823-018	Malorie Jane Evans	Northeast Natural Energy, LLC	12.5% or Greater	1615	469
0	WV-061-004823-031	 O Bonnie Jo Statler 	Northeast Natural Energy, LLC	12.5% or Greater	1642	168
0	WV-061-004823-017	Cliff Evan Wilson	Northeast Natural Energy, LLC	12.5% or Greater	1615	467
0	WV-061-005992-003	ு சுBrian K. Wilson	Northeast Natural Energy, LLC	12.5% or Greater	1788	589
0	WV-061-005992-007 a	O Aristopher Wilson	Northeast Natural Energy, LLC	12.5% or Greater	1793	430
0	WV-061-005992-009	Timothy Wilson	Northeast Natural Energy, LLC	12.5% or Greater	1793	454
0	WV-061-005992-001	Susan Rockwell	Northeast Natural Energy, LLC	12.5% or Greater	1785	190
0	WV-061-005792-002	- Trage Jean Stewart Poffenberger	Northeast Natural Energy, LLC	12.5% or Greater	1795	277
0	WV-061-005792-005	Jessica Stewart	Northeast Natural Energy, LLC	12.5% or Greater	1808	722
0	WV-061-005792-006	Teddy Ray Stewart	Northeast Natural Energy, LLC	12.5% or Greater	1808	724
0	WV-061-005792-004	Amanda Faith Stewart	Northeast Natural Energy, LLC	12.5% or Greater	1797	73
0	WV-061-005792-001	Sandy Moore	Northeast Natural Energy, LLC	12.5% or Greater	1750	378
0	WV-061-005992-010	LeeAnn Shumiloff	Northeast Natural Energy, LLC	12.5% or Greater	1793	456
0	WV-061-005992-006	Justin Wilson	Northeast Natural Energy, LLC	12.5% or Greater	1789	480
0	WV-061-005992-005	Deken Wilson	Northeast Natural Energy, LLC	12.5% or Greater	1789	478
0	WV-061-004823-003	Randall Scott Albino	Northeast Natural Energy, LLC	12.5% or Greater	1608	822

0			Grantee, Lessee, etc.		March 1997 (1997)	Page
	WV-061-004823-011	Regina L. Black	Northeast Natural Energy, LLC	12.5% or Greater	1613	140
0	WV-061-004823-009	Lorrie E. Smith	Northeast Natural Energy, LLC	12.5% or Greater	1613	136
0	WV-061-006097-001	Sharon Marie Flann	Northeast Natural Energy, LLC	12.5% or Greater	1793	483
0	WV-061-006104-002	Tiffany Thomas	Northeast Natural Energy, LLC	12.5% or Greater	1793	491
0	WV-061-006104-001	Christin Browning	Northeast Natural Energy, LLC	12.5% or Greater	1793	489
0	WV-061-006104-003	Zachary Dawson	Northeast Natural Energy, LLC	12.5% or Greater	1794	490
0	WV-061-002621-001	Gary A. Spragg	Northeast Natural Energy, LLC	12.5% or Greater	1468	425
0	WV-061-002621-001	Randall M. Spragg	Northeast Natural Energy, LLC	12.5% or Greater	1468	425
0	WV-061-002621-001	Lisa M. Spragg	Northeast Natural Energy, LLC	12.5% or Greater	1468	425
0	WV-061-005792-003	Piney Holdings Inc.	Northeast Natural Energy, LLC	12.5% or Greater	1658	694
0	WV-061-005996-001	Everett Dean Wilson	Northeast Natural Energy, LLC	12.5% or Greater	1785	200
0	WV-061-006077-001	Cindy L. Donaldson	Northeast Natural Energy, LLC	12.5% or Greater	1789	417
0	WV-061-005992-008	Amber Cubberley	Northeast Natural Energy, LLC	12.5% or Greater	1793	432
P	WV-061-006209-001	Shuman Inc.	Northeast Natural Energy, LLC	12.5% or Greater	1759	166
P	WV-061-006209-002	Chester A. Shuman Jr.	Northeast Natural Energy, LLC	12.5% or Greater	1765	437
P	WV-061-006209-003	James W. Shuman	Northeast Natural Energy, LLC	12.5% or Greater	1765	442
P	WV-061-006209-004	David L. Shuman	Northeast Natural Energy, LLC	12.5% or Greater	1765	432
Q	WV-061-000209-001-ACT	James Fox and Aline Fox	W. Hunter Atha	12.5% or Greater	92	359
4		W. Hunter Atha	South Penn Oil Company	Assignment Book	93	136
		South Penn Oil Company	Hope Natural Gas Company	Assignment Book	119	58
		Hope Natural Gas Company	Consolidated Gas Supply Corporation	Deed Book	633	144
		Consolidated Gas Supply Corporation	Consolidated Gas Transmisson Corporation	Assignment Book	16	198
		Consolidated Gas Transmisson Corporation	CNG Transmission Corporation	Assignment Book	37	584
		CNG Transmission Corporation	Eastern States Oil & Gas Inc.	Assignment Book	43	313
		Eastern States Oil & Gas Inc.	EQT Production Company	Misc. Book	61	558
		EQT Production Company	Northeast Natural Energy, LLC	Miscellaneous Book	175	673
R	WV-061-005893-001	Barbara P. Palmer	Northeast Natural Energy, LLC	12.5% or Greater	1778	810
S	WV-061-006061-002	Country Roads Minerals LLC	Northeast Natural Energy, LLC	12.5% or Greater	1749	533
	WV-061-505825-001	Equinor USA Onshore Properties Inc.	Northeast Natural Energy, LLC	12.5% or Greater	1761	155
U	WV-061-505825-001	Equinor USA Onshore Properties Inc.	Northeast Natural Energy, LLC	12.5% or Greater	1761	155
V	WV-061-505825-001	Equinor USA Onshore Properties Inc.	Northeast Natural Energy, LLC	12.5% or Greater	1761	155
w	WV-061-004400-001	Drema L. Howard	Northeast Natural Energy, LLC	12.5% or Greater	1599	75
X	WV-061-005844-001	Piney Holdings Inc.	Northeast Natural Energy, LLC	12.5% or Greater	1770	631

WV Department of Environmental Protection

AUG 19 2024

RECEIVED Office of Oil and Gas



August 12, 2024

WV Department of Environmental Protection Office of Oil and Gas Management 601 57th Street, SE Charleston, WV 25304

RE: Bunner 15H

Dear Permit Reviewer:

Please be advised that Northeast Natural Energy LLC has the right to drill, extract and produce the minerals beneath the following as identified on the included plat:

- Devine Road (Route 18/3),
- Shriver Run Road
- Blue Goose Road (Route 21)
- Miracle Run Road (Route 17)
- Luther Park Road (Route 17/5)

Sincerely,

Justin Moroose

Justin Moroose Landman III

> RECEIVED Office of Oil and Gas

AUG 19 2024

WV Department of Environmental Protection

Horizontal Natural Gas Well Work Permit Application Notice By Publication

Notice is hereby given:

Pursuant to West Virginia Code 22-6A-10(e) prior to filing an application for a permit for a horizontal well the applicant shall publish in the county in which the well is located or is proposed to be located a Class II legal advertisement.

Paper: The Dominion Post

Public Notice Date: July 10th & 17th, 2024

The following applicant intends to apply for a horizontal natural well work permit which disturbs three acres or more of surface excluding pipelines, gathering lines and roads or utilizes more than two hundred ten thousand gallons of water in any thirty day period.

Applicant: Northeast Natural Energy LLC		Well Number: Bunner 11H, 15H, 19H	
Address:	707 Virginia St. E., Suite 1200		
	Charleston, WV 25301		

Business Conducted: Natural gas production.

Location -

State:	West Virginia	County:	Monongalia
District:	Clay	Quadrangle:	Blacksville, WV
UTM Coor	dinate NAD83 Northing:	11H - 4390598.9; 15H - 4390598.	9; 19H - 4390589.7
UTM coord	linate NAD83 Easting:	11H - 567093.7; 15H - 567087.6;	19H - 567087.8
Watershed	Dunkard Creek		

Coordinate Conversion:

To convert the coordinates above into longitude and latitude, visit: http://tagis.dep.wv.gov/convert/llutm conus.php

Electronic notification:

To receive an email when applications have been received or issued by the Office of Oil and Gas, visit <u>http://www.dep.wv.gov/insidedep/Pages/DEPMailingLists.aspx</u> to sign up.

Reviewing Applications:

Copies of the proposed permit application may be reviewed at the WV Department of Environmental Protection headquarters, located at 601 57th Street, SE Charleston, WV 25304 (304-926-0450). Full copies or scans of the proposed permit application will cost \$15, whether mailed or obtained at DEP headquarters. Copies may be requested by calling the office or by sending an email to <u>DEP.comments@wv.gov</u>.

Submitting Comments:

Comments may be submitted online at <u>https://apps.dep.wv.gov/oog/comments/comments.cfm</u>, or by letter to Permit Review, Office of Oil and Gas, 601 57th Street, SE Charleston, WV 25304. Please reference the county, well number, and operator when using this option.

Regardless of format for comment submissions, they must be received no later than thirty days after the permit application is received by the Office of Oil and Gas.

WV Department of Environmental Protection

For information related to horizontal drilling visit: www.dep.wv.gov/oil-and-gas/pages/default.aspx

STATE OF WEST VIRGINIA DEPARTMENT OF ENVIRONMENTAL PROTECTION, OFFICE OF OIL AND GAS <u>NOTICE CERTIFICATION</u>

Date of Notice Certification: 08/14/2024

Notice has been given:

API No. 47-	8
Operator's Well N	No. ^{15H}
Well Pad Name:	Bunner

Pursuant to the provisions in West Virginia Code § 22-6A, the Operator has provided the required parties with the Notice Forms listed below for the tract of land as follows:

State:	West Virginia	UTM NAD 83	Easting:	567087.6	
County:	Monongalia	UTMINAD 85	Northing:	4390598.9	
District:	Clay	Public Road Acc	cess:	Upper Days Run Rd./ CR 18	
Quadrangle:	Blacksville, WV	Generally used f	farm name:	Bunner	
Watershed:	Dunkard Creek				

Pursuant to West Virginia Code § 22-6A-7(b), every permit application filed under this section shall be on a form as may be prescribed by the secretary, shall be verified and shall contain the following information: (14) A certification from the operator that (i) it has provided the owners of the surface described in subdivisions (1), (2) and (4), subsection (b), section ten of this article, the information required by subsections (b) and (c), section sixteen of this article; (ii) that the requirement was deemed satisfied as a result of giving the surface owner notice of entry to survey pursuant to subsection (a), section ten of this article six-a; or (iii) the notice requirements of subsection (b), section sixteen of this article were waived in writing by the surface owner; and Pursuant to West Virginia Code § 22-6A-11(b), the applicant shall tender proof of and certify to the secretary that the notice requirements of section ten of this article have been completed by the applicant.

Pursuant to West Virginia Code § 22-6A, the Operator has attached proof to this Notice Certification that the Operator has properly served the required parties with the following:	
*PLEASE CHECK ALL THAT APPLY	OOG OFFICE USE ONLY
□ 1. NOTICE OF SEISMIC ACTIVITY or ■ NOTICE NOT REQUIRED BECAUSE NO SEISMIC ACTIVITY WAS CONDUCTED	RECEIVED/ NOT REQUIRED
■ 2. NOTICE OF ENTRY FOR PLAT SURVEY or □ NO PLAT SURVEY WAS CONDUCTED	□ RECEIVED
■ 3. NOTICE OF INTENT TO DRILL OF NOTICE NOT REQUIRED BECAUSE NOTICE OF ENTRY FOR PLAT SURVEY WAS CONDUCTED OF	RECEIVED/ NOT REQUIRED
□ WRITTEN WAIVER BY SURFACE OWNER (PLEASE ATTACH)	
■ 4. NOTICE OF PLANNED OPERATION	□ RECEIVED
■ 5. PUBLIC NOTICE	□ RECEIVED
6. NOTICE OF APPLICATION 6. NOTICE OF APPLICATION	□ RECEIVED
AUG 19 2024	

Required Attachments:

WV Department of

The Operator shall attach to this Notice Certification Form all Notice Forms **Environmentality is GipN** otice that have been provided to the required parties and/or any associated written waivers. For the Public Notice, the operator shall attach a copy of the Class II Legal Advertisement with publication date verification or the associated Affidavit of Publication. The attached Notice Forms and Certifications of Notice shall serve as proof that the required parties have been noticed as required under West Virginia Code § 22-6A. Pursuant to West Virginia Code § 22-6A-11(b), the Certification of Notice to the person may be made by affidavit of personal service, the return receipt card or other postal receipt for certified mailing.



Certification of Notice is hereby given:

THEREFORE, I Hollie Medley ______, have read and understand the notice requirements within West Virginia Code § 22-6A. I certify that as required under West Virginia Code § 22-6A, I have served the attached copies of the Notice Forms, identified above, to the required parties through personal service, by registered mail or by any method of delivery that requires a receipt or signature confirmation. I certify under penalty of law that I have personally examined and am familiar with the information submitted in this Notice Certification and all attachments, and that based on my inquiry of those individuals immediately responsible for obtaining the information, I believe that the information is true, accurate and complete. I am aware that there are significant penalties for submitting false information, including the possibility of fine and imprisonment.

Well Operator:	Northeast Natural Energy, LLC	Address:	707 Virginia St, E, Suite 1200
By:	Hollie Medley		Charleston, WV 25301
Its:	Regulatory Manager	Facsimile:	304-241-5972
Telephone:	304-241-5752	Email:	
	NOTARY SEAL OFFICIAL SEAL NOTARY PUBLIC STATE OF WEST VIRGINIA Kristen Brooks Northeast Natural Energy LLC 48 Donley St. Suite 601 Morganizown, WV 26501 My Commission Expires Aug. 10, 2028	Subscribed and swo	orn before me this <u>14th</u> day of <u>August</u> , 2024 <u>item Proof Notary Public</u> spires <u>Aug. 10, 2028</u>

Oil and Gas Privacy Notice:

The Office of Oil and Gas processes your personal information, such as name, address and telephone number, as part of our regulatory duties. Your personal information may be disclosed to other State agencies or third parties in the normal course of business or as needed to comply with statutory or regulatory requirements, including Freedom of Information Act requests. Our office will appropriately secure your personal information. If you have any questions about our use or your personal information, please contact DEP's Chief Privacy Officer at <u>depprivacyofficer@wv.gov</u>.

RECEIVED Office of Oil and Gas

AUG 19 2024

WV Department of Environmental Protection

WW-6A (9-13)

4706101966 API NO. 47-

OPERATOR WELL NO. 15H Well Pad Name: Bunner

STATE OF WEST VIRGINIA DEPARTMENT OF ENVIRONMENTAL PROTECTION, OFFICE OF OIL AND GAS <u>NOTICE OF APPLICATION</u>

Notice Time Requirement: notice shall be provided no later than the filing date of permit application.

Dat	e of Notice: 7/22/24	Date Permit Applicat	ion Filed: 7/31/24
Noti	ice of:		
\checkmark	PERMIT FOR ANY WELL WORK		CATE OF APPROVAL FOR THE UCTION OF AN IMPOUNDMENT OR PIT
Deli	very method pursua	nt to West Virginia Co	de § 22-6A-10(b)
	PERSONAL SERVICE	REGISTERED MAIL	METHOD OF DELIVERY THAT REQUIRES A RECEIPT OR SIGNATURE CONFIRMATION
certi	ficate of approval for the	he construction of an imp	n the filing date of the application, the applicant for a permit for any well work or for a oundment or pit as required by this article shall deliver, by personal service or by uires a receipt or signature confirmation, copies of the application, the erosion and

rvice or by erosion and sediment control plan required by section seven of this article, and the well plat to each of the following persons: (1) The owners of record of the surface of the tract on which the well is or is proposed to be located; (2) The owners of record of the surface tract or tracts overlying the oil and gas leasehold being developed by the proposed well work, if the surface tract is to be used for roads or other land disturbance as described in the erosion and sediment control plan submitted pursuant to subsection (c), section seven of this article; (3) The coal owner, operator or lessee, in the event the tract of land on which the well proposed to be drilled is located [sic] is known to be underlain by one or more coal seams; (4) The owners of record of the surface tract or tracts overlying the oil and gas leasehold being developed by the proposed well work, if the surface tract is to be used for the placement, construction, enlargement, alteration, repair, removal or abandonment of any impoundment or pit as described in section nine of this article; (5) Any surface owner or water purveyor who is known to the applicant to have a water well, spring or water supply source located within one thousand five hundred feet of the center of the well pad which is used to provide water for consumption by humans or domestic animals; and (6) The operator of any natural gas storage field within which the proposed well work activity is to take place. (c)(1) If more than three tenants in common or other co-owners of interests described in subsection (b) of this section hold interests in the lands, the applicant may serve the documents required upon the person described in the records of the sheriff required to be maintained pursuant to section eight, article one, chapter eleven-a of this code. (2) Notwithstanding any provision of this article to the contrary, notice to a lien holder is not notice to a landowner, unless the lien holder is the landowner. W. Va. Code R. § 35-8-5.7.a requires, in part, that the operator shall also provide the Well Site Safety Plan ("WSSP") to the surface owner and any water purveyor or surface owner subject to notice and water testing as provided in section 15 of this rule.

☑ Application Notice ☑ WSSP Notice ☑ E&S Plan Notice ☑ Well Plat Notice is hereby provided to:

☑ SURFACE & COAL OWNER	COAL OWNER	
Name:Patricia A. Bunner	Name: Phoenix Energy Resources, LLC	
Address: 15 Devine Road	Address: 863 Quail Valley Drive	
Fairview, WV 26570	Princeton, WV 24740	
Name:	DCOAL OWNER	
Address:	Name: Consol Mining Company	
	Address: 1000 Consol Energy Drive	Office of CIVED
□ SURFACE OWNER(s) (Road and/or Other Disturbance)	Canonsburg, PA 15317	Office of Oil and Gas
Name:	☑ SURFACE OWNER OF WATER WELL	AUG 19 2024
Address:	AND/OR WATER PURVEYOR(s)	100 19 2024
	Name: Roger & Joyce Williams Trust	WV Department of
Name:	Address: 2318 Daybrook Rd	Environmental Protection
Address:	Fairview, WV 26570	
	OPERATOR OF ANY NATURAL GAS ST	ORAGE FIELD
□ SURFACE OWNER(s) (Impoundments or Pits)	Name:	
Name:	Address:	
Address:		
	*Please attach additional forms if necessary	



Notice is hereby given:

Pursuant to West Virginia Code § 22-6A-10(b), notice is hereby given that the undersigned well operator has applied for a permit for well work or for a certificate of approval for the construction of an impoundment or pit.

This Notice Shall Include:

Pursuant to W. Va. Code § 22-6A-10(b), this notice shall include: (1) copies of the application; (2) the erosion and sediment control plan required by section seven of this article; and (3) the well plat.

Pursuant to W. Va. Code § 22-6A-10(f), this notice shall include: (1) a statement of the time limits for filing written comments; (2) who may file written comments; (3) the name and address of the secretary for the purpose of filing the comments and obtaining additional information; and (4) a statement that the persons may request, at the time of submitting written comments, notice of the permit decision and a list of persons qualified to test water.

Pursuant to W. Va. Code R. § 35-8-5.7.a, the operator shall provide the Well Site Safety Plan to the surface owner and any water purveyor or surface owner subject to notice and water testing as provided in section 15 of this rule.

Pursuant to W. Va. Code R. § 35-8-15.2.c, this notice shall: (1) contain a statement of the surface owner's and water purveyor's right to request sampling and analysis; (2) advise the surface owner and water purveyor of the rebuttable presumption for contamination or deprivation of a fresh water source or supply; advise the surface owner and water purveyor that refusal to allow the operator to conduct a pre-drilling water well test constitutes a method to rebut the presumption of liability; (3) advise the surface owner and water purveyor of his or her independent right to sample and analyze any water supply at his or her own expense; advise the surface owner and water purveyor whether or not the operator will utilize an independent laboratory to analyze any sample; and (4) advise the surface owner and or water purveyor that he or she can obtain from the Chief a list of water testing laboratories in the subject area capable of and qualified to test water supplies in accordance with standard acceptable methods.

Additional information related to horizontal drilling may be obtained from the Secretary, at the WV Department of Environmental Protection headquarters, located at 601 57th Street, SE, Charleston, WV 25304 (304-926-0450) or by visiting www.dep.wv.gov/oiland-gas/pages/default.aspx. RECEIVED Office of Oil and Gas

Well Location Restrictions

Pursuant to W. Va. Code § 22-6A-12, Wells may not be drilled within two hundred fifty feet measured hard on the many existing water well or developed spring used for human or domestic animal consumption. The center of well pads may not be focated within six hundred twenty-five feet of an occupied dwelling structure, or a building two thousand five hundred square to house or shelter dairy cattle or poultry husbandry. This limitation is applicable to those wells, developed springs, aveling of agricultural buildings that existed on the date a notice to the surface owner of planned entry for surveying or staking as provided in section ten of this article or a notice of intent to drill a horizontal well as provided in subsection (b), section sixteen of this article was provided, whichever occurs first, and to any dwelling under construction prior to that date. This limitation may be waived by written consent of the surface owner transmitted to the department and recorded in the real property records maintained by the clerk of the county commission for the county in which such property is located. Furthermore, the well operator may be granted a variance by the secretary from these distance restrictions upon submission of a plan which identifies the sufficient measures, facilities or practices to be employed during well site construction, drilling and operations. The variance, if granted, shall include terms and conditions the department requires to ensure the safety and protection of affected persons and property. The terms and conditions may include insurance, bonding and indemnification, as well as technical requirements. (b) No well pad may be prepared or well drilled within one hundred feet measured horizontally from any perennial stream, natural or artificial lake, pond or reservoir, or a wetland, or within three hundred feet of a naturally reproducing trout stream. No well pad may be located within one thousand feet of a surface or ground water intake of a public water supply. The distance from the public water supply as identified by the department shall be measured as follows: (1) For a surface water intake on a lake or reservoir, the distance shall be measured from the boundary of the lake or reservoir. (2) For a surface water intake on a flowing stream, the distance shall be measured from a semicircular radius extending upstream of the surface water intake. (3) For a groundwater source, the distance shall be measured from the wellhead or spring. The department may, in its discretion, waive these distance restrictions upon submission of a plan identifying sufficient measures, facilities or practices to be employed during well site construction, drilling and operations to protect the waters of the state. A waiver, if granted, shall impose any permit conditions as the secretary considers necessary. (c) Notwithstanding the foregoing provisions of this section, nothing contained in this section prevents an operator from conducting the activities permitted or authorized by a Clean Water Act Section 404 permit or other approval from the United States Army Corps of Engineers within any waters of the state or within the restricted areas referenced in this section. (d) The well location restrictions set forth in this section shall not apply to any well on a multiple well pad if at least one of the wells was permitted prior to the effective date of this article. (e) The secretary shall, by December 31, 2012, report to the Legislature on the noise, light, dust and volatile organic compounds generated by the drilling of horizontal wells as they relate to the well location restrictions regarding occupied dwelling structures pursuant to this section. Upon a finding, if any, by the secretary that the well location restrictions regarding occupied dwelling structures are inadequate or otherwise require alteration to address the items



WW-6A (8-13) API NO. **47.7 0 6 1 0 1 9 6** 6 OPERATOR WELL NO. <u>15H</u>

Well Pad Name: Bunner

examined in the study required by this subsection, the secretary shall have the authority to propose for promulgation legislative rules establishing guidelines and procedures regarding reasonable levels of noise, light, dust and volatile organic compounds relating to drilling horizontal wells, including reasonable means of mitigating such factors, if necessary.

Water Well Testing:

Pursuant to West Virginia Code § 22-6A-10(d), notification shall be made, with respect to surface landowners identified in subsection (b) or water purveyors identified in subdivision (5), subsection (b) of this section, of the opportunity for testing their water well. The operator shall provide an analysis to such surface landowner or water purveyor at their request.

Water Testing Laboratories:

Pursuant to West Virginia Code § 22-6A-10(i), persons entitled to notice pursuant to subsection (b) of this section may contact the department to ascertain the names and locations of water testing laboratories in the subject area capable and qualified to test water supplies in accordance with standard accepted methods. In compiling that list of names the department shall consult with the state Bureau for Public Health and local health departments. A surface owner and water purveyor has an independent right to sample and analyze any water supply at his or her own expense. The laboratory utilized by the operator shall be approved by the agency as being certified and capable of performing sample analyses in accordance with this section.

Rebuttable Presumption for Contamination or Deprivation of a Fresh Water Source or Supply:

W. Va. Code § 22-6A-18 requires that (b) unless rebutted by one of the defenses established in subsection (c) of this section, in any action for contamination or deprivation of a fresh water source or supply within one thousand five hundred feet of the center of the well pad for horizontal well, there is a rebuttable presumption that the drilling and the oil or gas well or either was the proximate cause of the contamination or deprivation of the fresh water source or supply. (c) In order to rebut the presumption of liability established in subsection (b) of this section, the operator must prove by a preponderance of the evidence one of the following defenses: (1) The pollution existed prior to the drilling or alteration activity as determined by a predrilling or prealteration water well test. (2) The landowner or water purveyor refused to allow the operator access to the property to conduct a predrilling or prealteration water well test. (3) The water supply is not within one thousand five hundred feet of the well. (4) The pollution occurred more than six months after completion of drilling or alteration activities. (5) The pollution occurred as the result of some cause other than the drilling or alteration activity. (d) Any operator electing to preserve its defenses under subdivision (1), subsection (c) of this section shall retain the services of an independent certified laboratory to conduct the predrilling or prealteration water well test. A copy of the results of the test shall be submitted to the department and the surface owner or water purveyor in a manner prescribed by the secretary. (e) Any operator shall replace the water supply of an owner of interest in real property who obtains all or part of that owner's supply of water for domestic, agricultural, industrial or other legitimate use from an underground or surface source with a comparable water supply where the secretary determines that the water supply has been affected by contamination, diminution or interruption proximately caused by the oil or gas operation, unless waived in writing by that owner. (f) The secretary may order the operator conducting the oil or gas operation to: (1) Provide an emergency drinking water supply within twenty-four hours; (2) Provide temporary water supply within seventy-two hours; (3) Within thirty days begin activities to establish a permanent water supply or submit a proposal to the secretary outlining the measures and timetables to be used in establishing a permanent supply. The total time in providing a permanent water supply may not exceed two years. If the operator demonstrates that providing a permanent replacement water supply cannot be completed within two years, the secretary may extend the time frame on case-by-case basis; and (4) Pay all reasonable costs incurred by the real property owner in securing a water supply. (g) A person as described in subsection (b) of this section aggrieved under the provisions of subsections (b), (e) or (f) of this section may seek relief in court... (i) Notwithstanding the denial of the operator of responsibility for the damage to the real property owner's water supply or the status of any appeal on determination of liability for the damage to the real property owner's water supply, the operator may not discontinue providing the required water service until authorized to do so by the secretary or a court of competent jurisdiction.

Written Comment:

Pursuant to West Virginia Code § 22-6A-11(a), all persons described in subsection (b), section ten of this article may file written comments with the secretary as to the location or construction of the applicant's proposed well work within thirty days after the application is filed with the secretary. All persons described in West Virginia Code § 22-6A-10(b) may file written comments as to the location or construction of the applicant's proposed well work to the Secretary at:

Chief, Office of Oil and Gas Department of Environmental Protection 601 57th St. SE Charleston, WV 25304 (304) 926-0450

RECEIVED Office of Oll and Gas

AUG 19 2024

WV Department of

Such persons may request, at the time of submitting written comments, notice of the permit decision Emdranhisental procession and the test water. NOTE: YOU ARE NOT REQUIRED TO FILE ANY COMMENT.



WW-6A (8-13)

4706101966

OPERATOR WELL NO. 15H Well Pad Name: Bunner

Time Limits and Methods for Filing Comments.

The law requires these materials to be served on or before the date the operator files its Application. You have **THIRTY (30) DAYS** after the filing date to file your comments. Comments must be filed in person or received in the mail by the Chief's office by the time stated above. You may call the Chief's office to be sure of the date. Check with your postmaster to ensure adequate delivery time or to arrange special expedited handling. If you have been contacted by the well operator and you have signed a "voluntary statement of no objection" to the planned work described in these materials, then the permit may be issued at any time.

Pursuant to West Virginia Code § 22-6A-11(c)(2), Any objections of the affected coal operators and coal seam owners and lessees shall be addressed through the processes and procedures that exist under sections fifteen, seventeen and forty, article six of this chapter, as applicable and as incorporated into this article by section five of this article. The written comments filed by the parties entitled to notice under subdivisions (1), (2), (4), (5) and (6), subsection (b), section ten of this article shall be considered by the secretary in the permit issuance process, but the parties are not entitled to participate in the processes and proceedings that exist under sections fifteen, seventeen or forty, article six of this chapter, as applicable and as incorporated into this article by section five of this article.

Comment Requirements

Your comments must be in writing and include your name, address and telephone number, the well operator's name and well number and the approximate location of the proposed well site including district and county from the application. You may add other documents, such as sketches, maps or photographs to support your comments.

Disclaimer: All comments received will be placed on our web site http://www.dep.wv.gov/oil-and-gas/Horizontal-

<u>Permits/Pages/default.aspx</u> and the applicant will automatically be forwarded an email notice that such comments have been submitted. The applicant will be expected to provide a response to comments submitted by any surface owner, water purveyor or natural gas storage operator noticed within the application.

Permit Denial or Condition

The Chief has the power to deny or condition a well work permit. Pursuant to West Virginia Code § 22-6A-8(d), the permit may not be issued or be conditioned, including conditions with respect to the location of the well and access roads prior to issuance if the director determines that:

- (1) The proposed well work will constitute a hazard to the safety of persons;
- (2) The plan for soil erosion and sediment control is not adequate or effective;
- (3) Damage would occur to publicly owned lands or resources; or
- (4) The proposed well work fails to protect fresh water sources or supplies.

A permit may also be denied under West Virginia Code § 22-6A-7(k), the secretary shall deny the issuance of a permit if the secretary determines that the applicant has committed a substantial violation of a previously issued permit for a horizontal well, including the applicable erosion and sediment control plan associated with the previously issued permit, or a substantial violation of one or more of the rules promulgated under this article, and in each instance has failed to abate or seek review of the violation within the time prescribed by the secretary pursuant to the provisions of subdivisions (1) and (2), subsection (a), section five of this article and the rules promulgated hereunder, which time may not be unreasonable.

Pursuant to West Virginia Code § 22-6A-10(g), any person entitled to submit written comments to the secretary pursuant to subsection (a), section eleven of this article, shall also be entitled to receive from the secretary a copy of the permit as issued or a copy of the order modifying or denying the permit if the person requests receipt of them as a part of the written comments submitted concerning the permit application. Such persons may request, at the time of submitting written comments, notice of the permit decision and a list of persons qualified to test water.

RECEIVED Office of Oil and Gas

AUG 19 2024

WV Department of Environmental Protection



WW-6A (8-13)

OPERATOR WELL NO. 15H Well Pad Name: Bunner

Notice is hereby given by:

Well Operato	or:Northeast Natural Energy LLC	
Telephone:	304-241-5752	
Email:		

Address: 707 Virginia St. E, Suite 1200

Charleston, WV 25301 Facsimile: 304-241-5972

Oil and Gas Privacy Notice:

The Office of Oil and Gas processes your personal information, such as name, address and telephone number, as part of our regulatory duties. Your personal information may be disclosed to other State agencies or third parties in the normal course of business or as needed to comply with statutory or regulatory requirements, including Freedom of Information Act requests. Our office will appropriately secure your personal information. If you have any questions about our use or your personal information, please contact DEP's Chief Privacy Officer at <u>depprivacyofficer@wv.gov</u>. HOD W P(



0
Subscribed and sworn before me this 22nd day of July, 2024
Kisten Brogis Notary Public
My Commission Expires Aug. 10, 2028

RECEIVED Office of Oll and Gas

AUG 19 2024

WV Department of Environmental Protection

WW-6A3 (1/12) Operator Well No. Bunner Pad

STATE OF WEST VIRGINIA DEPARTMENT OF ENVIRONMENTAL PROTECTION, OFFICE OF OIL AND GAS NOTICE OF ENTRY FOR PLAT SURVEY

Notice Time Requirement: Notice shall be provided at least SEVEN (7) days but no more than FORTY-FIVE (45) days prior to

entry Date of Notice: 7/25/2019 Date of Planned Entry: 8/5/2019

Delivery method pursuant to West Virginia Code § 22-6A-10a

PERSONAL	REGISTERED	METHOD OF DELIVERY THAT REQUIRES A
SERVICE	MAIL	RECEIPT OR SIGNATURE CONFIRMATION

Pursuant to West Virginia Code § 22-6A-10(a), Prior to filing a permit application, the operator shall provide notice of planned entry on to the surface tract to conduct any plat surveys required pursuant to this article. Such notice shall be provided at least seven days but no more than forty-five days prior to such entry to: (1) The surface owner of such tract; (2) to any owner or lessee of coal seams beneath such tract that has filed a declaration pursuant to section thirty-six, article six, chapter twenty-two of this code; and (3) any owner of minerals underlying such tract in the county tax records. The notice shall include a statement that copies of the state Erosion and Sediment Control Manual and the statutes and rules related to oil and gas exploration and production may be obtained from the Secretary, which statement shall include contact information, including the address for a web page on the Secretary's web site, to enable the surface owner to obtain copies from the secretary.

Notice is hereby provided to:

SUR	FACE OWNER(s)	COAL OWNER OR LESSEE
Name:	Patricia A Bunner	Name:
Address:	15 Devine Rd	Address:
	Fairview, WV 26570	
Name:		MINERAL OWNER(s)
fiddress.		Name:
Name:		
Address:		
		*please attach additional forms if necessary

Notice is hereby given:

Pursuant to West Virginia Code § 22-6A-10(a), notice is hereby given that the undersigned well operator is planning entry to conduct a plat survey on the tract of land as follows:

State: w	Vest Virginia	Approx. Latitude & Longitude:	Dunkard Creek
County: M	fonongalia	Public Road Access:	CR 25/2
	lay	Watershed:	Dunkard Creek
Quadrangle: BI	lacksville	Generally used farm name:	Bunner

Copies of the state Erosion and Sediment Control Manual and the statutes and rules related to oil and gas exploration and production may be obtained from the Secretary, at the WV Department of Environmental Protection headquarters, located at 601 57th Street, SE, Charleston, WV 25304 (304-926-0450). Copies of such documents or additional information related to horizontal drilling may be obtained from the Secretary by visiting <u>www.dep.wv.gov/oil-and-gas/pages/default.aspx</u>.

Notice is here	by given by:			RECEIVED Office of Ofl and Gas
Well Operator:	Northeast Natural Energy LLC	Address:	707 Virginia St. E, Suite 1200	Gas Children Gas
Telephone:	304-241-5752		Charleston, WV 25301	AUG 19 2024
Email:		Facsimile:		100 10 2024
		Contraction of the second s		140.00

WV Department of Environmental Protection

Oil and Gas Privacy Notice:

The Office of Oil and Gas processes your personal information, such as name, address and telephone number, as part of our regulatory duties. Your personal information may be disclosed to other State agencies or third parties in the normal course of business or as needed to comply with statutory or regulatory requirements, including Freedom of Information Act requests. Our office will appropriately secure your personal information. If you have any questions about our use or your personal information, please contact DEP's Chief Privacy Officer at <u>depprivacyofficer@wv.gov</u>.



Operator Well No. Bunner Pad

WW-6A3 (1/12)

entry

STATE OF WEST VIRGINIA DEPARTMENT OF ENVIRONMENTAL PROTECTION, OFFICE OF OIL AND GAS NOTICE OF ENTRY FOR PLAT SURVEY

Notice Time Requirement: Notice shall be provided at least SEVEN (7) days but no more than FORTY-FIVE (45) days prior to

Date of Notice: 7/25/2019 Date of Planned Entry: 8/5/2019

Delivery method pursuant to West Virginia Code § 22-6A-10a

PERSONAL	REGISTERED	METHOD OF DELIVERY THAT REQUIRES A
SERVICE	MAIL	RECEIPT OR SIGNATURE CONFIRMATION

Pursuant to West Virginia Code § 22-6A-10(a), Prior to filing a permit application, the operator shall provide notice of planned entry on to the surface tract to conduct any plat surveys required pursuant to this article. Such notice shall be provided at least seven days but no more than forty-five days prior to such entry to: (1) The surface owner of such tract; (2) to any owner or lessee of coal seams beneath such tract that has filed a declaration pursuant to section thirty-six, article six, chapter twenty-two of this code; and (3) any owner of minerals underlying such tract in the county tax records. The notice shall include a statement that copies of the state Erosion and Sediment Control Manual and the statutes and rules related to oil and gas exploration and production may be obtained from the Secretary, which statement shall include contact information, including the address for a web page on the Secretary's web site, to enable the surface owner to obtain copies from the secretary.

Notice is hereby provided to:

SUR	FACE OWNER(s)	COAL OWNER OR LESSEE
Name:	Daybrook Church of Christ	Name:
Address:	14 Upper Days Run	Address:
	Fairview, WV 26570	
Name:		☐ MINERAL OWNER(s)
		Name:
Name:		Address:
Address:		
		*please attach additional forms if necessary

Notice is hereby given:

Pursuant to West Virginia Code § 22-6A-10(a), notice is hereby given that the undersigned well operator is planning entry to conduct a plat survey on the tract of land as follows:

State:	West Virginia	Approx. Latitude & Longitude:	Dunkard Creek	
County:	Monongalia	Public Road Access:	CR 25/2	
District:	Clay	Watershed:	Dunkard Creek	
Quadrangle:	Blacksville	Generally used farm name:	Bunner	

Copies of the state Erosion and Sediment Control Manual and the statutes and rules related to oil and gas exploration and production may be obtained from the Secretary, at the WV Department of Environmental Protection headquarters, located at 601 57th Street, SE, Charleston, WV 25304 (304-926-0450). Copies of such documents or additional information related to horizontal drilling may be obtained from the Secretary by visiting www.dep.wv.gov/oil-and-gas/pages/default.aspx.

Notice is here	by given by:			RECEIVED Office of Oll and Gas
Well Operator:	Northeast Natural Energy LLC	Address:	707 Virginia St. E, Suite 1200	
Telephone:	304-241-5752		Charleston, WV 25301	AUG 19 2024
Email:		. Facsimile:		14475
01 1 C T	Ning an Notion			WV Department of Environmental Protection

Oil and Gas Privacy Notice:

The Office of Oil and Gas processes your personal information, such as name, address and telephone number, as part of our regulatory duties. Your personal information may be disclosed to other State agencies or third parties in the normal course of business or as needed to comply with statutory or regulatory requirements, including Freedom of Information Act requests. Our office will appropriately secure your personal information. If you have any questions about our use or your personal information, please contact DEP's Chief Privacy Officer at <u>depprivacyofficer@wv.gov</u>.



Operator Well No. Bunner Pad

WW-6A3 (1/12)

STATE OF WEST VIRGINIA DEPARTMENT OF ENVIRONMENTAL PROTECTION, OFFICE OF OIL AND GAS NOTICE OF ENTRY FOR PLAT SURVEY

Notice Time Requirement: Notice shall be provided at least SEVEN (7) days but no more than FORTY-FIVE (45) days prior to

entry Date of Planned Entry: 8/5/2019 Date of Notice: 7/25/2019

Delivery method pursuant to West Virginia Code § 22-6A-10a

PERSONAL	REGISTERED	METHOD OF DELIVERY THAT REQUIRES A
SERVICE	MAIL	RECEIPT OR SIGNATURE CONFIRMATION

Pursuant to West Virginia Code § 22-6A-10(a), Prior to filing a permit application, the operator shall provide notice of planned entry on to the surface tract to conduct any plat surveys required pursuant to this article. Such notice shall be provided at least seven days but no more than forty-five days prior to such entry to: (1) The surface owner of such tract; (2) to any owner or lessee of coal seams beneath such tract that has filed a declaration pursuant to section thirty-six, article six, chapter twenty-two of this code; and (3) any owner of minerals underlying such tract in the county tax records. The notice shall include a statement that copies of the state Erosion and Sediment Control Manual and the statutes and rules related to oil and gas exploration and production may be obtained from the Secretary, which statement shall include contact information, including the address for a web page on the Secretary's web site, to enable the surface owner to obtain copies from the secretary.

Notice is hereby provided to:

SUR	FACE OWNER(s)	COAL OWNER OR LESSEE
Name:	Angela L Chisler	Name:
Address:	153 Blue Goose Rd	Address:
	Fairview, WV 26570	
Name: Address:		MINERAL OWNER(s)
		Name:
Name:		Address:
Address:		
		*please attach additional forms if necessary

Notice is hereby given:

Pursuant to West Virginia Code § 22-6A-10(a), notice is hereby given that the undersigned well operator is planning entry to conduct a plat survey on the tract of land as follows:

State:	West Virginia	Approx. Latitude & Longitude:	Dunkard Creek
County:	Monongalia	Public Road Access:	CR 25/2
District:	Clay	Watershed:	Dunkard Creek
Quadrangle:	Blacksville	Generally used farm name:	Bunner

Copies of the state Erosion and Sediment Control Manual and the statutes and rules related to oil and gas exploration and production may be obtained from the Secretary, at the WV Department of Environmental Protection headquarters, located at 601 57th Street, SE, Charleston, WV 25304 (304-926-0450). Copies of such documents or additional information related to horizontal drilling may be obtained from the Secretary by visiting www.dep.wv.gov/oil-and-gas/pages/default.aspx.

Notice is here	by given by:			RECEIVED Office of Oil and Gas
Well Operator:	Northeast Natural Energy LLC	Address:	707 Virginia St. E, Suite 1200	AUG 19 2024
Telephone:	304-241-5752		Charleston, WV 25301	AUG 19 2024
Email:		Facsimile:		WV Department of
				Environmental Protection

Oil and Gas Privacy Notice:

The Office of Oil and Gas processes your personal information, such as name, address and telephone number, as part of our regulatory duties. Your personal information may be disclosed to other State agencies or third parties in the normal course of business or as needed to comply with statutory or regulatory requirements, including Freedom of Information Act requests. Our office will appropriately secure your personal information. If you have any questions about our use or your personal information, please contact DEP's Chief Privacy Officer at depprivacyofficer@wv.gov.



STATE OF WEST VIRGINIA DEPARTMENT OF ENVIRONMENTAL PROTECTION, OFFICE OF OIL AND GAS NOTICE OF INTENT TO DRILL

Pursuant to W. Va. Code § 22-6A-16(b), the Notice of Intent to Drill is only required if the notice requirements of W. Va. Code § 22-6A-10(a) have NOT been met or if the Notice of Intent to Drill requirement has NOT been waived in writing by the surface owner.

 Notice Time Requirement: Notice shall be provided at least TEN (10) days prior to filing a permit application.

 Date of Notice:
 07/22/2024

 Date Permit Application Filed:
 07/31/2024

Delivery method pursuant to West Virginia Code § 22-6A-16(b)

HAND	CERTIFIED MAIL
DELIVERY	RETURN RECEIPT REQUESTED

Pursuant to W. Va. Code § 22-6A-16(b), at least ten days prior to filing a permit application, an operator shall, by certified mail return receipt requested or hand delivery, give the surface owner notice of its intent to enter upon the surface owner's land for the purpose of drilling a horizontal well: *Provided*, That notice given pursuant to subsection (a), section ten of this article satisfies the requirements of this subsection as of the date the notice was provided to the surface owner: *Provided*, *however*, That the notice requirements of this subsection may be waived in writing by the surface owner. The notice, if required, shall include the name, address, telephone number, and if available, facsimile number and electronic mail address of the operator and the operator's authorized representative.

Notice is hereby provided to the SURFACE OWNER(s):

Name:	Patricia A. Bunner	Name:	
Address:	15 Devine Road	Address:	
	Fairview, WV 26570		
-	Fairview, WV 26570		

Notice is hereby given:

Pursuant to West Virginia Code § 22-6A-16(b), notice is hereby given that the undersigned well operator has an intent to enter upon the surface owner's land for the purpose of drilling a horizontal well on the tract of land as follows:

State:	West Virginia		Easting:	567087.6	
County:	Monongalia	UTM NAD 83	Northing:	4390598.9	
District:	Clay	Public Road Ac	cess:	Upper Days Run Rd/CR 18	
Quadrangle:	Blacksville, WV	Generally used :	farm name:	Bunner	
Watershed:	Dunkard Creek				

This Notice Shall Include:

Pursuant to West Virginia Code § 22-6A-16(b), this notice shall include the name, address, telephone number, and if available, facsimile number and electronic mail address of the operator and the operator's authorized representative. Additional information related to horizontal drilling may be obtained from the Secretary, at the WV Department of Environmental Protection headquarters, located at 601 57th Street, SE, Charleston, WV 25304 (304-926-0450) or by visiting <u>www.dep.wv.gov/oil-and-gas/pages/default.aspx</u>.

Notice is hereby given by:

Well Operator:	Northeast Natural Energy, LLC Authorized Representative:		Hollie Medley, Regulatory Manager		
Address:	707 Virginia St. E., Suite 1200	Address:	48 Donley St., Suite 601		
	Charleston, WV 25301		Morgantown, WV 26501	RECEIVED	
Telephone:	304-414-7060	Telephone:	304-212-0422	Office of Oil and Gas	
Email:		Email:	hmedley@nne-llc.com	AUG 19 2024	
Facsimile:		Facsimile:		AUU 19 2024	

Oil and Gas Privacy Notice:

WV Department of Environmental Protection

The Office of Oil and Gas processes your personal information, such as name, address and telephone number, as part of our regulatory duties. Your personal information may be disclosed to other State agencies or third parties in the normal course of business or as needed to comply with statutory or regulatory requirements, including Freedom of Information Act requests. Our office will appropriately secure your personal information. If you have any questions about our use or your personal information, please contact DEP's Chief Privacy Officer at <u>depprivacyofficer@wv.gov</u>.



WW-6A5 (1/12)

STATE OF WEST VIRGINIA DEPARTMENT OF ENVIRONMENTAL PROTECTION, OFFICE OF OIL AND GAS NOTICE OF PLANNED OPERATION

Notice Time Requirement: notice shall be provided no later than the filing date of permit application. Date Permit Application Filed: 07/31/2024 Date of Notice: 07/22/2024

Delivery method pursuant to West Virginia Code § 22-6A-16(c)

CERTIFIED MAIL	HAND
RETURN RECEIPT REOUESTED	DELIVERY

Pursuant to W. Va. Code § 22-6A-16(c), no later than the date for filing the permit application, an operator shall, by certified mail return receipt requested or hand delivery, give the surface owner whose land will be used for the drilling of a horizontal well notice of the planned operation. The notice required by this subsection shall include: (1) A copy of this code section; (2) The information required to be provided by subsection (b), section ten of this article to a surface owner whose land will be used in conjunction with the drilling of a horizontal well; and (3) A proposed surface use and compensation agreement containing an offer of compensation for damages to the surface affected by oil and gas operations to the extent the damages are compensable under article six-b of this chapter. (d) The notices required by this section shall be given to the surface owner at the address listed in the records of the sheriff at the time of notice.

Notice is hereby provided to the SURFACE OWNER(s)

(at the address listed in the records of the sheriff at the time of notice):

Name:	Patricia A. Bunner	Name:
	15 Devine Road	Address:
	Fairview, WV 26570	

Notice is hereby given:

Pursuant to West Virginia Code § 22-6A-16(c), notice is hereby given that the undersigned well operator has developed a planned operation on the surface owner's land for the purpose of drilling a horizontal well on the tract of land as follows:

State:	West Virginia		Easting:	567087.6	
County:	Monongalia	UTM NAD 83	Northing:	4390598.9	
District:	Clay	Public Road Ac	cess:	Upper Days Run Rd/ CR 18	
Quadrangle:	Blacksville, WV	Generally used	farm name:	Bunner	
Watershed:	Dunkard Creek				

This Notice Shall Include:

Pursuant to West Virginia Code § 22-6A-16(c), this notice shall include: (1)A copy of this code section; (2) The information required to be provided by W. Va. Code § 22-6A-10(b) to a surface owner whose land will be used in conjunction with the drilling of a horizontal well; and (3) A proposed surface use and compensation agreement containing an offer of compensation for damages to the surface affected by oil and gas operations to the extent the damages are compensable under article six-b of this chapter. Additional information related to horizontal drilling may be obtained from the Secretary, at the WV Department of Environmental Protection headquarters, located at 601 57th Street, SE, Charleston, WV 25304 (304-926-0450) or by visiting www.dep.wv.gov/oil-andgas/pages/default.aspx.

Well Operator:	Northeast Natural Energy LLC	Address:	707 Virginia St. E.Suite 1200	
Telephone:	304-414-7060		Charleston, WV 25301	RECEIVED
Email:		Facsimile:		Office of Oll and Gas

Oil and Gas Privacy Notice:

AUG 19 2024

Operator Well No. Bunner 15H

The Office of Oil and Gas processes your personal information, such as name, address and telephone number, as part of our regulatory duties. Your personal information may be disclosed to other State agencies or third parties in the normal course of personal Protection needed to comply with statutory or regulatory requirements, including Freedom of Information Act requests. Our office writion appropriately secure your personal information. If you have any questions about our use or your personal information, please contact DEP's Chief Privacy Officer at <u>depprivacyofficer@wv.gov</u>.

API NO. 47-____ OPERATOR WELL NO. 15H Well Pad Name: Bunner

STATE OF WEST VIRGINIA DEPARTMENT OF ENVIRONMENTAL PROTECTION, OFFICE OF OIL AND GAS VOLUNTARY STATEMENT OF NO OBJECTION

Instructions to Persons Named on Page WW-6A

The well operator named on page WW-6A is applying for a permit from the State of West Virginia to conduct oil or gas well work. Well work permits are valid for twenty-four (24) months. Please contact the listed well operator and the Office of Oil and Gas if you do not own any interest in the listed surface tract.

Comment and Waiver Provisions

Pursuant to West Virginia Code § 22-6A-11(a), all persons described in subsection (b), section ten of this article may file written comments with the secretary as to the location or construction of the applicant's proposed well work within thirty days after the application is filed with the secretary.

Pursuant to West Virginia Code § 22-6A-8(b) No permit may be issued less than thirty days after the filing date of the application for any well work except plugging or replugging; and no permit for plugging or replugging may be issued less than five days after the filing date of the application except a permit for plugging or replugging a dry hole: *Provided*, That if the applicant certifies that all persons entitled to notice of the application under the provisions of subsection (b), section ten of this article have been served in person or by certified mail, return receipt requested, with a copy of the well work application, including the erosion and sediment control plan, if required, and the well plat, and further files written statements of no objection by all such persons, the secretary may issue the well work permit at any time.

VOLUNTARY STATEMENT OF NO OBJECTION

I, <u>Reger K. Hilliam</u>, hereby state that I have read the Instructions to Persons Named on Page WW-6A and the associated provisions listed above, and that I have received copies of a Notice of Application, an Application for a Well Work Permit on Form WW-6A and attachments consisting of pages one (1) through $\underline{12}$, including the erosion and sediment control plan, if required, and the well plat, all for proposed well work on the tract of land as follows:

required, and	me nem print, me eer pre-pre-		and the second second		
State:	West Virginia	UTM NAD 83	Easting:	567087.6	
County:	Monongalia	UTMINAD 03	Northing:	4390598.9	
District:	Clay	Public Road Ac	cess:	Upper Days Run Rd./CR 18	
Quadrangle:	Blacksville, WV	Generally used	farm name:	Bunner	
Watershed.	Dunkard Creek				

I further state that I have no objection to the planned work described in these materials, and I have no objection to a permit being issued on those materials.

*Please check the box that applies	FOR EXECUTION BY A NATURAL PERSON
Please check the box that applies	
□ SURFACE OWNER	Signature: Roger K. Williams Print Name: Roger K williams
□ SURFACE OWNER (Road and/or Other Disturbance)	Print Name: <u>Roger K W (TRAMS</u> Date: <u>7/19/2014</u>
□ SURFACE OWNER (Impoundments/Pits)	FOR EXECUTION BY A CORPORATION, ETC.
□ COAL OWNER OR LESSEE	Company:
\Box COAL OPERATOR	By:RECEIVED Its:Office of Oll and Gas
□ WATER PURVEYOR	Signature:
OPERATOR OF ANY NATURAL GAS STORAGE FIELD	Date: AUG 19 2024

Oil and Gas Privacy Notice:

WV Department of Environmental Protection

The Office of Oil and Gas processes your personal information, such as name, address and telephone number, as part of our regulatory duties. Your personal information may be disclosed to other State agencies or third parties in the normal course of business or as needed to comply with statutory or regulatory requirements, including Freedom of Information Act requests. Our office will appropriately secure your personal information. If you have any questions about our use or your personal information, please contact DEP's Chief Privacy Officer at <u>depprivacyofficer@wv.gov</u>.



WW-6AW (1-12)

06101

API NO. 47-OPERATOR WELL NO. 15H Well Pad Name: Bunner

STATE OF WEST VIRGINIA DEPARTMENT OF ENVIRONMENTAL PROTECTION, OFFICE OF OIL AND GAS **VOLUNTARY STATEMENT OF NO OBJECTION**

Instructions to Persons Named on Page WW-6A

The well operator named on page WW-6A is applying for a permit from the State of West Virginia to conduct oil or gas well work. Well work permits are valid for twenty-four (24) months. Please contact the listed well operator and the Office of Oil and Gas if you do not own any interest in the listed surface tract.

Comment and Waiver Provisions

Pursuant to West Virginia Code § 22-6A-11(a), all persons described in subsection (b), section ten of this article may file written comments with the secretary as to the location or construction of the applicant's proposed well work within thirty days after the application is filed with the secretary.

Pursuant to West Virginia Code § 22-6A-8(b) No permit may be issued less than thirty days after the filing date of the application for any well work except plugging or replugging; and no permit for plugging or replugging may be issued less than five days after the filing date of the application except a permit for plugging or replugging a dry hole: Provided, That if the applicant certifies that all persons entitled to notice of the application under the provisions of subsection (b), section ten of this article have been served in person or by certified mail, return receipt requested, with a copy of the well work application, including the erosion and sediment control plan, if required, and the well plat, and further files written statements of no objection by all such persons, the secretary may issue the well work permit at any time.

VOLUNTARY STATEMENT OF NO OBJECTION

, hereby state that I have read the Instructions to Persons Named on Page WW-6A and the associated Hale 1. provisions listed above, and that I have received copies of a Notice of Application, an Application for a Well Work Permit on Form , including the erosion and sediment control plan, if WW-6A and attachments consisting of pages one (1) through act of land as follows:

required, and	the well plat, all for proposed well work on the ti
State:	West Virginia
County:	Monongalia
District:	Clay
Quadrangle:	Blacksville, WV
Watershed:	Dunkard Creek

Easting: UTM NAD 83 Northing: Public Road Access: Generally used farm name:

567087.6	the second s
4390598.9	
Upper Days Run Rd./CR 18	
Bunner	

I further state that I have no objection to the planned work described in these materials, and I have no objection to a permit being issued on those materials.

*Please check the box that applies	FOR EXECUTION BY A NATURAL PERSON
□ SURFACE OWNER	Signature:
□ SURFACE OWNER (Road and/or Other Disturbance)	Print Name: Date:
□ SURFACE OWNER (Impoundments/Pits)	FOR EXECUTION BY A CORPORATION, ETC.
□ COAL OWNER OR LESSEE	Company: Phoenix Energy Resources LLC By: Other + HALE VR.
□ COAL OPERATOR	Its: <u>Mage</u> RECEIVED Office of Oil and Gas
□ WATER PURVEYOR	Signature: Joh & Hann AUG 19 2021
□ OPERATOR OF ANY NATURAL GAS STORAGE FIELD	WALD
	Environmental Protection

Oil and Gas Privacy Notice:

The Office of Oil and Gas processes your personal information, such as name, address and telephone number, as part of our regulatory duties. Your personal information may be disclosed to other State agencies or third parties in the normal course of business or as needed to comply with statutory or regulatory requirements, including Freedom of Information Act requests. Our office will appropriately secure your personal information. If you have any questions about our use or your personal information, please contact DEP's Chief Privacy Officer at depprivacyofficer@wv.gov.





WEST VIRGINIA DEPARTMENT OF TRANSPORTATION Division of Highways

Office of the District Engineer/Manager District Four

Post Office Box 4220 · Clarksburg, West Virginia 26302 · (304) 842-1500

Alanna J. Keller, P.E. Deputy Secretary of Transportation Deputy Commissioner of Highways Jimmy Wriston, P. E. Secretary of Transportation Commissioner of Highways

August 27, 2024

James A. Martin, Chief Office of Oil and Gas Department of Environmental Protection 601 57th Street, SE Charleston, WV 25304

Subject: DOH Permit for the Bunner Well Pad, Monongalia County Bunner 15H Well Site

Dear Mr. Martin,

This well site will be accessed from a DOH permit #04-2019-0982 which has been issued to Northeast Natural Energy, LLC for access to the State Road for a well site located off Monongalia County Route 18 SLS MP 3.98.

This operator is in compliance with §22-6A-20 of the WV Code. Operator has signed a STATEWIDE OIL AND GAS ROAD MAINTENANCE BONDING AGREEMENT and provided the required Bond. This operator is currently in compliance with the DOH OIL AND GAS POLICY dated March 6, 2023. This letter is valid for permitting purposes for one year from the date of this letter.

Very Truly Yours,

Lacy D. Platt

Lacy D. Pratt Central Office O&G Coordinator

Cc: Kristen Brooks Northeast Natural Energy, LLC OM, D-4 File



Planned Additives To Be Used In Fracturing Stimulations

	Purpose	Ingredients	Cemical Abstract Service Numner (CAS#)
rade Name	Carrier	Water	7732-18-5
Nater HCI, 10.1-15%	Acidizing	Hydrochloric Acid Water	7647-01-0 7732-18-5
Alpha 1427	Biocide	Alkyl Dimethyl Benzyl Ammonium Chloride (C12-16) Ethanol Glutaraldehyde Quaternary Ammonium Chloride Water	68424-85-1 64-17-5 111-30-8 7173-51-5 7732-18-5
Enzyme G-NE	Breaker	Hemicellulase Enzyme Concentrate Water	9025-56-3 7732-18-5
CI-14	Corrosion Inhibitor	Fatty Acids Methanol Olefin Polyozyalkylenes Propargyl Alcohol	NA 67-56-1 NA NA 107-19-7
GW-3LDF	Gelling Agent	Guar Gum Petroleum Distillate Blend	9000-30-0 CBI
EDW/ 10	Friction Reducer	Hydrotreated Light Distillate	64742-47-8
FRW-18 Ferrotrol 300L	Iron Crontrol	Citric Acid	77-92-9
Sand, White, 40/70	Proppant	Cystalline Silica (Quartz)	14808-60-7
Sand, White, 100 mesh	Proppant	Cystalline Silica (Quartz)	14808-60-7
Scaletrol 720	Scale Inhibitor	Diethylene Glycol	111-46-6

WV Department of Environmental Protection

RECEIVED Office of Oil and Gas

AUG 19 2024

WW-6A7 (6-12)		470610	1966		
OPERATOR:_	Northeast Natural Energy LL	WELL NO: 15H			
PAD NAME:_	Bunner		1		
REVIEWED E	BY: Hollie Medley	SIGNATURE: COL MER			
	WELL RESTRICTIO	NS CHECKLIST			
	HORIZONTAL	6A WELL			
Well Restrie	ctions				
\checkmark		ncluding any E&S Control Feature) to any or Wetland; OR			
	DEP Waiver and Permit Conditio	ns			
\checkmark	At Least 300 Feet from Pad and LOD (including any E&S Control Feature) to any Naturally Producing Trout Stream; OR				
	DEP Waiver and Permit Conditio	ns			
\checkmark	At Least 1000 Feet from Pad and LOD (Groundwater Intake or Public Water Sup	including any E&S Control Feature) to any oply; OR			
	DEP Waiver and Permit Condition	ons			
\checkmark	At Least 250 Feet from an Existing Wat Drilled; OR	er Well or Developed Spring to Well Being			
	Surface Owner Waiver and Reco	orded with County Clerk, OR			
	DEP Variance and Permit Condi	tions			
\checkmark	At Least 625 Feet from an Occupied Dv	velling Structure to Center of the Pad; OR			
	Surface Owner Waiver and Reco	orded with County Clerk, OR	RECEIVED Office of Oil and Gas		
	DEP Variance and Permit Cond	itions	AUG 19 2024		
\checkmark	At Least 625 Feet from Agricultural Bu of the Pad; OR	ildings Larger than 2500 Square Feet to the	WV Department of Giontriental Protection		
	Surface Owner Waiver and Rec	orded with County Clerk, OR			
	DEP Variance and Permit Cond	itions			

