

west virginia department of environmental protection

Office of Oil and Gas 601 57th Street, S.E. Charleston, WV 25304 (304) 926-0450 fax: (304) 926-0452

Harold D. Ward, Cabinet Secretary www.dep.wv.gov

Monday, March 7, 2022 PERMIT MODIFICATION APPROVAL Horizontal 6A / New Drill

SWN PRODUCTION COMPANY, LLC POST OFFICE BOX 12359

SPRING, TX 773914954

Re: Permit Modification Approval for CARL ROTTER OHI 10H 47-069-00328-00-00

Lateral Extension

SWN PRODUCTION COMPANY, LLC

The Office of Oil and Gas has reviewed the attached permit modification for the above referenced permit. The attached modification has been approved and well work may begin. Please be reminded that the oil and gas inspector is to be notified twenty-four (24) hours before permitted well work is commenced.

If there are any questions, please feel free to contact me at (304) 926-0450.

James A. Martin Chief

Operator's Well Number:
Farm Name:CARL ROTTER OHI 10H
CARL J & GRACE A ROTTERU.S. WELL NUMBER:
Horizontal 6A47-069-00328-00-00
New DrillDate Modification Issued:03/07/2022

Promoting a healthy environment.

470690032	28	3
-----------	----	---

API NO. 47-_____ OPERATOR WELL NO. Carl Rotter OHI 10H Well Pad Name: Carl Rotter OHI

WW-6B (04/15)

DEPAR	TMENT O	FENVIRON	MENTAL	WEST VIRG _ PROTECT RMIT APPI	ION,	<u>OFFICE OF OI TION</u>	L AND G	AS
i) Well Operato	or: SWN P	Production Co	o., LLC	49451292 Operator I		069-Ohio County	3-Liberty District	648-Valley Grove Quadrangle
2) Operator's W						Name: Carl F		
 Farm Name/ Elevation, cu 						post-construction		
5) Well Type	(a) Gas Oth e r	x				rground Storag		
	(b)If Gas	Home	x x	Dee	ep	Gay	/ne Olgitally Gayne Ke towski casae 200	Ligned by Mowing 2003.01
 Existing Pad Proposed Ta Target Formation- 	raat Format	ion(s) Depth(s), Antic , Target Top	ipated Thick	ness a I Base Tv	nd Expected Pr	ressure(s):	Associated Pressure- 4414
 8) Proposed To 9) Formation at 10) Proposed T 11) Proposed T 12) Approxima 13) Method to 14) Approxima 15) Approxima 16) Approxima 17) Does Propodirectly overlyic (a) If Yes, pro- 	t Total Verti Total Measur Iorizontal Lu the Fresh Wa Determine F the Saltwater the Coal Sear the Depth to osed well loo ing or adjace	cal Depth: <u>N</u> red Depth: <u>2</u> eg Length: <u>1</u> tter Strata Dep Fresh Water D Depths: <u>832</u> m Depths: <u>72</u> Possible Void cation contain ent to an active	farcellus 3344' 6295.43 ths: epths: <u>9</u> 2' Salinity 1' (coal m coal sea e mine? <u>Tunr</u> 721' Pitts	586' Salinity Prof y Profile Ana ine, karst, oth ms	lysis c her):	f Pottsville Sar	ndstone 721'	arby water well
		Seam:						

RECEIVED Office of Oil & Gas

MAR 04 2022

Page 1 of 3

WV Department of Environmental Protection

•

API NO. 47. 00 0 6 9 0 0 3 2 8

OPERATOR WELL NO. Cerl Rotter OHI 10H Well Pad Name: Cerl Rotter OHI

WW-6B (04/15)

18)

CASING AND TUBING PROGRAM

ТҮРЕ	<u>Size</u> (in)	<u>New</u> or Used	Grade	Weight per ft. (lb/ft)	FOOTAGE: For Drilling (ft)	INTERVALS: Left in Well (ft)	<u>CEMENT:</u> <u>Fill-up</u> (Cu. Ft.)/CTS
Conductor	20"	New	J-55	94#	126'	126'	CTS
Fresh Water	13 3/8"	New	H-40	48#	760'	760'	713 sx/CTS
Coal	See	Surface	Casing				
Intermediate	9 5/8"	New	J-55	36#	2168'	2168'	909 sx/CTS
Production	5 1/2"	New	P-110 HP	20#	23344'	23344'	Tail 4441(s)/ 1007 trails intertacted
Tubing				_			
Liners	<u> </u>						



ТҮРЕ	Size (in)	<u>Wellbore</u> Diameter (in)	<u>Wall</u> <u>Thickness</u> (in)	Burst Pressure (psi)	Anticipated Max. Internal Pressure (psi)	<u>Cement</u> <u>Type</u>	<u>Cement</u> <u>Yield</u> (cu. ft./k)
Conductor	20"	30"	0.25	2120	81	Class A	1.20/30% Excess
Fresh Water	13 3/8"	17.5"	0.380	2730	633	Class A	1.20/30% Excess
Coal	See	Surface	Casing				
Intermediate	9 5/8"	12 1/4"	0.352	3520	1768	Class A	1.19/40% Excess
Production	5 1/2"	8 3/4"-8 1/2"	0.361	14360	10500	Class A	1.19/5% Excess
Tubing	<u> </u>						
Liners							

PACKERS

Kind:		
Sizes:	 	
Depths Set:		

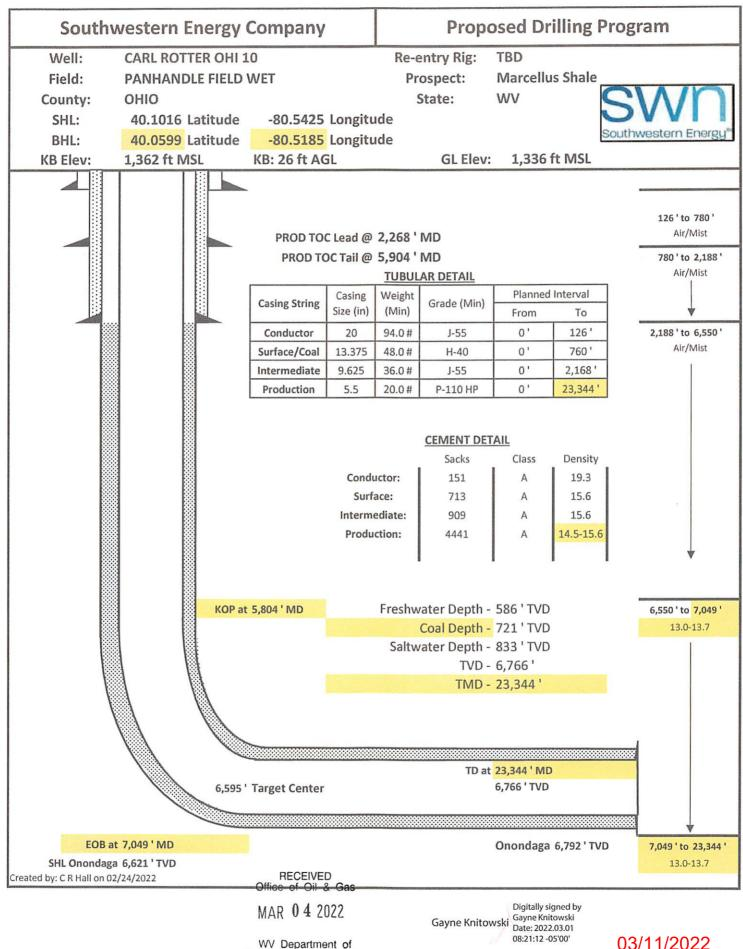
RECEIVED Office of Oil & Gas

MAR 04 2022

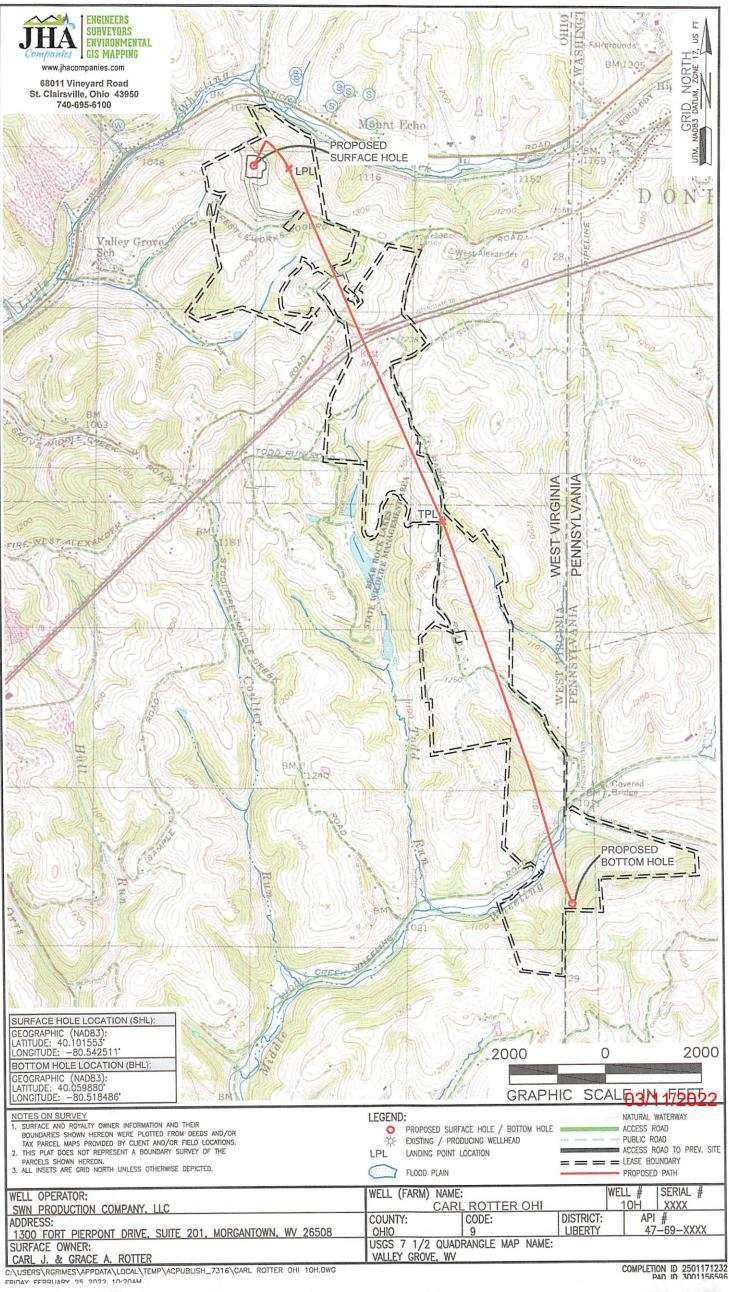
, , Page 2 of 3


WV Department of Environmental Protection

4706900328

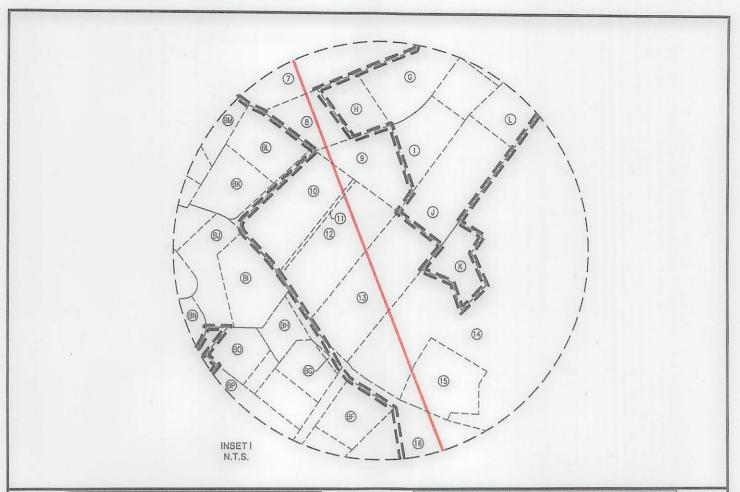


WV Department of Environmental Protection





DAY FERRILARY 25 2022 10-20AM



TRACT	SURFACE OWNER (5) / ROYALTY OWNER (R)	TAX PARCEL
1	ROTTER CARL J & GRACE A (S/R)	3-L11-54
TRACT	SURFACE OWNER	TAX PARCEL
2	GRIFFITH SHARON & WARREN	3-L11-60.1
3	WEST VIRGINIA DEPARTMENT OF TRANSPORTATION, DIVISION OF HIGHWAYS	REALTREE RD., FKA TRESTLEWORK ROGERS RD., AKA ROGERS ROAD
4	KLAGES LLOYD A JR.	3-L11-46.18
5	POWERS JEFFREY B	3-L11-46.20
6	KLAGES PROPERTIES LLC	3-L11-46.9
7	WOLEN JOHN J & MICHELLE L	3-L11-46.11
8	TUNNEL RIDGE LLC	3-L11-46.13
9	JSNE LLC (LOT 2)	3-L11-46.8
10	KOSOL JOSEPH JOHN JR., & LAURA JEAN	3-L11-48.4
11	TUNNEL RIDGE LLC	3-L11-48.5
12	TUNNEL RIDGE LLC	3-L11-48.2
13	TUNNEL RIDGE LLC	3-1.14-54
13	HALL ROBERT H. & LAURA L., HALL DAVID LEE & SANDRA SUE, PASCO THOMAS P. & MARY	3-L15-1.1
15	WOOD BRENTON R & KELLY S	3-L15-1.2
16	STATE OF WEST VIRGINIA, DEPARTMENT OF HIGHWAYS	INSTERSTATE 70
17	PAGENDARM PATRICA M.	3-115-2.2
18	MORGAN SALLY A	3-115-2.4
19	MORGAN SALLY A	3-115-2.8
20	WEST VIRGINIA DIVISION OF NATURAL RESOURCES	6-TS-2
21	DAVIS JOHN RICHARD JR., DAVIS DEBRA L., DAVIS JOSEPH DAVID	6-710-1
22	HORR DONNIE L., BRIGGS KAREN L., HORR GLENN B.	6-710-4
23	HORR DONNIE L & MICHELLE	6-T10-4.1
24	LEMMON JOSHUA, LEMMON MORGAN ASHLEY, LEMMON WADE LEE	6-T10-10
25	MOORE THOMAS E	680-005-00-00-0002-00
	ADJOINING OWNERS TABLE	Charles the second
TRACT	SURFACE OWNER	TAX PARCEL
A	NOLAN JOHN A JR	3-111-61
В	TUNNEL RIDGE LLC	3-112-32
С	WATKINS THERESA & MARK	3-111-60
D	TUNNEL RIDGE LLC	3-L12-25
E	JSNE LLC (LOT15)	3-L11-46.8
F	TUNNEL RIDGE LLC	3-L11-46.2
G	JSNE LLC (LOTS 5,7,9,11)	3-L11-45.8
н	TUNNEL RIDGE LLC	3-L11-46,19
1	TUNNEL RIDGE LLC	3-L11-46.12
	TUNNEL RIDGE LLC	3-L11-48,1
1		
J K	TUNNEL RIDGE LLC	3-L15-7
	KLAGES LLOYD A JR & AMY	3-L11-48.10
K	KLAGES LLOYD A JR & AMY KLAGES LLOYD A JR & AMY	3-L11-48.10 3-L12-30
K L	KLAGES LLOYD A JR & AMY KLAGES LLOYD A JR & AMY TUNNEL RIDGE LLC	3-L11-48.10 3-L12-30 3-L12-18.1
K L M	KLAGES LLOYD A JR & AMY KLAGES LLOYD A JR & AMY TUNNEL RIDGE LLC TUNNEL RIDGE LLC	3-L11-48.10 3-L12-30 3-L12-18.1 3-L12-18.2
K L M N	KLAGES LLOYD A JR & AMY KLAGES LLOYD A JR & AMY TUNNEL RIDGE LLC TUNNEL RIDGE LLC TRIPLE P LLC	3-L11-48.10 3-L12-30 3-L12-18.1 3-L12-18.2 3-L12-18
K L M N	KLAGES LLOYD A JR & AMY KLAGES LLOYD A JR & AMY TUNNEL RIDGE LLC TUNNEL RIDGE LLC	3-L11-48.10 3-L12-30 3-L12-18.1 3-L12-18.2 3-L12-18 3-L12-18.6
K L M N O P	KLAGES LLOYD A JR & AMY KLAGES LLOYD A JR & AMY TUNNEL RIDGE LLC TUNNEL RIDGE LLC TRIPLE P LLC	3-111-48.10 3-112-30 3-112-18.1 3-112-18.2 3-112-18 3-112-18.8 3-112-18.6 3-112-18.8
K L M N Q	KLAGES LLOYD A JR & AMY KLAGES LLOYD A JR & AMY TUNNEL RIDGE LLC TUNNEL RIDGE LLC TUNNEL RIDGE LLC TUNNER FRANCES A	3-111-48.10 3-112-30 3-112-18.1 3-112-18.2 3-112-18.8 3-112-18.6 3-112-18.8 3-112-18.8
K L N O P Q R	KLAGES LLOYD A JR & AMY KLAGES LLOYD A JR & AMY TUNNEL RIDGE LLC TUNNEL RIDGE LLC TUNNEL PLLC TURNER FRANCES A TRIPLE P LLC	3-111-48.10 3-112-30 3-112-18.1 3-12-18.2 3-112-18.6 3-112-18.6 3-112-18.8 3-112-18.9 3-112-18.9 3-112-18.9
K L M P Q R S	KLAGES LLOYD A JR & AMY KLAGES LLOYD A JR & AMY TUNNEL RIDGE LLC TUNNEL RIDGE LLC TUNNEL RIDGE LLC TUNNER FRANCES A TURKER FRANCES A TRIPLE P LLC TRIPLE P LLC	3-111-48.10 3-112-30 3-112-18.1 3-112-18.2 3-112-18.8 3-112-18.6 3-112-18.8 3-112-18.8

	ADJOINING OWNERS TABLE	
RACT	SURFACE OWNER	TAX PARCEL
x	ERNEST LAWRENCE F & DEBORAH K	3-L15-4.1
Y	OLIVER LUCAS B	3-L15-4
Z	JEWETT CLARENCE G AND TRACY	3-L15-4.2
AA	TUNNEL RIDGE LLC	3-L15-4.6
AB	TUNNEL RIDGE LLC	3-L15-4.4
AC	BRIGGS KAREN LYNN & HENRY WILLIAM	6-T10-4.2
AD	HORR DONNIE L & GLENN B & KAREN L BRIGGS,	680-005-00-00-0003-00
AE	HANCHER MATTHEW W,	680-005-00-00-0010-00
AF	DUNN WILLIAM C & SALLIE A,	680-005-00-00-0010-02
AG	BECK DONALD L SR & SANDRA E	680-005-00-00-0010-01
		680-005-00-00-0014-03
AH	SZAFRANIEC ANDREW D HAGAN DAVID E & CLAIRE M FAMILY TR DAVID E &	560-003-00-00-0014-03
Al	CLAIRE M HAGAN TRUSTEES HAGAN DAVID E & CLAIRE M FAMILY TR DAVID E &	680-005-00-00-0001-01
AJ	CLAIRE M HAGAN TRUSTEES	680-005-00-00-0001-00
AK	ALDERMAN ROY M	6-710-11.4
AL.	ALDERMAN ROY M	6-T10-11.6
AM	KRUPINSKI MARK	6-T10-5.6
AN	KRUPINSKI MARK D & JAN M	6-T10-5
AO	ASHTON BETH A JACOBS DOUGLAS E	6-T10-9
AP	RICHEY DONALD EDWARD JR RICHEY CHRISTINE	6-T10-5.9
AQ	WINESBURG J. MICHAEL	6-T10-5.4
AR	WILD LIFE LEAGUE OF OHIO CO	6-T10-2
AS	DAVIS JOHN R JR & ADA I	G-T5-6
AT	DAVIS JOHN RICHARD & ADA I	6-T5-2.3
ΑU	DAVIS JOHN RICHARD JR. & ADA I	6-T5-2.1
AV	GIVENS HERSCHEL L. & JONES DOROTHY 5.	6-15-2.2
w	WEST VIRGINIA DIVISION OF NATURAL RESOURCES	6-T5-1
AX	WEST VIRGINIA DEPT NAT RES	3-L14-29
AY	NIETZELT EDWARD L	3-114-38
AZ	ERNEST KELLY MICHAEL	3-L14-35
		3-L14-31.5
BA	ERNEST DEBORAH J	3-L14-34
BB	ERNEST DEBORAH J	
BC	TULLY JAMES M & VERONICA	3-114-31.1
BD	TULLY JAMES M	
BE	TULLY JAMES M & VERONICA	3-L14-31.2
BF	TUNNEL RIDGE, LLC	3-1.14-39
BG	NUNES ANDREW J	3-L11-48.9
BH	MARKING JOHN E & TINA J	3-1.11-48.3
81	OHIO RIVER COLLIERIES COMPANY (LOTS 1&2)	3-L11-46.3
BJ	MOORE SCOTT E & LEAH (LOTS 3&5)	3-L11-46.10
BK	TUNNEL RIDGE LLC	3-L11-48.13
BL	TUNNEL RIDGE LLC	3-1.11-48.6
BM	TUNNEL RIDGE LLC (LOTS 21-23&25)	3-L11-46.17
BN	HOMESTEAD FARMS LLC (LOTS 6-11&16-20)	3-L11-46
BO	TUNNEL RIDGE, LLC	3-L11-46.7
BP	HENDERSON DENNIS C & MURPHY PATRICIA A	3-L14-53
BQ	TUNNEL RIDGE LLC	3-114-51
	TUNNEL RIDGE LLC	3-L14-52.1
BR	DEAN LAWRENCE J II & JANET S	3-114-49
BS		3-114-21
BT	WATSON GARY L	
BU	HEINRICH EARNEST J. III & ANGELA R.	3-L14-22
BV	WATSON GARY L	3-L11-55.1
BW	WEASE DUANE L & RHONDA L	3-L11-55.2
BX	DAVIS DONNA EVANS & WEASE RHONDA EVANS	3-L11-49
BY	ROTTER C J & GRACE A	3-L11-53
BZ	ROTTER C J & GRACE A	3-L11-52
CA	DAVIS DONNA E & DANIEL R	3-L11-50
CB	DAVIS DONNA EVANS & DANIEL R	3-111-49.2
CC	ROTTER CARL J & GRACE A	3-111-64
CD	SCHMIDT TODD R	03:11-46.22

REVISIONS:	COMPANY:	SWN Production Company, LLC		Production Company TM
	OPERATOR'S WELL #:	CARL ROTTER OHI 10H		DATE: 02-25-2022 API NO: 47-069-XXXXX DRAWN BY:R. GRIMES
	DISTRICT: LIBERTY	COUNTY: OHIO	STATE: WV	SCALE: N/A DRAWING NO:2018-0153 WELL LOCATION PLAT
Learning and the second se		and an and a second		COMPLETION ID 2501171232 PAD ID 3001156596

WW-6A1 (5/13) Operator's Well No. Carl Rotter OHI 10H

INFORMATION SUPPLIED UNDER WEST VIRGINIA CODE Chapter 22, Article 6A, Section 5(a)(5) IN LIEU OF FILING LEASE(S) AND OTHER CONTINUING CONTRACT(S)

Under the oath required to make the verification on page 1 of this Notice and Application, I depose and say that I am the person who signed the Notice and Application for the Applicant, and that –

- (1) the tract of land is the same tract described in this Application, partly or wholly depicted in the accompanying plat, and described in the Construction and Reclamation Plan;
- (2) the parties and recordation data (if recorded) for lease(s) or other continuing contract(s) by which the Applicant claims the right to extract, produce or market the oil or gas are as follows:

Lease Name or Number	Grantor, Lessor, etc.	Grantee, Lessee, etc.	Royalty	Book/Page
S	ee Exhibit			

Acknowledgement of Possible Permitting/Approval In Addition to the Office of Oil and Gas

The permit applicant for the proposed well work addressed in this application hereby acknowledges the possibility of the need for permits and/or approvals from local, state, or federal entities in addition to the DEP, Office of Oil and Gas, including but not limited to the following:

- WV Division of Water and Waste Management
- WV Division of Natural Resources WV Division of Highways
- U.S. Army Corps of Engineers
- U.S. Fish and Wildlife Service
- County Floodplain Coordinator

The applicant further acknowledges that any Office of Oil and Gas permit in no way overrides, replaces, or nullifies the need for other permits/approvals that may be necessary and further affirms that all needed permits/approvals should be acquired from the appropriate authority before the affected activity is initiated.

	Well Operator:	SWN Production Company, LLC.	
RECEIVED	By:	BOUL	_
Office of Oil & Gas	Its:	Senior Landman	
MAR 04 2022			

WV Department of Environmental Protection

Page 1 of _____ 03/11/2022

EXHIBIT "A" Attached to and made a part of the State of West Virginia Oil and Gas Permit Form, WW-6A1, by SWN Production Company, LLC, Operator Carl Rotter OHI 10H Ohio County, West Virginia

#	TMP	LESSOR	LESSEE	ROYALTY	BK/PG
1)	3-L11-54	Carl J. and Grace A. Rotter, husband and wife	Chesapeake Appalachia, L.L.C. SWN Production Company, LLC	12.50%	791/16 885/248
2)	3-L11-60.1	Lloyd A. Klages and Bertha L. Klages, his wife	Great Lakes Energy Partners, L.L.C. Chesapeake Appalachia, L.L.C. SWN Production Company, LLC	12.50%	778/278 808/521 883/515
3)	Realtree Rd FKA Trestlework Rogers Rd. AKA Rogers Road	West Virginia Department of Transportation, Division of Highways	SWN Production Company, LLC	20.00%	986/226
4)	3-L11-46.18	Lloyd A. Klages and Bertha L. Klages, his wife	Great Lakes Energy Partners, L.L.C. Chesapeake Appalachia, L.L.C. SWN Production Company, LLC	12.50%	778/278 808/521 883/515
5)	3-L11-46.20	Lloyd A. Klages and Bertha L. Klages, his wife	Great Lakes Energy Partners, L.L.C. Chesapeake Appalachia, L.L.C. SWN Production Company, LLC	12.50%	778/278 808/521 883/515
6)	3-L11-46.9	Lloyd A. Klages and Bertha L. Klages, his wife	Great Lakes Energy Partners, L.L.C. Chesapeake Appalachia, L.L.C. SWN Production Company, LLC	12.50%	778/278 808/521 883/515
7)	3-L11-46.11	Lloyd A. Klages and Bertha L. Klages, his wife	Great Lakes Energy Partners, L.L.C. Chesapeake Appalachia, L.L.C. SWN Production Company, LLC	12.50%	778/278 808/521 883/515
8)	3-L11-46.13	Lloyd A. Klages and Bertha L. Klages, his wife	Great Lakes Energy Partners, L.L.C. Chesapeake Appalachia, L.L.C. SWN Production Company, LLC	12.50%	778/278 808/521 883/515



EXHIBIT "A"

Attached to and made a part of the State of West Virginia Oil and Gas Permit Form, WW-6A1, by SWN Production Company, LLC, Operator Carl Rotter OHI 10H Ohio County, West Virginia

9)	3-L11-46.8	Lloyd A. Klages and Bertha L. Klages, his wife	Great Lakes Energy Partners, L.L.C.	12.50%	778/278
			Chesapeake Appalachia, L.L.C.		808/521
			SWN Production Company, LLC		883/515
10)	3-L11-48.4	Jonathan T. Greer and Stacy J. Greer, husband and wife	Chesapeake Appalachia, L.L.C.	18.00%	868/104
			SWN Production Company, LLC		883/778
11)	3-L11-48.5	The Nancy A. Rasor Separate Property Trust Dated January 1,	SWN Production Company, LLC	18.00%	990/573
		2003, as Amended October 15, 2014			
12)	3-L11-48.2	Nancy A. Rasor Separate Property Trust dtd January 1, 2003,	SWN Production Company, LLC	18.00%	936/224
		Amended October 15, 2014			
13)	3-L14-54	William R. White and Doris R. White, husband and wife	Chesapeake Appalachia, L.L.C.	14.00%	857/209
			SWN Production Company, LLC		883/754
14)	3-L15-1.1	Frances L. Hall, a widow (Life Estate Interest), Robert H. Hall and	Chesapeake Appalachia, L.L.C.	18.00%	817/638
		Laura L. Hall, husband and wife (Remainder Interest), David Lee	SWN Production Company, LLC		885/548
		Hall and Sandra Sue Hall, husband and wife (Remainder Interest)	,		
		Mary Pasco and Thomas P. Pasco, wife and husband (Remainder			
_		Interest)			_
15)	3-L15-1.2	Brenton R. Wood and Kelly S. Wood, husband and wife	SWN Production Company, LLC	16.00%	931/138
16)	170	Brenton R. Wood and Kelly S. Wood, husband and wife	SWN Production Company, LLC	16.00%	931/138
		Joseph F. Pagendarm and Patricia M. Pagendarm, husband and	TriEnergy, Inc.	12.50%	788/687
		wife	TriEnergy Holdings, LLC		791/171
			Chesapeake Appalachia, L.L.C.		798/653
			SWN Production Company, LLC		885/272

EXHIBIT "A"

Attached to and made a part of the State of West Virginia OII and Gas Permit Form, WW-6A1, by SWN Production Company, LLC, Operator Carl Rotter OHI 10H Ohio County, West Virginia

17)	3-L15-2.2	Joseph F. Pagendarm and Patricia M. Pagendarm, husband and	TriEnergy, Inc.	12.50%	788/687
		wife	TriEnergy Holdings, LLC		791/1 71
			Chesapeake Appalachia, L.L.C.		798/653
			SWN Production Company, LLC		885/272
18)	3-L15-2.4	Sally A. Morgan, single	American Petroleum Partners	19.00%	935/286
			Operating, LLC		
			SWN Production Company, LLC		980/572
19)	3-L15-2.8	Sally A. Morgan, single	American Petroleum Partners	19.00%	935/286
			Operating, LLC		
			SWN Production Company, LLC		980/572
20)	6-T5-2	State of West Virginia, Department of Commerce, Division of	SWN Production Company, LLC	15.00%	974/449
		Natural Resources		-	
21)	6-T10 -1	John Richard Davis Jr. and Ada I. Davis, husband and wife	American Petroleum Partners	19.00%	936/149
			Operating, LLC		
			SWN Production Company, LLC		980/572
		Debra L. Davis, a widow	American Petroleum Partners	19.00%	935/274
			Operating, LLC		
			SWN Production Company, LLC		980/572
		Joseph David Davis and D'Arcy B. Davis, husband and wife	American Petroleum Partners	19.00%	936/168
			Operating, LLC		
			SWN Production Company, LLC		980/572

EXHIBIT "A" Attached to and made a part of the State of West Virginia Oil and Gas Repetition The SWN Production Company, LLC, Operator Carl Rotter OH ALE Ohio County, West Virginia

22)	6-T10-4	Patricia A. Clark, a single woman	Chesapeake Appalachia, L.L.C.	18.00%	822/512
			SWN Production Company, LLC		885/105
23)	6-T10-4.1	Donnie L. Horr and Michelle Horr, husband and wife	American Petroleum Partners	19.00%	935/282
			Operating, LLC		
			SWN Production Company, LLC		980/572
24)	6-T10-10	Joshua Owen Lemmon, a single man	Chesapeake Appalachia, L.L.C.	18.00%	846/591
			SWN Production Company, LLC		885/416
		Morgan Ashley Lemmon, a single woman	Chesapeake Appalachia, L.L.C.	18.00%	846/583
			SWN Production Company, LLC		885/416
		Wade Lee Lemmon, a single man	Chesapeake Appalachia, L.L.C.	18.00%	846/587
		-	SWN Production Company, LLC		885/416
25)	680-005-00-00-0002-00	Thomas E. Moore, single	Range Resources - Appalachia, LLC	18.00%	201214008
			SWN Production Company, LLC		201928636



SWN Production Company, LLC 1300 Fort Plerpont Dr, Ste 201 Morgantown, WV 26508 Tel; 304 884 1610 Fax: 304 471 2497 www.swn.com



February 28, 2022

Mr. Charles Brewer WV DEP Office of Oil & Gas 601 57th St., SE Charleston, WV 25304

RE: SWN's proposed New Well: Carl Rotter OHI 10H in Ohio County, West Virginia, Drilling under Trestleworks Rogers Road, Interstate 70, Stoolfire-West Alexander Road, Bear Rock Road, Parks Road, Masteller Road, and Old CR.39.

Dear Mr. Brewer

SWN Production Company, LLC ("SWN") is applying for a drilling permit for the above referenced well. The State of West Virginia has raised some concern as to SWN's right to drill under Trestleworks Rogers Road, Interstate 70, Stoolfire-West Alexander Road, Bear Rock Road, Parks Road, Masteller Road, and Old CR.39. Please be advised that SWN has leased all mineral owners under said route as it relates to the above-referenced well and unit.

Thank you.

Sincerely,

BOJE

Bradley Wilson Senior Landman SWN Production Company, LLC



The Right People doing the Right Things, wisely investing the pach few from our underlying hasters, will accute doubted and +®



SWN Production Company, LLC 1300 Fort Pierpont Dr, Ste 201 Morgantown, WV 26508 Tel: 304 884 1610 Fax: 304 471 2497 www.swn.com

March 3, 2022

Mr. Charles Brewer Office of Oil & Gas 601 57th Street Charleston, WV 25304

RE: Proposed Expedited Modification:

Carl Rotter OHI 10H \Rightarrow 69-00328

Dear Mr. Brewer:

Enclosed please find the required documents to modify this well. We would like to extend the lateral. This well is situated on the Rotters's property, in Ohio County, West Virginia.

RECEIVED Office of Oil and Gas

MAR

Enclosed you will find:

-6B -Updated WBD -New Mylar -New 6A1

WV Department of Environmental Protection

4 2022

If you have any questions or desire additional information, please me at 304-884-1613

Thank you.

Sincerely,

Buttany Woody

Brittany Woody Senior Regulatory Analyst Southwestern Energy Production Company, LLC



The Right Reprie dial of the Dight Things, wisely investing the cash flow from our underlying Assets, will create Value+®



Stansberry, Wade A <wade.a.stansberry@wv.gov>

03/11/2022

1/1

Expedited Horizontal H6A Well Work Permit API: 47-069-00328)

1 message

 Stansberry, Wade A <wade.a.stansberry@wv.gov>
 Tue, Mar 8, 2022 at 11:21 AM

 To: Brittany Woody <Brittany_Woody@swn.com>, liz_gee@swn.com, THOFFMAN@wvassessor.com, "Gayne J. Knitowski" <gayne.j.knitowski@wv.gov>

I have attached a copy of the newly issued well permit number. This will serve as your copy.

47-069-00328 - CARL ROTTER OHI 10H

If you have any questions, then please contact us here at the Office of Oil and Gas.

Thank you,

Wade A. Stansberry Environmental Resource Specialist 3 West Virginia Department of Environmental Protection Office of Oil & Gas 601 57th St. SE Charleston, WV 25304 (304) 926-0499 ext. 41115 (304) 926-0452 fax Wade.A.Stansberry@wv.gov

2 attachments

47-069-00328 - mod.pdf 2976K

BIR-8 Blank.pdf