

west virginia department of environmental protection

Office of Oil and Gas 601 57<sup>th</sup> Street, S.E. Charleston, WV 25304 (304) 926-0450 fax: (304) 926-0452

Jim Justice , Governor Austin Caperton , Cabinet Secretary www.dep.wv.gov

Thursday, June 15, 2017 WELL WORK PERMIT Horizontal 6A / New Drill

JAY-BEE OIL & GAS, INC. (A) 1720 RT. 22 E

UNION, NJ 070830000

Re: Permit approval for P2N2U 47-073-02565-00-00

This well work permit is evidence of permission granted to perform the specified well work at the location described on the attached pages and located on the attached plat, subject to the provisions of Chapter 22 of the West Virginia Code of 1931, as amended, and all rules and regulations promulgated thereunder, and to any additional specific conditions and provisions outlined in the pages attached hereto. Notification shall be given by the operator to the Oil and Gas Inspector at least 24 hours prior to the construction of roads, locations, and/or pits for any permitted work. In addition, the well operator shall notify the same inspector 24 hours before any actual well work is commenced and prior to running and cementing casing. Spills or emergency discharges must be promptly reported by the operator to 1-800-642-3074 and to the Oil and Gas Inspector.

Please be advised that form WR-35, Well Operators Report of Well Work is to be submitted to this office within 90 days of completion of permitted well work, as should form WR-34 Discharge Monitoring Report within 30 days of discharge of pits, if applicable. Failure to abide by all statutory and regulatory provisions governing all duties and operations hereunder may result in suspension or revocation of this permit and, in addition, may result in civil and/or criminal penalties being imposed upon the operators.

Per 35 CSR 4-5.2.g this permit will expire in two (2) years from the issue date unless permitted well work is commenced. If there are any questions, please feel free to contact me at (304) 926-0450.

James A. Martin Chief

Operator's Well Number: P2N2U Farm Name: MORGAN VALLEY FARMS U.S. WELL NUMBER: 47-073-02565-00-00 Horizontal 6A / New Drill Date Issued: 6/15/2017

Promoting a healthy environment.

API Number: 73-02545

## **PERMIT CONDITIONS**

West Virginia Code § 22-6A-8(d) allows the Office of Oil and Gas to place specific conditions upon this permit. Permit conditions have the same effect as law. Failure to adhere to the specified permit conditions may result in enforcement action.

#### **CONDITIONS**

- 1. This proposed activity may require permit coverage from the United States Army Corps of Engineers (USACE). Through this permit, you are hereby being advised to consult with USACE regarding this proposed activity.
- 2. If the operator encounters an unanticipated void, or an anticipated void at an unanticipated depth, the operator shall notify the inspector within 24 hours. Modifications to the casing program may be necessary to comply with W. Va. Code § 22-6A-5a (12), which requires drilling to a minimum depth of thirty feet below the bottom of the void, and installing a minimum of twenty (20) feet of casing. Under no circumstance should the operator drill more than one hundred (100) feet below the bottom of the void or install less than twenty (20) feet of casing below the bottom of the void.
- 3. When compacting fills, each lift before compaction shall not be more than 12 inches in height, and the moisture content of the fill material shall be within limits as determined by the Standard Proctor Density test of the actual soils used in specific engineered fill, ASTM D698, Standard Test Method for Laboratory Compaction Characteristics of Soil Using Standard Effort, to achieve 95 % compaction of the optimum density. Each lift shall be tested for compaction, with a minimum of two tests per lift per acre of fill. All test results shall be maintained on site and available for review.
- 4. Operator shall install signage per § 22-6A-8g (6) (B) at all source water locations included in their approved water management plan within 24 hours of water management plan activation.
- 5. Oil and gas water supply wells will be registered with the Office of Oil and Gas and all such wells will be constructed and plugged in accordance with the standards of the Bureau for Public Health set forth in its Legislative rule entitled *Water Well Regulations*, 64 C.S.R. 19. Operator is to contact the Bureau of Public Health regarding permit requirements. In lieu of plugging, the operator may transfer the well to the surface owner upon agreement of the parties. All drinking water wells within fifteen hundred feet of the water supply well shall be flow tested by the operator upon request of the drinking well owner prior to operating the water supply well.
- 6. Pursuant to the requirements pertaining to the sampling of domestic water supply wells/springs the operator shall, no later than thirty (30) days after receipt of analytical data provide a written copy to the Chief and any of the users who may have requested such analyses.
- 7. 24 hours prior to the initiation of the completion process the operator shall notify the Chief or his designee.
- 8. During the completion process the operator shall monitor annular pressures and report any anomaly noticed to the chief or his designee immediately.
- 9. If any explosion or other accident causing loss of life or serious personal injury occurs in or about a well or well work on a well, the well operator or its contractor shall give notice, stating the particulars of the explosion or accident, to the oil and gas inspector and the Chief, within 24 hours of said accident.
- 10. During the casing and cementing process, in the event cement does not return to the surface, the oil and gas inspector shall be notified within 24 hours.

API Number: 13-02565

## **PERMIT CONDITIONS**

11. The operator shall provide to the Office of Oil and Gas the dates of each of the following within 30 days of their occurrence: completion of construction of the well pad, commencement of drilling, cessation of drilling, completion of any other permitted well work, and completion of the well. Such notice shall be provided by sending an email to DEPOOGNotify@wv.gov.

-



west virginia department of environmental protection

Oil and Gas Conservation Commission 601 57<sup>th</sup> Street, SE Charleston, WV 25304 (304)926-0499, Ext 1656 Jim Justice, Governor Barry K. Lay, Chairman dep.wv.org

May 22, 2017

Department of Environmental Protection Office of Oil and Gas Charleston, WV 25304

RE: Application for Deep Well Permit – API #47-073-02565

COMPANY: Jay-Bee Oil and Gas, Inc.

FARM: Morgan Valley Farms, Inc. – P2N2U

COUNTY: <u>Pleasants</u> DISTRICT: <u>Union</u> QUAD: <u>Bens Run</u>

The deep well review of the application for the above company is <u>Approved to drill to Trenton for</u> Point Pleasant completion.

The applicant has complied with the provision of Chapter 22C-9, of the Code of West Virginia, nineteen hundred and thirty-one (1931), as amended, Oil and Gas Conservation Commission as follows:

- 1. Comments to Notice of Deviation filed? No
- 2. Provided a certified copy of duly acknowledged and recorded consent and easement form from all surface owners; yes
- Provided a tabulation of all deep wells within one mile of the proposed location, including the API number of all deep wells, well name, and the name and address of the operator; yes Docket 245-234 Exception location hearing
- 4. Provided a plat showing that the proposed location is a distance of <u>400+</u> feet from the nearest lease line or unit boundary and showing the following wells drilled to or capable of producing from the objective formation within 3,000 feet of the proposed location.

Sincerely,

**Cindy Raines** Administrator

\*API 47-073-02557 P2N4U 1574' \*API 47-073-02569 P2S5U P2 pad \*API 47-073-02561 P2S6U P2 pad; already issued \*API 47-073-02567 P3S3U within 3000' \*API 47-073-02560 P3N2U within 3000' \*API 47-073-02563 P3S2U within 3000'

Promoting a healthy environment.

06/16/2017

WW-6B (04/15)

| API NO. 47-013-023 | 267   |
|--------------------|-------|
| OPERATOR WELL NO.  | P2N2U |
| Well Pad Name: P2  | _     |

STATE OF WEST VIRGINIA DEPARTMENT OF ENVIRONMENTAL PROTECTION, OFFICE OF OIL AND GAS WELL WORK PERMIT APPLICATION

| 1) Well Operator: Jay-Bee O   | il & Gas, Inc.    | 24610             | Pleasants                             | Union                 | Ben's Run 7.5' |
|---|-------------------|-------------------|---------------------------------------|-----------------------|----------------|
|   |                   | Operator ID       | County                                | District              | Quadrangle     |
| 2) Operator's Well Number: P2   | 2N2U              | Well              | Pad Name: P2                          |                       |                |
| 3) Farm Name/Surface Owner:   | Morgan Valley     | Farms Public      | Road Access: Be                       | ech Run R             | d / CR 36      |
| 4) Elevation, current ground:   | 722.5             | Elevation, propo  | sed post-construc                     | tion: 712.2           |                |
| 5) Well Type (a) Gas X<br>Other   | Oil               | l                 | Inderground Stor                      | nge                   |                |
|   | allow             | Deep              | X                                     |                       | 5              |
| 6) Existing Pad: Yes or No No   | rizontal X        |                   |                                       | DMg                   | 46/14/17       |
| 7) Proposed Target Formation(s<br>Point Pleasant: 10,590' Depth,                      | s), Depth(s), Ant | 1                 | · · · · · · · · · · · · · · · · · · · |                       |                |
| 8) Proposed Total Vertical Dept   | th: 10,875' TVE   | D, 10,590' TVD (  | Horizontal sectio                     | n)                    |                |
| 9) Formation at Total Vertical I  | Depth: Trenton    | (TVD) Point Pl    | easant (Horizont                      | al)                   |                |
| 10) Proposed Total Measured D   | epth: 21,016'     |                   |                                       |                       |                |
| 11) Proposed Horizontal Leg Le  | ength: 8,565'     |                   |                                       |                       |                |
| 12) Approximate Fresh Water S   | strata Depths:    | 110'              |                                       |                       |                |
| <ul><li>13) Method to Determine Fresh</li><li>14) Approximate Saltwater Dep</li></ul> |                   | Middle Island C   | Creek                                 |                       |                |
| 15) Approximate Coal Seam De  | epths: N/A        |                   |                                       |                       |                |
| 16) Approximate Depth to Poss   | ible Void (coal 1 | nine, karst, othe | ·): N/A                               |                       |                |
| 17) Does Proposed well location<br>directly overlying or adjacent to                  |                   |                   | N                                     | ° X                   |                |
| (a) If Yes, provide Mine Info:  | Name:             |                   | Office                                | of Oil and            | d Gas          |
| The constraints of the constraints  | Depth:            |                   |                                       |                       |                |
|   | Seam:             |                   | JL                                    | JN 1 4 201            | /              |
|   | Owner:            |                   | WV D                                  | epartme<br>nental Pro | nt of otection |

WW-6B (04/15)

18)

#### CASING AND TUBING PROGRAM

| TYPE         | Size<br>(in) | <u>New</u><br><u>or</u><br><u>Used</u> | <u>Grade</u> | <u>Weight per ft.</u><br>(lb/ft) | <u>FOOTAGE: For</u><br><u>Drilling (ft)</u> | INTERVALS:<br>Left in Well<br>(ft) | <u>CEMENT:</u><br><u>Fill-up</u><br>(Cu. Ft.)/CTS |
|--------------|--------------|--|--------------|----------------------------------|---|------------------------------------|---|
| Conductor    | 26           | New                                    | A500         | 85 lb./ft                        | 30'   | 30'                                | CTS 49 Cu. Ft.                                    |
| Fresh Water  | 20           | New                                    | J55          | 94 lb./ft                        | 300'  | 300'                               | CTS 288 Cu. Ft.                                   |
| Coal         | 13 3/8       | New                                    | J55          | 61 lb./ft                        | 1,800'                                      | 1,800'                             | CTS 1,250 Cu. Ft.                                 |
| Intermediate | 9 5/8        | New                                    | HCP-110      | 47 lb./ft                        | 7,100'                                      | 7,100'                             | 1,910 Cu. Ft.                                     |
| Production   | 5 1/2        | New                                    | P110         | 23 lb./ft                        | 21,016'                                     | 21,016'                            | 4,585 Cu. Ft.                                     |
| Tubing       | N/A          |  |              |                                  |   |                                    |   |
| Liners       | N/A          |  |              |                                  |   |                                    |   |

## DMH 6/14/17

API NO. 47-073-02565

Well Pad Name: P2

OPERATOR WELL NO. P2N2U

| TYPE         | Size (in) | <u>Wellbore</u><br>Diameter (in) | <u>Wall</u><br><u>Thickness</u><br>(in) | Burst Pressure<br>(psi) | Anticipated<br>Max. Internal<br>Pressure (psi) | <u>Cement</u><br><u>Type</u> | <u>Cement</u><br><u>Yield</u><br>(cu. ft./k) |
|--------------|-----------|----------------------------------|---|-------------------------|--|------------------------------|--|
| Conductor    | 26        | 30                               | .375                                    | N/A                     | 50   | Class A                      | 1.18-1.20                                    |
| Fresh Water  | 20        | 24                               | .438                                    | 2,110                   | 1,000  | Class A                      | 1.18-1.20                                    |
| Coal         | 13 3/8    | 17 1/2                           | .480                                    | 3,090                   | 1,500  | Class A                      | 1.18-1.24                                    |
| Intermediate | 9 5/8     | 12 1/4                           | .472                                    | 9,440                   | 2,000  | Class A                      | 1.18-3.00                                    |
| Production   | 5 1/2     | 8 1/2                            | .415                                    | 16,800                  | 2,500  | Type 1 Cement                | 1.36-2.08                                    |
| Tubing       | N/A       | · ·                              |   |                         |  |                              |  |
| Liners       | N/A       |                                  |   |                         | RECEIVED<br>Office of Oil and Gas              |                              |  |

## JUN 1 4 2017

#### WV Department of Environmental Protection PACKERS Kind: N/A Sizes: N/A Depths Set: N/A

WW-6B (10/14)

| API NO. 47-013-02565    |  |
|-------------------------|--|
| OPERATOR WELL NO. P2N2U |  |
| Well Pad Name: P2       |  |

#### 19) Describe proposed well work, including the drilling and plugging back of any pilot hole:

Drill vertical section of this well into the Trenton for logging purposes and to gather information. After that is complete we will plug back the well with a solid cement plug to from TD to KOP, effectively plugging the Trenton formation, and drill a Horizontal section through the Point Pleasant formation.

DMH 6/14/17

20) Describe fracturing/stimulating methods in detail, including anticipated max pressure and max rate:

+/- 200' per stage using 8,000bbls of water per stage and approx. 180,000-200,000lbs. of sand Friction reducer at a 1.0gpt ratio Scale inhibitor at a .25gpt ratio biocide for prevention of bacteria growth at a .25gpt ratio and 2000 gallons of 15% acid @ 70-80BPM with pressure ranging from 6,000 to 11,000PSI. The use of a gelling agent and a breaker may be used if needed throughout the fracturing process. Water and sand will make up approximately 99% of the fluid used to stimulate with.

| 21 | ) Total Are | a to be | disturbed, | including roa | ds, stockpile a | rea, pits, etc | ., (acres): | 11.84 |
|----|-------------|---------|------------|---------------|-----------------|----------------|-------------|-------|
|----|-------------|---------|------------|---------------|-----------------|----------------|-------------|-------|

22) Area to be disturbed for well pad only, less access road (acres): 7.65

#### 23) Describe centralizer placement for each casing string:

Conductor: None Surface:1 on joint above shoe and then one every 4th joint to surface Intermediate 2 Strings: 1 on joint above shoe and then on every 4th joint to surface Production: Horizontal every 42' Spiral Centralizer, Curve - every 84' Spiral Centralizer. Vertical every 500' to surface

| 24) Describe all cement additives associated with each cement type:   | RECEIVED<br>Office of Oil and Gas |
|---|-----------------------------------|
| Conductor: Class A no additives   |                                   |
| Surface: Class A Cement, 2% Calcium Chloride, 1/4# flake<br>Intermediate 1: Class A Cement 2% Calcium Chloride, 1/4# flake<br>Intermediate 2: | JUN 1 4 2017                      |
| Production: Type1 Cement, Fly Ash, Barite, Finetol 300L, R-3 Celio Flake, CD-32, FL-62  | WV Department of                  |
|   | Environmental Protection          |

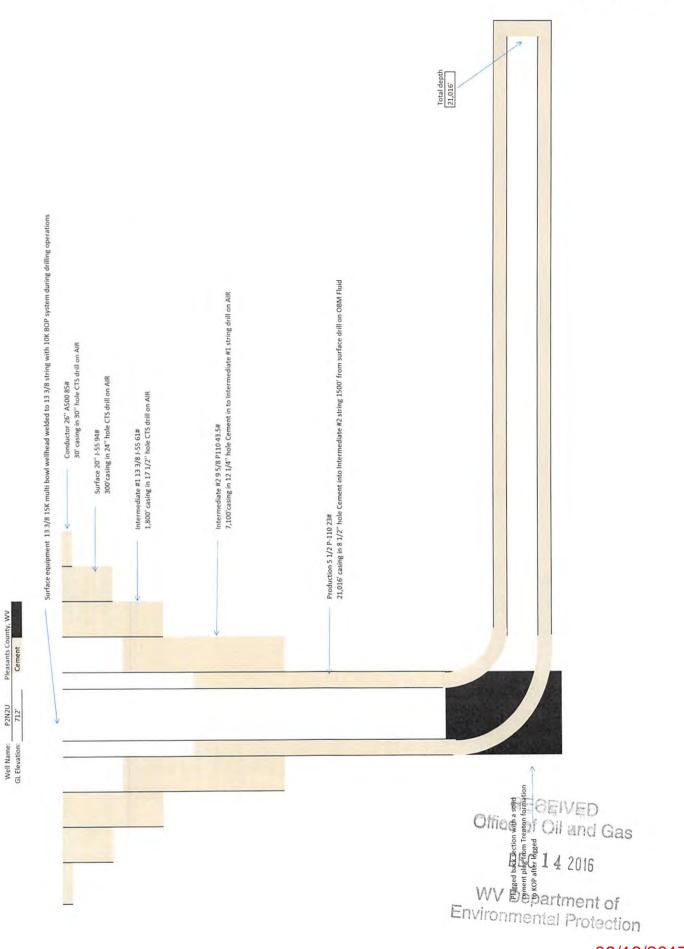
25) Proposed borehole conditioning procedures:

Air Hole: 24" 17 1/2" & 12 1/4" - Circulate until clean with air. If soaping, slug then dry.

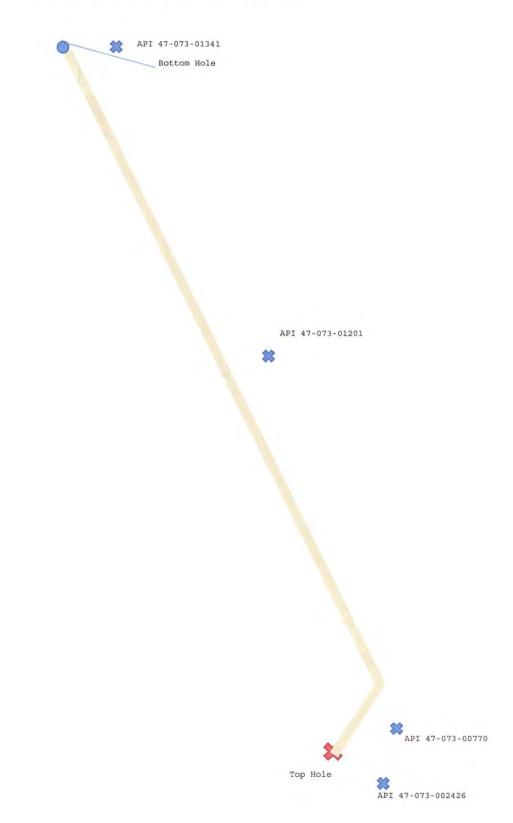
8 1/2" Hole drilled on fluid for the 5 1/2" casing will be circulated 5-6 bottoms up and minimum of 2 heavy weighted sweeps will be pumped to ensure all cuttings are circulated continued until no cuttings are retrieved

\*Note: Attach additional sheets as needed.





06/16/2017



Well-Site Safety Plan Anti-Collision Schematic

#### Area of Review P2N2U - API Pending

|  | API<br>47-073-02426<br>Elev. 647'  | API<br>073-00770<br>Elev. 687'   | API<br>073-01201<br>Elev. 905'   | API<br>073-01341<br>Elev. 920'   |
|--|--|--|--|--|
|  |  | TD 2,524'<br>Gordon  |  |  |
|  |  |  |  |  |
|  |  |  | TD 3,528'<br>Lower Huron   | TD 3,498'<br>Lower Huron   |
|  | TD 5,834'<br>Marcellus   |  |  |  |
| Operator   |  | Triad Hunter   | Lower Huron  | Lower Huron<br>Wliiam &  |
| Operator<br>Well Name  | Marcellus  | Triad Hunter   | Lower Huron  | Lower Huron  |
|  | Marcellus<br>Triad Hunter  |  | Lower Huron<br>BKX<br>Prosepcting  | Lower Huron<br>Wliiam &<br>Debra Metz  |
| Well Name<br>Perforated  | Marcellus<br>Triad Hunter<br>Lanford 508   | 2  | Lower Huron<br>BKK<br>Prosepting<br>7  | Lower Huron<br>Wliiam &<br>Debra Metz<br>1   |
| Well Name<br>Perforated  | Marcellus<br>Triad Hunter<br>Lanford 508<br>Marcellus  | 2<br>Gordon  | Lower Huron<br>BKK<br>Prosepcting<br>7<br>Lower Huron  | Lower Huron<br>Wliiam &<br>Debra Metz<br>1<br>Lower Huron  |
| Well Name<br>Perforated  | Marcellus<br>Triad Hunter<br>Lanford 508<br>Marcellus<br>Elk<br>Alexander<br>Benson  | 2<br>Gordon<br>Gantz   | Lower Huron<br>BKK<br>Prosepting<br>7<br>Lower Huron<br>Warren   | Lower Huron<br>Wliiam &<br>Debra Metz<br>1<br>Lower Huron<br>Warren  |
| Well Name<br>Perforated  | Marcellus<br>Triad Hunter<br>Lanford 508<br>Marcellus<br>Elk<br>Alexander  | 2<br>Gordon<br>Gantz<br>Berea  | Lower Huron<br>BKK<br>Prosepcting<br>7<br>Lower Huron<br>Warren<br>Gordon  | Lower Huron<br>Wliiam &<br>Debra Metz<br>1<br>Lower Huron<br>Warren<br>Gordon  |
| Well Name<br>Perforated  | Marcellus<br>Triad Hunter<br>Lanford 508<br>Marcellus<br>Elk<br>Alexander<br>Benson  | 2<br>Gordon<br>Gantz<br>Berea<br>Weir<br>Big Injun<br>Keener   | Lower Huron<br>BKX<br>Prosepcting<br>7<br>Lower Huron<br>Warren<br>Gordon<br>Gantz   | Lower Huron<br>Wliiam &<br>Debra Metz<br>1<br>Lower Huron<br>Warren<br>Gordon<br>Gantz   |
| Well Name<br>Perforated  | Marcellus<br>Triad Hunter<br>Lanford 508<br>Marcellus<br>Elk<br>Alexander<br>Benson<br>Riley   | 2<br>Gordon<br>Gantz<br>Berea<br>Weir<br>Big Injun   | Lower Huron<br>BKX<br>Prosepcting<br>7<br>Lower Huron<br>Warren<br>Gordon<br>Gantz<br>Berea  | Lower Huron<br>Wliiam &<br>Debra Metz<br>1<br>Lower Huron<br>Warren<br>Gordon<br>Gantz<br>Berea  |
| Well Name<br>Perforated  | Marcellus<br>Triad Hunter<br>Lanford 508<br>Marcellus<br>Elk<br>Alexander<br>Benson<br>Riley<br>Speechley  | 2<br>Gordon<br>Gantz<br>Berea<br>Weir<br>Big Injun<br>Keener   | Lower Huron<br>BKK<br>Prosepcting<br>7<br>Lower Huron<br>Warren<br>Gordon<br>Gantz<br>Berea<br>Weir  | Lower Huron<br>Wliiam &<br>Debra Metz<br>1<br>Lower Huron<br>Warren<br>Gordon<br>Gantz<br>Berea<br>Weir  |
| Well Name<br>Perforated<br>Formations                              | Marcellus<br>Triad Hunter<br>Lanford 508<br>Marcellus<br>Elk<br>Alexander<br>Benson<br>Riley<br>Speechley<br>Warren<br>Gordon  | 2<br>Gordon<br>Gantz<br>Berea<br>Weir<br>Big Injun<br>Keener<br>Big Lime   | Lower Huron<br>BKK<br>Prosepcting<br>7<br>Lower Huron<br>Warren<br>Gordon<br>Gantz<br>Berea<br>Weir<br>Big Injun   | Lower Huron<br>Wliiam &<br>Debra Metz<br>1<br>Lower Huron<br>Warren<br>Gordon<br>Gantz<br>Berea<br>Weir<br>Big Injun   |
| Well Name<br>Perforated<br>Formations<br>Unperforated<br>Producing | Marcellus<br>Triad Hunter<br>Lanford 508<br>Marcellus<br>Elk<br>Alexander<br>Benson<br>Riley<br>Speechley<br>Warren<br>Gordon  | 2<br>Gordon<br>Gantz<br>Berea<br>Weir<br>Big Injun<br>Keener<br>Big Lime<br>Maxon                                  | Lower Huron<br>BKK<br>Prosepting<br>7<br>Lower Huron<br>Warren<br>Gordon<br>Gantz<br>Berea<br>Weir<br>Big Injun<br>Keener  | Lower Huron<br>Wliiam &<br>Debra Metz<br>1<br>Lower Huron<br>Warren<br>Gordon<br>Gantz<br>Berea<br>Weir<br>Big Injun<br>Keener   |
| Well Name<br>Perforated<br>Formations                              | Marcellus<br>Triad Hunter<br>Lanford 508<br>Marcellus<br>Elk<br>Alexander<br>Benson<br>Riley<br>Speechley<br>Warren<br>Gordon<br>Gantz   | 2<br>Gordon<br>Gantz<br>Berea<br>Weir<br>Big Injun<br>Keener<br>Big Lime<br>Maxon<br>Big Dunkard                   | Lower Huron<br>BKK<br>Prosepcting<br>7<br>Lower Huron<br>Warren<br>Gordon<br>Gantz<br>Berea<br>Weir<br>Big Injun<br>Keener<br>Big Lime   | Lower Huron<br>Wliiam &<br>Debra Metz<br>1<br>Lower Huron<br>Warren<br>Gordon<br>Gantz<br>Berea<br>Weir<br>Big Injun<br>Keener<br>Big Lime   |
| Well Name<br>Perforated<br>Formations<br>Unperforated<br>Producing | Marcellus<br>Triad Hunter<br>Lanford 508<br>Marcellus<br>Elk<br>Alexander<br>Benson<br>Riley<br>Speechley<br>Warren<br>Gordon<br>Gantz<br>Berea  | 2<br>Gordon<br>Gantz<br>Berea<br>Weir<br>Big Injun<br>Keener<br>Big Lime<br>Maxon<br>Big Dunkard<br>Little Dunkard | Lower Huron<br>BKK<br>Prosepcting<br>7<br>Lower Huron<br>Warren<br>Gordon<br>Gantz<br>Berea<br>Weir<br>Big Injun<br>Keener<br>Big Lime<br>Maxon                                  | Lower Huron<br>Wliiam &<br>Debra Metz<br>1<br>Lower Huron<br>Warren<br>Gordon<br>Gantz<br>Berea<br>Weir<br>Big Injun<br>Keener<br>Big Lime<br>Maxon                                  |
| Well Name<br>Perforated<br>Formations<br>Unperforated<br>Producing | Marcellus<br>Triad Hunter<br>Lanford 508<br>Marcellus<br>Elk<br>Alexander<br>Benson<br>Riley<br>Speechley<br>Warren<br>Gordon<br>Gantz<br>Berea<br>Weir<br>Big Injun<br>Keener                                     | 2<br>Gordon<br>Gantz<br>Berea<br>Weir<br>Big Injun<br>Keener<br>Big Lime<br>Maxon<br>Big Dunkard<br>Little Dunkard | Lower Huron<br>BKX<br>Prosepcting<br>7<br>Lower Huron<br>Warren<br>Gordon<br>Gantz<br>Berea<br>Weir<br>Big Injun<br>Keener<br>Big Lime<br>Maxon<br>Big Dunkard                   | Lower Huron<br>Wliiam &<br>Debra Metz<br>1<br>Lower Huron<br>Warren<br>Gordon<br>Gantz<br>Berea<br>Weir<br>Big Injun<br>Keener<br>Big Lime<br>Maxon<br>Big Dunkard                   |
| Well Name<br>Perforated<br>Formations<br>Unperforated<br>Producing | Marcellus<br>Triad Hunter<br>Lanford 508<br>Marcellus<br>Elk<br>Alexander<br>Benson<br>Riley<br>Speechley<br>Warren<br>Gordon<br>Gantz<br>Berea<br>Weir<br>Big Injun<br>Keener<br>Big Lime                         | 2<br>Gordon<br>Gantz<br>Berea<br>Weir<br>Big Injun<br>Keener<br>Big Lime<br>Maxon<br>Big Dunkard<br>Little Dunkard | Lower Huron<br>BKK<br>Prosepcting<br>7<br>Lower Huron<br>Warren<br>Gordon<br>Gantz<br>Berea<br>Weir<br>Big Injun<br>Keener<br>Big Lime<br>Maxon<br>Big Dunkard<br>Little Dunkard | Lower Huron<br>Wliiam &<br>Debra Metz<br>1<br>Lower Huron<br>Warren<br>Gordon<br>Gantz<br>Berea<br>Weir<br>Big Injun<br>Keener<br>Big Lime<br>Maxon<br>Big Dunkard<br>Little Dunkard |
| Well Name<br>Perforated<br>Formations<br>Unperforated<br>Producing | Marcellus<br>Triad Hunter<br>Lanford 508<br>Marcellus<br>Elk<br>Alexander<br>Benson<br>Riley<br>Speechley<br>Warren<br>Gordon<br>Gantz<br>Berea<br>Weir<br>Big Injun<br>Keener<br>Big Lime<br>Maxon                | 2<br>Gordon<br>Gantz<br>Berea<br>Weir<br>Big Injun<br>Keener<br>Big Lime<br>Maxon<br>Big Dunkard<br>Little Dunkard | Lower Huron<br>BKK<br>Prosepcting<br>7<br>Lower Huron<br>Warren<br>Gordon<br>Gantz<br>Berea<br>Weir<br>Big Injun<br>Keener<br>Big Lime<br>Maxon<br>Big Dunkard<br>Little Dunkard | Lower Huron<br>Wliiam &<br>Debra Metz<br>1<br>Lower Huron<br>Warren<br>Gordon<br>Gantz<br>Berea<br>Weir<br>Big Injun<br>Keener<br>Big Lime<br>Maxon<br>Big Dunkard<br>Little Dunkard |
| Well Name<br>Perforated<br>Formations<br>Unperforated<br>Producing | Marcellus<br>Triad Hunter<br>Lanford 508<br>Marcellus<br>Elk<br>Alexander<br>Benson<br>Riley<br>Speechley<br>Warren<br>Gordon<br>Gantz<br>Berea<br>Weir<br>Big Injun<br>Keener<br>Big Lime<br>Maxon<br>Big Dunkard | 2<br>Gordon<br>Gantz<br>Berea<br>Weir<br>Big Injun<br>Keener<br>Big Lime<br>Maxon<br>Big Dunkard<br>Little Dunkard | Lower Huron<br>BKK<br>Prosepcting<br>7<br>Lower Huron<br>Warren<br>Gordon<br>Gantz<br>Berea<br>Weir<br>Big Injun<br>Keener<br>Big Lime<br>Maxon<br>Big Dunkard<br>Little Dunkard | Lower Huron<br>Wliiam &<br>Debra Metz<br>1<br>Lower Huron<br>Warren<br>Gordon<br>Gantz<br>Berea<br>Weir<br>Big Injun<br>Keener<br>Big Lime<br>Maxon<br>Big Dunkard<br>Little Dunkard |
| Well Name<br>Perforated<br>Formations<br>Unperforated<br>Producing | Marcellus<br>Triad Hunter<br>Lanford 508<br>Marcellus<br>Elk<br>Alexander<br>Benson<br>Riley<br>Speechley<br>Warren<br>Gordon<br>Gantz<br>Berea<br>Weir<br>Big Injun<br>Keener<br>Big Lime<br>Maxon                | 2<br>Gordon<br>Gantz<br>Berea<br>Weir<br>Big Injun<br>Keener<br>Big Lime<br>Maxon<br>Big Dunkard<br>Little Dunkard | Lower Huron<br>BKK<br>Prosepcting<br>7<br>Lower Huron<br>Warren<br>Gordon<br>Gantz<br>Berea<br>Weir<br>Big Injun<br>Keener<br>Big Lime<br>Maxon<br>Big Dunkard<br>Little Dunkard | Lower Huron<br>Wliiam &<br>Debra Metz<br>1<br>Lower Huron<br>Warren<br>Gordon<br>Gantz<br>Berea<br>Weir<br>Big Injun<br>Keener<br>Big Lime<br>Maxon<br>Big Dunkard<br>Little Dunkard |

#### **DEEP WELL ADDITIONAL REQUIREMENTS**

Below is a list of anticipated freshwater, saltwater, oil and gas, hydrogen sulfide, thief zones, high pressure and volume zones and their expected depths

- Freshwater 375' (estimated)
- Big Injun 1,800' (estimated)
- Gordon 2,700' (estimated)
- Benson 4,800' (estimated)
- Marcellus 6,525' (estimated) Possible H2S Zones:
- Onondaga 6,700' (estimated)
- Huntersville 7,125' (estimated)
- Oriskany 7,575' (estimated)
- Helderburg 7,700' (estimated)
- Newburg 8,825' (estimated)
- Medina 9,825' (estimated)
- Utica 10,590' (estimated)

Below is our casing program for this well:

| ТҮРЕ         | Size   | New o<br>Used | r Grade              | Weight<br>per ft. | FOOTAGE:<br>For Drilling | INTERVALS:<br>Left in Well | CEMENT: Fill -up<br>(Cu. Ft.) |  |
|--------------|--------|---------------|----------------------|-------------------|--------------------------|----------------------------|-------------------------------|--|
| Conductor    | 26     | New           | A500                 | 85 lb./ft         | 30'                      | 30'                        | CTS 49 Cu. Ft.                |  |
| Fresh Water  | 20     | New           | J55                  | 94 lb./ft         | 300'                     | 300'                       | CTS 288 Cu. Ft.               |  |
| Coal         | 13 3/8 | New           | J55                  | 61 lb./ft         | 1,800'                   | 1,800'                     | CTS 1,250 Cu. Ft.             |  |
| Intermediate | 9 5/8  | New           | HCP-110              | 47 lb./ft         | 7,100'                   | 7,100'                     | 1,910 Cu. Ft.                 |  |
| Production   | 5 1/2  | New           | P110                 | 23 lb./ft         | 21,016'                  | 21,016'                    | 4,585 Cu. Ft.                 |  |
| ТҮРЕ         | Size   |               | Vellbore<br>Diameter | Wall<br>Thickness | Burst<br>Pressure (psi)  | Cement Type                | Cement Yield<br>(cu. ft./k)   |  |
| Conductor    | 26     | 6 30          |                      | .375              | N/A                      | Class A                    | 1.18-1.20                     |  |
| Fresh Water  | 20     | 2             | .4                   | .438              | 2,110                    | Class A                    | 1.18-1.20                     |  |
| Coal         | 13 3/8 | 1             | 7 1/2                | .480              | 3,090                    | Class A                    | 1.18-1.24                     |  |
| Intermediate | 9 5/8  | 1             | 2 1/4                | .472              | 9,440                    | Class A                    | 1.18-3.00                     |  |
| Production   | 5 1/2  | 8             | 1/2                  | .415              | 16,800                   | Type 1                     | 1.36-2.08                     |  |

#### **Deep Well Flaring Operations Standards**

(Operations and Process Completed by Jay-Bee Oil & Gas, Inc.)

We do not anticipate using flaring for flow-back of the well. However, in the drilling process flaring may be used in situations required for safely drilling the well.

#### 1. Purpose

• This procedure shall apply to the commissioning of Surface Well Testing equipment

## **P2N2U**

# WELL SITE SAFETY PLAN

JAY-BEE OIL & GAS, INC

REGEIVED Office of Oil and Gas

DEC 1 4 2016

WV Department of Environmental Protection

06/16/2017

|  |   | Pleasants   | County E                                       | mergen              | cy Contacts   |  |
|--|---|---|--|---------------------|---|--|
| Entity   | Contact   | 24 Hour Contact   | Secondary Contact                              | Personal Contact    | Location  | Email  |
| DEP Inspector  | Justin Snyder   | 681-313-6995  | 304-926-0440                                   |                     |   | justin.p.snyder@wv.gov   |
| Warning Point & 911 Center   | Central Communications  | 304-684-3957  |  |                     |   |  |
| Sheriff  | D. Wayne Wilson   | 304-684-2885  |  |                     | 305 Barkwill St., St. Marys, WV 26170                           |  |
| EPC  | Ed Sapp   | 304-455-6960  |  |                     |   |  |
| ЮН   | Susan Fought  | 304-483-3709  | 304-420-4646                                   |                     | 624 Depot St., Parkersburg, WV 26101                            | susan.k.fought@wv.gov  |
| State Police   | Detachment  | 304-455-0913  |  |                     | RR2 Box 505 New Martinsville, WV                                |  |
| St. Marys Fire Department  | Danny DeMoss  | 304-684-7122  |  |                     | 209 Clay St., St. Marys, WV 26170                               |  |
| Belmont Fire Department  | Randy Whitehair   | 304-665-7401  |  |                     | 3rd St., Belmont, WV 26134                                      |  |
| 14 19 19 19  | 1   | Tyler Co  | ounty Em                                       | ergency             | Contacts  |  |
| Entity   | Contact   | 24 Hour Contact   | Secondary Contact                              | Personal Contact    | Location  | Email  |
| DEP Inspector  | Justin Snyder   | 681-313-6995  | 304-926-0440                                   |                     |   | justin.p.snyder@wv.gov   |
| Warning Point & 911 Center   | Dispatch Center   | 304-758-2911  | 304-758-4275                                   | 304-771-8678        | 121 Court St. Middlebourne, WV                                  | sarge 202@hotmail.com  |
| Sheriff  | Bob Kendle  | 304-758-4229  | 304-758-4275                                   | 304-337-9036        | PO Bx 7 Middlebourne, WV  | sarge 202@hotmail.com  |
| LEPC   | Tom Cooper  | 304-771-3674  | 304-758-5155                                   |                     |   | tjcooper@frontier.com  |
| DOH  | Doug Hays   | 304-843-4057  | 304-843-4000                                   |                     | 1 DOT Drive Moundsville, WV                                     |  |
| State Police   | Detachment  | 304-455-0913  | 301 010 1000                                   |                     | RR2 Box 505 New Martinsville, WV                                |  |
|  |   | 304-758-4066  |  |                     | General Delivery, Alma, WV                                      |  |
| Alma Fire Department   | Johnny Miller   | 304-758-4349  |  |                     | PO Box 67, Middlebourne, WV                                     |  |
| Middlebourne Fire Dept.  | Bryan Taylor  | 304-758-2391  |  |                     | HC 74 Box 123A, Alma, WV  |  |
| Shirley Fire Department  | James Wade  | 304-652-7131  |  |                     | 121 Maple Lane, Sistersville, WV                                |  |
| Sistersville Fire Department   | Steve Leasure   |   |  |                     |   |  |
|  |   | Jay-E   | Bee Emerg                                      | gency Co            | ntacts  |  |
| Entity   | Contact   | 24 Hour Contact   | Secondary Contact                              | Personal Contact    | Location  | Email  |
| Field Supervisor   | Travis Yost   | 304-904-1035  |  | · · · · · · · · · · | Weston, WV  | tyost@jaybeeoil.com  |
| Office Manager   | Shane Dowell  | 304-904-1700  | 304-615-1823                                   | And the second      | Belpre, OH  | sdowell@jaybeeoil.com  |
| Field Supervisor   | Jim Layfield  | 304-904-2821  | 304-628-3678                                   |                     | Cairo, WV   | jimlayfield@jaybeeoil.com  |
| Frac Supervisor  | Terry Coleman   | 304-679-8516  | 304-628-3111                                   |                     | Middlebourne, WV  | tcoleman@jaybeeoil.com   |
|  |   | 304-904-8625  | 740-373-8939                                   |                     | Marietta, OH  | rlemasters@jaybeeoil.com   |
| Toolpusher   | Roy Lemasters   |   |  |                     |   | inclinasters a lay becomeoning   |
|  | Delmas Wilson   | 304-904-2822  | 304-477-3451                                   |                     | Burnt House, WV   | dwilson@jaybeeoil.com  |
|  |   | 304-904-2822<br>304-904-0456  | 304-477-3451                                   |                     |   |  |
| Welltender Manager   | Delmas Wilson   |   | 304-477-3451<br>304-628-3111                   |                     | Burnt House, WV   | dwilson@jaybeeoil.com  |
| Welltender Manager<br>Toolpusher   | Delmas Wilson<br>Kevin Carpenter  | 304-904-0456<br>740-885-9635  | 304-628-3111                                   | ergency C           | Burnt House, WV<br>Clarksburg, WV<br>Davisville, WV             | dwilson@jaybeeoil.com<br>kcarpenter@jaybeeoil.com  |
| Welltender Manager<br>Toolpusher   | Delmas Wilson<br>Kevin Carpenter  | 304-904-0456<br>740-885-9635  |  | ergency C           | Burnt House, WV<br>Clarksburg, WV<br>Davisville, WV             | dwilson@jaybeeoil.com<br>kcarpenter@jaybeeoil.com  |
| Welltender Manager<br>Toolpusher<br>Directional Supervisor<br>Entity   | Delmas Wilson<br>Kevin Carpenter<br>Andrew Neill  | 304-904-0456<br>740-885-9635<br>Contra  | <sup>304-628-3111</sup>                        |                     | Burnt House, WV<br>Clarksburg, WV<br>Davisville, WV<br>Contacts | dwilson@jaybeeoil.com<br>kcarpenter@jaybeeoil.com<br>aneill@jaybeeoil.com  |
| Welltender Manager<br>Toolpusher<br>Directional Supervisor<br>Entity<br>AES  | Delmas Wilson<br>Kevin Carpenter<br>Andrew Neill<br>Contact<br>Titus Robinson   | 304-904-0456<br>740-885-9635<br>Contra<br>24 Hour Contact   | <sup>304-628-3111</sup>                        |                     | Burnt House, WV<br>Clarksburg, WV<br>Davisville, WV<br>Contacts | dwilson@jaybeeoil.com<br>kcarpenter@jaybeeoil.com<br>aneill@jaybeeoil.com<br>Email<br><u>Email</u><br><u>Titus.Robinson@AESFluids.com</u>  |
| Welltender Manager<br>Toolpusher<br>Directional Supervisor<br>Entity<br>AES<br>UWS   | Delmas Wilson<br>Kevin Carpenter<br>Andrew Neill<br>Contact<br>Titus Robinson<br>Harry Berry  | 304-904-0456<br>740-885-9635<br>Contra<br>24 Hour Contact<br>304-871-1805<br>304-552-7264   | 304-628-3111<br>actor Eme<br>Secondary Contact |                     | Burnt House, WV<br>Clarksburg, WV<br>Davisville, WV<br>Contacts | dwilson@jaybeeoil.com<br>kcarpenter@jaybeeoil.com<br>aneill@jaybeeoil.com<br>Email   |
| Welltender Manager<br>Toolpusher<br>Directional Supervisor<br>Entity<br>AES<br>UWS<br>AOS                                  | Delmas Wilson<br>Kevin Carpenter<br>Andrew Neill<br>Contact<br>Titus Robinson<br>Harry Berry<br>Marc Marshall                           | 304-904-0456<br>740-885-9635<br>Contra<br>24 Hour Contact<br>304-871-1805<br>304-552-7264<br>740-336-1728                                 | 304-628-3111<br>actor Eme<br>Secondary Contact |                     | Burnt House, WV<br>Clarksburg, WV<br>Davisville, WV<br>Contacts | dwilson@jaybeeoil.com         kcarpenter@jaybeeoil.com         aneill@jaybeeoil.com         Email         Titus.Robinson@AESFluids.com         harryberry@universalwellhead.co   |
| Welltender Manager<br>Toolpusher<br>Directional Supervisor<br>Entity<br>AES<br>UWS<br>AOS<br>Baker Hughes                  | Delmas Wilson<br>Kevin Carpenter<br>Andrew Neill<br>Contact<br>Titus Robinson<br>Harry Berry<br>Marc Marshall<br>Bob Todd               | 304-904-0456<br>740-885-9635<br>Contra<br>24 Hour Contact<br>304-871-1805<br>304-552-7264<br>740-336-1728<br>304-669-8565                 | 304-628-3111<br>actor Eme<br>Secondary Contact |                     | Burnt House, WV<br>Clarksburg, WV<br>Davisville, WV<br>Contacts | dwilson@jaybeeoil.com         kcarpenter@jaybeeoil.com         aneill@jaybeeoil.com         Email         Titus.Robinson@AESFluids.com         harryberry@universalwellhead.com         marc@appalservices.com         robert.todd@bakerhughes.com                                       |
| Welltender Manager<br>Toolpusher<br>Directional Supervisor<br>Entity<br>AES<br>UWS<br>AOS<br>Baker Hughes<br>Miller Supply | Delmas Wilson<br>Kevin Carpenter<br>Andrew Neill<br>Contact<br>Titus Robinson<br>Harry Berry<br>Marc Marshall<br>Bob Todd<br>Troy/Scott | 304-904-0456<br>740-885-9635<br>Contra<br>24 Hour Contact<br>304-871-1805<br>304-552-7264<br>740-336-1728<br>304-669-8565<br>304-373-6806 | 304-628-3111<br>actor Eme<br>Secondary Contact |                     | Burnt House, WV<br>Clarksburg, WV<br>Davisville, WV<br>Contacts | dwilson@jaybeeoil.com         kcarpenter@jaybeeoil.com         aneill@jaybeeoil.com         Email         Titus.Robinson@AESFluids.com         harryberry@universalwellhead.co         marc@appalservices.com         robert.todd@bakerhughes.com         scraycraft@kenmillersupply.com |
| Welltender Manager<br>Toolpusher<br>Directional Supervisor<br>Entity<br>AES<br>UWS<br>AOS<br>Baker Hughes                  | Delmas Wilson<br>Kevin Carpenter<br>Andrew Neill<br>Contact<br>Titus Robinson<br>Harry Berry<br>Marc Marshall<br>Bob Todd               | 304-904-0456<br>740-885-9635<br>Contra<br>24 Hour Contact<br>304-871-1805<br>304-552-7264<br>740-336-1728<br>304-669-8565                 | 304-628-3111<br>actor Eme<br>Secondary Contact |                     | Burnt House, WV<br>Clarksburg, WV<br>Davisville, WV<br>Contacts | dwilson@jaybeeoil.com         kcarpenter@jaybeeoil.com         aneill@jaybeeoil.com         Email         Titus.Robinson@AESFluids.com         harryberry@universalwellhead.co         marc@appalservices.com         robert.todd@bakerhughes.com  |

#### Sycamore Street, Saint Marys, WV 26170 to 945 Beech Run, Friendly, WV 26146

Drive 13.6 miles, 23 min

73-02565



#### Sycamore Street

Saint Marys, WV 26170

| 1  | 1. | Head north on 3rd St toward Cherry St |        |
|----|----|---------------------------------------|--------|
|    |    |                                       | 0.2 mi |
| t  | 2. | Continue onto WV-2 N/2nd St           |        |
|    |    | Continue to follow WV-2 N             |        |
|    |    |                                       | 7.4 mi |
|    | 3. | Turn right onto Arvilla Rd            |        |
|    |    |                                       | 4.0 mi |
| -  | 4. | Turn right to stay on Arvilla Rd      |        |
| P. |    |                                       | 1.1 mi |
| -  | 5. | Turn left onto Beech Run              |        |
| 7  | 5. |                                       | 1.0 mi |
|    |    |                                       |        |

#### 945 Beech Run

Friendly, WV 26146

These directions are for planning purposes only. You may find that construction projects, traffic, weather, or other events may cause conditions to differ from the map results, and you should plan your route accordingly. You must obey all signs or notices regarding your route.

| the state of the second |      | 22 |   | 5             | 251 | J |
|-------------------------|------|----|---|---------------|-----|---|
| API Number              | 47 - | 73 | - | $\mathcal{O}$ | 256 | • |

5

Operator's Well No. P2N2U

#### STATE OF WEST VIRGINIA DEPARTMENT OF ENVIRONMENTAL PROTECTION OFFICE OF OIL AND GAS

#### FLUIDS/ CUTTINGS DISPOSAL & RECLAMATION PLAN

| Operator Name Jay-Bee Oil & Gas, Inc.  | OP Code 24610   |
|--|-----------------|
| Watershed (HUC 10) Middle Island Creek Quadrangle  | Bens Run 7.5'   |
| Do you anticipate using more than 5,000 bbls of water to complete the proposed w<br>Will a pit be used? Yes No |                 |
| If so, please describe anticipated pit waste:  | Dm H<br>12-8-10 |
| Will a synthetic liner be used in the pit? Yes No If s   | so, what ml.?   |
| Proposed Disposal Method For Treated Pit Wastes:   |                 |
| Land Application   |                 |
| <ul> <li>Underground Injection (UIC Permit Number 47-085-09</li> </ul>   | )               |
| Reuse (at API Number   | )               |
| Off Site Disposal (Supply form WW-9 for disposal loca  | ation)          |
| Other (Explain Using Contract Haulers (API's 47-085-05151  | ·               |

Will closed loop system be used? If so, describe: Yes, Centrifuge Drying Shaker System for Top Hole & Horizontal section

Drilling medium anticipated for this well (vertical and horizontal)? Air, freshwater, oil based, etc. Air Vertical / Horizontal OBM

-If oil based, what type? Synthetic, petroleum, etc. ABS 40 (Aliphatic Base System) Synthetic

Additives to be used in drilling medium? Barite, ABS MUL/VIS, Bentone990, CACL2, CalCarb, FLR, Lime, Multifiber, Permaseal, Nut Plug

Drill cuttings disposal method? Leave in pit, landfill, removed offsite, etc. Landfill

-If left in pit and plan to solidify what medium will be used? (cement, lime, sawdust) Landfill

-Landfill or offsite name/permit number? \_\_Meadowfill/Permit 101219WV

Permittee shall provide written notice to the Office of Oil and Gas of any load of drill cuttings or associated waste rejected at any West Virginia solid waste facility. The notice shall be provided within 24 hours of rejection and the permittee shall also disclose where it was properly disposed.

I certify that I understand and agree to the terms and conditions of the GENERAL WATER POLLUTION PERMIT issued on August 1, 2005, by the Office of Oil and Gas of the West Virginia Department of Environmental Protection. I understand that the provisions of the permit are enforceable by law. Violations of any term or condition of the general permit and/or other applicable law or regulation can lead to enforcement action.

I certify under penalty of law that I have personally examined and am familiar with the information submitted on this application form and all attachments thereto and that, based on my inquiry of those individuals immediately responsible for obtaining the information, I believe that the information is true, accurate, and complete. I am aware that there are significant penalties for submitting false information, including the possibility of fine or imprisonment.

| Company Official Signature<br>Company Official (Typed Name) Shane Dowell  | REGEIVED<br>Office of Oil and Gas   |
|---|---|
| Company Official Title Office Manager   | DEC 1 4 2016  |
| Subscribed and sworn before me this <u>8th</u> day of <u>December</u><br>My commission expires <u>Od</u> 9th 2019 | Wy Pepartment of<br>Environment Protecofficial Seal<br>Notaty Public, State Of West Virginia<br>Teresa R. Hall<br>1724 Valley Mill Rd.<br>Waver W 261340 1 7<br>My Commission Expires Oct. 09, 2019 |

#### Form WW-9

## 73-02565

| Proposed Revegetation Treatme | ent: Acres Disturbed 1 | 1.84 Prevegetation pH 6             | .8       |
|-------------------------------|------------------------|-------------------------------------|----------|
|                               | Tons/acre or to correc |                                     |          |
| Fertilizer type 10-20         | -20                    |                                     |          |
| Fertilizer amount 500         | 6                      | lbs/acre                            |          |
| Mulch Hay 20                  |                        | Tons/acre                           |          |
| Тетр                          | oorary                 | <u>Seed Mixtures</u><br>Permanen    | t        |
|                               | lbs/acre               | Seed Type                           | lbs/acre |
| Seed Type                     |                        |                                     | 20       |
| Seed Type<br>Annual Ryegrass  | 40                     | KY Bluegrass                        | 20       |
|                               |                        | KY Bluegrass<br>Creeping Red Fescue | 30       |

Attach:

Maps(s) of road, location, pit and proposed area for land application (unless engineered plans including this info have been provided). If water from the pit will be land applied, include dimensions (L x W x D) of the pit, and dimensions (L x W), and area in acreage, of the land application area.

Photocopied section of involved 7.5' topographic sheet.

| Plan Approved by: | 1          |  |
|-------------------|------------|--|
|                   |            |  |
|                   |            |  |
|                   |            |  |
|                   |            |  |
|                   |            | REGEIVED<br>Office of Oil and Gas            |
| Title: Outbas 100 | Date: 12/0 | S/16 DEC 1 4 2016                            |
| Field Reviewed?   | () No      | WV Department of<br>Environmental Protection |

## 06/16/2017

WW-6A1 (5/13)

Operator's Well No. P2N2U

#### INFORMATION SUPPLIED UNDER WEST VIRGINIA CODE Chapter 22, Article 6A, Section 5(a)(5) IN LIEU OF FILING LEASE(S) AND OTHER CONTINUING CONTRACT(S)

Under the oath required to make the verification on page 1 of this Notice and Application, I depose and say that I am the person who signed the Notice and Application for the Applicant, and that -

- (1) the tract of land is the same tract described in this Application, partly or wholly depicted in the accompanying plat, and described in the Construction and Reclamation Plan;
- (2) the parties and recordation data (if recorded) for lease(s) or other continuing contract(s) by which the Applicant claims the right to extract, produce or market the oil or gas are as follows:

| Lease Name o<br>Number | r<br>Grantor, Lessor, etc.       | Grantee, Lessee, etc. | Royalty | Book/Page |
|------------------------|----------------------------------|-----------------------|---------|-----------|
| P7220                  | Morgan Valley Farms              | BB Land, LLC          | 12.5%   | 307-490   |
| P7251                  | Arnold Schulberg Oil & Gas Trust | BB Land, LLC          | 12.5%   | 311-052   |
| P7248                  | Joyce Clarice Shields Johnson    | BB Land, LLC          | 12.5%   | 309-574   |
| P7250                  | James & Lenora Renner            | BB Land, LLC          | 12.5%   | 308-128   |
| P7252                  | Frank & Connie Knight            | BB Land, LLC          | 12.5%   | Pending   |
| P7143                  | Jay Renner                       | BB Land, LLC          | 12.5%   | 297-539   |

#### Acknowledgement of Possible Permitting/Approval In Addition to the Office of Oil and Gas

The permit applicant for the proposed well work addressed in this application hereby acknowledges the possibility of the need for permits and/or approvals from local, state, or federal entities in addition to the DEP, Office of Oil and Gas, including but not limited to the following:

- WV Division of Water and Waste Management
- WV Division of Natural Resources WV Division of Highways .

W

- U.S. Army Corps of Engineers
- U.S. Fish and Wildlife Service
- County Floodplain Coordinator ٠

The applicant further acknowledges that any Office of Oil and Gas permit in no way overrides, replaces, or nullifies the need for other permits/approvals that may be necessary and further affirms that all needed permits/approvals should be acquired from the appropriate authority before the affected activity is initiated.

| Well Operator: | Jay-Bee Oil & Gas, Inc. |             |
|----------------|-------------------------|-------------|
| By:            | Shane Dowell            |             |
| Its:           | Office Manager          |             |
|                | Shappy                  | Page 1 of 2 |

WW-6A1 (5/13)

Operator's Well No. P2N2U

#### INFORMATION SUPPLIED UNDER WEST VIRGINIA CODE Chapter 22, Article 6A, Section 5(a)(5) IN LIEU OF FILING LEASE(S) AND OTHER CONTINUING CONTRACT(S)

Under the oath required to make the verification on page 1 of this Notice and Application, I depose and say that I am the person who signed the Notice and Application for the Applicant, and that –

- (1) the tract of land is the same tract described in this Application, partly or wholly depicted in the accompanying plat, and described in the Construction and Reclamation Plan;
- (2) the parties and recordation data (if recorded) for lease(s) or other continuing contract(s) by which the Applicant claims the right to extract, produce or market the oil or gas are as follows:

| Book/Page | Royalty | Grantee, Lessee, etc. | Grantor, Lessor, etc. | Lease Name or<br>Number |
|-----------|---------|-----------------------|-----------------------|-------------------------|
| 311-435   | 12.5%   | BB Land, LLC          | Lee Hunter            | P7143A                  |
| 296-634   | 12.5%   | BB Land, LLC          | Jay Renner            | P7030 /                 |
| 297-539   | 12.5%   | BB Land, LLC          | Mark Kaplan           | P7015                   |
| 311-539   | 12.5%   | BB Land, LLC          | William & Debra Metz  | Metz /                  |
| 3         | 12.5%   | BB Land, LLC          | William & Debra Metz  | Metz /                  |

Affidavit BB Land, LLC Jay-Bee Oil & Gas, Inc

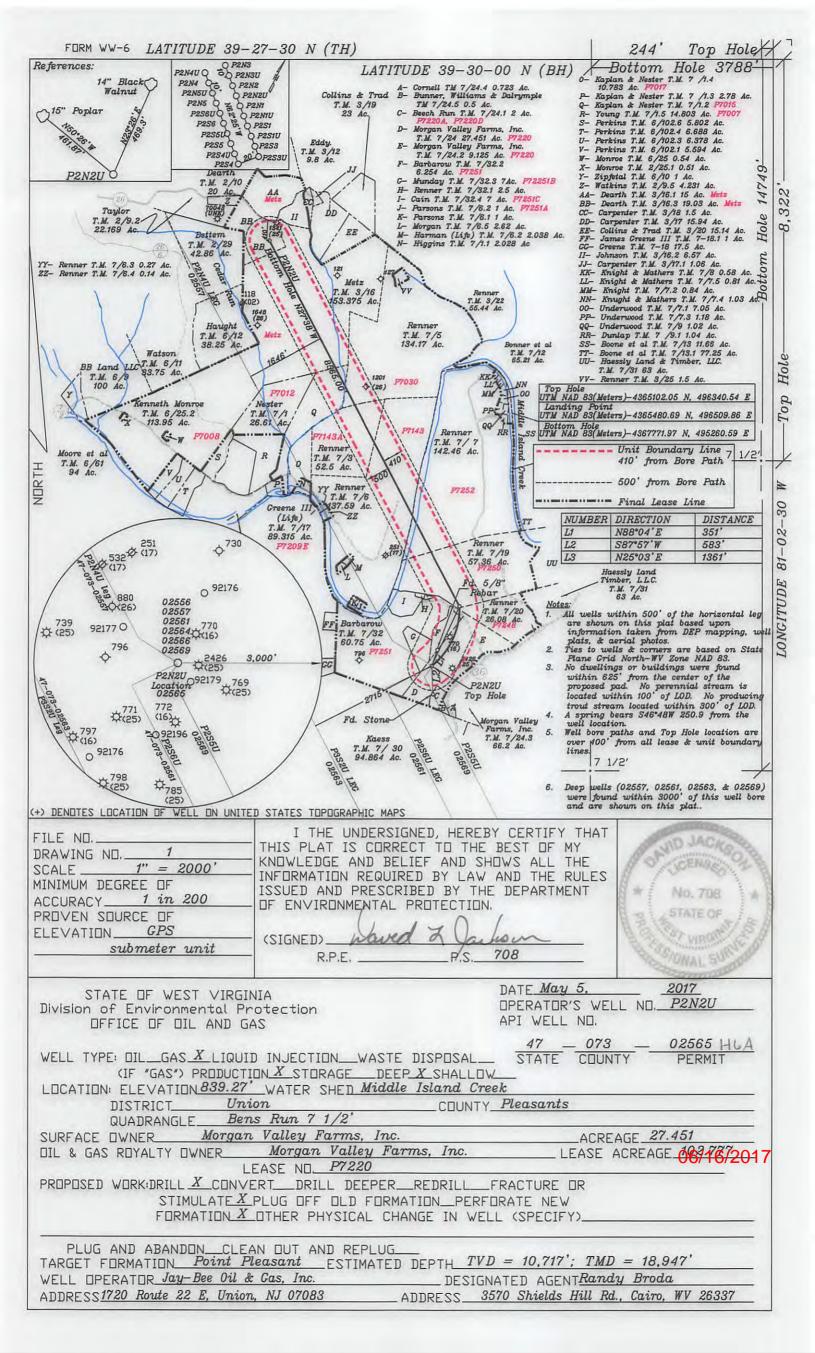
#### Acknowledgement of Possible Permitting/Approval In Addition to the Office of Oil and Gas

The permit applicant for the proposed well work addressed in this application hereby acknowledges the possibility of the need for permits and/or approvals from local, state, or federal entities in addition to the DEP, Office of Oil and Gas, including but not limited to the following:

- WV Division of Water and Waste Management
- WV Division of Natural Resources WV Division of Highways
- U.S. Army Corps of Engineers
- U.S. Fish and Wildlife Service
- County Floodplain Coordinator

The applicant further acknowledges that any Office of Oil and Gas permit in no way overrides, replaces, or nullifies the need for other permits/approvals that may be necessary and further affirms that all needed permits/approvals should be acquired from the appropriate authority before the affected activity is initiated.

| Well Operator: | Jay-Bee Oil & Gas, Inc |             |
|----------------|------------------------|-------------|
| By:            | Shane Dowell           |             |
| Its:           | Office Manager         |             |
| C              | State                  | Page x of 2 |





### JAY-BEE OIL & GAS, INC.

June 9, 2017

Permitting Office Office of Oil and Gas West Virginia Dept. of Environmental Protection 601 57<sup>th</sup> Street SE Charleston, WV 25304

RE: P2N2U Well - Creek Notification

#### Permitting Office:

As you know we have applied for a well permit for the P2N2U Well in Pleasants County, West Virginia. This pad is located on what we call the P7220 tract. The leg runs beneath Middle Island Creek.

You have requested that we review the courthouse records to determine if any local, state or federal entities have any right to the minerals underneath this section of stream. Our outside counsel has reviewed documents in the Pleasants County Courthouse and could find no agreement that conveys mineral interests to any local, state or federal entity. Therefore Jay-Bee believes it has obtained leases from all mineral interests holders necessary to proceed with drilling on this tract after the permit is issued.

If you would have any questions concerning this matter, please feel free to contact our office at the numbers listed below.

Sincerely,

All

Shane Dowell Office Manager

RECEIVED Office of Oil and Gas JUN 1 2 2017 WV Department of Environmental Protection

3570 Shields Hill Rd, Cairo, WV 26337 \* Phone 304-628-3111 \* Fax 304-628-3119

#### AFFIDAVIT FILED PURSUANT TO W. Va. CODE §§ 22-6-8 & 22-6A-5(a)(5)

#### STATE OF WEST VIRGINIA

#### COUNTY OF RITCHIE, to-wit:

Randy Broda, President of Jay-Bee Oil & Gas, Inc. and Randy Broda, Managing Member of BB Land, LLC, being duly sworn, state as follows:

1. I, Randy Broda, am the President of the applicant, Jay-Bee Oil & Gas, Inc. In my capacity as President, I am qualified and authorized to certify and verify the information set forth or referenced herein on behalf of the applicant.

2. I, Randy Broda, am the Managing Member of BB Land, LLC, which holds the rights to extract, produce or market the oil or gas. In my capacity as Managing Member, I am qualified and authorized to certify and verify the information set forth or referenced herein on behalf of BB Land, LLC.

3. We certify that we are authorized by the holders of the right to extract, produce or market the oil or gas, if not the applicant, to state that the applicant has the right to extract, produce or market the oil or gas pursuant to the leasing and other continuing contract information provided in the application(s) for the P2N2, P2N2U, P2S4, P2S4U, P2S6 wells (API No(s). to be determined), on Form WW-6A1.

4. We certify that we are authorized by the owner of the working interest in the well to state that it shall tender to the owner of the oil or gas in place not less than one eighth of the total amount paid to or received by or allowed to the owner of the working interest at the wellhead for the oil or gas so extracted, produced or marketed before deducting the amount to be paid to or set aside for the owner of the oil or gas in place, on all such oil or gas to be extracted, produced or marketed from the well.

5. We certify under the penalty of law that we have personally examined and are familiar with the information contained and referenced herein and that, based on our inquiries of those individuals immediately responsible for obtaining the information, we believe that the information is true, accurate and complete. We are aware that there are significant penalties for submitting false information, including the possibility of fine or imprisonment. Department of Environmental Protection

Further, affiants sayeth naught.

Randy Broda, President of Jay-Bee Oil & Gas, Inc.

|                         | <u>COI6</u> by Randy Bro | oda, President of Ja                       | ay-Bee Oil & Gas, | Inc., on behalf  |
|-------------------------|--------------------------|--|-------------------|--|
| of the corporation.     | 1                        |  | OF WEST D         | Commissioner for West Virginia   |
| My commission or        | xpires: <u>April</u>     | 18,2022                                    |                   | Shane M. Dowell<br>Belpre, OH<br>My Commission Expires<br>April 18, 2022 |
| 2                       | /                        | Sh   | NOTARY PUBL       | IC IC  |
| / h                     |                          |  |                   |  |
| Randy Broda, Managing I | Member of BB Land,       | LLC  |                   |  |
| Taken, subscribed       | and sworn to before      | me, the undersign                          | ed Notary Public  | this griday  |
| Λ .                     | Zolf by Randy I          | 승규는 것 같은 것 같 |                   |  |
| 1 1 10 04               |                          |  | OF WEST L         | OFFICIAL SEAL  |
| behalf of the company.  |                          | S. C. Starten Starten                      | Eliand            | Commissioner for West Virginia<br>Shane M. Dowell                        |
|                         | xpires: <u>Apri</u>      | 1 18,202                                   |                   | My Commission Expires<br>April 18, 2022                                  |
|                         | xpires: <u>Apri</u>      | <u>  18, 202</u>                           |                   | My Commission Expires  |

REGEIVED Office of Oil and Gas

DEC 1 4 2016

WV Department of Environmental Protection

Page 2 of 2

06/16/2017



## JAY-BEE OIL & GAS, INC.

December 9, 2016

Permitting Office Office of Oil and Gas West Virginia Dept. of Environmental Protection 601 57<sup>th</sup> Street SE Charleston, WV 25304

RE: P2N2U Well

Permitting Office:

As you know we have applied for a well permit for the P2N2U Well in Pleasants County, West Virginia. This pad is located on what we call the P2 tract. The leg runs beneath county rd 7/2 (Cedar Run Rd).

You have requested that we review the courthouse records to determine if the Department of Highways has any right to the minerals underneath this section of roadway. Our outside counsel has reviewed documents in the Pleasants County Courthouse and could find no agreement that conveys mineral interests to the Department of Highways. Therefore Jay-Bee believes it has obtained leases from all mineral interests holders necessary to proceed with drilling on this tract after the permit is issued.

If you would have any questions concerning this matter, please feel free to contact our office at the numbers listed below.

Sincerely,

Sall

Shane Dowell Office Manager

RECEIVED Office of Oil and Gas

DEC 1 4 2016

3570 Shields Hill Rd, Cairo, WV 26337 • Phone 304-628-3111 • Fax 304-628-3119 rtment of Environmental Protection 06/16/2017

#### STATE OF WEST VIRGINIA DEPARTMENT OF ENVIRONMENTAL PROTECTION, OFFICE OF OIL AND GAS <u>NOTICE CERTIFICATION</u>

Date of Notice Certification:

| API No. 47- 07:          | 3        | Oasles | _ |
|--------------------------|----------|--------|---|
| <b>Operator's Well N</b> | 0. P2N2U |        | _ |
| Well Pad Name:           | P2       |        |   |

Notice has been given:

Pursuant to the provisions in West Virginia Code § 22-6A, the Operator has provided the required parties with the Notice Forms listed below for the tract of land as follows:

| State:      | West Virginia       | UTM NAD 83 Eastin       | g: 496,340.54           |
|-------------|---------------------|-------------------------|-------------------------|
| County:     | Pleasants           | Northi                  | ng: 4,365,102.05        |
| District:   | Union               | Public Road Access:     | Beech Run Rd / CR 36    |
| Quadrangle: | Bens Run 7.5        | Generally used farm nan | 1e: Morgan Valley Farms |
| Watershed:  | Middle Island Creek |                         | <u> </u>                |

Pursuant to West Virginia Code § 22-6A-7(b), every permit application filed under this section shall be on a form as may be prescribed by the secretary, shall be verified and shall contain the following information: (14) A certification from the operator that (i) it has provided the owners of the surface described in subdivisions (1), (2) and (4), subsection (b), section ten of this article, the information required by subsections (b) and (c), section sixteen of this article; (ii) that the requirement was deemed satisfied as a result of giving the surface owner notice of entry to survey pursuant to subsection (a), section ten of this article six-a; or (iii) the notice requirements of subsection (b), section sixteen of this article were waived in writing by the surface owner; and Pursuant to West Virginia Code § 22-6A-11(b), the applicant shall tender proof of and certify to the secretary that the notice requirements of section ten of this article by the applicant.

| Pursuant to West Virginia Code § 22-6A, the Operator has attached proof to this Notice Certification that the Operator has properly served the required parties with the following: |                           |
|---|---------------------------|
| *PLEASE CHECK ALL THAT APPLY  | OOG OFFICE USE<br>ONLY    |
| □ 1. NOTICE OF SEISMIC ACTIVITY or ■ NOTICE NOT REQUIRED BECAUSE NO SEISMIC ACTIVITY WAS CONDUCTED  | RECEIVED/<br>NOT REQUIRED |
| ■ 2. NOTICE OF ENTRY FOR PLAT SURVEY or □ NO PLAT SURVEY WAS CONDUCTED  |                           |
| □ 3. NOTICE OF INTENT TO DRILL or ■ NOTICE NOT REQUIRED BECAUSE<br>NOTICE OF ENTRY FOR PLAT SURVEY<br>WAS CONDUCTED or  | RECEIVED/ NOT REQUIRED    |
| WRITTEN WAIVER BY SURFACE OWNER<br>(PLEASE ATTACH)  |                           |
| 4. NOTICE OF PLANNED OPERATION  |                           |
| ■ 5. PUBLIC NOTICE  |                           |
| 6. NOTICE OF APPLICATION  |                           |

#### **Required Attachments:**

The Operator shall attach to this Notice Certification Form all Notice Forms and Certifications of Notice, that have been provided to the required parties and/or any associated written waivers. For the Public Notice, the operator shall attach all oby of the Class II Legal Advertisement with publication date verification or the associated Affidavit of Publication. The attached Notice Forms and Certifications of Notice shall serve as proof that the required parties have been noticed as required under West Virginia Code § 22-6A. Pursuant to West Virginia Code § 22-6A-11(b), the Certification of Notice to the person may be made by affidavit of personal service, the return receipt card or other postal receipt for certified mailing.

> WV Department of Environmental Protection 06/16/2017

WW-6AC (1/12)

#### Certification of Notice is hereby given:

THEREFORE, I Shane Dowell \_\_\_\_\_\_, have read and understand the notice requirements within West Virginia Code § 22-6A. I certify that as required under West Virginia Code § 22-6A, I have served the attached copies of the Notice Forms, identified above, to the required parties through personal service, by registered mail or by any method of delivery that requires a receipt or signature confirmation. I certify under penalty of law that I have personally examined and am familiar with the information submitted in this Notice Certification and all attachments, and that based on my inquiry of those individuals immediately responsible for obtaining the information, I believe that the information is true, accurate and complete. I am aware that there are significant penalties for submitting false information, including the possibility of fine and imprisonment.

| Well Operator: | Jay-Bee Oil & Gas, Inc.   | Address:           | 3570 Shields Hill Rd. |                                |
|----------------|---|--------------------|-----------------------|--------------------------------|
| By:            | Shane Dowell  |                    | Cairo, WV 26337       |                                |
| Its:           | Office Manager  | Facsimile:         | 304-628-3119          |                                |
| Telephone:     | 304-628-3111  | Email:             | sdowell@jaybeeoil.com |                                |
|                | NOTARY Official Seal<br>Notary Public, State Of West Virginia<br>Teresa R. Hall<br>1724 Valley Mill Rd.<br>Waverly, WV 26184<br>My Commission Expires Oct. 09, 2019 | Subscribed and swo | R.Hall                | Lecember 2016<br>Notary Public |

#### Oil and Gas Privacy Notice:

The Office of Oil and Gas processes your personal information, such as name, address and telephone number, as part of our regulatory duties. Your personal information may be disclosed to other State agencies or third parties in the normal course of business or as needed to comply with statutory or regulatory requirements, including Freedom of Information Act requests. Our office will appropriately secure your personal information. If you have any questions about our use or your personal information, please contact DEP's Chief Privacy Officer at <u>depprivacyofficer@wv.gov</u>.

RECEIVED Office of Oil and Gas

DEC 1 4 2016

WV Department of Environmental Protection 06/16/2017

73-62565

| API NO. 47- | 073-   | 025     | <u>65</u> |
|-------------|--------|---------|-----------|
| OPERATOR    | WELL N | D P2N2U | 1         |

Well Pad Name: P2 Pad

#### STATE OF WEST VIRGINIA DEPARTMENT OF ENVIRONMENTAL PROTECTION, OFFICE OF OIL AND GAS <u>NOTICE OF APPLICATION</u>

Notice Time Requirement: notice shall be provided no later than the filing date of permit application.

Date of Notice: 12-9-2016 Date Permit Application Filed: 12-9-2016

| Notice of |
|-----------|
|-----------|

 PERMIT FOR ANY
 CERTIFICATE OF APPROVAL FOR THE

 WELL WORK
 CONSTRUCTION OF AN IMPOUNDMENT OR PIT

Delivery method pursuant to West Virginia Code § 22-6A-10(b)

| PERSONAL | REGISTERED | METHOD OF DELIVERY THAT REQUIRES A       |
|----------|------------|--|
| SERVICE  | MAIL       | <b>RECEIPT OR SIGNATURE CONFIRMATION</b> |

Pursuant to W. Va. Code § 22-6A-10(b) no later than the filing date of the application, the applicant for a permit for any well work or for a certificate of approval for the construction of an impoundment or pit as required by this article shall deliver, by personal service or by registered mail or by any method of delivery that requires a receipt or signature confirmation, copies of the application, the erosion and sediment control plan required by section seven of this article, and the well plat to each of the following persons: (1) The owners of record of the surface of the tract on which the well is or is proposed to be located; (2) The owners of record of the surface tract or tracts overlying the oil and gas leasehold being developed by the proposed well work, if the surface tract is to be used for roads or other land disturbance as described in the erosion and sediment control plan submitted pursuant to subsection (c), section seven of this article; (3) The coal owner, operator or lessee, in the event the tract of land on which the well proposed to be drilled is located [sic] is known to be underlain by one or more coal seams; (4) The owners of record of the surface tract or tracts overlying the oil and gas leasehold being developed by the proposed well work, if the surface tract is to be used for the placement, construction, enlargement, alteration, repair, removal or abandonment of any impoundment or pit as described in section nine of this article; (5) Any surface owner or water purveyor who is known to the applicant to have a water well, spring or water supply source located within one thousand five hundred feet of the center of the well pad which is used to provide water for consumption by humans or domestic animals; and (6) The operator of any natural gas storage field within which the proposed well work activity is to take place. (c)(1) If more than three tenants in common or other co-owners of interests described in subsection (b) of this section hold interests in the lands, the applicant may serve the documents required upon the person described in the records of the sheriff required to be maintained pursuant to section eight, article one, chapter eleven-a of this code. (2) Notwithstanding any provision of this article to the contrary, notice to a lien holder is not notice to a landowner, unless the lien holder is the landowner. W. Va. Code R. § 35-8-5.7.a requires, in part, that the operator shall also provide the Well Site Safety Plan ("WSSP") to the surface owner and any water purveyor or surface owner subject to notice and water testing as provided in section 15 of this rule.

Application Notice WSSP Notice E&S Plan Notice Usel Plat Notice is hereby provided to:

| ☑ SURFACE OWNER(s)                               | COAL OWNER OR LESSEE   |
|--|--|
| Name: Morgan Valley Farms                        | Name:  |
| Address: 1100 Beech Run Rd.                      | Address:   |
| Friendly ,WV 26146                               |  |
| Name:  | D COAL OPERATOR  |
| Address:   | Name:  |
|  | Address:   |
| SURFACE OWNER(s) (Road and/or Other Disturbance) |  |
| Name:  | SURFACE OWNER OF WATER WELL  |
| Address:   | AND/OR WATER PURVEYOR(s)   |
|  | Name: Morgan Valley Farms  |
| Name:  | Address: 1100 Beech Run Rd.<br>Friendly, WV 26146  |
| Address:   | Friendly, WV 26146 HECLIV COS  |
|  | OPERATOR OF ADVICATURAL GASSTORAGE FIELD   |
| USURFACE OWNER(s) (Impoundments or Pits)         | Name:  |
| Name:  | Address:   |
| Address:   |  |
|  | *Please attach additional forms if necessary<br>WV Department of<br>Environmental Protection |
|  | Environmental Protection   |

WW-6A (9-13)

| API NO. 47- 73 | 3 - 02565     |
|----------------|---------------|
| OPERATOR WE    | ELL NO. P2N2U |
| Well Pad Name: | P2 Pad        |

#### STATE OF WEST VIRGINIA DEPARTMENT OF ENVIRONMENTAL PROTECTION, OFFICE OF OIL AND GAS NOTICE OF APPLICATION

Notice Time Requirement: notice shall be provided no later than the filing date of permit application.

Date of Notice: 12-9-2016 Date Permit Application Filed: 12-9-2016

| PERMIT FOR ANY | CERTIFICATE OF APPROVAL FOR THE       |
|----------------|---------------------------------------|
| WELL WORK      | CONSTRUCTION OF AN IMPOUNDMENT OR PIT |

Delivery method pursuant to West Virginia Code § 22-6A-10(b)

 PERSONAL
 REGISTERED
 METHOD OF DELIVERY THAT REQUIRES A

 SERVICE
 MAIL
 RECEIPT OR SIGNATURE CONFIRMATION

Pursuant to W. Va. Code § 22-6A-10(b) no later than the filing date of the application, the applicant for a permit for any well work or for a certificate of approval for the construction of an impoundment or pit as required by this article shall deliver, by personal service or by registered mail or by any method of delivery that requires a receipt or signature confirmation, copies of the application, the erosion and sediment control plan required by section seven of this article, and the well plat to each of the following persons: (1) The owners of record of the surface of the tract on which the well is or is proposed to be located; (2) The owners of record of the surface tract or tracts overlying the oil and gas leasehold being developed by the proposed well work, if the surface tract is to be used for roads or other land disturbance as described in the erosion and sediment control plan submitted pursuant to subsection (c), section seven of this article; (3) The coal owner, operator or lessee, in the event the tract of land on which the well proposed to be drilled is located [sic] is known to be underlain by one or more coal seams; (4) The owners of record of the surface tract or tracts overlying the oil and gas leasehold being developed by the proposed well work, if the surface tract is to be used for the placement, construction, enlargement, alteration, repair, removal or abandonment of any impoundment or pit as described in section nine of this article; (5) Any surface owner or water purveyor who is known to the applicant to have a water well, spring or water supply source located within one thousand five hundred feet of the center of the well pad which is used to provide water for consumption by humans or domestic animals; and (6) The operator of any natural gas storage field within which the proposed well work activity is to take place. (c)(1) If more than three tenants in common or other co-owners of interests described in subsection (b) of this section hold interests in the lands, the applicant may serve the documents required upon the person described in the records of the sheriff required to be maintained pursuant to section eight, article one, chapter eleven-a of this code. (2) Notwithstanding any provision of this article to the contrary, notice to a lien holder is not notice to a landowner, unless the lien holder is the landowner. W. Va. Code R. § 35-8-5.7.a requires, in part, that the operator shall also provide the Well Site Safety Plan ("WSSP") to the surface owner and any water purveyor or surface owner subject to notice and water testing as provided in section 15 of this rule.

Application Notice WSSP Notice E&S Plan Notice Usell Plat Notice is hereby provided to:

| ☑ SURFACE OWNER(s)                                 | COAL OWNER OR LESSEE   |
|--|--|
| Name: Lori Barbarow                                | Name:  |
| Address: PO Box 456                                | Address:   |
| St. Marys ,WV 26170                                |  |
| Name:  | COAL OPERATOR  |
| Address:   | Name:  |
|  | Address:   |
| □ SURFACE OWNER(s) (Road and/or Other Disturbance) |  |
| Name:  | SURFACE OWNER OF WATER WELL                                  |
| Address:   | AND/OR WATER PURVEY/OR(s)                                    |
|  | Name: Lori Barbarow  |
| Name:  | Address: PO Box 456  |
| Address:   | St.Marys ,WV 26170   |
|  | OPERATOR OF ANY NATURAL GAS STORAGE FIELD                    |
| □ SURFACE OWNER(s) (Impoundments or Pits)          | Name:  |
| Name:  | Address:Office of Oil and Gas                                |
| Address:   |  |
|  | *Please attach additional forms if necessary<br>DEC 1 4 2016 |

WV Department of Environmental Protection 06/16/2017

| API NO. 47- | <u>073</u> - | 0   | 2565  |  |
|-------------|--------------|-----|-------|--|
| OPERATOR    | WELL         | NO. | P2N2U |  |

Well Pad Name: P2 Pad

#### STATE OF WEST VIRGINIA DEPARTMENT OF ENVIRONMENTAL PROTECTION, OFFICE OF OIL AND GAS <u>NOTICE OF APPLICATION</u>

Notice Time Requirement: notice shall be provided no later than the filing date of permit application.

Date of Notice: 12-9-2016 Date Permit Application Filed: 12-9-2016

| Notice ( | of: |
|----------|-----|
|----------|-----|

 PERMIT FOR ANY

WELL WORK

CERTIFICATE OF APPROVAL FOR THE

CONSTRUCTION OF AN IMPOUNDMENT OR PIT

Delivery method pursuant to West Virginia Code § 22-6A-10(b)

| PERSONAL | REGISTERED | METHOD OF DELIVERY THAT REQUIRES A       |
|----------|------------|--|
| SERVICE  | MAIL       | <b>RECEIPT OR SIGNATURE CONFIRMATION</b> |

Pursuant to W. Va. Code § 22-6A-10(b) no later than the filing date of the application, the applicant for a permit for any well work or for a certificate of approval for the construction of an impoundment or pit as required by this article shall deliver, by personal service or by registered mail or by any method of delivery that requires a receipt or signature confirmation, copies of the application, the erosion and sediment control plan required by section seven of this article, and the well plat to each of the following persons: (1) The owners of record of the surface of the tract on which the well is or is proposed to be located; (2) The owners of record of the surface tract or tracts overlying the oil and gas leasehold being developed by the proposed well work, if the surface tract is to be used for roads or other land disturbance as described in the erosion and sediment control plan submitted pursuant to subsection (c), section seven of this article; (3) The coal owner, operator or lessee, in the event the tract of land on which the well proposed to be drilled is located [sic] is known to be underlain by one or more coal seams; (4) The owners of record of the surface tract or tracts overlying the oil and gas leasehold being developed by the proposed well work, if the surface tract is to be used for the placement, construction, enlargement, alteration, repair, removal or abandonment of any impoundment or pit as described in section nine of this article; (5) Any surface owner or water purveyor who is known to the applicant to have a water well, spring or water supply source located within one thousand five hundred feet of the center of the well pad which is used to provide water for consumption by humans or domestic animals; and (6) The operator of any natural gas storage field within which the proposed well work activity is to take place. (c)(1) If more than three tenants in common or other co-owners of interests described in subsection (b) of this section hold interests in the lands, the applicant may serve the documents required upon the person described in the records of the sheriff required to be maintained pursuant to section eight, article one, chapter eleven-a of this code. (2) Notwithstanding any provision of this article to the contrary, notice to a lien holder is not notice to a landowner, unless the lien holder is the landowner. W. Va. Code R. § 35-8-5.7.a requires, in part, that the operator shall also provide the Well Site Safety Plan ("WSSP") to the surface owner and any water purveyor or surface owner subject to notice and water testing as provided in section 15 of this rule.

☑ Application Notice ☑ WSSP Notice ☑ E&S Plan Notice □ Well Plat Notice is hereby provided to:

| SURFACE OWNER(s)                                 | COAL OWNER OR LESSEE                         |
|--|--|
| Name:  | Name:  |
| Address:   | Address:                                     |
| Name:  | COAL OPERATOR                                |
| Address:   | Name:  |
|  | Address:                                     |
| SURFACE OWNER(s) (Road and/or Other Disturbance) |  |
| Name:  | SURFACE OWNER OF WATER WELL                  |
| Address:   | AND/OR WATER PURVEYOR <b>(</b> s)            |
|  | Name: Jay Renner                             |
| Name:  | Address: 2578 Cedar Run Rd.                  |
| Address:   | Friendly ,WV 26146                           |
|  | OPERATOR OF ANY NATURAL GAS STORAGE FIELD    |
| USURFACE OWNER(s) (Impoundments or Pits)         | Name: Office of Oil and Cas                  |
| Name:  | Address:                                     |
| Address:   |  |
|  | *Please attach additional torus if necessary |

WV Department of Environmental Protection WW-6A (9-13)

| API NO. 47-073 -      | 02565    |
|-----------------------|----------|
| OPERATOR WELL N       | O. P2N2U |
| Well Pad Name: P2 Pad |          |

STATE OF WEST VIRGINIA DEPARTMENT OF ENVIRONMENTAL PROTECTION, OFFICE OF OIL AND GAS <u>NOTICE OF APPLICATION</u>

Notice Time Requirement: notice shall be provided no later than the filing date of permit application.

Date of Notice: 12-9-2016 Date Permit Application Filed: 12-9-2016

| Notice | of: |
|--------|-----|
|--------|-----|

| $\checkmark$ | PERMIT FOR ANY | CERTIFICATE OF APPROVAL FOR THE       |
|--------------|----------------|---------------------------------------|
|              | WELL WORK      | CONSTRUCTION OF AN IMPOUNDMENT OR PIT |

Delivery method pursuant to West Virginia Code § 22-6A-10(b)

| PERSONAL | REGISTERED | METHOD OF DELIVERY THAT REQUIRES A       |
|----------|------------|--|
| SERVICE  | MAIL       | <b>RECEIPT OR SIGNATURE CONFIRMATION</b> |

Pursuant to W. Va. Code § 22-6A-10(b) no later than the filing date of the application, the applicant for a permit for any well work or for a certificate of approval for the construction of an impoundment or pit as required by this article shall deliver, by personal service or by registered mail or by any method of delivery that requires a receipt or signature confirmation, copies of the application, the erosion and sediment control plan required by section seven of this article, and the well plat to each of the following persons: (1) The owners of record of the surface of the tract on which the well is or is proposed to be located; (2) The owners of record of the surface tract or tracts overlying the oil and gas leasehold being developed by the proposed well work, if the surface tract is to be used for roads or other land disturbance as described in the erosion and sediment control plan submitted pursuant to subsection (c), section seven of this article; (3) The coal owner, operator or lessee, in the event the tract of land on which the well proposed to be drilled is located [sic] is known to be underlain by one or more coal seams; (4) The owners of record of the surface tract or tracts overlying the oil and gas leasehold being developed by the proposed well work, if the surface tract is to be used for the placement, construction, enlargement, alteration, repair, removal or abandonment of any impoundment or pit as described in section nine of this article; (5) Any surface owner or water purveyor who is known to the applicant to have a water well, spring or water supply source located within one thousand five hundred feet of the center of the well pad which is used to provide water for consumption by humans or domestic animals; and (6) The operator of any natural gas storage field within which the proposed well work activity is to take place. (c)(1) If more than three tenants in common or other co-owners of interests described in subsection (b) of this section hold interests in the lands, the applicant may serve the documents required upon the person described in the records of the sheriff required to be maintained pursuant to section eight, article one, chapter eleven-a of this code. (2) Notwithstanding any provision of this article to the contrary, notice to a lien holder is not notice to a landowner, unless the lien holder is the landowner. W. Va. Code R. § 35-8-5.7.a requires, in part, that the operator shall also provide the Well Site Safety Plan ("WSSP") to the surface owner and any water purveyor or surface owner subject to notice and water testing as provided in section 15 of this rule.

Application Notice WSSP Notice E&S Plan Notice Usell Plat Notice is hereby provided to:

| SURFACE OWNER(s)                                  | COAL OWNER OR LESSEE  |
|---|---|
| Name:   | Name:   |
| Address:  | Name:Address:Address:   |
| Name:   | - COOMODDIATOR ATTOR  |
| Address:  | Name:   |
|   | Name:   |
| USURFACE OWNER(s) (Road and/or Other Disturbance) |   |
| Name:   | SURFACE OWNER OF WATER WELL<br>AND/ORWATER FÜR VEXOR(2)'iON<br>Name protection Hermer |
| Address:  | AND/ORWATER PURY EXOR(9); ion   |
|   | Name Hamper A Debra Heriner   |
| Name:   | Address: 235 Red Barn Rd.   |
| Address:  | Friendly ,WV 26146  |
| //du/css.   | OPERATOR OF ANY NATURAL GAS STORAGE FIELD   |
| SURFACE OWNER(s) (Impoundments or Pits)           | Name:   |
| Name:   | Address:  |
| Address:  |   |
|   | *Please attach additional forms if necessary  |

| API NO. 47- 07 | <u>13- C</u> | 2565  |
|----------------|--------------|-------|
| OPERATOR WE    | ELL NO.      | P2N2U |
| Well Pad Name: | P2 Pad       |       |

#### STATE OF WEST VIRGINIA DEPARTMENT OF ENVIRONMENTAL PROTECTION, OFFICE OF OIL AND GAS <u>NOTICE OF APPLICATION</u>

Notice Time Requirement: notice shall be provided no later than the filing date of permit application.

Date of Notice: 12-9-2016 Date Permit Application Filed: 12-9-2016

| Notice | of: |
|--------|-----|
|--------|-----|

| PERMIT FOR ANY | CERTIFICATE OF APPROVAL FOR THE       |
|----------------|---------------------------------------|
| WELL WORK      | CONSTRUCTION OF AN IMPOUNDMENT OR PIT |

Delivery method pursuant to West Virginia Code § 22-6A-10(b)

| PERSONAL | REGISTERED | METHOD OF DELIVERY THAT REQUIRES A       |
|----------|------------|--|
| SERVICE  | MAIL       | <b>RECEIPT OR SIGNATURE CONFIRMATION</b> |

Pursuant to W. Va. Code § 22-6A-10(b) no later than the filing date of the application, the applicant for a permit for any well work or for a certificate of approval for the construction of an impoundment or pit as required by this article shall deliver, by personal service or by registered mail or by any method of delivery that requires a receipt or signature confirmation, copies of the application, the erosion and sediment control plan required by section seven of this article, and the well plat to each of the following persons: (1) The owners of record of the surface of the tract on which the well is or is proposed to be located; (2) The owners of record of the surface tract or tracts overlying the oil and gas leasehold being developed by the proposed well work, if the surface tract is to be used for roads or other land disturbance as described in the erosion and sediment control plan submitted pursuant to subsection (c), section seven of this article; (3) The coal owner, operator or lessee, in the event the tract of land on which the well proposed to be drilled is located [sic] is known to be underlain by one or more coal seams; (4) The owners of record of the surface tract or tracts overlying the oil and gas leasehold being developed by the proposed well work, if the surface tract is to be used for the placement, construction, enlargement, alteration, repair, removal or abandonment of any impoundment or pit as described in section nine of this article; (5) Any surface owner or water purveyor who is known to the applicant to have a water well, spring or water supply source located within one thousand five hundred feet of the center of the well pad which is used to provide water for consumption by humans or domestic animals; and (6) The operator of any natural gas storage field within which the proposed well work activity is to take place. (c)(1) If more than three tenants in common or other co-owners of interests described in subsection (b) of this section hold interests in the lands, the applicant may serve the documents required upon the person described in the records of the sheriff required to be maintained pursuant to section eight, article one, chapter eleven-a of this code. (2) Notwithstanding any provision of this article to the contrary, notice to a lien holder is not notice to a landowner, unless the lien holder is the landowner. W. Va. Code R. § 35-8-5.7.a requires, in part, that the operator shall also provide the Well Site Safety Plan ("WSSP") to the surface owner and any water purveyor or surface owner subject to notice and water testing as provided in section 15 of this rule.

Application Notice WSSP Notice E&S Plan Notice Usell Plat Notice is hereby provided to:

| □ SURFACE OWNER(s)<br>Name:                        | COAL OWNER OR LESSEE Name:                                       |
|--|--|
| Address:   | Address:   |
| Name:  | COAL OPERATOR  |
| Address:   | Name:  |
|  | Address:   |
| □ SURFACE OWNER(s) (Road and/or Other Disturbance) |  |
| Name:  | SURFACE OWNER OF WATER WELL                                      |
| Address:   | AND/OR WATER PURVEYOR(S)   |
|  | Name: Francis Kaess  |
| Name:  | Address: 561 Chaffeeville Rd.                                    |
| Address:   | Storris Mansfield ,CT 06268 HECEIVED                             |
|  | OPERATOR OFFICE NATURAH ASSTORAGE FIELD                          |
| □ SURFACE OWNER(s) (Impoundments or Pits)          | Name:  |
| Name:  | Address:DEC 1 4 2016   |
| Address:   |  |
|  | *Please attach additional forms if necessary<br>WV Department of |
|  | Environmental Protection   |

## 06/16/2017

WW-6A (9-13)

| API NO. 47- <u>073</u> - | 02565 |
|--------------------------|-------|
| OPERATOR WELL NO         | P2N2U |
|                          |       |

Well Pad Name: P2 Pad

#### STATE OF WEST VIRGINIA DEPARTMENT OF ENVIRONMENTAL PROTECTION, OFFICE OF OIL AND GAS <u>NOTICE OF APPLICATION</u>

Notice Time Requirement: notice shall be provided no later than the filing date of permit application.

Date of Notice: 12-9-2016 Date Permit Application Filed: 12-9-2016

| $\checkmark$ | PERMIT FOR ANY | CERTIFICATE OF APPROVAL FOR THE       |
|--------------|----------------|---------------------------------------|
|              | WELL WORK      | CONSTRUCTION OF AN IMPOUNDMENT OR PIT |

#### Delivery method pursuant to West Virginia Code § 22-6A-10(b)

| PERSONAL | REGISTERED | METHOD OF DELIVERY THAT REQUIRES A       |
|----------|------------|--|
| SERVICE  | MAIL       | <b>RECEIPT OR SIGNATURE CONFIRMATION</b> |

Pursuant to W. Va. Code § 22-6A-10(b) no later than the filing date of the application, the applicant for a permit for any well work or for a certificate of approval for the construction of an impoundment or pit as required by this article shall deliver, by personal service or by registered mail or by any method of delivery that requires a receipt or signature confirmation, copies of the application, the erosion and sediment control plan required by section seven of this article, and the well plat to each of the following persons: (1) The owners of record of the surface of the tract on which the well is or is proposed to be located; (2) The owners of record of the surface tract or tracts overlying the oil and gas leasehold being developed by the proposed well work, if the surface tract is to be used for roads or other land disturbance as described in the erosion and sediment control plan submitted pursuant to subsection (c), section seven of this article; (3) The coal owner, operator or lessee, in the event the tract of land on which the well proposed to be drilled is located [sic] is known to be underlain by one or more coal seams; (4) The owners of record of the surface tract or tracts overlying the oil and gas leasehold being developed by the proposed well work, if the surface tract is to be used for the placement, construction, enlargement, alteration, repair, removal or abandonment of any impoundment or pit as described in section nine of this article; (5) Any surface owner or water purveyor who is known to the applicant to have a water well, spring or water supply source located within one thousand five hundred feet of the center of the well pad which is used to provide water for consumption by humans or domestic animals; and (6) The operator of any natural gas storage field within which the proposed well work activity is to take place. (c)(1) If more than three tenants in common or other co-owners of interests described in subsection (b) of this section hold interests in the lands, the applicant may serve the documents required upon the person described in the records of the sheriff required to be maintained pursuant to section eight, article one, chapter eleven-a of this code. (2) Notwithstanding any provision of this article to the contrary, notice to a lien holder is not notice to a landowner, unless the lien holder is the landowner. W. Va. Code R. § 35-8-5.7.a requires, in part, that the operator shall also provide the Well Site Safety Plan ("WSSP") to the surface owner and any water purveyor or surface owner subject to notice and water testing as provided in section 15 of this rule.

Application Notice WSSP Notice E&S Plan Notice Usell Plat Notice is hereby provided to:

| □SURFACE OWNER(s)                                  | COAL OWNER OR LESSEE                                 |
|--|--|
| Name:  | Name:  |
| Address:   | Address:   |
| Name:  | COAL OPERATOR  |
| Address:   | Name:  |
|  | Address:   |
| □ SURFACE OWNER(s) (Road and/or Other Disturbance) |  |
| Name:  | SURFACE OWNER OF WATER WELL                          |
| Address:   | AND/OR WATER PURVEYOR(s)                             |
|  | Name: Charlene Butler                                |
| Name:  | Address: 804 Fourth St.                              |
| Address:   | St.Marys ,WV 26170                                   |
|  | DOPERATOR OF ANY NATURAL GAS STORAGE FIELD           |
| USURFACE OWNER(s) (Impoundments or Pits)           | Name:  |
| Name:  | Name: Office of Oll and Gas                          |
| Address:   |  |
|  | *Please attach additional forms if nep searly 4 2016 |

WV Department of Environmental Protection

Well Pad Name: P2

## STATE OF WEST VIRGINIA DEPARTMENT OF ENVIRONMENTAL PROTECTION, OFFICE OF OIL AND GAS WELL LOCATION RESTRICTION WAIVER

The well operator, Jay-Bee Oil & Gas, Inc. is applying for a permit from the State of West Virginia to conduct oil or gas well work. Please be advised that well work permits are valid for twenty-four (24) months.

#### Well Location Restrictions

Pursuant to West Virginia Code § 22-6A-12(a), Wells may not be drilled within two hundred fifty feet measured horizontally from any existing water well or developed spring used for human or domestic animal consumption. The center of well pads may not be located within six hundred twenty-five feet of an occupied dwelling structure, or a building two thousand five hundred square feet or larger used to house or shelter dairy cattle or poultry husbandry. This limitation is applicable to those wells, developed springs, dwellings or agricultural buildings that existed on the date a notice to the surface owner of planned entry for surveying or staking as provided in section ten of this article or a notice of intent to drill a horizontal well as provided in subsection (b), section sixteen of this article was provided, whichever occurs first, and to any dwelling under construction prior to that date. This limitation may be waived by written consent of the surface owner transmitted to the department and recorded in the real property records maintained by the clerk of the county commission for the county in which such property is located. Furthermore, the well operator may be granted a variance by the secretary from these distance restrictions upon submission of a plan which identifies the sufficient measures, facilities or practices to be employed during well site construction, drilling and operations. The variance, if granted, shall include terms and conditions may include insurance, bonding and indemnification, as well as technical requirements.

## WAIVER

| I, Morgan Valley F       |   |   | med on Page WW-6A and the associated lication for a Well Work Permit on Form |  |
|--------------------------|---|---|--|--|
|                          |   | (1) through , including the   |  |  |
|                          | the well plat, all for proposed well w  |   |  |  |
| State:                   | West Virginia   | UTM NAD 83 Easting:   | 496.331.56   |  |
| County:                  | Pleasants   | UTM NAD 83 Northing:  | 496, 331.56<br>4, 365, 108.38  |  |
| District:                | Union   | Public Road Access:   | Beech Run Rd   |  |
| Quadrangle:              | Bens Run 7.5'   | Generally used farm name:   | Morgan Valley Farms  |  |
| Watershed:               | Middle Island Creek   |   |  |  |
|                          |   | ed work described in these materials, an well site restrictions listed under West |  |  |
| WELL SITE                | RESTRICTIONS BEING WAIVI  | ED FOR EXECU  | TION BY A NATURAL PERSON   |  |
| *Please check            | c all that apply  |   |  |  |
| T EVICTO                 | NG WATER WELLS  | Print Name:   | Print Name:  |  |
| L LAISTI                 | NO WATER WELES  |   | Date:  |  |
| DEVELOPED SPRINGS        |   | FOR EXECU   | TION BY A CORPORATION, ETC.  |  |
|                          |   | Company: Morga  |  |  |
| DWEL                     | LINGS   | By: W. Allen Morgi  | Its: President   |  |
|                          | UTUDAL DUU DDICC  |   | 1.0.0  |  |
| □ AGRICULTURAL BUILDINGS |   |   | Signature: W. alle my  |  |
| Wall Oremeter            | Jau Rea Oil & Cas Jas   |   |  |  |
| By: Shane Dowel          | T: Jay-Bee Oil & Gas, Inc.  | Telephone: 304-628-3111   |  |  |
| Its: Office Manag        |   |   |  |  |
|                          |   | Quies   | 2 m 11 T   |  |
|                          | Official Seal<br>Notary Public, State Of West Virginia<br>NOTARY Teresd R. Hall<br>1724 Valley Mill Rd.<br>Waverly, WV 26184<br>My Commission Expires Oct. 09, 2019 | Subscribed and sworn before me this   | Notary Public  |  |
|                          |   | My Commission Expires   | 94 2019  |  |

Oil and Gas Privacy Notice:

The Office of Oil and Gas processes your personal information, such as name, address and telephone number, as part of our regulatory duties. Your personal information may be disclosed to other State agencies or third parties in the normal course of business or as needed to comply with statutory or regulatory requirements, including Freedom of Information Act requests. Our office will appropriately secure your personal information. If you have any questions about our use or your personal information, please contact DEP's Chief Privacy Officer at deprivacyofficer@wv.gov.

| API NO. 47- | 073-   | 07565    |
|-------------|--------|----------|
| OPERATOR    | WELL N | O. P2N2U |

Well Pad Name: P2 Pad

#### STATE OF WEST VIRGINIA DEPARTMENT OF ENVIRONMENTAL PROTECTION, OFFICE OF OIL AND GAS <u>NOTICE OF APPLICATION</u>

Notice Time Requirement: notice shall be provided no later than the filing date of permit application.

Date of Notice: 12-9-2016 Date Permit Application Filed: 12-9-2016

| Notice | of: |
|--------|-----|
|--------|-----|

 PERMIT FOR ANY
 CERTIFICATE OF APPROVAL FOR THE

 WELL WORK
 CONSTRUCTION OF AN IMPOUNDMENT OR PIT

Delivery method pursuant to West Virginia Code § 22-6A-10(b)

| PERSONAL | ✓ REGISTERED | METHOD OF DELIVERY THAT REQUIRES A       |
|----------|--------------|--|
| SERVICE  | MAIL         | <b>RECEIPT OR SIGNATURE CONFIRMATION</b> |

Pursuant to W. Va. Code § 22-6A-10(b) no later than the filing date of the application, the applicant for a permit for any well work or for a certificate of approval for the construction of an impoundment or pit as required by this article shall deliver, by personal service or by registered mail or by any method of delivery that requires a receipt or signature confirmation, copies of the application, the erosion and sediment control plan required by section seven of this article, and the well plat to each of the following persons: (1) The owners of record of the surface of the tract on which the well is or is proposed to be located; (2) The owners of record of the surface tract or tracts overlying the oil and gas leasehold being developed by the proposed well work, if the surface tract is to be used for roads or other land disturbance as described in the erosion and sediment control plan submitted pursuant to subsection (c), section seven of this article; (3) The coal owner, operator or lessee, in the event the tract of land on which the well proposed to be drilled is located [sic] is known to be underlain by one or more coal seams; (4) The owners of record of the surface tract or tracts overlying the oil and gas leasehold being developed by the proposed well work, if the surface tract is to be used for the placement, construction, enlargement, alteration, repair, removal or abandonment of any impoundment or pit as described in section nine of this article; (5) Any surface owner or water purveyor who is known to the applicant to have a water well, spring or water supply source located within one thousand five hundred feet of the center of the well pad which is used to provide water for consumption by humans or domestic animals; and (6) The operator of any natural gas storage field within which the proposed well work activity is to take place. (c)(1) If more than three tenants in common or other co-owners of interests described in subsection (b) of this section hold interests in the lands, the applicant may serve the documents required upon the person described in the records of the sheriff required to be maintained pursuant to section eight, article one, chapter eleven-a of this code. (2) Notwithstanding any provision of this article to the contrary, notice to a lien holder is not notice to a landowner, unless the lien holder is the landowner. W. Va. Code R. § 35-8-5.7.a requires, in part, that the operator shall also provide the Well Site Safety Plan ("WSSP") to the surface owner and any water purveyor or surface owner subject to notice and water testing as provided in section 15 of this rule.

Application Notice WSSP Notice E&S Plan Notice U Well Plat Notice is hereby provided to:

| □ SURFACE OWNER(s)                                 | COAL OWNER OR LESSEE   |
|--|--|
| Name:  | Name:  |
| Address:   | Address:   |
| Name:  | □ COAL OPERATOR  |
| Address:   | Name:  |
|  | Address:   |
| □ SURFACE OWNER(s) (Road and/or Other Disturbance) |  |
| Name:  | SURFACE OWNER OF WATER WELL                                      |
| Address:   | AND/OR WATER PURVEYOB(s)   |
|  | Name: Beech Run Church   |
| Name:  | Address: 990 Beech Run Rd.<br>Friendly ,WV 26146                 |
| Address:   | Friendly ,WV 26146   |
|  | OPERATOR OF ANY INATURAD GAS STORAGE FIELD                       |
| SURFACE OWNER(s) (Impoundments or Pits)            | Name:  |
| Name:  | Address:   |
| Address:   |  |
|  | *Please attach additional forms if necessary<br>WV Department of |
|  | Environmental Protection   |

| API NO. 47-073-0      | 2565  |
|-----------------------|-------|
| OPERATOR WELL NO.     | P2N2U |
| Well Pad Name: P2 Pad |       |

STATE OF WEST VIRGINIA DEPARTMENT OF ENVIRONMENTAL PROTECTION, OFFICE OF OIL AND GAS <u>NOTICE OF APPLICATION</u>

Notice Time Requirement: notice shall be provided no later than the filing date of permit application.

Date of Notice: 12-9-2016 Date Permit Application Filed: 12-9-2016

| Notice ( | of: |
|----------|-----|
|----------|-----|

| PERMIT FOR ANY | CERTIFICATE OF APPROVAL FOR THE       |
|----------------|---------------------------------------|
| WELL WORK      | CONSTRUCTION OF AN IMPOUNDMENT OR PIT |

Delivery method pursuant to West Virginia Code § 22-6A-10(b)

| PERSONAL | REGISTERED | METHOD OF DELIVERY THAT REQUIRES A       |
|----------|------------|--|
| SERVICE  | MAIL       | <b>RECEIPT OR SIGNATURE CONFIRMATION</b> |

Pursuant to W. Va. Code § 22-6A-10(b) no later than the filing date of the application, the applicant for a permit for any well work or for a certificate of approval for the construction of an impoundment or pit as required by this article shall deliver, by personal service or by registered mail or by any method of delivery that requires a receipt or signature confirmation, copies of the application, the erosion and sediment control plan required by section seven of this article, and the well plat to each of the following persons: (1) The owners of record of the surface of the tract on which the well is or is proposed to be located; (2) The owners of record of the surface tract or tracts overlying the oil and gas leasehold being developed by the proposed well work, if the surface tract is to be used for roads or other land disturbance as described in the erosion and sediment control plan submitted pursuant to subsection (c), section seven of this article; (3) The coal owner, operator or lessee, in the event the tract of land on which the well proposed to be drilled is located [sic] is known to be underlain by one or more coal seams; (4) The owners of record of the surface tract or tracts overlying the oil and gas leasehold being developed by the proposed well work, if the surface tract is to be used for the placement, construction, enlargement, alteration, repair, removal or abandonment of any impoundment or pit as described in section nine of this article; (5) Any surface owner or water purveyor who is known to the applicant to have a water well, spring or water supply source located within one thousand five hundred feet of the center of the well pad which is used to provide water for consumption by humans or domestic animals; and (6) The operator of any natural gas storage field within which the proposed well work activity is to take place. (c)(1) If more than three tenants in common or other co-owners of interests described in subsection (b) of this section hold interests in the lands, the applicant may serve the documents required upon the person described in the records of the sheriff required to be maintained pursuant to section eight, article one, chapter eleven-a of this code. (2) Notwithstanding any provision of this article to the contrary, notice to a lien holder is not notice to a landowner, unless the lien holder is the landowner. W. Va. Code R. § 35-8-5.7.a requires, in part, that the operator shall also provide the Well Site Safety Plan ("WSSP") to the surface owner and any water purveyor or surface owner subject to notice and water testing as provided in section 15 of this rule.

Application Notice WSSP Notice E&S Plan Notice Usell Plat Notice is hereby provided to:

| □ SURFACE OWNER(s)                                 | COAL OWNER OR LESSEE                                 |
|--|--|
| Name:  | Name:  |
| Address:   | Address:   |
| Name:  | COAL OPERATOR  |
| Address:   | Name:  |
|  | Address:   |
| □ SURFACE OWNER(s) (Road and/or Other Disturbance) |  |
| Name:  | SURFACE OWNER OF WATER WELL                          |
| Address:   | AND/OR WATER PURVEYOR(s)                             |
|  | Name: Sandra Cornell                                 |
| Name:  | Name: Sandra Cornell Address: PO Box 616 FILCEIVED   |
| Address:   | St.Marys, WV 26170 Office of Cill and Gas            |
|  | OPERATOR OF ANY NATURAL GAS STORAGE FIELD            |
| □ SURFACE OWNER(s) (Impoundments or Pits)          | Name:  |
| Name:  | Address:   |
| Address:   | _  |
|  | *Please attach additional Korms if Recessary 1911 Of |
|  | Environmental Protection                             |

WW-6A (9-13)

| API NO. 47- | 73. | 02565 |   |
|-------------|-----|-------|---|
| OPERATOR    |     |       | _ |

Well Pad Name: P2 Pad

#### STATE OF WEST VIRGINIA DEPARTMENT OF ENVIRONMENTAL PROTECTION, OFFICE OF OIL AND GAS <u>NOTICE OF APPLICATION</u>

Notice Time Requirement: notice shall be provided no later than the filing date of permit application.

Date of Notice: <u>12-9-2016</u> Date Permit Application Filed: <u>12-9-2016</u> Notice of:

| $\checkmark$ | PERMIT FOR ANY | □ CERTIFICATE OF APPROVAL FOR THE     |
|--------------|----------------|---------------------------------------|
|              | WELL WORK      | CONSTRUCTION OF AN IMPOUNDMENT OR PIT |

Delivery method pursuant to West Virginia Code § 22-6A-10(b)

| PERSONAL | REGISTERED | METHOD OF DELIVERY THAT REQUIRES A       |
|----------|------------|--|
| SERVICE  | MAIL       | <b>RECEIPT OR SIGNATURE CONFIRMATION</b> |

Pursuant to W. Va. Code § 22-6A-10(b) no later than the filing date of the application, the applicant for a permit for any well work or for a certificate of approval for the construction of an impoundment or pit as required by this article shall deliver, by personal service or by registered mail or by any method of delivery that requires a receipt or signature confirmation, copies of the application, the erosion and sediment control plan required by section seven of this article, and the well plat to each of the following persons: (1) The owners of record of the surface of the tract on which the well is or is proposed to be located; (2) The owners of record of the surface tract or tracts overlying the oil and gas leasehold being developed by the proposed well work, if the surface tract is to be used for roads or other land disturbance as described in the erosion and sediment control plan submitted pursuant to subsection (c), section seven of this article; (3) The coal owner, operator or lessee, in the event the tract of land on which the well proposed to be drilled is located [sic] is known to be underlain by one or more coal seams; (4) The owners of record of the surface tract or tracts overlying the oil and gas leasehold being developed by the proposed well work, if the surface tract is to be used for the placement, construction, enlargement, alteration, repair, removal or abandonment of any impoundment or pit as described in section nine of this article; (5) Any surface owner or water purveyor who is known to the applicant to have a water well, spring or water supply source located within one thousand five hundred feet of the center of the well pad which is used to provide water for consumption by humans or domestic animals; and (6) The operator of any natural gas storage field within which the proposed well work activity is to take place. (c)(1) If more than three tenants in common or other co-owners of interests described in subsection (b) of this section hold interests in the lands, the applicant may serve the documents required upon the person described in the records of the sheriff required to be maintained pursuant to section eight, article one, chapter eleven-a of this code. (2) Notwithstanding any provision of this article to the contrary, notice to a lien holder is not notice to a landowner, unless the lien holder is the landowner. W. Va. Code R. § 35-8-5.7.a requires, in part, that the operator shall also provide the Well Site Safety Plan ("WSSP") to the surface owner and any water purveyor or surface owner subject to notice and water testing as provided in section 15 of this rule.

Application Notice WSSP Notice E&S Plan Notice Usell Plat Notice is hereby provided to:

| SURFACE OWNER(s)                                   | COAL OWNER OR LESSEE                             |
|--|--|
| Name: William Munday,                              | Name:  |
| Address: 120 Clay St                               | Address:   |
| Morgantown, WV 26501                               |  |
| Name:  | COAL OPERATOR                                    |
| Address:   | Name:  |
|  | Address:   |
| □ SURFACE OWNER(s) (Road and/or Other Disturbance) |  |
| Name:  | SURFACE OWNER OF WATER WELL                      |
| Address:   | AND/OR WATER PURVEYOR(s)                         |
|  | Name: William Munday,                            |
| Name:  | Address: 120 Clay St RECEIVED                    |
| Address:   | Morgantown, WV 26501 Office of Cil and Gas       |
|  | OPERATOR OF ANY NATURAL GAS STORAGE FIELD        |
| □ SURFACE OWNER(s) (Impoundments or Pits)          | Name:  |
| Name:  |  |
| Address:   | Address:Office of Oil and Gas                    |
|  | *Please attach additional forful af necessary of |
|  | Environmental 140266tion                         |

| OPERATOR WELL NO  | P2N2U |
|-------------------|-------|
| Well Pad Name: P2 |       |

#### Notice is hereby given:

Pursuant to West Virginia Code § 22-6A-10(b), notice is hereby given that the undersigned well operator has applied for a permit for well work or for a certificate of approval for the construction of an impoundment or pit.

#### This Notice Shall Include:

Pursuant to W. Va. Code § 22-6A-10(b), this notice shall include: (1) copies of the application; (2) the erosion and sediment control plan required by section seven of this article; and (3) the well plat.

Pursuant to W. Va. Code § 22-6A-10(f), this notice shall include: (1) a statement of the time limits for filing written comments; (2) who may file written comments; (3) the name and address of the secretary for the purpose of filing the comments and obtaining additional information; and (4) a statement that the persons may request, at the time of submitting written comments, notice of the permit decision and a list of persons qualified to test water.

Pursuant to W. Va. Code R. § 35-8-5.7.a, the operator shall provide the Well Site Safety Plan to the surface owner and any water purveyor or surface owner subject to notice and water testing as provided in section 15 of this rule.

Pursuant to W. Va. Code R. § 35-8-15.2.c, this notice shall: (1) contain a statement of the surface owner's and water purveyor's right to request sampling and analysis; (2) advise the surface owner and water purveyor of the rebuttable presumption for contamination or deprivation of a fresh water source or supply; advise the surface owner and water purveyor that refusal to allow the operator to conduct a pre-drilling water well test constitutes a method to rebut the presumption of liability; (3) advise the surface owner and water purveyor of his or her independent right to sample and analyze any water supply at his or her own expense; advise the surface owner and water purveyor whether or not the operator will utilize an independent laboratory to analyze any sample; and (4) advise the surface owner and or water purveyor that he or she can obtain from the Chief a list of water testing laboratories in the subject area capable of and qualified to test water supplies in accordance with standard acceptable methods.

Additional information related to horizontal drilling may be obtained from the Secretary, at the WV Department of Environmental Protection headquarters, located at 601 57<sup>th</sup> Street, SE, Charleston, WV 25304 (304-926-0450) or by visiting <u>www.dep.wv.gov/oil-and-gas/pages/default.aspx</u>.

#### Well Location Restrictions

Pursuant to W. Va. Code § 22-6A-12, Wells may not be drilled within two hundred fifty feet measured horizontally from any existing water well or developed spring used for human or domestic animal consumption. The center of well pads may not be located within six hundred twenty-five feet of an occupied dwelling structure, or a building two thousand five hundred square feet or larger used to house or shelter dairy cattle or poultry husbandry. This limitation is applicable to those wells, developed springs, dwellings or agricultural buildings that existed on the date a notice to the surface owner of planned entry for surveying or staking as provided in section ten of this article or a notice of intent to drill a horizontal well as provided in subsection (b), section sixteen of this article was provided, whichever occurs first, and to any dwelling under construction prior to that date. This limitation may be waived by written consent of the surface owner transmitted to the department and recorded in the real property records maintained by the clerk of the county commission for the county in which such property is located. Furthermore, the well operator may be granted a variance by the secretary from these distance restrictions upon submission of a plan which identifies the sufficient measures, facilities or practices to be employed during well site construction, drilling and operations. The variance, if granted, shall include terms and conditions the department requires to ensure the safety and protection of affected persons and property. The terms and conditions may include insurance, bonding and indemnification, as well as technical requirements. (b) No well pad may be prepared or well drilled within one hundred feet measured horizontally from any perennial stream, natural or artificial lake, pond or reservoir, or a wetland, or within three hundred feet of a naturally reproducing trout stream. No well pad may be located within one thousand feet of a surface or ground water intake of a public water supply. The distance from the public water supply as identified by the department shall be measured as follows: (1) For a surface water intake on a lake or reservoir, the distance shall be measured from the boundary of the lake or reservoir. (2) For a surface water intake on a flowing stream, the distance shall be measured from a semicircular radius extending upstream of the surface water intake. (3) For a groundwater source, the distance shall be measured from the wellhead or spring. The department may, in its discretion, waive these distance restrictions upon submission of a plan identifying sufficient measures, facilities or practices to be employed during well site construction, drilling and operations to protect the waters of the state. A waiver, if granted, shall impose any permit conditions as the secretary considers necessary. (c) Notwithstanding the foregoing provisions of this section, nothing contained in this section prevents an operator from conducting the activities permitted or authorized by a Clean Water Act Section 404 permit or other approval from the United States Army Corps of Engineers within any waters of the state or within the restricted areas referenced in this section. (d) The well location restrictions set forth in this section shall not apply to any well on a multiple well pad if at least one of the wells was permitted prior to the effective date of this article. (e) The secretary shall by December 31, 2012, report to the Legislature on the noise, light, dust and volatile organic compounds generated by the drilling of horizontal wells as they relate to the well location restrictions regarding occupied dwelling structures pursuant to this section, Upon a finding, if any, by the secretary that the well location restrictions regarding occupied dwelling structures are inadequate or otherwise require alteration to address the items WW-6A (8-13)

OPERATOR WELL NO. <u>P2N2U</u> Well Pad Name: P2

examined in the study required by this subsection, the secretary shall have the authority to propose for promulgation legislative rules establishing guidelines and procedures regarding reasonable levels of noise, light, dust and volatile organic compounds relating to drilling horizontal wells, including reasonable means of mitigating such factors, if necessary.

## Water Well Testing:

Pursuant to West Virginia Code § 22-6A-10(d), notification shall be made, with respect to surface landowners identified in subsection (b) or water purveyors identified in subdivision (5), subsection (b) of this section, of the opportunity for testing their water well. The operator shall provide an analysis to such surface landowner or water purveyor at their request.

## Water Testing Laboratories:

Pursuant to West Virginia Code § 22-6A-10(i), persons entitled to notice pursuant to subsection (b) of this section may contact the department to ascertain the names and locations of water testing laboratories in the subject area capable and qualified to test water supplies in accordance with standard accepted methods. In compiling that list of names the department shall consult with the state Bureau for Public Health and local health departments. A surface owner and water purveyor has an independent right to sample and analyze any water supply at his or her own expense. The laboratory utilized by the operator shall be approved by the agency as being certified and capable of performing sample analyses in accordance with this section.

## Rebuttable Presumption for Contamination or Deprivation of a Fresh Water Source or Supply:

W. Va. Code § 22-6A-18 requires that (b) unless rebutted by one of the defenses established in subsection (c) of this section, in any action for contamination or deprivation of a fresh water source or supply within one thousand five hundred feet of the center of the well pad for horizontal well, there is a rebuttable presumption that the drilling and the oil or gas well or either was the proximate cause of the contamination or deprivation of the fresh water source or supply. (c) In order to rebut the presumption of liability established in subsection (b) of this section, the operator must prove by a preponderance of the evidence one of the following defenses: (1) The pollution existed prior to the drilling or alteration activity as determined by a predrilling or prealteration water well test. (2) The landowner or water purveyor refused to allow the operator access to the property to conduct a predrilling or prealteration water well test. (3) The water supply is not within one thousand five hundred feet of the well. (4) The pollution occurred more than six months after completion of drilling or alteration activities. (5) The pollution occurred as the result of some cause other than the drilling or alteration activity. (d) Any operator electing to preserve its defenses under subdivision (1), subsection (c) of this section shall retain the services of an independent certified laboratory to conduct the predrilling or prealteration water well test. A copy of the results of the test shall be submitted to the department and the surface owner or water purveyor in a manner prescribed by the secretary. (e) Any operator shall replace the water supply of an owner of interest in real property who obtains all or part of that owner's supply of water for domestic, agricultural, industrial or other legitimate use from an underground or surface source with a comparable water supply where the secretary determines that the water supply has been affected by contamination, diminution or interruption proximately caused by the oil or gas operation, unless waived in writing by that owner. (f) The secretary may order the operator conducting the oil or gas operation to: (1) Provide an emergency drinking water supply within twenty-four hours; (2) Provide temporary water supply within seventy-two hours; (3) Within thirty days begin activities to establish a permanent water supply or submit a proposal to the secretary outlining the measures and timetables to be used in establishing a permanent supply. The total time in providing a permanent water supply may not exceed two years. If the operator demonstrates that providing a permanent replacement water supply cannot be completed within two years, the secretary may extend the time frame on case-by-case basis; and (4) Pay all reasonable costs incurred by the real property owner in securing a water supply. (g) A person as described in subsection (b) of this section aggrieved under the provisions of subsections (b), (e) or (f) of this section may seek relief in court... (i) Notwithstanding the denial of the operator of responsibility for the damage to the real property owner's water supply or the status of any appeal on determination of liability for the damage to the real property owner's water supply, the operator may not discontinue providing the required water service until authorized to do so by the secretary or a court of competent jurisdiction.

## Written Comment:

Pursuant to West Virginia Code § 22-6A-11(a), all persons described in subsection (b), section ten of this article may file written comments with the secretary as to the location or construction of the applicant's proposed well work within thirty days after the application is filed with the secretary. All persons described in West Virginia Code § 22-6A-10(b) may file written comments as to the location or construction of the applicant's proposed well work to the Secretary at:

Chief, Office of Oil and Gas Department of Environmental Protection 601 57<sup>th</sup> St. SE Charleston, WV 25304 (304) 926-0450 REGEIVED Office of Oil and Gas

DEC 1 4 2016

Such persons may request, at the time of submitting written comments, notice of the permit decision and a list of persons qualified to test water. NOTE: YOU ARE NOT REQUIRED TO FILE ANY COMMENT.

Environmental Protection

WW-6A (8-13)

| API NO. 47- 73 . 02 | 2565 |
|---------------------|------|
| OPERATOR WELL NO.   |      |
| Well Pad Name: P2   |      |

## Time Limits and Methods for Filing Comments.

The law requires these materials to be served on or before the date the operator files its Application. You have **THIRTY (30) DAYS** after the filing date to file your comments. Comments must be filed in person or received in the mail by the Chief's office by the time stated above. You may call the Chief's office to be sure of the date. Check with your postmaster to ensure adequate delivery time or to arrange special expedited handling. If you have been contacted by the well operator and you have signed a "voluntary statement of no objection" to the planned work described in these materials, then the permit may be issued at any time.

Pursuant to West Virginia Code § 22-6A-11(c)(2), Any objections of the affected coal operators and coal seam owners and lessees shall be addressed through the processes and procedures that exist under sections fifteen, seventeen and forty, article six of this chapter, as applicable and as incorporated into this article by section five of this article. The written comments filed by the parties entitled to notice under subdivisions (1), (2), (4), (5) and (6), subsection (b), section ten of this article shall be considered by the secretary in the permit issuance process, but the parties are not entitled to participate in the processes and proceedings that exist under sections fifteen, seventeen or forty, article six of this chapter, as applicable and as incorporated into this article by section five of this article.

#### **Comment Requirements**

Your comments must be in writing and include your name, address and telephone number, the well operator's name and well number and the approximate location of the proposed well site including district and county from the application. You may add other documents, such as sketches, maps or photographs to support your comments.

Disclaimer: All comments received will be placed on our web site http://www.dep.wv.gov/oil-and-gas/Horizontal-

<u>Permits/Pages/default.aspx</u> and the applicant will automatically be forwarded an email notice that such comments have been submitted. The applicant will be expected to provide a response to comments submitted by any surface owner, water purveyor or natural gas storage operator noticed within the application.

## Permit Denial or Condition

The Chief has the power to deny or condition a well work permit. Pursuant to West Virginia Code § 22-6A-8(d), the permit may not be issued or be conditioned, including conditions with respect to the location of the well and access roads prior to issuance if the director determines that:

- (1) The proposed well work will constitute a hazard to the safety of persons;
- (2) The plan for soil erosion and sediment control is not adequate or effective;
- (3) Damage would occur to publicly owned lands or resources; or
- (4) The proposed well work fails to protect fresh water sources or supplies.

A permit may also be denied under West Virginia Code § 22-6A-7(k), the secretary shall deny the issuance of a permit if the secretary determines that the applicant has committed a substantial violation of a previously issued permit for a horizontal well, including the applicable erosion and sediment control plan associated with the previously issued permit, or a substantial violation of one or more of the rules promulgated under this article, and in each instance has failed to abate or seek review of the violation within the time prescribed by the secretary pursuant to the provisions of subdivisions (1) and (2), subsection (a), section five of this article and the rules promulgated hereunder, which time may not be unreasonable.

Pursuant to West Virginia Code § 22-6A-10(g), any person entitled to submit written comments to the secretary pursuant to subsection (a), section eleven of this article, shall also be entitled to receive from the secretary a copy of the permit as issued or a copy of the order modifying or denying the permit if the person requests receipt of them as a part of the written comments submitted concerning the permit application. Such persons may request, at the time of submitting written comments, notice of the permit decision and a list of persons qualified to test water.

RECEIVED Office of Oil and Gas

DEC 1 4 2016

WV Department of Environmental Protection

# 06/16/2017

WW-6A (8-13)

| API NO. 47-07  | 3. 0    | 2565  |
|----------------|---------|-------|
| OPERATOR WE    | ELL NO. | P2N2U |
| Well Pad Name: | P2      |       |

## Notice is hereby given by:

| Well Opera  | tor: Jay-Bee Oil & Gas, Ir | nc.   |   |
|-------------|----------------------------|-------|---|
| Telephone:  | 304-628-3111               |       | _ |
| Email: sdow | ell@jaybeeoil.com          |       | 0 |
|             |                            | 01 11 | - |

## **Oil and Gas Privacy Notice:**

| Address: 35   | 70 Shields Hill Rd. |  |
|---------------|---------------------|--|
| Cairo, WV 263 | 37                  |  |
| Facsimile:    | 304-628-3119        |  |

The Office of Oil and Gas processes your personal information, such as name, address and telephone number, as part of our regulatory duties. Your personal information may be disclosed to other State agencies or third parties in the normal course of business or as needed to comply with statutory or regulatory requirements, including Freedom of Information Act requests. Our office will appropriately secure your personal information. If you have any questions about our use or your personal information, please contact DEP's Chief Privacy Officer at depprivacyofficer@wv.gov.

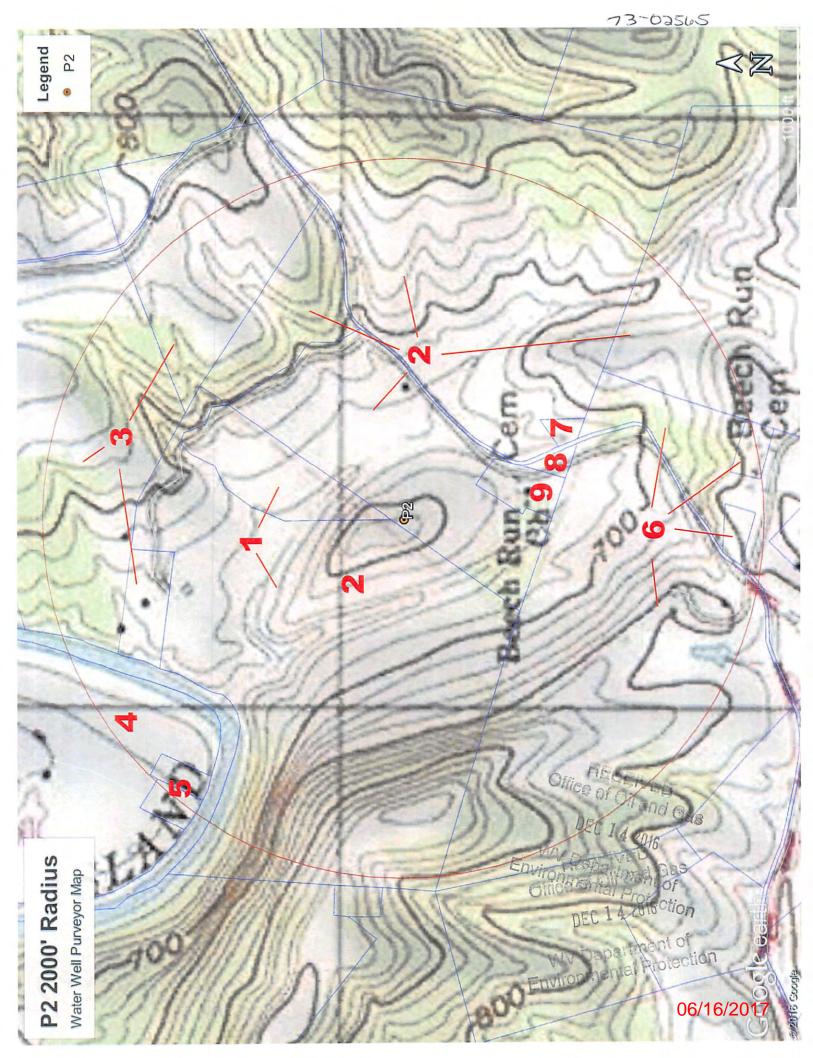
| 5.57                                      | Official Seal                         |   |
|---|---------------------------------------|---|
| A AC                                      | Notary Public, State Of West Virginia |   |
| 1 1 2 2                                   | Teresa R. Hall                        |   |
| i i i i i i i i i i i i i i i i i i i     | 1724 Valley Mill Rd.                  | L |
| and the second second                     | Waverly, WV 26184                     | 1 |
| Sandan and and and and and and and and an | My Commission Expires Oct. 09, 2019   |   |

| Subscribed and sworn before me this $\underline{q}^{\mu}$ day of $\underline{Q}_{\ell}$ | ,2010.        |
|---|---------------|
| Yuresa R. Hall  | Notary Public |
| My Commission Expires act 944 2019  |               |

RECEIVED Office of Oil and Gas

DEC 1 4 2016

WV Department of Environmental Protection



| API NO. 47-073-02 | 25665 |  |
|-------------------|-------|--|
| OPERATOR WELL NO. | •     |  |

Well Pad Name: P2 Pad

## STATE OF WEST VIRGINIA DEPARTMENT OF ENVIRONMENTAL PROTECTION, OFFICE OF OIL AND GAS <u>NOTICE OF APPLICATION</u>

Notice Time Requirement: notice shall be provided no later than the filing date of permit application.

Date of Notice: 12-9-2016 Date Permit Application Filed: 12-9-2016

| Notice | of: |
|--------|-----|
|--------|-----|

 PERMIT FOR ANY

WELL WORK

CERTIFICATE OF APPROVAL FOR THE

CONSTRUCTION OF AN IMPOUNDMENT OR PIT

Delivery method pursuant to West Virginia Code § 22-6A-10(b)

| PERSONAL | REGISTERED | METHOD OF DELIVERY THAT REQUIRES A       |
|----------|------------|--|
| SERVICE  | MAIL       | <b>RECEIPT OR SIGNATURE CONFIRMATION</b> |

Pursuant to W. Va. Code § 22-6A-10(b) no later than the filing date of the application, the applicant for a permit for any well work or for a certificate of approval for the construction of an impoundment or pit as required by this article shall deliver, by personal service or by registered mail or by any method of delivery that requires a receipt or signature confirmation, copies of the application, the erosion and sediment control plan required by section seven of this article, and the well plat to each of the following persons: (1) The owners of record of the surface of the tract on which the well is or is proposed to be located; (2) The owners of record of the surface tract or tracts overlying the oil and gas leasehold being developed by the proposed well work, if the surface tract is to be used for roads or other land disturbance as described in the erosion and sediment control plan submitted pursuant to subsection (c), section seven of this article; (3) The coal owner, operator or lessee, in the event the tract of land on which the well proposed to be drilled is located [sic] is known to be underlain by one or more coal seams; (4) The owners of record of the surface tract or tracts overlying the oil and gas leasehold being developed by the proposed well work, if the surface tract is to be used for the placement, construction, enlargement, alteration, repair, removal or abandonment of any impoundment or pit as described in section nine of this article; (5) Any surface owner or water purveyor who is known to the applicant to have a water well, spring or water supply source located within one thousand five hundred feet of the center of the well pad which is used to provide water for consumption by humans or domestic animals; and (6) The operator of any natural gas storage field within which the proposed well work activity is to take place. (c)(1) If more than three tenants in common or other co-owners of interests described in subsection (b) of this section hold interests in the lands, the applicant may serve the documents required upon the person described in the records of the sheriff required to be maintained pursuant to section eight, article one, chapter eleven-a of this code. (2) Notwithstanding any provision of this article to the contrary, notice to a lien holder is not notice to a landowner, unless the lien holder is the landowner. W. Va. Code R. § 35-8-5.7.a requires, in part, that the operator shall also provide the Well Site Safety Plan ("WSSP") to the surface owner and any water purveyor or surface owner subject to notice and water testing as provided in section 15 of this rule.

Application Notice WSSP Notice E&S Plan Notice Usell Plat Notice is hereby provided to:

| □ SURFACE OWNER(s)                                 | COAL OWNER OR LESSEE  |
|--|---|
| Name:  | Name:   |
| Address:   | Address:  |
| Name:  | COAL OPERATOR   |
| Address:   | Name:   |
|  | Address:  |
| □ SURFACE OWNER(s) (Road and/or Other Disturbance) |   |
| Name:  | SURFACE OWNER OF WATER WELL   |
| Address:   | AND/OR WATER PURVEYOR(ş)  |
|  | Name: William Bunner et al  |
| Name:  | Address: 6050 N.Pleasants Hwy   |
| Address:   | St.Marys, WV 26170  |
|  | DOPERATOR OF ANY NATURAL OAS STORAGE FIELD  |
| □ SURFACE OWNER(s) (Impoundments or Pits)          | Name: Office of Oil and Gas   |
| Name:  | Address:  |
| Address:   | DEC 1 4 2016  |
|  | *Please attach additional forms if necessary  |
|  | in the term of the terms of terms |

WV Department of Environmental Protection

## P2 Topo Water Well Reference

| Reference | Мар | Parcel         | First                   | Surname      | Address             | City              | State | Zip   |
|-----------|-----|----------------|-------------------------|--------------|---------------------|-------------------|-------|-------|
| 1         | 7   | 32, 32.2,      | Lori Jean               | Barbarow     | PO Box 456          | St. Marys         | WV    | 26170 |
| 2         | 7   | 24, 24.2, 24.3 | Morgan Valley Farms     |              | 1100 Beech Run Rd   | Friendly          | WV    | 26146 |
| 3         | 7   | 20, 19, 32.1   | James Allen & Lenora    | Renner       | 235 Red Barn Rd     | Friendly          | WV    | 26146 |
| 4         | 7   | 6              | Jay                     | Renner       | 2578 Cedar Run Rd   | Friendly          | WV    | 26146 |
| 5         | 7   | 6.1, 6.2       | Charlene Butler c/o Dia | ne Shingler  | 802 4th St.         | St. Marys         | WV    | 26170 |
| 6         | 7   | 30             | Francis                 | Kaess        | 561 Chaffeeville Rd | Storris Mansfield | СТ    | 6268  |
| 7         | 7   | 24.4           | Sandra E.               | Cornell      | PO Box 616          | St. Marys         | WV    | 26170 |
| 8         | 7   | 24.5           | William                 | Bunner et al | 120 Clay St         | Morgantown        | WV    | 26501 |
| 9         | 7   | 24.1           | Beech Run Church        |              | 990 Beech Run Rd    | Friendly          | WV    | 26146 |

\* deceased with no heirs or contacts. All previous mail returned with no forwarding address.

WV Department of Environmental Protection Ollice of Oll and Gas DEC 1 4 2016

WW-2B1

73-02565

Well No. P2N2U

## West Virginia Department of Environmental Protection Office of Oil and Gas

## NOTICE TO SURFACE OWNERS

The well operator named below is preparing to file for a permit from the state to drill a new well. Before a well work permit can be filed with the Chief of the Office of Oil and Gas, the well operator is required to have given notice of the right to request water well or spring analytical testing. This notice shall be given to the owners or occupants of land which have a water well or spring being utilized for human consumption, domestic animals, or other general use and which is located within 1000 feet of the proposed well site.

With this form, the operator is giving you notice of your right to request analytical testing. The operator is required to sample and analyze the water wells or springs of all owners or occupants who request it. Therefore, if you wish to have your water well or spring tested, contact the operator named below.

All sampling shall be completed prior to drilling. Within thirty (30) days of the receipt of such sample analyses the operator shall submit the results to the Chief of the Office of Oil and Gas and to the owners or occupants who may have requested them.

If no water well or spring is located within 1000 feet, the Chief may require the operator to sample and analyze water from a water well or spring within 2000 feet of the proposed well site.

Be advised, you have the right to sample and analyze any water supply at your own expense.

The laboratory used by the operator to analyze the samples will be approved by the Chief. The operator named below has decided to use the following laboratory to analyze the water samples:

|   | Contractor Name    | Reliance Laboratories                     |
|---|--------------------|---|
| Х | Well operator's pr | ivate laboratory                          |
|   | Well Operator      | Jay-Bee Oil & Gas, INC                    |
|   | Address            | 3570 Shields Hill Rd / 1720 Route 22 East |
|   |                    | Cairo, WV 26337 / Union, NJ 07083         |
|   | Telephone          | 304-628-3111                              |

FOR OPERATOR'S USE ONLY: Below, or on an attached page, list those persons which were given this notice. Place an asterisk beside the one(s) that contacted you and requested sampling and analyses. If there were no requests made, indicate by underling which one you have selected to sample and analyze. If there are no water wells or springs within 1000 feet of the proposed site please indicate such.

ice of Oll and Gas DEC 1 4 2016 WV Department of Environmental Protection

06/16/2017

## STATE OF WEST VIRGINIA DEPARTMENT OF ENVIRONMENTAL PROTECTION, OFFICE OF OIL AND GAS NOTICE OF ENTRY FOR PLAT SURVEY

Notice Time Requirement: Notice shall be provided at least SEVEN (7) days but no more than FORTY-FIVE (45) days prior to entry Date of Notice: 7 20/110 Date of Planned Entry: 7/27/16

#### Delivery method pursuant to West Virginia Code § 22-6A-10a

| PERSONAL | Ē | REGISTERED | METHOD OF DELIVERY THAT REQUIRES A |
|----------|---|------------|------------------------------------|
| SERVICE  |   | MAIL       | RECEIPT OR SIGNATURE CONFIRMATION  |

Pursuant to West Virginia Code § 22-6A-10(a), Prior to filing a permit application, the operator shall provide notice of planned entry on to the surface tract to conduct any plat surveys required pursuant to this article. Such notice shall be provided at least seven days but no more than forty-five days prior to such entry to: (1) The surface owner of such tract; (2) to any owner or lessee of coal seams beneath such tract that has filed a declaration pursuant to section thirty-six, article six, chapter twenty-two of this code: and (3) any owner of minerals underlying such tract in the county tax records. The notice shall include a statement that copies of the state Erosion and Sediment Control Manual and the statutes and rules related to oil and gas exploration and production may be obtained from the Secretary, which statement shall include contact information, including the address for a web page on the Secretary's web site, to enable the surface owner to obtain copies from the secretary.

#### Notice is hereby provided to:

| SURFACE OWNER(s)   | □ COAL OWNER OR LESSEE  |
|--|---|
| Name: Frank G. Knight and Connie Knight (LE) do Bentley Knight | Name:   |
| Address: 726 James Street                                      | Address:  |
| New Martineville, WV 26155                                     |   |
| Name:  |   |
| Address:   | MINERAL OWNER(s)  |
|  | Name: Frank G. Knight and Connie Knight (LE) c/o Bentley Knight |
| Name:  | Address: 726 James Street                                       |
| Address:   | New Marlinsville, WV 26155                                      |
|  | *nlesse attach additional forms if necessary                    |

#### Notice is hereby given:

Pursuant to West Virginia Code § 22-6A-10(a), notice is hereby given that the undersigned well operator is planning entry to conduct a plat survey on the tract of land as follows:

Copies of the state Erosion and Sediment Control Manual and the statutes and rules related to oil and gas exploration and production may be obtained from the Secretary, at the WV Department of Environmental Protection headquarters, located at 601 57th Street, SE, Charleston, WV 25304 (304-926-0450). Copies of such documents or additional information related to horizontal drilling may be obtained from the Secretary by visiting www.dep.wv.gov/oil-and-gas/pages/default.aspx

#### Notice is hereby given by:

| Well Operator: | Jay-Bea Oil & Gas, Inc. | Address:   | 3570 Shields Hill Rd. |               |
|----------------|-------------------------|------------|-----------------------|---------------|
| Telephone:     | 304-628-3111            |            | Cairo, WV 26337       |               |
| Email:         | sdowell@jaybeeoil.com   | Facsimile: | 304-628-3119          | a Fit         |
| Oil and Gas F  | rivacy Notice:          |            |                       | Office of OIL |

### **Oil and Gas Privacy Notice:**

The Office of Oil and Gas processes your personal information, such as name, address and telephone number, as part of our regulatory duties. Your personal information may be disclosed to other State agencies or third parties in the normal course of business or as needed to comply with statutory or regulatory requirements, including Freedom of Information Act requests Our office will appropriately secure your personal information. If you have any questions about our use or your personal information, please contact nvironmental Protection/16/2017 DEP's Chief Privacy Officer at depprivacyofficer@wv.gov.

**WW-6A3** (1/12)

## STATE OF WEST VIRGINIA DEPARTMENT OF ENVIRONMENTAL PROTECTION, OFFICE OF OIL AND GAS NOTICE OF ENTRY FOR PLAT SURVEY

Notice Time Requirement: Notice shall be provided at least SEVEN (7) days but no more than FORTY-FIVE (45) days prior to entry Date of Notice: 7/20110 Date of Planned Entry: 7/27/110

## Delivery method pursuant to West Virginia Code § 22-6A-10a

| PERSONAL | REGISTERED | iii ii | METHOD OF DELIVERY THAT REQUIRES A |
|----------|------------|--------|------------------------------------|
| SERVICE  | MAIL       |        | RECEIPT OR SIGNATURE CONFIRMATION  |

Pursuant to West Virginia Code § 22-6A-10(a), Prior to filing a permit application, the operator shall provide notice of planned entry on to the surface tract to conduct any plat surveys required pursuant to this article. Such notice shall be provided at least seven days but no more than forty-five days prior to such entry to: (1) The surface owner of such tract; (2) to any owner or lessee of coal seams beneath such tract that has filed a declaration pursuant to section thirty-six, article six, chapter twenty-two of this code; and (3) any owner of minerals underlying such tract in the county tax records. The notice shall include a statement that copies of the state Erosion and Sediment Control Manual and the statutes and rules related to oil and gas exploration and production may be obtained from the Secretary, which statement shall include contact information, including the address for a web page on the Secretary's web site, to enable the surface owner to obtain copies from the secretary.

Notice is hereby provided to:

| SURFACE OWNER(s) /            | COAL OWNER OR LESSEE                         |
|-------------------------------|--|
| Name: Greg & Darrin Underwood | Name:  |
| Address: 1205 Blackhawk Place | Address:                                     |
| Pontiac, IL 61764             |  |
| Name:                         |  |
| Address:                      | MINERAL OWNER(s)                             |
|                               | Name:  |
| Name:                         | Address:                                     |
| Address:                      |  |
|                               | *nlesse attach additional forms if necessary |

#### Notice is hereby given:

Pursuant to West Virginia Code § 22-6A-10(a), notice is hereby given that the undersigned well operator is planning entry to conduct a plat survey on the tract of land as follows:

Copies of the state Erosion and Sediment Control Manual and the statutes and rules related to oil and gas exploration and production may be obtained from the Secretary, at the WV Department of Environmental Protection headquarters, located at 601 57th Street, SE, Charleston, WV 25304 (304-926-0450). Copies of such documents or additional information related to horizontal drilling may be obtained from the Secretary by visiting www.dep.wv.gov/oil-and-gas/pages/default.aspx.

#### Notice is hereby given by:

| Well Operator: | Jay-Bee Oil & Gas, Inc. | Address:   | 3570 Shleids Hill Rd. |
|----------------|-------------------------|------------|-----------------------|
| Telephone:     | 304-628-3111            |            | Cairo, WV 26337       |
| Email:         | sdowell@jaybeecil.com   | Facsimile: | 304-628-3119          |
| Oil and Gas F  | rivacy Notice:          |            | Office of File        |

#### **Oil and Gas Privacy Notice:**

The Office of Oil and Gas processes your personal information, such as name, address and telephone number, as part of our regulatory duties. Your personal information may be disclosed to other State agencies or third parties in the normal course of business or as needed to comply with statutory or regulatory requirements, including Freedom of Information Act requests. Our office will appropriately secure your personal information. If you have any questions about our use or your personal information, please contact DEP's Chief Privacy Officer at depprivacyofficer@wv.gov.

ruse or you Environmental Protection 06/16/2017

## Operator Well No. P2N2, P2N2U

## STATE OF WEST VIRGINIA DEPARTMENT OF ENVIRONMENTAL PROTECTION, OFFICE OF OIL AND GAS NOTICE OF ENTRY FOR PLAT SURVEY

Notice Time Requirement: Notice shall be provided at least SEVEN (7) days but no more than FORTY-FIVE (45) days prior to entry Date of Notice: 7/20/3016 Date of Planned Entry: 7/27/2010

## Delivery method pursuant to West Virginia Code § 22-6A-10a

| PERSONAL | REGISTERED | METHOD OF DELIVERY THAT REQUIRES A |
|----------|------------|------------------------------------|
| SERVICE  | MAIL       | RECEIPT OR SIGNATURE CONFIRMATION  |

Pursuant to West Virginia Code § 22-6A-10(a), Prior to filing a permit application, the operator shall provide notice of planned entry on to the surface tract to conduct any plat surveys required pursuant to this article. Such notice shall be provided at least seven days but no more than forty-five days prior to such entry to: (1) The surface owner of such tract; (2) to any owner or lessee of coal seams beneath such tract that has filed a declaration pursuant to section thirty-six, article six, chapter twenty-two of this code; and (3) any owner of minerals underlying such tract in the county tax records. The notice shall include a statement that copies of the state Erosion and Sediment Control Manual and the statutes and rules related to oil and gas exploration and production may be obtained from the Secretary, which statement shall include contact information, including the address for a web page on the Secretary's web site, to enable the surface owner to obtain copies from the secretary.

#### Notice is hereby provided to:

| SURFACE OWNER(s)                         | COAL OWNER OR LESSEE                         |
|--|--|
| Name: James Allen Renner & Lenora Renner | Name:  |
| Address: 335 Red Barn Road               | Address:                                     |
| Friandly, WV 26146                       |  |
| Name:                                    |  |
| Address:                                 | MINERAL OWNER(s)                             |
|  | Name: James Allen Renner & Lenora Renner     |
| Name:                                    | Address: 335 Red Barn Road                   |
| Address:                                 | Friendly, WV 26146                           |
|  | *please attach additional forms if necessary |

#### Notice is hereby given:

Pursuant to West Virginia Code § 22-6A-10(a), notice is hereby given that the undersigned well operator is planning entry to conduct a plat survey on the tract of land as follows:

| State:      | West Virginia  | Approx. Latitude & Longitude: | 39.43573389 -81.04299762 |   |
|-------------|----------------|-------------------------------|--------------------------|---|
| County:     | Pleasants      | Public Road Access:           | Beech Run                |   |
| District:   | Union          | Watershed:                    | Middle Island Creek      |   |
| Quadrangle: | Ben's Run 7.5' | Generally used farm name:     |                          | _ |

Copies of the state Erosion and Sediment Control Manual and the statutes and rules related to oil and gas exploration and production may be obtained from the Secretary, at the WV Department of Environmental Protection headquarters, located at 601 57th Street, SE, Charleston, WV 25304 (304-926-0450). Copies of such documents or additional information related to horizontal drilling may be obtained from the Secretary by visiting www.dep.wv.gov/oil-and-gas/pages/default.aspx

#### Notice is hereby given by:

| Well Operator: | Jay-Bee Oll & Gas, Inc. | Address: 3570 Shields Hill Rd.     |  |
|----------------|-------------------------|------------------------------------|--|
| Telephone:     | 304-628-3111            | Cairo, WV 26337                    |  |
| Email:         | sdowell@jaybeeoil.com   | Facsimile: 304-628-3119 Ore: 11505 |  |
|                |                         | Children and the second            |  |

Oil and Gas Privacy Notice: The Office of Oil and Gas processes your personal information, such as name, address and telephone number, as part of our regulatory duties. Your personal information may be disclosed to other State agencies or third parties in the normal course of business or as needed to comply with statutory or regulatory requirements, including Freedom of Information Act requests. Our office will appropriately secure your personal information. If you have any questions about our use or your personal information, please contact onmental protection DEP's Chief Privacy Officer at depprivacyofficer@wv.gov.

06/16/2017

## Operator Well No. P2N2, P2N2U

## STATE OF WEST VIRGINIA DEPARTMENT OF ENVIRONMENTAL PROTECTION, OFFICE OF OIL AND GAS NOTICE OF ENTRY FOR PLAT SURVEY

| Notice Time Requirement: Notice  | shall be provided at least S | EVEN (7) days but no more than FORTY-FIVE (45) days prior to |
|----------------------------------|------------------------------|--|
| entry<br>Date of Notice: 7/20/10 |                              | -10-11   |
| Date of Notice: 7120110          | Date of Planned Entry:       | 7/2/1/4  |

#### Delivery method pursuant to West Virginia Code § 22-6A-10a

| PERSONAL | REGISTERED | 80 | METHOD OF DELIVERY THAT REQUIRES A |
|----------|------------|----|------------------------------------|
| SERVICE  | MAIL       |    | RECEIPT OR SIGNATURE CONFIRMATION  |

Pursuant to West Virginia Code § 22-6A-10(a), Prior to filing a permit application, the operator shall provide notice of planned entry on to the surface tract to conduct any plat surveys required pursuant to this article. Such notice shall be provided at least seven days but no more than forty-five days prior to such entry to: (1) The surface owner of such tract; (2) to any owner or lessee of coal seams beneath such tract that has filed a declaration pursuant to section thirty-six, article six, chapter twenty-two of this code; and (3) any owner of minerals underlying such tract in the county tax records. The notice shall include a statement that copies of the state Erosion and Sediment Control Manual and the statutes and rules related to oil and gas exploration and production may be obtained from the Secretary, which statement shall include contact information, including the address for a web page on the Secretary's web site, to enable the surface owner to obtain copies from the secretary.

#### Notice is hereby provided to:

| SURFACE OWNER(s)            | / | □ COAL OWNER OR LESSEE                       |
|-----------------------------|---|--|
| Name: Jay H. Renner         | / | Name:  |
| Address: 2578 Cedar Run Rd. |   | Address:                                     |
| Friendly, WV 26146          |   |  |
| Name:                       |   |  |
| Address:                    |   | MINERAL OWNER(s)                             |
|                             |   | Name: Jay H. Renner                          |
| Name:                       |   | Address: 2578 Cedar Run Rd.                  |
| Address:                    |   | Friendly, WV 26146                           |
|                             |   | *please attach additional forms if necessary |

#### Notice is hereby given:

Pursuant to West Virginia Code § 22-6A-10(a), notice is hereby given that the undersigned well operator is planning entry to conduct a plat survey on the tract of land as follows:

| State:      | West Virginia  | Approx. Latitude & Longitude: | 39.43573389 -81.04299762 |  |
|-------------|----------------|-------------------------------|--------------------------|--|
| County:     | Pleasants      | Public Road Access:           | Beech Run                |  |
| District:   | Union          | Watershed:                    | Middle Island Creek      |  |
| Quadrangle: | Ben's Run 7.5' | Generally used farm name:     |                          |  |
|             |                |                               |                          |  |

Copies of the state Erosion and Sediment Control Manual and the statutes and rules related to oil and gas exploration and production may be obtained from the Secretary, at the WV Department of Environmental Protection headquarters, located at 601 57<sup>th</sup> Street, SE, Charleston, WV 25304 (304-926-0450). Copies of such documents or additional information related to horizontal drilling may be obtained from the Secretary by visiting <u>www.dep.wv.gov/oil-and-gas/pages/default.aspx</u>.

#### Notice is hereby given by:

| Well Operator: | Jay-Bee Oll & Gas, Inc. | Address:   | 3570 Shields Hill Rd. |  |
|----------------|-------------------------|------------|-----------------------|--|
| Telephone:     | 304-628-3111            |            | Cairo, WV 26337       |  |
| Email:         | sdowell@jaybeecil.com   | Facsimile: | 304-628-3119          |  |

#### **Oil and Gas Privacy Notice:**

The Office of Oil and Gas processes your personal information, such as name, address and telephone number, as part of our regulatory duties. Your personal information may be disclosed to other State agencies or third parties in the normal course of business or as needed to comply with statutory or regulatory requirements, including Freedom of Information Act requests. Our office will appropriately secure your personal information. If you have any questions about our use or your personal information, please contact DEP's Chief Privacy Officer at depprivacyofficer@wv.gov.

Environmental Protection

Par

06/16/2017

## STATE OF WEST VIRGINIA DEPARTMENT OF ENVIRONMENTAL PROTECTION, OFFICE OF OIL AND GAS NOTICE OF ENTRY FOR PLAT SURVEY

Notice Time Requirement: Notice shall be provided at least SEVEN (7) days but no more than FORTY-FIVE (45) days prior to entry Date of Notice: 7 20 10 Date of Planned Entry: 7/27/10

## Delivery method pursuant to West Virginia Code § 22-6A-10a

| PERSONAL | REGISTERED | METHOD OF DELIVERY THAT REQUIRES A |
|----------|------------|------------------------------------|
| SERVICE  | MAIL       | RECEIPT OR SIGNATURE CONFIRMATION  |

Pursuant to West Virginia Code § 22-6A-10(a), Prior to filing a permit application, the operator shall provide notice of planned entry on to the surface tract to conduct any plat surveys required pursuant to this article. Such notice shall be provided at least seven days but no more than forty-five days prior to such entry to: (1) The surface owner of such tract; (2) to any owner or lessee of coal seams beneath such tract that has filed a declaration pursuant to section thirty-six, article six, chapter twenty-two of this code; and (3) any owner of minerals underlying such tract in the county tax records. The notice shall include a statement that copies of the state Erosion and Sediment Control Manual and the statutes and rules related to oil and gas exploration and production may be obtained from the Secretary, which statement shall include contact information, including the address for a web page on the Secretary's web site, to enable the surface owner to obtain copies from the secretary.

### Notice is hereby provided to:

| SURFACE OWNER(s)                  | □ COAL OWNER OR LESSEE                       |
|-----------------------------------|--|
| Name: John L. & Barbara D. Renner | Name:  |
| Address: 8499 Arvilla Rd.         | Address:                                     |
| Friendly, WV 26146                |  |
| Name:                             |  |
| Address:                          | MINERAL OWNER(s)                             |
|                                   | Name:  |
| Name:                             | Address:                                     |
| Address:                          |  |
|                                   | *please attach additional forms if necessary |

#### Notice is hereby given:

Pursuant to West Virginia Code § 22-6A-10(a), notice is hereby given that the undersigned well operator is planning entry to conduct a plat survey on the tract of land as follows:

| State:      | West Virginia  | Approx. Latitude & Longitude: | 39.43573389 -81.04299762 |  |
|-------------|----------------|-------------------------------|--------------------------|--|
| County:     | Pleasants      | Public Road Access:           | Beech Ruл                |  |
| District:   | Union          | Watershed:                    | Middle Island Creek      |  |
| Quadrangle: | Ben's Run 7.5' | Generally used farm name:     |                          |  |
|             |                |                               |                          |  |

Copies of the state Erosion and Sediment Control Manual and the statutes and rules related to oil and gas exploration and production may be obtained from the Secretary, at the WV Department of Environmental Protection headquarters, located at 601 57th Street, SE, Charleston, WV 25304 (304-926-0450). Copies of such documents or additional information related to horizontal drilling may be obtained from the Secretary by visiting www.dep.wv.gov/oil-and-gas/pages/default.aspx

#### Notice is hereby given by:

| Well Operator: | Jay-Beo Oil & Gas, Inc. | Address:   | 3570 Shleids Hill Rd.      |  |
|----------------|-------------------------|------------|----------------------------|--|
| Telephone:     | 304-628-3111            |            | Cairo, WV 26337            |  |
| Email:         | sdowell@jaybeecil.com   | Facsimile: | 304-628-3119 Grine History |  |

Oil and Gas Privacy Notice: The Office of Oil and Gas processes your personal information, such as name, address and telephone number, as part of our regulatory duties. Your personal information may be disclosed to other State agencies or third parties in the normal course of business or as needed to comply with statutory or regulatory requirements, including Freedom of Information Act, requests. Our office will appropriately secure your personal information. If you have any questions about our use or your personal information, please contact DEP's Chief Privacy Officer at depprivacyofficer@wv.gov.

06/16/2017

## STATE OF WEST VIRGINIA DEPARTMENT OF ENVIRONMENTAL PROTECTION, OFFICE OF OIL AND GAS NOTICE OF ENTRY FOR PLAT SURVEY

Notice Time Requirement: Notice shall be provided at least SEVEN (7) days but no more than FORTY-FIVE (45) days prior to entry Date of Notice: 7/20/14 Date of Planned Entry: 7/27/14

#### Delivery method pursuant to West Virginia Code § 22-6A-10a

| PERSONAL | REGISTERED | in . | METHOD OF DELIVERY THAT REQUIRES A |
|----------|------------|------|------------------------------------|
| SERVICE  | MAIL       |      | RECEIPT OR SIGNATURE CONFIRMATION  |

Pursuant to West Virginia Code § 22-6A-10(a), Prior to filing a permit application, the operator shall provide notice of planned entry on to the surface tract to conduct any plat surveys required pursuant to this article. Such notice shall be provided at least seven days but no more than forty-five days prior to such entry to: (1) The surface owner of such tract; (2) to any owner or lessee of coal seams beneath such tract that has filed a declaration pursuant to section thirty-six, article six, chapter twenty-two of this code: and (3) any owner of minerals underlying such tract in the county tax records. The notice shall include a statement that copies of the state Erosion and Sediment Control Manual and the statutes and rules related to oil and gas exploration and production may be obtained from the Secretary, which statement shall include contact information, including the address for a web page on the Secretary's web site, to enable the surface owner to obtain copies from the secretary.

#### Notice is hereby provided to:

| SURFACE OWNER(s)<br>Name: Lyle C. and Eather M. Dearth | COAL OWNER OR LESSEE                         |
|--|--|
| Address: 1812 Point Lookout Rd.                        | Address:                                     |
| Friendly, WV 26146                                     |  |
| Name:  |  |
| Address:   | MINERAL OWNER(s)                             |
|  | Name:  |
| Name:  | Address:                                     |
| Address:   |  |
|  | *nlease attach additional forms if necessary |

#### Notice is hereby given:

Pursuant to West Virginia Code § 22-6A-10(a), notice is hereby given that the undersigned well operator is planning entry to conduct a plat survey on the tract of land as follows:

| State:      | West Virginia  | Approx. Latitude & Longitude: | 39.43573389 -81.04299762 |  |
|-------------|----------------|-------------------------------|--------------------------|--|
| County:     | Pleasants      | Public Road Access:           | Beech Run                |  |
| District:   | Union          | Watershed:                    | Middle Island Creak      |  |
| Quadrangle: | Ben's Run 7.5' | Generally used farm name:     |                          |  |

Copies of the state Erosion and Sediment Control Manual and the statutes and rules related to oil and gas exploration and production may be obtained from the Secretary, at the WV Department of Environmental Protection headquarters, located at 601 57th Street, SE, Charleston, WV 25304 (304-926-0450). Copies of such documents or additional information related to horizontal drilling may be obtained from the Secretary by visiting www.dep.wv.gov/oil-and-gas/pages/default.aspx

#### Notice is hereby given by:

| Well Operator: | Jay-Bee Oil & Gas, Inc. | Address: 3570 s   | 3570 Shields Hill Rd. |  |
|----------------|-------------------------|-------------------|-----------------------|--|
| Telephone:     | 304-628-3111            | Cairo,            | WV-26337 SP-          |  |
| Email:         | sdowell@jaybeaoil.com   | Facsimile: 304-62 | 28-3119 DI A. ED      |  |
|                |                         |                   |                       |  |

Oil and Gas Privacy Notice: duties. Your personal information may be disclosed to other State agencies or third parties in the normal course of business or as needed to comply with statutory or regulatory requirements, including Freedom of Information Act requests. Our office will appropriately secure your personal information. If you have any questions about our use or your personal information, please contact DEP's Chief Privacy Officer at depprivacyofficer@wv.gov Protection DEP's Chief Privacy Officer at depprivacyofficer@wv.gov.

06/16/2017

## Operator Well No. P2N2, P2N2U

## STATE OF WEST VIRGINIA DEPARTMENT OF ENVIRONMENTAL PROTECTION, OFFICE OF OIL AND GAS NOTICE OF ENTRY FOR PLAT SURVEY

Notice Time Requirement: Notice shall be provided at least SEVEN (7) days but no more than FORTY-FIVE (45) days prior to entry Date of Planned Entry: 7/27/10 Date of Notice: 7/20/10

#### Delivery method pursuant to West Virginia Code § 22-6A-10a

| PERSONAL | REGISTERED | 8 | METHOD OF DELIVERY THAT REQUIRES A |
|----------|------------|---|------------------------------------|
| SERVICE  | MAIL       |   | RECEIPT OR SIGNATURE CONFIRMATION  |

Pursuant to West Virginia Code § 22-6A-10(a), Prior to filing a permit application, the operator shall provide notice of planned entry on to the surface tract to conduct any plat surveys required pursuant to this article. Such notice shall be provided at least seven days but no more than forty-five days prior to such entry to: (1) The surface owner of such tract; (2) to any owner or lessee of coal seams beneath such tract that has filed a declaration pursuant to section thirty-six, article six, chapter twenty-two of this code: and (3) any owner of minerals underlying such tract in the county tax records. The notice shall include a statement that copies of the state Erosion and Sediment Control Manual and the statutes and rules related to oil and gas exploration and production may be obtained from the Secretary, which statement shall include contact information, including the address for a web page on the Secretary's web site, to enable the surface owner to obtain copies from the secretary.

#### Notice is hereby provided to:

| SURFACE OWNER(s)                | COAL OWNER OR LESSEE                         |
|---------------------------------|--|
| Name: Lyle C. Dearth, Jr.       | Name:  |
| Address: 274 Cramblett Hill Rd. | Address:                                     |
| Friendly, WV 26146              |  |
| Name:                           |  |
| Address:                        | ☐ MINERAL OWNER(s)                           |
|                                 | Name:  |
| Name:                           | Address:                                     |
| Address:                        |  |
|                                 | *nlesse attach additional forms if necessary |

#### Notice is hereby given:

Pursuant to West Virginia Code § 22-6A-10(a), notice is hereby given that the undersigned well operator is planning entry to conduct a plat survey on the tract of land as follows:

| State:      | West Virginia  | Approx. Latitude & Longitude: | 39.43573389 -81.04299762 |  |
|-------------|----------------|-------------------------------|--------------------------|--|
| County:     | Pleasants      | Public Road Access:           | Beech Run                |  |
| District:   | Union          | Watershed:                    | Middle Island Creek      |  |
| Quadrangle: | Ben's Run 7.5' | Generally used farm name:     |                          |  |
| Quadrangie: | Ben's Run 7.5  | Generally used family hame:   |                          |  |

Copies of the state Erosion and Sediment Control Manual and the statutes and rules related to oil and gas exploration and production may be obtained from the Secretary, at the WV Department of Environmental Protection headquarters, located at 601 57th Street, SE, Charleston, WV 25304 (304-926-0450). Copies of such documents or additional information related to horizontal drilling may be obtained from the Secretary by visiting www.dep.wv.gov/oil-and-gas/pages/default.aspx.

#### Notice is hereby given by:

| Well Operator: | Jay-Bee Oil & Ges, Inc. | Address:              | 3570 Shields Hill Rd.     |  |  |
|----------------|-------------------------|-----------------------|---------------------------|--|--|
| Telephone:     | 304-628-3111            |                       | Cairo, WV 26337           |  |  |
| Email:         | sdowell@jaybeeoll.com   | Facsimile:            | 304-828-3119 RECEIVEL 095 |  |  |
| Oil and Gas F  | rivacy Notice:          | Office of Oil and Gas |                           |  |  |

#### **Oil and Gas Privacy Notice:**

The Office of Oil and Gas processes your personal information, such as name, address and telephone number, as part of our regulatory duties. Your personal information may be disclosed to other State agencies or third parties in the normal course of business or as needed to comply with statutory or regulatory requirements, including Freedom of Information Act requests, Our office will appropriately secure your personal information. If you have any questions about our use or your personal information, please contact DEP's Chief Privacy Officer at depprivacyofficer@wv.gov. Environmental Protection

## STATE OF WEST VIRGINIA DEPARTMENT OF ENVIRONMENTAL PROTECTION, OFFICE OF OIL AND GAS NOTICE OF ENTRY FOR PLAT SURVEY

Notice Time Requirement: Notice shall be provided at least SEVEN (7) days but no more than FORTY-FIVE (45) days prior to entry Date of Notice: 7/20/16

#### Delivery method pursuant to West Virginia Code § 22-6A-10a

| PERSONAL | REGISTE | RED METHOD OF DELIVERY THAT REQUIRES A |
|----------|---------|--|
| SERVICE  | MAIL    | RECEIPT OR SIGNATURE CONFIRMATION      |

Pursuant to West Virginia Code § 22-6A-10(a), Prior to filing a permit application, the operator shall provide notice of planned entry on to the surface tract to conduct any plat surveys required pursuant to this article. Such notice shall be provided at least seven days but no more than forty-five days prior to such entry to: (1) The surface owner of such tract; (2) to any owner or lessee of coal seams beneath such tract that has filed a declaration pursuant to section thirty-six, article six, chapter twenty-two of this code; and (3) any owner of minerals underlying such tract in the county tax records. The notice shall include a statement that copies of the state Erosion and Sediment Control Manual and the statutes and rules related to oil and gas exploration and production may be obtained from the Secretary, which statement shall include contact information, including the address for a web page on the Secretary's web site, to enable the surface owner to obtain copies from the secretary.

#### Notice is hereby provided to:

| SURFACE OWNER(s)                       | COAL OWNER OR LESSEE                                     |  |  |
|--|--|--|--|
| Name: Mark A. Kaplan & James E. Nester | Name:  |  |  |
| Address: 2087 Cedar Run Road           | Address:   |  |  |
| Friendly, WV 26146                     |  |  |  |
| Name:                                  |  |  |  |
| Address:                               | MINERAL OWNER(s)   |  |  |
|  | Name: Mark A. Kaplan & James E. Nester                   |  |  |
| Name:                                  | Address: 2087 Cedar Run Road                             |  |  |
| Address:                               | Friendly, WV 26146                                       |  |  |
|  | <sup>e</sup> please attach additional forms if necessary |  |  |

### Notice is hereby given:

Pursuant to West Virginia Code § 22-6A-10(a), notice is hereby given that the undersigned well operator is planning entry to conduct a plat survey on the tract of land as follows:

| - |
|---|

Copies of the state Erosion and Sediment Control Manual and the statutes and rules related to oil and gas exploration and production may be obtained from the Secretary, at the WV Department of Environmental Protection headquarters, located at 601 57th Street, SE, Charleston, WV 25304 (304-926-0450). Copies of such documents or additional information related to horizontal drilling may be obtained from the Secretary by visiting www.dep.wv.gov/oil-and-gas/pages/default.aspx

#### Notice is hereby given by:

| Well Operator: | Jay-Bee Oll & Gas, Inc. | Address:   | 3570 Shields Hill Rd. |           |
|----------------|-------------------------|------------|-----------------------|-----------|
| Telephone:     | 304-628-3111            |            | Cairo, WV 26337       |           |
| Email:         | sdowell@jaybeaoll.com   | Facsimile: | 304-628-3119          |           |
| Oil and Gas F  | rivacy Notice:          |            |                       | OHICENTER |

#### **Oil and Gas Privacy Notice:**

Offic The Office of Oil and Gas processes your personal information, such as name, address and telephone number, as part of our regulatory duties. Your personal information may be disclosed to other State agencies or third parties in the normal course of business or as needed to comply with statutory or regulatory requirements, including Freedom of Information Act-requests. Our officer and appropriately secure your personal information. If you have any questions about our use or your personal information, please contact DEP's Chief Privacy Officer at depprivacyofficer@wv.gov. needed to comply with statutory or regulatory requirements, including Freedom of Information Act requests. Our office will

## STATE OF WEST VIRGINIA DEPARTMENT OF ENVIRONMENTAL PROTECTION, OFFICE OF OIL AND GAS NOTICE OF ENTRY FOR PLAT SURVEY

| Notice Time Requirement: Notice | shall be provided at least SEVEN (7) days but no more than FORTY-FIVE (45) days prior to |
|---------------------------------|--|
| entry                           | -ladu.   |
| Date of Notice: 7/20/14         | Date of Planned Entry: 727/14  |

#### Delivery method pursuant to West Virginia Code § 22-6A-10a

| PERSONAL | 12 | REGISTERED | METHOD OF DELIVERY THAT REQUIRES A |
|----------|----|------------|------------------------------------|
| SERVICE  |    | MAIL       | RECEIPT OR SIGNATURE CONFIRMATION  |

Pursuant to West Virginia Code § 22-6A-10(a), Prior to filing a permit application, the operator shall provide notice of planned entry on to the surface tract to conduct any plat surveys required pursuant to this article. Such notice shall be provided at least seven days but no more than forty-five days prior to such entry to: (1) The surface owner of such tract; (2) to any owner or lessee of coal seams beneath such tract that has filed a declaration pursuant to section thirty-six, article six, chapter twenty-two of this code; and (3) any owner of minerals underlying such tract in the county tax records. The notice shall include a statement that copies of the state Erosion and Sediment Control Manual and the statutes and rules related to oil and gas exploration and production may be obtained from the Secretary, which statement shall include contact information, including the address for a web page on the Secretary's web site, to enable the surface owner to obtain copies from the secretary.

#### Notice is hereby provided to:

| SURFACE OWNER(s) | COAL OWNER OR LESSEE                                   |
|------------------|--|
| Name:            | Name:  |
| Address:         | Address:   |
| Name:            |  |
| Address:         | MINERAL OWNER(s)                                       |
|                  | Name: R.L. McKibben & Eunice McKibben c/o Betsy Turvey |
| Name:            | Address: 54218 Trieste Ct.                             |
| Address:         | Shelby Township, MI 48316                              |
|                  | *please attach additional forms if necessary           |

#### Notice is hereby given:

Pursuant to West Virginia Code § 22-6A-10(a), notice is hereby given that the undersigned well operator is planning entry to conduct a plat survey on the tract of land as follows:

| West Virginia  | Approx. Latitude & Longitude: | 39.43573389 -81.04299762                          |  |
|----------------|-------------------------------|---|--|
| Pleasants      | Public Road Access:           | Beech Run   |  |
| Union          | Watershed:                    | Middle Island Greek                               |  |
| Ben's Run 7.5' | Generally used farm name:     |   |  |
|                | Pleasants                     | Pleasants Public Road Access:<br>Union Watershed: | Pleasants         Public Road Access:         Beech Run           Union         Watershed:         Middle Island Greek |

Copies of the state Erosion and Sediment Control Manual and the statutes and rules related to oil and gas exploration and production may be obtained from the Secretary, at the WV Department of Environmental Protection headquarters, located at 601 57<sup>th</sup> Street, SE, Charleston, WV 25304 (304-926-0450). Copies of such documents or additional information related to horizontal drilling may be obtained from the Secretary by visiting <u>www.dep.wv.gov/oil-and-gas/pages/default.aspx</u>

| Notice is here<br>Well Operator: | by given by:<br>Jay-Bee Oil & Gas, Inc. | Address:   | 3570 Shields Hill Rd.   |    |
|----------------------------------|---|------------|-------------------------|----|
| elephone:                        | 304-628-3111                            |            | Cairo, WV 26337 DEP     | 20 |
| Email:                           | sdowell@Jaybaeoil.com                   | Facsimile: | 304-828-3119 Mar 2 2010 | 43 |
|                                  |   |            | Enviro Don              |    |

#### **Oil and Gas Privacy Notice:**

The Office of Oil and Gas processes your personal information, such as name, address and telephone number, as part of our regulatory duties. Your personal information may be disclosed to other State agencies or third parties in the normal course of business or as needed to comply with statutory or regulatory requirements, including Freedom of Information Act requests. Our office will appropriately secure your personal information. If you have any questions about our use or your personal information, please contact DEP's Chief Privacy Officer at deprivacyofficer@wv.gov.

**WW-6A3** (1/12)

## STATE OF WEST VIRGINIA DEPARTMENT OF ENVIRONMENTAL PROTECTION, OFFICE OF OIL AND GAS NOTICE OF ENTRY FOR PLAT SURVEY

Notice Time Requirement: Notice shall be provided at least SEVEN (7) days but no more than FORTY-FIVE (45) days prior to entry Date of Planned Entry: 7/27/16 7/20/16 Date of Notice:

#### Delivery method pursuant to West Virginia Code § 22-6A-10a

| PERSONAL | REGISTERED | = | METHOD OF DELIVERY THAT REQUIRES A |
|----------|------------|---|------------------------------------|
| SERVICE  | MAIL       |   | RECEIPT OR SIGNATURE CONFIRMATION  |

Pursuant to West Virginia Code § 22-6A-10(a), Prior to filing a permit application, the operator shall provide notice of planned entry on to the surface tract to conduct any plat surveys required pursuant to this article. Such notice shall be provided at least seven days but no more than forty-five days prior to such entry to: (1) The surface owner of such tract; (2) to any owner or lessee of coal seams beneath such tract that has filed a declaration pursuant to section thirty-six, article six, chapter twenty-two of this code; and (3) any owner of minerals underlying such tract in the county tax records. The notice shall include a statement that copies of the state Erosion and Sediment Control Manual and the statutes and rules related to oil and gas exploration and production may be obtained from the Secretary, which statement shall include contact information, including the address for a web page on the Secretary's web site, to enable the surface owner to obtain copies from the secretary.

#### Notice is hereby provided to:

| SURFACE OWNER(s) Name: William D. & Debra L. Metz | COAL OWNER OR LESSEE                         |
|---|--|
| Address: 2032 Point Lookout Road                  | Name:<br>Address:                            |
| Friendly, WV 26146                                |  |
| Name:   |  |
| Address:  | MINERAL OWNER(s)                             |
|   | Name; William D. & Debra L. Metz             |
| Name:   | Address: 2032 Point Lookout Road             |
| Address:  | Friendly, WV 26146                           |
|   | *nlease attach additional forms if necessary |

## Notice is hereby given:

Pursuant to West Virginia Code § 22-6A-10(a), notice is hereby given that the undersigned well operator is planning entry to conduct a plat survey on the tract of land as follows:

| State:      | West Virginia  | Approx. Latitude & Longitude: | 39,43573389 -81.04299762 |  |
|-------------|----------------|-------------------------------|--------------------------|--|
| County:     | Pleasants      | Public Road Access:           | Beech Run                |  |
| District:   | Union          | Watershed:                    | Middle Island Creek      |  |
| Quadrangle: | Ben's Run 7.5' | Generally used farm name:     |                          |  |

Copies of the state Erosion and Sediment Control Manual and the statutes and rules related to oil and gas exploration and production may be obtained from the Secretary, at the WV Department of Environmental Protection headquarters, located at 601 57<sup>th</sup> Street, SE, Charleston, WV 25304 (304-926-0450). Copies of such documents or additional information related to horizontal drilling may be obtained from the Secretary by visiting www.dep.wv.gov/oil-and-gas/pages/default.aspx

#### Notice is hereby given by:

| Well Operator: | Jay-Bee Oll & Gas, Inc. | Address:   | 3570 Shields Hill Rd. | PS in          |
|----------------|-------------------------|------------|-----------------------|----------------|
| Telephone:     | 304-628-3111            |            | Cairo, WV 26337       | OHI RECEIL     |
| Email:         | sdowell@jaybeeoil.com   | Facsimile: | 304-628-3119          | INDE OF OUVED  |
| Oil and Gas F  | rivacy Notice:          |            |                       | DEC 1. and Gas |

#### **Oil and Gas Privacy Notice:**

DEC The Office of Oil and Gas processes your personal information, such as name, address and telephone number, as part of our regulatory duties. Your personal information may be disclosed to other State agencies or third parties in the normal course of business or as needed to comply with statutory or regulatory requirements, including Freedom of Information Act requests. Our office will appropriately secure your personal information. If you have any questions about our use or your personal information, please contact al Protection DEP's Chief Privacy Officer at depprivacyofficer@wv.gov.

06/16/2017

Operator Well No. P2N4, P2N4U, P2S4U

WW-6A3 (1/12)

## STATE OF WEST VIRGINIA DEPARTMENT OF ENVIRONMENTAL PROTECTION, OFFICE OF OIL AND GAS NOTICE OF ENTRY FOR PLAT SURVEY

Notice Time Requirement: Notice shall be provided at least SEVEN (7) days but no more than FORTY-FIVE (45) days prior to entry Date of Notice: 7/20/14 Date of Planned Entry: 7/27/14

#### Delivery method pursuant to West Virginia Code § 22-6A-10a

| PERSONAL | REGISTERED | METHOD OF DELIVERY THAT REQUIRES A |
|----------|------------|------------------------------------|
| SERVICE  | MAIL       | RECEIPT OR SIGNATURE CONFIRMATION  |

Pursuant to West Virginia Code § 22-6A-10(a), Prior to filing a permit application, the operator shall provide notice of planned entry on to the surface tract to conduct any plat surveys required pursuant to this article. Such notice shall be provided at least seven days but no more than forty-five days prior to such entry to: (1) The surface owner of such tract; (2) to any owner or lessee of coal seams beneath such tract that has filed a declaration pursuant to section thirty-six, article six, chapter twenty-two of this code; and (3) any owner of minerals underlying such tract in the county tax records. The notice shall include a statement that copies of the state Erosion and Sediment Control Manual and the statutes and rules related to oil and gas exploration and production may be obtained from the Secretary, which statement shall include contact information, including the address for a web page on the Secretary's web site, to enable the surface owner to obtain copies from the secretary.

#### Notice is hereby provided to:

| SURFACE OWNER(s)                | COAL OWNER OR LESSEE                       |
|---------------------------------|--|
| Name: Morgan Valley Farms, Inc. | Name:                                      |
| Address: 1100 Beech Run Rd.     | Address:                                   |
| Friendly, WV 26146              |  |
| Name:                           |  |
| Address:                        | MINERAL OWNER(s)                           |
|                                 | Name: Morgan Valley Farms, Inc.            |
| Name:                           | Address: 1100 Beech Run Rd.                |
| Address:                        | Friendly, WV 26146                         |
|                                 | *plage attach additional forms if pagesant |

#### Notice is hereby given:

Pursuant to West Virginia Code § 22-6A-10(a), notice is hereby given that the undersigned well operator is planning entry to conduct a plat survey on the tract of land as follows:

| State:      | West Virginia  | Approx. Latitude & Longitude: | 39.43573389 -81.04299762 |  |
|-------------|----------------|-------------------------------|--------------------------|--|
| County:     | Pleasants      | Public Road Access:           | Beech Run                |  |
| District:   | Union          | Watershed:                    | Middle Island Creek      |  |
| Quadrangle: | Ben's Run 7.5' | Generally used farm name:     |                          |  |
|             |                |                               |                          |  |

Copies of the state Erosion and Sediment Control Manual and the statutes and rules related to oil and gas exploration and production may be obtained from the Secretary, at the WV Department of Environmental Protection headquarters, located at 601 57<sup>th</sup> Street, SE, Charleston, WV 25304 (304-926-0450). Copies of such documents or additional information related to horizontal drilling may be obtained from the Secretary by visiting <u>www.dep.wv.gov/oil-and-gas/pages/default.aspx</u>.

#### Notice is hereby given by:

| Well Operator: | Jay-Bee Oll & Gas, Inc. | Address:   | 3570 Shields Hill Rd. | REC              |
|----------------|-------------------------|------------|-----------------------|------------------|
| Telephone:     | 304-628-3111            |            | Cairo, WV 26337       | Office IECEIVING |
| Email:         | sdowell@jaybeeoll.com   | Facsimile: | 304-628-3119          | THE OF ON TED    |
|                |                         |            |                       | neo and Gas      |

#### **Oil and Gas Privacy Notice:**

The Office of Oil and Gas processes your personal information, such as name, address and telephone number, as part of our regulatory duties. Your personal information may be disclosed to other State agencies or third parties in the normal course of business or as needed to comply with statutory or regulatory requirements, including Freedom of Information. Act requests, Our office will appropriately secure your personal information. If you have any questions about our use or your personal information, please contact DEP's Chief Privacy Officer at depprivacyofficer@wv.gov.

06/16/2017

DECI

## STATE OF WEST VIRGINIA DEPARTMENT OF ENVIRONMENTAL PROTECTION, OFFICE OF OIL AND GAS NOTICE OF ENTRY FOR PLAT SURVEY

Notice Time Requirement: Notice shall be provided at least SEVEN (7) days but no more than FORTY-FIVE (45) days prior to entry Date of Notice: 7/20/16 Date of Planned Entry: 7/27/16

Delivery method pursuant to West Virginia Code § 22-6A-10a

| PERSONAL | REGISTERED | METHOD OF DELIVERY THAT REQUIRES A |
|----------|------------|------------------------------------|
| SERVICE  | MAIL       | RECEIPT OR SIGNATURE CONFIRMATION  |

Pursuant to West Virginia Code § 22-6A-10(a), Prior to filing a permit application, the operator shall provide notice of planned entry on to the surface tract to conduct any plat surveys required pursuant to this article. Such notice shall be provided at least seven days but no more than forty-five days prior to such entry to: (1) The surface owner of such tract; (2) to any owner or lessee of coal seams beneath such tract that has filed a declaration pursuant to section thirty-six, article six, chapter twenty-two of this code; and (3) any owner of minerals underlying such tract in the county tax records. The notice shall include a statement that copies of the state Erosion and Sediment Control Manual and the statutes and rules related to oil and gas exploration and production may be obtained from the Secretary, which statement shall include contact information, including the address for a web page on the Secretary's web site, to enable the surface owner to obtain copies from the secretary.

#### Notice is hereby provided to:

| SURFACE OWNER(s)                                    | / | COAL OWNER OR LESSEE                                |   |
|---|---|---|---|
| Name: Lori Jean Barbarow c/o Corelogic Tax Services | / | Name:   |   |
| Address: 1 Corelogic Dr. DFW 4-3                    |   | Address:  |   |
| Westlake, TX 76262                                  |   |   |   |
| Name:   |   |   |   |
| Address:  |   | MINERAL OWNER(s)                                    |   |
|   |   | Name: Lori Jean Barbarow c/o Corelogic Tax Services | / |
| Name:   |   | Address: 1 Corelogic Dr. DFW 4-3                    | - |
| Address:  |   | Westlake, TX 76262                                  |   |
|   |   | *please attach additional forms if necessary        |   |

#### Notice is hereby given:

Pursuant to West Virginia Code § 22-6A-10(a), notice is hereby given that the undersigned well operator is planning entry to conduct a plat survey on the tract of land as follows:

| West Virginia  | Approx. Latitude & Longitude: | 39.43573389 -81.04299762                          |  |
|----------------|-------------------------------|---|--|
| Pleasants      | Public Road Access:           | Beech Run   |  |
| Union          | Watershed:                    | Middle Island Creek                               |  |
| Ben's Run 7.5' | Generally used farm name:     |   |  |
|                | Pleasants Union               | Pleasants Public Road Access:<br>Union Watershed: | Pleasants         Public Road Access:         Beech Run           Union         Watershed:         Middle Island Creek |

Copies of the state Erosion and Sediment Control Manual and the statutes and rules related to oil and gas exploration and production may be obtained from the Secretary, at the WV Department of Environmental Protection headquarters, located at 601 57th Street, SE, Charleston, WV 25304 (304-926-0450). Copies of such documents or additional information related to horizontal drilling may be obtained from the Secretary by visiting www.dep.wv.gov/oil-and-gas/pages/default.aspx

#### Notice is hereby given by:

| Well Operator: | Jay-Bee Oll & Gas, Inc. | Address:   | 3570 Shields Hill Rd.           |
|----------------|-------------------------|------------|---------------------------------|
| Telephone:     | 304-628-3111            |            | Cairo, WV 26337                 |
| Email:         | sdowell@jaybeeoll.com   | Facsimile: | 304-628-3119                    |
| Oil and Gas F  | rivacy Notice:          |            | <b>Office</b><br>Office<br>INEB |

Oil and Gas Privacy Notice: The Office of Oil and Gas processes your personal information, such as name, address and telephone number, as part of our regulatory duties. Your personal information may be disclosed to other State agencies or third parties in the normal course of business or as needed to comply with statutory or regulatory requirements, including Freedom of Information Act requests. Our office will appropriately secure your personal information. If you have any questions about our use or your personal information, please contact WV Department of Environmental Protection06/16/2017 DEP's Chief Privacy Officer at depprivacyofficer@wv.gov

## STATE OF WEST VIRGINIA DEPARTMENT OF ENVIRONMENTAL PROTECTION, OFFICE OF OIL AND GAS NOTICE OF ENTRY FOR PLAT SURVEY

Notice Time Requirement: Notice shall be provided at least SEVEN (7) days but no more than FORTY-FIVE (45) days prior to entry Date of Planned Entry: 7/27/10 Date of Notice: 7/20/10

## Delivery method pursuant to West Virginia Code § 22-6A-10a

| PERSONAL | REGISTERED | METHOD OF DELIVERY THAT REQUIRES A |
|----------|------------|------------------------------------|
| SERVICE  | MAIL       | RECEIPT OR SIGNATURE CONFIRMATION  |

Pursuant to West Virginia Code § 22-6A-10(a), Prior to filing a permit application, the operator shall provide notice of planned entry on to the surface tract to conduct any plat surveys required pursuant to this article. Such notice shall be provided at least seven days but no more than forty-five days prior to such entry to: (1) The surface owner of such tract; (2) to any owner or lessee of coal seams beneath such tract that has filed a declaration pursuant to section thirty-six, article six, chapter twenty-two of this code; and (3) any owner of minerals underlying such tract in the county tax records. The notice shall include a statement that copies of the state Erosion and Sediment Control Manual and the statutes and rules related to oil and gas exploration and production may be obtained from the Secretary, which statement shall include contact information, including the address for a web page on the Secretary's web site, to enable the surface owner to obtain copies from the secretary.

#### Notice is hereby provided to:

| SURFACE OWNER(s)         | COAL OWNER OR LESSEE                         |
|--------------------------|--|
| Name: William R. Munday  | Name:  |
| Address: 120 Clay Street | Address:                                     |
| Morgantown, WV 26501     |  |
| Name:                    |  |
| Address:                 | MINERAL OWNER(s)                             |
|                          | Name: William R. Munday                      |
| Name:                    | Address: 120 Clay Street                     |
| Address:                 | Morganlown, WV 26501                         |
|                          | *please attach additional forms if necessary |

#### Notice is hereby given:

Pursuant to West Virginia Code § 22-6A-10(a), notice is hereby given that the undersigned well operator is planning entry to conduct a plat survey on the tract of land as follows:

| State:      | West Virginia | Approx. Latitude & Longitude: | 39.43573389 -81.04299762 |  |
|-------------|---------------|-------------------------------|--------------------------|--|
| County:     | Pleasants     | Public Road Access:           | Beech Run                |  |
| District:   | Union         | Watershed:                    | Middle Island Creek      |  |
| Quadrangle: | Ben's Run 7.5 | Generally used farm name:     |                          |  |

Copies of the state Erosion and Sediment Control Manual and the statutes and rules related to oil and gas exploration and production may be obtained from the Secretary, at the WV Department of Environmental Protection headquarters, located at 601 57th Street, SE, Charleston, WV 25304 (304-926-0450). Copies of such documents or additional information related to horizontal drilling may be obtained from the Secretary by visiting www.dep.wv.gov/oil-and-gas/pages/default.aspx

#### Notice is hereby given by:

| Well Operator: Ja | ay-Bee Oil & Gas, Inc. | Address:   | 3570 Shields Hill Rd. |
|-------------------|------------------------|------------|-----------------------|
| Telephone: 3      | 04-628-3111            |            | Calro, WV 26337       |
| Email: BC         | dowell@jaybeeoll.com   | Facsimile: | 304-628-3119 RECE     |
| Oil and Gas Pri   | vacy Notice            |            | Office of Oil and     |

#### **Oil and Gas Privacy Notice:**

The Office of Oil and Gas processes your personal information, such as name, address and telephone number, as part of our regulatory duties. Your personal information may be disclosed to other State agencies or third parties in the normal course of business or as needed to comply with statutory or regulatory requirements, including Freedom of Information Act requests. Our office will appropriately secure your personal information. If you have any questions about our use of your personal information, please contact DEP's Chief Privacy Officer at depprivacyofficer@wv.gov Environmental Protection 06/16/2017

## STATE OF WEST VIRGINIA DEPARTMENT OF ENVIRONMENTAL PROTECTION, OFFICE OF OIL AND GAS NOTICE OF ENTRY FOR PLAT SURVEY

Notice Time Requirement: Notice shall be provided at least SEVEN (7) days but no more than FORTY-FIVE (45) days prior to entry Date of Notice: 1/20/19 Date of Planned Entry: \_7/27/19

#### Delivery method pursuant to West Virginia Code § 22-6A-10a

| PERSONAL | 1 | REGISTERED | = | METHOD OF DELIVERY THAT REQUIRES A |
|----------|---|------------|---|------------------------------------|
| SERVICE  |   | MAIL       |   | RECEIPT OR SIGNATURE CONFIRMATION  |

Pursuant to West Virginia Code § 22-6A-10(a), Prior to filing a permit application, the operator shall provide notice of planned entry on to the surface tract to conduct any plat surveys required pursuant to this article. Such notice shall be provided at least seven days but no more than forty-five days prior to such entry to: (1) The surface owner of such tract; (2) to any owner or lessee of coal seams beneath such tract that has filed a declaration pursuant to section thirty-six, article six, chapter twenty-two of this code; and (3) any owner of minerals underlying such tract in the county tax records. The notice shall include a statement that copies of the state Erosion and Sediment Control Manual and the statutes and rules related to oil and gas exploration and production may be obtained from the Secretary, which statement shall include contact information, including the address for a web page on the Secretary's web site, to enable the surface owner to obtain copies from the secretary.

#### Notice is hereby provided to:

| SURFACE OWNER(s)         | COAL OWNER OR LESSEE                         |
|--------------------------|--|
| Name: Lori Jean Barbarow | Name:  |
| Address: P.O. Box 456    | Address:                                     |
| St. Marys, WV 26170      |  |
| Name:                    |  |
| Address:                 | MINERAL OWNER(s)                             |
|                          | Name: Lori Jean Barbarow                     |
| Name:                    | Address: P.O. Box 456                        |
| Address:                 | St. Marys, WV 26170                          |
|                          | inlease attach additional forms if necessary |

#### Notice is hereby given:

Pursuant to West Virginia Code § 22-6A-10(a), notice is hereby given that the undersigned well operator is planning entry to conduct a plat survey on the tract of land as follows:

| 62 |
|----|
|    |
|    |
|    |
|    |

Copies of the state Erosion and Sediment Control Manual and the statutes and rules related to oil and gas exploration and production may be obtained from the Secretary, at the WV Department of Environmental Protection headquarters, located at 601 57<sup>th</sup> Street, SE, Charleston, WV 25304 (304-926-0450). Copies of such documents or additional information related to horizontal drilling may be obtained from the Secretary by visiting <u>www.dep.wv.gov/oil-and-gas/pages/default.aspx</u>.

| Notice is hereby | given | by: |
|------------------|-------|-----|
|------------------|-------|-----|

| Well Operator: | Jay-Bee Oll & Gas, Inc. | Address:   | 3570 Shields Hill Rd. OEVEL, Gas |
|----------------|-------------------------|------------|----------------------------------|
| Telephone:     | 304-628-3111            |            | Cairo, WV 26337 RE 011 210       |
| Email:         | sdowell@jaybeeoil.com   | Facsimile: | 304-628-3119 CON                 |
|                |                         |            | Ollinge V 30/p                   |

#### **Oil and Gas Privacy Notice:**

The Office of Oil and Gas processes your personal information, such as name, address and telephone number, as part of our regulatory duties. Your personal information may be disclosed to other State agencies or third parties in the normal course of business or as needed to comply with statutory or regulatory requirements, including Freedom of Information Act requests. Our office will appropriately secure your personal information. If you have any questions about our use or your personal information, please contact DEP's Chief Privacy Officer at depprivacyofficer@wy.gov

## STATE OF WEST VIRGINIA DEPARTMENT OF ENVIRONMENTAL PROTECTION, OFFICE OF OIL AND GAS <u>NOTICE OF PLANNED OPERATION</u>

Notice Time Requirement: notice shall be provided no later than the filing date of permit application. Date of Notice: 12/09/2016 Date Permit Application Filed: 12/09/2016

Delivery method pursuant to West Virginia Code § 22-6A-16(c)

| CERTIFIED MAIL           | HAND     |
|--------------------------|----------|
| RETURN RECEIPT REOUESTED | DELIVERY |

Pursuant to W. Va. Code § 22-6A-16(c), no later than the date for filing the permit application, an operator shall, by certified mail return receipt requested or hand delivery, give the surface owner whose land will be used for the drilling of a horizontal well notice of the planned operation. The notice required by this subsection shall include: (1) A copy of this code section; (2) The information required to be provided by subsection (b), section ten of this article to a surface owner whose land will be used in conjunction with the drilling of a horizontal well; and (3) A proposed surface use and compensation agreement containing an offer of compensation for damages to the surface affected by oil and gas operations to the extent the damages are compensable under article six-b of this chapter. (d) The notices required by this section shall be given to the surface owner at the address listed in the records of the sheriff at the time of notice.

## Notice is hereby provided to the SURFACE OWNER(s)

(at the address listed in the records of the sheriff at the time of notice):

| Name: Morgan Valley Farms  | Name: Lori Jean Barbarow |
|----------------------------|--------------------------|
| Address: 1100 Beech Run Rd | Address: PO Box 456      |
| Friendly WV 26146          | St. Marys WV 26170       |
|                            |                          |

### Notice is hereby given:

Pursuant to West Virginia Code § 22-6A-16(c), notice is hereby given that the undersigned well operator has developed a planned operation on the surface owner's land for the purpose of drilling a horizontal well on the tract of land as follows:

| State:      | West Virginia       | UTM NAD 83 Eastin       | g: 496.340.54           |
|-------------|---------------------|-------------------------|-------------------------|
| County:     | Pleasants           | North                   | ing: 4,365,102.05       |
| District:   | Union               | Public Road Access:     | Beech Run Rd / CR 36    |
| Quadrangle: | Bens Run 7.5'       | Generally used farm nar | me: Morgan Valley Farms |
| Watershed:  | Middle Island Creek |                         |                         |

#### This Notice Shall Include:

Pursuant to West Virginia Code § 22-6A-16(c), this notice shall include: (1)A copy of this code section; (2) The information required to be provided by **W. Va. Code § 22-6A-10(b)** to a surface owner whose land will be used in conjunction with the drilling of a horizontal well; and (3) A proposed surface use and compensation agreement containing an offer of compensation for damages to the surface affected by oil and gas operations to the extent the damages are compensable under article six-b of this chapter. Additional information related to horizontal drilling may be obtained from the Secretary, at the WV Department of Environmental Protection headquarters, located at 601 57<sup>th</sup> Street, SE, Charleston, WV 25304 (304-926-0450) or by visiting <u>www.dep.wv.gov/oil-and-gas/pages/default.aspx</u>.

| Well Operator: | Jay-Bee Oil & Gas, Inc. | Address: 3570 Shields Hill Rd. |   |
|----------------|-------------------------|--------------------------------|---|
| Telephone:     | 304-628-3111            | Cairo, WV 26337                | - |
| Email:         | sdowell@jaybeeoil.com   | Facsimile: 304-628-3119        | _ |

#### Oil and Gas Privacy Notice:

The Office of Oil and Gas processes your personal information, such as name, address and telephone number, as part of our regulatory duties. Your personal information may be disclosed to other State agencies or third parties in the normal course of business or as needed to comply with statutory or regulatory requirements, including Freedom of Information Act requests. Our office will appropriately secure your personal information. If you have any questions about our use or your personal information, please contact DEP's Chief Privacy Officer at <u>depprivacyofficer@wv.gov</u>.

## STATE OF WEST VIRGINIA DEPARTMENT OF ENVIRONMENTAL PROTECTION, OFFICE OF OIL AND GAS <u>NOTICE OF PLANNED OPERATION</u>

Notice Time Requirement: notice shall be provided no later than the filing date of permit application. Date of Notice: 12/09/2016 Date Permit Application Filed: 12/09/2016

Delivery method pursuant to West Virginia Code § 22-6A-16(c)

| CERTIFIED MAIL           | HAND     |
|--------------------------|----------|
| RETURN RECEIPT REQUESTED | DELIVERY |

Pursuant to W. Va. Code § 22-6A-16(c), no later than the date for filing the permit application, an operator shall, by certified mail return receipt requested or hand delivery, give the surface owner whose land will be used for the drilling of a horizontal well notice of the planned operation. The notice required by this subsection shall include: (1) A copy of this code section; (2) The information required to be provided by subsection (b), section ten of this article to a surface owner whose land will be used in conjunction with the drilling of a horizontal well; and (3) A proposed surface use and compensation agreement containing an offer of compensation for damages to the surface affected by oil and gas operations to the extent the damages are compensable under article six-b of this chapter. (d) The notices required by this section shall be given to the surface owner at the address listed in the records of the sheriff at the time of notice.

#### Notice is hereby provided to the SURFACE OWNER(s)

(at the address listed in the records of the sheriff at the time of notice):

| Name: William Munday     | Name:    |
|--------------------------|----------|
| Address: 120 Clay Street | Address: |
| Morgantown, WV 26501     |          |

### Notice is hereby given:

Pursuant to West Virginia Code § 22-6A-16(c), notice is hereby given that the undersigned well operator has developed a planned operation on the surface owner's land for the purpose of drilling a horizontal well on the tract of land as follows:

| State:      | West Virginia       |  |
|-------------|---------------------|--|
| County:     | Pleasants           |  |
| District:   | Union               |  |
| Quadrangle: | Bens Run 7.5'       |  |
| Watershed:  | Middle Island Creek |  |

| UTM NAD 83   | Easting:   | 496,340.54           |  |
|--|------------|----------------------|--|
|  | Northing:  | 4,365,102.05         |  |
| Public Road Ac   | cess:      | Beech Run Rd / CR 36 |  |
| Generally used t   | farm name: | Morgan Valley Farms  |  |
| and the second sec |            |                      |  |

#### This Notice Shall Include:

Pursuant to West Virginia Code § 22-6A-16(c), this notice shall include: (1)A copy of this code section; (2) The information required to be provided by **W. Va. Code § 22-6A-10(b)** to a surface owner whose land will be used in conjunction with the drilling of a horizontal well; and (3) A proposed surface use and compensation agreement containing an offer of compensation for damages to the surface affected by oil and gas operations to the extent the damages are compensable under article six-b of this chapter. Additional information related to horizontal drilling may be obtained from the Secretary, at the WV Department of Environmental Protection headquarters, located at 601 57<sup>th</sup> Street, SE, Charleston, WV 25304 (304-926-0450) or by visiting <u>www.dep.wv.gov/oil-and-gas/pages/default.aspx</u>.

| Well Operator: | Jay-Bee Oil & Gas, Inc. | Address:   | ess: 3570 Shields Hill Rd |  |
|----------------|-------------------------|------------|---------------------------|--|
| Telephone:     | 304-628-3111            |            | Cairo, WV 26337           |  |
| Email:         | sdowell@jaybeeoil.com   | Facsimile: | 304-628-3119              |  |

## Oil and Gas Privacy Notice:

The Office of Oil and Gas processes your personal information, such as name, address and telephone number, as part of our regulatory duties. Your personal information may be disclosed to other State agencies or third parties in the normal course of business or as needed to comply with statutory or regulatory requirements, including Freedom of Information Act requests. Our office will appropriately secure your personal information. If you have any questions about our use or your personal information, please contact DEP's Chief Privacy Officer at depprivacyofficer@wv.gov.

DEC 1 4 2016 WV Department of Environmental Protection 06/16/2017



WEST VIRGINIA DEPARTMENT OF TRANSPORTATION

# **Division of Highways**

1900 Kanawha Boulevard East • Building Five • Room 110 Charleston, West Virginia 25305-0430 • (304) 558-3505

Earl Ray Tomblin Governor Paul A. Mattox, Jr., P. E. Secretary of Transportation/ Commissioner of Highways

November 2, 2016

James A. Martin, Chief Office of Oil and Gas Department of Environmental Protection 601 57<sup>th</sup> Street, SE Charleston, WV 25304

| Subject: DOH Permit for the P2 Pac | l, Pleasants County 47-073-0 | 2565                    |
|------------------------------------|------------------------------|-------------------------|
| P2N2 – API Pending                 | P2N2U - API Pending          | P2N4 - API 47-073-02556 |
| P2N4U - API 47-073-02557           | P2S4 – API Pending           | P2S4U - API Pending     |
| P2S6 – API Pending                 | P2S6U - API 47-073-02561     |                         |
|                                    | Well Sites                   |                         |

Dear Mr. Martin,

This well site will be accessed from a DOH permit #06-2016-00386 issued to Jay-Bee Oil & Gas, Inc. for access to the State Road for a well site located off of Pleasants County Route 36 SLS.

The operator has signed a DISTRICT WIDE OIL AND GAS ROAD MAINTENANCE BONDING AGREEMENT and provided the required Bond. This operator is currently in compliance with the DOH OIL AND GAS POLICY dated January 3, 2012.

Very Truly Yours,

Dary K. Clayton

Gary K. Clayton, P.E. Regional Maintenance Engineer Central Office O&G Coordinator

Cc: Shane Dowell Jay-Bee Oil & Gas, Inc. CH, OM, D-6 File



# JAY-BEE OIL & GAS, INC.

Permitting Office Office of Oil and Gas West Virginia Dept. of Environmental Protection 601 57<sup>th</sup> Street SE Charleston, WV 25304

**RE:** Frac Additives

Permitting Office:

As requested on the Well Permit Checklist, the CAS numbers are referenced for all submitted permits on WW6B, page 1, and listed below:

- Water (7732-18-5)
- Sand (14808-60-7, 1344-28-1, 1309-37-1, 13463-67-7)
- Friction Reducer (64742-47-8)
- Scale Inhibitor (107-21-1, 111-46-6)
- Bacteria Prevention (111-30-8, 7173-51-5, 68424-85-1, 64-17-5)
- 15% Vol Acid (7647-01-0)
- Citric Acid (77-92-9)
- Guar Gum (9000-30-0)
- Corrosion Inhibitor (67-56-1, 107-19-7)
- Surfactant (111-76-2)

If you would have any questions concerning this matter, please feel free to contact our office at the numbers listed below.

Sincerely,

Sall

Shane Dowell Office Manager RECEIVED Office of Oil and Gas

DEC 1 4 2016

WV Department of Environmental Protection 3570 Shields Hill Rd, Cairo, WV 26337 • Phone 304-628-3111 • Fax 304-628-3119

06/16/2017

