

west virginia department of environmental protection

Office of Oil and Gas 601 57th Street, S.E. Charleston, WV 25304 (304) 926-0450 fax: (304) 926-0452

Harold D. Ward, Cabinet Secretary www.dep.wv.gov

Thursday, May 27, 2021 WELL WORK PERMIT Horizontal 6A / New Drill

JAY-BEE OIL & GAS, INC. 60 WALNUT AVE. SUITE 190

CLARK, NJ 07066

Re: Permit approval for P8S3U 47-073-02598-00-00

This well work permit is evidence of permission granted to perform the specified well work at the location described on the attached pages and located on the attached plat, subject to the provisions of Chapter 22 of the West Virginia Code of 1931, as amended, and all rules and regulations promulgated thereunder, and to any additional specific conditions and provisions outlined in the pages attached hereto. Notification shall be given by the operator to the Oil and Gas Inspector at least 24 hours prior to the construction of roads, locations, and/or pits for any permitted work. In addition, the well operator shall notify the same inspector 24 hours before any actual well work is commenced and prior to running and cementing casing. Spills or emergency discharges must be promptly reported by the operator to 1-800-642-3074 and to the Oil and Gas Inspector.

Please be advised that form WR-35, Well Operators Report of Well Work is to be submitted to this office within 90 days of completion of permitted well work, as should form WR-34 Discharge Monitoring Report within 30 days of discharge of pits, if applicable. Failure to abide by all statutory and regulatory provisions governing all duties and operations hereunder may result in suspension or revocation of this permit and, in addition, may result in civil and/or criminal penalties being imposed upon the operators.

Per 35 CSR 4-5.2.g this permit will expire in two (2) years from the issue date unless permitted well work is commenced. If there are any questions, please feel free to contact me at (304) 926-0450.

James A. Martin

Chief

Operator's Well Number: P8S3U

Farm Name: ROBERT E. DAVIS & VICTOR

U.S. WELL NUMBER: 47-073-02598-00-00

Horizontal 6A New Drill Date Issued: 5/27/2021



west virginia department of environmental protection

Oil and Gas Conservation Commission 601 57th Street SE, Charleston, WV 25304 304-414-1239

Randall M. Albert, Chairman dep.wv.gov

May 3, 2021

Department of Environmental Protection Office of Oil and Gas Charleston, WV 25304

RE: Application for Deep Well Permit - API #47-073-02598

COMPANY: Jay-Bee Oil & Gas, Inc.

FARM: Robert Davis & Victoria Davis P8S3U

COUNTY: Pleasants DISTRICT: McKim QUAD: Bens Run

The deep well review of the application for the above company is <u>Approved to drill to Trenton for Point Pleasant completion.</u>

The applicant has complied with the provision of Chapter 22C-9, of the Code of West Virginia, nineteen hundred and thirty-one (1931), as amended, Oil and Gas Conservation Commission as follows:

- 1. Comments to Notice of Deviation filed? No.
- 2. Provided a certified copy of duly acknowledged and recorded consent and easement form from all surface owners? Yes
- Provided a tabulation of all deep wells within one mile of the proposed location, including the API number of all deep wells: **yes
- 4. Provided a plat showing that the productive interval of the well meets the requirements of the Rules of the Commission W. Va. C.S.R. § 39-1-4.2.

Sincerely,

Administrator

| API Number: | |
|-------------|--|
|-------------|--|

PERMIT CONDITIONS

West Virginia Code § 22-6A-8(d) allows the Office of Oil and Gas to place specific conditions upon this permit. Permit conditions have the same effect as law. <u>Failure to adhere to the specified permit conditions may result in enforcement action.</u>

CONDITIONS

- This proposed activity may require permit coverage from the United States Army Corps of Engineers
 (USACE). Through this permit, you are hereby being advised to consult with USACE regarding this proposed
 activity.
- 2. If the operator encounters an unanticipated void, or an anticipated void at an unanticipated depth, the operator shall notify the inspector within 24 hours. Modifications to the casing program may be necessary to comply with W. Va. Code § 22-6A-5a (12), which requires drilling to a minimum depth of thirty feet below the bottom of the void, and installing a minimum of twenty (20) feet of casing. Under no circumstance should the operator drill more than one hundred (100) feet below the bottom of the void or install less than twenty (20) feet of casing below the bottom of the void.
- 3. When compacting fills, each lift before compaction shall not be more than 12 inches in height, and the moisture content of the fill material shall be within limits as determined by the Standard Proctor Density test of the actual soils used in specific engineered fill, ASTM D698, Standard Test Method for Laboratory Compaction Characteristics of Soil Using Standard Effort, to achieve 95 % compaction of the optimum density. Each lift shall be tested for compaction, with a minimum of two tests per lift per acre of fill. All test results shall be maintained on site and available for review.
- 4. Operator shall install signage per § 22-6A-8g (6) (B) at all source water locations included in their approved water management plan within 24 hours of water management plan activation.
- 5. Oil and gas water supply wells will be registered with the Office of Oil and Gas and all such wells will be constructed and plugged in accordance with the standards of the Bureau for Public Health set forth in its Legislative rule entitled Water Well Regulations, 64 C.S.R. 19. Operator is to contact the Bureau of Public Health regarding permit requirements. In lieu of plugging, the operator may transfer the well to the surface owner upon agreement of the parties. All drinking water wells within fifteen hundred feet of the water supply well shall be flow tested by the operator upon request of the drinking well owner prior to operating the water supply well.
- 6. Pursuant to the requirements pertaining to the sampling of domestic water supply wells/springs the operator shall, no later than thirty (30) days after receipt of analytical data provide a written copy to the Chief and any of the users who may have requested such analyses.
- 7. 24 hours prior to the initiation of the completion process the operator shall notify the Chief or his designee.
- 8. During the completion process the operator shall monitor annular pressures and report any anomaly noticed to the chief or his designee immediately.
- 9. If any explosion or other accident causing loss of life or serious personal injury occurs in or about a well or well work on a well, the well operator or its contractor shall give notice, stating the particulars of the explosion or accident, to the oil and gas inspector and the Chief, within 24 hours of said accident.
- 10. During the casing and cementing process, in the event cement does not return to the surface, the oil and gas inspector shall be notified within 24 hours.

| API Number: | |
|-------------|--|
| | |
| | |

PERMIT CONDITIONS

11. The operator shall provide to the Office of Oil and Gas the dates of each of the following within 30 days of their occurrence: completion of construction of the well pad, commencement of drilling, cessation of drilling, completion of any other permitted well work, and completion of the well. Such notice shall be provided by sending an email to DEPOOGNotify@wv.gov.

| API | NO. 47-073 | | |
|-----|-----------------|----------|-------|
| | OPERATOR | WELL NO. | P8S3U |
| | Well Pad N | lame: P8 | |

STATE OF WEST VIRGINIA DEPARTMENT OF ENVIRONMENTAL PROTECTION, OFFICE OF OIL AND GAS WELL WORK PERMIT APPLICATION

| 1) Well Operator: | Jay-Bee (| Oil & Gas, Inc. | 24610 | Pleasants | McKim | Bens Run 7.5' |
|--|---------------------------|---|---|--|--|------------------------|
| | | | Operator ID | County | District | Quadrangle |
| 2) Operator's Well | Number: F | P8S3U | Well Pac | Name: P8 | | |
| 3) Farm Name/Sur | face Owner | Robert Davis & Victo | ria Davis Public Roa | d Access: Fed | deral Ridge | Road |
| 4) Elevation, curre | nt ground: | 1,058.7' _E | Elevation, proposed | nost-constructi | ion: 1058 | 7' |
| 5) Well Type (a) | Gas X | | Unde | | | |
| Ot | her | | *************************************** | - B with 01016 | | |
| (b) | If Gas Sh | ıallow | Deep | X | | |
| | | orizontal X | - | | ······································ | |
| 6) Existing Pad: Yo | | | | | DM | 43/17/21 |
| 7) Proposed Target | Formation(| s), Depth(s), Antic | cipated Thickness a | nd Expected Pr | ressure(s): | |
| Utica: 10,198' Depth, 256' Thickn | ess, 8000 psi, Trenton: | 10,481' Depth Thickness, 180' Thick | neas, 8000 pol | • | | |
| 8) Proposed Total V | Vertical Dep | th: 10,387' TVD | , 10,196' TVD (Ho | rizontal section | n) | |
| 9) Formation at Tot | al Vertical | Depth: Trenton (| (TVD) Utica (Hor | zontal) | | |
| 10) Proposed Total | | | | Mariana de Caración de Car | | |
| 11) Proposed Horiz | ontal Leg L | ength: 9,5/3 | 3.36° KAS | 4/26/20 | ٠ ١/ | |
| 12) Approximate Fi | resh Water S | Strata Depths: | 118.7' | | | |
| 13) Method to Dete | rmine Fresh | Water Depths: | API 47-073-00542 Fres | hwater, 47-073-0 | 0636 Saltwat | ter, 47-073-00099 Coal |
| 14) Approximate Sa | iltwater Dep | oths: N/A | | | | |
| 15) Approximate Co | oal Seam De | pths: N/A | | | | |
| 16) Approximate De | epth to Poss | ible Void (coal mi | ne, karst, other): _N | I/A | | |
| 17) Does Proposed value of directly overlying or | well location adjacent to | n contain coal sean an active mine? | ns Yes | No | X | |
| (a) If Yes, provide | Mine Info: | Name: | | | | |
| | | Depth: | | | | |
| n | | Seam: | | | | |
| | | Owner: | | | | |
| | | *************************************** | | | | |

| WW-6B |
|---------|
| (04/15) |

| API NO. 47- 073 | |
|-------------------|-------|
| OPERATOR WELL NO. | P8S3U |
| Well Pad Name: P8 | |

18)

CASING AND TUBING PROGRAM

| ТҮРЕ | Size (in) | New or Used | <u>Grade</u> | Weight per ft. (lb/ft) | FOOTAGE: For Drilling (ft) | INTERVALS: Left in Well (ft) | CEMENT: Fill-up (Cu. Ft.)/CTS |
|----------------|--------------|-------------------|--------------|---------------------------|-------------------------------|------------------------------------|---------------------------------------|
| Conductor | 26 | New | H40 | 202 lb./ft. | 30' | 30' | CTS 49 Cu. Ft. |
| Surface | 18 5/8 | New | K55 | 87.5 lb./ft. | 300' | 300' | CTS 375 Cu. Ft. |
| Intermediate 1 | 13 3/8 | New | J55 | 61 lb./ft. | 1,800' | 1,800' | CTS 1,250 Cu. Ft. |
| Intermediate 2 | 9 5/8 | New | HCP110 | 47 lb./ft. | 7,100' | 7,100' | CTS 2,224 Cu. Ft. |
| Production | 5 1/2 | New | P110 | 23 lb./ft. | 21,616' | 21,616' | 4,146.7 Cu.Pt.1,500 feet from Surface |
| Tubing | N/A | | | | | | |
| Liners | N/A | | | | | | |

DMH 3/17/21

| ТҮРЕ | Size (in) | Wellbore Diameter (in) | Wall Thickness (in) | Burst Pressure (psi) | Anticipated Max. Internal Pressure (psi) | Cement Type | Cement Yield (cu. ft./k) |
|----------------|-----------|---------------------------|---------------------------|----------------------|--|----------------|--------------------------------|
| Conductor | 26 | 30 | .375 | N/A | 50 | Class A | 1.18-1.20 |
| Surface | 18 5/8 | 24 | .435 | 2,250 | 1,000 | Class A | 1.18-1.20 |
| Intermediate 1 | 13 3/8 | 17 1/2 | .480 | 3,090 | 1,500 | Class A | 1.18-1.24 |
| Intermediate 2 | 9 5/8 | 12 1/4 | .472 | 9,440 | 2,000 | Class A | 1.18-3.00 |
| Production | 5 1/2 | 8 1/2 | .415 | 16,800 | 2,500 | Type 1 Cement | 1.36-2.08 |
| Tubing | N/A | | | | | | |
| Liners | N/A | | | | | | |

PACKERS

| Kind: | N/A | | |
|-------------|-----|----|---------------------------------|
| Sizes: | N/A | Of | RECEIVED fice of Oil and Gas |
| Depths Set: | N/A | | AR 3 1 2021 |

WV Department of Environmental Protection

| WW-6B | , |
|---------|---|
| (10/14) | |

| API NO. 47- <u>073</u> | |
|------------------------|-------|
| OPERATOR WELL NO. | P8S3U |
| Well Pad Name: P8 | |

19) Describe proposed well work, including the drilling and plugging back of any pilot hole:

Drill vertical section of this well into the Trenton for logging purposes and to gather information. After that is complete we will plug back the well with a solid cement plug fro TD to KOP, effectively plugging the Trenton formation, and drill a Horizontal section through the Point Pleasant formation.

DMH 3/17/21

20) Describe fracturing/stimulating methods in detail, including anticipated max pressure and max rate:

+/-200' per stage using 8,000bbls of water per stage and approximately 180,000-200,000lbs. of sand Friction reducer at a 1.0gpt ratio Scale inhibitor at a .25gpt ratio biocide for prevention of bacteria growth at a .25gpt ratio and 2,000 gallons of 15% acid @ 70-80BPM with pressure ranging from 6,000 to 11,000PSI. The use of a gelling agent and a breaker may be used if needed throughout the fracturing process. Water and sand will make sure approximately 99% of the fluid used to stimulate with.

- 21) Total Area to be disturbed, including roads, stockpile area, pits, etc., (acres): 14.13
- 22) Area to be disturbed for well pad only, less access road (acres): 10.32

23) Describe centralizer placement for each casing string:

Conductor: None

Surface: 1 on joint above shoe and then one every 4th joint to surface

Intermediate 2 Strings: 1 on joint above shoe and then on every 4th joint to surface

Production: Horizontal every 42' Spiral Centralizer, Curve - every 84' Spiral Centralizer, Vertical every 500' to surface

24) Describe all cement additives associated with each cement type:

Conductor: Class A no additives
Surface: Class A. Cement, 2% Calcium Chloride, 1/4# flake
Intermediate 1: Class A Cement, Calcium Chloride, Bentonite, FP-13L, BA-10A
Intermediate 2: Class A Cement, BA-90, Potassium chloride (KCL), MPA-170, R-3, Sodium Metasilicate (SMS), FL-52, ASA-301
Production Lead: 50/50 Poz-Class A+10% Salt-(BWOW)+3% Bentonite+0.65% Super FL-200+0.1%SEC-10+0.5% Air Out+0.1% R-1
Production Tall: 50/50 Poz-Class A+10% Salt-(BWOW)+3%Bentonite+0.65% Super FL-200+0.1%SEC-10+0.5% Air Out+0.1% R-1

RECEIVED
Office of Oil and Gas

MAR 3 1 2021

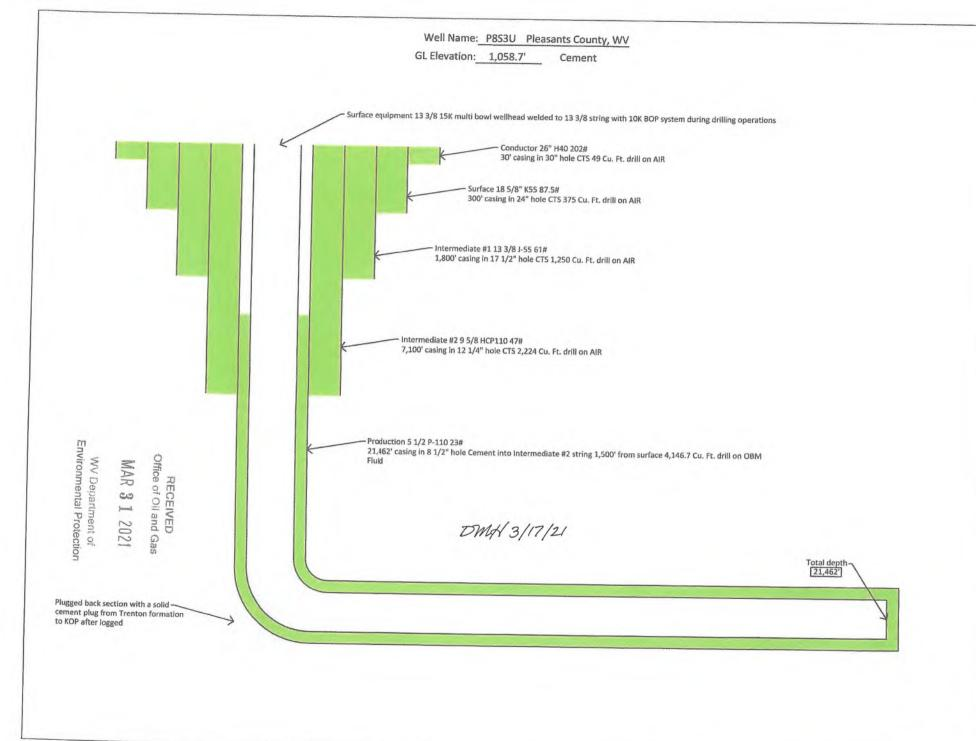
WV Department of Environmental Protection

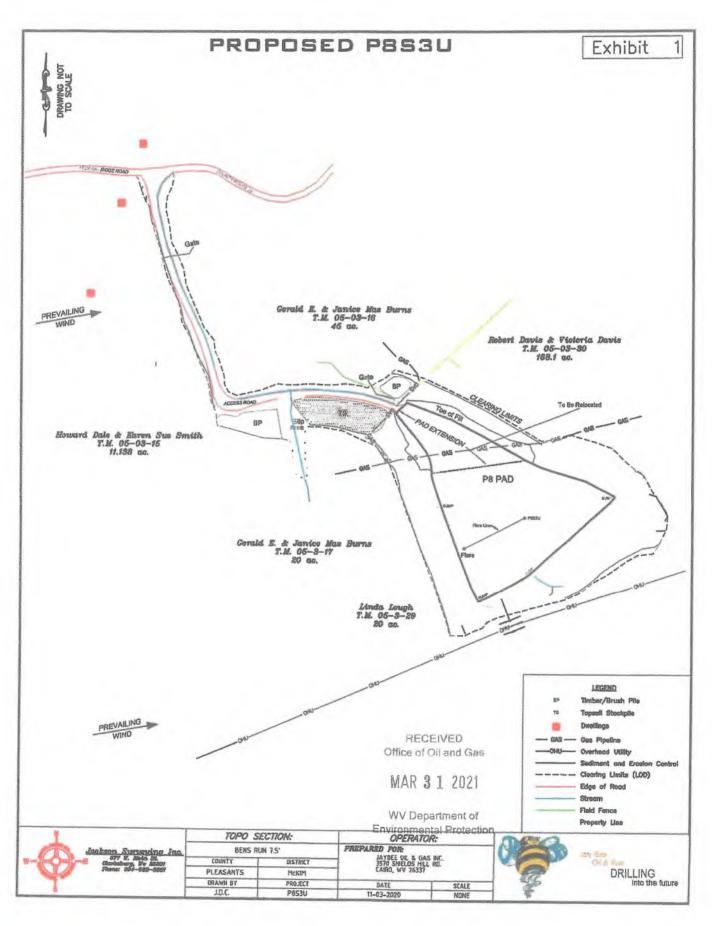
25) Proposed borehole conditioning procedures:

Air Hole: 24" 17 1/2" & 12 1/4" - Circulate until clean with air. If soaping, slug then dry.

8 1/2" Hole drilled on fluid for the 5 1/2" casing will be circulated 5-6 bottums up and minimum of 2 heavy weighted sweeps will be pumped to ensure all cuttings are circulated continued until no cuttings are retrieved.

*Note: Attach additional sheets as needed.





WW-9 (4/16)

API Number 47 - 073 - Operator's Well No. P883U

STATE OF WEST VIRGINIA DEPARTMENT OF ENVIRONMENTAL PROTECTION OFFICE OF OIL AND GAS

FLUIDS/ CUTTINGS DISPOSAL & RECLAMATION PLAN

| Operator Name_Jay-Bee Oil & Gas, Inc. | OP Code 26410 |
|---|--|
| Watershed (HUC 10) Middle Island Creek | Quadrangle Bens Run 7.5" |
| Do you anticipate using more than 5,000 bbls of water to co | omplete the proposed well work? Yes No |
| Will a pit be used? Yes No | |
| If so, please describe anticipated pit waste: | |
| Will a synthetic liner be used in the pit? Yes | No ✓ If so, what ml.? |
| Proposed Disposal Method For Treated Pit Wastes: | |
| Land Application | DMH 3/17/21 |
| Underground Injection (UIC Per | rmit Number 47-085-09721 |
| Reuse (at API Number Off Site Disposal (Supply form V | WW-9 for disposal location) |
| Other (Explain Using Contract Ha | |
| | |
| Will closed loop system be used? If so, describe: Yes, Cen | trifuge Drying Shaker System for Top Hole & Horizontal section |
| Drilling medium anticipated for this well (vertical and horiz | ontal)? Air, freshwater, oil based, etc. Air Vertical/Horizontal OBM |
| -If oil based, what type? Synthetic, petroleum, etc. | |
| | IS, Bentone990, CACL2, CalCarb, FLR, Lime, Multifiber, Permaseal, Nut Plug |
| | |
| Drill cuttings disposal method? Leave in pit, landfill, remov | |
| -If left in pit and plan to solidify what medium will | be used? (cement, lime, sawdust) Landfill |
| -Landfill or offsite name/permit number? Meadowfi | Il/Permit 101219WV |
| Permittee shall provide written notice to the Office of Oil and West Virginia solid waste facility. The notice shall be provide where it was properly disposed. | d Gas of any load of drill cuttings or associated waste rejected at any led within 24 hours of rejection and the permittee shall also disclose |
| provisions of the permit are enforceable by law. Violations aw or regulation can lead to enforcement action. I certify under penalty of law that I have personal application form and all attachments thereto and that, be obtaining the information, I believe that the information is penalties for submitting false information, including the possion company Official Signature | Office of Oil and Gas |
| Company Official (Typed Name) Kim Swiger | MAR 3 1 2021 |
| Company Official Title Permitting Agent | PART PART NAME OF THE P |
| | Environmental Protection |
| subscribed and sworn before me this 12 day of | M I |
| 1.10 | 17arch 20_21 |
| Jan L Shearar | Notary Public |
| Ty commission expires 01/10/2022 | |
| | 05-201 |

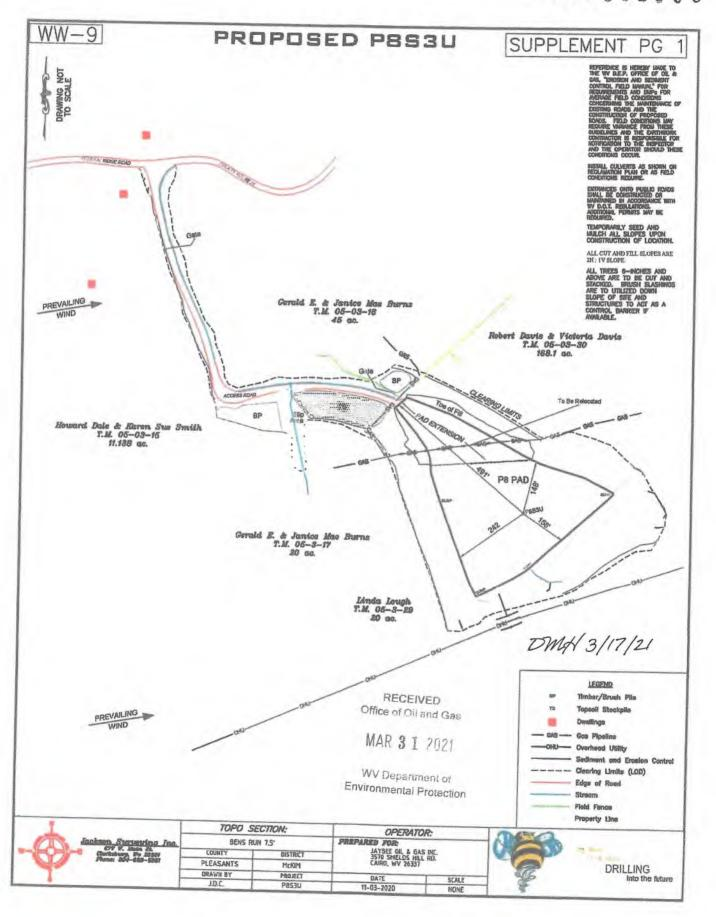
| Form WW-9 | | | V 7 3 U & 3 3 0 |
|---|--------------------------------|---|---|
| Jay-Bee Oil & Gas, Inc | C. | Operator's Well | No. P8S3U |
| Proposed Revegetation Treatmen | nt: Acres Disturbed 21.6 | Prevegetation pH | 5.8 |
| Lime 3 | _ Tons/acre or to correct to p | _{6.8} | |
| Fertilizer type 10-20-2 | 20 | | |
| Fertilizer amount 500 | | lbs/acre | |
| Mulch Hay 20 | | s/acre | |
| | Se | eed Mixtures | |
| Тетро | orary | Permanen | t |
| Seed Type | lbs/acre | Seed Type | lbs/acre |
| Annual Ryegrass | 40 | KY Bluegrass | 20 |
| Field Bloomgrass | 40 | Creeping Red Fescue | 30 |
| Sudangrass | 40 | Perennial Ryegrass | 10 |
| Attach: Maps(s) of road, location, pit and provided). If water from the pit water acreage, of the land application as Photocopied section of involved | rea. | ication (unless engineered plans including limensions (L x W x D) of the pit, and dirr | this info have been ensions (L x W), and area in |
| Plan Approved by: Densk | M Haught | | |
| Comments: | 0 | | |
| | | | |
| | | | |
| | | | RECENT |
| | | • | RECEIVED Office of Oil and Gas |
| | | | MAR 3 1 2021 |
| | | W Enviro | V Department of Inmental Protection |

Date: 3/17/21

_____) No

Title: Oil & Gas Inspector

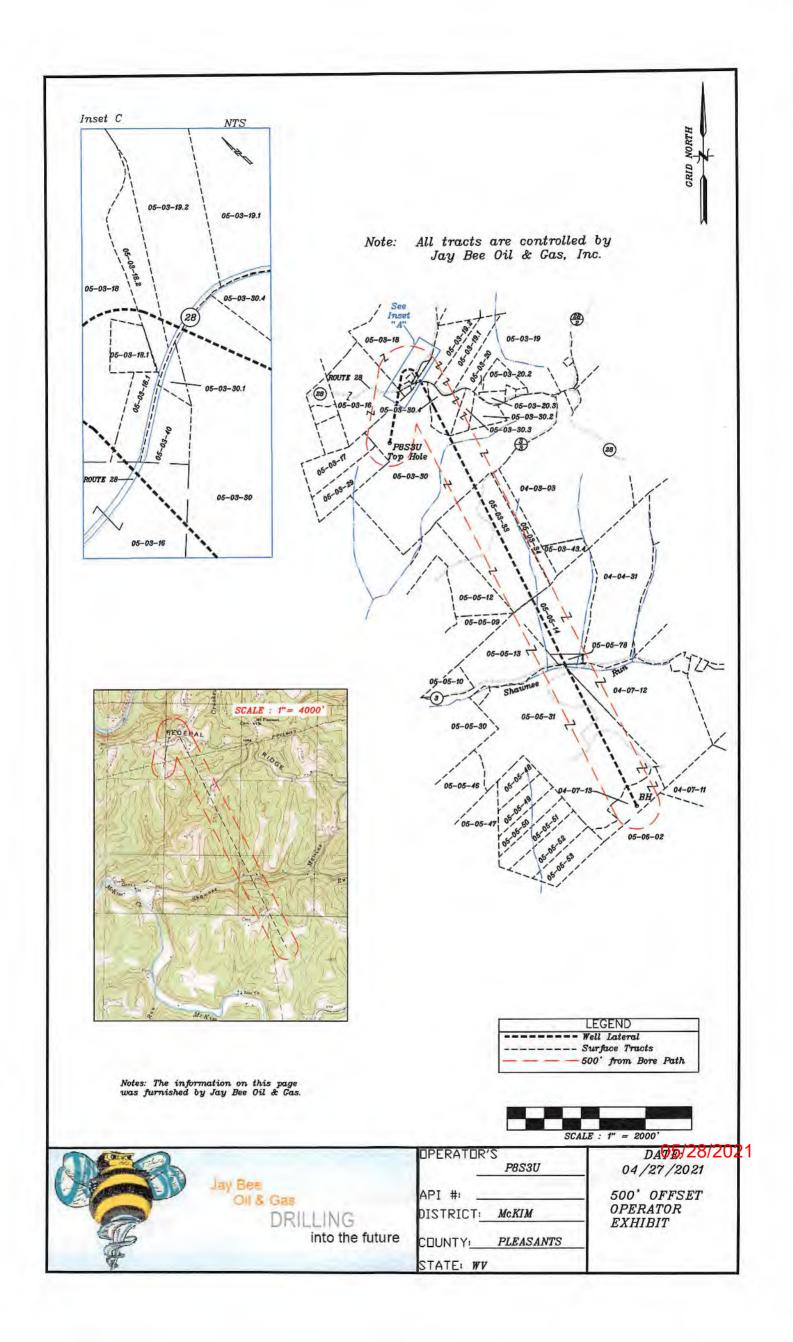
Field Reviewed?

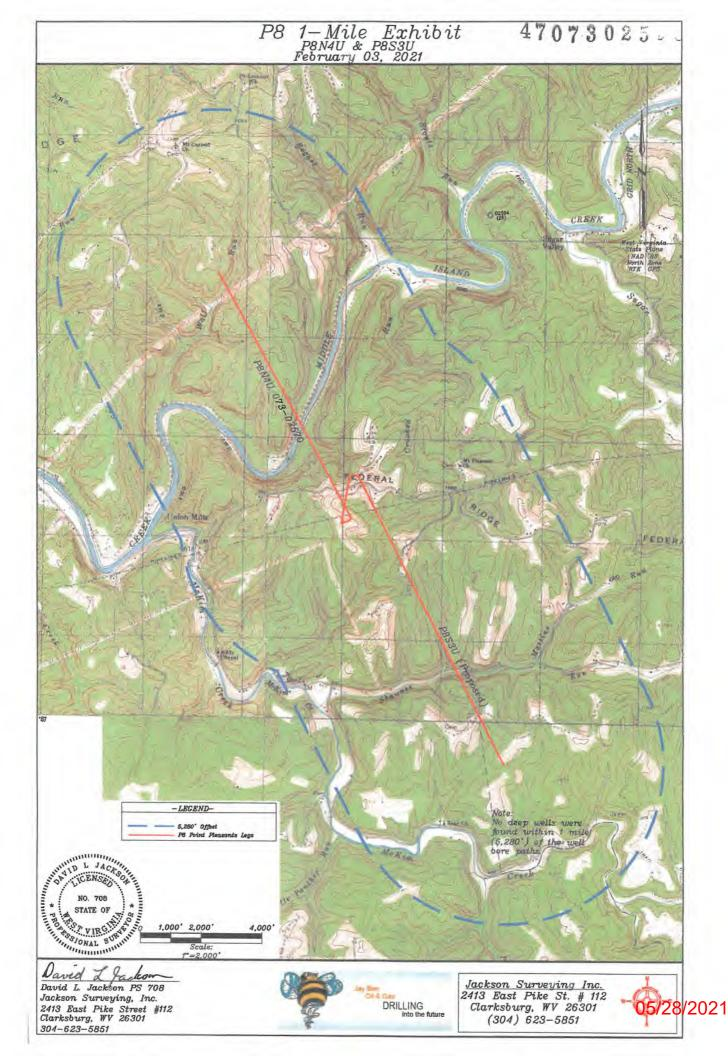


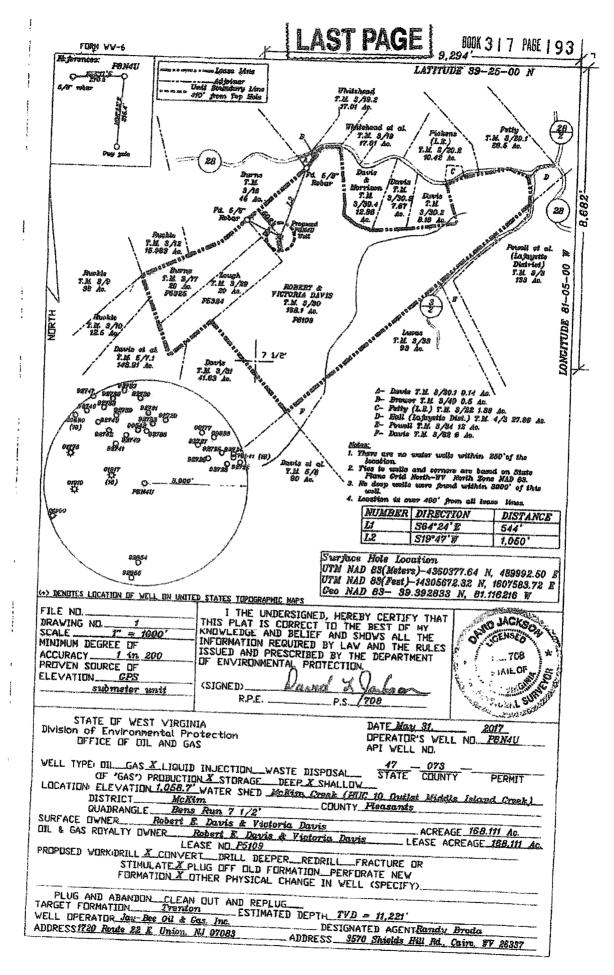
| API | Operator | Status | Latitude | Longitude | Vertical TD | Producing Formation | Producing Zones Not Perforated |
|-----------|--------------|-----------|----------|-----------|-------------|---------------------------|---------------------------------------|
| 073-00351 | Unknown | Plugged | **** | **** | 2136 | Squaw | N/A |
| | | | | | | Pipe Creek Shale, Heoron, | |
| 073-01956 | David Bowyer | Active | **** | **** | 4,792 | & Chargrin | N/A |
| 92729 | Unknown | **** | **** | **** | **** | N/A | N/A |
| 92732 | Unknown | **** | **** | **** | **** | N/A | N/A |
| 92733 | Unknown | **** | **** | **** | **** | N/A | N/A |
| 92642 | Unknown | **** | **** | **** | **** | N/A | N/A |
| 92643 | Unknown | **** | **** | **** | **** | N/A | N/A |
| 30193 | Unknown | Adandoned | **** | **** | Unknown | Unknown | N/A |

RECEIVED
Office of Oil and Gas
MAR 3 I 2021

WV Department of Environmental Protection







CERTIFICATE OF COMBENT AND EASEMENT

We, the undersigned, for valuable considerable, the receipt and sufficiency of which is hereby acknowledged, being all the owners of the surface of that certain lot, tract or parcel of land located in McKim District, Pleasants County, State of West Virginia, shown on the attached plat or survey, or hereby consent and grant an easement, pursuant to West Virginia Code, Section 22C-9-7(b)(4) and Operating Rule 4.4 of the Rules and Regulations of the West Virginia Oil and Gas Conservation Commission, to Jay-Bee Oil & Gas, Inc., it successors or assigns, for the drilling and operation of a deep well for the production of oil or gas at the location shown on the attached plat or survey.

| Essecuted this 3167 day of May |
|--|
| Giotocia a. Doms |
| Victoria A. Davis |
| Robert Davis |
| == |
| STATE OF WEST VIRGINIA |
| country of <u>Newsonds</u> ro-wit |
| County and State, do hereby certify that Villia A Duris, whose name is signed to the writing above, bearing date on the 2/5 day of |
| My Commission expires on: July 13, 2020 |

| STATE OF WEST VIRGINIA | |
|---|--|
| COUNTY OF Regsants | To-Wit |
| name is signed to the writing | begin and for the aforesaid partify that $\frac{1}{2} \frac{1}{2} 1$ |
| | , has this day acknowledged the same before me |
| in my said county and State. Given under my hand this $\frac{3}{3}$ d | |
| | -Ahre |
| My Commission expires on: | OFFICIAL SEAL ADVANCY PROLIT WAS SO WED WINGOID TO WOOD WINGOID TO WOOD OLD IN MA WOOD OL |
| This instrument prepared by: | and the second contraction of the second con |

This instrument prepared by: WV Oil and Gas Conservation Commission 601 57th Street Charleston, WV 25304 Statement of Consideration for Certificate of Consent and Easement:

The consideration of this consent and easement is zero dollars

Shane Dowell

Jay-Bee Oil & Gas, Inc.

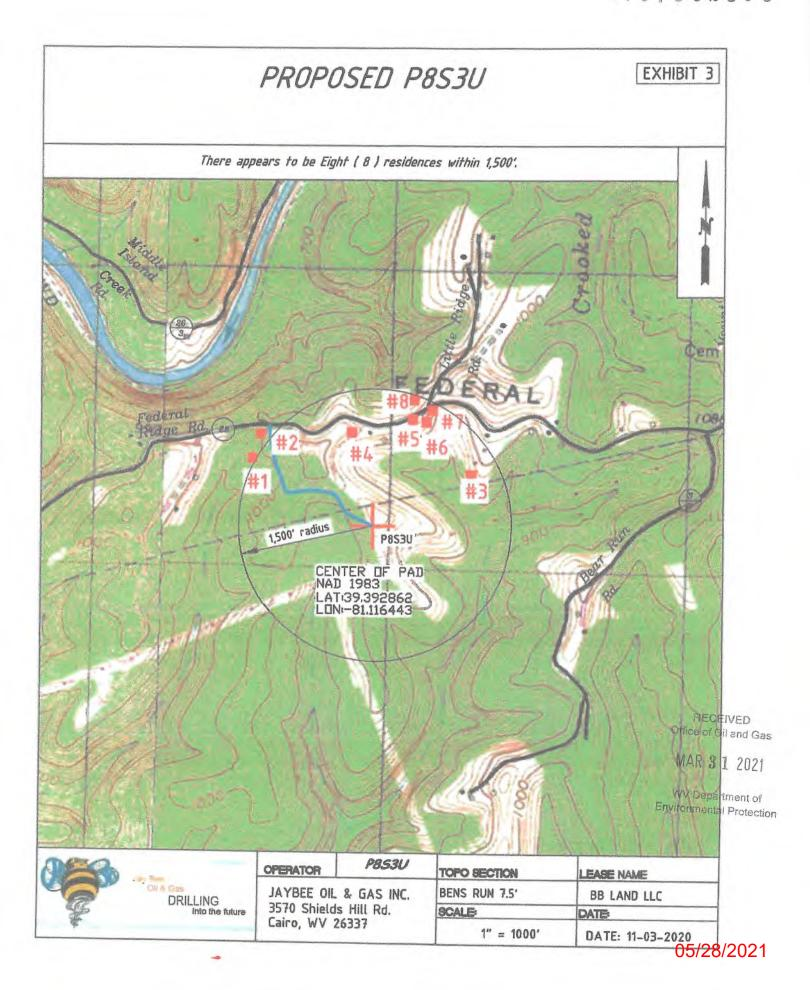
STATE OF WEST VIRGINIA

COUNTY OF Ritchie To-Wit

, a Notary Public in and for the aforesaid County and State, do hereby certify that Shane Dowell, whose name is signed to the writing above, bearing date on the 3/8 day of /////
2017, has this day acknowledged the same before me, in my said County and

1724 Valley Mill Rd. Waverly, WV 26184

Consideration Statement prepared by: Jay-Bes Oil & Gas, Inc. 3570 Shields Hill Rd. Cairo, WV 26337



P8S3U

WELL SITE SAFETY PLAN

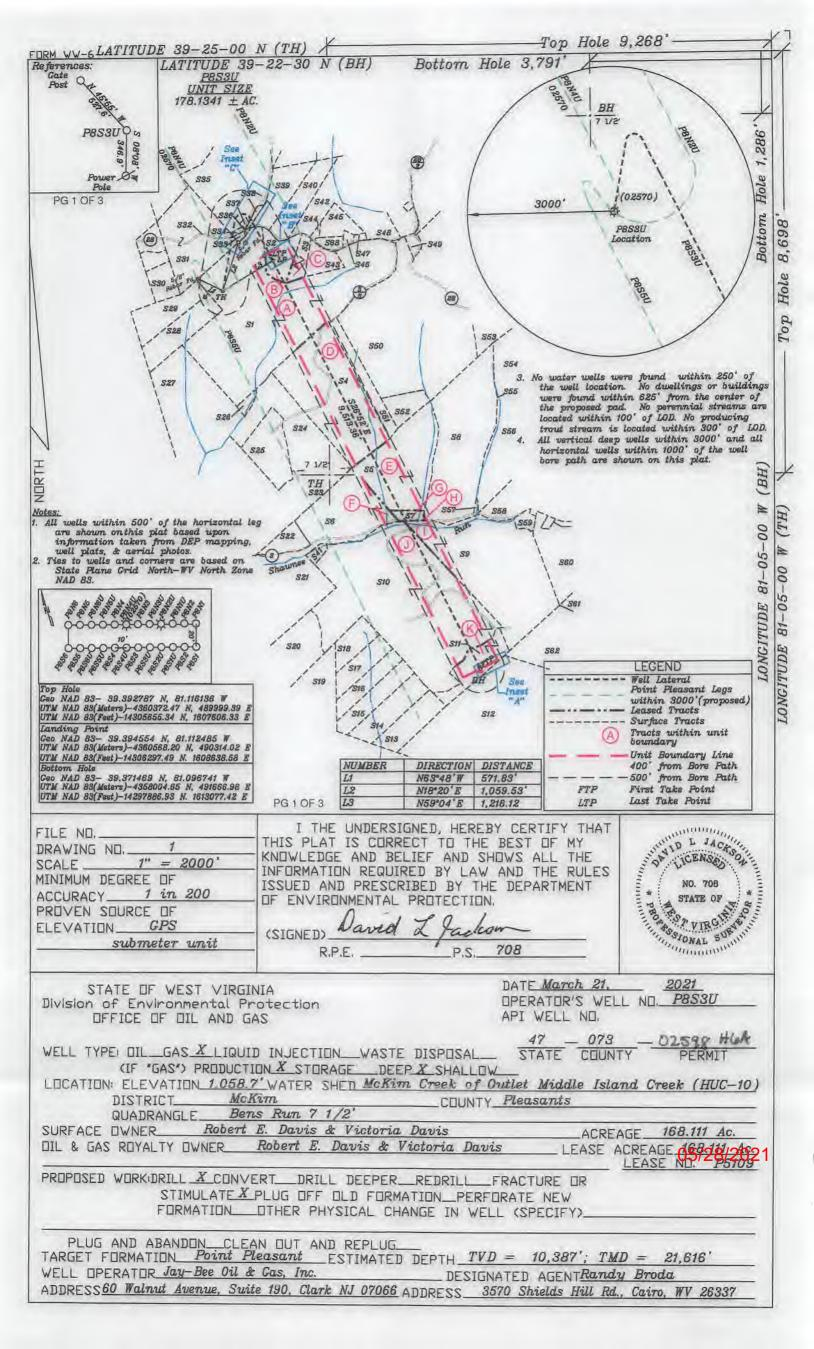
JAY-BEE OIL & GAS, INC

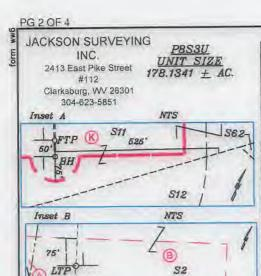
DMH 3/17/21

RECEIVED
Office of Oil and Gas

MAR 3 I 2021

WV Department of Environmental Protection





LP OT

| Inset C | 1 | NTS |
|---------|------|--|
| 1 | 1 | 1 |
| | 1 | A. Commission of the Commissio |
| 1 | 1 | |
| / \ s | 39 | 540 |
| 1 | Ì | 340 |
| 1 1 | | 1 |
| 1 1 | | 1 |
| 1 1 | | 1 |
| 1 1 | | 1 |
| \338\ | , | 52 |
| 535 | A. | 1 |
| 1 | (28) | 1 |
| 537 | 1/1/ | , |
| 537 | 111 | |
| L | 1/ 1 | - |
| 1 / | 536 | _ 5/8" |
| 534 | -11 | Rebar Fd. |
| + | S33 | |
| 1 1 | # | _ |
| 1 11 | y | - |
| -1-7 | -0 | |
| 532- | 1 | |
| 11 % | | |
| 1 | 1 | 51 |
| 531 | 4 | 37 37 |

| 159 | o L Jan | Some |
|--|---------------------|---------|
| NI ON | | SOA |
| * PBOMILITY | NO. 708 STATE OF | * 4 |
| THE STATE OF THE S | STONAL SU | A CHILL |
| ., | minimum, | |

| TRACT | SURFACE OWNER 1 | TAX MAP/PARCEL | |
|------------|--|------------------------|----------------|
| S1 (A) | ROBERT E. DAVIS & VICTORIA DAVIS | 05-03-30 | 168.111 |
| 52B | ROBERT E. DAVIS & BEVERLY J. MORRISON | 05-03-30.4 | 12.882 |
| S3 (C) | RICHARD E. DAVIS | 05-03-30.3 | 7.673 |
| S4 (1) | LIZZIE LUCAS & TESSY L. CARR | 05-03-33 | 93.0 |
| S5 (E) | DALE HIGGINS | 05-05-14 | 48.5 |
| S6 (F) | WILLIAM M. REA JR. | 05-05-13 | 47.365 |
| S7 (G) | | 05-05-78 | 3.0 |
| S8(H) | JAY & CARLA SUMMERS | 04-04-31 04-07-12 | 81.321 90.0 |
| S9 (1) | | 05-05-31 | 168.59 |
| S10 (1) | | 04-07-13 | 25.0 |
| S12 | DENVER L. DAVIS & CARROL E. DAVIS | 05-06-02 | 138.75 |
| S13 | SUE ANN WHITLACH & DALE RUSSELL HIGGINS | 05-05-53 | 17.0 |
| S14 | SUE ANN WHITLACH & DALE RUSSELL HICGINS | 05-05-52 | 19.0 |
| S15 | SUE ANN WHITLACH & DALE RUSSELL HIGGINS | 05-05-51 | 16.5 |
| S16 | PAUL JAMES HOOPER | 05-05-50 | 12.0 |
| S17 | PAUL JAMES HOOPER | 05-05-49 | 12.0 |
| S18 | PAUL JAMES HOOPER | 05-05-48 | 12.0 |
| 519 | PAUL JAMES HOOPER | 05-05-47 | 92.39 |
| 520 | PAUL JAMES HOOPER | 05-05-46 | 20.0 |
| 521 | LARRY GALE BRAUN & BETTY JO BRAUN | 05-05-30 | 49.917 |
| S22 | ROBERT E. DAVIS & VICTORIA DAVIS | 05-05-10 | 17.5 |
| S23 | ROBERT E. DAVIS & VICTORIA DAVIS | 05-05-09 | 45.0 |
| S24 | MARION DAVIS, VICTORIA DAVIS & | 05-05-12 | 41.0 |
| | ROBERT E. DAVIS | | 20.7 |
| S25 | ROBERT E. DAVIS & VICTORIA DAVIS | 05-05-11 | 22.5 |
| S26 | ROBERT E. DAVIS & VICTORIA DAVIS | 05-03-32 | 6.0 |
| S27 | ROBERT E. DAVIS & VICTORIA DAVIS | 05-03-31 | 41.63 |
| S28 | LINDA LOUGH | 05-03-29 | 20.0 |
| S29 | GERALD E. BURNS & JANICE MAE BURNS | 05-03-17 | 20.0 |
| S30 | HOWARD DALE SMITH & KAREN SUE SMITH | 05-03-15 | 9.213 |
| S31 | GERALD E. BURNS & JANICE MAE BURNS | 05-03-16 ROUTE 28 | 45.0 |
| S32 S33 | WV DIVISION OF HIGHWAYS | 05-03-40 | 0.5 |
| 200 | CATHY BREWER, SANDY BREWER, SAMANTHA BREWER & JESSICA BREWER | 1.00 100 100 | |
| S34 | WALTER E. RODEN | 05-03-16.1 | 0.68 |
| S35 | WALTER C. POLING & JORDAN A. POLING | 05-03-18 | 61.127 |
| 536 | VICTORIA DAVIS | 05-03-30.1 | 0.14 |
| 537 | CRAIG BENNETT & LIANE DAVIS BENNETT | 05-03-18.1 | 0.478 |
| 538 | J. LESLIE-DAYLE NORTH WHITEHEAD | 05-03-18.2 | 1.145 |
| S39 | J. LESLIE-DAYLE NORTH WHITEHEAD | 05-03-19.2 | 17.01 |
| S40 | CLIFFORD C. REED JR., REBECCA REED, DONALD R. REED, BARBARA JOANN REED, & RUSSELL REED | 05-03-19.1 | 17.01 |
| S41 | LARRY GAYLE BRAUN & BETTY JO BRAUN | 05-05-29 | 2.0 |
| 542 | J. LESLIE-DAYLE NORTH WHITEHEAD. BARBARA M. NORTH & CAROLYN SUE DELANEY | 05-03-19 | 17.01 |
| S43 | WILLIAM CHAD DAVIS | 05-03-30.2 | 8.194 |
| S44 | RAYMOND P. & ANGELA K. SHAFFER | 05-03-20 | 1.12 |
| S45 | DALE S. PICKENS & ADRIANNE PICKENS, | 05-03-20.2 | 9.7493 |
| S46 | MARTHA E. PICKENS (LE) BEVERLY J. DAVIS & BETH A. MASTON & | 05-03-22 | 1.38 |
| 040 | CHRISTINA M. MCFALL | 05 00 00 4 | 0.0050 |
| S47 S48 | MARSHA J. BUTLER & OREN BUTLER | 05-03-20.4 | 26.5 |
| S49 | MICHAEL K. FETTY & RANDY G. FETTY JOHN P. RIGGS & BRENDA J. RIGGS | 05-03-20.1 04-04-01 | 425.28 |
| S50 | JAMES C. POWERLL, ERIC K. POWELL, KURT G. POWELL | 04-03-03 | 133.0 |
| S51 | JAMES C. POWERLL, ERIC K. POWELL, KURT G. POWELL | 05-03-34 | 12.0 |
| S52 | DALE HIGGINS | 04-03-04 | 10.0 |
| S53 | LINDA JANE FLEMING | 04-04-16.2 | 21.63 |
| S54 | DAVID A. FLEMING | 04-04-17 | 28.25 |
| S55 S56 | MICHAEL C. FOX & JAMY J. FRYE | 04-04-35 | 26.5 |
| S57 | MICHAEL C. FOX & JAMY J. FRYE JAY & CLARA SUMMERS | 04-04-33 04-07-46 | 0.388 |
| S58 | MICHAEL G. FOX & JAMY J. FRYE | 04-07-36 | 32.0 |
| S59 | DENVER L & CAROL L DAVIS | 04-07-16 | 3.0 |
| S60 | ROBERT WARREN BUTLER | 04-07-40 | 39.0 |
| 561 | ROBERT WARREN BUTLER | 04-07-40.1 | 13.0 |
| S62 | DONALD R. SHINGLETON, DELENA E. SHINGLETON & SARA LOU S. SAFREED | 04-07-11 | 60.0 |
| S63 | JOHN F. & RITA M. PICKENS | 05-03-20.3 | 2.095 |

David I Jackson

05/28/2021



Jay Bee Oil & Gas DRILLING into the future OPERATOR'S
WELL #: P8S3U

API #: 47-073-02518

DISTRICT: MCKIM

COUNTY: PLEASANTS

STATE: WV

WELL PLAT

PAGE 2 OF 4

DATE: 03/21/2021

JACKSON SURVEYING INC. 2413 East Pike Street

#112 Clarksburg, WV 26301 304-623-5851

<u>P8S3U</u> <u>UNIT SIZE</u> 178.1341 <u>+</u> AC.

| Tracts | <u>District</u> Tax Map/Parcel | Lease # | Lessor, Grantor, etc. | Lessee, Grantee, etc. |
|--------|-----------------------------------|---------|---|---|
| A | 5-3-30 | | John P. Riggs and Brenda J. Riggs | BB Land, LLC |
| | | | JBR purchased a portion of | |
| Α | 5-3-30 | P5109 | John P. Riggs and Brenda J. | Jay-Bee Royalty, LLC |
| | | | | TNT Land & Mineral, LLC |
| Α | 5-3-30 | P5109 | Billy D. Hanlin | BB Land, LLC |
| В | 05-03-30.4 | P5109 | John P. Riggs and Brenda J. Riggs | BB Land, LLC |
| B | 05-03-30.4 | P5109 | JBR purchased a portion of John P. Riggs and Brenda J. | Jay-Bee Royalty, LLC |
| В | 05-03-30.4 | P5109 | Billy D. Hanlin | TNT Land & Mineral, LLC BB Land, LLC |
| C | 05-03-30.3 | | John P. Riggs and Brenda J. Riggs | |
| C | 05-03-30.3 | P5109 | JBR purchased a portion of John P. Riggs and Brenda J. | Jay-Bee Royalty, LLC |
| c | 05-03-30.3 | P5109 | Billy D. Hanlin | TNT Land & Mineral, LLC BB Land, LLC |
| D | 5-3-33 | P5338 | Velma Jea Cross Stull | BB Land, LLC |
| D | 5-3-33 | P5338 | Dora M. Lucas | BB Land, LLC |
| D | 5-3-33 | P5338 | James M. Lucas | BB Land, LLC |
| D | 5-3-33 | P5338 | Irene Marie Lucas Kemp | BB Land, LLC |
| D | 5-3-33 | P5338 | Archie D. Robinson | BB Land, LLC |
| D | 5-3-33 | P5338 | Dolly A Howard | BB Land, LLC |
| D | 5-3-33 | P5338 | Christopher Lee Kountz | BB Land, LLC |
| D | 5-3-33 | P5338 | Esther Mae Dearth | BB Land, LLC |
| D | 5-3-33 | P5338 | Larry V. Dobbins | BB Land, LLC |
| D | 5-3-33 | P5338 | Gale William Kountz | BB Land, LLC |
| D | 5-3-33 | P5338 | Jennifer J Gaetano Tippie | BB Land, LLC |
| D | 5-3-33 | P5338 | John Dean Kimball | BB Land, LLC |
| D | 5-3-33 | P5338 | Bernedette Y. Kountz | BB Land, LLC |
| D | 5-3-33 | P5338 | Douglas Wayne Kimball | BB Land, LLC |
| D | 5-3-33 | P5338 | April Lynn Hood | BB Land, LLC |
| D | 5-3-33 | P5338 | Damian Lee Tamburro | BB Land, LLC |
| D | 5-3-33 | P5338 | Marie Lynn Kimball | BB Land, LLC |
| D | 5-3-33 | P5338 | Nancy Elaine Kimball | BB Land, LLC |
| D | 5-3-33 | P5338 | Jeffrey Dean Kimball | BB Land, LLC |
| D | 5-3-33 | P5338 | Paul Earl Kimball, II | BB Land, LLC |
| D | 5-3-33 | P5338 | Mark L Kimball | BB Land, LLC |
| D | 5-3-33 | P5338 | Melissa Jo Meyer | BB Land, LLC |
| D | 5-3-33 | P5338 | Shauna M. Dobbins | BB Land, LLC |
| D | 5-3-33 | P5338 | Arthur R. Kountz | BB Land, LLC |
| D | 5-3-33 | P5338 | Jay-Bee Royalty | BB Land, LLC |
| D | 5-3-33 | P5338 | Valerie M. Dobbins Varner | BB Land, LLC |
| D | 5-3-33 | P5338 | David A. Crum | BB Land, LLC |
| D | 5-3-33 | P5338 | Jennifer Lynn McCourt | BB Land, LLC |
| D | 5-3-33 | P5338 | Eleanor Ruth Robinson | BB Land, LLC |
| D | 5-3-33 | P5338 | Tessy L Carr | BB Land, LLC |



Pos David L Jackson

05/28/2021



Jay Bee Oil & Gas DRILLING into the future OPERATOR'S WELL #: P8S3U

PERMIT# 047-073-02514

DISTRICT: McKim

COUNTY: PLEASANTS

STATE: WV

P8S3U Well Plat

PAGE 3 OF 4


DATE:03/21/2021

JACKSON SURVEYING INC.

2413 East Pike Street #112 Clarksburg, WV 26301 304-623-5851

<u>P8S3U</u> <u>UNIT SIZE</u> 178.1341 <u>+</u> AC.

| racts | District Tax Map/Parcel | Lease # | Lessor, Grantor, etc. | Lessee, Grantee, etc. |
|-------|-------------------------|---------|---|---|
| D | 5-3-33 | P5338 | William H. Jewell | BB Land, LLC |
| D | 5-3-33 | P5338 | David Lee Sword | BB Land, LLC |
| D | 5-3-33 | P5338 | Debra Ann Sword | BB Land, LLC |
| D | 5-3-33 | P5338 | Edward A. Brewer | BB Land, LLC |
| _ | | P5338 | Velma J. Knirsch | BB Land, LLC |
| D | 5-3-33 | P5338 | Kenneth W. Brewer | BB Land, LLC |
| | 5-3-33 | P5338 | | BB Land, LLC |
| D | 5-3-33 | P3330 | Sherry Lucas | BB Lanu, LLC |
| D | 5-3-33 | P5338 | Jimmy D. Williamson POA Robert E. Davis | BB Land, LLC |
| D | 5-3-33 | P5338 | Ron D. McFadden | BB Land, LLC |
| D | 5-3-33 | P5338 | Shirley Chadock | BB Land, LLC |
| D | 5-3-33 | P5338 | Victoria Davis | BB Land, LLC |
| E | 05-05-14 | P4124 | Dale Russell Higgins | BB Land, LLC |
| F | 05-03-33 | P5339 | William Martin Rea, Jr. | BB Land, LLC |
| F | 05-03-33 | P5339 | Jerome M. and Janet L. Rea | BB Land, LLC |
| G | 05-05-78 | P5342 | Dale Higgins | BB Land, LLC |
| u | 03-03-76 | 1-3342 | | DD Land, LLC |
| н | 04-04-31 | P4072 | Jay Summers and Clara Summers | BB Land, LLC |
| | | | | Blackrock Enterprises, LLC |
| 1 | 04-07-12 | P4079 | Denver Davis and Carrol Davis | BB Land, LLC |
| 1 | 05-05-31 | P4125 | The W.J. Elliot Co., INC | H&T Energy Development, Inc. Rockford Energy, LLC David Bowyer |
| 1 | 05-05-31 | P4125 | Carolyn M. Powers | H&T Energy Development, Inc. Rockford Energy, LLC David Bowyer |
| J | 05-05-31 | P4125 | James O. Elliott | Inc. Rockford Energy, LLC David Bowyer BB Land, LLC |
| 1 | 05-05-31 | P4125 | Linda H. Lough | Inc. Rockford Energy, LLC David Bowyer BB Land, LLC |
| j | 05-05-31 | P4125 | Fannie S. Higgins | Inc. Rockford Energy, LLC David Bowyer BB Land, LLC |
| 1 | 05-05-31 | P4125 | Craig Barton Higgins | Inc. Rockford Energy, LLC David Bowyer BB Land, LLC |
| 4 | 05-05-31 | P4125 | Jeanette Sues aka Jeanette McKinley aka Janette Cincurak | H&T Energy Development, Inc. Rockford Energy, LLC David Bowyer |
| | | | | Blackrock Enterprises, LLC |
| | 300 A 100 A 10 B | P4079 | Denver Davis and Carrol Davis | BB Land, LLC |



Pos David L Jackson

05/28/2021



Jay Bee Oil & Gas DRILLING into the future OPERATOR'S WELL #: P8S3U

PERMIT#: 047-073-02588 PAGE 3 OF 4

DISTRICT: McKim

COUNTY: PLEASANTS
STATE: WV

P8S3U Well Plat

PAGE 3 OF 4

DATE:03/21/2021

WW-6A1 (5/13)

INFORMATION SUPPLIED UNDER WEST VIRGINIA CODE Chapter 22, Article 6A, Section 5(a)(5) IN LIEU OF FILING LEASE(S) AND OTHER CONTINUING CONTRACT(S)

Under the oath required to make the verification on page 1 of this Notice and Application, I depose and say that I am the person who signed the Notice and Application for the Applicant, and that —

- (1) the tract of land is the same tract described in this Application, partly or wholly depicted in the accompanying plat, and described in the Construction and Reclamation Plan;
- (2) the parties and recordation data (if recorded) for lease(s) or other continuing contract(s) by which the Applicant claims the right to extract, produce or market the oil or gas are as follows:

| Lease Name or | |
|---------------|-----------------------|
| Number | Grantor, Lessor, etc. |

Grantee, Lessee, etc.

Royalty

Book/Page

PLEASE SEE ATTACHED EXHIBIT TO WW-6A1

Acknowledgement of Possible Permitting/Approval In Addition to the Office of Oil and Gas

The permit applicant for the proposed well work addressed in this application hereby acknowledges the possibility of the need for permits and/or approvals from local, state, or federal entities in addition to the DEP, Office of Oil and Gas, including but not limited to the following:

WV Division of Water and Waste Management

WV Division of Natural Resources WV Division of Highways

- U.S. Army Corps of Engineers
- U.S. Fish and Wildlife Service
- County Floodplain Coordinator

RECEIVED
Office of Oil and Gas

MAR 3 1 2021

WV Department of Environmental Protection

The applicant further acknowledges that any Office of Oil and Gas permit in no way overrides, replaces, or nullifies the need for other permits/approvals that may be necessary and further affirms that all needed permits/approvals should be acquired from the appropriate authority before the affected activity is initiated.

| Well Operator: | Jay-Bee Oil & Gas, Inc. |
|----------------|-------------------------|
| By: | Kim Swiger |
| Its: | Permitting Agent |

Page 1 of 2

| Tracts | District Tracts Tax Map/Parcel Le | | Lessor, Grantor, etc. | Lessee, Grantee, etc. | Royalty | Deed Book/Page |
|--------|------------------------------------|-------|---|--|---------------------|--------------------|
| Α | 5-3-30 | P5109 | John P. Riggs and Brenda J. Riggs | BB Land, LLC | 12.5% | 343/5 |
| А | 5-3-30 | P5109 | JBR purchased a portion of John P. Riggs and Brenda J. Riggs | Jay-Bee Royalty, LLC | Own | 343/1 |
| Α | 5-3-30 | P5109 | Billy D. Hanlin | TNT Land & Mineral, LLC BB Land, LLC | 12.5% Assignment | 297/491 297/596 |
| В | 05-03-30.4 | P5109 | John P. Riggs and Brenda J. Riggs | BB Land, LLC | 12.5% | 343/5 |
| В | 05-03-30.4 | P5109 | JBR purchased a portion of John P. Riggs and Brenda J. Riggs | Jay-Bee Royalty, LLC TNT Land & Mineral, LLC | Own 12.5% | 343/1 297/491 |
| В | 05-03-30.4 | P5109 | Billy D. Hanlin | BB Land, LLC | Assignment | 297/596 |
| C | 05-03-30.3 | P5109 | John P. Riggs and Brenda J. Riggs | BB Land, LLC | 12.5% | 343/5 |
| С | 05-03-30.3 | P5109 | JBR purchased a portion of John P. Riggs and Brenda J. Riggs | Jay-Bee Royalty, LLC | Own | 343/1 |
| | r calabori | | | TNT Land & Mineral, LLC | 12.5% | 297/491 |
| C | 05-03-30.3 | P5109 | Billy D. Hanlin | BB Land, LLC | Assignment | 297/596 |
| D | 5-3-33 | P5338 | Velma Jea Cross Stull | BB Land, LLC | 12.5% | 309/470 |
| D | 5-3-33 | P5338 | Dora M. Lucas | BB Land, LLC | 12.5% | 309/467 |
| D | 5-3-33 | P5338 | James M. Lucas | BB Land, LLC | 12.5% | 309/464 |
| D | 5-3-33 | P5338 | Irene Marie Lucas Kemp | BB Land, LLC | 12.5% | 309/580 |
| D | 5-3-33 | P5338 | Archie D. Robinson | BB Land, LLC | 12.5% | 310/511 |
| D | 5-3-33 | P5338 | Dolly A Howard | BB Land, LLC | 12.5% | 311/149 |
| D | 5-3-33 | P5338 | Christopher Lee Kountz | BB Land, LLC | 12.5% | 311/80 |
| D | 5-3-33 | P5338 | Esther Mae Dearth | BB Land, LLC | 12.5% | 311/197 |
| D | 5-3-33 | P5338 | Larry V. Dobbins | BB Land, LLC | 12.5% | 311/417 |
| D | 5-3-33 | P5338 | Gale William Kountz | BB Land, LLC | 12.5% | 311/411 |
| D | 5-3-33 | P5338 | Jennifer J Gaetano Tippie | BB Land, LLC | 12.5% | 311/599 |
| D | 5-3-33 | P5338 | John Dean Kimball | BB Land, LLC | 12.5% | 311/414 |
| D | 5-3-33 | P5338 | Bernedette Y. Kountz | BB Land, LLC | 12.5% | 312/105 |
| D | 5-3-33 | P5338 | Douglas Wayne Kimball | BB Land, LLC | 12.5% | 312/102 |

RECEIVED Office of Oil and Gas

MAY 27 2021

| D | 5-3-33 | P5338 | April Lynn Hood | BB Land, LLC | 12.5% | 312/437 |
|---|----------|-------|--|-----------------------------|-------|---------|
| D | 5-3-33 | P5338 | Damian Lee Tamburro | Tamburro BB Land, LLC 12.5% | | 313/139 |
| D | 5-3-33 | P5338 | Marie Lynn Kimball | BB Land, LLC | 12.5% | 312/434 |
| D | 5-3-33 | P5338 | Nancy Elaine Kimball | BB Land, LLC | 12.5% | 312/431 |
| D | 5-3-33 | P5338 | Jeffrey Dean Kimball | BB Land, LLC | 12.5% | 312/425 |
| D | 5-3-33 | P5338 | Paul Earl Kimball, II | BB Land, LLC | 12.5% | 312/428 |
| D | 5-3-33 | P5338 | Mark L Kimball | BB Land, LLC | 12.5% | 313/142 |
| D | 5-3-33 | P5338 | Melissa Jo Meyer | BB Land, LLC | 12.5% | 314/349 |
| D | 5-3-33 | P5338 | Shauna M. Dobbins | BB Land, LLC | 12.5% | 314/407 |
| D | 5-3-33 | P5338 | Arthur R. Kountz | BB Land, LLC | 12.5% | 315/71 |
| D | 5-3-33 | P5338 | Jay-Bee Royalty | BB Land, LLC | 12.5% | 331/237 |
| D | 5-3-33 | P5338 | Valerie M. Dobbins Varner | BB Land, LLC | 12.5% | 315/74 |
| D | 5-3-33 | P5338 | David A. Crum | BB Land, LLC | 12.5% | 315/479 |
| D | 5-3-33 | P5338 | Jennifer Lynn McCourt | BB Land, LLC | 12.5% | 315/476 |
| D | 5-3-33 | P5338 | Eleanor Ruth Robinson | BB Land, LLC | 12.5% | 315/482 |
| D | 5-3-33 | P5338 | Tessy L Carr | BB Land, LLC | 12.5% | 317/127 |
| D | 5-3-33 | P5338 | William H. Jewell | BB Land, LLC | 12.5% | 317/453 |
| D | 5-3-33 | P5338 | David Lee Sword | BB Land, LLC | 12.5% | 318/213 |
| D | 5-3-33 | P5338 | Debra Ann Sword | BB Land, LLC | 12.5% | 318/210 |
| D | 5-3-33 | P5338 | Edward A. Brewer | BB Land, LLC | 12.5% | 343/163 |
| D | 5-3-33 | P5338 | Velma J. Knirsch | BB Land, LLC | 12.5% | 343/187 |
| D | 5-3-33 | P5338 | Kenneth W. Brewer | BB Land, LLC | 12.5% | 343/163 |
| D | 5-3-33 | P5338 | Sherry Lucas | BB Land, LLC | 12.5% | 343/650 |
| D | 5-3-33 | P5338 | Jimmy D. Williamson POA Robert E. Davis | BB Land, LLC | 12.5% | 343/647 |
| D | 5-3-33 | P5338 | Ron D. McFadden | BB Land, LLC | 12.5% | 343/232 |
| D | 5-3-33 | P5338 | Shirley Chadock | BB Land, LLC | 12.5% | 343/226 |
| D | 5-3-33 | P5338 | Victoria Davis | BB Land, LLC | 12.5% | 343/653 |
| E | 05-05-14 | P4124 | Dale Russell Higgins | BB Land, LLC | 12.5% | 316/227 |
| F | 05-03-33 | P5339 | William Martin Rea, Jr. | BB Land, LLC | 12.5% | 343/143 |
| F | 05-03-33 | P5339 | Jerome M. and Janet L. Rea | BB Land, LLC | 12.5% | 343/140 |
| G | 05-05-78 | P5342 | Dale Higgins | BB Land, LLC | 12.5% | 316/227 |
| н | 04-04-31 | P4072 | Jay Summers and Clara Summers | BB Land, LLC | 12.5% | 308/291 |

RECEIVED
Office of Oil and Gas

MAY 27 2021

WV Department of Environmental Protection

| | 04-07-12 | P4079 | Denver Davis and Carrol Davis | Blackrock Enterprises, LLC BB Land, LLC | 12.5% Assignment | 311/657 311/658 |
|-----|----------|-------|---|--|---|--|
| | 05-05-31 | P4125 | The W.J. Elliot Co., INC | H&T Energy Development, Inc. Rockford Energy, LLC David Bowyer BB Land, LLC | 12.5% Assignment 1/2 Assignment | 190/88 306/5 309/202 313/498 |
| j | 05-05-31 | P4125 | Carolyn M. Powers | H&T Energy Development, Inc. Rockford Energy, LLC David Bowyer BB Land, LLC | 12.5% Assignment 1/2 Assignment | 188/554 306/5 309/202 313/498 |
| j | 05-05-31 | P4125 | James O. Elliott | H&T Energy Development, Inc. Rockford Energy, LLC David Bowyer BB Land, LLC | Assignment 1/2 Assignment Assignment | 188/554 306/5 309/202 313/498 |
| J | 05-05-31 | P4125 | Linda H. Lough | H&T Energy Development, Inc. Rockford Energy, LLC David Bowyer BB Land, LLC | Assignment 1/2 Assignment Assignment | 189/498 306/5 309/202 313/498 |
| J | 05-05-31 | P4125 | Fannie S. Higgins | H&T Energy Development, Inc. Rockford Energy, LLC David Bowyer BB Land, LLC | Assignment 1/2 Assignment Assignment | 188/554 306/5 309/202 313/498 |
| j | 05-05-31 | P4125 | Craig Barton Higgins | H&T Energy Development, Inc. Rockford Energy, LLC David Bowyer BB Land, LLC | Assignment 1/2 Assignment Assignment | 188/554 306/5 309/202 313/498 |
|) - | 05-05-31 | P4125 | Jeanette Sues aka Jeanette McKinley aka Janette Cincurak | H&T Energy Development, Inc. Rockford Energy, LLC David Bowyer BB Land, LLC | 12.5% Assignment 1/2 Assignment | 188/554 306/5 309/202 313/498 |
| K | 04-07-13 | P4079 | Denver Davis and Carrol Davis | Blackrock Enterprises, LLC BB Land, LLC | 12.5% Assignment | 311/657 311/658 |

RECEIVED Office of Oil and Gas

MAY 27 2021

WV Department of Environmental Protection

AFFIDAVIT FILED PURSUANT TO W.Va.CODE § 22-6-8 & 22-6A-5(a)(5)

STATE OF WEST VIRGINIA

بإد

COUNTY OF RITCHIE, to-wit:

Randy Broda, President of Jay-Bee Oil & Gas, Inc., and Randy Broda, Managing Member of Jay-Bee Production Company, being duly sworn, state as follows:

- 1. I, Randy Broda, am the President of the applicant, Jay-Bee Oil & Gas, Inc. In my capacity as President, I am qualified and authorized to certify and verify the information set forth or referenced herein on behalf of the applicant.
- 2. I, Randy Broda, am the Managing Member of BB Land, LLC, which holds the rights to extract, produce or market the oil or gas. In my capacity as Managing Member, I am qualified and authorized to certify and verify the information set forth or referenced herein on behalf of Jay-Bee Production Company.
- 3. We certify that we are authorized by the holders of the right to extract, produce or market the oil or gas, if not the applicant, to state that the applicant has the right to extract, produce or market the oil or gas pursuant to the leasing and other continuing contract information provided in the application(s) for the P8S3U well (API No(s). to be determined), on Form WW-6A1.
- 4. We certify that we are authorized by the owner of the working interest in the well to state that it shall tender to the owner of the oil or gas in place not less than one eighth of the total amount paid to or received by or allowed to the owner of the working interest at the wellhead for the oil or gas so extracted, produced or marketed before deducting the amount to be paid to or set aside for the owner of the oil or gas in place, on all such oil or gas to be extracted, produced or marketed from the well.
- 5. We certify under the penalty of law that we have personally examined and are familiar with the information contained and referenced herein and that, based on our inquiries of those individuals immediately responsible for obtaining the information, we believe that the information is true, accurate, and complete. We are aware that there are significant penalties for submitting false information, including the possibility of fine or imprisonment.

RECEIVED
Office of Oil and Gas

MAR 3 1 2021

| 1 |
|---|
| Further, affiants sayeth naught. |
| |
| Randy Broda, President of Jay-Bee Oil & Gas, Inc. |
| Taken, subscribed and sworn to before me, the undersigned Notary Public, this /2 Hay |
| of Murch, 201 by Randy Broda, President of Jay-Bee Oil & Gas, Inc., on behalf |
| of the corporation. |
| My commission expires: November 13, 2021. |
| Meintelley a. Swiger NOTARY PUBLIC |
| Randy Broda, Managing Member of BB Land, LLC OFFICIAL SEAL NOTARY PUBLIC, STATE OF WEST VIRGINIA Kimberley A. Swiger 1510 Miletus Road Selem, WV 28426 My Commission Expires November 13, 2021 |
| Taken, subscribed and sworn to before me, the undersigned Notary Public, this / Hay of Murch, 2021 by Randy Broda, Managing Member of BB Land, LLC, on |
| behalf of the company. |
| My commission expires: November 13, 2021. |
| Mintelled Surger |
| NOTARY PUBLIC |
| OFFICIAL SEAL NOTARY PUBLIC, STATE OF WEST VIRGINIA Kimberley A. Swiger 1510 Miletus Road Salem, WV 26426 My Commission Expires November 13, 2021 |
| RECEIVED |

Office of Oil and Gas

MAR 3 1 2021



March 26, 2021

Permitting Office Office of Oil and Gas WV Department of Environmental Protection 601 57th Street SE Charleston, WV 25304

Re: P8N2U Well

To Whom It May Concern:

As you know we have applied for a well permit for P8N2U in Pleasants County, West Virginia. This pad is located on what we call the P5109 tract. County Route 28 run north of this tract and our proposed well leg runs under this roadway.

You have requested that we review the courthouse records to determine if the Department of Highways has any right to the minerals underneath this section of roadway. Our outside counsel has reviewed documents in the Pleasants County Courthouse and could find no agreement that conveys mineral interests to the Department of Highways. Therefore, Jay-Bee believes it has obtained leases from all mineral interest holders necessary to proceed with drilling on this tract after the permit is issued.

Should you have any questions, please feel free to contact me.

Sincerely,

Kim Swiger

Permitting Agent

RECEIVED
Office of Office Res

MAR 3 1 2021

WV Department a.
Environmental Projection

WW-6AC (1/12)

STATE OF WEST VIRGINIA DEPARTMENT OF ENVIRONMENTAL PROTECTION, OFFICE OF OIL AND GAS NOTICE CERTIFICATION

API No. 47- 073

| Date of Notic | e Certification: 03/11/2021 | API No. 47- 073 - | | | |
|--|--|---|--|---|--|
| | | Operator's Well No. P8S3U Well Pad Name: P8 | | | |
| | | | | | |
| Notice has b | oeen given: | | | | |
| | | 22-6A, the Operator has provided the re- | equired parties v | vith the Notice Forms listed | |
| | tract of land as follows: | 7 0.00 | | | |
| State: | West Virginia | UTM NAD 83 Easting: | | | |
| County: | Pleasants | Northing: | Federal Pidge Pr | and | |
| District: | McKim | Public Road Access: | Federal Ridge Ro BB Land, LLC | Jau | |
| Quadrangle: | Bens Run 7.5' | Generally used farm name: | BB Land, LLC | | |
| Watershed: | Middle Island Creek | | | | |
| it has provide information re of giving the requirements Virginia Code | ed the owners of the surface describ equired by subsections (b) and (c), see surface owner notice of entry to sur of subsection (b), section sixteen of | nall contain the following information: (led in subdivisions (1), (2) and (4), sub- ction sixteen of this article; (ii) that the r rvey pursuant to subsection (a), section this article were waived in writing by ender proof of and certify to the secretar t. | psection (b), section (b), section (b), section (b), section (c), sect | ction ten of this article, the deemed satisfied as a resul- cle six-a; or (iii) the notice wner; and Pursuant to Wes | |
| that the Ope | West Virginia Code § 22-6A, the Operator has properly served the required ECK ALL THAT APPLY | erator has attached proof to this Notice d parties with the following: | Certification | OOG OFFICE USE ONLY | |
| ☐ 1. NOT | TICE OF SEISMIC ACTIVITY or | ■ NOTICE NOT REQUIRED BECA SEISMIC ACTIVITY WAS CONDUC | | □ RECEIVED/ NOT REQUIRED | |
| ■ 2. NO | TICE OF ENTRY FOR PLAT SURV | EY or D NO PLAT SURVEY WAS O | CONDUCTED | □ RECEIVED | |
| ☐ 3. NO | TICE OF INTENT TO DRILL or | NOTICE NOT REQUIRED BECANOTICE OF ENTRY FOR PLAT SUF WAS CONDUCTED or | | ☐ RECEIVED/ NOT REQUIRED | |
| | | WRITTEN WAIVER BY SURFA (PLEASE ATTACH) | ACE OWNER | | |
| ■ 4. NO | TICE OF PLANNED OPERATION | RECEIVE Office of Oil an | | RECEIVED | |
| ■ 5. PUE | BLIC NOTICE | MAR 3 1 2 | 2021 | ☐ RECEIVED | |
| ■ 6. NO | TICE OF APPLICATION | WV Departme Environmental Pr | | ☐ RECEIVED | |

Required Attachments:

The Operator shall attach to this Notice Certification Form all Notice Forms and Certifications of Notice that have been provided to the required parties and/or any associated written waivers. For the Public Notice, the operator shall attach a copy of the Class II Legal Advertisement with publication date verification or the associated Affidavit of Publication. The attached Notice Forms and Certifications of Notice shall serve as proof that the required parties have been noticed as required under West Virginia Code § 22-6A. Pursuant to West Virginia Code § 22-6A-11(b), the Certification of Notice to the person may be made by affidavit of personal service, the return receipt card or other postal receipt for certified mailing.

Certification of Notice is hereby given:

THEREFORE, I Kim Swiger , have read and understand the notice requirements within West Virginia Code § 22-6A. I certify that as required under West Virginia Code § 22-6A, I have served the attached copies of the Notice Forms, identified above, to the required parties through personal service, by registered mail or by any method of delivery that requires a receipt or signature confirmation. I certify under penalty of law that I have personally examined and am familiar with the information submitted in this Notice Certification and all attachments, and that based on my inquiry of those individuals immediately responsible for obtaining the information, I believe that the information is true, accurate and complete. I am aware that there are significant penalties for submitting false information, including the possibility of fine and imprisonment.

Well Operator: Jay-Bee Oil & Gas, Inc.

Address:

3570 Shields Hill Road

By: Its:

Kim Swiger Permitting Agent

Facsimile:

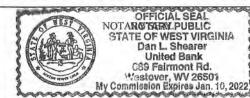
Cairo, WV 26337 304-628-3119

Telephone:

304-628-3111

Email:

kswiger@jaybeeoil.com



Subscribed and sworn before me this 12 day of March 2021.

Notary Public

My Commission Expires 61

Oil and Gas Privacy Notice:

The Office of Oil and Gas processes your personal information, such as name, address and telephone number, as part of our regulatory duties. Your personal information may be disclosed to other State agencies or third parties in the normal course of business or as needed to comply with statutory or regulatory requirements, including Freedom of Information Act requests. Our office will appropriately secure your personal information. If you have any questions about our use or your personal information, please contact DEP's Chief Privacy Officer at depprivacyofficer@wv.gov.

> RECEIVED Office of Oil and Gas

MAR 3 1 2021

WV Department of Environmental Protection

| W _w ₩-6A |
|---------------------|
| (9-13) |

| API NO. 47073 | |
|-------------------|-------|
| OPERATOR WELL NO. | P8S3U |
| Well Pad Name: P8 | |

STATE OF WEST VIRGINIA DEPARTMENT OF ENVIRONMENTAL PROTECTION, OFFICE OF OIL AND GAS NOTICE OF APPLICATION

| Notice Time Requirement: 1 | iotice snaii be provide | ed no later tha | in the thing date of permit application. | |
|--|--|---|--|--|
| Date of Notice: 3/11/2021 Date of: | rte Permit Applicati | ion Filed: 3/18 | /2021 | |
| PERMIT FOR ANY WELL WORK | | | PROVAL FOR THE AN IMPOUNDMENT OR PIT | |
| Delivery method pursuant t | o West Virginia Cod | de § 22-6A-10 | (b) | |
| PERSONAL SERVICE | REGISTERED MAIL | | OD OF DELIVERY THAT REQUIRES A PT OR SIGNATURE CONFIRMATION | |
| registered mail or by any methosediment control plan required the surface of the tract on whice oil and gas leasehold being devidescribed in the erosion and se operator or lessee, in the event more coal seams; (4) The owner well work, if the surface tract is impoundment or pit as described have a water well, spring or was provide water for consumption proposed well work activity is subsection (b) of this section herecords of the sheriff required to provision of this article to the Code R. § 35-8-5.7.a requires, | by section seven of the head of delivery that requests section seven of the head of the head of the well is or is proposed diment control plan sut the tract of land on where of record of the sure of the section of the sure of the section of the head of the section of the head of the section of the ter supply source local by humans or domest to take place. (c)(1) If old interests in the land to be maintained pursue contrary, notice to a lie, in part, that the operation | uires a receipt of its article, and to bosed to be located well work, it is included the well pursuablished the well purface tract or tracement, construits article; (5) A steed within one ice animals; and more than three ds, the application to section on holder is not tor shall also p | t as required by this article shall deliver, by person or signature confirmation, copies of the application the well plat to each of the following persons: (1) ated; (2) The owners of record of the surface tract if the surface tract is to be used for roads or other later to subsection (c), section seven of this article; proposed to be drilled is located [sic] is known to be acts overlying the oil and gas leasehold being deveruction, enlargement, alteration, repair, removal or Any surface owner or water purveyor who is known thousand five hundred feet of the center of the well (6) The operator of any natural gas storage field be tenants in common or other co-owners of interest may serve the documents required upon the personation of the well (a) the confidence on the control of this code. (2) notice to a landowner, unless the lien holder is the rovide the Well Site Safety Plan ("WSSP") to the as provided in section 15 of this rule. | n, the erosion and The owners of record of or tracts overlying the and disturbance as (3) The coal owner, we underlain by one or eloped by the proposed r abandonment of any rn to the applicant to ell pad which is used to within which the sts described in son described in the c) Notwithstanding any e landowner. W. Va. |
| ☑ Application Notice ☑ W | SSP Notice E&S | S Plan Notice | ☑ Well Plat Notice is hereby provided to: | |
| ☑ SURFACE OWNER(s) | | | ☐ COAL OWNER OR LESSEE | |
| Name: SEE ATTACHED LIST | | | Name: | |
| Address: | | - | Address: | |
| Name: | | • | □ COAL OPERATOR | |
| | | • | Name: | |
| EGIDEACE ONDER() /P | 1 1/ 0/1 5: | | Address: | |
| SURFACE OWNER(s) (RONAME: SEE ATTACHED LIST | oad and/or Other Dist | turbance) | E CLIDE A CE ONDIED OF WATER WELL | |
| Address: | | | SURFACE OWNER OF WATER WELL | |
| | | | AND/OR WATER PURVEYOR(s) Name: SEE ATTACHED LIST | |
| Name: | | | | |
| Address: | | | Address: | |
| | | | OPERATOR OF ANY NATURAL GAS ST | ΓORAGE FIELD |
| SURFACE OWNER(s) (Im | | | Name: | |
| Name: | | | Name: Address: | RECEIVED |
| Address: | | | | Unice of Oil and Gas |
| | | | *Please attach additional forms if necessary | MAR 3 1 2021 |

| API NO. 47- 073 - | |
|-------------------|-------|
| OPERATOR WELL NO. | P8S3U |
| Well Pad Name: P8 | |

Notice is hereby given:

Pursuant to West Virginia Code § 22-6A-10(b), notice is hereby given that the undersigned well operator has applied for a permit for well work or for a certificate of approval for the construction of an impoundment or pit.

This Notice Shall Include:

Pursuant to W. Va. Code § 22-6A-10(b), this notice shall include: (1) copies of the application; (2) the erosion and sediment control plan required by section seven of this article; and (3) the well plat.

Pursuant to W. Va. Code § 22-6A-10(f), this notice shall include: (1) a statement of the time limits for filing written comments; (2) who may file written comments; (3) the name and address of the secretary for the purpose of filing the comments and obtaining additional information; and (4) a statement that the persons may request, at the time of submitting written comments, notice of the permit decision and a list of persons qualified to test water.

Pursuant to W. Va. Code R. § 35-8-5.7.a, the operator shall provide the Well Site Safety Plan to the surface owner and any water purveyor or surface owner subject to notice and water testing as provided in section 15 of this rule.

Pursuant to W. Va. Code R. § 35-8-15.2.c, this notice shall: (1) contain a statement of the surface owner's and water purveyor's right to request sampling and analysis; (2) advise the surface owner and water purveyor of the rebuttable presumption for contamination or deprivation of a fresh water source or supply; advise the surface owner and water purveyor that refusal to allow the operator to conduct a pre-drilling water well test constitutes a method to rebut the presumption of liability; (3) advise the surface owner and water purveyor of his or her independent right to sample and analyze any water supply at his or her own expense; advise the surface owner and water purveyor whether or not the operator will utilize an independent laboratory to analyze any sample; and (4) advise the surface owner and or water purveyor that he or she can obtain from the Chief a list of water testing laboratories in the subject area capable of and qualified to test water supplies in accordance with standard acceptable methods.

Additional information related to horizontal drilling may be obtained from the Secretary, at the WV Department of Environmental Protection headquarters, located at 601 57th Street, SE, Charleston, WV 25304 (304-926-0450) or by visiting www.dep.wv.gov/oil-and-gas/pages/default.aspx.

Well Location Restrictions

Pursuant to W. Va. Code § 22-6A-12, Wells may not be drilled within two hundred fifty feet measured horizontally from any existing water well or developed spring used for human or domestic animal consumption. The center of well pads may not be located within six hundred twenty-five feet of an occupied dwelling structure, or a building two thousand five hundred square feet or larger used to house or shelter dairy cattle or poultry husbandry. This limitation is applicable to those wells, developed springs, dwellings or agricultural buildings that existed on the date a notice to the surface owner of planned entry for surveying or staking as provided in section ten of this article or a notice of intent to drill a horizontal well as provided in subsection (b), section sixteen of this article was provided, whichever occurs first, and to any dwelling under construction prior to that date. This limitation may be waived by written consent of the surface owner transmitted to the department and recorded in the real property records maintained by the clerk of the county commission for the county in which such property is located. Furthermore, the well operator may be granted a variance by the secretary from these distance restrictions upon submission of a plan which identifies the sufficient measures, facilities or practices to be employed during well site construction, drilling and operations. The variance, if granted, shall include terms and conditions the department requires to ensure the safety and protection of affected persons and property. The terms and conditions may include insurance, bonding and indemnification, as well as technical requirements. (b) No well pad may be prepared or well drilled within one hundred feet measured horizontally from any perennial stream, natural or artificial lake, pond or reservoir, or a wetland, or within three hundred feet of a naturally reproducing trout stream. No well pad may be located within one thousand feet of a surface or ground water intake of a public water supply. The distance from the public water supply as identified by the department shall be measured as follows: (1) For a surface water intake on a lake or reservoir, the distance shall be measured from the boundary of the lake or reservoir. (2) For a surface water intake on a flowing stream, the distance shall be measured from a semicircular radius extending upstream of the surface water intake. (3) For a groundwater source, the distance shall be measured from the wellhead or spring. The department may, in its discretion, waive these distance restrictions upon submission of a plan identifying sufficient measures, facilities or practices to be employed during well site construction, drilling and operations to protect the waters of the state. A waiver, if granted, shall impose any permit conditions as the secretary considers necessary. (c) Notwithstanding the foregoing provisions of this section, nothing contained in this section prevents an operator from conducting the activities permitted or authorized by a Clean Water Act Section 404 permit or other approval from the United States Army Corps of Engineers within any waters of the state or within the restricted areas referenced in this section. (d) The well location restrictions set forth in this section shall not apply to any well on a multiple well pad if at least one of the wells was permitted prior to the effective date of this article. (e) The secretary shall, by December 31, 2012 perport to the Legislature on the noise, light, dust and volatile organic compounds generated by the drilling of horizontal wells as they relate to the well location restrictions regarding occupied dwelling structures pursuant to this section. Upon a finding, if any, by the secretary that the well location restrictions regarding occupied dwelling structures are inadequate or otherwise require alteration to address the ttems

05/28/2021

| WW-6A | |
|--------|--|
| (8-13) | |

API NO. 47- 073 OPERATOR WELL NO. P8S3U
Well Pad Name: P8

examined in the study required by this subsection, the secretary shall have the authority to propose for promulgation legislative rules establishing guidelines and procedures regarding reasonable levels of noise, light, dust and volatile organic compounds relating to drilling horizontal wells, including reasonable means of mitigating such factors, if necessary.

Water Well Testing:

Pursuant to West Virginia Code § 22-6A-10(d), notification shall be made, with respect to surface landowners identified in subsection (b) or water purveyors identified in subdivision (5), subsection (b) of this section, of the opportunity for testing their water well. The operator shall provide an analysis to such surface landowner or water purveyor at their request.

Water Testing Laboratories:

Pursuant to West Virginia Code § 22-6A-10(i), persons entitled to notice pursuant to subsection (b) of this section may contact the department to ascertain the names and locations of water testing laboratories in the subject area capable and qualified to test water supplies in accordance with standard accepted methods. In compiling that list of names the department shall consult with the state Bureau for Public Health and local health departments. A surface owner and water purveyor has an independent right to sample and analyze any water supply at his or her own expense. The laboratory utilized by the operator shall be approved by the agency as being certified and capable of performing sample analyses in accordance with this section.

Rebuttable Presumption for Contamination or Deprivation of a Fresh Water Source or Supply:

W. Va. Code § 22-6A-18 requires that (b) unless rebutted by one of the defenses established in subsection (c) of this section, in any action for contamination or deprivation of a fresh water source or supply within one thousand five hundred feet of the center of the well pad for horizontal well, there is a rebuttable presumption that the drilling and the oil or gas well or either was the proximate cause of the contamination or deprivation of the fresh water source or supply. (c) In order to rebut the presumption of liability established in subsection (b) of this section, the operator must prove by a preponderance of the evidence one of the following defenses: (1) The pollution existed prior to the drilling or alteration activity as determined by a predrilling or prealteration water well test. (2) The landowner or water purveyor refused to allow the operator access to the property to conduct a predrilling or prealteration water well test. (3) The water supply is not within one thousand five hundred feet of the well. (4) The pollution occurred more than six months after completion of drilling or alteration activities. (5) The pollution occurred as the result of some cause other than the drilling or alteration activity. (d) Any operator electing to preserve its defenses under subdivision (1), subsection (c) of this section shall retain the services of an independent certified laboratory to conduct the predrilling or prealteration water well test. A copy of the results of the test shall be submitted to the department and the surface owner or water purveyor in a manner prescribed by the secretary. (e) Any operator shall replace the water supply of an owner of interest in real property who obtains all or part of that owner's supply of water for domestic, agricultural, industrial or other legitimate use from an underground or surface source with a comparable water supply where the secretary determines that the water supply has been affected by contamination, diminution or interruption proximately caused by the oil or gas operation, unless waived in writing by that owner. (f) The secretary may order the operator conducting the oil or gas operation to: (1) Provide an emergency drinking water supply within twenty-four hours; (2) Provide temporary water supply within seventy-two hours; (3) Within thirty days begin activities to establish a permanent water supply or submit a proposal to the secretary outlining the measures and timetables to be used in establishing a permanent supply. The total time in providing a permanent water supply may not exceed two years. If the operator demonstrates that providing a permanent replacement water supply cannot be completed within two years, the secretary may extend the time frame on case-by-case basis; and (4) Pay all reasonable costs incurred by the real property owner in securing a water supply. (g) A person as described in subsection (b) of this section aggrieved under the provisions of subsections (b), (e) or (f) of this section may seek relief in court... (i) Notwithstanding the denial of the operator of responsibility for the damage to the real property owner's water supply or the status of any appeal on determination of liability for the damage to the real property owner's water supply, the operator may not discontinue providing the required water service until authorized to do so by the secretary or a court of competent jurisdiction.

Written Comment:

Pursuant to West Virginia Code § 22-6A-11(a), all persons described in subsection (b), section ten of this article may file written comments with the secretary as to the location or construction of the applicant's proposed well work within thirty days after the application is filed with the secretary. All persons described in West Virginia Code § 22-6A-10(b) may file written comments as to the location or construction of the applicant's proposed well work to the Secretary at:

Chief, Office of Oil and Gas
Department of Environmental Protection
601 57th St. SE
Charleston, WV 25304
(304) 926-0450

RECEIVED
Office of Oil and Gas

MAR 3 1 2021

Such persons may request, at the time of submitting written comments, notice of the permit decision and a list of persons qualified to test water. NOTE: YOU ARE NOT REQUIRED TO FILE ANY COMMENT.

WV Department of Environmental Protection

WW-6A (8-13) API NO. 47- 073 OPERATOR WELL NO. P883U
Well Pad Name: P8

Time Limits and Methods for Filing Comments.

The law requires these materials to be served on or before the date the operator files its Application. You have THIRTY (30) DAYS after the filing date to file your comments. Comments must be filed in person or received in the mail by the Chief's office by the time stated above. You may call the Chief's office to be sure of the date. Check with your postmaster to ensure adequate delivery time or to arrange special expedited handling. If you have been contacted by the well operator and you have signed a "voluntary statement of no objection" to the planned work described in these materials, then the permit may be issued at any time.

Pursuant to West Virginia Code § 22-6A-11(c)(2), Any objections of the affected coal operators and coal seam owners and lessees shall be addressed through the processes and procedures that exist under sections fifteen, seventeen and forty, article six of this chapter, as applicable and as incorporated into this article by section five of this article. The written comments filed by the parties entitled to notice under subdivisions (1), (2), (4), (5) and (6), subsection (b), section ten of this article shall be considered by the secretary in the permit issuance process, but the parties are not entitled to participate in the processes and proceedings that exist under sections fifteen, seventeen or forty, article six of this chapter, as applicable and as incorporated into this article by section five of this article.

Comment Requirements

Your comments must be in writing and include your name, address and telephone number, the well operator's name and well number and the approximate location of the proposed well site including district and county from the application. You may add other documents, such as sketches, maps or photographs to support your comments.

Disclaimer: All comments received will be placed on our web site http://www.dep.wv.gov/oil-and-gas/Horizontal-Permits/Pages/default.aspx and the applicant will automatically be forwarded an email notice that such comments have been submitted. The applicant will be expected to provide a response to comments submitted by any surface owner, water purveyor or natural gas storage operator noticed within the application.

Permit Denial or Condition

The Chief has the power to deny or condition a well work permit. Pursuant to West Virginia Code § 22-6A-8(d), the permit may not be issued or be conditioned, including conditions with respect to the location of the well and access roads prior to issuance if the director determines that:

- (1) The proposed well work will constitute a hazard to the safety of persons:
- (2) The plan for soil erosion and sediment control is not adequate or effective;
- (3) Damage would occur to publicly owned lands or resources; or
- (4) The proposed well work fails to protect fresh water sources or supplies.

A permit may also be denied under West Virginia Code § 22-6A-7(k), the secretary shall deny the issuance of a permit if the secretary determines that the applicant has committed a substantial violation of a previously issued permit for a horizontal well, including the applicable erosion and sediment control plan associated with the previously issued permit, or a substantial violation of one or more of the rules promulgated under this article, and in each instance has failed to abate or seek review of the violation within the time prescribed by the secretary pursuant to the provisions of subdivisions (1) and (2), subsection (a), section five of this article and the rules promulgated hereunder, which time may not be unreasonable.

Pursuant to West Virginia Code § 22-6A-10(g), any person entitled to submit written comments to the secretary pursuant to subsection (a), section eleven of this article, shall also be entitled to receive from the secretary a copy of the permit as issued or a copy of the order modifying or denying the permit if the person requests receipt of them as a part of the written comments submitted concerning the permit application. Such persons may request, at the time of submitting written comments, notice of the permit decision and a list of persons qualified to test water.

RECEIVED
Office of Oil and Gas

MAR 3 1 2021

WW-6A (8-13)

API NO. 47-073 OPERATOR WELL NO. P8S3U Well Pad Name: P8

Notice is hereby given by:

Well Operator: Jay-Bee Oil & Gas, Inc

Telephone: 304-628-3111

Email: kswiger@jaybeeoil.com


Address: 3570 Shields Hill Road

Cairo, WV 26337

Facsimile: 304-628-3119

Oil and Gas Privacy Notice:

The Office of Oil and Gas processes your personal information, such as name, address and telephone number, as part of our regulatory duties. Your personal information may be disclosed to other State agencies or third parties in the normal course of business or as needed to comply with statutory or regulatory requirements, including Freedom of Information Act requests. Our office will appropriately secure your personal information. If you have any questions about our use or your personal information, please contact DEP's Chief Privacy Officer at depprivacyofficer@wv.gov.



Subscribed and sworn before me this 12 day of March 2021.

Notary Public

My Commission Expires 01/10/2022

RECEIVED Office of Oil and Gas

MAR 3 1 2021

| <u>Name</u> | <u>Address</u> | <u>6A</u> | 6A3 | <u>6A5</u> |
|---------------------------------------|--|-----------|-----|------------|
| Gerald E. Burns & Janice Mae Burns | 3683 Federal Ridge Road, St. Marys, WV 26170 | χ 🗸 | Х | Х |
| Linda H. Lough | 4293 Hebron Road, St. Marys, WV 26170 | x ./ | Х | Х |
| Victoria Davis | 615 Riverside Drive, St. Marys, WV 26170 | x 🗸 | Х | Х |
| Howard Dale Smith & Karen Sue Smith | 3911 Federal Ridge Road, St. Marys, WV 26170 | x 🗸 | | |
| Robert E. Davis & Beverly J. Morrison | 3413 Federal Ridge Road, St. Marys, WV 26170 | X • | | |
| Cathy Brewer, et al. | c/o Cathy Brewer, 3593 Federal Ridge Road, St. Marys, WV 26170 | x ~ | | |
| Craig Bennett & Liane Davis Bennett | 17 Little Ridge Road, St. Marys, WV 26170 | x 🗸 | | |
| Jack L. Kimball & Barbara A. Kimball | 3912 Federal Ridge Road, St. Marys, WV 26170 | X ./ | | |
| Richard E. Davis | 3263 Federal Ridge Road, St. Marys, WV 26170 | X V | | |

WV Department of Environmental Protection

RECEIVED Office of Oil and Gas

JayBee Oil & Gas Inc. 3570 Shields Hill Rd. Cairo, WV 26337

RESIDENCES WITHIN 1500 FEET OF P8 WELL PAD

Well: P8S3U
District: McKim
County: Pleasants
State: WV

There appear to be Eight (8) residences within 1,500 feet of the center of well pad for the above referenced well location.

| Topo Spot # 1 (House/Cabin) TM 3 Par. 15 Howard Dale & Karen Sue Smith 3911 Federal Ridge Road St. Marys, WV 26170 304-684-7701 | Topo Spot # 2 (House/Cabin) TM 3 Par. 15 Howard Dale & Karen Sue Smith 3911 Federal Ridge Road St. Marys, WV 26170 | Topo Spot # 3 (House/Cabin) TM 3 Par. 30.4 Robert E. Davis & Beverly J. Morrison % Robert E. Davis 3413 Federal Ridge Rd. |
|--|---|--|
| Topo Spot # 4 (House/Cabin) TM 3 Par. 16 Gerald E. & Janice Mae Burns 3683 Federal Ridge Road St. Marys, WV 26170 304-684-2685 | Topo Spot # 5 (House/Cabin) TM 3 Par. 40 Cathy Brewer, etal % Cathy Brewer 3593 Federal Ridge Road St. Marys, WV 26170 408-674-0599 | St. Marys, WV 26170 Topo Spot # 6 (House/Cabin) TM 3 Par. 40 Cathy Brewer, etal % Cathy Brewer 3593 Federal Ridge Road St. Marys, WV 26170 408-674-0599 |
| Topo Spot # 7 (House/Cabin) TM 3 Par. 30.1 Victoria Davis 615 Riverside Drive St. Marys, WV 26170 304-684-3228 | Topo Spot # 8 (House/Cabin) TM 3 Par. 18.1 Craig & Liane Davis Bennett 17 Little Ridge Road St. Marys, WV 26170 304-684-9272 | RECE |
| | | Office |

RECEIVED
Office of Oil and Gas

MAR 3 1 2021

JayBee Oil & Gas Inc. 3570 Shields Hill Rd. Cairo, WV 26337

RESIDENCES WITHIN 1 MILE OF P8 WELL PAD

Well: P8S3U District: McKim County: Pleasants State: WV

There appears to be Thirty-Nine (39) residences within 1 mile (5,280 feet) of the center of well pad for the above referenced well location.

| Dad for the above referenced Topo Spot # 1 (House/Cabin) TM 3 Par. 15 Howard Dale & Karen Sue Smith 3911 Federal Ridge Road St. Marys, WV 26170 304-684-7701 | Topo Spot # 2 (House/Cabin) TM 3 Par. 15 Howard Dale & Karen Sue Smith 3911 Federal Ridge Road St. Marys, WV 26170 304-684-7701 | Topo Spot # 3 (House/Cabin) TM 3 Par. 30.4 Robert E. Davis & Beverly J. Morrisor % Robert E. Davis 3413 Federal Ridge Rd. St. Marys, WV 26170 |
|---|--|--|
| Topo Spot # 4 (House/Cabin) TM 3 Par. 16 Gerald E. & Janice Mae Burns 3683 Federal Ridge Road St. Marys, WV 26170 304-684-2685 Topo Spot # 7 (House/Cabin) TM 3 Par. 30.1 Victoria Davis 615 Riverside Drive St. Marys, WV 26170 | Topo Spot # 5 (House/Cabin) TM 3 Par. 40 Cathy Brewer, etal % Cathy Brewer 3593 Federal Ridge Road St. Marys, WV 26170 408-674-0599 Topo Spot # 8 (House/Cabin) TM 3 Par. 18.1 Craig & Liane Davis Bennett 17 Little Ridge Road | Topo Spot # 6 (House/Cabin) TM 3 Par. 40 Cathy Brewer, etal % Cathy Brewer 3593 Federal Ridge Road St. Marys, WV 26170 408-674-0599 Topo Spot # 9 (House/Cabin) TM 3 Par. 15.1 Jack L. & Barbara A. Kimball 3912 Federal Ridge Road |
| Topo Spot # 10 (House/Cabin) TM 3 Par. 30.3 Richard E. Davis 263 Federal Ridge Road st. Marys, WV 26170 04-684-7414 | St. Marys, WV 26170 304-684-9272 Topo Spot # 11 (House/Cabin) TM 3 Par. 30.2 William Chad Davis 3245 Federal Ridge Road St. Marys, WV 26170 304-684-9968 | St. Marys, WV 26170 304-684-2674 Topo Spot # 12 (House/Cabin) TM 3 Par. 20 Raymond P. & Angela K. Shaffer 3248 Federal Ridge Road St. Marys, WV 26170 304-482-4201 |

JayBee Oil & Gas Inc. 3570 Shields Hill Rd. Cairo, WV 26337

RESIDENCES WITHIN 2,000 FEET OF P8 WELL PAD

Well: P8S3U
District: McKim
County: Pleasants
State: WV

(House/Cabin)

TM 3 Par. 30.3 Richard E. Davis

3263 Federal Ridge Road St. Marys, WV 26170 304-684-7414

There appears to be Ten (10) residences within 2,000 feet of the center of well pad for the above referenced well location.

| Topo Spot # 1 | Toma Smat # 2 | Topo Spot # 3 |
|-------------------------------|-------------------------------|---------------------------------------|
| | Topo Spot # 2 | |
| (House/Cabin) | (House/Cabin) | (House/Cabin) |
| TM 3 Par. 15 | TM 3 Par. 15 | TM 3 Par. 30.4 |
| Howard Dale & Karen Sue Smith | Howard Dale & Karen Sue Smith | Robert E. Davis & Beverly J. Morrison |
| 3911 Federal Ridge Road | 3911 Federal Ridge Road | % Robert E. Davis |
| St. Marys, WV 26170 | St. Marys, WV 26170 | 3413 Federal Ridge Rd. |
| 304-684-7701 | 304-684-7701 | St. Marys, WV 26170 |
| | | |
| Topo Spot # 4 | Topo Spot # 5 | Topo Spot # 6 |
| (House/Cabin) | (House/Cabin) | (House/Cabin) |
| TM 3 Par. 16 | TM 3 Par. 40 | TM 3 Par. 40 |
| Gerald E. & Janice Mae Burns | Cathy Brewer, etal | Cathy Brewer, etal |
| 3683 Federal Ridge Road | % Cathy Brewer | % Cathy Brewer |
| St. Marys, WV 26170 | 3593 Federal Ridge Road | 3593 Federal Ridge Road |
| 304-684-2685 | St. Marys, WV 26170 | St. Marys, WV 26170 |
| | 408-674-0599 | 408-674-0599 |
| Topo Spot # 7 | Topo Spot # 8 | Topo Spot # 9 |
| (House/Cabin) | (House/Cabin) | (House/Cabin) |
| TM 3 Par. 30.1 | TM 3 Par. 18.1 | TM 3 Par. 15.1 |
| Victoria Davis | Craig & Liane Davis Bennett | Jack L. & Barbara A. Kimball |
| 615 Riverside Drive | 17 Little Ridge Road | 3912 Federal Ridge Road |
| St. Marys, WV 26170 | St. Marys, WV 26170 | St. Marys, WV 26170 |
| 304-684-3228 | 304-684-9272 | 304-684-2674 |
| 301 001-3220 | 307-004-72/2 | JU4-004-20/4 |
| Topo Spot # 10 | | |
| Topo opot " To | | |

RECEIVED
Office of Oil and Gas

MAR 3 1 2021

| Topo Spot # 13 | Topo Spot # 14 | | |
|--------------------------------------|-------------------------------|--------------------------------|-------------------|
| (House/Cabin) | (House/Cabin) | Topo Spot # 15 | |
| TM 3 Par. 19 | TM 3 Par. 18 | (House/Cabin) | |
| J. Leslie-Dayle Whitehead, etal | Wada C & Tank | TM 3 Par. 3 | į. |
| 70 J. Leslie-Dayle Whitehead | Wade C. & Jordan A. Poling | Alice L. Hubbard | 1 |
| 436 Bartlett Drive | 257 Little Ridge Rd. | 709 2nd St. | Ì |
| Chesapeake, VA 23322 | St. Marys, WV 26170 | | - 1 |
| 703-338-3066 | 304-299-0751 | St. Marys, WV 26170 | |
| . 00 0000 | | 304-299-5342 | |
| Topo Spot # 16 | Topo Spot # 17 | | |
| (House/Cabin) | (House/Cath) | Topo Spot # 18 | |
| TM 3 Par. 3.1 | (House/Cabin) TM 3 Par. 22 | (House/Cabin) | 1 |
| Brandon G. & Gabrielle I. Cunningham | IWI 3 Par. 22 | TM 3 Par. 20.2 | i |
| 254 Little Ridge Rd. | Christina M. McFall | Marsha J. & Oran Butler | |
| St. Marys, WV 26170 | 3090 Federal Ridge Rd. | P.O. Box 339 | |
| 304-299-3079 | St. Marys, WV 26170 | | 1 |
| 201 2019 | 304-299-5390 | St. Marys, WV 26170 | 1 |
| | | No Phone | |
| Topo Spot # 19 | Toro Such II 00 | | |
| (House/Cabin) | Topo Spot # 20 | Topo Spot # 21 | |
| TM 3 Par. 21 | (House/Cabin) | (House/Cabin) | |
| Michael K. & Randy G. Fetty | TM 3 Par. 2 | TM 4 Par. 1 | 1 |
| 5412 Cow Creek Road | Mt. Pleasant Church Trustees | | 1 |
| St. Marys, WV 26170-4919 | CO Rita R. Higgins | John P. & Brenda J. Riggs | |
| 304-665-2273 | 2130 Federal Ridge Road | P.O. Box 551 | |
| 304-003-2273 | St. Marys, WV 26170 | St. Marys, WV 26170 | |
| | 304-684-7594 | 304-684-9563 | 1 |
| Topo Spot # 22 | | | |
| (House/Cabin) | Topo Spot # 23 | Tono C III C. | |
| TM 3 Par. 33 | (House/Cabin) | Topo Spot # 24 | |
| James M. Lucas Sr., etal | TM 5 Par. 8 | (House/Cabin) | 1 |
| c/o Tessy Carr | Dennis B. Davis | TM 5 Par. 27.1 | 1 |
| 738 Walnut Hill Road | 5855 Hebron Road | Darrick J. Felter | İ |
| | St. Marys, WV 26170 | 5890 Hebron Rd. | |
| | 304-684-9925 | St. Mary's, WV 26170 | |
| No Phone # Found | 304-084-9923 | 304-481-8758 | |
| Topo Spot # 25 | | | |
| House/Cabin) | Topo Spot # 26 | Topo Spot # 27 | |
| TM 5 Par. 27.2 | (House/Cabin) | (House/Cabin) | |
| ohn L. & Shirley Mae Poline | TM 5 Par. 25 | TM 5 Par. 27 | |
| 000 Hehmn Dd | Ruby J. Davis | | |
| L Maru's WW 26170 | O. Box 235 | Eric Dean Bills | 1 |
| 04-532-1602 | St. Marys, WV 26170 | 5858 Hebron Rd. | |
| 3 | 04-684-3761 | St. Mary's, WV 26170 | l |
| | | 304-210-0700 | 1 |
| opo Spot # 28 | One S- 4 # 00 | | |
| | opo Spot # 29 | Topo Spot # 30 | |
| | louse/Cabin) | (House/Cabin) | 1 |
| aron D. Swiger | M 5 Par. 24 | TM 5 Dec 2: | 1 |
| 75 Hehma De | aron D. Swiger | TM 5 Par. 21 | 1 |
| Mary's WV 26170 | 75 Hebron Dr. | Sue & William B. Whitlatch Jr. | |
| 4-838-3626 St | Mary's, WV 26170 | P.O. Box 206 | 1 |
| 30 | 4-838-3626 | St. Mary's WV 26170 | |
| | | 304-684-2278 | RECEIVED |
| | | 1 | Office of Oil and |
| | | 1 | THE IN CHI SHA. |

MAR 3 1 2021

| Topo Spot # 31 (House/Cabin) TM 5 Par. 20.1 Steven Franklin Rea 5487 Hebron Dr. St. Mary's, WV 26170 304-468-3848 | Topo Spot # 32 (House/Cabin) TM 5 Par. 7.1 Ronald R. Higgins P.O. Box 354 St. Mary's WV 26170 304-684-7741 | Topo Spot # 33 (House/Cabin) TM 3 Par. 38 Timothy E. & Cheryl Myers 4661 Hebron Dr. St. Mary's, WV 26170 304-684-5654 |
|---|--|--|
| Topo Spot # 34 (House/Cabin) TM 3 Par. 28.1 Fannie Sue Higgins 1809 N. Pleasants Hwy. St. Mary's, WV 26170 614-778-9645 | Topo Spot # 35 (House/Cabin) TM 3 Par. 26 Douglas J. & Kimberly D. Little 4186 Hebron Dr. St. Mary's, WV 26170 304-684-2209 | Topo Spot # 36 (House/Cabin) TM 3 Par. 13 Scott A. Byers 1851 Sugar Valley Rd. Ben Runs, WV 26146 304-893-1554 |
| Topo Spot # 37 (House/Cabin) TM 3 Par. 14 Scott A. Byers 1851 Sugar Valley Rd. Ben Runs, WV 26146 104-893-1554 | Topo Spot # 38 (House/Cabin) TM 3 Par. 12 Homer A. & Esther J. Ruckle 4049 Federal Ridge Rd. St. Mary's, WV 26170 304-684-3016 | Topo Spot # 39 (House/Cabin) TM 3 Par. 12.1 Joshua M. & Patrisha D. Wince 4223 Federal Ridge Rd. St. Mary's, WV 26170 304-210-1068 |

RECEIVED
Office of Oil and Gas

MAR 3 1 2021

JayBee Oil & Gas Inc. 3570 Shields Hill Rd. Cairo, WV 26337

RESIDENCES WITHIN 1500 FEET OF P8 WELL PAD

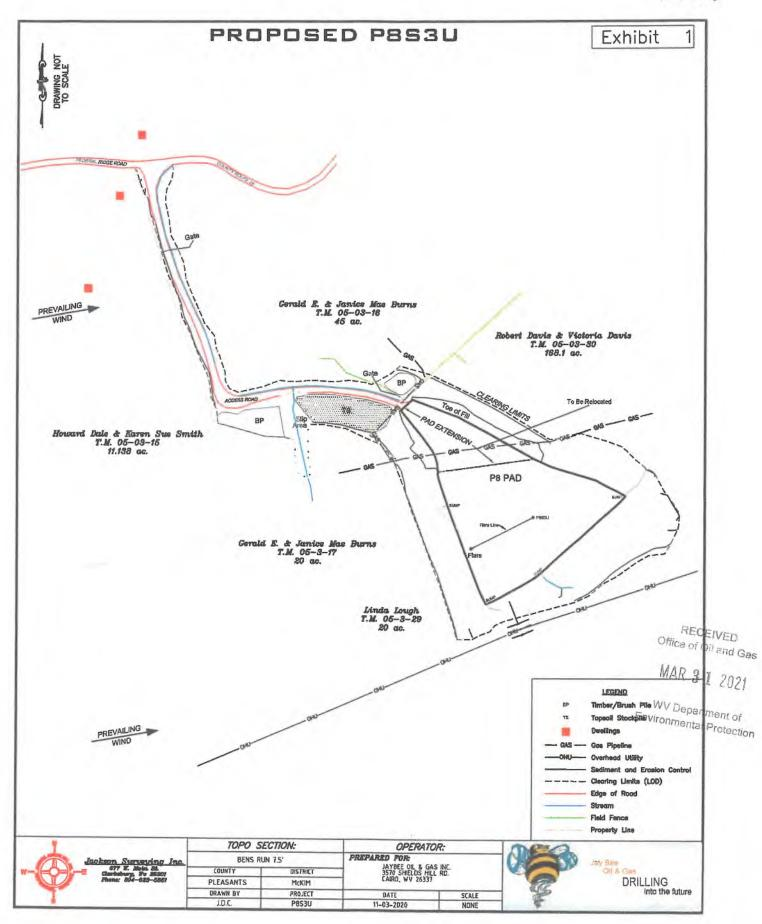
Well: P8S3U
District: McKim
County: Pleasants
State: WV

There appear to be Eight (8) residences within 1,500 feet of the center of well pad for the above referenced well location.

| Topo Spot # 2 (House/Cabin) TM 3 Par. 15 Howard Dale & Karen Sue Smith 3911 Federal Ridge Road St. Marys, WV 26170 304-684-7701 | Topo Spot # 3 (House/Cabin) TM 3 Par. 30.4 Robert E. Davis & Beverly J. Morrison % Robert E. Davis 3413 Federal Ridge Rd. St. Marys, WV 26170 |
|---|---|
| Topo Spot # 5 (House/Cabin) TM 3 Par. 40 Cathy Brewer, etal % Cathy Brewer 3593 Federal Ridge Road St. Marys, WV 26170 408-674-0599 | Topo Spot # 6 (House/Cabin) TM 3 Par. 40 Cathy Brewer, etal % Cathy Brewer 3593 Federal Ridge Road St. Marys, WV 26170 408-674-0599 |
| Topo Spot # 8 (House/Cabin) TM 3 Par. 18.1 Craig & Liane Davis Bennett 17 Little Ridge Road St. Marys, WV 26170 304-684-9272 | |
| | TM 3 Par. 15 Howard Dale & Karen Sue Smith 3911 Federal Ridge Road St. Marys, WV 26170 304-684-7701 Topo Spot # 5 (House/Cabin) TM 3 Par. 40 Cathy Brewer, etal % Cathy Brewer 3593 Federal Ridge Road St. Marys, WV 26170 408-674-0599 Topo Spot # 8 (House/Cabin) TM 3 Par. 18.1 Craig & Liane Davis Bennett 17 Little Ridge Road St. Marys, WV 26170 |

RECEIVED
Office of Oil and Gas

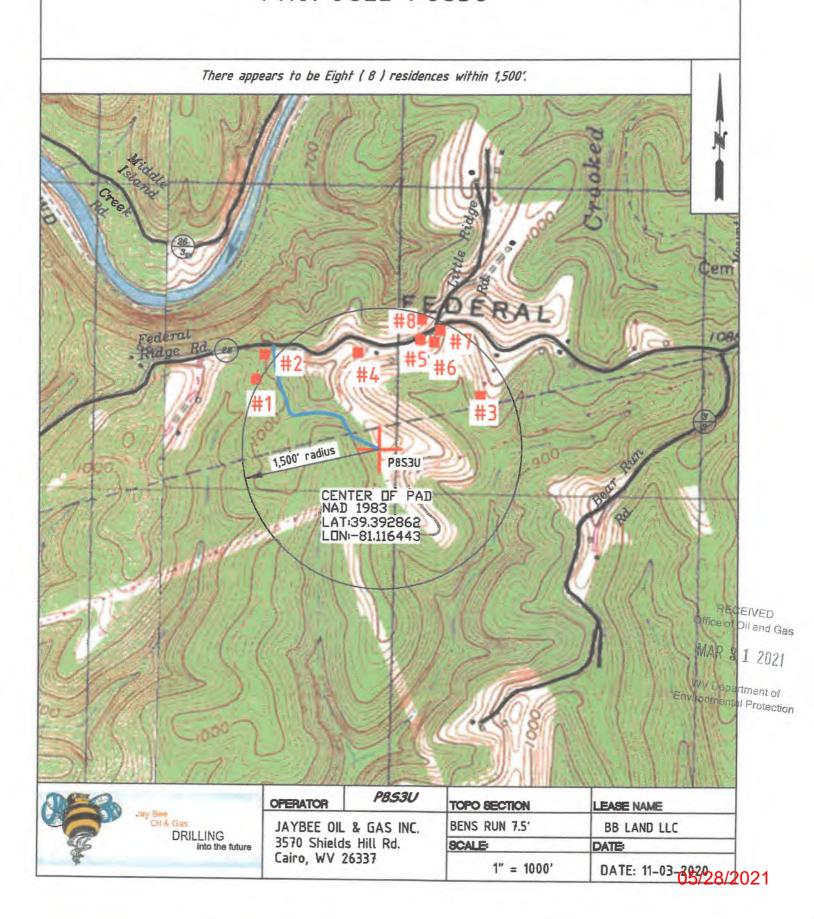
MAR 3 1 2021



PROPOSED P8S3U

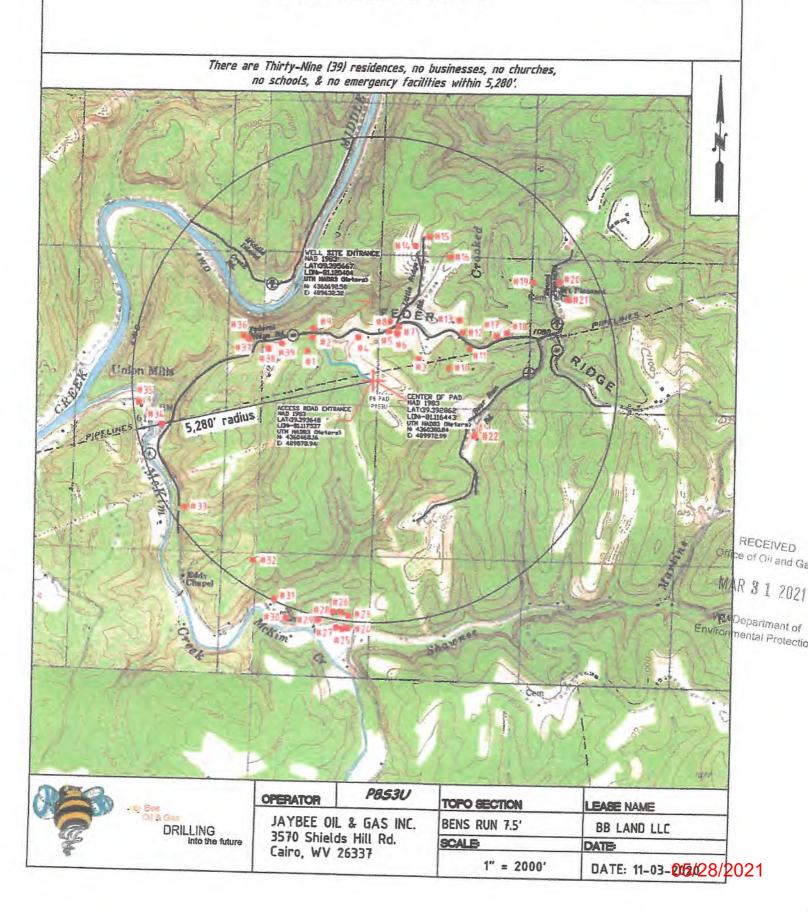
4 4

EXHIBIT 3



PROPOSED P853U

EXHIBIT 2



WW-6A3 (1/12)

STATE OF WEST VIRGINIA DEPARTMENT OF ENVIRONMENTAL PROTECTION, OFFICE OF OIL AND GAS NOTICE OF ENTRY FOR PLAT SURVEY

| | Requirement: | Notice shall be prov | ided at | least SEVEN (7) da | ys but no more than | n FORTY-FIVE | (45) days prior to |
|--|---|--|--|--|---|--|--|
| entry Date of Notic | e: 3/11/2021 | Date of Plan | ned E | ntry: 3/18/2021 | | | |
| Delivery met | hod pursuant | to West Virginia C | ode § 2: | 2-6A-10a | | | |
| ☐ PERSON | JAL 🔳 | REGISTERED | | METHOD OF DEI | IVERY THAT RE | EOUIRES A | |
| SERVIC | | MAIL | | RECEIPT OR SIGN | | | |
| on to the surfabut no more to beneath such owner of min and Sediment Secretary, whenable the surfable to the surfable the surfable to the surf | nce tract to cond than forty-five d tract that has file erals underlying Control Manua ich statement si face owner to con | duct any plat surveys lays prior to such end led a declaration pur g such tract in the co al and the statutes an hall include contact obtain copies from the | s require try to: (suant to unty tax d rules informa | ed pursuant to this as 1) The surface owner by section thirty-six, as as records. The notice related to oil and gastion, including the a | rticle. Such notice s r of such tract; (2) t rticle six, chapter to e shall include a sta s exploration and p | shall be provided to any owner or lo wenty-two of this atement that copie roduction may be | essee of coal seams code; and (3) any es of the state Erosion obtained from the |
| | eby provided t | | | The same | | | |
| | CE OWNER(s) | | | | L OWNER OR LE | | |
| Name: SEE AT | | | | Name: | | | |
| Address: | | | | Address: | | | _ |
| Name: | | | | | | | |
| Address: | | | | ☐ MIN | ERAL OWNER(s) | | |
| | | | _ | Name: | | | |
| Name: | | | | Address: | | | |
| Address: | | | | | | | |
| | | | - | *please attac | h additional forms if ne | cessary | |
| | est Virginia Co | ode § 22-6A-10(a), r and as follows: | | 100 | ude & Longitude: | 39.392862, -81.11644 Federal Ridge Road Middle Island Creek | ning entry to conduct |
| Quadrangle: | Bens Run 7.5' | | | | ed farm name: | BB Land, LLC | |
| Copies of the may be obtain Charleston, W | state Erosion and all of the Selection (304) | cretary, at the WV I -926-0450). Copies | Departm of such | al and the statutes an | d rules related to on al Protection headquional information r | il and gas explora uarters, located at | 601 57 Street SE,D al drilling may be and Gas |
| | | | .wv.go | vion-and-gas/pages/ | исташи,азрх. | | MAR 3 1 2021 |
| | reby given by | | | W. 427 | | | WV Department of |
| Well Operato | - | as, Inc. | | Address: | 3570 Shields Hill Road | | Environmental Protection |
| the state of the s | | 0.00 | | Trong 21 | Cairo, WV 26337 | | - Cuection |
| Email: | kswiger@jaybee | oil.com | | Facsimile: | 304-628-3119 | | |
| Telephone: Email: | 304-628-3111 | | | Facsimile: | Cairo, WV 26337 | | Enviror |

Oil and Gas Privacy Notice:

The Office of Oil and Gas processes your personal information, such as name, address and telephone number, as part of our regulatory duties. Your personal information may be disclosed to other State agencies or third parties in the normal course of business or as needed to comply with statutory or regulatory requirements, including Freedom of Information Act requests. Our office will appropriately secure your personal information. If you have any questions about our use or your personal information, please contact DEP's Chief Privacy Officer at depprivacyofficer@wv.gov.

4707302598

d

| <u>Name</u> | <u>Address</u> | <u>6A</u> | <u>6A3</u> | 6A5 |
|---------------------------------------|--|----------------|------------|-----|
| Gerald E. Burns & Janice Mae Burns | 3683 Federal Ridge Road, St. Marys, WV 26170 | Х | χV | Х |
| Linda H. Lough | 4293 Hebron Road, St. Marys, WV 26170 | Х | ΧV | Х |
| Victoria Davis | 615 Riverside Drive, St. Marys, WV 26170 | Х | X i | Х |
| Howard Dale Smith & Karen Sue Smith | 3911 Federal Ridge Road, St. Marys, WV 26170 | Х | | |
| Robert E. Davis & Beverly J. Morrison | 3413 Federal Ridge Road, St. Marys, WV 26170 | Х | | |
| Cathy Brewer, et al. | c/o Cathy Brewer, 3593 Federal Ridge Road, St. Marys, WV 26170 | Х | | |
| Craig Bennett & Liane Davis Bennett | 17 Little Ridge Road, St. Marys, WV 26170 | Х | | |
| Jack L. Kimball & Barbara A. Kimball | 3912 Federal Ridge Road, St. Marys, WV 26170 | Х | | |
| Richard E. Davis | 3263 Federal Ridge Road, St. Marys, WV 26170 | Х | | |
| | 2203 i caciai mage mada, 3t. Mai ya, WV 20170 | ^ | 1 | |

WW-6A5 (1/12) Operator Well No. P8S3U

STATE OF WEST VIRGINIA DEPARTMENT OF ENVIRONMENTAL PROTECTION, OFFICE OF OIL AND GAS NOTICE OF PLANNED OPERATION

| Delivery meth | | | | |
|--|--|---|---|--|
| | nod pursuant to West Virginia Code | § 22-6A-16(c) | | |
| CERTIF | TIED MAIL | HAND | | |
| 100000000000000000000000000000000000000 | N RECEIPT REQUESTED | DELIVERY | | |
| return receipt the planned of required to be drilling of a h damages to the (d) The notice of notice. Notice is here | requested or hand delivery, give the surperation. The notice required by this provided by subsection (b), section tentorizontal well; and (3) A proposed surface affected by oil and gas operates required by this section shall be given by provided to the SURFACE OWN | rface owner whose land subsection shall inclused of this article to a surfurface use and compensions to the extent the day to the surface owner are to the surface owner are text. | I will be used for de: (1) A copy ace owner whost sation agreement amages are com | cation, an operator shall, by certified mail or the drilling of a horizontal well notice of of this code section; (2) The information we land will be used in conjunction with the at containing an offer of compensation for pensable under article six-b of this chapter, sted in the records of the sheriff at the time |
| (at the address Name: SEE ATT | s listed in the records of the sheriff at th | e time of notice): | | |
| A 13 | | | | |
| State: | the surface owner's land for the purpos West Virginia | UTM NAD 8 | Easting | 489,973 |
| County: District: | Pleasants McKim | Public Road | Northing: Access: | 4,360,380.8 Federal Ridge Road |
| District: Quadrangle: | | Public Road | Northing: | 4,360,380.8 |
| District: Quadrangle: Watershed: This Notice S Pursuant to W to be provided horizontal well surface affecte information re headquarters, | McKim Bens Run 7.5' Middle Island Creek hall Include: est Virginia Code § 22-6A-16(c), this d by W. Va. Code § 22-6A-10(b) to a ll; and (3) A proposed surface use and ed by oil and gas operations to the extelated to horizontal drilling may be oblocated at 601 57th Street, SE, Cha | Public Road Generally use notice shall include: (1 a surface owner whose compensation agreement the damages are contained from the Secre | Northing: Access: ed farm name: A copy of this e land will be a nt containing ar ompensable und | 4,360,380.8 Federal Ridge Road |
| District: Quadrangle: Watershed: This Notice S Pursuant to W to be provided horizontal well surface affects information re headquarters, gas/pages/defa | McKim Bens Run 7.5' Middle Island Creek hall Include: Yest Virginia Code § 22-6A-16(c), this d by W. Va. Code § 22-6A-10(b) to a ll; and (3) A proposed surface use and ed by oil and gas operations to the extellated to horizontal drilling may be oblocated at 601 57th Street, SE, Chault.aspx. | Public Road Generally use notice shall include: (1 a surface owner whose compensation agreeme tent the damages are co btained from the Secre- arleston, WV 25304 | Northing: Access: ed farm name: A copy of this e land will be a nt containing ar ompensable und | 4,360,380.8 Federal Ridge Road BB Land, LLC code section; (2) The information required used in conjunction with the drilling of a confer of compensation for damages to the ler article six-b of this chapter. Additional Department of Environmental Protection or by visiting www.dep.wv.gov/oil-and- |
| District: Quadrangle: Watershed: This Notice S Pursuant to W to be provided horizontal wel surface affecte information re headquarters, gas/pages/defa Well Operator | McKim Bens Run 7.5' Middle Island Creek hall Include: (est Virginia Code § 22-6A-16(c), this d by W. Va. Code § 22-6A-10(b) to a ll; and (3) A proposed surface use and ed by oil and gas operations to the extelated to horizontal drilling may be oblocated at 601 57th Street, SE, Chault.aspx. "Jay-Bee Oil & Gas, Inc. | Public Road Generally use notice shall include: (1 a surface owner whose compensation agreement the damages are contained from the Secre | Northing: Access: ed farm name: A copy of this e land will be a nt containing ar ompensable und | 4,360,380.8 Federal Ridge Road BB Land, LLC code section; (2) The information required used in conjunction with the drilling of a noffer of compensation for damages to the let article six-b of this chapter. Additional Department of Environmental Protection or by visiting www.dep.wv.gov/oil-and- |
| District: Quadrangle: Watershed: This Notice S Pursuant to W to be provided horizontal well surface affects information re headquarters, gas/pages/defa | McKim Bens Run 7.5' Middle Island Creek hall Include: Yest Virginia Code § 22-6A-16(c), this d by W. Va. Code § 22-6A-10(b) to a ll; and (3) A proposed surface use and ed by oil and gas operations to the extelated to horizontal drilling may be oblocated at 601 57th Street, SE, Chault.aspx. | Public Road Generally use notice shall include: (1 a surface owner whose compensation agreeme tent the damages are co btained from the Secre- arleston, WV 25304 | Northing: Access: ed farm name: A copy of this e land will be int containing ar ompensable und ary, at the WV (304-926-0450) | 4,360,380.8 Federal Ridge Road BB Land, LLC code section; (2) The information required used in conjunction with the drilling of a confer of compensation for damages to the ler article six-b of this chapter. Additional Department of Environmental Protection or by visiting www.dep.wv.gov/oil-and- |

The Office of Oil and Gas processes your personal information, such as name, address and telephone number, as part of our regulatory duties. Your personal information may be disclosed to other State agencies or third parties in the normal course of business or as needed to comply with statutory or regulatory requirements, including Freedom of Information Act requests. Our office will appropriately secure your personal information. If you have any questions about our use or your personal information, please contact DEP's Chief Privacy Officer at deprivacyofficer@wv.gov.

| <u>Name</u> | <u>Address</u> | | 6A3 | 6A5 |
|---------------------------------------|--|---|-----|-----|
| Gerald E. Burns & Janice Mae Burns | 3683 Federal Ridge Road, St. Marys, WV 26170 | | Х | X - |
| Linda H. Lough | 4293 Hebron Road, St. Marys, WV 26170 | Х | Х | X |
| Victoria Davis | 615 Riverside Drive, St. Marys, WV 26170 | Х | Х | χ· |
| Howard Dale Smith & Karen Sue Smith | 3911 Federal Ridge Road, St. Marys, WV 26170 | х | | |
| Robert E. Davis & Beverly J. Morrison | 3413 Federal Ridge Road, St. Marys, WV 26170 | Х | | |
| Cathy Brewer, et al. | c/o Cathy Brewer, 3593 Federal Ridge Road, St. Marys, WV 26170 | Х | | |
| Craig Bennett & Liane Davis Bennett | 17 Little Ridge Road, St. Marys, WV 26170 | Х | | |
| Jack L. Kimball & Barbara A. Kimball | 3912 Federal Ridge Road, St. Marys, WV 26170 | Х | | |
| Richard E. Davis | 3263 Federal Ridge Road, St. Marys, WV 26170 | Х | | |
| | | | | |

WV Department of Environmental Protection

RECEIVED
Office of Oil and Gas
MAR 3 1 2021



WEST VIRGINIA DEPARTMENT OF TRANSPORTATION Division of Highways

1900 Kanawha Boulevard East • Building Five • Room 110 Charleston, West Virginia 25305-0430 • (304) 558-3505

March 29, 2021

Byrd E. White, III Secretary of Transportation/ Commissioner of Highways

> Jimmy Wriston, P. E. Deputy Secretary/ Deputy Commissioner

James A. Martin, Chief Office of Oil and Gas Department of Environmental Protection 601 57th Street, SE Charleston, WV 25304

Subject: DOH Permit for the P8 Pad, Pleasants County P8S3U Well Site

Dear Mr. Martin,

This well site will be accessed from a DOH permit #03-2017-0730 which has been issued to Jay-Bee Oil & Gas, Inc. for access to the State Road for a well site located off Pleasants County Route 28 SLS MP 0.87.

This operator is in compliance with §22-6A-20 of the WV Code. Operator has signed a DISTRICT WIDE OIL AND GAS ROAD MAINTENANCE BONDING AGREEMENT and provided the required Bond. This operator is currently in compliance with the DOH OIL AND GAS POLICY dated October 1, 2018. This letter is valid for permitting purposes for one year from the date of this letter.

Very Truly Yours,

Gary K. Clayton, P.E.

Regional Maintenance Engineer Central Office O&G Coordinator

Hary K. Clayton

Office of Oil and Gas

MAR 3 1 2021

WV Department of Environmental Protection

Cc: Kim Swiger

Jay-Bee Oil & Gas, Inc

CH, OM, D-3

File



Jay Bee Oil & Gas, Inc. 3570 Shields Hill Road Cairo, WV 26337

March 26, 2021

Permitting Office Office of Oil and Gas WV Department of Environmental Protection 601 57th Street SE Charleston, WV 25304

Re: Frac Additives

To Whom It May Concern:

As requested on the Well Permit Checklist, the CAS numbers are referenced for all submitted permits on WW6B, page 1 and listed below:

- Water (7732-18-5)
- Sand (14808-60-7, 1344*28*1, 1309-37-1, 13463-67-7)
- Friction Reducer (64742-47-8)
- Scale Inhibitor (107-21-1, 111-46-6)
- Bacteria Prevention (111-30-8, 7173-51-5, 68424-85-1, 64-17-5)
- 15% Vol Acid (7647-01-0)
- Citric Acid (77-92-9)
- Guar Gum (9000-30-0)
- Corrosion Inhibitor (67-56-1, 107-19-7)
- Surfactant (111-76-2)

Should you have any questions, please feel free to contact me.

Sincerely,

Kim Swiger

Permitting Agent

Office of Oil and Gas

MAR 3 1 2021

28

| INDEX OF SHEETS | | |
|-------------------------|-------|--|
| COVER | 1 | |
| NOTES AND DETAILS | 2 - 3 | |
| PLAN AND PROFILE SHEETS | 4 - 5 | |
| PAD PLAN | 6 | |
| PAD SECTIONS | 7 - 8 | |
| RECLAMATION PLAN | 9 | |

CENTER PAD Geographic NAD 83 Latitude: 39.392862 Longitude: -81.116443 UTM NAD83 (Meters) N: 4360380.84 E: 489972.99 Pad Elev: 1,058.70'

CENTER ROAD INT. (Sta. 0+00) Geographic NAD 83 Lutitude: 93.95667 Longitude: -81.120404 UTM NAD83 (Meters) N:4360692.58 E:489632.32

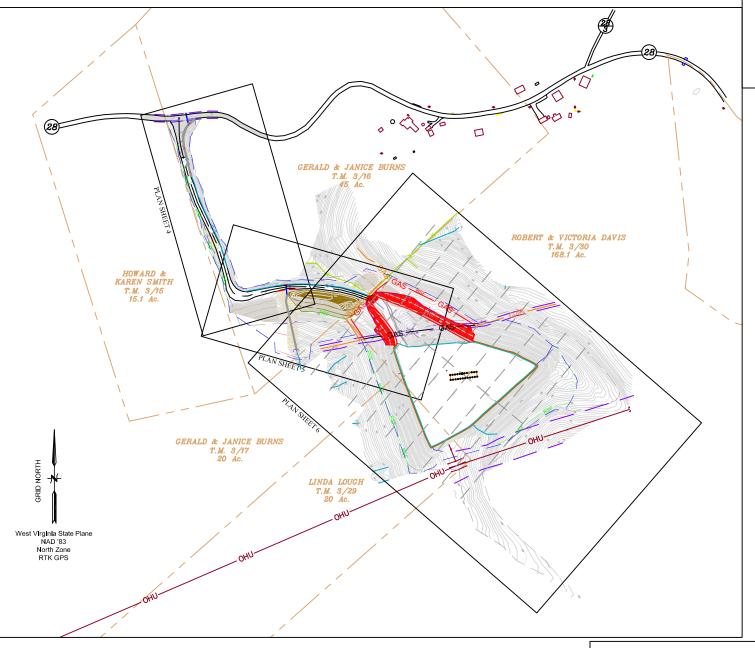
ACCESS ROAD INT. (Sta. 13+50) Geographic NAD 83 Latitude: 39.393648

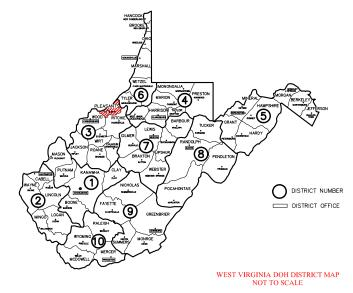


P8 WELL PAD AS-BUILT/ MODIFICATION SITE PLAN

Prepared for: JAY-BEE OIL & GAS INC.

MCKIM DISTRICT PLEASANTS COUNTY, WEST VIRGINIA MAY 17, 2019





| (LIMITS OI | DISTURBA | ANCE) | |
|--------------|--|-----------------------|--|
| | | | |
| Davis | | | |
| T.M. 3/30 | | Road= 761 Sq. Ft. | |
| | | Pad= 367,894 Sq. Ft. | |
| | | Total= 368,655 Sq. Ft | |
| | Road Tota 0.02 Acres | | |
| | Pad Total = 8.45 Acres | | |
| Lough | | | |
| T.M. 3/29 | | Road= N/A | |
| | | Pad= 63,082 Sq. Ft. | |
| | | Total= 63,082 Sq. Ft. | |
| | Dood Tota | 0.00 A cros | |
| | Road Total 0.00 Acres Pad Total = 1.45 Acres | | |
| | Pau Total | = 1.45 ACIES | |
| | | | |
| Burns | | | |
| T.M. 3/17 | | Road= 1,913 Sq. Ft. | |
| | | Pad= 18,221 Sq. Ft. | |
| | | Total= 20,134 Sq. Ft. | |
| | | | |
| | Road Tota 0.04 Acres | | |
| | Pad Total: | = 0.42 Acres | |
| | | | |
| Burns | | | |
| T.M. 3/16 | | Road= 163,314 Sq. Ft | |
| 1.IVI. 3/ 10 | | Pad= N/A | |
| | | Total= 163,314 Sq. Ft | |
| | | 223,027.047.1 | |
| | Road Tota | 3.75 Acres | |
| | Pad Total= N/A | | |

TOTAL PERMITTED LIMIT OF DISTURBANCE (LOD): 15.4± ACRES

TOTAL MODIFIED LIMIT OF DISTURBANG (LOD): 14.13± ACRES

Design Certification
The drawings, construction notes and reference diagrams attached hereto have been prepared in accordance with the West Virginia Code of State Rules, Division of Environmental Protection, Office of Oil and Gas.

The information reflects a gas well pad and access road.

07-31-2019

05/28/2020shua R. Cook RPE 17950:



JAYBEE OIL AND GAS INC.
P8 WELL PAD AS-BUILT/ MODIFICATION
SITE PLAN
PLEASANTS COUNTY, WEST VIRGINIA
COVER

SHEET No.

