

west virginia department of environmental protection

Office of Oil and Gas 601 57th Street, S.E. Charleston, WV 25304 (304) 926-0450 fax: (304) 926-0452

Harold D. Ward, Cabinet Secretary www.dep.wv.gov

Friday, December 10, 2021 WELL WORK PERMIT Horizontal 6A / New Drill

JAY-BEE OIL & GAS, INC. 16 SOUTH AVE W STE 118 CRANFORD, NJ 07016

Re: Permit approval for P7S2U 47-073-02605-00-00

This well work permit is evidence of permission granted to perform the specified well work at the location described on the attached pages and located on the attached plat, subject to the provisions of Chapter 22 of the West Virginia Code of 1931, as amended, and all rules and regulations promulgated thereunder, and to any additional specific conditions and provisions outlined in the pages attached hereto. Notification shall be given by the operator to the Oil and Gas Inspector at least 24 hours prior to the construction of roads, locations, and/or pits for any permitted work. In addition, the well operator shall notify the same inspector 24 hours before any actual well work is commenced and prior to running and cementing casing. Spills or emergency discharges must be promptly reported by the operator to 1-800-642-3074 and to the Oil and Gas Inspector.

Please be advised that form WR-35, Well Operators Report of Well Work is to be submitted to this office within 90 days of completion of permitted well work, as should form WR-34 Discharge Monitoring Report within 30 days of discharge of pits, if applicable. Failure to abide by all statutory and regulatory provisions governing all duties and operations hereunder may result in suspension or revocation of this permit and, in addition, may result in civil and/or criminal penalties being imposed upon the operators.

Per 35 CSR 4-5.2.g this permit will expire in two (2) years from the issue date unless permitted well work is commenced. If there are any questions, please feel free to contact me at (304) 926-0450.

James A. Martin Chief

Operator's Well Number: P7S2U Farm Name: JOHN P RIGGS & BRENDA J U.S. WELL NUMBER: 47-073-02605-00-00 Horizontal 6A Date Issued: 12/10/2021

Promoting a healthy environment.



west virginia department of environmental protection

Oil and Gas Conservation Commission 601 57th Street SE, Charleston, WV 25304 304-414-1239

Randall M. Albert, Chairman dep.wv.gov

November 30, 2021

Department of Environmental Protection Office of Oil and Gas Charleston, WV 25304

RE: Application for Deep Well Permit – API #47-073-02605

COMPANY: Jay-Bee Oil & Gas, Inc.

FARM: John P. Riggs and Brenda J. Riggs P7S2U

COUNTY: <u>Pleasants</u> DISTRICT: <u>Lafayette</u> QUAD: <u>Bens Run</u>

The deep well review of the application for the above company is <u>Approved to drill to Trenton for</u> <u>Point Pleasant completion.</u>

The applicant has complied with the provision of Chapter 22C-9, of the Code of West Virginia, nineteen hundred and thirty-one (1931), as amended, Oil and Gas Conservation Commission as follows:

- 1. Comments to Notice of Deviation filed? No.
- 2. Provided a certified copy of duly acknowledged and recorded consent and easement form from all surface owners? Yes
- Provided a tabulation of all deep wells within one mile of the proposed location, including the API number of all deep wells: yes; P7N3U 47-073-02602; P8N4U 47-073-02570; P8S3U 47-073-02598
- 4. Provided a plat showing that the productive interval of the well meets the requirements of the Rules of the Commission W. Va. C.S.R. § 39-1-4.2.

Sincerely. Rose Susan Rose

Administrator



API Number:

PERMIT CONDITIONS

West Virginia Code § 22-6A-8(d) allows the Office of Oil and Gas to place specific conditions upon this permit. Permit conditions have the same effect as law. <u>Failure to adhere to the specified permit</u> conditions may result in enforcement action.

CONDITIONS

- 1. This proposed activity may require permit coverage from the United States Army Corps of Engineers (USACE). Through this permit, you are hereby being advised to consult with USACE regarding this proposed activity.
- 2. If the operator encounters an unanticipated void, or an anticipated void at an unanticipated depth, the operator shall notify the inspector within 24 hours. Modifications to the casing program may be necessary to comply with W. Va. Code § 22-6A-5a (12), which requires drilling to a minimum depth of thirty feet below the bottom of the void, and installing a minimum of twenty (20) feet of casing. Under no circumstance should the operator drill more than one hundred (100) feet below the bottom of the void or install less than twenty (20) feet of casing below the bottom of the void.
- 3. When compacting fills, each lift before compaction shall not be more than 12 inches in height, and the moisture content of the fill material shall be within limits as determined by the Standard Proctor Density test of the actual soils used in specific engineered fill, ASTM D698, Standard Test Method for Laboratory Compaction Characteristics of Soil Using Standard Effort, to achieve 95 % compaction of the optimum density. Each lift shall be tested for compaction, with a minimum of two tests per lift per acre of fill. All test results shall be maintained on site and available for review.
- 4. Operator shall install signage per § 22-6A-8g (6) (B) at all source water locations included in their approved water management plan within 24 hours of water management plan activation.
- 5. Oil and gas water supply wells will be registered with the Office of Oil and Gas and all such wells will be constructed and plugged in accordance with the standards of the Bureau for Public Health set forth in its Legislative rule entitled *Water Well Regulations*, 64 C.S.R. 19. Operator is to contact the Bureau of Public Health regarding permit requirements. In lieu of plugging, the operator may transfer the well to the surface owner upon agreement of the parties. All drinking water wells within fifteen hundred feet of the water supply well shall be flow tested by the operator upon request of the drinking well owner prior to operating the water supply well.
- 6. Pursuant to the requirements pertaining to the sampling of domestic water supply wells/springs the operator shall, no later than thirty (30) days after receipt of analytical data provide a written copy to the Chief and any of the users who may have requested such analyses.
- 7. 24 hours prior to the initiation of the completion process the operator shall notify the Chief or his designee.
- 8. During the completion process the operator shall monitor annular pressures and report any anomaly noticed to the chief or his designee immediately.
- 9. If any explosion or other accident causing loss of life or serious personal injury occurs in or about a well or well work on a well, the well operator or its contractor shall give notice, stating the particulars of the explosion or accident, to the oil and gas inspector and the Chief, within 24 hours of said accident.
- 10. During the casing and cementing process, in the event cement does not return to the surface, the oil and gas inspector shall be notified within 24 hours.

API Number:

PERMIT CONDITIONS

11. The operator shall provide to the Office of Oil and Gas the dates of each of the following within 30 days of their occurrence: completion of construction of the well pad, commencement of drilling, cessation of drilling, completion of any other permitted well work, and completion of the well. Such notice shall be provided by sending an email to DEPOOGNotify@wv.gov.

۰.

•• •

٠

OPERATOR WELL NO. <u>P7S2U</u> Well Pad Name: <u>P7</u>

STATE OF WEST VIRGINIA DEPARTMENT OF ENVIRONMENTAL PROTECTION, OFFICE OF OIL AND GAS WELL WORK PERMIT APPLICATION

1) Well Operator: Ja	ay-Bee Oil & Gas	s, Inc.	24610	Pleasants	McKim	Bens Run 7.5'
· · _			Operator ID	County	District	Quadrangle
2) Operator's Well Nu	umber: P7S2U		Well Pa	d Name: P7		
3) Farm Name/Surfac	e Owner:	iggs & Brenda	J. Riggs Public Roa	ad Access: <u>Mt.</u>	Pleasant I	Road
4) Elevation, current g	ground: 953'	El	evation, proposed	post-construct	ion: 953'	
5) Well Type (a) Ga Other		_ Oil	Und	erground Stora	ge	
(b)If			Deep	Х		
	Horizontal	X				
6) Existing Pad: Yes of	or No Yes			_		
7) Proposed Target Fo	ormation(s), Dept	h(s), Antic	ipated Thickness	and Expected P	ressure(s):	
Utica: 10,196' Depth, 256' Thickness,						
8) Proposed Total Ver	rtical Depth: 10,	281' TVD,	, 10,196' TVD (H	orizontal section	on)	
9) Formation at Total	Vertical Depth:	Trenton (TVD) Utica (Ho	prizontal)		
10) Proposed Total M	leasured Depth:	21,043'				
11) Proposed Horizon	ntal Leg Length:	9,260.5'				
12) Approximate Fres	sh Water Strata D	epths:	393'			. 10 0,
13) Method to Detern	nine Fresh Water	Depths: A	API 47-073-00542 Fr	60ff Fw eshwater, 47-073	-3084 151(-00636 Saltw	ort su 13-02348 - 149' ater, 47-073-00099 Coal
14) Approximate Salt		*	- 47-073-00636			
15) Approximate Coa	I Seam Depths:	N/A				
16) Approximate Dep	oth to Possible Vo	id (coal mi	ine, karst, other):	N/A		
17) Does Proposed we directly overlying or a				No	, <u>X</u>	
(a) If Yes, provide N	Mine Info: Name	2:				
-	Deptl	ı:				<u></u>
	Seam	•				
	Owne	er:				

4707302605 API NO. 47-073

OPERATOR WELL NO. P7S2U

Well Pad Name: P7

WW-6B (04/15)

18)

CASING AND TUBING PROGRAM

ТҮРЕ	<u>Size</u> (in)	<u>New</u> <u>or</u> <u>Used</u>	<u>Grade</u>	Weight per ft. (lb/ft)	<u>FOOTAGE: For</u> <u>Drilling (ft)</u>	INTERVALS: Left in Well (ft)	<u>CEMENT:</u> <u>Fill-up</u> (Cu. Ft.)/CTS
Conductor	26	New	H40	202 lb./ft.	30'	30'	37 Cu ft/CTS
Surface	18 5/8	New	K55	87.5 lb./ft.	300'	300'	564 Cu ft/CTS
Intermediate 1	13 3/8	New	J55	61 lb./ft.	1,800'	1,800	1,272 Cu ft/CTS
Intermediate 2	9 5/8	New	HCP110	47 lb./ft.	7,100'	7,100'	2,288 Cu ft/CTS
Production	5 1/2	New	P110	23 lb./ft.	21,043'	21,043'	4,262 Cu ft/CTS
Tubing	N/A						(1,500ft from Surface)
Liners	N/A						

ТҮРЕ	Size (in)	<u>Wellbore</u> Diameter (in)	<u>Wall</u> <u>Thickness</u> <u>(in)</u>	<u>Burst Pressure</u> (psi)	Anticipated Max. Internal Pressure (psi)	<u>Cement</u> <u>Type</u>	<u>Cement</u> <u>Yield</u> (cu. ft./k)
Conductor	26	30	0.375	N/A	50	Class A	1.19CF per sack
Surface	18 5/8	24	0.435	2,250	1,000	Class A	1.20CF per sack
Intermediate 1	13 3/8	17 1/2	0.480	3,090	1,500	Class A	1.19CF per sack
Intermediate 2	9 5/8	12 1/4	0.472	9,440	2,000	Class A	Load 2.30CF/sadiç Tali 1.33CF/sadk
Production	5 1/2	8 1/2	0.415	16,800	2,500	Class H	1.18CF per sack
Tubing	N/A						
Liners	N/A						

PACKERS

Kind:	N/A		
Sizes:	N/A		
Depths Set:	N/A		

WW-6B (10/14) API NO. 47-073 OPERATOR WELL NO. P7520 Well Pad Name: P7

19) Describe proposed well work, including the drilling and plugging back of any pilot hole:

Drill vertical section of this well into the Trenton for logging purposes and to gather information. After that is complete we will plug back the well with a solid cement plug fro TD to KOP, effectively plugging the Trenton formation, and drill a Horizontal section through the Point Pleasant formation.

DMA 4/23/21

20) Describe fracturing/stimulating methods in detail, including anticipated max pressure and max rate:

+/-200' per stage using 8,000bbls of water per stage and approximately 180,000-200,000lbs. of sand Friction reducer at a 1.0gpt ratio Scale inhibitor at a .25gpt ratio biocide for prevention of bacteria growth at a .25gpt ratio and 2,000 gallons of 15% acid @ 70-80BPM with pressure ranging from 6,000 to 11,000PSI. The use of a gelling agent and a breaker may be used if needed throughout the fracturing process. Water and sand will make sure approximately 99% of the fluid used to stimulate with.

21)	Total Area to be disturbed	including roads.	stockpile area, pit	s. etc., (acres)	: 14.13	
<i>4</i> 1)	Total Alea to be distuibled	, monuting roads,	stockpric area, pro	5, c.c., (acros)		

22) Area to be disturbed for well pad only, less access road (acres): 10.32

23) Describe centralizer placement for each casing string:

Conductor: None Surface: 1 on joint above shoe and then one every 4th joint to surface Intermediate 2 Strings: 1 on joint above shoe and then on every 4th joint to surface Production: Horizontal every 42' Spiral Centralizer, Curve - every 84' Spiral Centralizer, Vertical every 500' to surface

24) Describe all cement additives associated with each cement type:

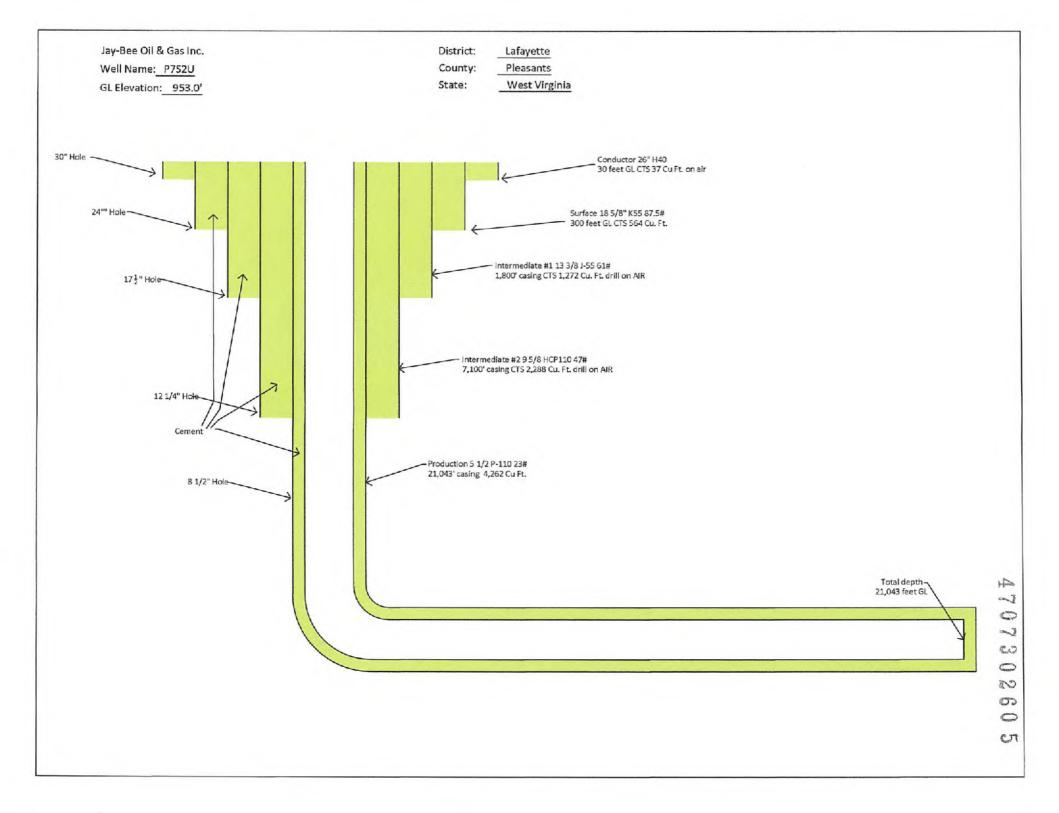
Conductor: Class A no additives Surface: Class A. Cement, 2% Celcium Chloride, 1/4# flake Intermediate 1: Class A Cement, Calcium Chloride, Bentonite, FP-13L, BA-10A Intermediate 2: Class A Cement, BA-90, Potassium chloride (KCL), MPA-170, R-3, Sodium Metasilicate (SMS), FL-52, ASA-301 Production Lead: 50/50 Poz-Class A+10% Salt-(BWOW)+3% Bentonite+0.65% Super FL-200+0.1%SEC-10+0.5% Air Out+0.1% R-1 Production Tail: 50/50 Poz-Class A+10% Salt-(BWOW)+3% Bentonite+0.65% Super FL-200+0.1%SEC-10+0.5% Air Out+0.1% R-1

25) Proposed borehole conditioning procedures:

Air Hole: 24" 17 1/2" & 12 1/4" - Circulate until clean with air. If soaping, slug then dry.

8 1/2" Hole drilled on fluid for the 5 1/2" casing will be circulated 5-6 bottums up and minimum of 2 heavy weighted sweeps will be pumped to ensure all cuttings are circulated continued until no cuttings are retrieved.





2022

WW-9 (4/16)

API Number 47 - 073

Operator's Well No. P7920

STATE OF WEST VIRGINIA DEPARTMENT OF ENVIRONMENTAL PROTECTION OFFICE OF OIL AND GAS

FLUIDS/ CUTTINGS DISPOSAL & RECLAMATION PLAN

Operator Name_Jay-Bee Oil & Gas, Inc.	OP Code	26410
Watershed (HUC 10) Middle Island Creek Quadrangle	Bens Run 7.5'	
Do you anticipate using more than 5,000 bbls of water to complete the proposed Will a pit be used? Yes No	well work? Y	Yes V No
If so, please describe anticipated pit waste:		
Will a synthetic liner be used in the pit? Yes No 🖌 I	f so, what ml.?	
Proposed Disposal Method For Treated Pit Wastes:		DMH 4/23/21
Land Application		01141 1/20/21
Underground Injection (UIC Permit Number 47-085	-09721)
Reuse (at API Number)
Off Site Disposal (Supply form WW-9 for disposal lo	cation)	
 Other (Explain Using Contract Haulers (API 47-085-051 		

Will closed loop system be used? If so, describe: Yes, Centrifuge Drying Shaker System for Top Hole & Horizontal section

Drilling medium anticipated for this well (vertical and horizontal)? Air, freshwater, oil based, etc. Air Vertical/Horizontal OBM

-If oil based, what type? Synthetic, petroleum, etc. ABS 40 (Aliphatic Base System)

Additives to be used in drilling medium? Barite, ABS MUL/VIS, Bentone990, CACL2, CalCarb, FLR, Lime, Multifiber, Permaseal, Nut Plug

Drill cuttings disposal method? Leave in pit, landfill, removed offsite, etc. Landfill

-If left in pit and plan to solidify what medium will be used? (cement, lime, sawdust) Landfill

-Landfill or offsite name/permit number? Meadowfill/Permit 101219WV

Permittee shall provide written notice to the Office of Oil and Gas of any load of drill cuttings or associated waste rejected at any West Virginia solid waste facility. The notice shall be provided within 24 hours of rejection and the permittee shall also disclose where it was properly disposed.

I certify that I understand and agree to the terms and conditions of the GENERAL WATER POLLUTION PERMIT issued on August 1, 2005, by the Office of Oil and Gas of the West Virginia Department of Environmental Protection. I understand that the provisions of the permit are enforceable by law. Violations of any term or condition of the general permit and/or other applicable law or regulation can lead to enforcement action.

I certify under penalty of law that I have personally examined and am familiar with the information submitted on this application form and all attachments thereto and that, based on my inquiry of those individuals immediately responsible for obtaining the information, I believe that the information is true, accurate, and complete. I am aware that there are significant penalties for submitting false information, including the possibility of fine or imprisonment.

Company Official Signature Min Sull ger Company Official (Typed Name) Kim Swiger		SEAL SEAL ST MRGI Bank NV 2601 NV 2601
Company Official Title Permitting Agent		Falling Falling
		Composition Compos
Subscribed and sworn before me this 22 day of April	, 20 21	ST ST
Jan L Chearoz	Notary Public	
My commission expires 01 10 2022		
		12/10/2021

4707302605

Operator's Well No. P7S2U

Jay-Bee Oil & Gas, Inc.

Form WW-9

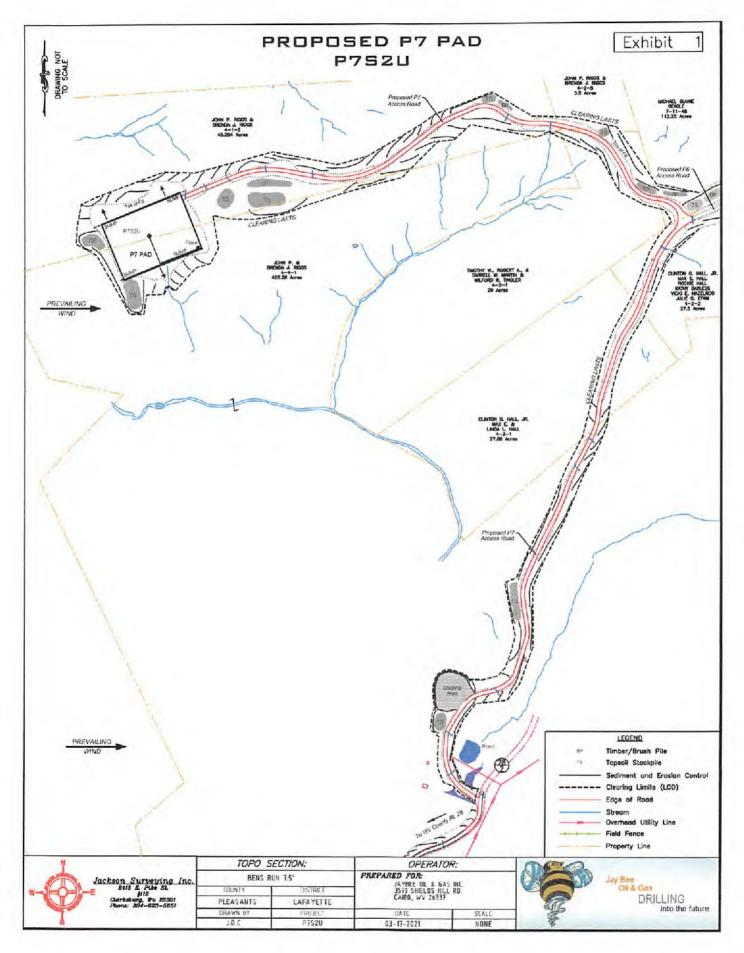
Proposed Revegetation Treatmer	t: Acres Disturbed 21.6	Prevegetation pH 6.	8
Lime <u>3</u>	_ Tons/acre or to correct to pl	<u> </u>	
Fertilizer type 10-20-2	20		
Fertilizer amount_500	l	bs/acre	
MulchHay 20	Tons	/acre	
	Sec	ed Mixtures	
Temp	orary	Permanent	
Seed Type	lbs/acre	Seed Type	lbs/acre
Annual Ryegrass	40	KY Bluegrass	20
Field Bloomgrass	40	Creeping Red Fescue	30
Sudangrass	40	Perennial Ryegrass	10

Attach:

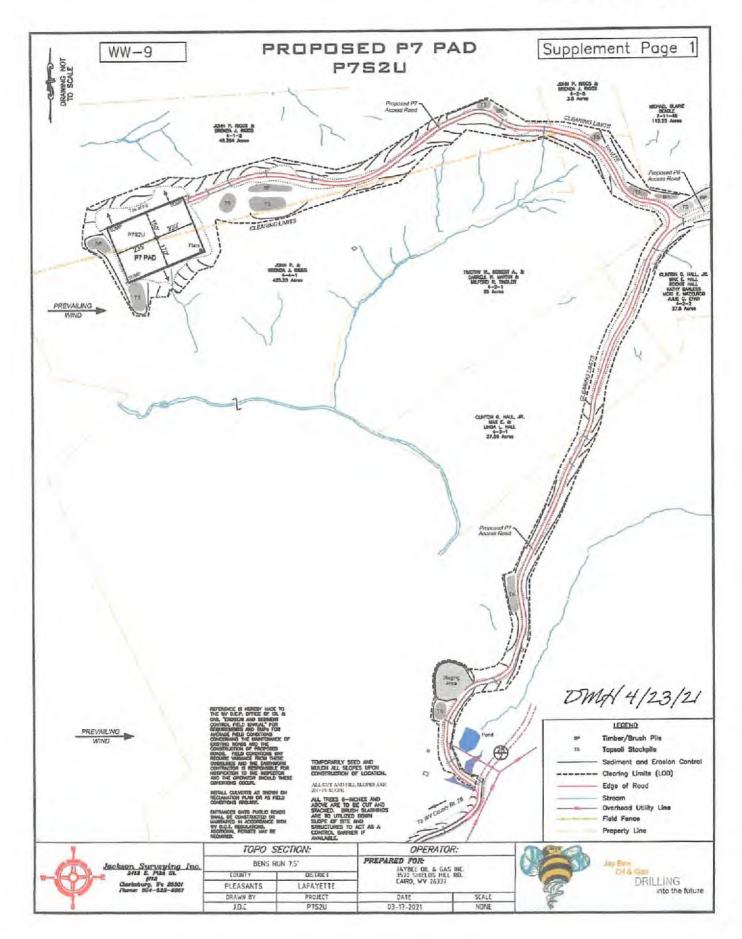
Maps(s) of road, location, pit and proposed area for land application (unless engineered plans including this info have been provided). If water from the pit will be land applied, include dimensions ($L \times W \times D$) of the pit, and dimensions ($L \times W$), and area in acreage, of the land application area.

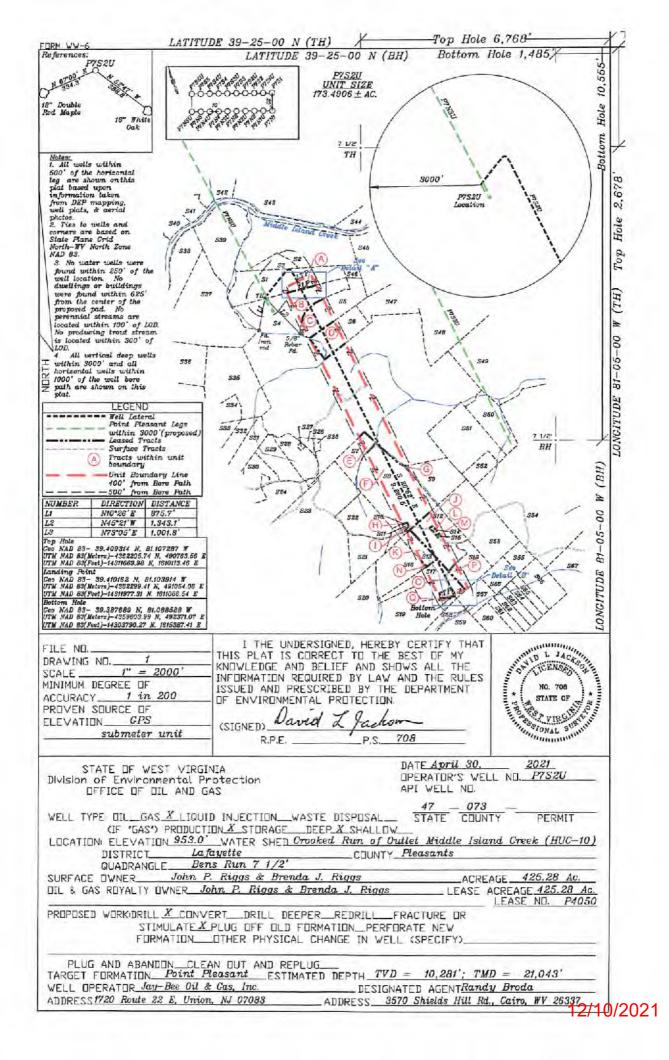
Photocopied section of involved 7.5' topographic sheet.

Plan Approved by: <u>Derek M Haught</u>	
Comments:	
Title: Oil & Gas Inspector	Date: 4/23/21
Field Reviewed? () Yes () No



4707302605





JACKSON SURVEYING				
2 2413 East Pike Street				
#112 Clarksburg, WV 26301 304-623-5851				
<u>P752U</u> <u>UNIT SIZE</u> 173.4905 ± AC.		ADJOINING OWNERS TABLE		
	TRACT	SURFACE OWNER	TAX PARCEL	ACRE
	51 A	JOHN P & BRENDA J RIGGS	04-01-02	48.26
	52	JOHN P & BRENDA J RIGGS	04-01-01	65.0
	\$3	JOHN P & BRENDA J RIGGS	04-01-03 04-04-01	425.2
	54 B	JOHN P. & BRENDA J. RIGGS TIMOTHY W MARTIN, ROBERT A MARTIN,	04-02-01	29.00
		DARRELL W. TINGLER & MILFORD R TINGLER		
	S6 D	MAX E. HALL & UNDA L. HALL,	04-03-01	27.86
1		CHRISTOPHER G. HALL & CURTIS M. HALL	04-04-08	7.000
	57 E 58 F	HIGGINS WM ESTATE HIGGINS WM ESTATE	04-04-09	70.50
	59 G	MATTHEW F SMITH	04-04-12.1	26.00
	\$10 H	CHHIGGINS	04-04-10	1.310
1	511	C H HIGGINS	04-04-11	0.200
	512 J	MATTHEW F& JOANNESMITH	04-04-20	33.00
	513 K	DAVID A FLEMING	04-04-18	17.00
	S14 L	MICHAELS HOOPER	04-04-22	0.500
	515 M	CEMETERY DAVID A FLEMING	04-04-48	28.25
	S16 N	MICHAEL G FOX & JAMY J FRYE	04-04-35	26.50
	\$18 P	MATTHEW F & JOANNE SMITH	04-04-21	16.50
	\$19 Q	MICHAEL & FOX & JAMY J FRYE	04-04-33	54.11
	\$20	JAY & CARLA SUMMERS	04-04-31	81.32
	\$21	LINDA JANE FLEMING	04-04-16.2	21.63
	S22 S23	JOHN P & BRENDA J RIGGS JAMES C POWELL, ERIC K. POWELL & KURT G. POWELL	04-04-16 04-03-03	26.47
	524	VICTORIA DAVIS & ROBERT E. DAVIS	05-03-30	168.11
	525	JOHN P & BRENDA J RIGGS	04-03-05	1.339
	526	MT PLEASANT CHURCH TRUSTEES	04-03-02	2.574
	\$27	TIMOTHY W. MARTIN, ROBERT A. MARTIN, DARRELL W. TINGLER & MILFORD TINGLER	05-03-21.1	0.517
	\$28 \$29	MICHAELK FETTY & RANDY G FETTY MICHAELK FETTY & RANDY G FETTY	05-03-21 05-03-20.1	12.81
	\$30	MARTHA E PICKENS (LE) Detail "A"	05-03-20.2	9.748
NO. 708 STATE OF LAND		57 76 HLAP 100 HLP 57 B	12 12 12 12 12 12 12 12 12 12 12 12 12 1	510
Pos David Z Jac	how	50 50 STB S58 Detail "B"	55	

PG 3 OF 3

JACKSON SURVEYING INC. 2413 East Pike Street #112 Clarksburg, WV 26301 304-623-5051

<u>P7S2U</u> <u>UNIT_SIZE</u> 173.4906 <u>+</u> AC.

> ADJOINING OWNERS TABLE TRACT SURFACE OWNER TAX PARCEL ACRES 17.010 J LESLIE-DAYLE NORTH WHITEHEAD, BARBARA M, NORTH & 05-03-19 \$31 CAROLYN SUE DULANEY RUSSELL REED, BARBARA JOANN REED, DONALD R. REED, 05-03-19.1 17.010 \$32 REBECCA REED & CUFFORD C REED JR 17.010 \$33 J LESUE-DAYLE NORTH WHITEHEAD 05-03-19.2 \$34 BRANDON G & GABRELLE I CUNNINGHAM 05-03-3.1 10.231 LYDIA BROOKOVER 05-03-03 53.519 535 90.000 05-03-01 536 GROVER LCOX, HOLLY D, COX & MAYME WILLISON \$37 TERRY GRANT WARD 05-01-03 66.000 538 RICH SIGS ITD 05-01-02 24.000 05-01-01 54.000 539 **IOHN P & BRENDA J RIGGS** RICKY G SMITH, BRENDA G SMITH, MELISSA GIBSON, 07-10-36.6 1.820 540 AMY MILLER & STEPHANIE SMITH JED HUNTER BATES, EVELYN MARIE BATES & BEVERLY ANN BATES 07-10-36.5 8.580 \$41 547 JED H & MARIE BATES 07-10 35.3 17.100 600.097 HEARTWOOD FORESTLAND FUND IV LIMITED PARTNERSHIP \$43 07-10-18A \$44 JED & EVELYN BATES 07-11-51 5.554 112.250 545 MICHAEL BLAINE BEAGLE 07-11-48 04-07-05 3,500 546 JOHN P & BRENDA J RIGGS \$47 CHRISTOPHER G. HALL & CURTIS M. HALL, VICKI E. NAZELROD, 04-02-02 27,500 KATHY BAYLESS, ROCKIE HALL, MAX E. HALL & JULIE G. EFAW 04-02-03 84.000 MAX HALL & LINDA HALL, \$48 CHRISTOPHER G. HALL & CURTIS M. HALL 549 JOHN P & BRENDA J RIGGS 04-04-05 58 500 JOHN P & BRENDA J RIGGS 04-04-06 39.0 \$50 04-04-13 42,500 CHRISTOPHER G. HALL & CURTIS M. HALL \$51 10,000 552 CHRISTOPHER G. HALL & CURTIS M. HALL 04-04-14 04-04-19 53.000 \$53 MATTHEW F & JOANNESMITH DAVID A. FLEMING, BRYAN D FLEMING, 04-04-23 90.520 \$54 AARON E. FLEMING & PATRICK T. FLEMING 555 WILLIAM H & DONNA M JEWELL LIFE EST 04-04-37 9.104 ROGER A & DEBRA L DAVIS 04-04-37.2 12.180 556 04-04-37.1 12,180 557 SHERYL M MURDOCK \$58 MICHAEL G FOX & JAMY J FRYE 04-04-35 32,000 04-07-45 60.000 SETH LEO STEELE, DAVID HOOPER, \$59 MICHAELS, HOOPER & DAVID M, HOOPER 13,400 \$60 NANCY C. STEWART & MICHAEL S. HOOPER 04-04-44 \$61 WILLIAM HJEWELL 64-04-43 6.700 04-04-40 6.700 WILLIAM H JEWELL 562 04-04-42 6,700 563 **RICHARD F HART** 564 WILLIAM HJEWELL 04-04-38 6.700 565 WILLIAM H JEWELL 04-04-39 6.700 04-04-41 20.100 D.E. HOOPER, MICHAELS, HOOPER, DAVID M. HOOPER. 566 NANCY C. STEWART & SETH LED STEELE ROBERT TIMOTHY GUMM & USA DAWN GUMM 04-04-24 51,000 567



P.S. David I Jacks

Jay Bee Oil & Gas

DRILLING

into the futur

	UPERATUR'S WELL #: P7S2U	WELL PLAT
	DISTRICT LAFAYETTE	PAGE 3 OF 3
	COUNTY PLEASANTS	DATE: 04/30/2021
re	STATE: WV	

<u>12/1</u>0/2021

P7S2U

RECEIVED Office of Oil and Gas

;

NOV 0 2 2021

WV Department of Environmental Protection

WELL SITE SAFETY PLAN

DMA 4/23/21

JAY-BEE OIL & GAS, INC

Exhibit 2A

JayBee Oil & Gas Inc. 3570 Shields Hill Rd. Cairo, WV 26337

RESIDENCES WITHIN 2,000 FEET OF P7 WELL PAD

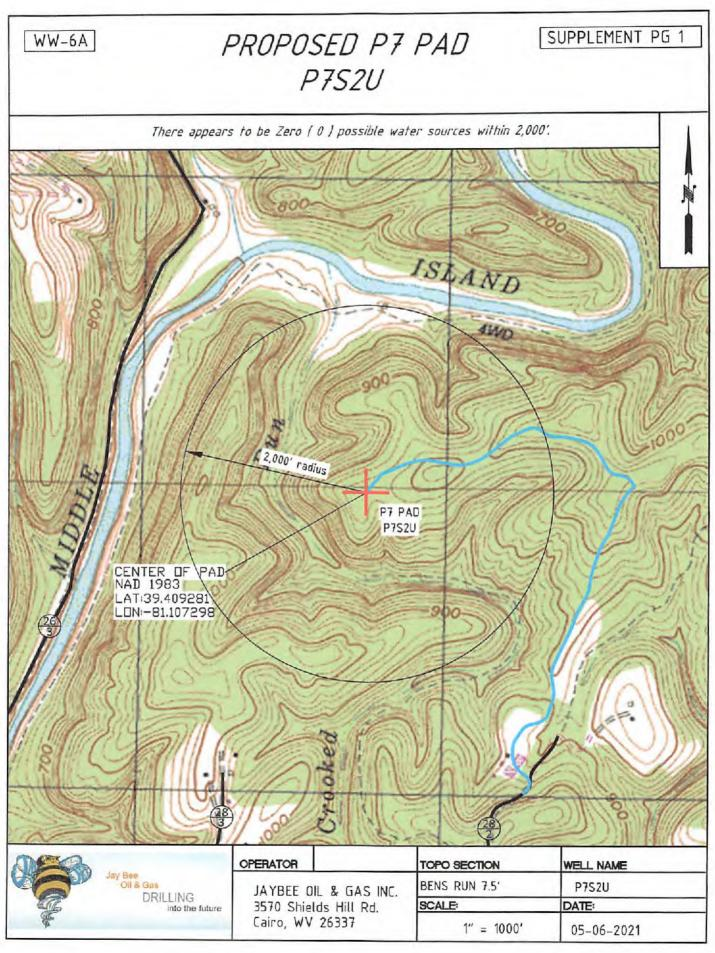
Well: P7S2U District: Lafayette County: Pleasants State: WV

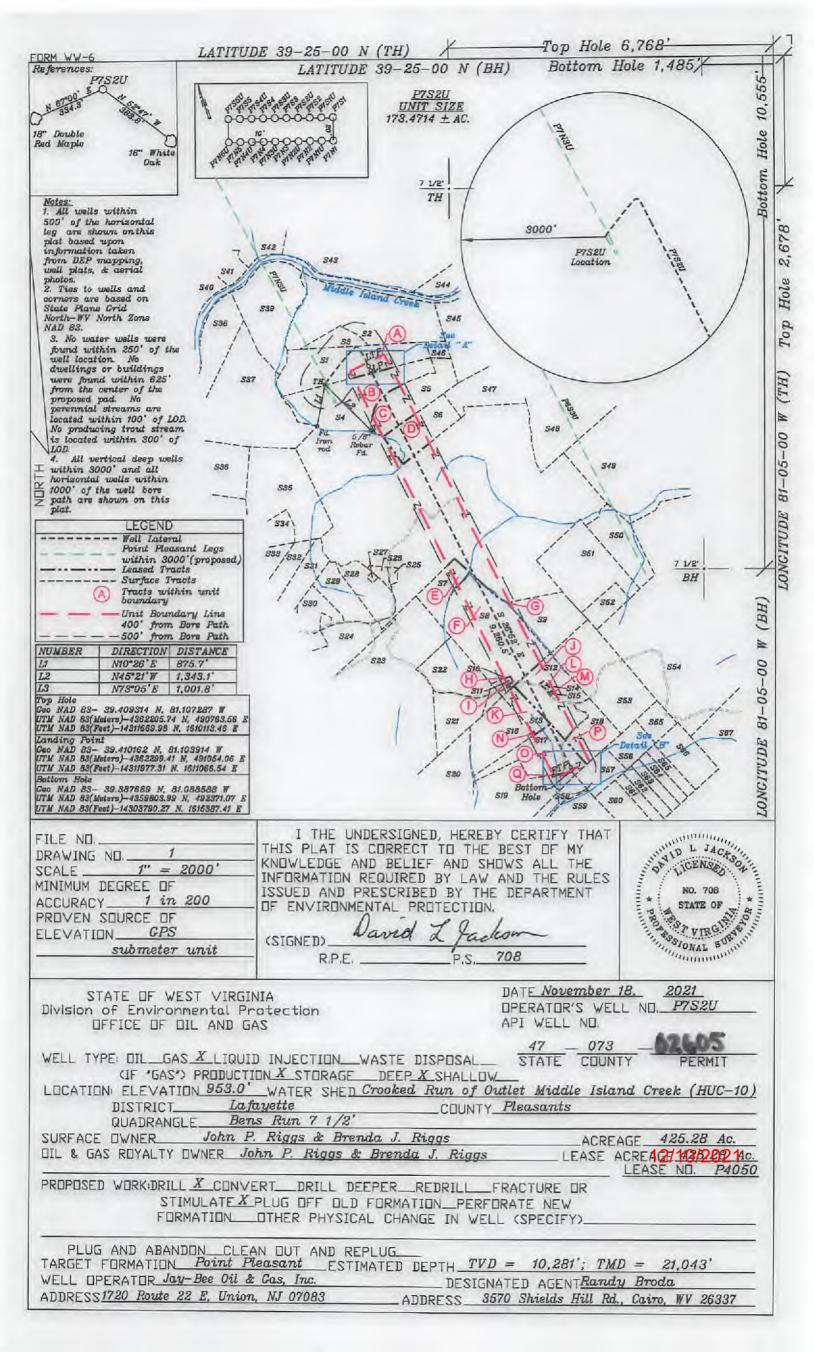
There appears to be Zero (0) Residences within 1,500 feet of the center of well pad for the above referenced well location.

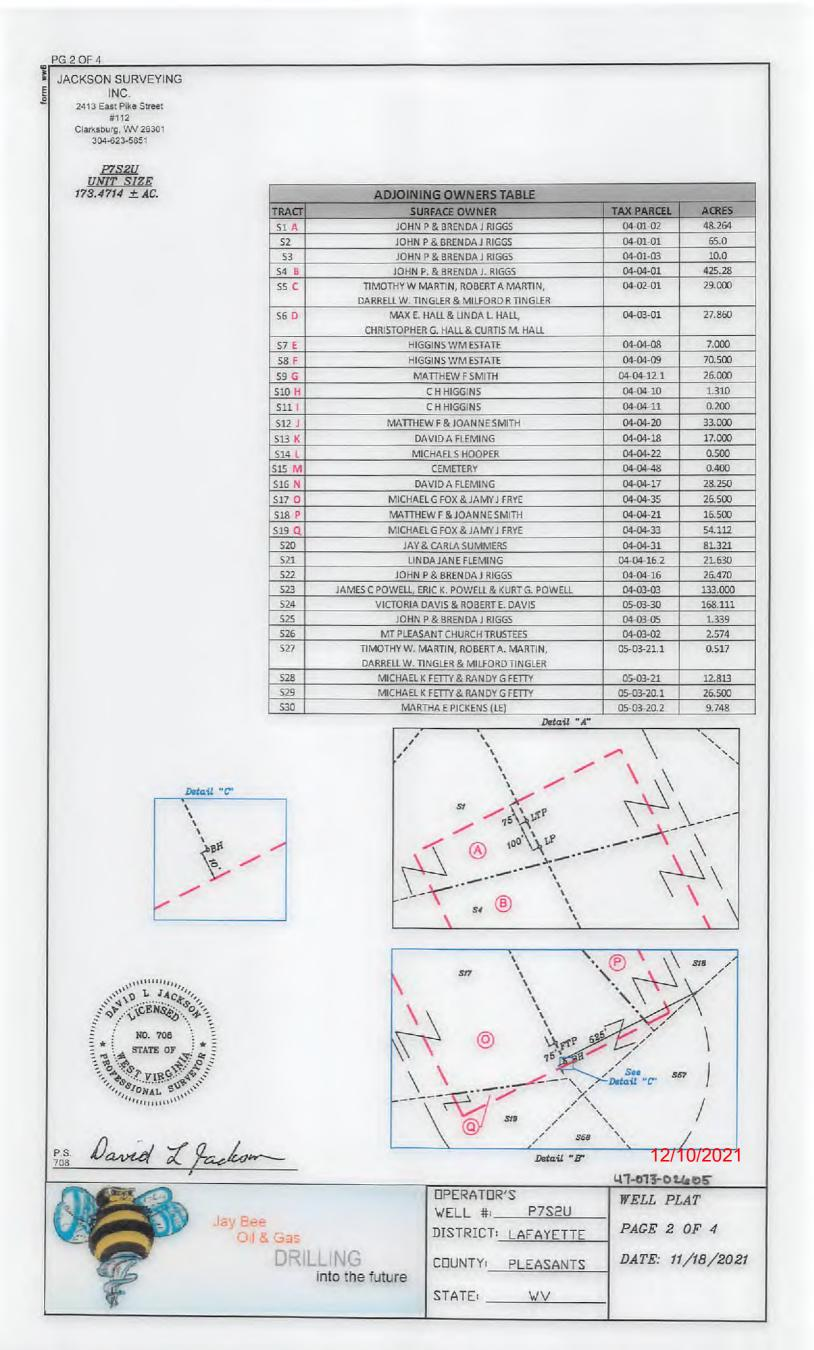
RECEIVED Office of Oil and Gas

NOV **02** 2021

WV Department of Environmental Protection







LULI

WWB JACKSON SURVEYING INC. 2413 East Pike Street #112 Clarksburg, WV 26301 304-623-5851

<u>P7S2U</u> <u>UNIT SIZE</u> 173.4714 ± AC.

	ADJOINING OWNERS TABLE	The second second	
RACT	SURFACE OWNER	TAX PARCEL	ACRES
\$31	J LESLIE-DAYLE NORTH WHITEHEAD, BARBARA M. NORTH & CAROLYN SUE DULANEY	05-03-19	17.010
\$32	RUSSELL REED, BARBARA JOANN REED, DONALD R. REED, REBECCA REED & CLIFFORD C REED JR	05-03-19.1	17.010
\$33	J LESLIE-DAYLE NORTH WHITEHEAD	05-03-19.2	17.010
\$34	BRANDON G & GABRELLE I CUNNINGHAM	05-03-3.1	10.231
\$35	LYDIA BROOKOVER	05-03-03	53.519
\$36	GROVER L COX, HOLLY D. COX & MAYME WILLISON	05-03-01	90.000
\$37	TERRY GRANT WARD	05-01-03	66.000
\$38	RICH SIGS LTD	05-01-02	24.000
\$39	JOHN P & BRENDA J RIGGS	05-01-01	54.000
S40	RICKY G SMITH, BRENDA G SMITH, MELISSA GIBSON, AMY MILLER & STEPHANIE SMITH	07-10-36.6	1.820
S41	JED HUNTER BATES, EVELYN MARIE BATES & BEVERLY ANN BATES	07-10-36.5	8.580
S42	JED H & MARIE BATES	07-10-36.3	17.100
543	HEARTWOOD FORESTLAND FUND IV LIMITED PARTNERSHIP	07-10-18A	600.097
S44	JED & EVELYN BATES	07-11-51	5.564
S45	MICHAEL BLAINE BEAGLE	07-11-48	112.250
S46	JOHN P & BRENDA J RIGGS	04-02-05	3.500
S47	CHRISTOPHER G. HALL & CURTIS M. HALL, VICKI E. NAZELROD, KATHY BAYLESS, ROCKIE HALL, MAX E. HALL & JULIE G. EFAW	04-02-02	27.500
548	MAX HALL & LINDA HALL, CHRISTOPHER G. HALL & CURTIS M. HALL	04-02-03	84.000
S49	JOHN P & BRENDA J RIGGS	04-04-05	58.500
\$50	JOHN P & BRENDA J RIGGS	04-04-05	39.0
\$51	CHRISTOPHER G. HALL & CURTIS M. HALL	04-04-13	42.500
\$52	CHRISTOPHER G. HALL & CURTIS M. HALL	04-04-14	10.000
\$53	MATTHEW F & JOANNE SMITH	04-04-19	53.000
\$54	DAVID A. FLEMING, BRYAN D FLEMING, AARON E. FLEMING & PATRICK T. FLEMING	04-04-23	90.520
\$55	WILLIAM H & DONNA M JEWELL LIFE EST	04-04-37	9.104
\$56	ROGER A & DEBRA L DAVIS	04-04-37.2	12.180
\$57	SHERYL M MURDOCK	04-04-37.1	12.180
\$58	MICHAEL G FOX & JAMY J FRYE	04-04-36	32.000
\$59	SETH LEO STEELE, DAVID HOOPER, MICHAEL S. HOOPER & DAVID M. HOOPER	04-07-45	60.000
\$60	NANCY C. STEWART & MICHAEL S. HOOPER	04-04-44	13.400
S61	WILLIAM H JEWELL	04-04-43	6.700
562	WILLIAM H JEWELL	04-04-40	6.700
S63	RICHARD F HART	04-04-42	6.700
\$64	WILLIAM H JEWELL	04-04-38	6.700
S65	WILLIAM H JEWELL	04-04-39	6.700
S66	D.E. HOOPER, MICHAEL S. HOOPER, DAVID M. HOOPER, NANCY C. STEWART & SETH LEO STEELE	04-04-41	20.100
\$67	ROBERT TIMOTHY GUMM & LISA DAWN GUMM	04-04-24	51.000
-		and the second second	



David I Jackson P.S. 708

Jay Bee Oil & Gas

DRILLING

into the future

12/10/2021

OPERATOR'S WELL #: ____ P7S2U DISTRICT: LAFAYETTE COUNTY: PLEASANTS STATE: WV

47-073-02605 WELL PLAT PAGE 3 OF 4 DATE: 11/18/2021

PG4OF4

wwB

form

JACKSON SURVEYING INC. 2413 East Pike Street #112 Clarksburg, WV 26301 304-623-5851

<u>P7S2U</u> <u>UNIT_SIZE</u> 173.4714 ± AC.

Tracts	District Tax Map/Parcel	Lease #	Lessor, Grantor, etc.
A	04-01-02 04-01-02	P4024 P4024	Jesse M. Barnhart Larry O. Barnhart
AA	04-01-02	P4024 P4024	B. Scott Wolfe, Special Commissioner; c/o Tammy Hammett Smith Pleasants County Special Reciever
A	04-01-02	P4024	Donna L. Brewer
A	04-01-02	P4024	Janet Irene Carrera
A	04-01-02	P4024	Claudia 1. Cline
A	04+01+02	P4024	Sharon Cusick
A	04-01-02	P4024	Kimberly E. Davis
A	04-01-02	P4024	Charles Delong
A	04-01-02	P4024	Deloris (Doris) Delong
A	04-01-02	P4024	William C. "Charlie" Dhanse, Jr.
A	04-01-02	P4024	Donald B. Dutra
A	64-01-02	P4024	Lynn E. Dutra
A	04-01-02	P4024	Harriett M. Fitzgerald
A	04-01-02	P4024	Idella Martin Grimes
A	04-01-02	P4024	Eileen C. Hagen
A	04-01-02	P4024	Thomas D. Herron
A	04-01-02	P4024	Betty Delong Howell
A	04-01-02	P4024	Andrea M. Kulp
A	04-01-02	P4024	Ronald Martin
A	04-01-02	P4024	Russell Martin
A	04-01-02	P4024	Manford Martin
A	04-01-02	P4024	Daniel Martin
A	04-01-02	P4024	George Darwin Martin
A	04-01-02	P4024	John W. Mills
A	04-01-02	P4024	James "Munch" P. Mills
A			
A			
A			
A			
A	04-01-02	P4024	Edward W. Pethtel
A	04-01-02	04-01-02 P4024 Frances Delong Rice	
A	04-01-02	P4024	Darcy Riggs
A	04-01-02	P4024	Melissa Riggs
A	04-01-02	P4024	Randall Riggs
A	04-01-02	P4024	Gabriel Rocchio
A	04-01-02	P4024	Michelle Rocchia
A	04-01-02	P4024	Valerie Russell
A	04-01-02	P4024	Janice Delong Smith
A	04-01-02	P4024	Laura E. (Dutra) Smith
A	04-01-02	P4024	Robert L. Sorsby
A	04-01-02	P4024	Claresa Tabor Sorsby
A	04-01-02	P4024	Melanie Elizabeth Sorsby
A	04-01-02	P4024	Sally Virginia Sorsby
A	04-01-02	P4024	Judith Ann Sorsby-Kesner
A	04-01-02	P4024	Sean R. Starrett
A	04-01-02	P4024	Donna J. Stine
A	04-01-02	P4024	Mark S. Stine
A	04-01-02	P4024	Eileen Martin Tingler
A	04-01-02	P4024 P4024	Anthony D. Vonstetten Jay-Bee Royalty, LLC; Purchased from John E. Martin, Sr.
A	04-01-02	P4024	Jay-Bee Royalty, LLC; Purchased from Lynne Ann Morton
A	04-01-02	P4024	Jay-Bee Royalty, LLC: JBR purchased from Gail Martin
В	04-04-01	P4057	John P. & Brenda J.Riggs
B	04-04-p/o 01	P4057	JBR purchased a porton of John P. Riggs & Brenda J. Riggs
B	04-04-p/a 01	94050	John P. & Brenda J. Riggs
8	04-04-p/o 01	P4050	JBR purchased a porton of John P. Riggs & Brenda J. Riggs
В	04-04-p/o 01	P4050T	John P. & Brenda J. Riggs
В	04-04-p/o 01	P4065	John P. & Brenda J. Riggs
в	04-04-p/o 01	P4065	JBR purchased a porton of John P. Riggs & Brenda J. Riggs
C	04-02-01	P4110	Melissa Ann Beard
C	04-02-01	P4110	John Kevin Campbell
C	04-02-01	P4110	Craig Malone Campbell
C	04-02-01	P4110	Kirk Ogden Campbell

c 94400 Gene C. Samplell c 94202 9410 Mary Colum Kay c 94202 9410 Mary Colum Kay c 94202 9410 Connic K. Camplell c 94202 9410 Diame Rodend c 94202 9410 Preterick V. Keel, Jr. 0 94203 Pa109 Clinitut C. Hall, Jr. 0 94204 Pa109 Clinitut C. Hall, Jr. 0 94204 Pa109 Diata K. Infel Hall 1 94468 Pa119 Jay-Bee Royally, LC: Purchased from Churdes Rand 1 944648 Pa119 Jay-Bee Royally, LC: Purchased from Arres 1 944649 Pa119 Jay-Bee Royally, LC: Purchased from Arres 1 944649 Pa119 Jay-Bee Royally, LC: Purchased from Arres 1 944649 Pa119 Jay-Bee Royally, LC: Purchased from Arres 1 944649 Pa119 Jay-Bee Royally, LC: Purchased from Arres 1 944649 Pa119 Jay-Bee Royally, LC: Purchased from Arre	Tracts	District Tax Map/Parcel	Lense II	Lessor, Grantor, etc.
C 94201 P410 Debank Royand Darel C 942041 P410 William Cohel Cotten-Peter C 942041 P410 Diane Rowland C 942041 P410 Diane Rowland C 942041 P410 Diane Rowland 0 9420421 P410 Diane Rowland 0 9420421 P410 Diane Rowland 0 9420421 P410 Diane Rowland 0 942042 P410 Diane Rowland 1 944042 P410 Diane Rowland 1 944042 P4105 Jay-Bee Royally, LLC: Purchased from Jones 1 9444042 P4115 Jay-Bee Royally, LC: Purchased from Jones 1 9444042 P4115 Jay-Bee Royally, LC: Purchased from Charles Raud 1 9444042 P4115 Jay-Bee Royally, LC: Purchased from Charles Raud 1 9444042 P4115 Jay-Bee Royally, LC: Purchased from Charles Raud 1 9444042 P4115 Jay-Bee Royally, LC: Purchased from Jon		and the second se		Gene C. Campbell
C 9429-01 24190 William Carbell Contact-Poter C 9429-01 94100 Donnis K. Campbell C 9429-01 94100 Poteciek V. Reed, J. D 96405-01 94101 Preveniek V. Reed, J. D 96405-01 94103 Jay-Bee Royally, LIC: Parchased from Charles Rand D 96405-02 94115 Jay-Bee Royally, LIC: Parchased from Marry Zvattern D 96405-03 94115 Jay-Bee Royally, LIC: Parchased from James C 96404-03 94115 Jay-Bee Royally, LIC: Parchased from James P 96404-03 94115 Jay-Bee Royally, LIC: Parchased from James C 96404-03 94115 Jay-Bee Royally, LIC: Parchased from James F 06404-03 94115 Jay-Bee Royally, LIC: Parchased from James F 06404-03 94115 Jay-Bee Royally, LIC: Parchased from James F 06404-03 94115 Jay-Bee Royally, LIC: Parchased from James F 06404-03 94115 Jay-Bee Royally, LIC: Parchased from James F 06404-03	_			
C 0440-01 94110 Connis K. Campbell C 0440-01 94110 Previewie V. Reed, Jr. 0 0400-02 94110 Previewie V. Reed, Jr. 0 0400-02 94110 Jay-Use Reveally, LIC: Prechased from Markel Hall 0 0400-02 94115 Jay-Use Reveally, LIC: Prechased from James Markal Mall 1 04040-03 94115 Jay-Use Reveally, LIC: Prechased from James Jay-Jay-Use Reveally, LIC: Prechased from James Jay-Use Reveally, LIC: Prechased from James Jay-100 7 0404-02 94115 Jay-Use Reveally, LIC: Prechased from James Jay-100 7 0404-02 94115	С	04-02-01	P4110	
C D put_201 P1100 Dime Rowland D 0462501 P1100 Mark & Linda Hall D 0462501 P1100 Mark & Linda Hall E 0464600 P1115 Jay-Bee Royathy, LLC: Purchased from Charles Rand E 0464600 P1115 Jay-Bee Royathy, LLC: Purchased from Janes E 0464600 P1115 Jay-Bee Royathy, LLC: Purchased from Janes E 0464600 P1115 Jay-Bee Royathy, LLC: Purchased from John Rigg E 0464600 P1115 Jay-Bee Royathy, LLC: Purchased from John Rigg E 0464600 P1115 Jay-Bee Royathy, LLC: Purchased from John Rigg E 0464600 P4115 Jay-Bee Royathy, LLC: Purchased from John Rigg F 0464600 P4115 Jay-Bee Royathy, LLC: Purchased from John Rigg F 046400 P4115 Jay-Bee Royathy, LLC: Purchased from John Rigg F 046400 P4115 Jay-Bee Royathy, LLC: Purchased from John Rigg F 046400 P4115 Jay-Bee Royathy, LLC: Purchased from Johnes F 04640				
C Dirac Col. Period 0 0.060-001 Period Mark & Lindk Hall 0 0.060-001 Period Clinium G. Hall, Jr. 1 0.060-002 Period Simith 11/19/2000 DB 343/533 1 0.060-003 Period Jay-Bee Royalty, LLC: Purchased from Endfeld Trust 1 0.060-003 Period Jay-Bee Royalty, LLC: Purchased from James 1 0.060-003 Period Jay-Bee Royalty, LLC: Purchased from James 1 0.060-03 Period Jay-Bee Royalty, LLC: Purchased from James 1 0.060-03 Period Jay-Bee Royalty, LLC: Purchased from James 1 0.060-03 Period Jay-Bee Royalty, LLC: Purchased from James 1 0.060-03 Period Jay-Bee Royalty, LLC: Purchased from James 1 0.060-04 Period Jay-Bee Royalty, LLC: Purchased from James 1 0.060-02 Period Jay-Bee Royalty, LLC: Purchased from James 1 0.060-02 Period Jay-Bee Royalty, LLC: Purchased from James 1 Jay-Bee Royalty, LLC				
D 0400000 P41000 Marke Linds Hall D 0404000 P4115 Jay-Bee Royalty, LLC: Parchased from Churles Rand, Similar 1/19/2000 P4115 Jay-Bee Royalty, LLC: Parchased from Faultied Trust E 040409 P4115 Jay-Bee Royalty, LLC: Parchased from James E 040409 P4115 Jay-Bee Royalty, LLC: Parchased from James E 040409 P4115 Jay-Bee Royalty, LLC: Parchased from James E 040409 P4115 Jay-Bee Royalty, LLC: Parchased from James E 040409 P4115 Jay-Bee Royalty, LLC: Parchased from James E 040409 P4115 Jay-Bee Royalty, LLC: Parchased from James E 040409 P4115 Jay-Bee Royalty, LLC: Parchased from James F 040409 P4115 Jay-Bee Royalty, LLC: Parchased from James F 040409 P4115 Jay-Bee Royalty, LLC: Parchased from James F 040409 P4115 Jay-Bee Royalty, LLC: Parchased from James F 040409 P4115 Jay-Bee Royalty, LLC: Parchased from James F 040409				
0 0	-			
E 0404-02 94115 Jay-Bee Royalty, LLC: Purchased from Charles Rand Smith /11/9/2002 DB 343/533 E 0404-02 94115 Jay-Bee Royalty, LLC: Purchased from Bradfield Trust DB 343/533 E 0404-02 94115 Jay-Bee Royalty, LLC: Purchased from James Abrahamon Living Trust DB 343/503 E 0404-02 94115 Jay-Bee Royalty, LLC: Purchased from James Abrahamon Living Trust DB 343/503 E 0404-03 94115 Jay-Bee Royalty, LLC: Purchased from James Abrahamon Living Trust DB 343/503 E 0404-02 94115 Jay-Bee Royalty, LLC: Purchased from James Abrahamon Living Trust DB 343/503 F 0404-02 94115 Jay-Bee Royalty, LLC: Purchased from James Abrahamon Living Trust DB 343/503 F 0404-02 94115 Jay-Bee Royalty, LLC: Purchased from James Abrahamon Living Trust DB 343/503 F 0404-02 94115 Jay-Bee Royalty, LLC: Purchased from James Abrahamon Living Trust DB 343/503 F 0404-02 94115 Jay-Bee Royalty, LLC: Purchased from James Abrahamon Living Trust DB 343/503 F 0404-02 94115 Jay-Bee Royalty, LLC: Purchased from James Abrahamon Living Trust DB 343/503 G 0404-019 94115	_	the second s		
Smith 11/12/2020: DB 34/530 E 040409 Pattis Jay-Bee Royalty, LLC: Purchased from Bandheld Trust DB 34/533 E 040409 Pattis Jay-Bee Royalty, LLC: Purchased from James Abcalanason Daving Trust DB 34/505 E 040409 Pattis Jay-Bee Royalty, LLC: Purchased from James Abcalanason Daving Trust DB 34/505 E 040409 Pattis Jay-Bee Royalty, LLC: Purchased from James Abcalanason Daving Trust DB 34/505 E 040409 Pattis Jay-Bee Royalty, LLC: Purchased from James Abcalanason Daving Trust DB 34/505 F 040409 Pattis Jay-Bee Royalty, LLC: Purchased from James Abcalanason Laward from Merge Zavatter F 040409 Pattis Jay-Bee Royalty, LLC: Purchased from James Abcalanason Laward from Merge Zavatter F 040409 Pattis Jay-Bee Royalty, LLC: Purchased from James Abcalanason Laward from Merge Zavatter F 040409 Pattis Jay-Bee Royalty, LLC: Purchased from James Abcalanason Laward from Merge Zavatter G 040412 Pattis Jay-Bee Royalty, LLC: Purchased from James Abcalanason Laward from Merge Zavatter G 040412 Pattis Jay-Bee Royalty, LLC: Purchased from James Abcalanason Laward from Merge Zavat		and the second s		
DB 543/53 DB 543/53 E D404.09 P4115 Jay-Bee Koyathy, LLC Purchased from James- Abrahamson Living Trust DB 343/605 E 0404.08 P4115 Jay-Bee Royathy, LLC Purchased from James- Abrahamson Living Trust DB 343/605 E 0404.08 P4115 Jay-Bee Royathy, LLC Purchased from James- Abrahamson Living Trust DB 343/505 E 0404.09 P4115 Jay-Bee Royathy, LLC Purchased from Charles Rand Smith 11/17/2020. DB 343/203 F 0404.09 P4115 Jay-Bee Royathy, LLC Purchased from James- Abrahamon Living Trust DB 344/505 F 0404.09 P4115 Jay-Bee Royathy, LLC Purchased from James Pariteia Abrahamon Living Trust DB 344/505 F 0404.09 P4115 Jay-Bee Royathy, LLC Purchased from James Pariteia Abrahamon Living Trust DB 344/505 F 0404.09 P4115 Jay-Bee Royathy, LLC Purchased from Jame Rang Pariteia G 0404.09 P4115 Jay-Bee Royathy, LLC Purchased from Jame Rang Pariteia G 0404.09 P4115 Jay-Bee Royathy, LLC Purchased from Jame Rang Pariteia G 0404.12 Jay-Bee Royathy, LLC Purchased from Jame Sam Pariteia G 0404.12 Jay-Bee Royathy, L	1			
E D40409 P4115 Jay-Bee Royathy, LLC: Purchased from James 2016 (3) (6) (6) E 040409 P4115 Jay-Bee Royathy, LLC: Purchased from James 2017 (3) (5) (5) E 040409 P4115 Jay-Bee Royathy, LLC: Purchased from James 2017 (3) (5) (5) E 040409 P4115 Jay-Bee Royathy, LLC: Purchased from James Rean Purtician 2016 (3) (5) (5) E 040409 P4115 Jay-Bee Royathy, LLC: Purchased from James Randh 2017 (2) (5) F 040409 P4115 Jay-Bee Royathy, LLC: Purchased from James Marking 11 (1) (2) F 040409 P4115 Jay-Bee Royathy, LLC: Purchased from James Randh 2018 (2) F 040409 P4115 Jay-Bee Royathy, LLC: Purchased from James Randh 2018 (2) F 040409 P4115 Jay-Bee Royathy, LLC: Purchased from James Randh 2018 (2) F 040409 P4115 Jay-Bee Royathy, LLC: Purchased from James Randh 2018 (2) F 040409 P4115 Jay-Bee Royathy, LLC: Purchased from James Randh 2018 (2) F 040409 P4115 Jay-Bee Royathy, LLC: Purchased from James Randh 2018 (2) F 040412 P4115 Jay-Be	E	64+04-08	P4115	
Image: Constraint of the second state of th				
E 04-04-08 P4115 Jay-Bee Royalty, LLC; Purchased from James Ahazamosa Living Trust DB 343/693 E 04-04-08 P4115 Jay-Bee Royalty, LLC; Purchased from John Riggs D404-08 E 04-04-08 P4115 Jay-Bee Royalty, LLC; Purchased from John Riggs D404-04 E 04-04-08 P4115 Jay-Bee Royalty, LLC; Purchased from Smithed Trust Smith 11/7/1005 D18 343/530 F 04-04-09 P4115 Jay-Bee Royalty, LLC; Purchased from Smithed Trust Smith 11/7/1005 D18 343/530 F 04-04-09 P4115 Jay-Bee Royalty, LLC; Purchased from Jance Advances D18 343/500 F 04-04-09 P4115 Jay-Bee Royalty, LLC; Purchased from Jance Advances D18 343/500 F 04-04-09 P4115 Jay-Bee Royalty, LLC; Purchased from Jance Advances D18 343/500 G 04-04-12.1 P4115 Jay-Bee Royalty, LLC; Purchased from Jance Advances D18 343/503 G 04-04-12.1 P4115 Jay-Bee Royatty, LLC; Purchased from Jance Advances D18 343/503 G 04-04-12.1 P4115 Jay-Bee Royatty, LLC; Purchased from Jance Advances D18 343/503 G	E	04-04-08	P4115	
International Link Trust DB 343/033 F 04-04-08 P4115 Jay-Bee Royally, LLC? Purchased from John Riggs F 04-04-08 P4115 Jay-Bee Royally, LLC? Purchased from John Riggs F 04-04-09 P4115 Jay-Bee Royally, LLC? Purchased from John Riggs F 04-04-09 P4115 Jay-Bee Royally, LLC? Purchased from Janes JB JB JB JB JB F 04-04-09 P4115 JAy-Bee Royally, LLC? Purchased from Janes JB JB JB JB JB F 04-04-09 P4115 JAy-Bee Royathy, LLC? Purchased from Janes JB 04-04-09 P4115 JAy-Bee Royathy, LLC? Purchased from Janes JB 04-04-09 P4115 JAy-Bee Royathy, LLC? Purchased from Janes JB 04-04-12.1 P4115 JBy-Bee Royathy, LLC? Purchased from Janes JB 04-04-12.1 P4115 JBy-Bee Royathy, LLC? Purchased from Janes JB 04-04-12.1 P4115 JBy-Bee Royathy, LLC? Purchased from Janes JB JBy-Bee Royathy, LLC? Purchased f				
F 04-04-08 P4115 Jay-Bee Royally, LLC; Purchased from John Riggs F 04-04-08 P4115 Jay-Bee Royally, LLC; Purchased from John Riggs F 04-04-08 P4115 Jay-Bee Royally, LLC; Purchased from Charles Rand F 04-04-09 P4115 Jay-Bee Royally, LLC; Purchased from John Riggs F 04-04-09 P4115 Jay-Bee Royally, LLC; Purchased from John Riggs F 04-04-09 P4115 Jay-Bee Royally, LLC; Purchased from John Riggs F 04-04-09 P4115 Jay-Bee Royally, LLC; Purchased from John Riggs F 04-04-09 P4115 Jay-Bee Royally, LLC; Purchased from John Riggs F 04-04-09 P4115 Jay-Bee Royally, LLC; Purchased from John Riggs F 04-04-09 P4115 Jay-Bee Royally, LLC; Purchased from John Riggs G 04-04-12 P4115 Jay-Bee Royally, LLC; Purchased from John Riggs G 04-04-12.1 P4115 Jay-Bee Royally, LLC; Purchased from John Riggs G 04-04-12.1 P4115 Jay-Bee Royally, LLC; Purchased from John Riggs G 04-04-12.1	£	04-04-08	P4115	
Image: Constraint of the state of	-		-	
E 04-04-08 P4115 Jay-Bee Royathy, LLC: Purchased from Charles Rend E 04-04-09 P4115 Jay-Bee Royathy, LLC: Purchased from Charles Rend F 04-04-09 P4115 Jay-Bee Royathy, LLC: Purchased from Charles Rend F 04-04-09 P4115 Jay-Bee Royathy, LLC: Purchased from Jance F 04-04-09 P4115 Jay-Bee Royathy, LLC: Purchased from Jance F 04-04-09 P4115 Jay-Bee Royathy, LLC: Purchased from Jance F 04-04-09 P4115 Jay-Bee Royathy, LLC: Purchased from Jance F 04-04-09 P4115 Jay-Bee Royathy, LLC: Purchased from Jance G 04-04-12 P4115 Jay-Bee Royathy, LLC: Purchased from Jance G 04-04-12 P4115 Jay-Bee Royathy, LLC: Purchased from Jance G 04-04-12 P4115 Jay-Bee Royathy, LLC: Purchased from Jance G 04-04-12 P4115 Jay-Bee Royathy, LLC: Purchased from Jance G 04-04-12 P4115 Jay-Bee Royathy, LLC: Purchased from Jance Patricia G 04-04-12 P4115 Jay-Bee Royath	Ł	04-04-08	P4115	
E 04-04-02 P4115 Heris of Domois: Zavattere F 04-04-02 P4115 Jay-Bec Roynthy, LLC Purchased from Charles Rand, Smith 11/17/2020. DB 3/a/508 F 04-04-02 P4115 Jay-Bec Roynthy, LLC Purchased from Mercy Zavattere DB 3/a/608 F 04-04-02 P4115 Jay-Bec Roynthy, LLC; Purchased from Janues Alg/608 F 04-04-02 P4115 Jay-Bec Roynthy, LLC; Purchased from Janues Alg/608 F 04-04-02 P4115 Jay-Bec Roynthy, LLC; Purchased from Janues Alg/608 F 04-04-02 P4115 Jay-Bec Roynthy, LLC; Purchased from Janues Alg/608 G 04-04-02 P4115 Jay-Bec Roynthy, LLC; Purchased from Saune Particia Morrison DB 3/a/f/008 G 04-04-02 P4115 Jay-Bec Roynthy, LLC; Purchased from Janues Alg/608 G 04-04-12 P4115 Jay-Bec Roynthy, LLC; Purchased from Janues Alg/608 G 04-04-12 P4115 Jay-Bec Roynthy, LLC; Purchased from Janues Alg/608 G 04-04-12 P4115 Jay-Bec Roynthy, LLC; Purchased from Janues Alg/608 G 04-04-12 P4115 Jay-Bec Roynthy, LLC; Purchased from Jaluhr Rigg	Ē	04.04.02	DA115	
F 64/64/05 P4115 Jay-Bee Royathy, LLC; Purchased from Charles Rand Smith 11/17/2020. DB 343/530 F 64/64/05 P4115 Jay-Bee Royathy, LLC; Purchased from Mercy Zavatter DB 343/531 F 64/64/05 P4115 Jay-Bee Royathy, LLC; Purchased from Jamos Akalamson Living, Trust DB 343/533 F 64/64/05 P4115 Jay-Bee Royathy, LLC; Purchased from Jamos Akalamson Living, Trust DB 343/503 F 64/64/06 P4115 Jay-Bee Royathy, LLC; Purchased from Jamos Akalamson Living, Trust DB 343/503 G 04/64/12.1 P4115 Jay-Bee Royathy, LLC; Purchased from Charles Rand Smith 11/17/2020. DB 343/503 G 04/64/12.1 P4115 Jay-Bee Royathy, LLC; Purchased from Charles Rand Smith 11/17/2020. DB 343/633 G 04/64/12.1 P4115 Jay-Bee Royathy, LLC; Purchased from Mercy Zavatter DB 343/608 G 04/64/12.1 P4115 Jay-Bee Royathy, LLC; Purchased from Mercy Zavatter DB 343/608 G 04/64/12.1 P4115 Jay-Bee Royathy, LLC; Purchased from Jane Rgs databased from Jane Rgs G 04/64/12.1 P4115 Jay-Bee Royathy, LLC; Purchased from Jane Rgs databased from Jane Rgs G 04/64/12.1 P4115 <		the second s	and the second division of the second divisio	
Smith 1/1/12/2020 DB 343/533 F 04-04-09 P4115 Jay-Bec Royathy, LLC Purchased from Endited Trust DB 343/533 F 04-04-09 P4115 Jay-Bec Royathy, LLC; Purchased from Marce DB 343/606 F 04-04-09 P4115 Jay-Bec Royathy, LLC; Purchased from Jance Abealamson Living, Trust DB 343/603 F 04-04-09 P4115 Jay-Bec Royathy, LLC; Purchased from Jance B 344/603 F 04-04-09 P4115 Jay-Bec Royathy, LLC; Purchased from Jance B 344/603 G 04-04-12.1 P4115 Jay-Bec Royathy, LLC; Purchased from Jance B 344/603 G 04-04-12.1 P4115 Jay-Bec Royathy, LLC; Purchased from Mercy Zavature DB 343/603 G 04-04-12.1 P4115 Jay-Bec Royathy, LLC; Purchased from Jance AbenJameson Living, Trust DB 343/613 G 04-04-12.1 P4115 Jay-Bec Royathy, LLC; Purchased from Jance AbenJameson Living, Trust DB 343/613 G 04-04-12.1 P4115 Jay-Bec Royathy, LLC; Purchased from Jance AbenJameson Living, Trust DB 343/613 G 04-04-12 P4115 Jay-Bec Royathy, LLC; Purchased from Jance AbenJameson Living, Trust DB 343/613 G 04-04-10 P4115<				
DB 343/533 F D4 04 04 09 P4115 Jay-Bee Royathy, LLC, Purchased from Jame's Abrianson Living Trust DB 343/608 F D4 04 04 09 P4115 Jay-Bee Royathy, LLC, Purchased from Jame's Abrianson Living Trust DB 343/603 F D4 04 02 9 P4115 Jay-Bee Royathy, LLC, Purchased from Jam Riggs G D4 04 02 9 P4115 Jay-Bee Royathy, LLC, Purchased from Marking Riggs G D4 04 02 9 P4115 Jay-Bee Royathy, LLC, Purchased from Charles Raud. G D4 04 02 9 P4115 Jay-Bee Royathy, LLC, Purchased from Charles Raud. G D4 04 02 9 P4115 Jay-Bee Royathy, LLC, Purchased from James Abrianamon Living Trust DB 343/530 G D4 04 04 12 1 P4115 Jay-Bee Royathy, LLC, Purchased from James Abrianamon Living Trust DB 343/503 G D4 04 04 12 1 P4115 Jay-Bee Royathy, LLC, Purchased from James Abrianamon Living Trust DB 343/503 G D4 04 04 12 1 P4115 Jay-Bee Royathy, LLC, Purchased from James Abrianamon Living Trust DB 343/503 H O4 04 10 12 1415 Jay-Bee Royathy, LLC, Purchased from James Abrianamon Living Trust DB 343/503 H D4 04 04 10 12 1415 Jay-Bee Royath		412.44	1.000	
F G4 64 39 P4115 Jay-Bee Royathy, LLC: Purchased from Merey Zavatter DB 343/608 F G4 64 39 P4115 Jay-Bee Royathy, LLC: Purchased from James Aberlammon Living Trant DB 343/605 F G4 64 39 P4115 Jay-Bee Royathy, LLC: Purchased from Jakan Patricia Mortison DB 344/605 F G4 60 49 P4115 Jay-Bee Royathy, LLC: Purchased from Chaine Rags G G O4 04 49 P4115 Jay-Bee Royathy, LLC: Purchased from Chaine Rads Smith 11/07/2020 DB 343/533 G O4-04-12.1 P4115 Jay-Bee Royathy, LLC: Purchased from Mercy Zavatter DB 343/638 G O4-04-12.1 P4115 Jay-Bee Royathy, LLC: Purchased from Jame Rads Aberbannon Long Trant DB 344/605 G O4-04-12.1 P4115 Jay-Bee Royathy, LLC: Purchased from Jame Patricia Mortison DB 344/605 G O4-04-12.1 P4115 Jay-Bee Royathy, LLC: Purchased from Jame Rads Mortison DB 344/605 G O4-04-10 P4115 Jay-Bee Royathy, LLC: Purchased from Jame Rads Mortison DB 344/605 G O4-04-10 P4115 Jay-Bee Royathy, LLC: Purchased from Jame Rads Mortison DB 344/615 H O4-04-10 <thp4115< th=""> Jay-Bee Royathy, LLC: Purchased</thp4115<>	F	04-04-09	P4115	Jay-Bee Royathy, LLC Purchased from Bradfield Trust
DB 342/608 F 04-04-39 P4115 Jay-Bee Royally, LLC; Purchased from James Abrahamson Living Trust DB 343/613 F 04-04-39 P4115 Jay-Bee Royally, LLC; Purchased from John Riggs F 04-04-39 P4115 Jay-Bee Royally, LLC; Purchased from John Riggs G 04-04-39 P4115 Jay-Bee Royally, LLC; Purchased from Charles Rand Smith 11/07/2000 DB 343/503 G 04-04-12.1 P4115 Jay-Bee Royally, LLC; Purchased from Mercy Zavatter DB 343/508 G 04-04-12.1 P4115 Jay-Bee Royally, LLC; Purchased from James Abrahamson Living Trust DB 343/608 G 04-04-12.1 P4115 Jay-Bee Royally, LLC; Purchased from James Abrahamson Living Trust DB 343/608 G 04-04-12.1 P4115 Jay-Bee Royally, LLC; Purchased from James Abrahamson Living Trust DB 343/608 G 04-04-12.1 P4115 Jay-Bee Royally, LLC; Purchased from Mercy Zavatter DB 343/530 G 04-04-12.1 P4115 Jay-Bee Royally, LLC; Purchased from Mercy Zavatter DB 343/530 H 04-04-10 P4115 Jay-Bee Royally, LLC; Purchased from James Abrahamson Living Trust DB 343/633 H 04-04-10 P4115 <th< td=""><td></td><td></td><td></td><td>DB 343/533</td></th<>				DB 343/533
F 04-04-39 P4115 Jay-Bec Royathy, LLC; Purchased from Jamos Abenhamson Living Trust DB 343/615 F 04-04-09 P4115 Jay-Bec Royathy, LLC; Purchased from Jaman Patricia Mortison DB 344/505 G 04-04-09 P4115 Jay-Bec Royathy, LLC; Purchased from Chaine Rand Smith 11/07/2020 G 04-04-12.1 P4115 Jay-Bec Royathy, LLC; Purchased from Chaine Rand Smith 11/07/2020 G 04-04-12.1 P4115 Jay-Bec Royathy, LLC; Purchased from Active Aberbarneous The Chaine Rand Smith 11/07/2020 G 04-04-12.1 P4115 Jay-Bec Royathy, LLC; Purchased from James Aberbarneous The Chaine Rand Smith 11/07/2020 G 04-04-12.1 P4115 Jay-Bec Royathy, LLC; Purchased from James Aberbarneous DB 344/505 G 04-04-12.1 P4115 Jay-Bec Royathy, LLC; Purchased from James Patricia Mortison DB 344/505 G 04-04-12.1 P4115 Jay-Bec Royathy, LLC; Purchased from Chaine Rand Smith 11/07/2020 H 04-04-10 P4115 Jay-Bec Royathy, LLC; Purchased from Chaine Rand Smith 11/07/2020 H 04-04-10 P4115 Jay-Bec Royathy, LLC; Purchased from Jame Patricia Mortison DB 344/505 H 04-04-10 P4115	F	64-04-09	P4115	Jay-Bee Royatly, LLC; Purchased from Mercy Zavattero
Aberlamson Living Trust DB 343/633 F O4 061-59 P4115 Jay-Bee Roynthy, LLC, Purchased from John Riggs F O4 00-59 P4115 Jay-Bee Roynthy, LLC, Purchased from John Riggs G O4 00-59 P4115 Jay-Bee Roynthy, LLC, Purchased from Charles Rand Smith, 11/V/2020 DB 343/533 G O4 00-121 P4115 Jay-Bee Roynthy, LLC, Purchased from Mercy Zavattere DB 343/533 G O4 00-121 P4115 Jay Bee Roynthy, LLC, Purchased from James DB 343/603 G O4 00-121 P4115 Jay Bee Roynthy, LLC, Purchased from James DB 343/603 G O4 00-121 P4115 Jay-Bee Roynthy, LLC, Purchased from James Aberlamson Löving Trust DB 343/603 G O4 00-121 P4115 Jay-Bee Roynthy, LLC, Purchased from James Rand Brith 11/1/2/2020. DB 343/503 H O4 00-10 P4115 Jay-Bee Roynthy, LLC, Purchased from James Rand Brith 11/1/2/2020. DB 343/503 H O4 00-10 P4115 Jay-Bee Roynthy, LLC, Purchased from James Rand Brith 11/1/2/2020. DB 343/503 H O4 00-10 P4115 Jay-Bee Roynthy, LLC, Purchased from James Aberlamson Lawing Trust DB 343/613 H O4 00-10 P4115 <t< td=""><td>_</td><td></td><td></td><td></td></t<>	_			
F 04.04.09 P4115 Jay-Bec Royally, LLC; Purchased from John Riggs F 04.04.09 P4115 Jay-Bec Royally, LLC; Purchased from Chaine Radd Smith. 11/17/2020. DB 343/530 G 04.04.12.1 P4115 Jay-Bec Royally, LLC; Purchased from Chaines Radd Smith. 11/17/2020. DB 343/533 G 04.04.12.1 P4115 Jay-Bec Royally, LLC; Purchased from Mercy Zavattere DB 343/633 G 04.04.12.1 P4115 Jay-Bec Royally, LLC; Purchased from Marcy Zavattere DB 343/633 G 04.04.12.1 P4115 Jay-Bec Royally, LLC; Purchased from James Abacharison Linking Trust DB 343/613 G 04.04.12.1 P4115 Jay-Bec Royally, LLC; Purchased from James Patricia Morrison DB 344/605 G 04.04.12.1 P4115 Jay-Bec Royally, LLC; Purchased from Badied Trust Bars of Donamic Zavattere H 04.04.10 P4115 Jay-Bec Royally, LLC; Purchased from James Radied Trust DB 343/533 H 04.04.10 P4115 Jay-Bec Royally, LLC; Purchased from James Abacharison Linking Trust DB 343/613 H 04.04.10 P4115 Jay-Bec Royally, LLC; Purchased from James Abacharison Linking Trust DB 343/613 H 04.04.10 P4115 Jay-Bec R	F	04-04-09	P4115	
Morrison DB 34/4/005 F O4 04 03 P4115 Jay-Bee Royatily, LLC; Purchased from Jahn Riggs G O4-04-12.1 P4115 Jay-Bee Royatily, LLC; Purchased from Clarice Rand Smith 11/1/2020 DB 343/533 G O4-04-12.1 P4115 Jay-Bee Royatily, LLC; Purchased from Mercy Zavattere DB 343/608 G O4-04-12.1 P4115 Jay-Bee Royatily, LLC; Purchased from James Aberlammon Living Trust DB 343/608 G O4-04-12.1 P4115 Jay-Bee Royatily, LLC; Purchased from James Aberlammon Living Trust DB 343/608 G O4-04-12.1 P4115 Jay-Bee Royatily, LLC; Purchased from James Aberlammon Living Trust DB 343/603 G O4-04-12.1 P4115 Jay-Bee Royatily, LLC; Purchased from Gavattere Bis 347/603 H O4-04-10 P4115 Jay-Bee Royatily, LLC; Purchased from Mercy Zavattere DB 343/608 H O4-04-10 P4115 Jay-Bee Royatily, LLC; Purchased from James Aberlammon Living Trust DB 343/533 H O4-04-10 P4115 Jay-Bee Royatily, LLC; Purchased from Mercy Zavattere DB 343/608 H O4-04-10 P4115 Jay-Bee Royatily, LLC; Purchased from James Aberlammon Living Trust DB 343/533 H O4-04-10	-			
r 64.04.09 P4115 Jay-Bee Royathy, LLC: Purchased from John Riggs r 64.04.09 P4115 Jay-Bee Royathy, LLC: Purchased from Charles Rand Smith 11/17/2020 DB 343/530 G 04-04-12.1 P4115 Jay-Bee Royathy, LLC: Purchased from Marcy Zavattere DB 343/533 G 04-04-12.1 P4115 Jay-Bee Royathy, LLC: Purchased from James Abrahamson Linking Trust DB 343/633 G 04-04-12.1 P4115 Jay-Bee Royathy, LLC: Purchased from James Abrahamson Linking Trust DB 343/635 G 04-04-12.1 P4115 Jay-Bee Royathy, LLC: Purchased from James Abrahamson Linking Trust DB 343/635 G 04-04-12.1 P4115 Jay-Bee Royathy, LLC: Purchased from Chailes Rand Smith 11/17/2020 H 04-04-10 P4115 Jay-Bee Royathy, LLC: Purchased from Badiked Trust DB 343/533 H 04-04-10 P4115 Jay-Bee Royathy, LLC: Purchased from James Abrahamson Linking Trust DB 343/533 H 04-04-10 P4115 Jay-Bee Royathy, LLC: Purchased from James Abrahamson Linking Trust DB 343/533 H 04-04-10 P4115 Jay-Bee Royathy, LLC: Purchased from James Abrahamson Linking Trust DB 343/533 H 04-04-10 P4115	F.	04-04-09	P4115	
F Outsdags P4115 Herrs of Domain Zavattere G 94-04-12.1 P4135 Jay-Bee Royatily, LJC; Purchased from Charles Rand Smith 11/17/2020 DB 343/533 G 94-04-12.1 P4135 Jay-Bee Royatily, LLC; Purchased from Manifeld Trust DB 343/533 G 94-04-12.1 P4135 Jay-Bee Royatily, LLC; Purchased from James Abrihamison Living Trust DB 343/633 G 94-04-12.1 P4135 Jay-Bee Royatily, LLC; Purchased from James Abrihamison Living Trust DB 343/633 G 94-04-12.1 P4135 Jay-Bee Royatily, LLC; Purchased from Charles Rand Smith 11/12/1020 G 94-04-12.1 P4135 Jay-Bee Royatily, LLC; Purchased from Charles Rand Smith 11/12/1020 G 94-04-12.1 P4135 Jay-Bee Royatily, LLC; Purchased from Charles Rand Smith 11/12/1020 H 04-04-10 P4135 Jay-Bee Royatily, LLC; Purchased from James Abrihamson Living Trust DB 343/613 H 04-04-10 P4135 Jay-Bee Royatily, LLC; Purchased from James Abrihamson Living Trust DB 343/613 H 04-04-10 P4135 Jay-Bee Royatily, LLC; Purchased from Charles Rand Smith 11/12/12/2000 H 04-04-11 P4135 Jay-Bee Royatily,	-		Pitter	
G 94-04-12.1 P4115 Jay-Bee Royathy, LLC; Purchased from Bradheld Trust DB 343/533 G 04-04-12.1 P4115 Jay-Bee Royathy, LLC; Purchased from Mercy Zavatter DB 343/633 G 04-04-12.1 P4115 Jay-Bee Royathy, LLC; Purchased from Mercy Zavatter DB 343/605 G 04-04-12.1 P4115 Jay-Bee Royathy, LLC; Purchased from James Abrahamion Lking Trust DB 343/605 G 04-04-12.1 P4115 Jay-Bee Royathy, LLC; Purchased from James Abrahamion LKing Trust DB 343/605 G 04-04-12 P4115 Jay-Bee Royathy, LLC; Purchased from James Abrahamion LKing Trust DB 343/605 H 04-04-10 P4115 Jay-Bee Royathy, LLC; Purchased from Chailes Rand Smith 11/12/2020 DB 343/605 H 04-04-10 P4115 Jay-Bee Royathy, LLC; Purchased from Mercy Zavatter DB 343/505 H 04-04-10 P4115 Jay-Bee Royathy, LLC; Purchased from James Abrahamion Lking Trust DB 343/603 H 04-04-10 P4115 Jay-Bee Royathy, LLC; Purchased from James Abrahamion Lking Trust DB 343/603 H 04-04-10 P4115 Jay-Bee Royathy, LLC; Purchased from James Abrahamion Lking Trust DB 343/603 H 04-04-11 <thp4115< th=""> Jay-Bee Ro</thp4115<>				
Smith 11/12/2020 DB 343/330 G 04-04-12.1 P4115 Jay-Bee Royally, LLC; Purchased from Mercy Zavatter DB 343/633 G 04-04-12.1 P4115 Jay Bee Royally, LLC; Purchased from James Abrahamson Living Trust DB 343/603 G 04-04-12.1 P4115 Jay-Bee Royally, LLC; Purchased from Jame Patricia Morrison DB 344/305 G 04-04-12.1 P4115 Jay-Bee Royally, LLC; Purchased from Jame Patricia Morrison DB 344/305 G 04-04-12.1 P4115 Jay-Bee Royally, LLC; Purchased from Jame Patricia Morrison DB 344/305 H 04-04-10 P4115 Jay-Bee Royally, LLC; Purchased from James Abrahamson Living Trust DB 343/613 H 04-04-10 P4115 Jay-Bee Royally, LLC; Purchased from James Abrahamson Living Trust DB 343/613 H 04-04-10 P4115 Jay-Bee Royally, LLC; Purchased from James Abrahamson Living Trust DB 343/613 H 04-04-10 P4115 Jay-Bee Royally, LLC; Purchased from James Abrahamson Living Trust DB 343/613 H 04-04-10 P4115 Jay-Bee Royally, LLC; Purchased from James Abrahamson Living Trust DB 343/613 H 04-04-11 P4115 Jay-Bee Royally, LLC; Purchased from John Riggs I				
G 04-04-12.1 P4115 Jay-Bee Royathy, LLC: Purchased from Bradfield Trust G 04-04-12.1 P4115 Jay-Bee Royathy, LLC: Purchased from Mercy Zavatter DB 94-04-12.1 P4115 Jay-Bee Royathy, LLC: Purchased from Jacan Patricia G 04-04-12.1 P4115 Jay-Bee Royathy, LLC: Purchased from Jacan Patricia G 04-04-12.1 P4115 Jay-Bee Royathy, LLC: Purchased from Jacan Patricia G 04-04-12.1 P4115 Jay-Bee Royathy, LLC: Purchased from Jacan Patricia H 04-04-10 P4115 Jay-Bee Royathy, LLC: Purchased from Jacan Patricia H 04-04-10 P4115 Jay-Bee Royathy, LLC: Purchased from Jacan Patricia H 04-04-10 P4115 Jay-Bee Royathy, LLC: Purchased from Jacan Patricia H 04-04-10 P4115 Jay-Bee Royathy, LLC: Purchased from Marcy Zavatter DB Jay-Bee Royathy, LLC: Purchased from Jacan Patricia Morrison DB H 04-04-10 P4115 Jay-Bee Royathy, LLC: Purchased from San Patricia H 04-04-10 P4115 Jay-Bee Royathy, LLC: Purchased from Chales Rand M 04-04-11 P4115 Jay-Bee Royathy, LLC: Purchased from San Patricia M 04-04-11 P4115 Jay-Bee Royathy, LLC: Purchased from Chales Rand	G	04-04-12.1	64775	
DB 343/533 DB 343/503 G 04-04-12.1 P4115 Jay Bee Royally, LLC; Purchased from James Abrahamson, Living Trust DB 343/503 G 04-04-12.1 P4115 Jay Bee Royally, LLC; Purchased from James Morrison DB 344/505 G 04-04-12.1 P4115 Jay Bee Royally, LLC; Purchased from James Morrison DB 344/505 G 04-04-12.1 P4115 Jay-Bee Royally, LLC; Purchased from James Morrison DB 344/505 H 04-04-10 P4115 Jay-Bee Royally, LLC; Purchased from James Abrahamson Living Trust DB 343/530 H 04-04-10 P4115 Jay-Bee Royally, LLC; Purchased from James Abrahamson Living Trust DB 343/533 H 04-04-10 P4115 Jay-Bee Royally, LLC; Purchased from James Abrahamson Living Trust DB 343/533 H 04-04-10 P4115 Jay-Bee Royally, LLC; Purchased from James Abrahamson Living Trust DB 343/533 H 04-04-10 P4115 Jay-Bee Royally, LLC; Purchased from James Abrahamson Living Trust DB 343/533 H 04-04-11 P4115 Jay-Bee Royally, LLC; Purchased from James Abrahamson Living Trust DB 343/533 I 04-04-11 P4115 Jay-Bee Royally, LLC; Purchased from Janes Abrahamson Living Trust DB 343/533	G	04-04-17-1	Pd115	
G 94-04-12.1 P4115 Jay Bee Royathy, LLC; Purchased from Mercy Zavatter DB 343/608 G 94-04-12.1 P4115 Jay Bee Royathy, LLC; Purchased from James Abahamson Living, Trust DB 343/503 G 94-04-12.1 P4115 Jay Bee Royathy, LLC; Purchased from James Abahamson DB 344/505 G 94-04-12.1 P4115 Jay Bee Royathy, LLC; Purchased from James Morison DB 344/505 H 04-04-10 P4115 Jay-Bee Royathy, LLC; Purchased from James Abahamson Living, Trust DB 343/503 H 04-04-10 P4115 Jay-Bee Royathy, LLC; Purchased from James Abahamson Living, Trust DB 343/503 H 04-04-10 P4115 Jay-Bee Royathy, LLC; Purchased from James Abahamson Living, Trust DB 343/503 H 04-04-10 P4115 Jay-Bee Royathy, LLC; Purchased from James Abahamson Living, Trust DB 343/503 H 04-04-10 P4115 Jay-Bee Royathy, LLC; Purchased from James Abahamson Living, Trust DB 343/503 H 04-04-11 P4115 Jay-Bee Royathy, LLC; Purchased from James Abahamson Living, Trust DB 343/503 I 04-04-11 P4115 Jay-Bee Royathy, LLC; Purchased from James Abahamson Living, Trust DB 343/503 I 04-04-11 P4115		0++0+-12-1	CALLS	
DB 343/608 G 04-04-12.1 P4115 Jay-Bec Royally, LLC; Purchased from James Abrianson Living, Prinst DB 343/613 G 04-04-12.1 P4115 Jay-Bec Royally, LLC; Purchased from James Morison DB 343/603 G 04-04-12.1 P4115 Jay-Bec Royally, LLC; Purchased from Jahn Riggs G 04-04-12 P4115 Jay-Bec Royally, LLC; Purchased from Jahn Riggs H 04-04-10 P4115 Jay-Bec Royally, LLC; Purchased from Jahn Riggs H 04-04-10 P4115 Jay-Bec Royally, LLC; Purchased from Mercy Zavatter DB 343/608 Jay-Bec Royally, LLC; Purchased from Jahnes H 04-04-10 P4115 Jay-Bec Royally, LLC; Purchased from Jahnes H 04-04-10 P4115 Jay-Bec Royally, LLC; Purchased from Jahnes H 04-04-11 P4115 Jay-Bec Royally, LLC; Purchased from Jahnes H 04-04-11 P4115 Jay-Bec Royally, LLC; Purchased from Jahnes H 04-04-11 P4115 Jay-Bec Royally, LLC; Purchased from Jahnes H 04-04-11 P4115 Jay-Bec Royally, LLC; Pur	G	04-04-12.1	P4115	Jay-Bee Royatly, LLC; Purchased from Mercy Zavaltero
Abechamson Léning Trust DB 343/613 G 94-04-12.1 P4115 Jay-Bee Royathy, LLC; Purchased from John Riggs G 04-04-12.1 P4115 Jay-Bee Royathy, LLC; Purchased from John Riggs G 04-04-12.1 P4115 Jay-Bee Royathy, LLC; Purchased from Charles Rand Smith 11/17/2020 H 04-04-10 P4115 Jay-Bee Royathy, LLC; Purchased from Merey Zavattere DB 343/608 H 04-04-10 P4115 Jay-Bee Royathy, LLC; Purchased from Merey Zavattere DB 343/608 H 04-04-10 P4115 Jay-Bee Royathy, LLC; Purchased from John Riggs H 04-04-10 P4115 Jay-Bee Royathy, LLC; Purchased from John Riggs H 04-04-10 P4115 Jay-Bee Royathy, LLC; Purchased from John Riggs H 04-04-10 P4115 Jay-Bee Royathy, LLC; Purchased from Charles Rand Smith 11/17/2020 H 04-04-11 P4115 Jay-Bee Royathy, LLC; Purchased from Charles Rand Smith 11/17/2020 I 04-04-11 P4115 Jay-Bee Royathy, LLC; Purchased from Charles Rand Smith 11/17/2020 I 04-04-11 P4115 Jay-Bee Royathy, LLC; Purchased from John Riggs I	1.0		1.000	
Aberhamson Living, Trust DB 343/513 G 04-04-12.1 P4115 Jay-Bee Royathy, LLC; Purchased from Jann Riggs G 04-04-12.1 P4115 Jay-Bee Royathy, LLC; Purchased from Charles Rand Smith 11/17/2020 H 04-04-10 P4115 Jay-Bee Royathy, LLC; Purchased from Charles Rand Smith 11/17/2020 H 04-04-10 P4115 Jay-Bee Royathy, LLC; Purchased from Badfield Trust DB 343/503 H 04-04-10 P4115 Jay-Bee Royathy, LLC; Purchased from Janes DB 343/608 H 04-04-10 P4115 Jay-Bee Royathy, LLC; Purchased from Janes Abrahamson Living Trust DB 343/513 H 04-04-10 P4115 Jay-Bee Royathy, LLC; Purchased from Charles Rand Morrison DB 344/505 H 04-04-10 P4115 Jay-Bee Royathy, LLC; Purchased from Charles Rand Smith 11/17/2020 H 04-04-11 P4115 Jay-Bee Royathy, LLC; Purchased from Charles Rand Smith 11/17/2020 H 04-04-11 P4115 Jay-Bee Royathy, LLC; Purchased from Charles Rand Smith 11/17/2020 H 04-04-11 P4115 Jay-Bee Royathy, LLC; Purchased from Janes Abrahamson Living Trust DB 343/503 I 04-04-11 P4115 Jay-Bee R	G	04-04-12.1	P4115	Jay-Bee Royatliy, LLC; Purchased from James
Morrison DB 344/505 G 04-04-12.1 P4115 Jay-Bee Royathy, LLC; Purchased from John Riggs H 04-04-10 P4115 Jay-Bee Royathy, LLC; Purchased from Chales Rand Smith 11/17/2020 DB 343/530 H 04-04-10 P4115 Jay-Bee Royathy, LLC; Purchased from Chales Rand Smith 11/17/2020 DB 343/533 H 04-04-10 P4115 Jay-Bee Royathy, LLC; Purchased from James Abruhamson Living Trust DB 343/503 H 04-04-10 P4115 Jay-Bee Royathy, LLC; Purchased from James Abruhamson Living Trust DB 343/503 H 04-04-10 P4115 Jay-Bee Royathy, LLC; Purchased from John Riggs H 04-04-10 P4115 Jay-Bee Royathy, LLC; Purchased from John Riggs H 04-04-11 P4115 Jay-Bee Royathy, LLC; Purchased from Charles Rand Smith 11/17/2020 DB 342/505 H 04-04-11 P4115 Jay-Bee Royathy, LLC; Purchased from John Riggs I 04-04-11 P4115 Jay-Bee Royathy, LLC; Purchased from John Riggs I 04-04-11 P4115 Jay-Bee Royathy, LLC; Purchased from John Riggs I 04-04-11 P4115 Jay-Bee Royathy, LLC; Purchased from John Riggs				
G 04-04-12.1 P4115 Jay-Bee Royathy, LLC; Purchased from John Riggs G 04-04-10 P4115 Hefrs of Domonic Zavattere H 04-04-10 P4115 Jay-Bee Royathy, LLC; Purchased from Charles Rand Smith 11/17/2020 H 04-04-10 P4115 Jay-Bee Royathy, LLC; Purchased from Merey Zavattere DB 343/533 H 04-04-10 P4115 Jay-Bee Royathy, LLC; Purchased from John Riggs H 04-04-10 P4115 Jay-Bee Royathy, LLC; Purchased from John Riggs H 04-04-10 P4115 Jay-Bee Royathy, LLC; Purchased from John Riggs H 04-04-10 P4115 Jay-Bee Royathy, LLC; Purchased from John Riggs H 04-04-10 P4115 Jay-Bee Royathy, LLC; Purchased from John Riggs H 04-04-11 P4115 Jay-Bee Royathy, LLC; Purchased from John Riggs H 04-04-11 P4115 Jay-Bee Royathy, LLC; Purchased from John Riggs I 04-04-11 P4115 Jay-Bee Royathy, LLC; Purchased from John Riggs I 04-04-11 P4115 Jay-Bee Royathy, LLC; Purchased from John Riggs I 04-04-11 <td>G</td> <td>04-04-12.1</td> <td>P4115</td> <td></td>	G	04-04-12.1	P4115	
G 04-04-12.1 P4115 Heirs of Domonic Zavattere H 04-04-10 P4115 Jay-Bee Royatily, LLC; Purchased from Bradifield Trust DB 343/530 H 04-04-10 P4115 Jay-Bee Royatily, LLC; Purchased from Mercy Zavattere DB 343/633 H 04-04-10 P4115 Jay-Bee Royatily, LLC; Purchased from James Abenhanson Living Trust DB 343/633 H 04-04-10 P4115 Jay-Bee Royatily, LLC; Purchased from James DB 343/633 H 04-04-10 P4115 Jay-Bee Royatily, LLC; Purchased from John Kiggs About the State of the S				
H 04-04-10 P4115 Jny-Bee Royally, LLC; Purchased from Charles Rand Smith 11/12/2020 DB 343/530 H 04-04-10 P4115 Jay-Bee Royally, LLC; Purchased from Marcey Zavatter DB 343/608 H 04-04-10 P4115 Jay-Bee Royally, LLC; Purchased from Marcey Zavatter DB 343/608 H 04-04-10 P4115 Jay-Bee Royally, LLC; Purchased from John Riggs Abrahamson Living Trust DB 343/603 H 04-04-10 P4115 Jay-Bee Royally, LLC; Purchased from John Riggs Abrahamson Living Trust DB 343/603 H 04-04-10 P4115 Jay-Bee Royally, LLC; Purchased from John Riggs Abrahamson Living Trust DB 343/530 H 04-04-11 P4115 Jay-Bee Royally, LLC; Purchased from Charles Rand Smith 11/17/2020 H 04-04-11 P4115 Jay-Bee Royally, LLC; Purchased from Jannes Abrahamson Living Trust DB 343/533 1 04-04-11 P4115 Jay-Bee Royatly, LLC; Purchased from John Riggs 1 04-04-11 P4115 Jay-Bee Royatly, LLC; Purchased from John Riggs 1 04-04-11 P4115 Jay-Bee Royatly, LLC; Purchased from John Riggs 1 04-04-11 P4115 Jay-Bee Royatly, LLC; Purchased from John Riggs				
Smith 11/17/2020 DB 343/530 H 04-04-10 P4115 Jay-Bee Royatily, LLC; Purchased from Bradied Trust DB 343/533 H 04-04-10 P4115 Jay-Bee Royatily, LLC; Purchased from Merey Zavatter- DB 343/603 H 04-04-10 P4115 Jay-Bee Royatily, LLC; Purchased from James Abrahamson Living Trust DB 343/513 H 04-04-10 P4115 Jay-Bee Royatily, LLC; Purchased from John Kiggs H 04-04-10 P4115 Jay-Bee Royatily, LLC; Purchased from John Kiggs H 04-04-10 P4115 Jay-Bee Royatily, LLC; Purchased from Charles Rand Smith 11/17/2020 H 04-04-11 P4115 Jay-Bee Royatily, LLC; Purchased from Charles Rand Smith 11/17/2020 J 04-04-11 P4115 Jay-Bee Royatily, LLC; Purchased from Sean Particia DB 343/633 I 04-04-11 P4115 Jay-Bee Royatily, LLC; Purchased from James Abrahamson Living Trust DB 343/513 I 04-04-11 P4115 Jay-Bee Royatily, LLC; Purchased from John Riggs I 04-04-11 P4115 Jay-Bee Royatily, LLC; Purchased from James Abrahamson Living Trust DB 343/503 I 04-04-11 P4115 Jay-Bee Royatily, LLC; Purchased fro				
H 04-04-10 P4115 Jay-Bee Royathy, LLC; Purchased from Mardfield Trust DB 343/533 H 04-04-10 P4115 Jay-Bee Royathy, LLC; Purchased from Merey Zavattere DB 343/608 H 04-04-10 P4115 Jay-Bee Royathy, LLC; Purchased from Jannes Abruhamson Laving Trust DB 343/513 H 04-04-10 P4115 Jay-Bee Royathy, LLC; Purchased from Jannes Abruhamson Laving Trust DB 343/513 H 04-04-10 P4115 Jay-Bee Royathy, LLC; Purchased from John Riggs H 04-04-11 P4115 Jay-Bee Royathy, LLC; Purchased from Charles Rand Smith 11/17/2020 H 04-04-11 P4115 Jay-Bee Royathy, LLC; Purchased from Mercy Zavattere DB 343/503 1 04-04-11 P4115 Jay-Bee Royathy, LLC; Purchased from Jannes Abrahamson Laving Trust DB 343/505 1 04-04-11 P4115 Jay-Bee Royathy, LLC; Purchased from John Riggs 1 04-04-11 P4115 Jay-Bee Royathy, LLC; Purchased from John Riggs 1 04-04-11 P4115 Jay-Bee Royathy, LLC; Purchased from John Riggs 1 04-04-11 P4115 Jay-Bee Royathy, LLC; Purchased from John Riggs 1 04-04-11	н	04-04-10	P4115	
DB 343/533 H G4-04-10 P4115 Jay-Bee Royatily, LLC; Purchased from Mercy Zavatter DB 343/603 H 04-04-10 P4115 Jay-Bee Royatily, LLC; Purchased from James Abrichamson Living Trust DB 344/503 H 04-04-10 P4115 Jay-Bee Royatily, LLC; Purchased from James Abrichamson Living Trust DB 344/503 H 04-04-10 P4115 Jay-Bee Royatily, LLC; Purchased from John Riggs H 04-04-10 P4115 Jay-Bee Royatily, LLC; Purchased from John Riggs H 04-04-11 P4115 Jay-Bee Royatily, LLC; Purchased from John Riggs H 04-04-11 P4115 Jay-Bee Royatily, LLC; Purchased from Mercy Zavatter DB 343/533 I 04-04-11 P4115 Jay-Bee Royatily, LLC; Purchased from James Abrahamson Living Trust DB 343/503 I 04-04-11 P4115 Jay-Bee Royatily, LLC; Purchased from John Riggs I 04-04-11 P4115 Jay-Bee Royatily, LLC; Purchased from John Riggs I 04-04-11 P4115 Jay-Bee Royatily, LLC; Purchased from John Riggs I 04-04-11 P4115 Heirs of Domic Zavatitere I 04-04			maar	
H 04-04-10 P4115 Jay-Bee Royally, LLC; Purchased from Mercy Zavattero DB 343/608 H 04-04-10 P4115 Jay-Bee Royally, LLC; Purchased from James Abrahamson Living Trust DB 343/613 H 04-04-10 P4115 Jay-Bee Royally, LLC; Purchased from John Riggs H 04-04-10 P4115 Jay-Bee Royally, LLC; Purchased from John Riggs H 04-04-10 P4115 Jay-Bee Royally, LLC; Purchased from John Riggs H 04-04-11 P4115 Jay-Bee Royally, LLC; Purchased from Charles Rand Smith 11/12/2020 1 04-04-11 P4115 Jay-Bee Royally, LLC; Purchased from Marcy Zavattere DB 343/503 1 04-04-11 P4115 Jay-Bee Royatly, LLC; Purchased from John Riggs Alge Royatly, LLC; Purchased from John Rig	н	04-04-10	P4115	
DB 343/608 H 04-04-10 P4115 Jay-Bee Royatily, LLC; Purchased from James Abrahamson Läving Trust DB 343/633 H 04-04-10 P4115 Jay-Bee Royatily, LLC; Purchased from John Riggs Morrison DB 344/505 H 04-04-10 P4115 Jay-Bee Royatily, LLC; Purchased from John Riggs Morrison DB 344/505 H 04-04-11 P4115 Jay-Bee Royatily, LLC; Purchased from Charles Rand Smith 11/12/2020 DB 343/533 I 04-04-11 P4115 Jay-Bee Royatily, LLC; Purchased from Mercy Zavattere DB 343/503 I 04-04-11 P4115 Jay-Bee Royatily, LLC; Purchased from James Abrahamson Láving Trust DB 343/603 I 04-04-11 P4115 Jay-Bee Royatily, LLC; Purchased from James Abrahamson Living Trust DB 343/603 I 04-04-11 P4115 Jay-Bee Royatily, LLC; Purchased from James Abrahamson Living Trust DB 343/605 I 04-04-11 P4115 Jay-Bee Royatily, LLC; Purchased from John Riggs I 04-04-11 P4115 Jay-Bee Royatily, LLC; Purchased from John Riggs I 04-04-11 P4115 Jay-Bee Royatily, LLC; Purchased from John Riggs I 04-04-20 P4046A J	ir.	01.01.10	D4115	
H 04-04-10 P4115 Jay-Bee Royatily, LLC; Purchased from James Abrahamson Living Trust DB 343/503 H 04-04-10 P4115 Jay-Bee Royatily, LLC; Purchased from John Riggs Morrison DB 344/505 H 04-04-10 P4115 Jay-Bee Royatily, LLC; Purchased from John Riggs H H 04-04-10 P4115 Jay-Bee Royatily, LLC; Purchased from Charles Rand Smith 11/12/2020 1 04-04-11 P4115 Jay-Bee Royatily, LLC; Purchased from Charles Rand Smith 11/12/2020 1 04-04-11 P4115 Jay-Bee Royatily, LLC; Purchased from James DB 343/533 1 04-04-11 P4115 Jay-Bee Royatily, LLC; Purchased from James Abrahamson Living Trust DB 343/613 1 04-04-11 P4115 Jay-Bee Royatily, LLC; Purchased from James Abrahamson Living Trust DB 343/613 1 04-04-11 P4115 Jay-Bee Royatily, LLC; Purchased from James Abrahamson Living Trust DB 344/505 1 04-04-11 P4115 Jay-Bee Royatily, LLC; Purchased from James Abrahamson Living Trust DB 344/505 1 04-04-20 P4046A Martiney F, Smith 1 04-04-21 P4046A Martiney F, Smith 1 04-04-22 <td></td> <td>04-04-10</td> <td>(that is</td> <td></td>		04-04-10	(that is	
Abrahamson Living Trust DB 343/613 H 04-04-10 P4115 Jay-Bee Royatity, LLC, Purchased from Jean Patricia Morrison DB 344/505 H 04-04-10 P4115 Jay-Bee Royatity, LLC, Purchased from John Riggs H 04-04-10 P4115 Jay-Bee Royatity, LLC, Purchased from Charles Rand Smith 11/12/2020 DB 343/530 I 04-04-11 P4115 Jay-Bee Royatity, LLC, Purchased from Bradfield Trust DB 343/533 I 04-04-11 P4115 Jay-Bee Royatity, LLC, Purchased from James Abrahamson Living Trust DB 343/503 I 04-04-11 P4115 Jay-Bee Royatity, LLC; Purchased from James Abrahamson Living Trust DB 343/503 I 04-04-11 P4115 Jay-Bee Royatity, LLC; Purchased from John Riggs I 04-04-11 P4115 Jay-Bee Royatity, LLC; Purchased from John Riggs I 04-04-11 P4115 Jay-Bee Royatity, LLC; Purchased from John Riggs I 04-04-11 P4115 Jay-Bee Royatity, LLC; Purchased from John Riggs I 04-04-20 P4066A Matthew F. Smith J 04-04-20 P4066A Joanne Smith J 04-04-20 P4066A </td <td>н</td> <td>04-04-10</td> <td>P4115</td> <td></td>	н	04-04-10	P4115	
Morrison DB 344/505 H 04-04-10 P4115 Jay-Bee Royatily, LLC; Purchased from John Riggs H 04-04-10 P4115 Jay-Bee Royatily, LLC; Purchased from Charles Rand Smith 11/12/2020 1 04-04-11 P4115 Jay-Bee Royatily, LLC; Purchased from Madfield Trust DB 343/530 1 04-04-11 P4115 Jay-Bee Royatily, LLC; Purchased from Marcy Zavatter DB 343/608 1 04-04-11 P4115 Jay-Bee Royatily, LLC; Purchased from James Albrahamson Living Trust DB 343/503 1 04-04-11 P4115 Jay-Bee Royatily, LLC; Purchased from James Albrahamson Living Trust DB 343/505 1 04-04-11 P4115 Jay-Bee Royatily, LLC; Purchased from John Riggs 1 04-04-11 P4115 Jay-Bee Royatily, LLC; Purchased from John Riggs 1 04-04-11 P4115 Jay-Bee Royatily, LLC; Purchased from John Riggs 1 04-04-11 P4115 Jay-Bee Royatily, LLC; Purchased from John Riggs 1 04-04-20 P4046A Matthew F. Smith 1 04-04-21 P4046A Joanne Smith 1 04-04-22 P4046A Joanne Smith			1.200	
H 04-04-10 P4115 Jay-Bee Royality, LLC; Purchased from John Riggs H 04-04-10 P4115 Heirs of Domonic Zavattere I 04-04-11 P4115 Jay-Bee Royatity, LLC; Purchased from Charles Rand Smith 11/17/2020 I 04-04-11 P4115 Jay-Bee Royatity, LLC; Purchased from Bradfield Trust DB 343/503 I 04-04-11 P4115 Jay-Bee Royatity, LLC; Purchased from James Abrahamson Laving Trust DB 343/603 I 04-04-11 P4115 Jay-Bee Royatity, LLC; Purchased from Jean Patricia Morrison DB 344/505 I 04-04-11 P4115 Jay-Bee Royatity, LLC; Purchased from John Riggs I 04-04-11 P4115 Jay-Bee Royatity, LLC; Purchased from John Riggs I 04-04-11 P4115 Jay-Bee Royatity, LLC; Purchased from John Riggs I 04-04-11 P4115 Jay-Bee Royatity, LLC; Purchased from John Riggs I 04-04-11 P4115 Jay-Bee Royatity, LLC; Purchased from John Riggs I 04-04-11 P4115 Jay-Bee Royatity, LLC; Purchased from John Riggs I 04-04-20 P4046A Joanne Smith I<	H.	04-04-10	P4115	Jay-Bee Royathy, LLC; Purchased from Jsean Patricia
H 04-04-10 P4115 Heirs of Domonic Zavattere 1 04-04-11 P4115 Jay-Bee Royathy, LLC; Purchased from Charles Rand Smith 11/17/2020 DB 343/530 1 04-04-11 P4115 Jay-Bee Royathy, LLC; Purchased from Bradfield Trust DB 343/533 1 04-04-11 P4115 Jay-Bee Royathy, LLC; Purchased from Mercy Zavattere DB 343/633 1 04-04-11 P4115 Jay-Bee Royathy, LLC; Purchased from James Abrahamson Living Trust DB 343/613 1 04-04-11 P4115 Jay-Bee Royathy, LLC; Purchased from John Riggs Morison DB 344/505 1 04-04-11 P4115 Jay-Bee Royathy, LLC; Purchased from John Riggs Morison DB 344/505 1 04-04-11 P4115 Jay-Bee Royathy, LLC; Purchased from John Riggs Morison DB 344/505 1 04-04-11 P4115 Heirs of Domonic Zavattere 1 04-04-11 P4115 Heirs of Domonic Zavattere 1 04-04-20 P4046A Matthew F, Smith 1 04-04-20 P4046A Fisher Oil Company K 04-04-18 P4117 Collingwood Appalachian Minerals 11, LLC L 04-04-2				
1 04-04-11 P4115 Jay-Bee Royatily, LLC; Purchased from Charles Rand Smith 11/12/2020 1 04-04-11 P4115 Jay-Bee Royatily, LLC; Purchased from Bradfield Trust DB 343/533 1 04-04-11 P4115 Jay-Bee Royatily, LLC; Purchased from Mercy Zavattere DB 343/608 1 04-04-11 P4115 Jay-Bee Royatily, LLC; Purchased from James Abrahamson Living Trust DB 343/503 1 04-04-11 P4115 Jay-Bee Royatily, LLC; Purchased from John Riggs 1 04-04-11 P4115 Jay-Bee Royatily, LLC; Purchased from John Riggs 1 04-04-11 P4115 Jay-Bee Royatily, LLC; Purchased from John Riggs 1 04-04-11 P4115 Jay-Bee Royatily, LLC; Purchased from John Riggs 1 04-04-11 P4115 Jay-Bee Royatily, LLC; Purchased from John Riggs 1 04-04-11 P4115 Jay-Bee Royatily, LLC; Purchased from John Riggs 1 04-04-11 P4115 Jay-Bee Royatily, LLC; Purchased from John Riggs 1 04-04-12 P4046A Matthew F. Smith 1 04-04-12 P4046A Fisher Oil Company K 04-04-12 P4046A Matthew F. Smith 1 04-04-12 P4046D Matthew F. Smith 1 04-04-22 P4046D Matthew F. Smith </td <td>H</td> <td>04-04-10</td> <td>P4115</td> <td></td>	H	04-04-10	P4115	
Smith 11/12/2020 DB 343/530 1 04-04-11 P4115 Jay-Bee Royathy, LLC, Purchased from Bradfield Trust DB 343/533 1 04-04-11 P4115 Jay-Bee Royathy, LLC; Purchased from James Abrahamson Living Trust DB 343/613 1 04-04-11 P4115 Jay-Bee Royathy, LLC; Purchased from James Abrahamson Living Trust DB 343/613 1 04-04-11 P4115 Jay-Bee Royathy, LLC; Purchased from John Riggs 1 04-04-11 P4115 Jay-Bee Royathy, LLC; Purchased from John Riggs 1 04-04-11 P4115 Jay-Bee Royathy, LLC; Purchased from John Riggs 1 04-04-11 P4115 Jay-Bee Royathy, LLC; Purchased from John Riggs 1 04-04-11 P4115 Jay-Bee Royathy, LLC; Purchased from John Riggs 1 04-04-11 P4115 Jay-Bee Royathy, LLC; Purchased from John Riggs 1 04-04-12 P4046A Matthew F, Smith 1 04-04-12 P4046A Fisher Oil Company K 04-04-18 P4117 Collingwood Appalachian Minerals H1, LLC L 04-04-22 P4046D Matthew F, Smith <t< td=""><td>н</td><td>04-04-10</td><td>P4115</td><td></td></t<>	н	04-04-10	P4115	
1 04-04-11 P4115 Jay-Bee Royathy, LLC, Purchased from Bradfield Trust DB 343/533 1 04-04-11 P4115 Jay-Bee Royathy, LLC; Purchased from James Abrahamson Living Trust DB 343/613 1 04-04-11 P4115 Jay-Bee Royathy, LLC; Purchased from James Abrahamson Living Trust DB 343/613 1 04-04-11 P4115 Jay-Bee Royathy, LLC; Purchased from John Riggs 1 04-04-11 P4115 Jay-Bee Royathy, LLC; Purchased from John Riggs 1 04-04-11 P4115 Jay-Bee Royathy, LLC; Purchased from John Riggs 1 04-04-11 P4115 Heirs of Domonic Zavattere 1 04-04-11 P4115 Heirs of Domonic Zavattere 1 04-04-20 P4046A Fisher Oil Company 1 04-04-12 P4046A Fisher Oil Company 1 04-04-18 P4117 Collingwood Appalachian Minerals II, LLC 1 04-04-18 P4117 Collingwood Appalachian Minerals II, LLC 1 04-04-12 P4046D Mathew F, Smith 1 04-04-22 P4046D Fisher Oil Co.	1	64-04-11	P4115	
DB 343/533 I 04-04-11 P4115 Jay-Bee Royatily, LLC: Purchased from Mercy Zavatter DB 343/608 I 04-04-11 P4115 Jay-Bee Royatily, LLC: Purchased from James Abrahamson Living Trust DB 343/613 I 04-04-11 P4115 Jay-Bee Royatily, LLC: Purchased from Jacan Patricia Morrison DB 344/505 I 04-04-11 P4115 Jay-Bee Royatily, LLC: Purchased from John Riggs I 04-04-11 P4115 Heirs of Domonic Zavattere I 04-04-20 P4046A Matthew F. Smith J 04-04-20 P4046A John Strange K 04-04-20 P4046A Fisher Oil Company K 04-04-18 P4117 Collingwood Appalachian Minerals II, LLC K 04-04-18 P4117 Collingwood Appalachian Minerals II, LLC K 04-04-12 P4046D Matthew F. Smith L 04-04-22 P4046D Matthew F. Smith L 04-04-22 P4046D Matthew F. Smith L 04-04-22 P4046D Fisher Oil Co. M 04-04				
1 04-04-11 P4115 Jay-Bee Royatily, LLC: Purchased from Mercy Zavattere DE 343/608 1 04-04-11 P4115 Jay-Bee Royatily, LLC: Purchased from James Abrahamson Living Trust DB 343/613 1 04-04-11 P4115 Jay-Bee Royatily, LLC: Purchased from Jaen Patricia Morrison DB 344/505 1 04-04-11 P4115 Jay-Bee Royatily, LLC: Purchased from John Riggs 1 04-04-11 P4115 Heirs of Domonic Zavattere 1 04-04-20 P4046A Matthew F, Smith 1 04-04-20 P4046A Fisher Oil Company K 04-04-12 P4117 R.S. Young K 04-04-18 P4117 Collingwood Appalachian Minerals II, LLC K 04-04-18 P4117 Collingwood Appalachian Minerals II, LLC L 04-04-22 P4046D Matthew F, Smith L 04-04-22 P4046D Joanne Smith L 04-04-22 P4046D Joanne Smith L 04-04-22 P4046D Joanne Smith M 04-04-48 P4046A Joanne Smith <td>4</td> <td>04-04-11</td> <td>P4115</td> <td></td>	4	04-04-11	P4115	
DB 343/608 1 04-04-11 P4115 Jay-Bee Royatily, LLC; Purchased from James Abrahamson Láving Trust DB 343/613 1 04-04-11 P4115 Jay-Bee Royatily, LLC; Purchased from Jsean Patricia Morrison DB 344/505 1 04-04-11 P4115 Jay-Bee Royatily, LLC; Purchased from Jsean Patricia Morrison DB 344/505 1 04-04-11 P4115 Jay-Bee Royatily, LLC; Purchased from John Riggs 1 04-04-11 P4115 Heirs of Domonic Zavattere 1 04-04-20 P4046A Matthew F, Smith 1 04-04-12 P4046A Fisher Oil Company K 04-04-18 P4117 Orville Young LLC K 04-04-18 P4117 Collingwood Appalachian Minerals II, LLC L 04-04-18 P4117 Collingwood Appalachian Minerals III, LLC L 04-04-22 P4046D Mathew F, Smith L 04-04-22 P4046D Joanne Smith L 04-04-22 P4046D Joanne Smith M 04-04-42 P4046A Joanne Smith M 04	-		-	
1 04-04-11 P4115 Jay-Bee Royathy, LLC; Purchased from James Abrahamson Living Trust DB 343/613 1 04-04-11 P4115 Jay-Bee Royathy, LLC; Purchased from John Riggs Jay-Bee Royathy, LLC; Purchased from John Riggs 1 04-04-11 P4115 Jay-Bee Royathy, LLC; Purchased from John Riggs 1 04-04-11 P4115 Heirs of Domonic Zavattere 1 04-04-20 P4046A Matthew F, Smith 1 04-04-20 P4046A Fisher Oil Company K 04-04-12 P4046A Fisher Oil Company K 04-04-18 P4117 R. S. Young K 04-04-18 P4117 Collingwood Appalachian Minerals III, LLC K 04-04-18 P4117 Collingwood Appalachian Minerals III, LLC L 04-04-18 P4117 Collingwood Appalachian Minerals III, LLC L 04-04-22 P4046D Fisher Oil Co. M 04-04-22 P4046D Fisher Oil Co. M 04-04-48 P4046A Matthew K. Smith L 04-04-48 P4046A Joh	0	04-04-11	P4115	
Abrahamson Living Trust DB 343/613 1 04-04-11 P4115 Jay-Bee Royafly, LLC; Purchased from Jscan Patricia Morrison DB 344/505 1 04-04-11 P4115 Jay-Bee Royafly, LLC; Purchased from John Riggs 1 04-04-11 P4115 Heirs of Domonic Zavattere 1 04-04-20 P4046A Matthew F, Smith 1 04-04-20 P4046A Joanne Smith 1 04-04-20 P4046A Joanne Smith 1 04-04-20 P4046A Fisher Oil Company K 04-04-12 P4046A Fisher Oil Company K 04-04-18 P4117 R. S. Young K 04-04-18 P4117 Collingwood Appalachian Minerals II, LLC L 04-04-18 P4117 Collingwood Appalachian Minerals II, LLC L 04-04-12 P4046D Matthew F, Smith L 04-04-22 P4046D Joanne Smith L 04-04-22 P4046D Fisher Oil Conpany M 04-04-48 P4046A Matthew F, Smith	1	04.04.11	DALLE	
1 04-04-11 P4115 Jay-Bee Royatly, LLC; Purchased from Jsean Patricia Morrison DB 344/505 1 04-04-11 P4115 Jay-Bee Royatly, LLC; Purchased from John Riggs 1 04-04-11 P4115 Heirs of Domonic Zavattere 1 04-04-20 P4046A Matthew F, Smith 1 04-04-20 P4046A Matthew F, Smith 1 04-04-20 P4046A Fisher Oil Company K 04-04-12 P4046A Fisher Oil Company K 04-04-18 P4117 R.S. Young K 04-04-18 P4117 Collingwood Appalachian Minerals H, LLC L 04-04-18 P4117 Collingwood Appalachian Minerals H, LLC L 04-04-12 P4046D Matthew F, Smith L 04-04-22 P4046D Joanne Smith L 04-04-22 P4046D Joanne Smith M 04-04-48 P4046A Joanne Smith M 04-04-48 P4046A Joanne Smith M 04-04-48 P4046A Joanne		04-04-11	P#115	
Morrison DB 344/505 1 04-04-11 P4115 Jay-Bee Royatly, LLC; Purchased from John Riggs 1 04-04-11 P4115 Heirs of Domonic Zavattere 1 04-04-11 P4115 Heirs of Domonic Zavattere 1 04-04-20 P4046A Matthew F, Smith 1 04-04-20 P4046A Fisher Oil Company K 04-04-12 P4046A Fisher Oil Company K 04-04-18 P4117 R. S. Young K 04-04-18 P4117 Collingwood Appalachian Minerals II, LLC K 04-04-18 P4117 Collingwood Appalachian Minerals III, LLC L 04-04-22 P4046D Matthew F, Smith L 04-04-22 P4046D Joanne Smith L 04-04-22 P4046D Joanne Smith M 04-04-48 P4046A	1	04-04-11	P4118	
1 04-04-11 P4115 Jay-Bee Royathy, LLC: Purchased from John Riggs 1 04-04-11 P4115 Heirs of Domonic Zavattere 1 04-04-20 P4046A Matthew F, Smith 1 04-04-20 P4046A Matthew F, Smith 1 04-04-20 P4046A Fisher Oil Company 1 04-04-20 P4046A Fisher Oil Company 1 04-04-12 P4046A Fisher Oil Company 1 04-04-18 P4117 R. S. Young 1 04-04-18 P4117 Collingwood Appalachian Minerals II, LLC 1 04-04-18 P4117 Collingwood Appalachian Minerals III, LLC 1 04-04-22 P4046D Matthew F, Smith 1 04-04-22 P4046D Hisher Oil Co. 1 04-04-22 P4046D Hisher Oil Co. 1 04-04-22 P4046A Matthew F, Smith 1 04-04-22 P4046A Matthew F, Smith 1 04-04-22 P4046A Joanne Smith				
I 04-04-11 P4115 Heirs of Domonic Zavattere J 04-04-20 P4046A Matthew F, Smith J 04-04-20 P4046A Joanne Smith J 04-04-20 P4046A Joanne Smith J 04-04-20 P4046A Fisher Oil Company K 04-04-20 P4046A Fisher Oil Company K 04-04-12 P4117 R.S. Young K 04-04-18 P4117 Collingwood Appalachian Minerals II, LLC K 04-04-18 P4117 Collingwood Appalachian Minerals II, LLC L 04-04-12 P4046D Matthew F, Smith L 04-04-22 P4046D Joanne Smith L 04-04-22 P4046D Fisher Oil Co. M 04-04-48 P4046A Matthew F, Smith M 04-04-48 P4046A Matthew F, Smith M 04-04-17 P4117 R. S. Young N 04-04-17 P4117 Orville Young LLC N 04-04-17	1	04-04-11	P4115	
J 04-04-20 P4046A Matthew F, Smith J 04-04-20 P4046A Joanne Smith J 04-04-20 P4046A Fisher Oil Company K 04-04-20 P4046A Fisher Oil Company K 04-04-18 P4117 R.S. Young K 04-04-18 P4117 Collingwood Appalachian Minerals II, LLC K 04-04-18 P4117 Collingwood Appalachian Minerals II, LLC L 04-04-22 P4046D Michnel S, Hooper L 04-04-22 P4046D Joanne Smith L 04-04-22 P4046D Joanne Smith L 04-04-22 P4046D Joanne Smith M 04-04-22 P4046A Joanne Smith M 04-04-48 P4046A Joanne Smith M 04-04-48 P4046A Joanne Smith M 04-04-17 P4117 R. S. Young N 04-04-17 P4117 Collingwood Appalachian Minerals III, LLC N 04-04-17				
J 04-04-20 P4046A Joanne Smith J 04-04-20 P4046A Fisher Oil Company K 04-04-18 P4117 R.S. Young K 04-04-18 P4117 Orville Young LLC K 04-04-18 P4117 Collingwood Appalachian Minerals II, LLC K 04-04-18 P4117 Collingwood Appalachian Minerals II, LLC K 04-04-18 P4117 Collingwood Appalachian Minerals III, LLC L 04-04-22 P4046D Mitchael S. Hooper L 04-04-22 P4046D Joanne Smith L 04-04-22 P4046D Joanne Smith M 04-04-48 P4046A Joanne Smith M 04-04-17 P4117 R. S. Young N 04-04-17 P4117 Collingwood Appalachian Minerals III, LLC N	_	the second s		
J 04-04-20 P4046A Fisher Oil Company K 04-04-18 P4117 R.S. Young K 04-04-18 P4117 Orville Young LLC K 04-04-18 P4117 Collingwood Appalachian Minerals III, LLC K 04-04-18 P4117 Collingwood Appalachian Minerals III, LLC L 04-04-22 P4046D Matthew F. Smith L 04-04-22 P4046D Joanne Smith L 04-04-22 P4046D Fisher Oil Co. M 04-04-22 P4046A Matthew F. Smith L 04-04-22 P4046A Joanne Smith M 04-04-48 P4046A Joanne Smith M 04-04-48 P4046A Joanne Smith M 04-04-17 P4117 R. S. Young N 04-04-17 P4117 Orville Young LLC N 04-04-17 P4117 Collingwood Appalachian Minerals II, LLC N 04-04-17 P4117 Collingwood Appalachian Minerals II, LLC O	J			Joanne Smith
K 04-04-18 P4117 R. S. Young K 04-04-18 P4117 Orville Young LLC K 04-04-18 P4117 Collingwood Appalachian Minerals III, LLC K 04-04-18 P4117 Collingwood Appalachian Minerals III, LLC K 04-04-18 P4117 Collingwood Appalachian Minerals III, LLC L 04-04-22 P4046D Matthew F. Smith L 04-04-22 P4046D Joanne Smith L 04-04-22 P4046D Fisher Oil Co. M 04-04-22 P4046A Matthew F. Smith L 04-04-22 P4046A Matthew F. Smith M 04-04-48 P4046A Joanne Smith M 04-04-48 P4046A Joanne Smith M 04-04-47 P4117 Orville Young LLC N 04-04-17 P4117 Orville Young LLC N 04-04-17 P4117 Orville Young LLC N 04-04-17 P4117 Collingwood Appalachian Minerals III, LLC				Fisher Oil Company
K 04-04-18 P4117 Orville Young LLC K 04-04-18 P4117 Collingwood Appalachian Minerals II, LLC K 04-04-18 P4117 Collingwood Appalachian Minerals II, LLC K 04-04-18 P4117 Collingwood Appalachian Minerals II, LLC L 04-04-22 P4046D Matthew F. Smith L 04-04-22 P4046D Joanne Smith L 04-04-22 P4046D Fisher Oil Co. M 04-04-22 P4046A Matthew F. Smith M 04-04-22 P4046A Matthew F. Smith M 04-04-48 P4046A Joanne Smith M 04-04-48 P4046A Joanne Smith M 04-04-48 P4046A Fisher Oil Company N 04-04-17 P4117 Orville Young LLC N 04-04-17 P4117 Orville Young LLC N 04-04-17 P4117 Collingwood Appalachian Minerals III, LLC N 04-04-35 P4121 Orville Young LLC	K		P4117	R.S. Young
K 04-04-18 24117 Collingwood Appalachian Minerals III, LLC L 04-04-22 P4046D Michael S. Hooper L 04-04-22 P4046D Matthew F. Smith L 04-04-22 P4046D Joanne Smith L 04-04-22 P4046D Joanne Smith L 04-04-22 P4046A Matthew F. Smith M 04-04-48 P4046A Matthew F. Smith M 04-04-48 P4046A Joanne Smith M 04-04-48 P4046A Joanne Smith M 04-04-48 P4046A Joanne Smith M 04-04-47 P4117 R. S. Young N 04-04-17 P4117 Collingwood Appalachian Minerals II, LLC N 04-04-17 P4117 Collingwood Appalachian Minerals II, LLC N 04-04-35 P4121 Orville Young LLC O 04-04-35 P4121 Collingwood Appalachian Minerals III, LLC O 04-04-35 P4121 Collingwood Appalachian Minerals III, LLC	ĸ	the second of the second s		
K 04-04-18 24117 Collingwood Appalachian Minerals III, LLC L 04-04-22 P4046D Michael S. Hooper L 04-04-22 P4046D Matthew F. Smith L 04-04-22 P4046D Joanne Smith L 04-04-22 P4046D Joanne Smith L 04-04-22 P4046A Matthew F. Smith M 04-04-48 P4046A Matthew F. Smith M 04-04-48 P4046A Joanne Smith M 04-04-48 P4046A Joanne Smith M 04-04-48 P4046A Joanne Smith M 04-04-47 P4117 R. S. Young N 04-04-17 P4117 Collingwood Appalachian Minerals II, LLC N 04-04-17 P4117 Collingwood Appalachian Minerals II, LLC N 04-04-35 P4121 Orville Young LLC O 04-04-35 P4121 Collingwood Appalachian Minerals III, LLC O 04-04-35 P4121 Collingwood Appalachian Minerals III, LLC		the second s		
L 04-04-22 P4046D Matthew F. Smith L 04-04-22 P4046D Joanne Smith L 04-04-22 P4046D Fisher Oil Co. M 04-04-22 P4046A Matthew F. Smith M 04-04-48 P4046A Fisher Oil Company N 04-04-17 P4117 R. S. Young N 04-04-17 P4117 Collingwood Appalachian Minerals II, LLC N 04-04-17 P4117 Collingwood Appalachian Minerals III, LLC O 04-04-35 P4121 Orville Young LLC O 04-04-35 P4121 Collingwood Appalachian Minerals III, LLC O 04-04-35 P4121 Collingwood Appalachian Minerals III, LLC O 04-04-21 P4058 R. S. Young P 04-04-21 P4058 Orville Young LLC	ĸ	the second s		Collingwood Appalachian Minerals III, LLC
L 04-04-22 P4046D Joanne Smith L 04-04-22 P4046D Fisher Oil Co. M 04-04-48 P4046A Matthew F. Smith M 04-04-48 P4046A Joanne Smith M 04-04-48 P4046A Joanne Smith M 04-04-48 P4046A Fisher Oil Company N 04-04-48 P4045A Fisher Oil Company N 04-04-47 P4117 R. S. Young N 04-04-17 P4117 Collingwood Appalachian Minerals II, LLC N 04-04-17 P4117 Collingwood Appalachian Minerals III, LLC N 04-04-15 P4121 Onville Young LLC C 04-04-35 P4121 Collingwood Appalachian Minerals II, LLC O 04-04-35 P4121 Collingwood Appalachian Minerals II, LLC O 04-04-21 P4058 R. S. Young P 04-04-21 P4058 Orville Young LLC P 04-04-21 P4058 Orville Young LLC	L	04-04-22	P4046D	
L 04-04-22 P4046D Fisher Oil Co. M 04-04-48 P4046A Matthew F, Smith M 04-04-48 P4046A Joanne Smith M 04-04-48 P4046A Joanne Smith M 04-04-48 P4046A Fisher Oil Company N 04-04-48 P4046A Fisher Oil Company N 04-04-47 P4117 R. S. Young N 04-04-17 P4117 Collingwood Appalachian Minerals II, LLC N 04-04-17 P4117 Collingwood Appalachian Minerals II, LLC O 04-04-35 P4211 Orville Young LLC O 04-04-35 P4121 R. S. Young O 04-04-35 P4121 Collingwood Appalachian Minerals II, LLC O 04-04-35 P4121 Collingwood Appalachian Minerals II, LLC P 04-04-21 P4058 R. S. Young, P 04-04-21 P4058 Collingwood Appalachian Minerals II, LLC P 04-04-21 P4058 Collingwood Appalachian Minerals				
M 04-04-81 P4046A Matthew F, Smith M 04-04-83 P4046A Joanne Smith M 04-04-48 P4046A Pisher Oil Company N 04-04-17 P4117 R. S. Young N 04-04-17 P4117 Orville Young LLC N 04-04-17 P4117 Collingwood Appalachian Minerals II, LLC N 04-04-17 P4117 Collingwood Appalachian Minerals II, LLC C 04-04-17 P4117 Collingwood Appalachian Minerals II, LLC C 04-04-35 P4121 Orville Young LLC O 04-04-35 P4121 R. S. Young O 04-04-35 P4121 Collingwood Appalachian Minerals II, LLC O 04-04-35 P4121 Collingwood Appalachian Minerals III, LLC P 04-04-21 P4058 R. S. Young P 04-04-21 P4058 Collingwood Appalachian Minerals II, LLC P 04-04-21 P4058 Collingwood Appalachian Minerals II, LLC P 04-04-21 P4058<				
M 04-04-48 P4045A Joanne Smith M 04-04-48 P4045A Fisher Oil Company N 04-04-17 P4117 R. S. Young N 04-04-17 P4117 Orville Young LLC N 04-04-17 P4117 Collingwood Appalachian Minerals II, LLC N 04-04-17 P4117 Collingwood Appalachian Minerals III, LLC O 04-04-17 P4117 Collingwood Appalachian Minerals III, LLC O 04-04-35 P4121 Orville Young LLC O 04-04-35 P4121 Collingwood Appalachian Minerals III, LLC O 04-04-35 P4121 Collingwood Appalachian Minerals III, LLC O 04-04-35 P4121 Collingwood Appalachian Minerals III, LLC P 04-04-21 P4058 R. S. Young P 04-04-21 P4058 Collingwood Appalachian Minerals II, LLC P 04-04-21 P4058 Collingwood Appalachian Minerals III, LLC P 04-04-21 P4058 Collingwood Appalachian Minerals III, LLC				
M D4-04-48 P4045A Fisher Oil Company N 04-04-17 P4117 R. S. Young N 04-04-17 P4117 Orville Young LLC N 04-04-17 P4117 Collingwood Appalachian Minerals II, LLC N 04-04-17 P4117 Collingwood Appalachian Minerals III, LLC N 04-04-17 P4117 Collingwood Appalachian Minerals III, LLC O 04-04-35 P4121 Orville Young LLC C 04-04-35 P4121 Collingwood Appalachian Minerals II, LLC O 04-04-35 P4121 Collingwood Appalachian Minerals II, LLC O 04-04-35 P4121 Collingwood Appalachian Minerals III, LLC P 04-04-21 P4058 R: S. Young P 04-04-21 P4058 Orville Young LLC P 04-04-21 P4058 Collingwood Appalachian Minerals II, LLC P 04-04-21 P4058 Collingwood Appalachian Minerals III, LLC P 04-04-21 P4058 Collingwood Appalachian Minerals III, LLC				
N 04-04-17 P4117 R. S. Young N 04-04-17 P4117 Orville Young LLC N 04-04-17 P4117 Collingwood Appalachian Minerals II, LLC N 04-04-17 P4117 Collingwood Appalachian Minerals III, LLC N 04-04-17 P4117 Collingwood Appalachian Minerals III, LLC C 04-04-17 P4117 Collingwood Appalachian Minerals III, LLC C 04-04-35 P4121 Orville Young LLC C 04-04-35 P4121 Collingwood Appalachian Minerals II, LLC O 04-04-35 P4121 Collingwood Appalachian Minerals II, LLC P 04-04-21 P4058 R. S. Young P 04-04-21 P4058 Orville Young LLC P 04-04-21 P4058 Collingwood Appalachian Minerals II, LLC P 04-04-21 P4058 Collingwood Appalachian Minerals II, LLC P 04-04-21 P4058 Collingwood Appalachian Minerals III, LLC				
N 04-04-17 P4117 Orville Young LLC N 04-04-17 P4117 Collingwood Appalachian Minerals II, LLC N 04-04-17 P4117 Collingwood Appalachian Minerals II, LLC N 04-04-35 P4117 Collingwood Appalachian Minerals III, LLC O 04-04-35 P4121 Orville Young LLC O 04-04-35 P4121 R. S. Young O 04-04-35 P4121 Collingwood Appalachian Minerals II, LLC O 04-04-35 P4121 Collingwood Appalachian Minerals II, LLC O 04-04-35 P4121 Collingwood Appalachian Minerals III, LLC P 04-04-21 P4058 R. S. Young P 04-04-21 P4058 Collingwood Appalachian Minerals II, LLC P 04-04-21 P4058 Collingwood Appalachian Minerals II, LLC P 04-04-21 P4058 Collingwood Appalachian Minerals III, LLC P 04-04-21 P4058 Collingwood Appalachian Minerals III, LLC				
N D4-04-17 P4117 Collingwood Appalachian Minerals H, LLC N D4-04-17 P4117 Collingwood Appalachian Minerals HI, LLC C D4-04-35 F4121 Orville Young LLC O 04-04-35 P4121 R. S. Young O D4-04-35 P4121 Collingwood Appalachian Minerals HI, LLC O 04-04-35 P4121 Collingwood Appalachian Minerals HI, LLC O 04-04-35 P4121 Collingwood Appalachian Minerals HI, LLC O 04-04-35 P4121 Collingwood Appalachian Minerals HI, LLC P 04-04-21 P4058 R. S. Young P 04-04-21 P4058 Orville Young LLC P 04-04-21 P4058 Collingwood Appalachian Minerals HI, LLC				
N D4-04-17 P4117 Collingwood Appalachian Minerals III, LLC C D4-04-35 P4121 Orville Young LLC C 04-04-35 P4121 R. S. Young O 04-04-35 P4121 Collingwood Appalachian Minerals III, LLC O 04-04-35 P4121 Collingwood Appalachian Minerals III, LLC O 04-04-35 P4121 Collingwood Appalachian Minerals III, LLC O 04-04-21 P4058 R. S. Young P 04-04-21 P4058 Orville Young LLC P 04-04-21 P4058 Collingwood Appalachian Minerals II, LLC P 04-04-21 P4058 Collingwood Appalachian Minerals II, LLC P 04-04-21 P4058 Collingwood Appalachian Minerals III, LLC P 04-04-21 P4058 Collingwood Appalachian Minerals III, LLC				
C 04-04-35 P4121 Orville Young LLC C 04-04-35 P4121 R. S. Young O 04-04-35 P4121 Collingwood Appalachian Minerals II, LLC C 04-04-35 P4121 Collingwood Appalachian Minerals II, LLC C 04-04-35 P4121 Collingwood Appalachian Minerals III, LLC P 04-04-35 P4121 Collingwood Appalachian Minerals III, LLC P 04-04-21 P4058 Orville Young LLC P 04-04-21 P4058 Collingwood Appalachian Minerals II, LLC P 04-04-21 P4058 Collingwood Appalachian Minerals II, LLC P 04-04-21 P4058 Collingwood Appalachian Minerals III, LLC P 04-04-21 P4058 Collingwood Appalachian Minerals III, LLC				
C 04-04-35 P4121 R. S. Young O 04-04-35 P4121 Collingwood Appalachian Minerals II, LLC O 04-04-35 P4121 Collingwood Appalachian Minerals II, LLC P 04-04-21 P4058 R. S. Young P 04-04-21 P4058 Orville Young LLC P 04-04-21 P4058 Collingwood Appalachian Minerals II, LLC		and the second sec	10000	
O D4-04-35 P 4121 Collingwood Appalachian Minerals II, LLC O 04-04-35 P 4121 Collingwood Appalachian Minerals III, LLC P 04-04-21 P 4058 R. S. Young, P 04-04-21 P 4058 Orville Young LLC P 04-04-21 P 4058 Collingwood Appalachian Minerals II, LLC P 04-04-21 P 4058 Collingwood Appalachian Minerals II, LLC P 04-04-21 P 4058 Collingwood Appalachian Minerals III, LLC P 04-04-21 P 4058 Collingwood Appalachian Minerals III, LLC				
O 04-04-35 P4121 Collingwood Appalachian Minerals III, LLC P 04-04-21 P4058 R. S. Young P 04-04-21 P4058 Orville Young LLC P 04-04-21 P4058 Collingwood Appalachian Minerals III, LLC P 04-04-21 P4058 Collingwood Appalachian Minerals III, LLC P 04-04-21 P4058 Collingwood Appalachian Minerals III, LLC				R. S. Young
P 04-04-21 P4058 R. S. Young P 04-04-21 P4058 Orville Young LLC P 04-04-21 P4058 Collingwood Appalachian Minerals II, LLC P 04-04-21 P4058 Collingwood Appalachian Minerals III, LLC P 04-04-21 P4058 Collingwood Appalachian Minerals III, LLC	_			
P 04-04-21 P4058 Orville Young LLC P 04-04-21 P4058 Collingwood Appalachian Minerals II, LLC P 04-04-21 P4058 Collingwood Appalachian Minerals III, LLC				
P 04-04-21 P4058 Collingwood Appalachian Minerals II, LLC P 04-04-21 P4058 Collingwood Appalachian Minerals III, LLC				
P 04-04-21 P4058 Collingwood Appalachian Minerals III, LLC				
	a	04-04-33	P4122	Michael G. & Jamy J. Frye Fox

12/10/2021

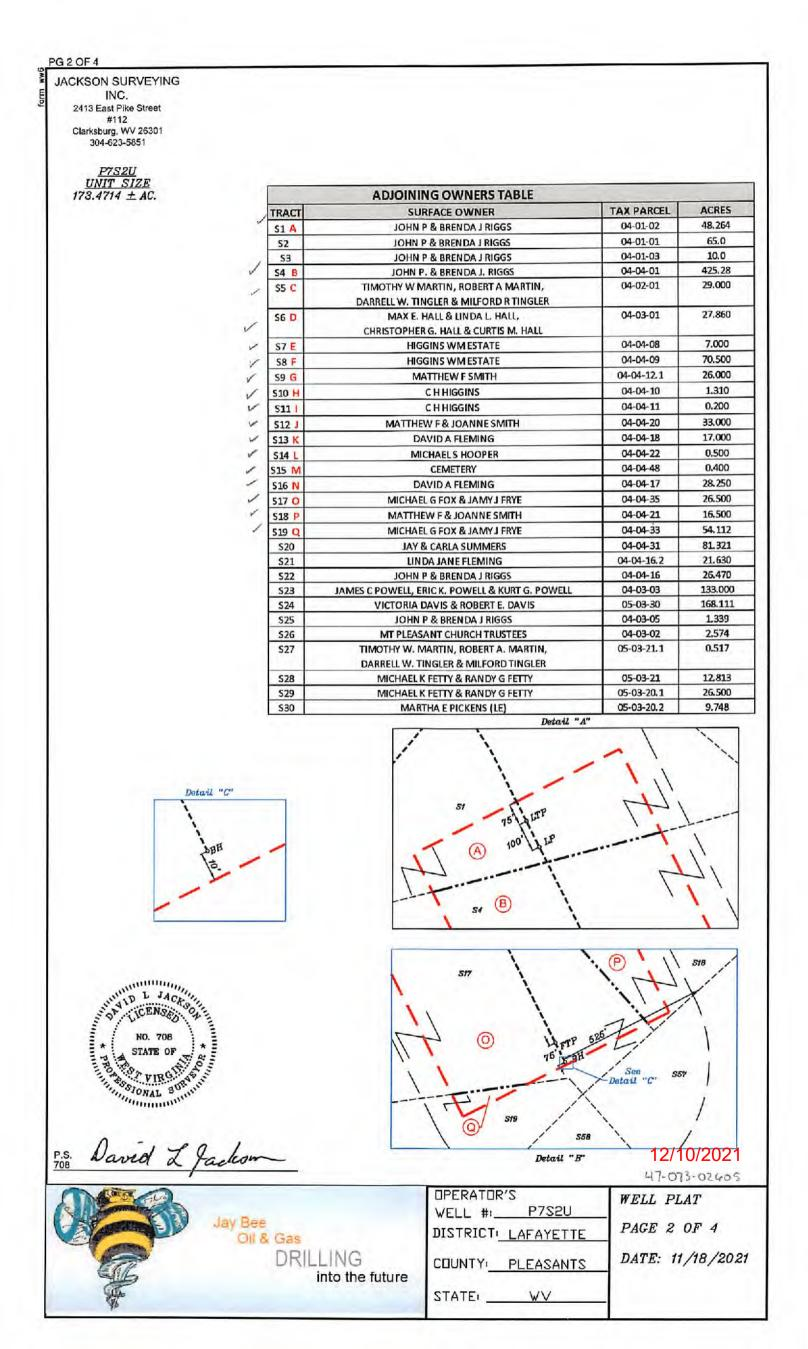
	47-073-02605
DPERATOR'S WELL #: P7S2U	WELL PLAT
DISTRICT: LAFAYETTE	PAGE 4 OF 4
COUNTY: PLEASANTS	DATE: 11/18/2021
STATE: WV	



David I Jackson P.S. 708

Jay Bee Oil & Gas DRILLING into the future

	UDE 39-25-00 N (TH)	100 N (DTT)	-Top Hole 6,7 Bottom Hole	
P7S2U	LATITUDE 39-25-		Bottom Hole	
N 6700' B		<u>S2U</u> SIZE		10,555
" Double		$4 \pm AC.$	13	
ed Maple 16" White		/	ABU	Hole
Oak AV VA		1/2'	1) Ę
Notes:			10	Bottom
1. All wells within 500° of the horizontal			000	
leg are shown onthis plat based upon information taken 7	542		P752U	1.0
from DEP mapping. well plats, & aerial 541	543		Location	Sed
photos. 2. Ties to wells and S40 corners are based on	Widdle Island (544		λ /
State Flane Grid North-WV North Zone	\$39	\$ 545		$\langle \rangle$
NAD 83. 3. No water wells were found within 250' of the	1 52 S2 A	See AT		7
well location. No dwellings or buildings	Nor i the	1	N	
were found within 625' from the center of the proposed pad. No	S37	5 5 547	1	
perennial streams are located within 100' of LOD.	34 10 1	56	1 Sal	
No producing trout stream is located within 300' of	Tron Rebar	1	\$48 X	
LOD. 4. All vertical deep wells within 3000' and all \$36	TOOL ME HAVE	M	549	
horizontal wells within	\$35		11	Car
path are shown on this plat.	534)	14 >	- ANT	1
LEGEND Well Lateral	534	XI	550	1
Point Pleasant Legs within 3000'(proposed, Leased Tracts	1 1 50 1 50 10 10 10 10 10		551	7 1/2
	529 528	57	1 AX	BH
boundary Unit Boundary Line	1530	W 58 10	552	- (H6
400' from Bore Path 	524 5	EX als		W (B.
NUMBER DIRECTION DISTANCE	523	1 1 011m		864 00
L2 N45*21'W 1,343.1' L3 N73*05'E 1,001.8'	/	SZZ H	STA	05-0
op Hole NAD 83- 39.409314 N. 81.107287 W	1	Otal	515 563	
ITM NAD 83(Meters)-4352205.74 N, 490763.56 ITM NAD 83(Feet)-14311669.98 N, 1610113.46 E anding Point	E	S21		S56 × S67 60
ATLENTS POINT Ceo NAD 83- 89.410162 N, 81.103914 W ITM NAD 83(Meters)-4362299.41 N. 491054.06 ITM NAD 83(Feet)-14311977.31 N. 1611066.54 E	E	VI C	Detat S66	In the second
Bottom Hole		S20	tom X S57	5
Geo NAD 83- 39.387689 N. 81.088588 W ITM NAD 83(Meters)-4359803.99 N. 492371.07 ITM NAD 83(Feet)-14303790.27 N. 1615387.41		S19 H	ble 558 559 560	TONGITUDE
	I THE UNDERSIGNE	D. HEREBY CE	RTIFY THAT	ND. 708 STATE OF NO. 708
TILE ND, DRAWING ND,1	THIS PLAT IS CORRECT	TO THE BEST	OF MY	MAID L JACKS
SCALE $1'' = 2000'$ MINIMUM DEGREE DF	- INFORMATION REQUIRED	BY LAW AND	THE RULES	OF LICENSES W
ACCURACY <u>1 in 200</u>	ISSUED AND PRESCRIBE		ARTMENT	* STATE OF
PROVEN SOURCE OF	(SIGNED) David		1	OF VIRGE
submeter unit	(SIGNED)	P.S. 708		SIONAL SUSAN
	RifiLi			
STATE OF WEST VIR			<u>November 18.</u> RATOR'S WELL N	
Division of Environmental OFFICE DF DIL AND			WELL ND.	
	IT IN COTION MARTE DI		47 _ 073 -	02605
	TION X STORAGE DEEP X	SHALLOW		PERMIT
LOCATION: ELEVATION 953.	<u>0'</u> WATER SHE <u>n Crooked</u> afayette	<u>Run of Outlet</u> COUNTY_ <u>Plea</u>	<u>Middle Island</u>	Creek (HUC-10)
QUADRANGLEB	ens Run 7 1/2'	A PRIVATE A		
SURFACE OWNER John OIL & GAS ROYALTY OWNER	P. Riggs & Brenda J. Ri	ggs J Rings		425.28 Ac.
			LE	ASE ND. P4050
PROPOSED WORKDRILL X CON				
	X_PLUG OFF OLD FORMATIN OTHER PHYSICAL CHANG			
PLUG AND ABANDON_CL TARGET FORMATION_Point	<u>Pleasant</u> ESTIMATED DE	PTH_TVD =	10,281'; TMD =	21,043'
WELL OPERATOR <u>Jay-Bee Oil</u> ADDRESS <u>1720 Route 22 E, Un</u> :	& Gas, Inc.	DESIGNATED	AGENTRandy B	roda
ADDDECCT/90 Ponto 99 P	00 11 02092	DECC DEAN C	hields Hill Rd., Co	100 WV 96997



PG 3 OF 4

WWB

E

JACKSON SURVEYING INC. 2413 East Pike Street #112 Clarksburg, WV 26301 304-623-5851

<u>P7S2U</u> <u>UNIT_SIZE</u> 173.4714 ± AC.

	ADJOINING OWNERS TABLE	Letter and the second	
TRACT	SURFACE OWNER	TAX PARCEL	ACRES
\$31	J LESLIE-DAYLE NORTH WHITEHEAD, BARBARA M. NORTH & CAROLYN SUE DULANEY	05-03-19	17.010
S32	RUSSELL REED, BARBARA JOANN REED, DONALD R. REED, REBECCA REED & CLIFFORD C REED JR	05-03-19.1	17.010
622		05-03-19.2	17.010
533	J LESLIE-DAYLE NORTH WHITEHEAD		10.231
534	BRANDON G & GABRELLE I CUNNINGHAM	05-03-3.1	
\$35	LYDIA BROOKOVER	05-03-03	53.519
S36	GROVER L COX, HOLLY D. COX & MAYME WILLISON	05-03-01	90.000
\$37	TERRY GRANT WARD	05-01-03	66.000
S38	RICH SIGS LTD	05-01-02	24.000
\$39	JOHN P & BRENDA J RIGGS	05-01-01	54.000
S40	RICKY G SMITH, BRENDA G SMITH, MELISSA GIBSON, AMY MILLER & STEPHANIE SMITH	07-10-36.6	1.820
S41	JED HUNTER BATES, EVELYN MARIE BATES & BEVERLY ANN BATES	07-10-36.5	8.580
542	JED H & MARIE BATES	07-10-36.3	17.100
S43	HEARTWOOD FORESTLAND FUND IV LIMITED PARTNERSHIP	07-10-18A	600.097
S44	JED & EVELYN BATES	07-11-51	5,564
545	MICHAEL BLAINE BEAGLE	07-11-48	112.250
546	JOHN P & BRENDA J RIGGS	04-02-05	3.500
S47	CHRISTOPHER G. HALL & CURTIS M. HALL, VICKI E. NAZELROD,	04-02-02	27.500
548	KATHY BAYLESS, ROCKIE HALL, MAX E. HALL & JULIE G. EFAW MAX HALL & LINDA HALL,	04-02-03	84.000
-	CHRISTOPHER G. HALL & CURTIS M. HALL		
549	JOHN P & BRENDA J RIGGS	04-04-05	58.500
S50	JOHN P & BRENDA J RIGGS	04-04-06	39.0
S51	CHRISTOPHER G. HALL & CURTIS M. HALL	04-04-13	42.500
S52	CHRISTOPHER G. HALL & CURTIS M. HALL	04-04-14	10.000
S53	MATTHEW F & JOANNE SMITH	04-04-19	53.000
S54	DAVID A. FLEMING, BRYAN D FLEMING, AARON E. FLEMING & PATRICK T. FLEMING	04-04-23	90.520
\$55	WILLIAM H & DONNA M JEWELL LIFE EST	04-04-37	9.104
\$56	ROGER A & DEBRA L DAVIS	04-04-37.2	12.180
\$57	SHERYL M MURDOCK	04-04-37.1	12.180
\$58	MICHAEL G FOX & JAMY J FRYE	04-04-36	32.000
S59	SETH LEO STEELE, DAVID HOOPER, MICHAEL S. HOOPER & DAVID M. HOOPER	04-07-45	60.000
660	NANCY C. STEWART & MICHAEL S. HOOPER	04-04-44	13.400
S60		04-04-43	6.700
S61	WILLIAM H JEWELL	04-04-43	6.700
S62	WILLIAM H JEWELL		6.700
S63	RICHARD F HART	04-04-42	
S64	WILLIAM HJEWELL	04-04-38	6.700
S65	WILLIAM H JEWELL D.E. HOOPER, MICHAEL S. HOOPER, DAVID M. HOOPER,	04-04-39 04-04-41	6.700 20.100
S65	NANCY C. STEWART & SETH LEO STEELE		
S67	ROBERT TIMOTHY GUMM & LISA DAWN GUMM	04-04-24	51.000



David I Jackson P.S. 708

Jay Bee Oil & Gas

DRILLING

into the future

47-073-02605 OPERATOR'S WELL PLAT WELL #: P7S2U PACE 3 OF 4 DISTRICT: LAFAYETTE DATE: 11/18/2021 COUNTY: PLEASANTS STATE: WV

PG 4 OF 4

WWB

JACKSON SURVEYING INC. 2413 East Pike Street #112 Clarksburg, WV 26301 304-623-5851

<u>P7S2U</u> <u>UNIT_SIZE</u> 173.4714 ± AC.

Tracts	District Tax Map/Parcel	Lease #	Lessor, Grantor, etc.
A	04-01-02	P4024	Jesse M. Barnhart
A	04-01-02	P4024	Larry O. Barnhart
A	04-01-02	P4024	B. Scott Wolfe, Special Commissioner; c/o Tammy Hammett Smith Pleasants County Special Reciever
A	04-01-02	P4024	Donna L. Brewer
A	64-01-02	P4024	Janet Irene Carrera
A	04-01-02	P4024	Claudia I. Cline
A	04-01-02	P4024	Sharon Cusiek
A	04-01-02	P4024	Kimberly E. Davis
A	04-01-02	P4024	Charles Delong Deloris (Doris) Delong
A	04-01-02	P4024 P4024	William C. "Charlie" Dhanse, Jr.
A	04-01-02	P4024	Donald B. Dutra
A	04-01-02	P4024	Lynn E. Dutra
A	04-01-02	P4024	Harriett M. Fitzgerald
A	04-01-02	P4024	Idella Martin Grimes
A	04-01-02	P4024	Eileen C. Hagen
A	04-01-02	P4024	Thomas D. Herron
A	04-01-02	P4024	Betty Delong Howell
A	04-01-02	P4024	Andrea M. Kulp
A	04-01-02	P4024	Ronald Martin Russell Martin
A	04-01-02	P4024	Manford Martin
A	04-01-02	P4024 P4024	Daniel Martin
A	04-01-02	P4024	George Darwin Martin
A	04-01-02	P4024	John W. Mills
A	04-01-02	P4024	James "Munch" P. Mills
A	04-01-02	P4024	Tamara Jean Nute
A	04-01-02	P4024	Donald Allen Nute
A	04-01-02	P4024 Evelyn Maxine Orr	
A	04-01-02	P4024	Sophia E. Pethtel
A	04-01-02	P4024	Edward W. Pethtel
A	04-01-02	P4024	Frances Delong Rice
A.	04-01-02	P4024	Darcy Riggs Mellissa Riggs
A	04-01-02	P4024	Randall Riggs
A	04-01-02	P4024 P4024	Gabriel Rocchio
A	04-01-02	P4024	Michelle Rocchio
A	04-01-02	P4024	Valèrie Russell
A	04-01-02	P4024	Janice Delong Smith
A	04-01-02	P4024	Laura E. (Dutra) Smith
A	01-01-02	P4024	Robert L. Sorsby
A	04-01-02	P4024	Claresa Tabor Sorsby
A	04-01-02	P4024	Melanie Elizabeth Sorsby
A	04-01-02	P4024	Sally Virginia Sorsby Judith Ann Sorsby-Kesner
A	04-01-02	P4024	Sean R. Starrett
A	04-01-02	P4024	Donna J. Stine
A	04-01-02	P4024 P4024	Mark S. Stine
A	04-01-02	P4024	Eileen Martin Tingler
A	04-01-02	P4024	Anthony D. Vonstetten
A	04-01-02	P4024	Jay-Bee Royalty, LLC: Purchased from John E. Martin, Sr.
A	04-01-02	P4024	Jay-Bee Royalty, LLC: Purchased from Lynne Ann Morton
A	04-01-02	P4024	Jay-Bee Royalty, LLC; JBR purchased from Gail Martin
8	04-04-01	P4057	John P. & Brenda J.Riggs
B	04-04-p/o 01	P4057	JBR purchased a porton of John P. Riggs & Brenda J. Riggs
8	04-04-p/n 01	P4050	John P. & Brenda J. Riggs
8	04-04-p/o 01	P4050	JBR purchased a porton of John P. Riggs & Brenda J. Riggs
8	04-04-0/0 01	P4050T	John P. & Brenda J. Riggs
в	04-04-p/o 01	P4055	John P. & Brenda J. Riggs
В	04-D4-p/o 01	P4065	JBR purchased a porton of John P. Riggs & Brenda J. Riggs
C	04-02-01	P4110	Melissa Ann Beard
С	04-02-01	P4110	John Kevin Campbell Craig Malone Campbell
C	04-02-01	P4110	Kirk Ogden Campbell
C	04-02-01	P4110	Tark vouch campoen

Tracts	District Tax Map/Parcel	Lease #	Lessor, Grantor, etc.
C	04-02-01	P4110 P4110	Gene C. Campbell Debornh Rowland Durel
C	04-02-01	P4110	Mary Cotton Kay
C	04-02-01	P4110	William Corbell Cotten-Potter
C	04-02-01	P4110	Connie K. Campbell
C	04-02-01	P4110	Diane Rowland
С	04-02-01	P4110	Frederick V. Reed, Jr.
D	04-03-01	P4109	Max & Linda Hall
D	04-03-01	P4109	Clinton G. Hall, Jr.
E	04-04-08	P4115	Jay-Bee Royatity, LLC; Purchased from Charles Rand
E	04-04-08	P4115	Smith 11/17/2020 DB 343/530 Jay-Bee Royatity, LLC; Purchased from Bradfield Trust
E	04-04-08	P4115	DB 343/533 Jay-Bee Royathy, LLC; Purchased from Mercy Zavattero
E	04-04-08	P4115	DB 343/608 Jay-Bee Royatity, LLC; Purchased from James
E	04-04-08	P4115	Abrahamson Living Trust DB 343/613 Jay-Bee Royatly, LLC: Purchased from Jsenn Patricia Morrison DB 344/505
E		P4115	Jay-Bee Royatity, LLC; Purchased from John Riggs
E	04-04-08	P4115	Heirs of Domonic Zavattere
-	04-04-09	P4115	Jay-Bee Royatity, LLC; Purchased from Charles Rand
-	04+04+09		Smith 11/17/2020 DB 343/530
F	04-04-09	P4115	Jay-Bee Royatly, LLC Purchased from Bradfield Trust DB 343/533
F	04-04-09	P4115	Jay-Bee Royatity, LLC; Purchased from Mercy Zavattero DB 343/608
F	04-04-09	P4115	Jay-Bee Royathy, LLC; Purchased from James Abrahamson Living Trust DB 343/613
F	04-04-09	P4115	Jay-Bee Royntity, LLC; Purchased from Jsean Patricia Morrison DB 344/505
F	04-04-09	P4115	Jay-Bee Royatlty, LLC; Purchased from John Riggs
F	04-04-09	P4115	Heirs of Domonic Zavattere
G	04-04-12.1	P4115	Jay-Bee Royatity, LLC: Purchased from Charles Rand Smith 11/17/2020 DB 343/530
G	04-04-12.1	P4115	Jay-Bee Royatity, LLC: Purchased from Bradfield Trust DB 343/533
G	04-04-12.1	P4115	Jay-Bee Royatity, LLC: Purchased from Mercy Zavattero DB 343/608
G	04-04-12-1	P4115	Jay-Bee Royatly, LLC: Purchased from James Abrahamson Living Trust DB 343/613
G	64-04-12.1	P4115	Jay-Bee Royatity, LLC; Purchased from Jsean Patricia
-			Morrison DB 344/505 Jay-Bee Royatity, LLC; Purchased from John Riggs
G	04-04-12.1	P4115 P4115	Heirs of Domonic Zavattere
G H	04-04-12.1 04-04-10	P4115	Jay-Bee Royatity, LLC; Purchased from Charles Rand Smith 11/17/2020 DB 343/530
н	04-04-10	P4115	Jay-Bee Royatty, LLC; Purchased from Bradfield Trust DB 343/533
н	01-04-10	P4115	Jay-Bee Royatity, LLC; Purchased from Mercy Zavattero DB 343/608
н	04-04-10	P4115	Jay-Bee Royathy, LLC; Purchased from James Abrahamson Living Trust DB 343/613
н	04-04-10	P4115	Jay-Bee Royativ, LLC: Purchased from Jsean Patricia Morrison DB 344/505
u	04-04-10	P4115	Jay-Bee Royatity, LLC; Purchased from John Riggs
H	64-04-10	P4115	Heirs of Domonic Zavattere
1	04-04-10	P4115	Jay-Bee Royatity, LLC; Purchased from Charles Rand Smith 11/17/2020 DB 343/530
1	04-04-11	P4115	Jay-Bee Royatity, LLC; Purchased from Bradfield Trust DB 343/533
1	04-04-11	P4115	Jay-Bee Royatlty, LLC; Purchased from Mercy Zavattero DB 343/608
1	04-04-11	P4115	Jay-Bee Royathy, LLC; Purchased from James Abrahamson Living Trust DB 343/613
1	04-04-11	P4115	Jay-Bee Royatity, LLC; Purchased from Jsean Patricia Morrison DB 344/505
		Parte	Jay-Bee Royathy, LLC; Purchased from John Riggs
1	04-04-11	P4115 P4115	Heirs of Domonic Zavattere
1	04-04-11 04-04-20	P4115 P4046A	Matthew F. Smith
1	04-04-20	P4045A	Joanne Smith
1	04-04-20	P4045A	Fisher Oil Company
ĸ	04-04-18	P4117	R. S. Young
K	04-04-18	P4117	Orville Young LLC
ĸ	04-04-18	P4117	Collingwood Appalachian Minerals II, LLC
ĸ	04-04-18	P4117	Collingwood Appalachian Minerals III, LLC
L	04-04-22	P4046D	Michael S. Hooper
L	04-04-22	P4046D	Matthew F. Smith
L	04-04-22	P4046D	Joanne Smith
L	D4-D4-22	P4046D	Fisher Oil Co.
M	04-04-48	P4045A	Matthew F. Smith
M	D4-D4-48	P4045A	Joanne Smith
M	04-04-48	P4045A	Fisher Oil Company
N	D4-04-17	P4117	R. S. Young
N	04-04-17	P4117	Orville Young LLC
N	04-04-17	P4117	Collingwood Appalachian Minerals II, LLC
N	04-04-17	P4117	Collingwood Appalachian Minerals III, LLC
0	04-04-35	P4121	Orville Young LLC
0	04-04-35	P4121	R. S. Young
0	04-04-35	P4121	Collingwood Appalachian Minerals II, LLC
0	04-04-35	P4121	Collingwood Appalachian Minerals III, LLC
P	04-04-21	P4058	R. S. Young
P	04-04-21	P4058	Orville Young LLC
P	04-04-21	P4058	Collingwood Appalachian Minerals II, LLC
P	04-04-21	P4058	Collingwood Appalachian Minerals III, LLC
Q	04-04-33	P4122	Michael G. & Jamy J. Frye Fox

12/10/2021

 -	· ·	• •		-	- 0	-	
 2	2	÷	3				

aeron -		47-073-02605
Jay Bee Oil & Gas DRILLING into the future	DPERATOR'S WELL #: <u>P7S2U</u> DISTRICT: <u>LAFAYETTE</u> COUNTY: <u>PLEASANTS</u> STATE: <u>WV</u>	WELL PLAT PACE 4 OF 4 DATE: 11/18/2021

NO. 708 STATE OF STONAL SUR

David I Jackson P.S. 708

WW-6A1 (5/13)

INFORMATION SUPPLIED UNDER WEST VIRGINIA CODE Chapter 22, Article 6A, Section 5(a)(5) IN LIEU OF FILING LEASE(S) AND OTHER CONTINUING CONTRACT(S)

Under the oath required to make the verification on page 1 of this Notice and Application, I depose and say that I am the person who signed the Notice and Application for the Applicant, and that –

- (1) the tract of land is the same tract described in this Application, partly or wholly depicted in the accompanying plat, and described in the Construction and Reclamation Plan;
- (2) the parties and recordation data (if recorded) for lease(s) or other continuing contract(s) by which the Applicant claims the right to extract, produce or market the oil or gas are as follows:

Lease Name or			12.1	
Number	Grantor, Lessor, etc.	Grantee, Lessee, etc.	Royalty	Book/Page

PLEASE SEE ATTACHED EXHIBIT TO WW-6A1 - 3 total attached pages

Acknowledgement of Possible Permitting/Approval In Addition to the Office of Oil and Gas

The permit applicant for the proposed well work addressed in this application hereby acknowledges the possibility of the need for permits and/or approvals from local, state, or federal entities in addition to the DEP, Office of Oil and Gas, including but not limited to the following:

- WV Division of Water and Waste Management
- WV Division of Natural Resources WV Division of Highways
- U.S. Army Corps of Engineers
- U.S. Fish and Wildlife Service
- County Floodplain Coordinator

The applicant further acknowledges that any Office of Oil and Gas permit in no way overrides, replaces, or nullifies the need for other permits/approvals that may be necessary and further affirms that all needed permits/approvals should be acquired from the appropriate authority before the affected activity is initiated.

Well Operator:	Jay-Bee Oil & Gas,	nc.
By:	Natalie K Haddix	Matalie K Haddeys
lts:	Land Manager	

Page 1 of 1

RECEIVED Office of Oil and Gas

NOV 0 2 2021

WV Department of Environmental Protection

Inter	Disinci Tax wap/Parsei	LEased	Eint	Middle	Las	Lassee Grantoe, etc.	Royalty	Oned Book/Pag
					Reading	Blackrock Enterprises, LLC	312.5%	pending
A .	04-01-02	F4024	Jesse	М,	Barnhart	assigned to BB Land, LLC Blackrock Enterprises, LLC	≥12 5%	pending
A	64-01-02	F4024	Larry	о.	Barnhari	assigned to BB Land, LLC	≥12,5%	pending
À.	64-01-02	P4024	B. Scott Wolfe, Special Commissioner		c/o Tammy Hammett Smith Pleasants County Special Reciever	BB Land, LLC	≥12.5%	322/130
A	04-01-02	P4024	Donna	L	Brewer	BB Land, LLC	212.5%	315/56
A	04-01-02	P4024	Janel	Irenz	Carrera	BB Land, LLC	>12 5%	319/348
A	04-01-02	F4024	Claudia	I.	Cline	BB Land, LLC	212.5%	322/130
A	04-01-02	P4024 P4024	Sharon Kimberly	E.	Cusick Davis	BB Land, LLC BB Land, LLC	>12.5%	322/130
A	04-01-02	F4024	Charles	154	Delong	BB Land, LLC	212.5%	307/441
A	64-01-02	P4024	Deloris (Doris)		Delong	BB Land, LLC	>12.5%	307/447
A	04-01-02	P4024	William	C. "Charlie"	Dhanse, Jr.	BB Land, LLC	212.5%	308/337
A	04-01-02	P4024	Donald	8,	Dutra	BB Land, LLC	≥12:5%	313/526
A	04-01-02	R4024	Lynn	E.	Dutra	BB Land, LLC	≥12.5%	319/589
A	04-01-02	P4024 P4024	Harriett Idella	M. Martin	Filzgerald Grimes	BB Land, LLC BB Land, LLC	>12.5%	pending 319/352
A	04-01-02	F4024	Eileen	C.	Hagen	BB Land, LLC	>12.5%	319/355
A	64-01-02	P4024	Thomas	D.	ilerron	88 Land, LLC	>12.5%	322/130
A	64-01-02	P4024	Belty	Deloug	Howell	88 Land, LLC	≥12.5%	307/444
A	04-01-02	P4024	Andrea	M.	Kulp	BB Land, LLC	212.5%	319/501
A	04-01-02	P4024	Ronald		Martin	BB Land, LLC	212.5%	307/345
A	04-01-02	P4024 P4024	Russell Manford	-	Martin Martin	BB Land, LLC BB Land, LLC	≥12.5%	307/342
A	04-01-02	P4024	Daniel		Martin	BB Land, LLC	>12.5%	318/503
A	04-01-02	P4024	George	Darwin	Martin	BB Land, U.C.	>12.5%	322/130
A	04-01-02	P4024	John	W.	Mills	B8 Land, LLC	>12.5%	320/412
A	04-01-02	P4024	James "Munch"	P	Mills	BB Land, LLC	212.5%	322/406
A	04-01-02	P4024	Tamara	,lean	Nule	BB Land, LLC	≥12.5%	322/130
A	04-01-02	P4024	Donald	Allen	Nute	BB Land, LLC	212.5%	322/130
A	04-01-02	F4024 F4024	Evelyn Sophia	Maxine E.	Orr Pethtel	BB Land, LLC BB Land, LLC	>12.5%	322/130
A	64-01-02	P4024	Edward	W.	Pethtel	BB Land, LLC	>12.5%	322/130
A	04-01-02	P4024	Prances	Delong	Rice	68 Land, LLC	>12:596	307/438
A	04-01-02	F4024	Darey	I	Riggs	BB Land, LLC	≥12.5%	317/447
A	64-01-02	P4024	Melissa		Riggs	89 Land, LLC	>12.5%	319/85
A	64-01-02 64-01-02	P4024 P4024	Randall Gabriel		Riggs	BB Land, LLC BB Land, LLC	≥12.5% ≥12.5%	319/593 322/130
A	04-01-02	P4024	Michelle		Rocchio	BB Land, LLC	>12 5%	322/130
A	04-01-02	P4024	Valorie	1	Russell	BB Land, LLC	≥12,5%	317/444
A	04-01-02	F4024	Janice	Delong	Smith	BB Land, LLC	212.5%	307/450
A	04-01-02	P4024	Laura	E. (Dutra)	Smith	BB Land, LLC	≥12.5%	320/625
A	64-01-02	F4024	Robert	L.	Sorsby	B8 Land, LLC	>12 5%	315/473
A	04-01-02	F4024 F4024	Claresa Meianie	Talsor Elizabeth	Sorsby Sorsby	BB Land, LLC BB Land, LLC	≥12.5%	316/651 322/130
A	04-01-02	P4024	Safly	Virginia	Sorsby	BB Land, LLC	212.5%	322/130
A	04-01-02	P4024	Judith	Ann	Sorsby-Kesner	88 Land, LLC	>12.5%	322/130
A	04 01 02	P4024	Sean	R.	Starrett	BB Land, LLC	>12.5%	322/130
A	04-01-02	F4024	Donna	J.	Stine	88 Land, LLC	≥12.9%	318/684
A	04-01-02	F4024	Mark	<u>S.</u>	Stine	BB land, LLC	>12.5%	320/414
A	04-01-02	F4024 F4024	Eileen Anthony	Martin D.	Tingler Vonstetten	BB Land, ULC BB Land, ULC	>12.5%	308/311
A	04-01-02	F4024	Jay-Bee Royalty, LLC	ы,	Purchased from John B. Martin, Sr.	Jay-Bee Royalty, 1 C	Own	322/130 815/406
A	04-02-02	F4024	JayBee Royalty, LLC		Purchased from Lynne Ann Morton	Jay-Bee Royalty, LLC	Own	310/501
A-	04-01-02	P4024	Jay-Bee Royalty, LLC	-	JBR purchased from Geil Martin	Jay-Bee Royalty, LLC	Dwn	318/626
B	04-04-01	P4057	John P. &	Brenda J.	Riggs	BB Land, LLC	512.5%	343/005
8	04-04-p/o 01	P4057	JBR purchased a porton of John P. Riggs & Brenda J. Riggs	-		lay file? Royalty, U.C.	Own	343/001
в	04-04-p/5 01	P4050	John P. & JBR purchased a porton of John P.	Brenda I.	Ries=	BB Land, LLC	212.5%	343/005
В	04-04-p/o 01	P4050	Riggs & Brenda Riggs			Jay-Bee Royalty, LLC	Own	343/001
В	04-04-p/o D1	P4050T	John P_ &	Brenda J.	Riggs	BB Land, LLC	<u>>12.5%</u>	343/005
Б	04-04-p/p 01	P4065	John P. & JER purchased a porton of John P.	Brenda I.	Riggs	BB Land, LLC	212.5%	343/005
6	04-04-0/0 01	P4065	Riggs & Brenda J. Riggs			lay-Bee Royalty, LLC	Own	343/001
c	04-02-01	P4110	Melissa	Ann	Beald	88 Land, LLC	≥12.5%	308/552
E	04-02-01	P4110	John	Kevin	Campbell	08 Land, LLC	212.5% 212.5%	-

		i	· · · · · · · · · · · · · · · · · · ·					
c	04-02-01	P4110	Craig	Malone	Campbell	BB Land, LLC	<u>></u> 12.5%	308/552
с	04-02-01	P4110	Kirk	Ogden	Campbell	BB Land, LLC	<u>≥</u> 12.5%	308/552
С	04-02-01	P4110	Gene	<u>C.</u>	Campbell	BB Land, LLC	<u>>12.5%</u>	308/555
С	04-02-01	P4110	Deborah	Rowland	Durel	BB Land, LLC	<u>≥</u> 12.5%	309/259
С	04-02-01	P4110	Mary	Cotten	Kay	BB Land, LLC	<u></u>	309/541
С	04-02-01	P4110	William	Corbell	Cotten-Potter	BB Land, LLC	<u>≥</u> 12.5%	310/508
С	04-02-01	P4110	Connie	K.	Campbell	BB Land, LLC	<u>>12.5%</u>	316/221
Ċ	04-02-01	P4110	Diane		Rowland	BB Land, LLC	≥12.5%	317/441
Ċ	04-02-01	P4110	Frederick	V	Reed, Jr.	BB Land, LLC	<u>≥</u> 12.5%	320/629
_							>12.5%	320/236
<u> </u>	04-03-01	P4109	Max	& Linda	Hall	BB Land, LLC		
<u> </u>	04-03-01	P4109	Clinton	<u>G.</u>	Hall, Jr.	BB Land, LLC	<u>12.5%</u>	320/233
E	04-04-08	P4115	Jay-Bee Royatity, LLC		Purchased from Charles Rand Smith 11/17/2020 DB 343/530	Jay-Bee Royalty, LLC	Own	131/549 162/232
E	04-04-08	P4115	Jay-Bee Royatity, LLC		Purchased from Bradfield Trust DB 343/533	Jay-Bee Royalty, LLC	Own	131/549 162/232
E	04-04-08	P4115	Jay-Bee Royatity, LLC		Purchased from Mercy Zavattero DB 343/608	Jay-Bee Royalty, LLC	Own	131/549 162/232
E	04-04-08	P4115	Jay-Bee Royatity, LLC		Purchased from James Abrahamson Living Trust DB 343/613	Jay-Bee Royalty, LLC	Own	131/549 162/232
E	04-04-08	P4115	Jay-Bee Royatity, LLC		Purchased from Jsean Patricia Morrison DB 344/505	Columbia Gas Transmission BB Land, LLC	≥12.5% Assignment	131/549 162/232
E	04-04-08	P4115	Jay-Bee Royatity, LLC		Purchased from John Riggs	Columbia Gas Transmission BB Land, LLC	≥12.5% Assignment	145/309
E	04-04-08	P4115	Heirs of Domonic Zavattere			Columbia Gas Transmission BB Land, LLC	≥12.5% Assignment	131/549 162/232
F	04-04-09	P4115	Jay-Bee Royatity, LLC		Purchased from Charles Rand Smith 11/17/2020 DB 343/530	Jay-Bee Royalty, LLC	Own	131/549 162/232
F	04-04-09	P4115	Jay-Bee Royatity, LLC		Purchased from Bradfield Trust DB 343/533	Jay-Bee Royalty, LLC	Own	131/549 162/232
F	04-04-09	P4115	Jay-Bee Royatity, LLC		Purchased from Mercy Zavattero DB 343/608	Jay-Bee Royalty, LLC	Own	131/549 162/232
F	04-04-09	P4115	Jay-Bee Royatity, LLC		Purchased from James Abrahamson Living Trust DB 343/613	Jay-Bee Royalty, LLC	Own	131/549 162/232
F	04-04-09	P4115	Jay-Bee Royatity, LLC		Purchased from Jsean Patricia Morrison DB 344/505	Columbia Gas Transmission BB Land, LLC	≥12.5% Assignment	131/549 162/232
F	04-04-09	P4115	Jay-Bee Royatity, LLC		Purchased from John Riggs	Columbia Gas Transmission BB Land, LLC	≥12.5% Assignment	145/309
F	04-04-09	P4115	Heirs of Domonic Zavattere			Columbia Gas Transmission BB Land, LLC	≥12.5% Assignment	131/549 162/232
G	04-04-12.1	P4115	Jay-Bee Royatity, LLC		Purchased from Charles Rand Smith 11/17/2020 DB 343/530	Jay-Bee Royalty, LLC	Own	131/549 162/232
G	04-04-12.1	P4115	Jay-Bee Royatity, LLC		Purchased from Bradfield Trust DB 343/533	Jay-Bee Royalty, LLC	Own	131/549 162/232
G	04-04-12.1	P4115	Jay-Bee Royatity, LLC		Purchased from Mercy Zavattero DB 343/608 Purchased from James	Jay-Bee Royalty, LLC	Own	131/549 162/232
G	04-04-12.1	P4115	Jay-Bee Royatlty, LLC		Abrahamson Living Trust DB 343/613	Jay-Bee Royalty, LLC	Own	131/549 162/232
G	04-04-12.1	P4115	Jay-Bee Royatity, LLC		Purchased from Jaean Patricia Morrison DB 344/505	Columbia Gas Transmission BB Land, LLC	≥12.5% Assignment	131/549 162/232
G	04-04-12.1	P4115	Jay-Bee Royatity, LLC		Purchased from John Riggs	Columbia Gas Transmission BB Land, LLC	≥12.5% Assignment	145/309
G	04-04-12.1	P4115	Heirs of Domonic Zavattere			Columbia Gas Transmission BB Land, LLC	≥12.5% Assignment	131/549 162/232
н	04-04-10	P4115	Jay-Bee Royatlty, LLC		Purchased from Charles Rand Smith 11/17/2020 DB 343/530	Jay-Bee Royalty, LLC	Own	131/549 162/232
н	04-04-10	P4115	Jay-Bee Royatlty, LLC		Purchased from Bradifield Trust DB 343/533	Jay-Bee Royalty, LLC	Own	131/549 162/232
н	04-04-10	P4115	Jay-Bee Royatlty, LLC		Purchased from Mercy Zavattero DB 343/608 Purchased from James	Jay-Bee Royalty, LLC	Own	131/549 162/232
н	04-04-10	P4115	Jay-Bee Royatity, LLC		Abrahamson Living Trust DB 343/613	Jay-Bee Royalty, LLC	Own	131/549 162/232

н	04-04-10	P4115	Jay-Bee Royatilty, LLC		Purchased from Jacan Patricia Morrison DB 344/505	Columbia Gas Transmission BB Land, LLC	≥12.5% Assignment	131/549 162/232
н	04-04-10	P4115	Jay-Bee Royatlty, LLC		Purchased from John Riggs	Columbia Gas Transmission BB Land, LLC	≥12.5% Assignment	145/309
н	04-04-10	P4115	Heirs of Domonic Zavattere			Columbia Gas Transmission BB Land, LLC	≥12.5% Assignment	131/549 162/232
1	04-04-11	P4115	Jay-Bee Royatity, LLC		Purchased from Charles Rand Smith 11/17/2020 DB 343/530	Jay-Bee Royalty, LLC	Own	131/549 162/232
1	04-04-11	P4115	Jay-Bee Royatlty, LLC		Purchased from Bradfield Trust DB 343/533	Jay-Bee Royalty, LLC	Own	131/549 162/232
	04-04-11	P4115	Jay-Bee Royatity, LLC		Purchased from Mercy Zavattero DB 343/608	Jay-Bee Royalty, LLC	Own	131/549 162/232
1	04-04-11	P4115	Jay-Bee Royatity, LLC		Purchasod from James Abrahamson Living Trust DB 343/613	Jay-Bee Royalty, LLC	Own	131/549 162/232
•	04-04-11	P4115	Jay-Bee Royatity, LLC		Purchased from Jacan Patricia Morrison DB 344/505	Columbia Gas Transmission BB Land, LLC	≥12.5% Assignment	131/549 162/232
1	04-04-11	P4115	Jay-Bee Royatity, LLC		Purchased from John Riggs	Columbia Gas Transmission BB Land, LLC	≥12.5% Assignment	145/309
ŀ	04-04-11	P4115	Heirs of Domonic Zavattere			Columbia Gas Transmission BB Land, LLC	≥12.5% Assignment	131/549 162/232
L	04-04-20	P4046A	Matthew	F.	Smith	Blackrock Enterprises, LLC assigned to BB Land, LLC	≥12.5% Assignment	293/614
L I	04-04-20	P4046A	Joanne		Smith	Blackrock Enterprises, LLC assigned to BB Land, LLC	<u>≥</u> 12.5%	293/614
1	04-04-20	P4046A	Fisher Oil Company			BB Land, LLC	<u>></u> 12.5%	307/335
ĸ	04-04-18	P4117	R.	S .	Young	BB Land, LLC	<u>≥</u> 12.5%	311/327
K	04-04-18	P4117	Orville Young LLC			BB Land, LLC	<u>≥</u> 12.5%	312/118
к	04-04-18	P4117	Collingwood Appalachian Minerals II, LLC Collingwood Appalachian Minerals III,			BB Land, LLC	<u>≥</u> 12.5%	319/361
к	04-04-18	P4117	LLC			BB Land, LLC	<u>≥</u> 12.5%	319/364
	04-04-22	P4046D	Michael	<u>S.</u>	Hooper	BB Land, LLC	<u>></u> 12.5%	345/526
L	04-04-22	P4046D	Matthew	F.	Smith	BB Land, LLC	<u>>12.5%</u>	345/523
L.	04-04-22	P4046D	Joanne Fisher Oil Co.		Smith	BB Land, LLC	<u>≥</u> 12.5%	345/523
M	04-04-22 04-04-48	P4046D P4046A	Matthew	F.	Smith	BB Land, LLC Blackrock Enterprises, LLC assigned to BB Land, LLC	≥12.5% ≥12.5% Assignment	344/363 293/614
м	04-04-48	P4046A	Joanne		Smith	Blackrock Enterprises, LLC assigned to BB Land, LLC	<u>≥</u> 12.5%	293/614
м	04-04-48	P4046A	Fisher Oil Company			BB Land, LLC	<u>>12.5%</u>	307/335
N	04-04-17	P4117	R	S.	Young	BB Land, LLC	<u>≥</u> 12.5%	311/327
N	04-04-17	P4117	Orville Young LLC			BB Land, LLC	<u>≥</u> 12.5%	312/118
N	04-04-17	P4117	Collingwood Appalachian Minerals II, LLC			BB Land, LLC	<u>≥</u> 12.5%	319/361
N	04-04-17	P4117	Collingwood Appalachian Minerals III, LLC			BB Land, LLC	<u>≥</u> 12.5%	319/364
0	04-04-35	P4121	Orville Young LLC			BB Land, LLC	<u>>12.5%</u>	344/348
0	04-04-35	P4121	<u> </u>	S.	Young	BB Land, LLC	<u>≥</u> 12.5%	344/353
0	04-04-35	P4121	Collingwood Appalachian Minerals II, LLC			BB Land, LLC	<u>></u> 12.5%	pending
o	04-04-35	P4121	Collingwood Appalachian Minerals III, LLC		,	BB Land, LLC	<u>≥</u> 12.5%	pending
P	04-04-21	P4058	R.	S.	Young	BB Land, LLC	<u>≥12.5%</u>	315/59
P P	04-04-21 04-04-21	P4058 P4058	Orville Young LLC Collingwood Appalachian Minerals II,			BB Land, LLC BB Land, LLC	<u>≥12.5%</u> ≥12.5%	<u>316/218</u> 319/361
Р	04-04-21	P4058	LLC Collingwood Appalachian Minerals III, LLC			BB Land, LLC	≥12.5%	319/364
٩	04-04-33	P4122	Michael G. &	Jamy J. Frye	Fox	Connoco Oil & Gas Leasing Development Triad Hunter, LLC	≥12.5% Assignment	213/611 277/482 310/675

AFFIDAVIT FILED PURSUANT TO W.Va.CODE §§22-6-8 & 22-6A-5(a}(5)

STATE OF WEST VIRGINIA

COUNTY OF RITCHIE, to-wit:

Randy Broda, President of Jay-Bee Oil & Gas, Inc., and Randy Broda, Managing Member of BB Land, LLC, being duly sworn, state as follows:


- 1. I, Randy Broda, am the President of the applicant, Jay-Bee Oil & Gas, Inc. In my capacity as President, I am qualified and authorized to certify and verify the information set forth or referenced herein on behalf of the applicant.
- 2. I, Randy Broda, am the Managing Member of BB Land, LLC, which holds the rights to extract, produce or market the oil or gas. In my capacity as Managing Member, I am qualified and authorized to certify and verify the information set forth or referenced herein on behalf of BB Land, LLC.
- 3. We certify that we are authorized by the holders of the right to extract, produce or market the oil or gas, if not the applicant, to state that the applicant has the right to extract, produce or market the oil or gas pursuant to the leasing and other continuing contract information provided in the application(s) for the P7S2U well (API No(s). to be determined), on Form WW-6A1.
- 4. We certify that we are authorized by the owner of the working interest in the well to state that it shall tender to the owner of the oil or gas in place not less than one eighth of the total amount paid to or received by or allowed to the owner of the working interest at the wellhead for the oil or gas so extracted, produced or marketed before deducting the amount to be paid to or set aside for the owner of the oil or gas in place, on all such oil or gas to be extracted, produced or marketed from the well.
- 5. We certify under the penalty of law that we have personally examined and are familiar with the information contained and referenced herein and that, based on our inquiries of those individuals immediately responsible for obtaining the information, we believe that the information is true, accurate, and complete. We are aware that there are significant penalties for submitting false information, including the possibility of fine or imprisonment.

Further, affiants sayeth naught. Randy Broda, President of Jay-Bee Oil & Gas, Inc.

Taken, subscribed and sworn to before me, the undersigned Notary Public, this $\underline{/8^{+}}$ day of \underline{April} , $\underline{2021}$ by Randy Broda, President of Jay-Bee Oil & Gas, Inc., on behalf of the corporation.

My commission expires: NOV. 13, 2021 Thimbully a. OFFICIAL SEAL

Randy Broda, Managing Member of BB Land, LLC



Taken, subscribed and sworn to before me, the undersigned Notary Public, this $\frac{1}{\delta}$ day of $\frac{April}{\delta}$, $\frac{2021}{\delta}$ by Randy Broda, Managing Member of BB Land, LLC, on behalf of the company.

My commission expires: Nov. 13, 2021

Thim herley a. Seuger

ener OFFICIAL SEAL NOTARY PUBLIC, STATE OF WEST VIRGINIA Kimberley A. Swiger 1510 Miletus Road Salem, WV 26428 My Commission Expires November 13, 2021

AFFIDAVIT FILED PURSUANT TO W.Va.CODE §§22-6-8 & 22-6A-5(a}(5)

STATE OF WEST VIRGINIA

COUNTY OF RITCHIE, to-wit:

Randy Broda, President of Jay-Bee Oil & Gas, Inc., and Randy Broda, Managing Member of Jay-Bee Royalty, LLC, being duly sworn, state as follows:

- 1. I, Randy Broda, am the President of the applicant, Jay-Bee Oil & Gas, Inc. In my capacity as President, I am qualified and authorized to certify and verify the information set forth or referenced herein on behalf of the applicant.
- 2. I, Randy Broda, am the Managing Member of Jay-Bee Royalty, LLC, which holds the rights to extract, produce or market the oil or gas. In my capacity as Managing Member, I am qualified and authorized to certify and verify the information set forth or referenced herein on behalf of Jay-Bee Royalty, LLC.
- 3. We certify that we are authorized by the holders of the right to extract, produce or market the oil or gas, if not the applicant, to state that the applicant has the right to extract, produce or market the oil or gas pursuant to the leasing and other continuing contract information provided in the application(s) for the P7S2U well (API No(s). to be determined), on Form WW-6A1.
- 4. We certify that we are authorized by the owner of the working interest in the well to state that it shall tender to the owner of the oil or gas in place not less than one eighth of the total amount paid to or received by or allowed to the owner of the working interest at the wellhead for the oil or gas so extracted, produced or marketed before deducting the amount to be paid to or set aside for the owner of the oil or gas in place, on all such oil or gas to be extracted, produced or marketed from the well.
- 5. We certify under the penalty of law that we have personally examined and are familiar with the information contained and referenced herein and that, based on our inquiries of those individuals immediately responsible for obtaining the information, we believe that the information is true, accurate, and complete. We are aware that there are significant penalties for submitting false information, including the possibility of fine or imprisonment.


Further, affiants sayeth naught.

Randy Broda, President of Jay-Bee Oil & Gas, Inc.

Taken, subscribed and sworn to before me, the undersigned Notary Public, this $\underline{/87}$ day of \underline{April} , $\underline{202}$ by Randy Broda, President of Jay-Bee Oil & Gas, Inc., on behalf of the corporation.

Randy Broda, Managing Member of Jay-Bee Royalty, LLC

My commission expires: NUV. 13, 2021




PUBLIC

Taken, subscribed and sworn to before me, the undersigned Notary Public, this $\underline{/P+}$ day of \underline{April} , $\underline{202}$ by Randy Broda, Managing Member of Jay-Bee Royalty, LLC, on behalf of the company.

My commission expires:

NOV. 13, 2021 ARY PUBLIC

NOTA



4707302605



Jay Bee Oil & Gas, Inc. 3570 Shields Hill Road Cairo, WV 26337

November 1, 2021

Permitting Office Office of Oil and Gas WV Department of Environmental Protection 601 57th Street SE Charleston, WV 25304

Re: P7S2U Well

To Whom It May Concern:

As you know we have applied for a well permit for P7S2U in Pleasants County, West Virginia. This pad is located on what we call the P4024 tract. This wellbore does not travel under any public roads maintained by the West Virginia Department of Highways.

You have requested that we review the courthouse records to determine if the Department of Highways has any right to the minerals underneath this section of roadway. Our outside counsel has reviewed documents in the Pleasants County Courthouse and could find no agreement that conveys mineral interests to the Department of Highways. Therefore, Jay-Bee believes it has obtained leases from all mineral interest holders necessary to proceed with drilling on this tract after the permit is issued.

Should you have any questions, please feel free to contact me.

Sincerely,

Natalie Haddix Land Manager

Jay-Bee Oil & Gas, Inc. 3570 Shields Hill Rd. Cairo, WV 26337~Phone 304-628-3111~Fax 304-628-3119

WW-6AC (1/12) RECEIVED Office of Oll and Gas 4767302605

NOV 0 2 2021

STATE OF WEST VIRGINIA

DEPARTMENTING Freedom IRONMENTAL PROTECTION, OFFICE OF OIL AND GAS

Date of Notice Certification: 11/02/2021

API No. 47- 073	8
Operator's Well No.	P7S2U
Well Pad Name: P7	

Notice has been given:

Pursuant to the provisions in West Virginia Code § 22-6A, the Operator has provided the required parties with the Notice Forms listed below for the tract of land as follows:

State:	West Virginia	UTM NAD 83	Easting: Northing:	490,763.56	
County: District:	Pleasants	UTM NAD 83 N		4,362,205.74	
	Lafayette	Public Road Acces	s:	Mt. Pleasant Road	
Quadrangle:	Bens Run 7.5'	Generally used far	n name:	John and Brenda Riggs	
Watershed:	Middle Island Creek				

Pursuant to West Virginia Code § 22-6A-7(b), every permit application filed under this section shall be on a form as may be prescribed by the secretary, shall be verified and shall contain the following information: (14) A certification from the operator that (i) it has provided the owners of the surface described in subdivisions (1), (2) and (4), subsection (b), section ten of this article, the information required by subsections (b) and (c), section sixteen of this article; (ii) that the requirement was deemed satisfied as a result of giving the surface owner notice of entry to survey pursuant to subsection (a), section ten of this article six-a; or (iii) the notice requirements of subsection (b), section sixteen of this article were waived in writing by the surface owner; and Pursuant to West Virginia Code § 22-6A-11(b), the applicant shall tender proof of and certify to the secretary that the notice requirements of section ten of this article by the applicant.

Pursuant to West Virginia Code § 22-6A, the Operator has attached proof to this Notice Certification that the Operator has properly served the required parties with the following: *PLEASE CHECK ALL THAT APPLY	OOG OFFICE USE ONLY
□ 1. NOTICE OF SEISMIC ACTIVITY or ■ NOTICE NOT REQUIRED BECAUSE NO SEISMIC ACTIVITY WAS CONDUCTED	RECEIVED/ NOT REQUIRED
□ 2. NOTICE OF ENTRY FOR PLAT SURVEY or \blacksquare NO PLAT SURVEY WAS CONDUCTED	□ RECEIVED
□ 3. NOTICE OF INTENT TO DRILL OF □ NOTICE NOT REQUIRED BECAUSE NOTICE OF ENTRY FOR PLAT SURVEY WAS CONDUCTED oF	RECEIVED/ NOT REQUIRED
WRITTEN WAIVER BY SURFACE OWNER (PLEASE ATTACH)	
4. NOTICE OF PLANNED OPERATION	C RECEIVED
5. PUBLIC NOTICE # Plat Survey previously Completed on prior well.	RECEIVED
■ 6. NOTICE OF APPLICATION	□ RECEIVED

Required Attachments:

The Operator shall attach to this Notice Certification Form all Notice Forms and Certifications of Notice that have been provided to the required parties and/or any associated written waivers. For the Public Notice, the operator shall attach a copy of the Class II Legal Advertisement with publication date verification or the associated Affidavit of Publication. The attached Notice Forms and Certifications of Notice shall serve as proof that the required parties have been noticed as required under West Virginia Code § 22-6A. Pursuant to West Virginia Code § 22-6A-11(b), the Certification of Notice to the person may be made by affidavit of personal service, the return receipt card or other postal receipt for certified mailing.



Certification of Notice is hereby given:

THEREFORE, 1 Matalu K. thoday, , have read and understand the notice requirements within West Virginia Code § 22-6A. I certify that as required under West Virginia Code § 22-6A. I have served the attached copies of the Notice Forms, identified above, to the required parties through personal service, by registered mail or by any method of delivery that requires a receipt or signature confirmation. I certify under penalty of law that I have personally examined and am familiar with the information submitted in this Notice Certification and all attachments, and that based on my inquiry of those individuals immediately responsible for obtaining the information, I believe that the information is true, accurate and complete. I am aware that there are significant penalties for submitting false information, including the possibility of fine and imprisonment.

Well Operator:	Jay-Bee Oil & Gas, Inc.	Address:	3570 Shields Hill Road	
By:	Natalie K Haddix		Cairo, WV 26337	
Its:	Land Manager	Facsimile:	304-628-3119	
Telephone:	304-628-3111	Email:	nhaddix@jaybeeoil.com	

NOTAR DISHIGUAL SEAL	Subscribed and sworn before me this 1st day of November, 2021
NOTARY PUBLIC STATE OF WEST VIRGINIA Emily Dawn Potesta 314 Maryland Ave Nutter Fort, WV 26301 My Commission Expires November 10, 2025	My Commission Expires 11/10/2025

Oil and Gas Privacy Notice:

The Office of Oil and Gas processes your personal information, such as name, address and telephone number, as part of our regulatory duties. Your personal information may be disclosed to other State agencies or third parties in the normal course of business or as needed to comply with statutory or regulatory requirements, including Freedom of Information Act requests. Our office will appropriately secure your personal information. If you have any questions about our use or your personal information, please contact DEP's Chief Privacy Officer at deprivacyofficer@wv.gov.

RECEIVED Office of Oil and Gas

NOV 0 2 2021

WV Department of Environmental Protection П

WELL WORK

Well Pad Name: P7

STATE OF WEST VIRGINIA DEPARTMENT OF ENVIRONMENTAL PROTECTION, OFFICE OF OIL AND GAS NOTICE OF APPLICATION

CONSTRUCTION OF AN IMPOUNDMENT OR PIT

RECEIPT OR SIGNATURE CONFIRMATION

Notice Time Requirement: notice shall be provided no later than the filing date of permit application.

 Date of Notice:
 11/1/2021
 Date Permit Application Filed:
 11/2/2021

 Notice of:
 □
 CERTIFICATE OF APPROVAL FOR THE

RECEIVED Office of Oil and Gas

Delivery method pursuant to West Virginia Code § 22-6A-10(b)

Office of Oil and Gas

WV Department of METHOD OF DELIVERY THAT REQUIRES A Environmental Protection

PERSONAL	REGISTERED	
SERVICE	MAIL	

Pursuant to W. Va. Code § 22-6A-10(b) no later than the filing date of the application, the applicant for a permit for any well work or for a certificate of approval for the construction of an impoundment or pit as required by this article shall deliver, by personal service or by registered mail or by any method of delivery that requires a receipt or signature confirmation, copies of the application, the erosion and sediment control plan required by section seven of this article, and the well plat to each of the following persons: (1) The owners of record of the surface of the tract on which the well is or is proposed to be located; (2) The owners of record of the surface tract or tracts overlying the oil and gas leasehold being developed by the proposed well work, if the surface tract is to be used for roads or other land disturbance as described in the erosion and sediment control plan submitted pursuant to subsection (c), section seven of this article; (3) The coal owner, operator or lessee, in the event the tract of land on which the well proposed to be drilled is located [sic] is known to be underlain by one or more coal seams; (4) The owners of record of the surface tract or tracts overlying the oil and gas leasehold being developed by the proposed well work, if the surface tract is to be used for the placement, construction, enlargement, alteration, repair, removal or abandonment of any impoundment or pit as described in section nine of this article; (5) Any surface owner or water purveyor who is known to the applicant to have a water well, spring or water supply source located within one thousand five hundred feet of the center of the well pad which is used to provide water for consumption by humans or domestic animals; and (6) The operator of any natural gas storage field within which the proposed well work activity is to take place. (c)(1) If more than three tenants in common or other co-owners of interests described in subsection (b) of this section hold interests in the lands, the applicant may serve the documents required upon the person described in the records of the sheriff required to be maintained pursuant to section eight, article one, chapter eleven-a of this code. (2) Notwithstanding any provision of this article to the contrary, notice to a lien holder is not notice to a landowner, unless the lien holder is the landowner. W. Va. Code R. § 35-8-5.7.a requires, in part, that the operator shall also provide the Well Site Safety Plan ("WSSP") to the surface owner and any water purveyor or surface owner subject to notice and water testing as provided in section 15 of this rule.

☑ Application Notice ☑ WSSP Notice ☑ E&S Plan Notice ☑ Well Plat Notice is hereby provided to:

SURFACE OWNER(s) Name: John P. Riggs & Brenda J. Riggs	Waine DCO Name
Address: P.O. Box 551, St. Marys, WV 26170	Addre
Name:	
Address:	Name
SURFACE OWNER(s) (Road and/or C	Other Disturbance)
Name: John P. Riggs & Brenda J. Riggs	S. Image
Address: P.O. Box 551, St. Marys, WV 26170	AND/
	Name
Name:	Addre
Address:	
URFACE OWNER(s) (Impoundments	s or Pits) Name
Name:	Addre
Address:	

□ COAL OWNER OR LESSEE Name:	
Address:	
COAL OPERATOR	
Name:	
Address:	
SURFACE OWNER OF WATER WELL	
AND/OR WATER PURVEYOR(s)	
Name: SEE ATTACHED LIST	
Address:	
OPERATOR OF ANY NATURAL GAS STORAGE	FIELD
Name:	
Address:	

*Please attach additional forms if necessary

WW-6A (8-13) API NO. 47-073 OPERATOR WELL NO. P7S20 Well Pad Name: P7

Notice is hereby given:

Pursuant to West Virginia Code § 22-6A-10(b), notice is hereby given that the undersigned well operator has applied for a permit for well work or for a certificate of approval for the construction of an impoundment or pit.

This Notice Shall Include:

Pursuant to W. Va. Code § 22-6A-10(b), this notice shall include: (1) copies of the application; (2) the erosion and sediment control plan required by section seven of this article; and (3) the well plat.

Pursuant to W. Va. Code § 22-6A-10(f), this notice shall include: (1) a statement of the time limits for filing written comments; (2) who may file written comments; (3) the name and address of the secretary for the purpose of filing the comments and obtaining additional information; and (4) a statement that the persons may request, at the time of submitting written comments, notice of the permit decision and a list of persons qualified to test water.

Pursuant to W. Va. Code R. § 35-8-5.7.a, the operator shall provide the Well Site Safety Plan to the surface owner and any water purveyor or surface owner subject to notice and water testing as provided in section 15 of this rule.

Pursuant to W. Va. Code R. § 35-8-15.2.c, this notice shall: (1) contain a statement of the surface owner's and water purveyor's right to request sampling and analysis; (2) advise the surface owner and water purveyor of the rebuttable presumption for contamination or deprivation of a fresh water source or supply; advise the surface owner and water purveyor that refusal to allow the operator to conduct a pre-drilling water well test constitutes a method to rebut the presumption of liability; (3) advise the surface owner and water purveyor of his or her independent right to sample and analyze any water supply at his or her own expense; advise the surface owner and water purveyor whether or not the operator will utilize an independent laboratory to analyze any sample; and (4) advise the surface owner and or water purveyor that he or she can obtain from the Chief a list of water testing laboratories in the subject area capable of and qualified to test water supplies in accordance with standard acceptable methods.

Additional information related to horizontal drilling may be obtained from the Secretary, at the WV Department of Environmental Protection headquarters, located at 601 57th Street, SE, Charleston, WV 25304 (304-926-0450) or by visiting <u>www.dep.wv.gov/oil-and-pas/pages/default.aspx</u>.

Well Location Restrictions

Pursuant to W. Va. Code § 22-6A-12, Wells may not be drilled within two hundred fifty feet measured horizontally from any existing water well or developed spring used for human or domestic animal consumption. The center of well pads may not be located within six hundred twenty-five feet of an occupied dwelling structure, or a building two thousand five hundred square feet or larger used to house or shelter dairy cattle or poultry husbandry. This limitation is applicable to those wells, developed springs, dwellings or agricultural buildings that existed on the date a notice to the surface owner of planned entry for surveying or staking as provided in section ten of this article or a notice of intent to drill a horizontal well as provided in subsection (b), section sixteen of this article was provided, whichever occurs first, and to any dwelling under construction prior to that date. This limitation may be waived by written consent of the surface owner transmitted to the department and recorded in the real property records maintained by the clerk of the county commission for the county in which such property is located. Furthermore, the well operator may be granted a variance by the secretary from these distance restrictions upon submission of a plan which identifies the sufficient measures, facilities or practices to be employed during well site construction, drilling and operations. The variance, if granted, shall include terms and conditions the department requires to ensure the safety and protection of affected persons and property. The terms and conditions may include insurance, bonding and indemnification, as well as technical requirements. (b) No well pad may be prepared or well drilled within one hundred feet measured horizontally from any perennial stream, natural or artificial lake, pond or reservoir, or a wetland, or within three hundred feet of a naturally reproducing trout stream. No well pad may be located within one thousand feet of a surface or ground water intake of a public water supply. The distance from the public water supply as identified by the department shall be measured as follows: (1) For a surface water intake on a lake or reservoir, the distance shall be measured from the boundary of the lake or reservoir. (2) For a surface water intake on a flowing stream, the distance shall be measured from a semicircular radius extending upstream of the surface water intake. (3) For a groundwater source, the distance shall be measured from the wellhead or spring. The department may, in its discretion, waive these distance restrictions upon submission of a plan identifying sufficient measures, facilities or practices to be employed during well site construction, drilling and operations to protect the waters of the state. A waiver, if granted, shall impose any permit conditions as the secretary considers necessary. (c) Notwithstanding the foregoing provisions of this section, nothing contained in this section prevents an operator from conducting the activities permitted or authorized by a Clean Water Act Section 404 permit or other approval from the United States Army Corps of Engineers within any waters of the state or within the restricted areas referenced in this section. (d) The well location restrictions set forth in this section shall not apply to any well on a multiple well pad if at least one of the wells was permitted prior to the effective date of this article. (e) The secretary shall, by December 31, 2012, report to the Legislature on the noise, light, dust and volatile organic compounds generated by the drilling of horizontal wells as they relate to the well location restrictions regarding occupied dwelling structures pursuant to this section. Upon a finding, if any, by the secretary that the well location restrictions regarding occupied dwelling structures are inadequate or otherwise require alteration to address the items



WW-6A (8-13)

examined in the study required by this subsection, the secretary shall have the authority to propose for promulgation legislative rules establishing guidelines and procedures regarding reasonable levels of noise, light, dust and volatile organic compounds relating to drilling horizontal wells, including reasonable means of mitigating such factors, if necessary.

Water Well Testing:

Pursuant to West Virginia Code § 22-6A-10(d), notification shall be made, with respect to surface landowners identified in subsection (b) or water purveyors identified in subdivision (5), subsection (b) of this section, of the opportunity for testing their water well. The operator shall provide an analysis to such surface landowner or water purveyor at their request.

Water Testing Laboratories:

Pursuant to West Virginia Code § 22-6A-10(i), persons entitled to notice pursuant to subsection (b) of this section may contact the department to ascertain the names and locations of water testing laboratories in the subject area capable and qualified to test water supplies in accordance with standard accepted methods. In compiling that list of names the department shall consult with the state Bureau for Public Health and local health departments. A surface owner and water purveyor has an independent right to sample and analyze any water supply at his or her own expense. The laboratory utilized by the operator shall be approved by the agency as being certified and capable of performing sample analyses in accordance with this section.

Rebuttable Presumption for Contamination or Deprivation of a Fresh Water Source or Supply:

W. Va. Code § 22-6A-18 requires that (b) unless rebutted by one of the defenses established in subsection (c) of this section, in any action for contamination or deprivation of a fresh water source or supply within one thousand five hundred feet of the center of the well pad for horizontal well, there is a rebuttable presumption that the drilling and the oil or gas well or either was the proximate cause of the contamination or deprivation of the fresh water source or supply. (c) In order to rebut the presumption of liability established in subsection (b) of this section, the operator must prove by a preponderance of the evidence one of the following defenses: (1) The pollution existed prior to the drilling or alteration activity as determined by a predrilling or prealteration water well test. (2) The landowner or water purveyor refused to allow the operator access to the property to conduct a predrilling or prealteration water well test. (3) The water supply is not within one thousand five hundred feet of the well. (4) The pollution occurred more than six months after completion of drilling or alteration activities. (5) The pollution occurred as the result of some cause other than the drilling or alteration activity. (d) Any operator electing to preserve its defenses under subdivision (1), subsection (c) of this section shall retain the services of an independent certified laboratory to conduct the predrilling or prealteration water well test. A copy of the results of the test shall be submitted to the department and the surface owner or water purveyor in a manner prescribed by the secretary. (e) Any operator shall replace the water supply of an owner of interest in real property who obtains all or part of that owner's supply of water for domestic, agricultural, industrial or other legitimate use from an underground or surface source with a comparable water supply where the secretary determines that the water supply has been affected by contamination, diminution or interruption proximately caused by the oil or gas operation, unless waived in writing by that owner. (f) The secretary may order the operator conducting the oil or gas operation to: (1) Provide an emergency drinking water supply within twenty-four hours; (2) Provide temporary water supply within seventy-two hours; (3) Within thirty days begin activities to establish a permanent water supply or submit a proposal to the secretary outlining the measures and timetables to be used in establishing a permanent supply. The total time in providing a permanent water supply may not exceed two years. If the operator demonstrates that providing a permanent replacement water supply cannot be completed within two years, the secretary may extend the time frame on case-by-case basis; and (4) Pay all reasonable costs incurred by the real property owner in securing a water supply. (g) A person as described in subsection (b) of this section aggrieved under the provisions of subsections (b), (e) or (f) of this section may seek relief in court... (i) Notwithstanding the denial of the operator of responsibility for the damage to the real property owner's water supply or the status of any appeal on determination of liability for the damage to the real property owner's water supply, the operator may not discontinue providing the required water service until authorized to do so by the secretary or a court of competent jurisdiction.

Written Comment:

Pursuant to West Virginia Code § 22-6A-11(a), all persons described in subsection (b), section ten of this article may file written comments with the secretary as to the location or construction of the applicant's proposed well work within thirty days after the application is filed with the secretary. All persons described in West Virginia Code § 22-6A-10(b) may file written comments as to the location or construction of the applicant's proposed well work to the Secretary at:

Chief, Office of Oil and Gas Department of Environmental Protection 601 57th St. SE Charleston, WV 25304 (304) 926-0450

Such persons may request, at the time of submitting written comments, notice of the permit decision and a list of persons qualified to test water. NOTE: YOU ARE NOT REQUIRED TO FILE ANY COMMENT.



WW-6A (8-13) API NO. 47- 073 -OPERATOR WELL NO. P7S2U Well Pad Name: P7

Time Limits and Methods for Filing Comments.

The law requires these materials to be served on or before the date the operator files its Application. You have **THIRTY (30) DAYS** after the filing date to file your comments. Comments must be filed in person or received in the mail by the Chief's office by the time stated above. You may call the Chief's office to be sure of the date. Check with your postmaster to ensure adequate delivery time or to arrange special expedited handling. If you have been contacted by the well operator and you have signed a "voluntary statement of no objection" to the planned work described in these materials, then the permit may be issued at any time.

Pursuant to West Virginia Code § 22-6A-11(c)(2), Any objections of the affected coal operators and coal seam owners and lessees shall be addressed through the processes and procedures that exist under sections fifteen, seventeen and forty, article six of this chapter, as applicable and as incorporated into this article by section five of this article. The written comments filed by the parties entitled to notice under subdivisions (1), (2), (4), (5) and (6), subsection (b), section ten of this article shall be considered by the secretary in the permit issuance process, but the parties are not entitled to participate in the processes and proceedings that exist under sections fifteen, seventeen or forty, article six of this chapter, as applicable and as incorporated into this article by section five of this article.

Comment Requirements

Your comments must be in writing and include your name, address and telephone number, the well operator's name and well number and the approximate location of the proposed well site including district and county from the application. You may add other documents, such as sketches, maps or photographs to support your comments.

Disclaimer: All comments received will be placed on our web site http://www.dep.wv.gov/oil-and-gas/Horizontal-

<u>Permits/Pages/default.aspx</u> and the applicant will automatically be forwarded an email notice that such comments have been submitted. The applicant will be expected to provide a response to comments submitted by any surface owner, water purveyor or natural gas storage operator noticed within the application.

Permit Denial or Condition

The Chief has the power to deny or condition a well work permit. Pursuant to West Virginia Code § 22-6A-8(d), the permit may not be issued or be conditioned, including conditions with respect to the location of the well and access roads prior to issuance if the director determines that:

- (1) The proposed well work will constitute a hazard to the safety of persons;
- (2) The plan for soil erosion and sediment control is not adequate or effective;
- (3) Damage would occur to publicly owned lands or resources; or
- (4) The proposed well work fails to protect fresh water sources or supplies.

A permit may also be denied under West Virginia Code § 22-6A-7(k), the secretary shall deny the issuance of a permit if the secretary determines that the applicant has committed a substantial violation of a previously issued permit for a horizontal well, including the applicable erosion and sediment control plan associated with the previously issued permit, or a substantial violation of one or more of the rules promulgated under this article, and in each instance has failed to abate or seek review of the violation within the time prescribed by the secretary pursuant to the provisions of subdivisions (1) and (2), subsection (a), section five of this article and the rules promulgated hereunder, which time may not be unreasonable.

Pursuant to West Virginia Code § 22-6A-10(g), any person entitled to submit written comments to the secretary pursuant to subsection (a), section eleven of this article, shall also be entitled to receive from the secretary a copy of the permit as issued or a copy of the order modifying or denying the permit if the person requests receipt of them as a part of the written comments submitted concerning the permit application. Such persons may request, at the time of submitting written comments, notice of the permit decision and a list of persons qualified to test water.

WW-6A	
(8-13)	

API NO. 47-073 -OPERATOR WELL NO. P7S2U Well Pad Name: P7

Notice is hereby given by:

Well Operator: Jay-Bee Oil & Gas, Inc	Address: 3570 Shields Hill Road	
Telephone: 304-628-3111	Cairo, WV 26337	
Email: nhaddix@jaybeeoil.com	Facsimile: 304-628-3119	

Oil and Gas Privacy Notice:

The Office of Oil and Gas processes your personal information, such as name, address and telephone number, as part of our regulatory duties. Your personal information may be disclosed to other State agencies or third parties in the normal course of business or as needed to comply with statutory or regulatory requirements, including Freedom of Information Act requests. Our office will appropriately secure your personal information. If you have any questions about our use or your personal information, please contact DEP's Chief Privacy Officer at depprivacyofficer@wv.gov.

OFFICIAL SEAL NOTARY PUBLIC STATE OF WEST VIRGINIA Emily Dawn Potesta 314 Maryland Ave Nutter Fort, WV 26301 My Commission Expires November 10, 2025 mmmmm

day of November 2021 Subscribed and sworn before me this 1st

Notary Public

My Commission Expires 11/10/2025

STATE OF WEST VIRGINIA DEPARTMENT OF ENVIRONMENTAL PROTECTION, OFFICE OF OIL AND GAS NOTICE OF INTENT TO DRILL WAIVER

Pursuant to W. Va. Code § 22-6A-16(b), at least ten days prior to filing a permit application, an operator shall, by certified mail return receipt requested or hand delivery, give the surface owner notice of its intent to enter upon the surface owner's land for the purpose of drilling a horizontal well: Provided, That notice given pursuant to subsection (a), section ten of this article satisfies the requirements of this subsection as of the date the notice was provided to the surface owner: Provided, however, That the notice requirements of this subsection may be waived in writing by the surface owner. The notice, if required, shall include the name, address, telephone number, and if available, facsimile number and electronic mail address of the operator and the operator's authorized representative.

Surface Owner Waiver:

We, John and Brenda Riggs , hereby state that we have read the notice provisions listed above and hereby waive the notice requirements under West Virginia Code § 22-6A-16(b) for the tract of land as follows:

State: County: District: Quadrangle: Watershed:	West Virginia Pleasants Lafavette Bens Run 7.5 Middle Island Grant	Pleasants UTM NAD 83 Lafavette Public Road Acce Bens Run 7.5		<u>490.744.35</u> <u>4.362.200.01</u> Federal Ridge Rd. John and Brenda Rigge		
Watershed:	Middle Island Creek	Generally used f	arm name:	John and Brenda Riggs		

Name: John and Brenda Riggs Address: P.O. Box 551. St. Marys. WV 26146 304-299-2573

Signature Date:

Oil and Gas Privacy Notice:

The Office of Oil and Gas processes your personal information, such as name, address and telephone number, as part of our regulatory duties. Your personal information may be disclosed to other State agencies or third parties in the normal course of business or as needed to comply with statutory or regulatory requirements, including Freedom of Information Act requests. Our office will appropriately secure your personal information. If you have any questions about our use or your personal information, please contact DEP's Chief Privacy Officer at depprivacyofficerary, gov.

*The intent of this waiver is waive notice requirements under West Virginia Code § 22-6A-16(b) for all wells to be drilled by Jay Bee Oil and Gas, Inc on the P6 and P7 drilling locations located in Pleasants County, West Virginia. We have voluntary entered into agreements with Jay Bee to construct a road and drilling location on our property. RECEIVED + Oil and If you have any questions or concerns please do not hesitate to contact me." Office of Oil and Gas

John Riggs

NOV 0 2 2021 WV Department of Environmental Protection

Brenda Riggs

STATE OF WEST VIRGINIA DEPARTMENT OF ENVIRONMENTAL PROTECTION, OFFICE OF OIL AND GAS NOTICE OF INTENT TO DRILL

WAIVER

Pursuant to W. Va. Code § 22-6A-16(b), at least ten days prior to filing a permit application, an operator shall, by certified mail return receipt requested or hand delivery, give the surface owner notice of its intent to enter upon the surface owner's land for the purpose of drilling a horizontal well: Provided, That notice given pursuant to subsection (a), section ten of this article satisfies the requirements of this subsection as of the date the notice was provided to the surface owner: Provided, however, That the notice requirements of this subsection may be waived in writing by the surface owner. The notice, if required, shall include the name, address, telephone number, and if available, facsimile number and electronic mail address of the operator and the operator's authorized representative.

Surface Owner Waiver:

_, hereby state that we have read the notice provisions listed above and hereby waive I. Darrell Tingler the notice requirements under West Virginia Code § 22-6A-16(b) for the tract of land as follows:

State:	West Virginia		Easting:	490,744.35
County:	Pleasants	LI WINAL AS	Northing:	4,362.200.01
District:	Lafayette	Public Road Acces		Federal Ridge Rd.
Quadrangle:	Bens Run 7.5	Generally used far		John and Brenda Riggs
Watershed:	Middle Island Creek			Voini and Bronda 14550
Name: <u>Darrel</u> Address: 169		Signature:	Janell	Tingler
		- D / -	5-10	0
	50 W; Phil C Peters Rd Garden, FL 34787	Date: 6 -	5-19	100000

Oil and Gas Privacy Notice:

The Office of Oil and Gas processes your personal information, such as name, address and telephone number, as part of our regulatory duties. Your personal information may be disclosed to other State agencies or third parties in the normal course of business or as needed to comply with statutory or regulatory requirements, including Freedom of Information Act requests. Our office will appropriately secure your personal information. If you have any questions about our use or your personal information, please contact DEP's Chief Privacy Officer at depprivacyofficer@wv.gov.

The intent of this waiver is waive notice requirements under West Virginia Code § 22-6A-16(b) for all wells to be drilled by Jay Bee Oil and Gas, Inc on the P7 drilling location located in Pleasants County, West Virginia. I have voluntarily entered into an agreement with Jay Bee to construct a road on my property. If you have any questions or concerns please do not hesitate to contact me.

Daniel -

Darrell Tingler

RECEIVED Office of Oil and Gas

NOV 0 2 2021

WV Department of Environmental Protection

12/10/2021

STATE OF WEST VIRGINIA DEPARTMENT OF ENVIRONMENTAL PROTECTION, OFFICE OF OIL AND GRESEIVED NOTICE OF INTENT TO DRILL

WAIVER

NOV 0 2 2021

WV Department of

Pursuant to W. Va. Code § 22-6A-16(b), at least ten days prior to filing a permit application, an operator shall, "By Eentified, mail return receipt requested or hand delivery, give the surface owner notice of its intent to enter upon the surface owner's land for the purpose of drilling a horizontal well: *Provided*, That notice given pursuant to subsection (a), section ten of this article satisfies the requirements of this subsection as of the date the notice was provided to the surface owner: *Provided*, *however*, That the notice requirements of this subsection may be waived in writing by the surface owner. The notice, if required, shall include the name, address, telephone number, and if available, facsimile number and electronic mail address of the operator and the operator's authorized representative.

Surface Owner Waiver:

I. <u>Timothy Martin</u>, hereby state that we have read the notice provisions listed above and hereby waive the notice requirements under West Virginia Code § 22-6A-16(b) for the tract of land as follows:

State:	West Virginia		Easting:	490,744.35
County:	Pleasants	UTM NAD 83	Northing:	4,362.200.01
District:	Lafavette	Public Road Acc		Federal Ridge Rd.
Quadrangle:	Bens Run 7.5			
Watershed:	Middle Island Creek			
Name: Timot	hy Martin	Signature:	Tint	lumento
Address: 27 F	Robinson Lane			7
Weirton,	WV 26062	Date:	6-1-1	9
Watershed: Name: <u>Timot</u> Address: <u>27 F</u>	Middle Island Creek	Generally used fa		John and Brenda Riggs

Oil and Gas Privacy Notice:

The Office of Oil and Gas processes your personal information, such as name, address and telephone number, as part of our regulatory duties. Your personal information may be disclosed to other State agencies or third parties in the normal course of business or as needed to comply with statutory or regulatory requirements, including Freedom of Information Act requests. Our office will appropriately secure your personal information. If you have any questions about our use or your personal information, please contact DEP's Chief Privacy Officer at <u>depprivacyofficer@wv.gov</u>.

The intent of this waiver is waive notice requirements under West Virginia Code § 22-6A-16(b) for all wells to be drilled by Jay Bee Oil and Gas, Inc on the P7 drilling location located in Pleasants County, West Virginia. I have voluntarily entered into an agreement with Jay Bee to construct a road on my property. If you have any questions or concerns please do not hesitate to contact me.

Timvel u

Timothy Martin

STATE OF WEST VIRGINIA DEPARTMENT OF ENVIRONMENTAL PROTECTION, OFFICE OF OIL AND GAS NOTICE OF INTENT TO DRILL

WAIVER

RECEIVED Office of Oil and Gas

NOV 02 2021

Pursuant to W. Va. Code § 22-6A-16(b), at least ten days prior to filing a permit application, an operator shall, by certified mail return receipt requested or hand delivery, give the surface owner notice of its intent to enter up invite any oper's land for the purpose of drilling a horizontal well: *Provided*, That notice given pursuant to subsection (a), section tensor tensor tensor tensor and the notice requirements of this subsection may be waived in writing by the surface owner. The notice, if required, shall include the name, address, telephone number, and if available, facsimile number and electronic mail address of the operator and the operator's authorized representative.

Surface Owner Waiver:

I. <u>Robert Martin</u>, hereby state that we have read the notice provisions listed above and hereby waive the notice requirements under West Virginia Code § 22-6A-16(b) for the tract of land as follows:

State:	West Virginia	TITE ANTADA ON	Easting:	490,744.35
County:	Pleasants	UTM NAD 83	Northing:	4,362.200.01
District:	Lafayette	Public Road Acc	ess:	Federal Ridge Rd.
Quadrangle:	Bens Run 7.5	Generally used fa	arm name:	John and Brenda Riggs
Watershed:	Middle Island Creek	•		
	Martin hispering Pines Lane mberland, WV 26047		Pubert - 30 - 1	Manto

Oil and Gas Privacy Notice:

The Office of Oil and Gas processes your personal information, such as name, address and telephone number, as part of our regulatory duties. Your personal information may be disclosed to other State agencies or third parties in the normal course of business or as needed to comply with statutory or regulatory requirements, including Freedom of Information Act requests. Our office will appropriately secure your personal information. If you have any questions about our use or your personal information, please contact DEP's Chief Privacy Officer at <u>depprivacyofficer@wv.gov</u>.

The intent of this waiver is waive notice requirements under West Virginia Code § 22-6A-16(b) for all wells to be drilled by Jay Bee Oil and Gas, Inc on the P7 drilling location located in Pleasants County, West Virginia. I have voluntarily entered into an agreement with Jay Bee to construct a road on my property. If you have any questions or concerns please do not hesitate to contact me.

Robert Martin

<u>Well</u>	TM/Parcel	Name	Address	WW-6A	CRR Mailed?
P7S2U	04-01-02	John P. Riggs and Brenda J. Riggs	P.O. Box 551, St. Marys, WV 26170	X	WAIVER
P7S2U	4-2-5	John P. Riggs and Brenda J. Riggs	P.O. Box 551, St. Marys, WV 26170	X	WAIVER
P7S2U	4-2-1	Darrell Tinger	16950 W. Phil C. Peters Road, Winter Garden, FL 34787	X	WAIVER
P7S2U	4-2-1	Timothy Martin	27 Robinson Lane, Weirton, WV 26062	Х	WAIVER
P7S2U	4-2-1	Robert Martin	30 Whispering Pines Lane, New Cumberland, WV 26047	Х	WAIVER
P7S2U	4-2-2; 4-3-1	Max E. Hall and Linda L. Hall	2048 Hebron Road, St. Marys, WV 26170	Х	11/1/2021
P7S2U	4-2-2; 4-3-1	Christopher G.Hall	741 Sycamore Street, Belpre, OH 45714	Х	11/1/2021
P7S2U	4-2-2; 4-3-1	Curtis M. Hall	741 Sycamore Street, Belpre, OH 45714	Х	11/1/2021
P7S2U	4-2-2	Rockie Hall	P.O. Box 385, St. Marys, WV 26170	х	11/1/2021
P7S2U	4-2-2	Kathy L. Bayless	4209 Stella Street, Parkersburg, WV 26104	Х	11/1/2021
P7S2U	4-2-2	Vickie E. Nazelrod	163 Heron Drive, St. Marys, WV 26170	Х	11/1/2021
P7S2U	4-2-2	Julie G. Efaw	711 N. 9th Avenue, Paden City, WV 26159	х	11/1/2021
P7S2U	4-2-1	Milford Tingler	10058 Nuway Drive, Pleasant View, TN 37146	Х	11/1/2021
P7S2U	7-11-48	Michael Beagle	260 Autumn Way, Apt. A., Crittenden, KY 41030	Х	11/1/2021

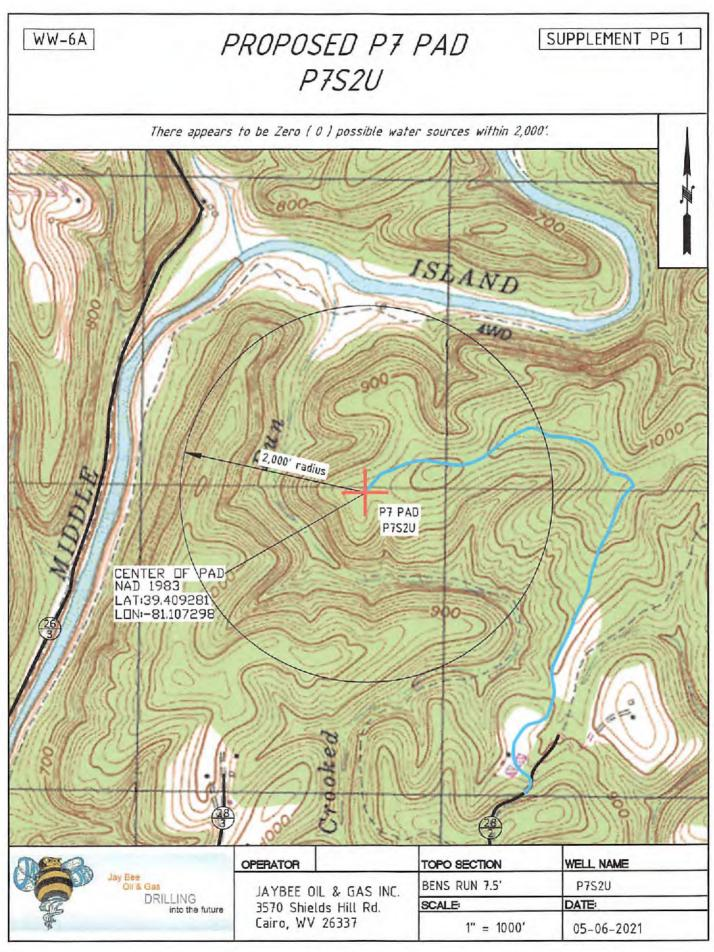
Exhibit 2A

JayBee Oil & Gas Inc. 3570 Shields Hill Rd. Cairo, WV 26337

RESIDENCES WITHIN 2,000 FEET OF P7 WELL PAD

Well: P7S2U District: Lafayette County: Pleasants State: WV

There appears to be Zero (0) Residences within 1,500 feet of the center of well pad for the above referenced well location.



12/10/2021

RECEIVED Office of Oil and Gas

NOV 0 2 2021

STATE OF WEST VIRGINIA DEPARTMENT OF ENVIRONMENTAL PROTECTION, OFFICE OF OIL AND GAS <u>NOTICE OF INTENT TO DRILL</u>

Pursuant to W. Va. Code § 22-6A-16(b), the Notice of Intent to Drill is only required if the notice requirements of W. Va. Code § 22-6A-10(a) have NOT been met or if the Notice of Intent to Drill requirement has NOT been waived in writing by the surface owner.

Notice Time Requirement: Notice shall be provided at least TEN (10) days prior to filing a permit application. Date of Notice: _______ Date Permit Application Filed: ______ 0a|a0a|

Delivery method pursuant to West Virginia Code § 22-6A-16(b)

HAND CERTIFIED MAIL DELIVERY RETURN RECEIPT REQUESTED

Pursuant to W. Va. Code § 22-6A-16(b), at least ten days prior to filing a permit application, an operator shall, by Werffreet meit return receipt requested or hand delivery, give the surface owner notice of its intent to enter upon the surface owner's land for the purpose of drilling a horizontal well: *Provided*, That notice given pursuant to subsection (a), section ten of this article satisfies the requirements of this subsection as of the date the notice was provided to the surface owner: *Provided*, *however*, That the notice requirements of this subsection may be waived in writing by the surface owner. The notice, if required, shall include the name, address, telephone number, and if available, facsimile number and electronic mail address of the operator and the operator's authorized representative,

Notice is hereby provided to the SURFACE OWNER(s):

Name: Jo	hn and Brenda Riggs	
Address:	P.O. Box 551, St. Marys, WV 26146	

1			1
Name: 🛣	Waiver	Attached V	-
Address:			

Notice is hereby given:

Pursuant to West Virginia Code § 22-6A-16(b), notice is hereby given that the undersigned well operator has an intent to enter upon the surface owner's land for the purpose of drilling a horizontal well on the tract of land as follows:

State:	West Virginia	UTM NAD 83 Easting:	490,763.56
County:	Pleasants	OTM NAD 85 Northin	4,362,205.74
District:	Lafayette	Public Road Access:	Mt. Pleasant Road
Quadrangle:	Bens Run 7.5'	Generally used farm name	: John and Brenda Riggs
Watershed:	Middle Island Creek		

This Notice Shall Include:

Pursuant to West Virginia Code § 22-6A-16(b), this notice shall include the name, address, telephone number, and if available, facsimile number and electronic mail address of the operator and the operator's authorized representative. Additional information related to horizontal drilling may be obtained from the Secretary, at the WV Department of Environmental Protection headquarters, located at 601 57th Street, SE, Charleston, WV 25304 (304-926-0450) or by visiting <u>www.dep.wv.gov/oil-and-gas/pages/default.aspx</u>.

Notice is hereby given by:

Well Operator:	Jay-Bee Oil & Gas, Inc.
Address:	3570 Shields Hill Road
Cairo, WV 26337	
Telephone:	304-628-3111
Email:	nhaddix@jaybeecil.com
Facsimile:	304-628-3119

Authorized	Representative:
Address:	

	4	latalie	K. Zk	addie
--	---	---------	-------	-------

Telephone:
Email:
Facsimile:

Oil and Gas Privacy Notice:

The Office of Oil and Gas processes your personal information, such as name, address and telephone number, as part of our regulatory duties. Your personal information may be disclosed to other State agencies or third parties in the normal course of business or as needed to comply with statutory or regulatory requirements, including Freedom of Information Act requests. Our office will appropriately secure your personal information. If you have any questions about our use or your personal information, please contact DEP's Chief Privacy Officer at <u>depprivacyofficer@wv.gov</u>.



STATE OF WEST VIRGINIA DEPARTMENT OF ENVIRONMENTAL PROTECTION, OFFICE OF OIL AND GAS NOTICE OF INTENT TO DRILL

WAIVER

Pursuant to W. Va. Code § 22-6A-16(b), at least ten days prior to filing a permit application, an operator shall, by certified mail return receipt requested or hand delivery, give the surface owner notice of its intent to enter upon the surface owner's land for the purpose of drilling a horizontal well: Provided, That notice given pursuant to subsection (a), section ten of this article satisfies the requirements of this subsection as of the date the notice was provided to the surface owner: Provided, however, That the notice requirements of this subsection may be waived in writing by the surface owner. The notice, if required, shall include the name, address, telephone number, and if available, facsimile number and electronic mail address of the operator and the operator's authorized representative. Office of Oil and Gas

Surface Owner Waiver:

NOV 0 2 2021

Surface Owner Waiver: We, John and Brenda Riggs, hereby state that we have read the notice provisions listed above and hereby waive WV Department of Environment of land as follows: the notice requirements under West Virginia Code § 22-6A-16(b) for the tract of land as follows:

State:	West Virginia	to the fact of fan	a as follows: Environmental Protection
County: District:	Pleasants Lafayette	UTM NAD 83 Easting. Northing	490.744.35
Quadrangle:	Bens Run 7 5	Public Road Access: Generally used farm name:	Federal Ridge Rd. John and Brenda Riggs
M		1	1

Name: John and Brenda Riggs Address: P.O. Box 551, St. Marys, WV 26146 304-299-2573

Grenda C

Oil and Gas Privacy Notice:

The Office of Oil and Gas processes your personal information, such as name, address and telephone number, as part of our regulatory duties. Your personal information may be disclosed to other State agencies or third parties in the normal course of business or as needed to comply with statutory or regulatory requirements, including Freedom of Information Act requests. Our office will appropriately secure your personal information. If you have any questions about our use or your personal information, please contact DEP's Chief Privacy Officer at depprivacyofficer dwv.gov.

The intent of this waiver is waive notice requirements under West Virginia Code § 22-6A-16(b) for all wells to be drilled by Jay Bee Oil and Gas, Inc on the P6 and P7 drilling locations located in Pleasants County, West Virginia. We have voluntary entered into agreements with Jay Bee to construct a road and drilling location on our property. If you have any questions or concerns please do not hesitate to contact me.

John Riggs

Brenda Riggs

WW-6A5 (1/12)

RECEIVED Office of Oil and Gas

NOV 0 2 2021

WV Department of

Environmental Protection

STATE OF WEST VIRGINIA DEPARTMENT OF ENVIRONMENTAL PROTECTION, OFFICE OF OIL AND GAS NOTICE OF PLANNED OPERATION

Notice Time Requirement: notice shall be provided no later than the filing date of permit application. Date Permit Application Filed: 11 /02/2021 Date of Notice: Na

Delivery method pursuant to West Virginia Code § 22-6A-16(c)

CERTIFIED MAIL	HAND
RETURN RECEIPT REOUESTED	DELIVERY

Pursuant to W. Va. Code § 22-6A-16(c), no later than the date for filing the permit application, an operator shall, by certified mail return receipt requested or hand delivery, give the surface owner whose land will be used for the drilling of a horizontal well notice of the planned operation. The notice required by this subsection shall include: (1) A copy of this code section; (2) The information required to be provided by subsection (b), section ten of this article to a surface owner whose land will be used in conjunction with the drilling of a horizontal well; and (3) A proposed surface use and compensation agreement containing an offer of compensation for damages to the surface affected by oil and gas operations to the extent the damages are compensable under article six-b of this chapter. (d) The notices required by this section shall be given to the surface owner at the address listed in the records of the sheriff at the time of notice.

Notice is hereby provided to the SURFACE OWNER(s)

(at the address listed in the records of the sheriff at the time of notice) Name: John and Brenda Riggs Address: P.O. Box 551, St. Marys, WV 26146

		,
A	711	AU
	Waller	Attached
Address:		

Notice is hereby given:

Pursuant to West Virginia Code § 22-6A-16(c), notice is hereby given that the undersigned well operator has developed a planned operation on the surface owner's land for the purpose of drilling a horizontal well on the tract of land as follows:

State:	West Virginia
County:	Pleasants
District:	Lafayette
Quadrangle:	Bens Run 7.5'
Watershed:	Middle Island Creek

UTM NAD 83	Easting: Northing:
Public Road Acc	

490,763.56 4,362,205.74 Mt. Pleasant Road Generally used farm name: John and Brenda Riggs

This Notice Shall Include:

Pursuant to West Virginia Code § 22-6A-16(c), this notice shall include: (1)A copy of this code section; (2) The information required to be provided by W. Va. Code § 22-6A-10(b) to a surface owner whose land will be used in conjunction with the drilling of a horizontal well; and (3) A proposed surface use and compensation agreement containing an offer of compensation for damages to the surface affected by oil and gas operations to the extent the damages are compensable under article six-b of this chapter. Additional information related to horizontal drilling may be obtained from the Secretary, at the WV Department of Environmental Protection headquarters, located at 601 57th Street, SE, Charleston, WV 25304 (304-926-0450) or by visiting www.dep.wv.gov/oil-andgas/pages/default.aspx. natali K. Zho Dolev

Well Operator:	Jay-Bee Oil & Gas, Inc.	Address:	3570 Shields Hill Road		
Telephone:	304-628-3111		Cairo, WV 26337		
Email:	nhaddix@jaybeeoil.com	Facsimile:	304-628-3119		

Oil and Gas Privacy Notice:

The Office of Oil and Gas processes your personal information, such as name, address and telephone number, as part of our regulatory duties. Your personal information may be disclosed to other State agencies or third parties in the normal course of business or as needed to comply with statutory or regulatory requirements, including Freedom of Information Act requests. Our office will appropriately secure your personal information. If you have any questions about our use or your personal information, please contact DEP's Chief Privacy Officer at depprivacyofficer@wv.gov.



STATE OF WEST VIRGINIA DEPARTMENT OF ENVIRONMENTAL PROTECTION, OFFICE OF OIL AND GAS NOTICE OF INTENT TO DRILL WAIVER

Pursuant to W. Va. Code § 22-6A-16(b), at least ten days prior to filing a permit application, an operator shall, by certified mail return receipt requested or hand delivery, give the surface owner notice of its intent to enter upon the surface owner's land for the purpose of drilling a horizontal well: *Provided*, That notice given pursuant to subsection (a), section ten of this article satisfies the requirements of this subsection as of the date the notice was provided to the surface owner. *Provided, however*. That the notice requirements of this subsection may be waived in writing by the surface owner. The notice, if required, shall include the name, address, telephone number, and if available, facsimile number and electronic mail address of the operator and the operator's authorized representative.

Surface Owner Waiver:

Ctata-

We, John and Brenda Riggs _, hereby state that we have read the notice provisions listed above and hereby waive the notice requirements under West Virginia Code § 22-6A-16(b) for the tract of land as follows:

County: District: Quadrangle: Watershed:	Pleasants		Easting: Northing:	Federal Ridge Rd
	Lafayette	Public Road Access		
	DUIS RUI 7.5	Generally used farm		
	Middle Island Creek	contrainy used fail	u name:	
			~	
10		1	1	

Name: John and Brenda Riggs Address: P.O. Box 551. St. Marys, WV 26146 304-299-2573

Brendac

Oil and Gas Privacy Notice:

The Office of Oil and Gas processes your personal information, such as name, address and telephone number, as part of our regulatory dutics. Your personal information may be disclosed to other State agencies or third parties in the normal course of business or as needed to comply with statutory or regulatory requirements, including Freedom of Information Act requests. Our office will appropriately secure your personal information. If you have any questions about our use or your personal information, please contact DEP's Chief Privacy Officer at <u>depprivacyofficer(arwy.gov</u>.

The intent of this waiver is waive notice requirements under West Virginia Code § 22-6A-16(b) for all wells to be drilled by Jay Bee Oil and Gas, Inc on the P6 and P7 drilling locations located in Pleasants County, West Virginia. We have voluntary entered into agreements with Jay Bee to construct a road and drilling location on our property. If you have any questions or concerns please do not hesitate to contact me.

John Riggs

Brenda Riggs

RECEIVED Office of Oil and Gas

NOV 02 2021

WV Department of Environmental Protection





JAY-BEE OIL & GAS, INC.

Permitting Office Office of Oil and Gas West Virginia Dept. of Environmental Protection 601 57th Street SE Charleston, WV 25304

RE: Frac Additives

Permitting Office:

RECEIVED Office of Oil and Gas NOV 02 2021

WV Department of Environmental Protection

As requested on the Well Permit Checklist, the CAS numbers are referenced for all submitted permits on WW6B, page 1, and listed below:

- Water (7732-18-5)
- Sand (14808-60-7, 1344-28-1, 1309-37-1, 13463-67-7)
- Friction Reducer (64742-47-8)
- Scale Inhibitor (107-21-1, 111-46-6)
- Bacteria Prevention (111-30-8, 7173-51-5, 68424-85-1, 64-17-5)
- 15% Vol Acid (7647-01-0)
- Citric Acid (77-92-9)
- Guar Gum (9000-30-0)
- Corrosion Inhibitor (67-56-1, 107-19-7)
- Surfactant (111-76-2)

If you would have any questions concerning this matter, please feel free to contact our office at the numbers listed below.

Sincerely,

alle K. Hadder

Natalie Haddix Land Manager

3570 Shields Hill Rd, Cairo, WV 26337 = Phone 304-628-3111 = Fax 304-628-3119



WEST VIRGINIA DEPARTMENT OF TRANSPORTATION Division of Highways

1900 Kanawha Boulevard East • Building Five • Room 110 Charleston, West Virginia 25305-0430 • (304) 558-3505

Byrd E. White, III Secretary of Transportation/ Commissioner of Highways Jimmy Wriston, P. E. Deputy Secretary/ Deputy Commissioner

August 18, 2021

James A. Martin, Chief Office of Oil and Gas Department of Environmental Protection 601 57th Street, SE Charleston, WV 25304

Subject: DOH Permit for the P7 Pad, Pleasants County P7S2U Well Site RECEIVED Office of Oil and Gas

NOV 02 2021

WV Department of Environmental Protection

Dear Mr. Martin,

This well site will be accessed from a DOH permit #03-2019-0331 which has been issued to Jay-Bee Oil & Gas, Inc. for access to the State Road for a well site located off Pleasants County Route 28/2 SLS MP 0.34.

This operator is in compliance with §22-6A-20 of the WV Code. Operator has signed a DISTRICT WIDE OIL AND GAS ROAD MAINTENANCE BONDING AGREEMENT and provided the required Bond. This operator is currently in compliance with the DOH OIL AND GAS POLICY dated October 1, 2018. This letter is valid for permitting purposes for one year from the date of this letter.

Very Truly Yours,

Gary K. Clayton, P.E. Regional Maintenance Engineer Central Office O&G Coordinator

Cc: Natalie Haddix Jay-Bee Oil & Gas Inc. CH, OM, D-3 File

