

west virginia department of environmental protection

Office of Oil and Gas 601 57th Street, S.E. Charleston, WV 25304 (304) 926-0450 fax: (304) 926-0452

Austin Caperton, Cabinet Secretary www.dep.wv.gov

Wednesday, July 8, 2020
WELL WORK PLUGGING PERMIT
Coal Bed Methane Well Partial Plug

SUMMIT APPALACHIA OPERATING COMPANY, LLC 33300 EGYPT LANE, SUITE E-300

MAGNOLIA, TX 77354

Re: Permit approval for CO-8C 47-081-01433-00-00

This well work permit is evidence of permission granted to perform the specified well work at the location described on the attached pages and located on the attached plat, subject to the provisions of Chapter 22 of the West Virginia Code of 1931, as amended, and all rules and regulations promulgated thereunder, and to any additional specific conditions and provisions outlined in the pages attached hereto. Notification shall be given by the operator to the Oil and Gas Inspector at least 24 hours prior to the construction of roads, locations, and/or pits for any permitted work. In addition, the well operator shall notify the same inspector 24 hours before any actual well work is commenced and prior to running and cementing casing. Spills or emergency discharges must be promptly reported by the operator to 1-800-642-3074 and to the Oil and Gas Inspector.

Upon completion of the plugging well work, the above named operator will reclaim the site according to the provisions of WV Code 22-6-30. Please be advised that form WR-38, Affidavit of Plugging and Filling Well, is to be submitted to this office within 90 days of completion of permitted well work, as should form WR-34 Discharge Monitoring Report within 30 days of discharge of pits, if applicable. Failure to abide by all statutory and regulatory provisions governing all duties and operations hereunder may result in suspension or revocation of this permit and, in addition, may result in civil and/or criminal penalties being imposed upon the operators.

Per 35 CSR 4-5.2.g this permit will expire in two (2) years from the issue date unless permitted well work is commenced. If there are any questions, please feel free to contact me at (304) 926-0450.

James A. Martin Chief

Operator's Well Number: CO-8C

Farm Name: CRAB ORCHARD COAL & L

U.S. WELL NUMBER: 47-081-01433-00-00

Coal Bed Methane Well Partial Plug Date Issued: 7/8/2020

I

PERMIT CONDITIONS

West Virginia Code §22-6-11 allows the Office of Oil and Gas to place specific conditions upon this permit. Permit conditions have the same effect as law. Failure to adhere to the specified permit conditions may result in enforcement action.

CONDITIONS

- 1. All pits must be lined with a minimum of 20 mil thickness synthetic liner.
- 2. In the event of an accident or explosion causing loss of life or serious personal injury in or about the well or while working on the well, the well operator or its contractor shall give notice, stating the particulars of the accident or explosion, to the oil and gas inspector and the Chief within twenty-four (24) hours.
- 3. Well work activities shall not constitute a hazard to the safety of persons.

1) Date April 17th	, 2020
2)Operator's	
Well No.CO-8C	
3) API Well No. 4	47-081 - 01433 P

STATE OF WEST VIRGINIA DEPARTMENT OF ENVIRONMENTAL PROTECTION OFFICE OF OIL AND GAS

	APPLICATION FOR A PERM	
4)		d injection/ Waste disposal/ derground storage) Deep/ Shallow
5)	Location: Elevation 2248 District Trap Hill	Watershed Tributary of Millers Camp Branch County Raleigh Quadrangle Eccles
6)	Well Operator Address Summit Appalachia Operatin 33300 Egypt Lane, Suite E30 Magnolia TX, 77354	
8)	Oil and Gas Inspector to be notified Name Gary Kennedy	TRD
	Address	Address
.0)	Work Order: The work order for the mann	
Š	SEE ATTACHED PLUGGING PROCEDURE And the MSHA 101 C Exercise This CBM well has a vertical cased portion, along with open hole laterals through the coal so the Mining Company is requesting that the O&G Operator infuse the laterals first and all the LATERAS WILL BE INFUSED MINE - THROUGH.	emption eam. In accordance with the MSHA 101C Exemption the Laterals must be infused with Bentonite Gel. Illow for mining to be done. Time frame? WITH GEL TO PROVIDE FOR
Š	SEE ATTACHED PLUGGING PROCEDURE And the MSHA 101 C Exercise This CBM well has a vertical cased portion, along with open hole laterals through the coal so the Mining Company is requesting that the O&G Operator infuse the laterals first and all the LATERAS WILL BE INFUSED MINE THROUGH.	emption eam. In accordance with the MSHA 101C Exemption the Laterals must be infused with Bentonite Gel. Illow for mining to be done. Time frame? WITH GEL TO PROVIDE FOR WICH BE PLUGGED AND ABRINDONED
Š	SEE ATTACHED PLUGGING PROCEDURE And the MSHA 101 C Exercise This CBM well has a vertical cased portion, along with open hole laterals through the coal so the Mining Company is requesting that the O&G Operator infuse the laterals first and all the LATERAS WILL BE INFUSED MINE - THROUGH.	emption eam. In accordance with the MSHA 101C Exemption the Laterals must be infused with Bentonite Gel. Illow for mining to be done. Time frame? WITH GEL TO PROVIDE FOR WICH BE PLUGGED AND ABRINDONED RECELLING A PERMIT FROM
Š	SEE ATTACHED PLUGGING PROCEDURE And the MSHA 101 C Exercise This CBM well has a vertical cased portion, along with open hole laterals through the coal so the Mining Company is requesting that the O&G Operator infuse the laterals first and all the LATERAS WILL BE INFUSED MINE THROUGH. AFTER MINE THROUGH THE WELL AFTER APPLYING FOR AND	emption earn. In accordance with the MSHA 101C Exemption the Laterals must be infused with Bentonite Gel. Illow for mining to be done. Time frame? WITH GEL TO PROVIDE FOR WILL BE PLUGGED AND ABRINDONED RECELLING A PERMIT FROM

Work order approved by inspector They Henrey Date 4/27/2020

CO8C

API# 47008101433

Partial Plugging Procedure

Summit Appalachia Operating Company, LLC proposes to perform a 2-6% bentonite squeeze using a redundant pumping system. The following procedures will be used for partial plugging:

- · BLOW DOWN WELL .
- 1. Tubing rods and pump will be pulled from the well
- 2. 66 barrels (1 barrel = 42 gallon) of water will be pumped into the well. This is 150% of the wells TVD. This will ensure lateral entrance to be open and accepting fluid.
- 3. 972 barrels (1 barrel = 42 gallons) of 2%-6% bentonite gel will then be pumped. This is 125% of the volume of the laterals in the Poca 3. Gel formulation will be a simple mixture of 2%-6% bentonite and fresh water with no other additives.
- 4. The bentonite will be displaced with 66 barrels of water. This is 150% of the TVD.
- 5. The vertical well will be left open until that time it is released to be plugged with cement.

Prior to mixing bentonite, a water sample will be taken and submitted to the cement company in order to verify suitability.

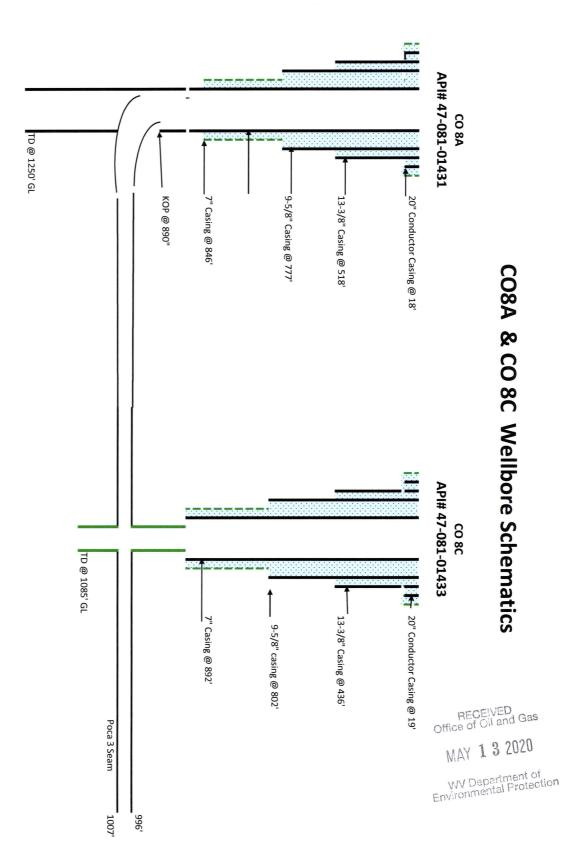
Flow rates, pressures and densities of all fluids will be continuously monitored and recorded. Grab samples of the bentonite will be taken and weighted on mud balance every 15 minutes. The CO 8A & CO8C wells will be left open to vent until mining is complete and vertical sections are cemented.

RECEIVED Office of Oil and Gas

MAY 1 3 2020

WV Department of Environmental Protectic

Ste



the

47-081-01433cP

API# 47008101433

U.S. Department of Labor

Mine Safety and Health Administration 1100 Wilson Boulevard Arlington, Virginia 22209-3939



JUN 0 6 2012

In the matter of: ICG Beckley, LLC Beckley Pocahontas mine I.D. No. 46-05252

MSHA IOLC EXEMPTION

Docket No. M-2009-052-C

Petition for Modification

Proposed Decision and Order

On October 28, 2009, a petition was filed seeking a modification of the application of 30 C.F.R. § 75.1700 to Petitioner's Beckley Pocahontas mine located near Eccles in Raleigh County, West Virginia. The petitioner alleges that the alternative method outlined in the petition will at all times guarantee no less than the same measure of protection afforded by the standard.

Section 30 C.F.R. § 75.1700 provides:

Each operator of a coal mine shall take reasonable measures to locate oil and gas wells penetrating coalbeds or any underground area of a coal mine. When located, such operator shall establish and maintain barriers around such oil and gas wells in accordance with State laws and regulations, except that such barriers shall not be less than 300 feet in diameter, unless the Secretary or his authorized representative permits a lesser barrier consistent with the applicable State laws and regulations where such lesser barrier will be adequate to protect against hazards from such wells to the miners in such mine, or unless the Secretary or his authorized representative requires a greater barrier where the depth of the mine, other geologic conditions, or other factors warrant such a greater barrier.

The extraction of methane from coal seams and surrounding strata is a rapidly growing component of the domestic natural gas supply. Recent innovations in drilling techniques have resulted in development of several types of wells and production methods to extract coalbed methane (CBM) resources. Drill holes are deviated in both the horizontal and vertical planes using these techniques. These techniques differ from vertical gas wells and require different methods in order to plug the wells. Procedures to address the potential hazards presented by CBM wells must be implemented to protect the coal miners who will be exposed to these wells. When coal mines intersect inadequately plugged CBM wells, methane inundations, ignitions and explosions are possible.

The alternative method proposed by Petitioner would include well plugging procedures, water infusion and ventilation methods, and procedures for mining through each CBM well and/or its branches.

Finding of Fact and Conclusion of Law

The Beckley Pocahontas mine is an underground coal mine that operates in the Pocahontas No. 3 coal seam. The mine employs 240 underground coal miners. The mine currently has three working sections that operate six continuous miners in "supersection" configurations. The coal bed is approximately 55 inches in height. The mine liberated 4,428,459 cubic feet of methane in 24 hours when measured during the first quarter of 2011.

CDX Gas, LLC plans to drill approximately 12 CBM wells within the Beckley Pocahontas proposed mining area to produce natural gas for sale to interstate pipelines. These wells will also help reduce methane emissions in the coal mine and, thus, the incidence of face ignitions. The wells are drilled from the surface using directional drilling technology to develop horizontal branches within the coal seam being mined. Drill holes may be deviated in both the horizontal and vertical planes using these techniques. Multiple horizontal branches may be developed from a single well and multiple seams may be developed from a single well. The drilling industry has trademarked several different proprietary names for these drilling processes. For purposes of this Order, these proprietary drilling processes will be referred to as generic "surface directional drilled" (SDD) wells.

On March 10, 2010, MSHA conducted an investigation of ICG 's petition and filed a report of its findings and recommendations with the Administrator for Coal Mine Safety and Health. Based on information gathered during the investigation, MSHA evaluated Petitioner's proposed alternative method and, as amended by the terms and conditions of MSHA, concluded that it would provide the same measure of protection afforded by 30 C.F.R. § 75.1700.

The alternative method has been successfully used to prepare CBM wells for safe intersection by using one or more of the following methods: (1) Cement Plug, (2)

Polymer Gel, (3) Bentonite Gel, (4) Active Pressure Management and Water Infusion, vironmental properties of and (5) Remedial Work. The alternate method will prevent the CBM well methane from entering the underground mine.

Petitioner's proposed alternative method includes provisions from previously approved petition requests that permit a smaller barrier and/or permit mining through properly plugged oil and gas wells. These alternative methods have proven safe and effective

MAY 1 3 2020

when properly implemented. In addition, ICG's petition request includes additional provisions that are specific to SDD wells.

Accordingly, after a review of the entire record, including the petition and MSHA's investigative report, ICG Beckley, LLC is granted a modification of the application of 30 C.F.R. § 75.1700 to its Beckley Pocahontas mine, and this Proposed Decision and Order (PDO) is issued.

ORDER

Wherefore, pursuant to the authority delegated by the Secretary of Labor to the Administrator for Coal Mine Safety and Health, and pursuant to Section 101(c) of the Federal Mine Safety and Health Act of 1977, 30 U.S.C. § 811(c), and 30 C.F.R. Part 44, a modification of the application of 30 C.F.R. § 75.1700 at the Beckley Pocahontas mine is hereby:

GRANTED, to allow mining within or through the 300 foot barrier around SDD gas wells, conditioned upon compliance with the following terms and conditions:

1. DISTRICT MANAGER APPROVAL REQUIRED

A minimum working barrier of 300 feet in diameter shall be maintained around all SDD wells until approval to proceed with mining has been obtained from the District Manager. This barrier extends around all vertical and horizontal branches drilled in the coal seam. This barrier also extends around all vertical and horizontal branches within overlying coal seams subject to caving or subsidence from the coal seam being mined when methane leakage through the subsidence zone is possible. The District Manager may choose to approve each branch intersection, each well, or a group of wells as applicable to the conditions. The District Manager may require a certified review of the proposed methods to prepare the SDD wells for intersection by a professional engineer in order to assess the applicability of the proposed system(s) to the mine-specific conditions.

MANDATORY PROCEDURES FOR PREPARING, PLUGGING, AND 2. REPLUGGING SDD WELLS

MANDATORY COMPUTATIONS AND ADMINISTRATIVE a. PROCEDURES PRIOR TO PLUGGING OR REPLUGGING

WV Department of Environmental Protection Probable Error of Location - Directional drilling systems rely on 1. sophisticated angular measurement systems and computer models to calculate the estimated location of the well bore. This estimated

hole location is subject to cumulative measurement errors so that the distance between actual and estimated location of the well bore increases with the depth of the hole. Modern directional drilling systems are typically accurate within one or two degrees depending on the specific equipment and techniques. The probable error of location is defined by a cone described by the average accuracy of angular measurement around the length of the hole. For example: a hole that is drilled 500 vertical feet and deviated into a coal seam at a depth of 700 feet would have a probable error of location at a point that is 4,000 feet from the hole collar (about 2,986 ft. horizontally from the well collar) of 69.8 ft. (4,000 ft. x sine (1.0 degree)) if the average accuracy of angular measurement was one degree and 139.6 ft if the average accuracy of angular measurement was two degrees. In addition to the probable error of location, the true hole location is also affected by underground survey errors, surface survey errors, and random survey errors.

- 2. Minimum Working Barrier Around Well - For purposes of this Order, the minimum working barrier around any coalbed methane well or branches of a coalbed methane well in the coal seam is 50 feet plus the probable error of location. For example: for a hole that is drilled 500 vertical feet and deviated into a coal seam at a depth of 700 feet using drilling equipment that has an average accuracy of angular measurement of one degree, the probable error of location at a point that is 4,000 feet from the hole collar is 69.8 ft. Therefore, the minimum working barrier around this point of the well bore is 120 ft. (69.8 ft. plus 50 ft., rounded up to the nearest foot). The 50additional feet is a reasonable separation between the probable location of the well and mining operations. When mining is within the minimum working barrier distance from a coalbed methane well or branch, the mine operator must comply with the provisions of this Order. Coalbed methane wells must be prepared in advance for safe intersection and specific procedures must be followed on within this minimum working barrier around the well. The District RECEIVED within this minimum working barrier around the well. the mining section in order to protect the miners when mining Within this minimum working parties around MAY 13 2020 Environmental Protection location errors, or other factors warrant a greater barrier.
- 3. <u>Ventilation Plan Requirements</u> The ventilation plan shall contain a description of all SDD coalbed methane wells drilled in the area to be mined. This description should include the well numbers, the

date drilled, the diameter, the casing information, the coal seams developed, maximum depth of the wells, abandonment pressures, and any other information required by the District Manager. All or part of this information may be listed on the 30 C.F.R. § 75.372 map. The ventilation plan shall include the techniques that the mine operator plans to use to prepare the SDD wells for safe intersection, the specifications and steps necessary to implement these techniques, and the required operational precautions that are required when mining within the minimum working barrier. In addition, the ventilation plan will contain any additional information or provisions related to the SDD wells required by the District Manager. Increased air quantities in the last open crosscut and in the working faces may be included in the ventilation plan when mining is within the minimum working barrier.

- 4. <u>Ventilation Map</u> The ventilation map specified in 30 C.F.R. § 75.372 shall contain the following information:
 - i. The surface location of all coalbed methane wells in the active mining area and any projected mining area as specified in 30 C.F.R. § 75.372(b)(14);
 - ii. Identifying information of coalbed methane wells (i.e. API hole number or equivalent);
 - iii. The date that gas production began from the well;
 - The coal seam intersection of all coalbed methane wells;
 - v. The horizontal extents in the coal seam of all coalbed methane wells and branches;
 - vi. The outline of the probable error of location of all coalbed methane wells; and
 - vii. The date of mine intersection and the distance between estimated and actual locations for all intersections of the coalbed methane well and branches.

Office of Oil and Gas MAY 1 3 2020 WW Department of Environmental Protection

b. MANDATORY PROCEDURES FOR PLUGGING OR REPLUGGING SDD WELLS

The mine operator shall include one of more of the following methods to prepare SDD wells for safe intersection in the mine ventilation plan. The methods approved in the ventilation plan must be completed on each

SDD well before mining encroaches on the minimum working barrier around the well or branch of the well in the coal seam being mined. If methane leakage through subsidence cracks is a problem when retreat mining, the minimum working barrier must be maintained around wells and branches in overlying coal seams or the wells and branches must be prepared for safe intersection as specified in the mine ventilation plan.

1. Cement Plug - Cement may be used to fill the entire SDD hole system. Squeeze cementing techniques are necessary for SDD plugging due to the lack of tubing in the hole. Cement should fill void spaces and eliminate methane leakage along the hole. Once the cement has cured, the SDD system may be intersected multiple times without further hole preparation. Gas cutting occurs if the placement pressure of the cement is less than the methane pressure in the coal seam. Under these conditions, gas will bubble out of the coal seam and into the unset cement creating a pressurized void or series of interconnected pressurized voids. Water cutting occurs when formation water and standing water in the hole invades or displaces the unset cement. Standing water has to be bailed out of the hole or driven into the formation with compressed gas to minimize water cutting. The cement pressure must be maintained higher than the formation pressure until the cement sets to minimize both gas and water cutting. The cementing program in the ventilation plan must address both gas and water cutting.

Due to the large volume to be cemented and potential problems with cement setting prior to filling the entire SDD system, adequately sized pumping units with back-up capacity must be used. Various additives such as retarders, lightweight extenders, viscosity modifiers, thixotropic modifiers, and fly ash may be used in the cement mix. The volume of cement pumped should exceed the estimated hole volume to ensure the complete filling of all voids. The complete cementing program, including hole dewatering, cement, additives, pressures, pumping times and equipment must be specified in the ventilation plan. The material safety data sheets (MSDS) for all cements, additives and components and any personal protective equipment and techniques to protect workers from the MAY 1 3 2020 potentially harmful effects of the cement and cement components should we potentially harmful effects of the cement and cement components should we potentially harmful effects of the cement and cement mixes, cement the light protection for each hole plugged.

SDD holes may be plugged with cement years in advance of mining. However, the District Manager shall require suitable documentation of the

cement plugging in order to approve mining within the minimum working barrier around coalbed methane wells.

2. Polymer Gel - Polymer gels start out as low viscosity, water-based mixtures of organic polymers that are crosslinked using time-delayed activators to form a water-insoluble, high-viscosity gel after being pumped into the SDD system. Although polymer gel systems never solidify, the activated gel should develop sufficient strength to resist gas flow. A gel that is suitable for treating SDD wells for mine intersection will reliably fill the SDD system and prevent gas-filled voids. Any gel chemistry used for plugging SDD wells should be resistant to bacterial and chemical degradation and remain stabile for the duration of mining through a SDD system.

Water may dilute the gel mixture to the point where it will not set to the required strength. Water in the holes should be removed before injecting the gel mixture. Water removal can be accomplished by conventional bailing and then injecting compressed gas to squeeze the water that accumulates in low spots back into the formation. Gas pressurization should be continued until the hole is dry. Another potential problem with gels is that dissolved salts in the formation waters may interfere with the cross-linking reactions. Any proposed gel mixtures must be tested with actual formation waters.

Equipment to mix and pump gels should have adequate capacity to fill the hole before the gel sets. Back-up units should be available in case something breaks while pumping. The volume of gel pumped should exceed the estimated hole volume to ensure the complete filling of all voids and allow for gel to infiltrate the joints in the coal seam surrounding the hole. Gel injection and setting pressures should be specified in the ventilation plan. To reduce the potential for an inundation of gel, the final level of gel should be close to the level of the coal seam and the remainder of the hole should remain open to the atmosphere until mining in the vicinity of the SDD system is completed. Packers may be used to isolate of the SDD system.

The complete polymer gel program, including advance testing of the gel work Department of with formation water, dewatering systems, gel specifications, gel quantities, gel placement, pressures, and pumping equipment must be specified in the ventilation plan. The MSDS for all gel components and any personal protective equipment and techniques to protect workers from the potentially harmful effects of the gel and gel components should

be included in the ventilation plan. A record of the calculated hole volume, gel quantities, gel formulation, pump pressures, and flow rates and times should be retained for each hole that is treated with gel. Other gel chemistries other than organic polymers may be included in the ventilation plan with appropriate methods, parameters, and safety precautions.



Bentonite Gel – High-pressure injection of bentonite gel into the SDD system will infiltrate the cleat and butt joints of the coal seam near the well bore and effectively seal these conduits against the flow of methane. Bentonite gel is a thixotropic fluid that sets when it stops moving. Bentonite gel has a significantly lower setting viscosity than polymer gel. While the polymer gel fills and seals the borehole, the lower strength bentonite gel must penetrate the fractures and jointing in the coal seam in order to be effective in reducing formation permeability around the hole. The use of bentonite gel is restricted to depleted CBM applications that have low abandonment pressures and limited recharge potential. In general, these applications will be mature CBM fields with long production histories.

A slug of water should be injected prior to the bentonite gel in order to minimize moisture-loss bridging near the well bore. The volume of gel pumped should exceed the estimated hole volume to ensure that the gel infiltrates the joints in the coal seam for several feet surrounding the hole. Due to the large gel volume and potential problems with premature thixotropic setting, adequately sized pumping units with back-up capacity are required. Additives to the gel may be required to modify viscosity, reduce filtrates, reduce surface tension, and promote sealing of the cracks and joints around the hole. To reduce the potential for an inundation of bentonite gel, the final level of gel should be approximately the elevation of the coal seam and the remainder of the hole should remain open to the atmosphere until mining in the vicinity of the SDD system is completed. If a water column is used to pressurize the gel, it must be bailed down to the office of old and gas and seam elevation prior to intersection.

The complete bentonite gel program, including formation infiltration and permeability reduction data, hole pretreatment, gel specifications, additives, gel quantities flow rates, injection pressures and infiltration times, must be specified in the ventilation plan. The ventilation plan should list the equipment used to prepare and pump the gel. The MSDS for all gel components and any personal protective equipment and techniques to protect workers from the potentially harmful effects of the

MAY 1 3 2020

gel and additives should be included in the ventilation plan. A record of hole preparation, gel quantities, gel formulation, pump pressures, and flow rates and times should be retained for each hole that is treated with bentonite gel.

4. Active Pressure Management and Water Infusion - Reducing the pressure in the hole to less than atmospheric pressure by operating a vacuum blower connected to the wellhead may facilitate safe intersection of the hole by a coal mine. The negative pressure in the hole will limit the quantity of methane released into the higher pressure mine atmosphere. If the mine intersection is near the end of a horizontal branch of the SDD system, air will flow from the mine into the upstream side of the hole and be exhausted through the blower on the surface. On the downstream side of the intersection, if the open hole length is short, the methane emitted from this side of the hole may be diluted to safe levels with ventilation air. Conversely, safely intersecting this system near the bottom of the vertical hole may not be possible because the methane emissions from the multiple downstream branches may be too great to dilute with ventilation air. The methane emission rate is directly proportional to the length of the open hole. Successful application of vacuum systems may be limited by caving of the hole or water collected in dips in the SDD system. Another important factor in the success of vacuum systems is the methane liberation rate of the coal formation around the well-older, more depleted wells that have lower methane emission rates are more amenable to this technique. The remaining methane content and the formation permeability should be addressed in the ventilation plan.

Packers may be used to reduce methane inflow into the coal mine after intersection. All packers on the downstream side of the hole must be equipped with a center pipe so that the inby methane pressure may be measured or so that water may be injected. Subsequent intersections should not take place if pressure in a packer-sealed hole is excessive. Alternatively, methane produced by the downstream hole may be piped to an in-mine degas system to safely transport the methane out of the mine or may be piped to the return air course for dilution. In-mine methane piping should be protected as stipulated in "Piping Methane in Underground Coal Mines," MSHA IR 1094, (1978). Protected methane diffusion zones may be established in return air courses if needed. WV Department of Detailed sketches and safety precautions for methane collection, piping and diffusion systems must be included in the ventilation plan (30 C.F.R. § 75.371(ee)).

Water infusion prior to intersecting the well will temporarily limit methane flow. Water infusion may also help control coal dust levels during mining. High water infusion pressures may be obtained prior to the initial intersection by the hydraulic head resulting from the hole depth or by pumping. Water infusion pressures for subsequent intersections are limited by leakage around in-mine packers and limitations of the mine water distribution system. If water infused prior to the initial intersection, the water level in the hole must be lowered to the coal seam elevation before the intersection.

The complete pressure management strategy including negative pressure application, wellhead equipment, and use of packers, in-mine piping, methane dilution, and water infusion must be specified in the ventilation plan. Procedures for controlling methane in the downstream hole must be specified in the ventilation plan. The remaining methane content and formation permeability should be addressed in the ventilation plan. The potential for the coal seam to cave into the well should be addressed in the ventilation plan. Dewatering methods should be included in the ventilation plan. A record of the negative pressures applied to the system, methane liberation, use of packers and any water infusion pressures and application time should be retained for each intersection.

- Remedial work If problems are encountered in preparing the holes for 5. safe intersection, then remedial measures must be taken to protect the miners. For example: if only one-half of the calculated hole volume of cement could be placed into a SDD well due to hole blockage, holes should be drilled near each branch that will be intersected and squeeze cemented using pressures sufficient to fracture into the potentially empty SDD holes. The District Manager will approve remedial work in the ventilation plan on a case-by-case basis.
- MANDATORY PROCEDURES AFTER APPROVAL HAS BEEN GRANTED 3. BY THE DISTRICT MANAGER TO MINE WITHIN THE MINIMUM WORKING BARRIER AROUND THE WELL OR BRANCH OF THE WELL

The mine operator, the District Manager, the miners' representative, or the W Department of Conference prior to any intersection or after any a. intersection to discuss issues or concerns. Upon receipt of any such request, the District Manager shall schedule a conference. The party requesting the conference shall notify all other parties listed above within a reasonable time prior to the conference to provide opportunity for participation.

- b. The mine operator must notify the District Manager, the State and the miners' representative at least 48 hours prior to the intended intersection of any coalbed methane well.
- c. The initial intersection of a well or branch of a well typically has a higher risk than subsequent intersections. The initial intersection typically indicates if the well preparation is sufficient to prevent the inundation of methane. For the initial intersection of a well or branch, the following procedures are mandatory:
 - 1. When mining advances within the minimum barrier distance of the well or branches of the well, the entries that will intersect the well or branches must be posted with a readily visible marking. For longwalls, both the head and tailgate entries must be so marked. Marks must be advanced to within 100 feet of the working face as mining progresses. Marks will be removed after well or branches are intersected in each entry or after mining has exited the minimum barrier distance of the well.
 - 2. Entries that will intersect vertical segments of a well shall be marked with drivage sights in the last open crosscut when mining is within 100 feet of the well. When a vertical segment of a well will be intersected by a longwall, drivage sights shall be installed on 10-foot centers starting 50 feet in advance of the anticipated intersection. Drivage sights shall be installed in both the headgate and tailgate entries of the longwall.
 - 3. The operator shall ensure that fire-fighting equipment, including fire extinguishers, rock dust, and sufficient fire hose to reach the working face area of the mine-through (when either the conventional or the continuous mining method is used) is available and operable during all well mine-throughs. The fire hose shall be located in the last open crosscut of the entry or room. The operator shall maintain the water line to the belt conveyor tailpiece along with a sufficient amount of fire hose to reach the farthest point of Office of Oil and Gas penetration on the section. When the longwall mining method is used, a hose to the longwall water supply is sufficient. All fire MAY 1 3 2020 hoses shall be connected and ready for use, but do not have to be WV Department of Environmental Protection charged with water, during the cut-through.

- 4. The operator shall ensure that sufficient supplies of roof support and ventilation materials are available at the working section. In addition, emergency plugs, packers, and setting tools to seal both sides of the well or branch shall be available in the immediate area of the cut-through.
- 5. When mining advances within the minimum working barrier distance from the well or branch of the well, the operator shall service all equipment and check for permissibility at least once daily. Daily permissibility examinations must continue until the well or branch is intersected or until mining exits the minimum working barrier around the well or branch.
- 6. When mining advances within the minimum working barrier distance from the well or branch of the well, the operator shall calibrate the methane monitor(s) on the longwall, continuous mining machine, or cutting machine and loading machine at least once daily. Daily methane monitor calibration must continue until the well or branch is intersected or until mining exits the minimum working barrier around the well or branch.
- 7. When mining is in progress, the operator shall perform tests for methane with a handheld methane detector at least every 10 minutes from the time that mining with the continuous mining machine or longwall face is within the minimum working barrier around the well or branch. During the cutting process, no individual shall be allowed on the return side until the minethrough has been completed and the area has been examined and declared safe. The shearer must be idle when any miners are inby the tail drum.
- When using continuous or conventional mining methods, the working place shall be free from accumulations of coal dust and coal spillages, and rock dust shall be placed on the roof, rib, and floor within 20 feet of the face when mining through the well or branch. The headgate and tailgate entries of longwall sections shall be adequately rock dusted. Shields and other equipment along the longwall face where coal dust may accumulate shall be washed down at least once per shift.

 When using continuous or conventional mining methods, the working place shall be free from accumulations of coal dust and coal dust and coal spillages, and rock dust shall be placed on the roof, rib, and floor within 20 feet of the face when mining through the well or branch. The headgate and tailgate entries of longwall sections shall be adequately rock dusted. Shields and other equipment along the longwall face where coal dust may accumulate shall be washed down at least once per shift.
- Immediately after the well or branch is intersected, the operator shall de-energize all equipment, and the certified person shall

- thoroughly examine and determine the working place safe before mining is resumed.
- 10. After a well or branch has been intersected and the working place determined safe, mining shall continue inby the well a sufficient distance to permit adequate ventilation around the area of the well or branch.
- 11. No open flame shall be permitted in the area until adequate ventilation has been established around the well bore or branch. Any casing, tubing or stuck tools will be removed using the methods approved in the ventilation plan.
- 12. No person shall be permitted in the area of the mine-through operation inby the last open crosscut during active mining except those actually engaged in the operation, including company personnel, representatives of the miners, personnel from MSHA, and personnel from the appropriate State agency.
- 13. The operator shall warn all personnel in the mine to the planned intersection of the well or branch prior to their going underground if the planned intersection is to occur during their shift. This warning shall be repeated for all shifts until the well or branch has been intersected.
- 14. The mine-through operation shall be under the direct supervision of a certified person. Instructions concerning the mine-through operation shall be issued only by the certified person in charge.
- 15. All miners shall be in known locations and in constant two-way communications with the responsible person under 30 C.F.R. § 75.1501 when active mining occurs within the minimum working barrier of the well or branch.
- 16. The responsible person required under 30 C.F.R. § 75.1501 is responsible for well intersection emergencies. The well intersection procedures must be reviewed by the responsible person prior to any planned intersection.

17. A copy of the order shall be maintained at the mine and be available to the miners.

Office of Oil and Gas

WV Department of Environmental Protection

- 18. The provisions of this order do not impair the authority of representatives of MSHA to interrupt or halt the mine-through operation and to issue a withdrawal order when they deem it necessary for the safety of the miners. MSHA may order an interruption or cessation of the mine-through operation and/or a withdrawal of personnel by issuing either a verbal or a written order to that effect to a representative of the operator, which order shall include the basis for the order. Operations in the affected area of the mine may not resume until a representative of MSHA permits resumption of mine-through operations. The mine operator and miners shall comply with verbal or written MSHA orders immediately. All verbal orders shall be committed to writing within a reasonable time as conditions permit.
- d. For subsequent intersections of branches of a well, appropriate procedures to protect the miners shall be specified in the ventilation plan.

4. MANDATORY PROCEDURES AFTER SDD INTERSECTIONS

- a. All intersections with SDD wells and branches that are in intake air courses shall be examined as part of the pre-shift examinations required under 30 C.F.R. § 75.360.
- b. All other intersections with SDD wells and branches shall be examined as part of the weekly examinations required under 30 C.F.R. § 75.364.

5. OTHER REQUIREMENTS

a. Within 30 days after this Order becomes final, the operator shall submit proposed revisions for its approved 30 C.F.R. Part 48 training plan to the District Manager. These proposed revisions shall include initial and refresher training regarding compliance with the terms and conditions stated in the Order. The operator shall provide all miners involved in the mine-through of a well or branch with training regarding the requirements of this Order prior to mining within the minimum working barrier of the next well or branch intended to be mined through.

What is a submit proposed revisions shall include initial and refresher training regarding that the terms and conditions stated in the Order. The operator shall provide all miners involved in the mine-through of a well or branch with training regarding the requirements of this Order prior to mining within the minimum working barrier of the next well or branch intended to be mined through.

b. Within 30 days after this Order becomes final, the operator shall submit proposed revisions for its approved mine emergency evacuation and firefighting program of instruction required by 30 C.F.R § 75.1501. The operator shall revise the program to include the hazards and evacuation

procedures to be used for well intersections. All underground miners shall be trained in this revised program within 30 days of the approval of the revised mine emergency evacuation and firefighting program of instruction.

Any party to this action desiring a hearing on this matter must file in accordance with 30 C.F.R. § 44.14, within 30 days. The request for hearing must be filed with the Administrator for Coal Mine Safety and Health, 1100 Wilson Boulevard, Arlington, Virginia 22209-3939.

If a hearing is requested, the request shall contain a concise summary of position on the issues of fact or law desired to be raised by the party requesting the hearing, including specific objections to the proposed decision. A party other than Petitioner who has requested a hearing may also comment upon all issues of fact or law presented in the petition, and any party to this action requesting a hearing may indicate a desired hearing site. If no request for a hearing is filed within 30 days after service thereof, the Proposed Decision and Order will become final and must be posted by the operator on the mine bulletin board at the mine.

Charles J. Thomas

Deputy Administrator for Coal Mine Safety and Health

Office of Oil and Gas

MAY 1 3 2020

WW Department of Environmental Protection

Certificate of Service

I hereby certify that a copy of this Proposed Decision and Order was served personally or mailed, postage prepaid, this _______ day of _______, 2012, to:

April Min ICG, LLC Counsel for ICG Beckley, LLC 300 Corporate Centre Drive Scott Depot, WV 25560

Shameka Green

Secretary

cc: Mr. C.A. Philips, Department of Energy, Division of Mines and Minerals

Office of Oil and Gas

MAY 1 3 2020

WV Department of Environmental Protection

State of West Virginia Division of Environmental Protection Section of Oil & Gas

Well Operator's Report of Well Work

Farm nam	e: Crab Or	chard Coal and	Land Company		Operato	or Well No:	CO-8C	
Location:	Elevation	2249.41	_	Qua	drangle:	Eccles		
	District:	Trap Hill	-	Cou	nty:	Raleigh	RECI	EIVED Oil & Gas
		Latitude: Longitude:	14,092 Feet So 5,785 Feet W	outh of 37 Dest of 81 D	eg. 50 Min eg. 15 Min	. 00 Sec. . 00 Sec.		2 2008
Company:	P.O. Box Pineville,	609 WV 24874				En	WV Depa vironment	rtment of al Protection
Agent: Mid	chael McC	own				_		
Well Work	ued: commenc completed	an <u>5/29/07</u> ed: <u>7/23/07</u> d: <u>10/4/07</u>		Casing & Tubing Size	Used in Drilling	Left in Well	Cement Fill up	
Permission	granted o	on:		20"	19'	19'	CTS	
Total depth	h (ft) 10	ole Rig		13 3/8"	436'	436'	230 Sks	
Fresh water	er aeptns (1	π) <u>N/A</u>		9 5/8"	802	802'	375 Sks	
Salt water Is coal bein	ng mined in	the area (Y/N)	? Y	7"	892'	892'	200 Sks	
OPEN FLO	oducing for s: Initial	mation <u>Poca N</u> open flow <u>N/A</u>	Mcf/d		Pay zon Oil: I	e depth (ft) nitial open f	low Bb	al/d
	Final	nen flow N/A	Mcf/d veen initial and fi psig (surface	inal tests: _ e pressure)		-inal onen ti		ol/d
Sec Gas Sta	cond Produs:	ucing formation Initial open flow Final open flow Time of open flow essure	Poca No. 2 w N/A Mcf/d v N/A Mcf/d flow between initi psig (surface	ial and final e pressure)	Pay zon Oil: I tests: after	e depth (ft) nitial open f Final open fl	low B _i hours _{office}	e of Oil and Gas
	NG OR STI GEOLOGIC		UT THE FOLLOV 'SICAL CHANGE, OF ALL FORMATI		JDING CO	GWHICH IS AL ENCOUN	ED INTERV	
				For:	Steven P			
	*			Date	219	-08 0		

Stax

Operator: CO-8C
API No. 47-081-1433 C
Location: Raleigh County

Details of Perforated Intervals, Fracturing or Stimulation, Physical Change, Etc.

2. . .

N/A

Well Log & Geologic Record - Depths from G.L.

Formation	Тор	Bottom
Shale	0	198
Sandstone	198	301
Shale	301	381
Sandstone	381	428
Shale	428	443
Coal	443	444
Shale	444	482
Sandstone	482	605
Shale	605	716
Sandstone	716	760
Shale	760	783
Sandstone	783	894
Shale	894	993
Coal	993	996
Shale	996	1001
Coal	1001	1003
Shale	1003	1010
Coal	1010	1011
Shale	1011	1021
Sandstone	1021	1068
Shale	1068	1085

RECEIVED
Office of Oil & Gas

FEB 2 2 2008

WV Department of **Environmental Protection**

RECEIVED Office of Oil and Gas

MAY 1 3 2020

WV Department of Environmental Protection

The second

WW-4A Revised 6-07 1) Date: 4-17-20

2) Operator's Well Number **CO-8C**

3) API Well No.: 47 -

08101433

STATE OF WEST VIRGINIA DEPARTMENT OF ENVIRONMENTAL PROTECTION, OFFICE OF OIL AND GAS NOTICE OF APPLICATION TO PLUG AND ABANDON A WELL

4)	Surface Owne	er(s) to be served:	5) (a) Coal Operator		
	(a) Name	Crab Orchard Coal and Land Company	Name	Wolf Run Mining Company	
9	Address	PO Box 443	Address	300 Corporate Centre Drive	
		Charleston, WV 25322		Scott Depot, WV 25560	
	(b) Name	James Kaye	(b) Coal Owr	ner(s) with Declaration	_
	Address	9538 East Shore Dr.	Name	Crab Orchard Coal and Land Company	
		Portage, MI 49002	Address	PO Box 443	
				Charleston, WV 25322	
	(c) Name		Name	WPP, LLC	
	Address		Address	1035 3rd Ave	
				Huntington, WV 25727	
6) I	nspector	Gary Kennedy	(c) Coal Less	ee with Declaration	
A	Address	66 Old Church Lane	Name	ICG Beckley, LLC	
		Pipestem, WV 25979	Address	300 Corporate Centre Drive	_
7	Telephone	1-304-382-8402		Scott Depot, WV 25560	_
					_

TO THE PERSONS NAMED ABOVE: You should have received this Form and the following documents:

- (1) The application to Plug and Abandon a Well on Form WW-4B, which sets out the parties involved in the work and describes the well its and the plugging work order; and
- The plat (surveyor's map) showing the well location on Form WW-6.

The reason you received these documents is that you have rights regarding the application which are summarized in the instructions on the reverses side. However, you are not required to take any action at all.

Take notice that under Chapter 22-6 of the West Virginia Code, the undersigned well operator proposes to file or has filed this Notice and Application and accompanying documents for a permit to plug and abandon a well with the Chief of the Office of Oil and Gas, West Virginia Department of Environmental Protection, with respect to the well at the location described on the attached Application and depicted on the attached Form WW-6. Copies of this Notice,

the Application, and the plat have been mail certain circumstances) on or before the day of		or certified mail or delivered by hand to the person(s) ery to the Chief.	named above (or by publication in
We	ell Operator	Summit Appalachia Operating Company, LLC	RECEIVED Office of Oil and Gas
By: Its:		Senior Production Foreman	MAY 1 3 2020
Ado	dress	2615 Steelsburgh Highway Cedar Bluff, VA 24609	WV Department of Environmental Protection
Tel	ephone	276-221-4302	RD
Subscribed and sworn before me this		ay of April 2020 Notary Public	BRIDGETT RENEE WIMMER COMMONWEALTH OF VIRGINIA JUNE 30, 2022
My Commission Expers 36.20	072		MY COMMISTRATION # 7597799 JUNE 30, 2022

The Office of Oil and Gas processes your personal information, such as name, address and phone number, as a part of our regulatory duties. Your personal information may be disclosed to other State agencies or third parties in the normal course of business or as needed to comply with statutory or regulatory requirements, including Freedom of Information Act requests. Our office will appropriately secure your personal information. If you have any questions about our use of your personal information, please contact DEP's Chief Privacy Officer at depprivacyoffier@wy.gov.

API No.	47-081-01433 ° F	
Farm Name		
Well No.	CO-8C	

INSTRUCTIONS TO COAL OPERATORS OWNERS AND LESSEE

The well operator named on the obverse side of WW-4 (B) is about to abandon the well described in the enclosed materials and will commence the work of plugging and abandoning said well on the date the inspector is notified. Which date shall not be less then five days after the day on which this notice and application so mailed is received, or in due course should be received by the Department of Environmental Protection Office of Oil & Gas.

This notice and application is given to you in order that your respective representatives may be present at the plugging and filling of said well. You are further notified that whether you are represented or not the operator will proceed to plug and fill said well in the manner required by Section 24, Article 6, Chapter 22 of the Code and given in detail on obverse side of this application.

NOTE: If you wish this well to be plugged according to 22-6-24(d) then as per Regulation 35CSR4-13.9 you must complete and return to this office on form OB-16 "Request by Coal Operator, Owner, or Lessee for plugging" prior to the issuance of this plugging permit.

	WAIVER
has examined this proposed plugging work	/ owner/ lessee/ of the coal under this well location order. The undersigned has no objection to the work proposed to be perator has complied with all applicable requirements of the West.
Date:	
	By:
	Its

SURFACE OWNER WAIVER

47-081-01433CP

Operator's Well Number

CO-8C	
-------	--

INSTRUCTIONS TO SURFACE OWNERS NAMED ON PAGE WW4-A

The well operator named on page WW-4A is applying for a permit from the State to plug and abandon a well. (Note: If the surface tract is owned by more than three persons, then these materials were served on you because your name appeared on the Sheriff's tax ticket on the land or because you actually occupy the surface tract. In either case, you may be the only owner who will actually receive these materials.) See Chapter 22 of the West Virginia Code. Well work permits are valid for 24 months. If you do not own any interest in the surface tract, please forward these materials to the true owner immediately if you know who it is. Also, please notify the well operator and the Office of Oil and Gas.

NOTE: YOU ARE NOT REQUIRED TO FILE ANY COMMENT. WHERE TO FILE COMMENTS AND OBTAIN ADDITIONAL INFORMATION:

Chief, Office of Oil and Gas
Department of Environmental Protection
601 57th St. SE
Charleston, WV 25304
(304) 926-0450

Time Limits and methods for filing comments. The law requires these materials to be served on or before the date the operator files his Application. You have FIVE (5) DAYS after the filing date to file your comments. Comments must be filed in person or received in the mail by the Chief's office by the time stated above. You may call the Chief's office to be sure of the date. Check with your postmaster to ensure adequate delivery time or to arrange special expedited handling. If you have been contacted by the well operator and you have signed a "voluntary statement of no objection" to the planned work described in these materials, then the permit may be issued at any time.

<u>Comments must be in writing.</u> Your comments must include your name, address and telephone number, the well operator's name and well number and the approximate location of the proposed well site including district and county from the application. You may add other documents, such as sketches, maps or photographs to support your comments.

The Chief has the power to deny or condition a well work permit based on comments on the following grounds:

1) The proposed well work will constitute a hazard to the safety of persons.

MAY 1 3 2020

- 2) The soil erosion and sediment control plan is not adequate or effective;
- 3) Damage would occur to publicly owned lands or resources;
- 4) The proposed well work fails to protect fresh water sources or supplies;

WV Department of Environmental Protection

Date

5) The applicant has committed a substantial violation of a previous permit or a substantial violation of one or more of the rules promulgated under Chapter 22, and has failed to abate or seek review of the violation...".

If you want a copy of the permit as it is issued or a copy of the order denying the permit, you should request a copy from the Chief.

VOLUNTARY STATEMENT OF NO OBJECTION

I hereby state that I have read the instructions to surface owners and that I have received copies of a Notice and Application For A Permit To Plug And Abandon on Forms WW-4A and WW-4B, and a survey plat.

			• • •
I further state that I have no objection to a permit being issued on thos	_	nned wor	k described in these materials, and I have no
FOR EXECUTION BY A NATURAL PER			FOR EXECUTION BY A CORPORATION,
ETC.			
	D .		
	Date	Name	
Signature		Ву	
		Its	Date
		_	

Signature

API Number 47 - 0	81 _01433 P
Operator's Well No.	(08C

STATE OF WEST VIRGINIA DEPARTMENT OF ENVIRONMENTAL PROTECTION OFFICE OF OIL AND GAS

FLUIDS/ CUTTINGS DISPOSAL & RECLAMATION PLAN

Operator Name Summit Appalachia Operating Company, LLC OP Code
Watershed (HUC 10) Tributary of Millers Camp Branch Quadrangle Eccles
Do you anticipate using more than 5,000 bbls of water to complete the proposed well work? Yes No
Will a pit be used? Yes No 🗸
If so, please describe anticipated pit waste: No fluids will be collected
Will a synthetic liner be used in the pit? Yes No If so, what ml.?
Proposed Disposal Method For Treated Pit Wastes:
Land Application (if selected provide a completed form ww-9-GPP)
Underground Injection (UIC Permit Number) Reuse (at API Number)
Off Site Disposal (Supply form WW-9 for disposal location)
Other (Explain
Will closed loop systembe used? If so, describe:
Drilling medium anticipated for this well (vertical and horizontal)? Air, freshwater, oil based, etc.
-If oil based, what type? Synthetic, petroleum, etc
Additives to be used in drilling medium?
Drill cuttings disposal method? Leave in pit, landfill, removed offsite, etc
-If left in pit and plan to solidify what medium will be used? (cement, lime, sawdust)
-Landfill or offsite name/permit number?
Permittee shall provide written notice to the Office of Oil and Cas of any load of drill cuttings or associated waste rejected at any West Virginia solid waste facility. The notice shall be provided within 24 hours of rejection and the permittee shall also disclose where it was properly disposed.
I certify that I understand and agree to the terms and conditions of the GENERAL WATER POLLUTION PERMIT issued on April 1, 2016, by the Office of Oil and Cas of the West Virginia Department of Environmental Protection. I understand that the provisions of the permit are enforceable by law. Violations of any term or condition of the general permit and/or other applicable law or regulation can lead to enforcement action. I certify under penalty of law that I have personally examined and am familiar with the information submitted on this application form and all attachments thereto and that, based on my inquiry of those individuals immediately responsible for obtaining the information, I believe that the information is true, accurate, and complete. I am aware that there are significant penalties for submitting false information, including the possibility of fine or imprisonment. Company Official Signature MAY 1 3 2020 Company Official Title Senior Production Foreman WV Department of Environmental Protection
Subscribed and sworn before me this 20th day of April , 20 20
Notary Public BRIDGETT RENEE WIMMER
BEGISTRATION # 7597799
My commission expires 06.30.2023 COMMONWEALTH OF VIRGINIA MY COMMISSION EXPIRES

Operator's Well No. Co 8 C

roposed Revegetation Treatm				<u> </u>
Lime 2	Tons/acre or to corr	rect to pH 6		
Fertilizer type 10-20)-20			
Fertilizer amount 50	0	lbs/acre		
Mulch_HAY/STI	RAW	Tons/acre		
		Seed Mixtures		
Temporary			Permanent	
Seed Type	lbs/acre		Seed Type	lbs/acre
all Fescue or Orchard Gra	ass 40			
Annual Rye Grass	5			
ttach:	and proposed area for la	nd application (unles	s engineered plans includin	og this info have been
Iaps(s) of road, location, pit a rovided). If water from the pi	it will be land applied, p	rovide water volume		ng this info have been (7, D) of the pit, and dimension
Iaps(s) of road, location, pit a rovided). If water from the pi	it will be land applied, p	rovide water volume		
flaps(s) of road, location, pit a rovided). If water from the pit, W), and area in acres, of the	it will be land applied, p the land application area.	rovide water volume		
flaps(s) of road, location, pit a rovided). If water from the pit, W), and area in acres, of the	it will be land applied, p the land application area.	rovide water volume		
laps(s) of road, location, pit a rovided). If water from the pit, W), and area in acres, of the hotocopied section of involve	it will be land applied, page land application area. ed 7.5' topographic shee	rovide water volume		(, D) of the pit, and dimension
laps(s) of road, location, pit a rovided). If water from the pit, W), and area in acres, of the hotocopied section of involved an Approved by:	it will be land applied, pare land application area. ed 7.5' topographic shee	rovide water volume	, include dimensions (L, W	(, D) of the pit, and dimension
(aps(s) of road, location, pit a rovided). If water from the pit, W), and area in acres, of the notocopied section of involve an Approved by:	it will be land applied, pare land application area. ed 7.5' topographic shee	rovide water volume	, include dimensions (L, W	(, D) of the pit, and dimension
aps(s) of road, location, pit a rovided). If water from the pit, W), and area in acres, of the notocopied section of involve an Approved by:	it will be land applied, pare land application area. ed 7.5' topographic shee	rovide water volume	, include dimensions (L, W	(, D) of the pit, and dimension
(aps(s) of road, location, pit a rovided). If water from the pit, W), and area in acres, of the notocopied section of involve an Approved by:	it will be land applied, pare land application area. ed 7.5' topographic shee	rovide water volume	, include dimensions (L, W	(, D) of the pit, and dimension
Iaps(s) of road, location, pit a rovided). If water from the pit, W), and area in acres, of the notocopied section of involve an Approved by:	it will be land applied, pare land application area. ed 7.5' topographic shee	rovide water volume	, include dimensions (L, W	(, D) of the pit, and dimension
(aps(s) of road, location, pit a rovided). If water from the pit, W), and area in acres, of the notocopied section of involve an Approved by:	it will be land applied, pare land application area. ed 7.5' topographic shee	rovide water volume	, include dimensions (L, W	(, D) of the pit, and dimension
(aps(s) of road, location, pit a rovided). If water from the pit, W), and area in acres, of the notocopied section of involve an Approved by:	it will be land applied, pare land application area. ed 7.5' topographic shee	rovide water volume	, include dimensions (L, W	(, D) of the pit, and dimension
(aps(s) of road, location, pit a rovided). If water from the pit, W), and area in acres, of the notocopied section of involve an Approved by:	it will be land applied, pare land application area. ed 7.5' topographic shee	rovide water volume	, include dimensions (L, W	(, D) of the pit, and dimension
faps(s) of road, location, pit a	it will be land applied, pare land application area. ed 7.5' topographic shee	rovide water volume	, include dimensions (L, W	, D) of the pit, and dimension
flaps(s) of road, location, pit a rovided). If water from the pit a rovided). If water from the pit, W), and area in acres, of the hotocopied section of involved lan Approved by:	it will be land applied, pare land application area. ed 7.5' topographic shee	rovide water volume	, include dimensions (L, W	RECEIVED Office of Oil and G

WW-9- GPP Rev. 5/16

Pag	ge \ of 🐍	
API Number 47 - 081	_ 01433	
Operator's Well No.	C08C	

STATE OF WEST VIRGINIA DEPARTMENT OF ENVIRONMENTAL PROTECTION OFFICE OF OIL AND GAS GROUNDWATER PROTECTION PLAN

GROUNDWATER TROTLETION TEAM	
erator Name: Summit Appalachia Operating Company, LLC	
tershed (HUC 10): Tributary of Millers Camp Branch Quad: Eccles	
m Name: Crab Orchard Coal & Land	
List the procedures used for the treatment and discharge of fluids. Include a list of all operation groundwater.	ns that could contaminate the
ot applicable	
Describe procedures and equipment used to protect groundwater quality from the list of potential	al contaminant sources above.
ot applicable	
List the closest water body, distance to closest water body, and distance from closest Well discharge area.	Head Protection Area to the
ot applicable	
	RECEIVED Office of Oil and Ga
Summarize all activities at your facility that are already regulated for groundwater protection.	MAY 1 3 2020
ot applicable	WV Department (Environmental Proje
	l l

5. Discuss any existing groundwater quality data for your facility or an adjacent property.

WW-9- GPP Rev. 5/16 Page 2 of 2

API Number 47 - 081 - 01433

Operator's Well No. 6086

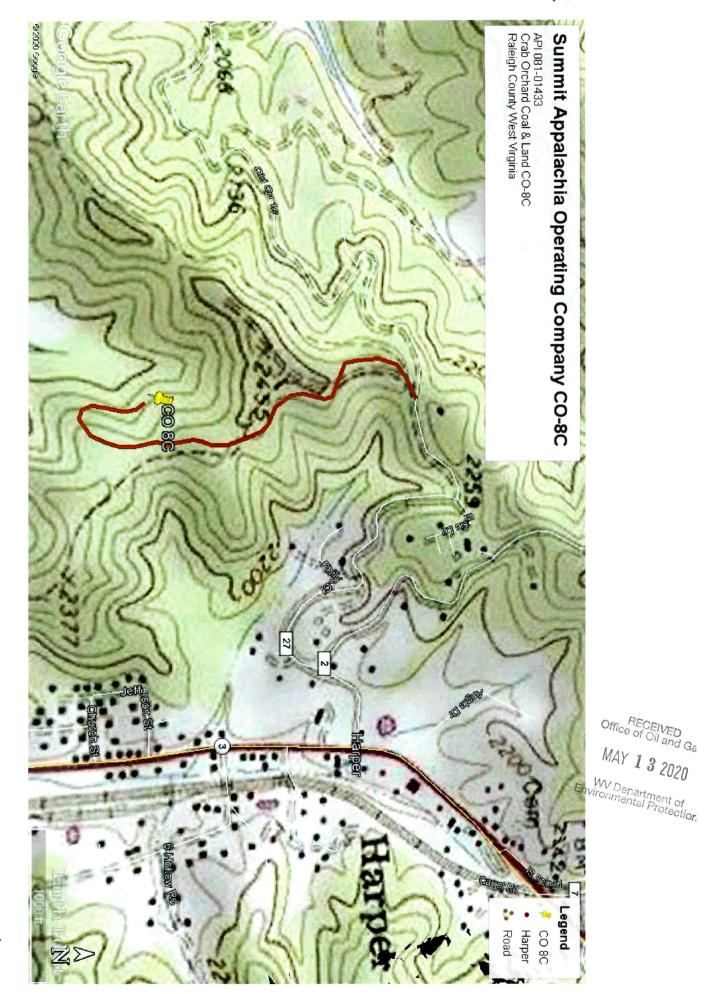
t applicable	
Provide a statement that no waste material will be used for deicing or fill material on	the property.
ot applicable	
Describe the groundwater protection instruction and training to be provided to the	e employees. Job procedures shall
provide direction on how to prevent groundwater contamination.	
ot applicable	
Provide provisions and frequency for inspections of all GPP elements and equipment	t.
ot applicable	
	RECEIVED Office of Oil and
	Office of Oil and
	MAY 1 3 20
	WV Departmental Pro
nature:	



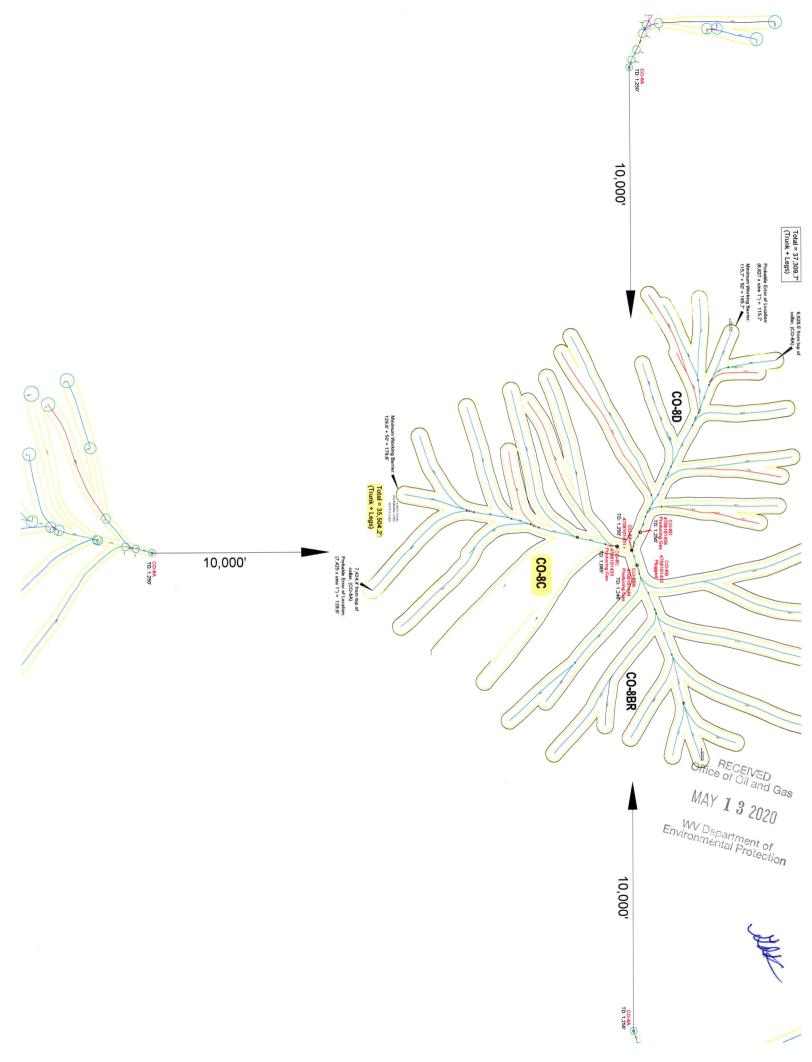
West Virginia Department of Environmental Protection Office of Oil and Gas


WELL LOCATION FORM: GPS

WELL LO	CATION FORMI. GIS	•
API: 47-081-01433	WELL NO.:	CO-8C
FARM NAME: Crab Orcha	rd Coal & Land Co	omp
RESPONSIBLE PARTY NAME:	Summit Appalachia	a Operating
COUNTY: Raleigh	DISTRICT: Tra	ap Hill
QUADRANGLE: Eccles, W	/	
SURFACE OWNER: Crab Or	chard Coal & Land	Company
ROYALTY OWNER:		
UTM GPS NORTHING: 41830 UTM GPS EASTING: 476234	73.1	
UTM GPS EASTING: 476234.	.8 GPS ELEVAT	_{ION:} 2248
preparing a new well location plat for above well. The Office of Oil and Gasthe following requirements: 1. Datum: NAD 1983, Zone: height above mean sea lev 2. Accuracy to Datum – 3.05 3. Data Collection Method: Survey grade GPS: Post Pro	s will not accept GPS coordinate 17 North, Coordinate Units: meeters. meters	es that do not meet
	me Differential	Office of Oil and
Mapping Grade GPS X : Post l		MAY 1 3 202
Real-	Time Differential	WV Department of Environmental Protection
4. Letter size copy of the to I the undersigned, hereby certify this of belief and shows all the information re prescribed by the Office of Oil and Ga	equired by law and the regulation	knowledge and
Jull Coffe	SR. Production Foreman	4-17-20
Signature	Title	Date









Office of Oil and G

MAY 1 3 2020

Environmental Protectic





Summit Appalachia Operating Co, LLC

2615 Steelsburgh Highway, Cedar Bluff, VA 24609 | 276-221-4302 | jcooper@summitnr.com

May 11, 2020

Mr. Jeffery McLaughlin

Office of Oil and Gas

601 57th Street Charleston, WV 25304

Dear Mr. McLaughlin:

Please find attached a partial plugging permit application for API # 47-081-01433

In preparation for mine through by ICG Beckley LLC, Summit Appalachia Operating Company will be partially plugging the CO 8C Well <u>API # 47-081-01433</u>

The CO 8C well will be partially plugged by infusing bentonite gel into mineable coal Poca 3 seam.

For any questions concerning this application, please contact me (Jeff Cooper) at any time.

Sincerely,

Cooper, Jeffrey S SR. Production Foreman VA/WV Operations RECEIVED
Office of Oil and Gas

MAY 1 3 2020

WV Department of Environmental Protection

