

#### west virginia department of environmental protection

Office of Oil and Gas 601 57th Street, S.E. Charleston, WV 25304 (304) 926-0450 fax: (304) 926-0452

Harold D. Ward, Cabinet Secretary www.dep.wv.gov

Thursday, June 9, 2022 WELL WORK PLUGGING PERMIT Horizontal 6A Plugging

ANTERO RESOURCES CORPORATION 1615 WYNKOOP STREET DENVER, CO 80202

Re:

Permit approval for ANDERSON UNIT 3H

47-085-10283-00-00

This well work permit is evidence of permission granted to perform the specified well work at the location described on the attached pages and located on the attached plat, subject to the provisions of Chapter 22 of the West Virginia Code of 1931, as amended, and all rules and regulations promulgated thereunder, and to any additional specific conditions and provisions outlined in the pages attached hereto. Notification shall be given by the operator to the Oil and Gas Inspector at least 24 hours prior to the construction of roads, locations, and/or pits for any permitted work. In addition, the well operator shall notify the same inspector 24 hours before any actual well work is commenced and prior to running and cementing casing. Spills or emergency discharges must be promptly reported by the operator to 1-800-642-3074 and to the Oil and Gas Inspector.

Upon completion of the plugging well work, the above named operator will reclaim the site according to the provisions of WV Code 22-6-30. Please be advised that form WR-38, Affidavit of Plugging and Filling Well, is to be submitted to this office within 90 days of completion of permitted well work, as should form WR-34 Discharge Monitoring Report within 30 days of discharge of pits, if applicable. Failure to abide by all statutory and regulatory provisions governing all duties and operations hereunder may result in suspension or revocation of this permit and, in addition, may result in civil and/or criminal penalties being imposed upon the operators.

Per 35 CSR 4-5.2.g this permit will expire in two (2) years from the issue date unless permitted well work is commenced. If there are any questions, please feel free to contact me at (304) 926-0450.

**ANDERSON UNIT 3H** 

Operator's Well Number: Farm Name:

BACHELOR, MARION R. ET

U.S. WELL NUMBER:

47-085-10283-00-00

Horizontal 6A

Plugging Date Issued: 6/9/2022

Promoting a healthy environment.

## PERMIT CONDITIONS

West Virginia Code § 22-6-11 allows the Office of Oil and Gas to place specific conditions upon this permit. Permit conditions have the same effect as law. Failure to adhere to the specified permit conditions may result in enforcement action.

#### **CONDITIONS**

- 1. All pits must be lined with a minimum of 20 mil thickness synthetic liner.
- 2. In the event of an accident or explosion causing loss of life or serious personal injury in or about the well or while working on the well, the well operator or its contractor shall give notice, stating the particulars of the accident or explosion, to the oil and gas inspector and the Chief within twenty-four (24) hours.
- 3. Well work activities shall not constitute a hazard to the safety of persons.

WW-4B Rev. 2/01

1) Date April 1	20 22
2) Operator's	
Well No. Anderson Unit 3H	
3) API Well No. 47-085	- 10283

## STATE OF WEST VIRGINIA DEPARTMENT OF ENVIRONMENTAL PROTECTION OFFICE OF OIL AND GAS

OFFICE OF OIL AND GAS					
APPLICATION FOR A PERM	MIT TO PLUG AND ABANDON				
4) Well Type: Oil/ Gas x/ Liquid					
(If "Gas, Production or Und	derground storage/ Shallowx				
5) Location: Elevation 1192'	Watershed North Fork Hughes River				
District Clay	County Ritchie Quadrangle Ellenboro & Pennsboro 7.5'				
Antero Resources Corporation Address 1615 Wynkoop Street Denver, CO 80202	7) Designated Agent CT Corporation System - Dianna Stamper Address 5400 D Big Tyler Road Charleston, WV 25313				
8) Oil and Gas Inspector to be notified					
Name Doug Newlon	Name N/A - Antero will plug well				
Address 601 57th Street SE	Address				
Charleston, WV 25304					
*Please See Attached Work Order  ADD FRESH WATER & SEE CHANGES TO WORL ORDER	2 SALT WATER PLUGS.				
work can commence.	il and gas inspector 24 hours before permitted				
Work order approved by inspector	L Sayrolds Date 9-28-22				

Antero

Antero Resources 1615 Wynkoop St. Denver, CO 80202 Office: 303.357.7310 Fax: 303.357.7315

Anderson Unit 3H Ritchie, WV API# 47-085-10283

Objective: Plug and Abandon

#### Pipe Schedule:

- 20" Conductor @ 85'- Cemented to Surface
- 13-3/8" Surface Casing @ 608' Cemented to Surface-12.715" ID
- 9-5/8" Intermediate Casing @ 2,554'— Cemented to Surface-8.921" ID
- Open Hole @ 4,858 TVD 8.75"

#### Oil and Gas Zones:

- 1. Benson: 5,031'
- 2. Alexander: 5,258'

#### **Existing Cement Plugs:**

- 1. Plug #1 5,730'-5,930'
- 2. Plug #2 5,155'-5,590'

#### Procedure:

- Check and record casing surface pressures into Wellview. Verify no pressure inside 9 5/8". Bleed off pressure and monitor any build-up prior to performing any more work.
- 2. Notify WV DEP 24 hours prior to commencing work.
- 3. Move in and rig up flat tank and frac tank (No pits will be utilized).
- MIRU Service rig with JU Head. Pressure test well control equipment. Current load fluid is 10.55# WBM
- Trip in hole with 2 3/8" tubing to 5,050'. ---If obstruction from collapsed hole is encountered-Contact WV DEP and Antero Office to discuss path forward--
- MIRU cement services. Mix and pump the cement plug to fill up open hole Benson from 5,050' to 4,950'.
  - a. 44 ft<sup>3</sup> Class A cement + 2% CaCl2, zero excess, yield =1.15 ft<sup>3</sup>/sk, WR = 5.2 gal/sk, minimum 500 psi compressive strength)
    - a. 100' plug = 44 ft3 cement
    - b. Slowly pull out of cement plug while laying down 200' of 2-3/8" tubing
    - c. Circulate to clean up tubing if possible
- TOOH laying down tubing to 2,804'
- MIRU cement services. Mix and pump the cement plug to fill up open hole into 9-5/8" casing from 2,454' to 2.654'.
  - a. Mix and pump 7 bbls 10ppg 35ppb weighted Eco spacer from 2,654'-2,804' prior to plug to support cement column
    - a. TOOH to 2,654'
  - 87 ft<sup>3</sup> Class A cement + 2% CaCl2, zero excess, yield =1.15 ft<sup>3</sup>/sk, WR = 5.2 gal/sk, minimum 500 psi compressive strength)
    - a. Volume inside of 9-5/8" = 0.4341 ft3/ft
    - b.200' plug = 87 ft3 cement
    - c. Slowly pull out of cement plug while laying down 300' of 2-3/8" tubing
    - d. Circulate to clean up tubing if possible
- 9. TOOH laying down tubing to 350'.

1355

(SACT WATER)

 MIRU cement services. Mix and pump the cement plug to fill up open hole into 9-5/8" casing from 2,454' to 2,654'.

REDUNDANT

REDUNDANT a. TOOH to 2654' b. 87 ft3 Class A cement + 2% CaCl2, zero excess, yield =1.15 ft3/sk, WR = 5.2 gal/sk, minimum 500 psi compressive strength) a. Volume inside of 9-5/8" = 0.4341 #3/ft b.200' plug = 87 ft3 cement c. Slowly pull out of cement plug while laying down 300' of 2-3/8" tubing d. Circulate to clean up tubing if possible TOOH laying down tubing to 350'. ₱ 12. Mix and pump the final cement plug to fill up 9-5/8" casing from 200' to surface. a. Mix and pump 7 bbls 10ppg 35ppb weighted Eco spacer from 200'-350' prior to final plug to support cement column a. TOOH to 200' b. 87 ft3 Class A cement + 2% CaCl2, zero excess, yield =1.15 ft3/sk, WR = 5.2 gal/sk, minimum 500 psi compressive strength) a Volume inside of 9-5/8" = 0.4341 ft<sup>3</sup>/ft b.200' plug = 87 ft3 cement c. Slowly pull out of cement plug while laying down 200' of 2-3/8" tubing d.Clean up tubing if possible e. Install Monument Marker with API No.: 47-085-10283 f. Wait on cement 8hrs. g. Observe top of cement at surface. h. Top out as necessary MIX AND POMP SALT WATER PLUG INSIDE 95/8" CASING 10. FROM 1400' TO 1300' TOOK LAYING DOWN TUBING TO 400' (FRESH WATER)

a. Mix and pump 7 bbls 10ppg 35ppb weighted Eco spacer from 2,654'-2,804' prior to plug

to support cement column

Page 1 of 4

WR-35

Rev. 8/23/13

# State of West Virginia Department of Environmental Protection - Office of Oil and Gas Well Operator's Report of Well Work

API 47 - 085 -	10283	County Ritchie		District Clay		
Quad Ellenboro 7.5'		Pad Name Bache	lor Pad	Field/Pool Nat	me	
Farm name Marion R. Ba				Well Number	Anderson Ur	nit 3H
Operator (as registered wit		Antero Resources				
Address 1615 Wynkoop	Street	City Denv	/er	State CC	Zip	80202
	Curve No	Attach an as-drilled orthing 4351343m orthing orthing	Eas	ting <u>498703m</u> ting	vey	
Elevation (ft) 1193'	GL	Type of Well	New 🗆 Existing	Type of F	Report □Interim	ı <b>B</b> Final
Permit Type   Deviate	ed 🗆 Hor	izontal 🖪 Horizont	al 6A 🛮 Vertical	Depth Ty	ype 🗆 Deep	Shallow
Type of Operation □ Con	vert 🗆 De	epen 🖪 Drill 🗖	Plug Back   Redri	illing □ Rev	work 🖪 Stimu	late
Well Type	sal   CBM	■ Gas ■ Oil □ Seco	ondary Recovery □ S	olution Mining	; □ Storage □	Other
Type of Completion Si Drilled with Cable  Drilling Media Surface h Production hole Air  Mud Type(s) and Additive	Rotary  nole Air Mud	•			•	h Water □ Brine
Air - Foam & 4% KCL	c(s)					
Mud - Polymer	-					
Date permit issued3/	23/2017		enced5/12/2017	7 Date di	rilling ceased	9/19/2017
Date completion activities	-	N/A	Date completion act	ivities ceased _		
Verbal plugging (Y/N)	N/A Da	ate permission granted	N/A	Granted by	/N//	<u> </u>
Please note: Operator is re	equired to sub	mit a plugging applica	tion within 5 days of v	verbal permission	on to plug	
Freshwater depth(s) ft			Open mine(s) (Y/N) o	depths	No	
Salt water depth(s) ft		55'	Void(s) encountered (	(Y/N) depths_	N	10
Coal depth(s) ft	None Ide	entified	Cavern(s) encountere	d (Y/N) depths	i	No
Is coal being mined in area	ı (Y/N)	No			R <mark>Q(</mark>	6/10/2022

WR-35 Rev. 8/23/13

API 47- 085	_ 10283	Farm na	me_Marion R	. Bachelor		Well	number_Ar	nderson	Unit 3H
CASING	Hole	Casing		New or	Grade		Basket	Did cem	ent circulate (Y/ N)
STRINGS	Size	Size	Depth	Used	wt/ft	· · · · · · · · · · · · · · · · · · ·	Depth(s)	* Provid	le details below*
Conductor	24"	20"	85'	New	94#	, H-40	N/A	_	Y
Surface	17-1/2"	13-3/8"	608'	New	48#	, H-40	N/A		Y
Coal									
Intermediate 1	12-1/4"	9-5/8"	2554'	New	36#	f, J-55	N/A		Υ
Intermediate 2							· · · · · · · · · · · · · · · · · · ·		
Intermediate 3								_	
Production	8-3/4"/8-1/2"	5-1/2"		New	23#,	, P-110	N/A		Υ
Tubing		2-3/8"			4.7#	#, N-80			
Packer type and d	epth set	N/A							
Comment Details									
CEMENT DATA	Class/Type of Cement				Yield t ³/sks)	Volume		nent (MD)	WOC (hrs)
Conductor	Class A	204 sx	- 1		1.18	120		0'	8 Hrs.
Surface	Class A	536 s	15.6	,	1.18	826		0'	8 Hrs.
Coal					· · · · ·				
Intermediate 1	Class A	948sx	15.6		1.18			0'	8 Hrs.
Intermediate 2									
Intermediate 3									
Production	Class H								8 Hrs.
Tubing								Ì	
•	ation penetrated	Deepest Point Drilled)		Loggers T Plug back		Α			
Kick off depth	n (ft) 5976'								
Check all wire	eline logs run	□ caliper □ neutron	□ density □ resistivity		ed/directi a ray		nduction emperature	□sonic	:
Well cored	Yes 🖪 No	Conventi	onal Sidev	wall	w	ere cuttings	s collected	□ Yes	No
DESCRIBE T	HE CENTRAI	LIZER PLACEM	ENT USED FO	R EACH C	ASING S	TRING _			
	ide shoe, 1 above inser	rt float, 1 every 4th joint to	surface						
Intermediate - 1 abov	ve float joint, 1 above fl	oat collar, 1 every 4th joint	to surface		_				
WAS WELL	COMPLETED	AS SHOT HOLE	E □ Yes ■	No Di	ETAILS				-
WAS WELL (	COMPLETED	OPEN HOLE?	□ Yes ■ N	o DET	AILS _				
<del></del>									

WR-35 Rev. 8/23/13

API 4	<sub>17-</sub> 085 <sub></sub>	10283	Farm nai	<sub>me_</sub> Ma	rion R. Ba	chel	or	Well numbe	r_Anderson	Unit 3H
				Pl	ERFORATI	ON F	ECORD			
Stage No.	Perforation		forated from MD ft.	(5,00,0	forated to MD ft.		Number of erforations		Formation(s)	)
	; 	PLEA	ASE S	EE NO	ATT	A	CHEC	EXHI	BIT 1	
Please	insert addition	onal pages as a		 MULAT	TION INFO	RMA	TION PER S'	TAGE		
Comp	lete a separate	e record for ea	ch stimulation	stage.						
Stage No.	Stimulations Date	Ave Pump Rate (BPM)	Ave Treatm Pressure (P		Max Breakd Pressure (P		ISIP (PSI)	Amount of Proppant (lbs)	Amount of Water (bbls)	Amount of Nitrogen/other (units)
1		*PLE					CHE	D EXH	IBIT 2	2
			,							

WR-35 Rev. 8/23/13 \_\_\_\_\_Well number\_Anderson Unit 3H API 47- 085 \_ 10283 \_\_\_\_\_ Farm name\_Marion R. Bachelor PRODUCING FORMATION(S) **DEPTHS** TVD Please insert additional pages as applicable. OIL TEST # Flow - Pump **GAS TEST** □ Build up □ Drawdown ■ Open Flow DURATION OF TEST \_\_\_\_ hrs SHUT-IN PRESSURE Surface \_\_\_\_\_ psi Bottom Hole -- psi **OPEN FLOW** NGL Water Gas GAS MEASURED BY bpd bpd □ Estimated ■ Orifice □ Pilot mcfpd bpd LITHOLOGY/ TOP TOP **BOTTOM FORMATION** DEPTH IN FT DEPTH IN FT DESCRIBE ROCK TYPE AND RECORD OUANTITY AND DEPTH IN FT TYPE OF FLUID (FRESHWATER, BRINE, OIL, GAS, H<sub>2</sub>S, ETC) MD NAME TVD MD EASE SEE ATTACHED EXHIBIT 3 DID NOT Please insert additional pages as applicable. Drilling Contractor Patterson - UTI Drilling Company LLC Address 207 Carlton Drive State PA Eighty Four City Logging Company Kodiak Services Int'l Address 2219 Sawdust Road, Unit 1604-1605 The Woodlands City State TX Cementing Company BJ Services Address 1036 East Main Street Bridgeport City State WV Zip 26330 Stimulating Company \_\_\_\_\_ Address \_\_ City State Zip Please insert additional pages as applicable. Completed by Mallory Stanton Telephone 303-357-7223 Signature Wallory Stanton Title Permitting Manager 06/10/2022

WW-4A Revised 6-07

1)	Date:	4/1/2022
2)	Operator's	Well Number
Ande	rson Unit 3H	

3) API Well No.: 47 -

085 - 10283

# STATE OF WEST VIRGINIA DEPARTMENT OF ENVIRONMENTAL PROTECTION, OFFICE OF OIL AND GAS NOTICE OF APPLICATION TO PLUG AND ABANDON A WELL

(a) Name Address		5)	(a) Coal Operator	
Address	PLEASE SEE ATTACH	MENT	Name	
11001000	-		Address	
(b) Name	PLEASE SEE ATTACH	MENT	(b) Coal Owner(s) with Declaration	
Address			Name	
			Address	
(c) Name	PLEASE SEE ATTACH	MENT	Name	
Address	TENOL OLL MINOR		Address	
Address			Audress	
6) Inspector	Daniel Flack	-	(c) Coal Lessee with Declaration	
Address	601 57th Street SE		Name	
	Charleston, WV 25304		Address	
Telephone	304 575-0109			
However, ye	ou are not required to take a that under Chapter 22-6 o	any action at all.  f the West Virginia Cod to plug and abandon a v	this regarding the application which are summarized in the instruction, the undersigned well operator proposes to file or has filed this well with the Chief of the Office of Oil and Gas, West Virginia E	uctions on the reverses side.
Protection, the Applica	with respect to the well at	en mailed by registered	n the attached Application and depicted on the attached Form W or certified mail or delivered by hand to the person(s) named	Department of Environmental FW-6. Copies of this Notice, above (or by publication in
Protection, the Applica	with respect to the well at tion, and the plat have be	en mailed by registered	n the attached Application and depicted on the attached Form W or certified mail or delivered by hand to the person(s) named	Department of Environmental VW-6. Copies of this Notice, above (or by publication in
Protection, the Applica	with respect to the well at tion, and the plat have be	en mailed by registered day of mailing or delive	n the attached Application and depicted on the attached Form W or certified mail or delivered by hand to the person(s) named ery to the Chief.	Department of Environmental FW-6. Copies of this Notice, above (or by publication in
Protection, the Applica certain circu	with respect to the well at tion, and the plat have be umstances) on or before the	en mailed by registered	n the attached Application and depicted on the attached Form W or certified mail or delivered by hand to the person(s) named ery to the Chief.	Department of Environmental PW-6. Copies of this Notice, above (or by publication in  RECEIVED  Office of Oil and Gas
Protection, the Applica certain circu	with respect to the well at tion, and the plat have be imstances) on or before the	en mailed by registered day of mailing or delive  Well Operator	n the attached Application and depicted on the attached Form W or certified mail or delivered by hand to the person(s) named any to the Chief.  Antero Resources Corporation	Department of Environmental W-6. Copies of this Notice, above (or by publication in
Protection, the Applica certain circu	with respect to the well at tion, and the plat have be imstances) on or before the	en mailed by registered day of mailing or delive Well Operator By:	n the attached Application and depicted on the attached Form W or certified mail or delivered by hand to the person(s) named arry to the Chief.  Antero Resources Corporation  Diana Hoff	Department of Environmental W-6. Copies of this Notice, above (or by publication in  RECEIVED  Office of Oil and Gas  APR 2 6 2022
DIANE BI NOTARY PI STATE OF CO	with respect to the well at tion, and the plat have be imstances) on or before the material of the plat have be imstances. On or before the last the plat have be imstances. On or before the last the plat have been supported by the plat have been supporte	well Operator By: Its:	n the attached Application and depicted on the attached Form W or certified mail or delivered by hand to the person(s) named ary to the Chief.  Antero Resources Corporation  Diana Hoff  Senior VP of Operations	Department of Environmental VW-6. Copies of this Notice, above (or by publication in  RECEIVED  Office of Oil and Gas  APR 2 6 2022  WV Department of
DIANE BI NOTARY PI STATE OF CO	with respect to the well at tion, and the plat have be imstances) on or before the material of the plat have be imstances. On or before the last the plat have be imstances. On or before the last the plat have been supported by the plat have been supporte	well Operator By: Its:	n the attached Application and depicted on the attached Form W or certified mail or delivered by hand to the person(s) named ary to the Chief.  Antero Resources Corporation  Diana Hoff  Senior VP of Operations  1615 Wynkoop Street	Department of Environmental VW-6. Copies of this Notice, above (or by publication in  RECEIVED  Office of Oil and Gas  APR 2 6 2022  WV Department of
DIANE BL NOTARY PL STATE OF CO NOTARY ID 199 COMMISSION EXPI	with respect to the well at tion, and the plat have be imstances) on or before the material of the plat have be imstances. On or before the last the plat have be imstances. On or before the last the plat have been supported by the plat have been supporte	Well Operator By: Its: Address Telephone	Antero Resources Corporation  Diana Hoff Senior VP of Operations  1615 Wynkoop Street  Denver, CO 80202  203-357-7310	Department of Environmental W-6. Copies of this Notice, above (or by publication in  RECEIVED  Office of Oil and Gas  APR 2 6 2022
DIANE BL NOTARY PL STATE OF CO NOTARY ID 199 COMMISSION EXPI	AIR JBLIC LORADO 94011871 RES 27-Apr-2024	Well Operator By: Its: Address Telephone	Antero Resources Corporation  Diana Hoff Senior VP of Operations  1615 Wynkoop Street  Denver, CO 80202  303-357-7310	Department of Environmental VW-6. Copies of this Notice, above (or by publication in  RECEIVED  Office of Oil and Gas  APR 2 6 2022  WV Department of

The Office of Oil and Gas processes your personal information, such as name, address and phone number, as a part of our regulatory duties. Your personal information may be disclosed to other State agencies or third parties in the normal course of business or as needed to comply with statutory or regulatory requirements, including Freedom of Information Act requests. Our office will appropriately secure your personal information. If you have any questions about our use of your personal information, please contact DEP's Chief Privacy Officer at departure of the departure of the privacy of the departure of the privacy of the privac

SURFACE INFORMATION:

Tax Parcel ID:

3-12-13

Owner:

Michelle Lucretia Bushmire

Address:

6039 E. Skinner Drive Cave Creek, AZ 85331

Tax Parcel ID:

3-12-13

Owner:

Margo Kiehl

Address:

31 Brook Terrace

Brockport, NY 14420

Tax Parcel ID:

3-12-13

Owner:

Alta J. Lococo P.O. Box 542212

Address:

Marrit laland El 200

Merrit Island, FL 32954

Tax Parcel ID:

3-12-13

Owner:

Harold C. Gregg

Address:

162 Traiside Land

Greenville, SC 29607

Tax Parcel ID:

3-12-13

Owner:

William Paul Harper & Jo Ellen Paden

Address:

14 Ashwood Drive

Vienna, WV 26105

Tax Parcel ID:

3-12-13

Owner:

Rose Marie Van Heuveln

Address:

760 NE 114 Street

Miami, FL 33161

Tax Parcel ID:

3-12-13

Owner:

Nila Saylor Ash Revocable Trust

Address:

43 Chester Street

Front Royal, VA 22630

Tax Parcel ID:

3-12-13

Owner:

Martha Sue Lococo 6201 Wimington Way

Address:

Flowery Branch, GA 30542

Tax Parcel ID:

3-12-13

Owner:

Mary Lynn Lococo

Address:

P.O. Box 542212

Merrit Island, FL 32954

Tax Parcel ID:

3-12-13

RECEIVED
Office of Oil and Gas

APR 26 2022

WV Department of Environmental Protection Owner: Address: Theresa Lee Robertson 3258 Lincoln Way

Cooper City, FL 33026

Tax Parcel ID:

3-12-13

Owner: Address: Percy & Mary Lee Lilly 110 Mohawk Street Tiffin, OH 44883

Tax Parcel ID:

3-12-13

Owner: Address: Donald Vincent Lococo P.O. Box 542212 Merrit Island, FL 32954

Tax Parcel ID:

3-12-13

Owner:

Marion Ray Bachelor Revocable Trust

Address:

2375 192ND Road Sabetha, HS 6635

Tax Parcel ID:

3-12-13

Owner:

Elizabeth Florence Lococo

Address:

6540 High Point Drive, Southwest

Seattle, WA 98129

**Tax Parcel ID:** 

3-12-13

Owner: Address:

David F. Mills 916 Park Street

Saint Albans, WV25177

**Tax Parcel ID:** 

3-12-13

Owner: Address:

John Michael Leonian 820 Prince Street

Morgantown, WV 26505

Tax Parcel ID:

3-12-13

Owner: Address:

David Paul Lococo P.O. Box 542212 Merrit Island, FL 32954

Tax Parcel ID:

3-12-13

Owner:

Ridgewood Development, LLC

Address:

1026 Oak Grove Road

Waverly, WV 26184

Tax Parcel ID:

3-12-13

Owner:

Joseph Robert Leonian

Address:

343 Cornell Ave

Morgantown, WV 26505

Tax Parcel ID: 3-18-2

Kevin K. Baker, Donna L. Hiley, & Lisa K. Smith, c/o Lisa Smith Owner:

2400 Glendale Road Address:

Cairo, WV 26337

RECEIVED Office of Oil and Gas

APR 2 6 2022

WV Department of **Environmental Protection** 

out on aottoa iiro.

#### Instructions

- Each Click-N-Ship® label is unique. Labels are to be used as printed and used only once. DO NOT PHOTO COPY OR ALTER LABEL.
- 2. Place your label so it does not wrap around the edge of the package.
- Adhere your label to the package. A self-adhesive label is recommended. If tape or glue is used, DO NOT TAPE OVER BARCODE. Be sure all edges are secure.
- To mail your package with PC Postage®, you may schedule a Package Pickup online, hand to your letter carrier, take to a Post Office™, or drop in a USPS collection box.
- Mail your package on the "Ship Date" you selected when creating this label.

## Click-N-Ship® Label Record

#### USPS TRACKING #: 9405 5036 9930 0227 1064 47

Trans. #:
Print Date:
Ship Date:
Expected
Delivery Date:

561660472 04/19/2022 04/19/2022 04/23/2022 Priority Mail® Postage: \$8.95
Total: \$8.95

From: JOHN GIANNAULA

1615 WYNKOOP ST DENVER CO 80202-1106 RECEIVED
Office of Oil and Gas

APR 26 2022

To: MICHELLE LUCRETIA BUSHMIRE

6039 E SKINNER DR CAVE CREEK AZ 85331-3413 WV Department of Environmental Protection

#### Instructions

- 1. Each Click-N-Ship® label is unique. Labels are to be used as printed and used only once. DO NOT PHOTO COPY OR ALTER LABEL.
- 2. Place your label so it does not wrap around the edge of
- 3. Adhere your label to the package. A self-adhesive label is recommended. If tape or glue is used, DO NOT TAPE OVER BARCODE. Be sure all edges are secure.
- 4. To mail your package with PC Postage®, you may schedule a Package Pickup online, hand to your letter carrier, take to a Post Office™, or drop in a USPS collection box.
- 5. Mail your package on the "Ship Date" you selected when creating this label.

## Click-N-Ship® Label Record

### **USPS TRACKING #:** 9405 5036 9930 0227 1064 54

Trans. #: Print Date: Ship Date: Expected Delivery Date:

561660472 04/19/2022 04/19/2022 04/22/2022 Priority Mail® Postage: \$8.95 Total:

From: JOHN GIANNAULA

1615 WYNKOOP ST **DENVER CO 80202-1106** 

RECEIVED Office of Oil and Gas

APR 26 2022

MARGO KIEHL To: 31 BROOK TER

**BROCKPORT NY 14420-2313** 

WV Department of **Environmental Protection** 

#### Lut on gotteg line.

#### Instructions

- 1. Each Click-N-Ship® label is unique. Labels are to be used as printed and used only once. DO NOT PHOTO COPY OR ALTER LABEL.
- 2. Place your label so it does not wrap around the edge of the package.
- 3. Adhere your label to the package. A self-adhesive label is recommended. If tape or glue is used, DO NOT TAPE OVER BARCODE. Be sure all edges are secure.
- 4. To mail your package with PC Postage®, you may schedule a Package Pickup online, hand to your letter carrier, take to a Post Office™, or drop in a USPS collection box.
- 5. Mail your package on the "Ship Date" you selected when creating this label.

## Click-N-Ship® Label Record

#### **USPS TRACKING#:** 9405 5036 9930 0227 1064 78

Trans. #: Print Date: Ship Date: Expected Delivery Date: 561660472 04/19/2022 04/19/2022 04/23/2022 Priority Mail® Postage: \$8.95 Total:

From: JOHN GIANNAULA

1615 WYNKOOP ST **DENVER CO 80202-1106** 

RECEIVED Office of Oil and Gas

APR 2 6 2022

**ALTA J LOCOCO** To: PO BOX 542212

MERRITT IS FL 32954-2212

WV Department of Environmental Protection

#### Cut on aottea line.

#### Instructions

- 1. Each Click-N-Ship® label is unique. Labels are to be used as printed and used only once. DO NOT PHOTO COPY OR ALTER LABEL.
- 2. Place your label so it does not wrap around the edge of the package.
- 3. Adhere your label to the package. A self-adhesive label is recommended. If tape or glue is used, DO NOT TAPE OVER BARCODE. Be sure all edges are secure.
- 4. To mail your package with PC Postage®, you may schedule a Package Pickup online, hand to your letter carrier, take to a Post Office™, or drop in a USPS collection box.
- 5. Mail your package on the "Ship Date" you selected when creating this label.

## Click-N-Ship® Label Record

#### **USPS TRACKING #:** 9405 5036 9930 0227 1064 85

Trans. #: Print Date: Ship Date: Expected Delivery Date:

561660472 04/19/2022 04/19/2022 04/22/2022 Priority Mail® Postage: \$8.95 Total:

\$8.95

From: JOHN GIANNAULA

1615 WYNKOOP ST **DENVER CO 80202-1106** 

RECEIVED Office of Oil and Gas

HAROLD C GREGG 162 TRAILSIDE LN

**GREENVILLE SC 29607-4970** 

APR 2 6 2022

WV Department of Environmental Protection

out on aottea line.

#### Instructions

- 1. Each Click-N-Ship® label is unique. Labels are to be used as printed and used only once. DO NOT PHOTO COPY OR ALTER LABEL.
- 2. Place your label so it does not wrap around the edge of the package.
- 3. Adhere your label to the package. A self-adhesive label is recommended. If tape or glue is used, DO NOT TAPE OVER BARCODE. Be sure all edges are secure.
- 4. To mail your package with PC Postage®, you may schedule a Package Pickup online, hand to your letter carrier, take to a Post Office™, or drop in a USPS collection box.
- 5. Mail your package on the "Ship Date" you selected when creating this label.

## Click-N-Ship® Label Record

#### **USPS TRACKING #:** 9405 5036 9930 0227 1065 08

Trans. #: Print Date: Ship Date: 04/19/2022 Expected Delivery Date: 04/23/2022

561660472 04/19/2022 04/19/2022 Priority Mail® Postage: \$8.95 Total:

From: **JOHN GIANNAULA** 

1615 WYNKOOP ST **DENVER CO 80202-1106** 

RECEIVED Office of Oil and Gas

APR 26 2022

WILLIAM PAUL HARPER & JO ELLEN PADEN To: 14 ASHWOOD DR

VIENNA WV 26105-3310

WV Department of Environmental Protection

Cut on aottea line.

#### **Instructions**

- 1. Each Click-N-Ship® label is unique. Labels are to be used as printed and used only once. DO NOT PHOTO COPY OR ALTER LABEL.
- 2. Place your label so it does not wrap around the edge of the package.
- 3. Adhere your label to the package. A self-adhesive label is recommended. If tape or glue is used, DO NOT TAPE OVER BARCODE. Be sure all edges are secure.
- 4. To mail your package with PC Postage®, you may schedule a Package Pickup online, hand to your letter carrier, take to a Post Office™, or drop in a USPS collection box.
- 5. Mail your package on the "Ship Date" you selected when creating this label.

## Click-N-Ship® Label Record

#### **USPS TRACKING #:** 9405 5036 9930 0227 1065 15

561660472 Trans. #: Print Date: 04/19/2022 Ship Date: 04/19/2022 Expected Delivery Date: 04/22/2022 Priority Mail® Postage: \$8.95
Total: \$8.95

JOHN GIANNAULA From: 1615 WYNKOOP ST

**DENVER CO 80202-1106** 

RECEIVED Office of Oll and Gas

APR 26 2022

**ROSE MARIE VAN HEUVELN** 

760 NE 114TH ST BISCAYNE PARK FL 33161-6352

WV Department of Environmental Protection

Cut on aottea line.

#### Instructions

- 1. Each Click-N-Ship® label is unique. Labels are to be used as printed and used only once. DO NOT PHOTO COPY OR ALTER LABEL.
- 2. Place your label so it does not wrap around the edge of the package.
- 3. Adhere your label to the package. A self-adhesive label is recommended. If tape or glue is used, DO NOT TAPE OVER BARCODE. Be sure all edges are secure.
- 4. To mail your package with PC Postage®, you may schedule a Package Pickup online, hand to your letter carrier, take to a Post Office™, or drop in a USPS collection box.
- 5. Mail your package on the "Ship Date" you selected when creating this label.

## Click-N-Ship® Label Record

#### **USPS TRACKING#:** 9405 5036 9930 0227 1065 22

Trans. #: Print Date: Ship Date: Expected Delivery Date:

561660472 04/19/2022 04/19/2022 04/22/2022 Priority Mail® Postage: \$8.95 Total:

From: JOHN GIANNAULA 1615 WYNKOOP ST

**DENVER CO 80202-1106** 

RECEIVED Office of Oil and Gas

APR 2 6 2022

**NILA SAYLOR ASH REVOCABLE TRUST** 

43 CHESTER ST

WV Department of Environmental Protection

**FRONT ROYAL VA 22630-3368** 

#### Instructions

- 1. Each Click-N-Ship® label is unique. Labels are to be used as printed and used only once. DO NOT PHOTO COPY OR ALTER LABEL.
- 2. Place your label so it does not wrap around the edge of the package.
- 3. Adhere your label to the package. A self-adhesive label is recommended. If tape or glue is used, DO NOT TAPE OVER BARCODE. Be sure all edges are secure.
- 4. To mail your package with PC Postage®, you may schedule a Package Pickup online, hand to your letter carrier, take to a Post Office™. or drop in a USPS collection box.
- 5. Mail your package on the "Ship Date" you selected when creating this label.

## Click-N-Ship® Label Record

#### **USPS TRACKING #:** 9405 5036 9930 0227 1065 46

Trans. #: Print Date: Ship Date: Expected Delivery Date:

561660472 04/19/2022 04/19/2022 04/22/2022 Priority Mail® Postage: \$8.95 Total:

\$8.95

RECEIVED Office of Oil and Gas

From: **JOHN GIANNAULA** 

1615 WYNKOOP ST

**DENVER CO 80202-1106** 

APR 26 2022

WV Department of Environmental Protection

MARTHA SUE LOCOCO

**6201 WILMINGTON WAY** FLOWERY BR GA 30542-5445

Cut on gotteg line.

#### **Instructions**

- 1. Each Click-N-Ship® label is unique. Labels are to be used as printed and used only once. DO NOT PHOTO COPY OR ALTER LABEL.
- 2. Place your label so it does not wrap around the edge of the package.
- 3. Adhere your label to the package. A self-adhesive label is recommended. If tape or glue is used, DO NOT TAPE OVER BARCODE. Be sure all edges are secure.
- 4. To mail your package with PC Postage®, you may schedule a Package Pickup online, hand to your letter carrier, take to a Post Office™, or drop in a USPS collection box.
- 5. Mail your package on the "Ship Date" you selected when creating this label.

## Click-N-Ship® Label Record

#### **USPS TRACKING#:** 9405 5036 9930 0227 1065 53

Trans. #: Print Date: Ship Date: Expected Delivery Date:

561660472 04/19/2022 04/19/2022 04/23/2022 Priority Mail® Postage: \$8.95 Total: \$8.95

JOHN GIANNAULA 1615 WYNKOOP ST

**DENVER CO 80202-1106** 

RECEIVED Office of Oil and Gas

APR 2 6 2022

MARY LYNN LOCOCO PO BOX 542212

MERRITT IS FL 32954-2212

WV Department of Environmental Protection

Cut on aottea line.

#### Instructions

- Each Click-N-Ship® label is unique. Labels are to be used as printed and used only once. DO NOT PHOTO COPY OR ALTER LABEL.
- Place your label so it does not wrap around the edge of the package.
- Adhere your label to the package. A self-adhesive label is recommended. If tape or glue is used, DO NOT TAPE OVER BARCODE. Be sure all edges are secure.
- To mail your package with PC Postage®, you may schedule a Package Pickup online, hand to your letter carrier, take to a Post Office™, or drop in a USPS collection box.
- 5. Mail your package on the "Ship Date" you selected when creating this label.

## Click-N-Ship® Label Record

unused postage paid labels can be requested online 30 days from the print date.

#### **USPS TRACKING#:** 9405 5036 9930 0227 1065 60 Priority Mail® Postage: \$8.95 Trans. #: Print Date: 561660472 Total: 04/19/2022 Ship Date: Expected Delivery Date: 04/19/2022 04/22/2022 RECEIVED From: **JOHN GIANNAULA** Office of Oil and Gas 1615 WYNKOOP ST **DENVER CO 80202-1106** APR 2 6 2022 WV Department of THERESA LEE ROBERTSON Environmental Protection 3258 LINCOLN WAY **HOLLYWOOD FL 33026-4869** \* Retail Pricing Priority Mail rates apply. There is no fee for USPS Tracking® service on Priority Mail service with use of this electronic rate shipping label. Refunds for

UNITED STATES POSTAL SERVICE •

Thank you for shipping with the United States Postal Service!

#### cut on acitea line.

#### Instructions

- Each Click-N-Ship® label is unique. Labels are to be used as printed and used only once. DO NOT PHOTO COPY OR ALTER LABEL.
- Place your label so it does not wrap around the edge of the package.
- Adhere your label to the package. A self-adhesive label is recommended. If tape or glue is used, DO NOT TAPE OVER BARCODE. Be sure all edges are secure.
- 4. To mail your package with PC Postage®, you may schedule a Package Pickup online, hand to your letter carrier, take to a Post Office™, or drop in a USPS collection box.
- Mail your package on the "Ship Date" you selected when creating this label.

## Click-N-Ship® Label Record

#### **USPS TRACKING#:** 9405 5036 9930 0227 1065 77 Priority Mail® Postage: \$8.95 Trans. #: 561660472 Print Date: Ship Date: Expected 04/19/2022 04/19/2022 04/23/2022 Delivery Date: From: JOHN GIANNAULA **RECEIVED** 1615 WYNKOOP ST Office of Oil and Gas **DENVER CO 80202-1106** APR 2 6 2022 PERCY & MARY LEE LILLY 110 MOHAWK ST WV Department of **Environmental Protection** TIFFIN OH 44883-3307 Retail Pricing Priority Mail rates apply. There is no fee for USPS Tracking® service on Priority Mail service with use of this electronic rate shipping label. Refunds for unused postage paid labels can be requested online 30 days from the print date.

#### Instructions

- 1. Each Click-N-Ship® label is unique. Labels are to be used as printed and used only once. DO NOT PHOTO COPY OR ALTER LABEL.
- 2. Place your label so it does not wrap around the edge of the package.
- 3. Adhere your label to the package. A self-adhesive label is recommended. If tape or glue is used, DO NOT TAPE OVER BARCODE. Be sure all edges are secure.
- 4. To mail your package with PC Postage®, you may schedule a Package Pickup online, hand to your letter carrier, take to a Post Office™, or drop in a USPS collection box.
- 5. Mall your package on the "Ship Date" you selected when creating this label.

## Click-N-Ship® Label Record

#### **USPS TRACKING #:** 9405 5036 9930 0227 1065 84

Trans. #: **Print Date:** Ship Date: Expected Delivery Date:

561660472 04/19/2022 04/19/2022 04/23/2022 Priority Mail® Postage: \$8.95

From:

JOHN GIANNAULA 1615 WYNKOOP ST

**DENVER CO 80202-1106** 

RECEIVED Office of Oil and Gas

To:

DONALD VINCENT LOCOCO

PO BOX 542212

MERRITT IS FL 32954-2212

APR 2 6 2022

WV Department of Environmental Protection

#### Instructions

- 1. Each Click-N-Ship® label is unique. Labels are to be used as printed and used only once. DO NOT PHOTO COPY OR ALTER LABEL.
- 2. Place your label so it does not wrap around the edge of the package.
- 3. Adhere your label to the package. A self-adhesive label is recommended. If tape or glue is used, DO NOT TAPE OVER BARCODE. Be sure all edges are secure.
- 4. To mail your package with PC Postage®, you may schedule a Package Pickup online, hand to your letter carrier, take to a Post Office™, or drop in a USPS collection box.
- 5. Mail your package on the "Ship Date" you selected when creating this label.

## Click-N-Ship® Label Record

#### **USPS TRACKING #:** 9405 5036 9930 0227 1065 91

Trans. #: Print Date: Ship Date: Expected Delivery Date:

561660472 04/19/2022 04/19/2022 04/23/2022 Priority Mail® Postage: \$8.95 Total:

From:

JOHN GIANNAULA 1615 WYNKOOP ST

**DENVER CO 80202-1106** 

RECEIVED Office of Oil and Gas APR 26 2022

MARION RAY BACHELOR REVOCABLE TRUST

2375 192ND RD

**SABETHA KS 66534-9482** 

WV Department of Environmental Protection

#### Instructions

- Each Click-N-Ship® label is unique. Labels are to be used as printed and used only once. DO NOT PHOTO COPY OR ALTER LABEL.
- Place your label so it does not wrap around the edge of the package.
- Adhere your label to the package. A self-adhesive label is recommended. If tape or glue is used, DO NOT TAPE OVER BARCODE. Be sure all edges are secure.
- To mail your package with PC Postage®, you may schedule a Package Pickup online, hand to your letter carrier, take to a Post Office™, or drop in a USPS collection box.
- Mail your package on the "Ship Date" you selected when creating this label.

## Click-N-Ship® Label Record

## USPS TRACKING #: 9405 5036 9930 0227 1066 38

Trans. #:
Print Date:
Ship Date:
Expected
Delivery Date:

561660472 04/19/2022 04/19/2022 04/22/2022 Priority Mall® Postage: \$8.95 Total: \$8.95

From: JOHN

JOHN GIANNAULA 1615 WYNKOOP ST DENVER CO 80202-1106

Office of Oil and Gas APR 2 6 2022

To:

ELIZABETH FLORANCE LOCOCO 6540 HIGH POINT DR

**SEATTLE WA 98129-0001** 

WV Department of Environmental Protection

#### Instructions

- 1. Each Click-N-Ship® label is unique. Labels are to be used as printed and used only once. DO NOT PHOTO COPY OR ALTER LABEL.
- 2. Place your label so it does not wrap around the edge of the package.
- 3. Adhere your label to the package. A self-adhesive label is recommended. If tape or glue is used, DO NOT TAPE OVER BARCODE. Be sure all edges are secure.
- 4. To mail your package with PC Postage®, you may schedule a Package Pickup online, hand to your letter carrier, take to a Post Office™, or drop in a USPS collection box.
- 5. Mail your package on the "Ship Date" you selected when creating this label.

## Click-N-Ship® Label Record

#### **USPS TRACKING#:** 9405 5036 9930 0227 1066 45 Priority Mail® Postage: \$8.95 Trans. #:

Print Date: Ship Date: Expected Delivery Date: 04/22/2022

561660472 04/19/2022 04/19/2022

JOHN GIANNAULA

1615 WYNKOOP ST

**DENVER CO 80202-1106** 

HECEIVED Office of Oil and Gas

APR 2 6 2022

DAVID F MILLS 916 PARK ST

**SAINT ALBANS WV 25177-3623** 

WV Department of Environmental Protection

Cut on aottea line.

#### Instructions

- Each Click-N-Ship® label is unique. Labels are to be used as printed and used only once. DO NOT PHOTO COPY OR ALTER LABEL.
- 2. Place your label so it does not wrap around the edge of the package.
- Adhere your label to the package. A self-adhesive label is recommended. If tape or glue is used, DO NOT TAPE OVER BARCODE. Be sure all edges are secure.
- To mail your package with PC Postage®, you may schedule a Package Pickup online, hand to your letter carrier, take to a Post Office™, or drop in a USPS collection box.
- Mail your package on the "Ship Date" you selected when creating this label.

## Click-N-Ship® Label Record

## USPS TRACKING #: 9405 5036 9930 0227 1066 76

Trans. #:
Print Date:
Ship Date:
Expected
Delivery Date:

From:

561660472 04/19/2022 04/19/2022 04/23/2022 Priority Mail® Postage: \$8.95 Total: \$8.95

Α.

JOHN GIANNAULA 1615 WYNKOOP ST DENVER CO 80202-1106

Office of Oil and Gas
APR 2 6 2022

o: JOHN MICHAEL LEONIAN 820 PRICE ST

MORGANTOWN WV 26505-5035

WV Department of Environmental Protection

Retail Pricing Priority Mail rates apply. There is no fee for USPS Tracking® service on Priority Mail service with use of this electronic rate shipping label. Refunds for unused postage paid labels can be requested online 30 days from the print date.

UNITED STATES
POSTAL SERVICE .

Thank you for shipping with the United States Postal Service!

Check the status of your shipment on the USPS Tracking® page at usps.com

CUI ON GORED LINE.

#### Instructions

- 1. Each Click-N-Ship® label is unique. Labels are to be used as printed and used only once. DO NOT PHOTO COPY OR ALTER LABEL.
- 2. Place your label so it does not wrap around the edge of the package.
- 3. Adhere your label to the package. A self-adhesive label is recommended. If tape or glue is used, DO NOT TAPE OVER BARCODE. Be sure all edges are secure.
- 4. To mail your package with PC Postage®, you may schedule a Package Pickup online, hand to your letter carrier, take to a Post Office™, or drop in a USPS collection box.
- 5. Mail your package on the "Ship Date" you selected when creating this label.

## Click-N-Ship® Label Record

#### **USPS TRACKING#:** 9405 5036 9930 0227 1066 83

Trans. #: Print Date: Ship Date: Expected Delivery Date:

561660472 04/19/2022 04/19/2022 04/23/2022 Priority Mail® Postage: \$8.95 Total:

\$8.95

From: JOHN GIANNAULA

1615 WYNKOOP ST **DENVER CO 80202-1106** 

RECEIVED Office of Oil and Gas

APR **2 6** 2022

DAVID PAUL LOCOCO PO BOX 542212

MERRITT IS FL 32954-2212

WV Department of Environmental Protection

#### Cut on aottea line.

#### **Instructions**

- 1. Each Click-N-Ship® label is unique. Labels are to be used as printed and used only once. DO NOT PHOTO COPY OR ALTER LABEL.
- 2. Place your label so it does not wrap around the edge of the package.
- 3. Adhere your label to the package. A self-adhesive label is recommended. If tape or glue is used, DO NOT TAPE OVER BARCODE. Be sure all edges are secure.
- 4. To mail your package with PC Postage®, you may schedule a Package Pickup online, hand to your letter carrier, take to a Post Office™, or drop in a USPS collection box.
- 5. Mail your package on the "Ship Date" you selected when creating this label.

## Click-N-Ship® Label Record

#### **USPS TRACKING #:** 9405 5036 9930 0227 1067 06

Trans. #: Print Date: Ship Date: Expected Delivery Date: 04/23/2022

561660472 04/19/2022 04/19/2022

Priority Mail® Postage: \$8.95 Total:

\$8,95

From:

JOHN GIANNAULA 1615 WYNKOOP ST

**DENVER CO 80202-1106** 

RIDGEWOOD DEVELOPMENT LLC

1026 OAK GROVE RD **WAVERLY WV 26184-7157** 

RECEIVED Office of Oil and Gas

APR 2 6 2022

WV Department of Environmental Protection

Cut on aottea line.

#### Instructions

- Each Click-N-Ship® label is unique. Labels are to be used as printed and used only once. DO NOT PHOTO COPY OR ALTER LABEL.
- 2. Place your label so it does not wrap around the edge of the package.
- Adhere your label to the package. A self-adhesive label is recommended. If tape or glue is used, DO NOT TAPE OVER BARCODE. Be sure all edges are secure.
- 4. To mail your package with PC Postage®, you may schedule a Package Pickup online, hand to your letter carrier, take to a Post Office™, or drop in a USPS collection box.
- Mail your package on the "Ship Date" you selected when creating this label.

## Click-N-Ship® Label Record

## USPS TRACKING # : 9405 5036 9930 0227 1067 20

Trans. #: 561660472
Print Date: 04/19/2022
Expected
Delivery Date: 04/23/2022

Priority Mail® Postage: \$8.95
Total: \$8.95

From: JOHN GIANNAULA 1615 WYNKOOP ST

To:

**DENVER CO 80202-1106** 

JOSEPH ROBERT LEONIAN

343 CORNELL AVE MORGANTOWN WV 26505-5130 RECEIVED
Office of Oil and Gas

APR 2 6 2022

WV Department of Environmental Protection

טעו טוו טטונסט וווים.

#### Instructions

- 1. Each Click-N-Ship® label is unique. Labels are to be used as printed and used only once. DO NOT PHOTO COPY OR ALTER LABEL.
- 2. Place your label so it does not wrap around the edge of the package.
- Adhere your label to the package. A self-adhesive label is recommended. If tape or glue is used, DO NOT TAPE OVER BARCODE. Be sure all edges are secure.
- To mail your package with PC Postage®, you may schedule a Package Pickup online, hand to your letter carrier, take to a Post Office™, or drop in a USPS collection box.
- 5. Mail your package on the "Ship Date" you selected when creating this label.

## Click-N-Ship® Label Record

## USPS TRACKING #: 9405 5036 9930 0227 1067 44

Trans. #:
Print Date:
Ship Date:
Expected
Delivery Date:

561660472 04/19/2022 04/19/2022 04/23/2022 Priority Mail® Postage: \$8.95
Total: \$8.95

\$8.95

From: JOH

JOHN GIANNAULA 1615 WYNKOOP ST

DENVER CO 80202-1106

RECEIVED
Office of Oil and Gas
APR 2 6 2022

D: KEVIN K BAKER, DONNA L HILEY & LISA K SMITH

2400 GLENDALE RD CAIRO WV 26337-6537 WV Department of Environmental Protection

#### **SURFACE OWNER WAIVER**

Operator's Well Number

Anderson Unit 3H	An	ders	on l	Jnit	3H
------------------	----	------	------	------	----

#### INSTRUCTIONS TO SURFACE OWNERS NAMED ON PAGE WW4-A

The well operator named on page WW-4A is applying for a permit from the State to plug and abandon a well. (Note: If the surface tract is owned by more than three persons, then these materials were served on you because your name appeared on the Sheriff's tax ticket on the land or because you actually occupy the surface tract. In either case, you may be the only owner who will actually receive these materials.) See Chapter 22 of the West Virginia Code. Well work permits are valid for 24 months. If you do not own any interest in the surface tract, please forward these materials to the true owner immediately if you know who it is. Also, please notify the well operator and the Office of Oil and Gas.

NOTE: YOU ARE NOT REQUIRED TO FILE ANY COMMENT.
WHERE TO FILE COMMENTS AND OBTAIN ADDITIONAL INFORMATION:

Chief, Office of Oil and Gas
Department of Environmental Protection
601 57th St. SE
Charleston, WV 25304
(304) 926-0450

Time Limits and methods for filing comments. The law requires these materials to be served on or before the date the operator files his Application. You have FIVE (5) DAYS after the filing date to file your comments. Comments must be filed in person or received in the mail by the Chief's office by the time stated above. You may call the Chief's office to be sure of the date. Check with your postmaster to ensure adequate delivery time or to arrange special expedited handling. If you have been contacted by the well operator and you have signed a "voluntary statement of no objection" to the planned work described in these materials, then the permit may be issued at any time.

Comments must be in writing. Your comments must include your name, address and telephone number, the well operator's name and well number and the approximate location of the proposed well site including district and county from the application. You may add other documents, such as sketches, maps or photographs to support your comments.

The Chief has the power to deny or condition a well work permit based on comments on the following grounds:

- 1) The proposed well work will constitute a hazard to the safety of persons.
- 2) The soil erosion and sediment control plan is not adequate or effective;
- 3) Damage would occur to publicly owned lands or resources;
- 4) The proposed well work fails to protect fresh water sources or supplies;
- 5) The applicant has committed a substantial violation of a previous permit or a substantial violation of one or more of the rules promulgated under Chapter 22, and has failed to abate or seek review of the violation."

If you want a copy of the permit as it is issued or a copy of the order denying the permit, you should request a copy from the Chief.

#### **VOLUNTARY STATEMENT OF NO OBJECTION**

I hereby state that I have read the instructions to surface owners and that I have received copies of a Notice and Application For A Permit To Plug And Abandon on Forms WW-4A and WW-4B, and a survey plat.

I further state that I have objection to a permit being issued on FOR EXECUTION BY A NATURAL ETC.	those materials.	he planned wo		naterials, and I have no
	Date	Name		
Signature		$\mathbf{B}\mathbf{y}$		
		Its		Date
			Signature	Date

WW-4B

API No.	47-085-10283			
Farm Name	Bachelor			
Well No.	Anderson Unit 3H			

## INSTRUCTIONS TO COAL OPERATORS OWNERS AND LESSEE

The well operator named on the obverse side of WW-4 (B) is about to abandon the well described in the enclosed materials and will commence the work of plugging and abandoning said well on the date the inspector is notified. Which date shall not be less then five days after the day on which this notice and application so mailed is received, or in due course should be received by the Department of Environmental Protection Office of Oil & Gas.

This notice and application is given to you in order that your respective representatives may be present at the plugging and filling of said well. You are further notified that whether you are represented or not the operator will proceed to plug and fill said well in the manner required by Section 24, Article 6, Chapter 22 of the Code and given in detail on obverse side of this application.

NOTE: If you wish this well to be plugged according to 22-6-24(d) then as per Regulation 35CSR4-13.9 you must complete and return to this office on form OB-16 "Request by Coal Operator, Owner, or Lessee for plugging" prior to the issuance of this plugging permit.

WELL BEFORE

	WAIVER	
has examined this proposed plugging wo	/ owner/ lessee/ of the coal under this well located and the coal under the coal und	l to be
Date:		
	Ву:	
	Its	

WW-9 (5/16)

API Number 47 - 085 Operator's Well No. 10283

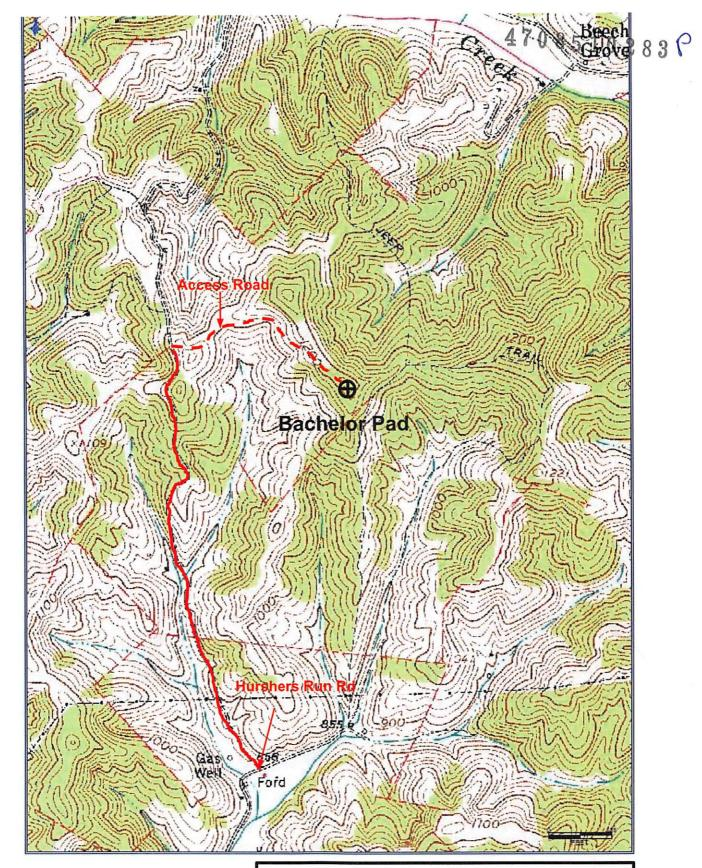
Caldwell #4

Anderson 3H

# STATE OF WEST VIRGINIA DEPARTMENT OF ENVIRONMENTAL PROTECTION OFFICE OF OIL AND GAS FILIDS/ CITTINGS DISPOSAL & RECLAMATION PLAN

FLUIDS/ CUTTINGS DISPOSAT	. & RECLAMATION PLAN
Operator Name Antero Resources Corporation	OP Code 494507082
Watershed (HUC 10) North Fork Hughes River	Quadrangle Ellenboro & Pennsboro 7.5
Do you anticipate using more than 5,000 bbls of water to complete to Will a pit be used? Yes No	ne proposed well work? Yes No V
If so, please describe anticipated pit waste:  Will a synthetic liner be used in the pit? Yes No	If so, what ml.?
Proposed Disposal Method For Treated Pit Wastes:	
Reuse (at API Number Future permitted well to  Off Site Disposal (Supply form WW-9 for  Other (Explain	cations when applicable. API# will be provided on Form WR-34  or disposal location)  Lineadowfill Landfill Permit #SWF-1032-98)  Northwestern Landfill Permit #SWF-1025/WV0109410
Will closed loop systembe used? If so, describe: Yes, fluids stored	n tanks, cuttings removed off site and taken to landfill.
Drilling medium anticipated for this well (vertical and horizontal)?	Air, freshwater, oil based, etc.
-If oil based, what type? Synthetic, petroleum, etc	
Additives to be used in drilling medium?	-
Drill cuttings disposal method? Leave in pit, landfill, removed offisi	
-If left in pit and plan to solidify what medium will be used	? (cement, lime, sawdust)
-Landfill or offsite name/permit number?	
Permittee shall provide written notice to the Office of Oil and Gas o West Virginia solid waste facility. The notice shall be provided with where it was properly disposed.	f any load of drill cuttings or associated waste rejected at any in 24 hours of rejection and the permittee shall also disclose
on April 1, 2016, by the Office of Oil and Gas of the West Virginia provisions of the permit are enforceable by law. Violations of any to or regulation can lead to enforcement action.  I certify under penalty of law that I have personally examplication form and all attachments thereto and that, based on my in the information, I believe that the information is true, accurate, as submitting false information, including the possibility of fine or implementary Official Signature Gretchen Kohler  Company Official (Typed Name) Gretchen Kohler  Company Official Title Director of Environmental & Regulatory Company	mined and am familiar with the information submitted on this aquiry of those individuals immediately responsible for obtaining decomplete. I am aware that there are significant penalties for disonment.
Subscribed and swom before me this 14 day of 12  Occur Blaire  My commission expires 27 Apr 2	Notary Public DIANE BLAIR NOTARY PUBLIC STATE OF COLORADO NOTARY ID 19994011871 MY COMMISSION EXPIRES 27-Apr-202

			r's Well No Anderson Ur	
Proposed Revegetation Treatment: Acres Disturbed 31.0		Prevegetation pH		
Lime 2-3	_ Tons/acre or to correct to pl	4 <u>6.5</u>		
Fertilizer type				
Fertilizer amount 500		lbs/acre		
Mulch_2-3	Tons	/acre		
	Se	ed Mixtures		
Temporary		Permanent		
Seed Type	lbs/acre	Seed Type	lbs/acre	
Annual Ryegrass	40	Crownvetch	10-15	
Field Bromegrass	40	Tall Fescue	30	
Please reference Table IV-3 on page 7 of the Well #1 Plugging Plan		Please reference Table IV-4A on	Please reference Table IV-4A on page 7 of the Well #1 Plugging Pla	
*or type of grass seed				
Attach: Maps(s) of road, location, pit an	d proposed area for land appli will be land applied, provide v land application area.	cation (unless engineered plans invater volume, include dimension	including this info have been s (L, W, D) of the pit, and di	
Attach: Maps(s) of road, location, pit an provided). If water from the pit v (L, W), and area in acres, of the Photocopied section of involved	d proposed area for land appli will be land applied, provide v land application area.	cation (unless engineered plans i water volume, include dimension	including this info have been s (L, W, D) of the pit, and dir	
Attach: Maps(s) of road, location, pit an provided). If water from the pit v (L, W), and area in acres, of the	d proposed area for land appli will be land applied, provide v land application area.	cation (unless engineered plans i water volume, include dimension	including this info have been s (L, W, D) of the pit, and di	
Attach: Maps(s) of road, location, pit an provided). If water from the pit v(L, W), and area in acres, of the Photocopied section of involved	d proposed area for land appli will be land applied, provide v land application area.	cation (unless engineered plans i water volume, include dimension	including this info have been is (L, W, D) of the pit, and di	
Attach: Maps(s) of road, location, pit an provided). If water from the pit v(L, W), and area in acres, of the Photocopied section of involved	d proposed area for land appli will be land applied, provide v land application area.	cation (unless engineered plans i water volume, include dimension	including this info have been is (L, W, D) of the pit, and di	
Attach: Maps(s) of road, location, pit an provided). If water from the pit v(L, W), and area in acres, of the Photocopied section of involved	d proposed area for land appli will be land applied, provide v land application area.	cation (unless engineered plans i water volume, include dimension	including this info have been is (L, W, D) of the pit, and di	
Attach: Maps(s) of road, location, pit an provided). If water from the pit v(L, W), and area in acres, of the Photocopied section of involved	d proposed area for land appli will be land applied, provide v land application area.	cation (unless engineered plans i water volume, include dimension	including this info have been in (L, W, D) of the pit, and di	
Attach: Maps(s) of road, location, pit an provided). If water from the pit v(L, W), and area in acres, of the Photocopied section of involved	d proposed area for land appli will be land applied, provide v land application area.	cation (unless engineered plans i water volume, include dimension	including this info have been in (L, W, D) of the pit, and dis	
Attach: Maps(s) of road, location, pit an provided). If water from the pit v(L, W), and area in acres, of the Photocopied section of involved	d proposed area for land appli will be land applied, provide v land application area.	cation (unless engineered plans i water volume, include dimension	including this info have been in (L, W, D) of the pit, and dis	
Attach: Maps(s) of road, location, pit an provided). If water from the pit v(L, W), and area in acres, of the Photocopied section of involved	d proposed area for land appli will be land applied, provide v land application area.	cation (unless engineered plans i water volume, include dimension	including this info have been is (L, W, D) of the pit, and di	



## **Antero Resources Corporation**

Appalachian Basin Bachelor Pad Ritchie County

Quadrangle: Ellenboro

Watershed: North Fork Hughes River

District: Clay

WW-7 8-30-06



# West Virginia Department of Environmental Protection Office of Oil and Gas

WELL LO	CATION FORM: GPS	
<sub>API:</sub> 47-085-10283	WELL NO.: Ar	nderson 3H
FARM NAME: Bachelor		
RESPONSIBLE PARTY NAME:	Antero Resources C	orporation
	bistrict: Clay	
QUADRANGLE: Ellenboro	& Pennsboro	
SURFACE OWNER: Marion		
Frankie Bachelor et al;	Donzil Leroy Baker; Donzil Leroy Baker et al; Donzil Leroy Baker et ux; kichael L. Davis, James E. Raines et al; Charles E. Glebel et al; Phyllis J	Diane S. Cline et al; Ann Anderson . Maxwell; Gale F. Tingler
UTM GPS NORTHING: 4351	343.28 m	
UTM GPS EASTING: 498703	3.46 m GPS ELEVATION	<sub>on:</sub> 1192.9 ft
height above mean sea le  2. Accuracy to Datum – 3.0  3. Data Collection Method: Survey grade GPS × : Post Pr  Real-T  Mapping Grade GPS X : Pos	or a plugging permit or assigned AF is as will not accept GPS coordinates e: 17 North, Coordinate Units: meter evel (MSL) – meters. 05 meters : rocessed Differential	I number on the that do not meet
4. Letter size copy of the t I the undersigned, hereby certify thi belief and shows all the information prescribed by the Office of Oil and	required by law and the regulation	nowledge and
Mayso	Permitting Manager	4/14/22
Signature	Title	1 Date 06/10/2022



Stansberry, Wade A <wade.a.stansberry@wv.gov>

### Plugging H6A Horizontal Well Work Permit (API: 47-085-10283 & 47-085-10309)

1 message

Stansberry, Wade A <wade.a.stansberry@wv.gov>

Thu, Jun 9, 2022 at 9:20 AM

To: Mallory Stanton <mstanton@anteroresources.com>, Diane Blair <dblair@anteroresources.com>, Dani DeVito <ddevito@shalepro.com>, Amy Morris <amorris@tug-hillop.com>, Stephen E McCoy <stephen.e.mccoy@wv.gov>, Douglas Newlon <douglas.c.newlon@wv.gov>

I have attached a copy of the newly issued well permit number. This will serve as your copy.

47-085-10427 - ANDERSON UNIT 3H 47-085-10309 - ANDERSON UNIT 1H

If you have any questions, then please contact us here at the Office of Oil and Gas.

Thank you,

Wade A. Stansberry

**Environmental Resource Specialist 3** 

**West Virginia Department of Environmental Protection** 

Office of Oil & Gas

601 57th St. SE

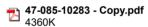
Charleston, WV 25304

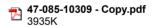
(304) 926-0499 ext. 41115

(304) 926-0452 fax

Wade.A.Stansberry@wv.gov

4 attachments







IR-8 Blank.pdf 237K