

west virginia department of environmental protection

Office of Oil and Gas 601 57th Street, S.E. Charleston, WV 25304 (304) 926-0450 fax: (304) 926-0452

Harold D. Ward, Cabinet Secretary www.dep.wv.gov

Thursday, June 9, 2022 WELL WORK PLUGGING PERMIT Horizontal 6A Plugging

ANTERO RESOURCES CORPORATION 1615 WYNKOOP STREET DENVER, CO 80202

Re:

Permit approval for ANDERSON UNIT 1H

47-085-10309-00-00

This well work permit is evidence of permission granted to perform the specified well work at the location described on the attached pages and located on the attached plat, subject to the provisions of Chapter 22 of the West Virginia Code of 1931, as amended, and all rules and regulations promulgated thereunder, and to any additional specific conditions and provisions outlined in the pages attached hereto. Notification shall be given by the operator to the Oil and Gas Inspector at least 24 hours prior to the construction of roads, locations, and/or pits for any permitted work. In addition, the well operator shall notify the same inspector 24 hours before any actual well work is commenced and prior to running and cementing casing. Spills or emergency discharges must be promptly reported by the operator to 1-800-642-3074 and to the Oil and Gas Inspector.

Upon completion of the plugging well work, the above named operator will reclaim the site according to the provisions of WV Code 22-6-30. Please be advised that form WR-38, Affidavit of Plugging and Filling Well, is to be submitted to this office within 90 days of completion of permitted well work, as should form WR-34 Discharge Monitoring Report within 30 days of discharge of pits, if applicable. Failure to abide by all statutory and regulatory provisions governing all duties and operations hereunder may result in suspension or revocation of this permit and, in addition, may result in civil and/or criminal penalties being imposed upon the operators.

Per 35 CSR 4-5.2.g this permit will expire in two (2) years from the issue date unless permitted well work is commenced. If there are any questions, please feel free to contact me at (304) 926-0450.

Operator's Well Number: ANDERSON UNITED

Farm Name:

MARION R. BACHELOR, ET

U.S. WELL NUMBER: 47-085-10309-00-00

Horizontal 6A Plugging Date Issued: 6/9/2022

PERMIT CONDITIONS

West Virginia Code § 22-6-11 allows the Office of Oil and Gas to place specific conditions upon this permit. Permit conditions have the same effect as law. Failure to adhere to the specified permit conditions may result in enforcement action.

CONDITIONS

- 1. All pits must be lined with a minimum of 20 mil thickness synthetic liner.
- 2. In the event of an accident or explosion causing loss of life or serious personal injury in or about the well or while working on the well, the well operator or its contractor shall give notice, stating the particulars of the accident or explosion, to the oil and gas inspector and the Chief within twenty-four (24) hours.
- 3. Well work activities shall not constitute a hazard to the safety of persons.

WW-4B Rev. 2/01

1) Date April 1	, 20 22
2) Operator's	
Well No. Anderson Unit 1H	
3) API Well No. 47-085	- 10309

STATE OF WEST VIRGINIA DEPARTMENT OF ENVIRONMENTAL PROTECTION OFFICE OF OIL AND GAS

	APPLICATION FOR A PERM	IIT TO PLUG AND ABANDON				
4)	Well Type: Oil/ Gas X/ Liquid	injection / Waste disposal/				
-,		derground storage) Deep/ Shallowx				
	(11 000) 11000001011 01 011					
5)	Location: Elevation 1192'	Watershed North Fork Hughes River				
	District Clay	County Ritchie Quadrangle Ellenboro & Pennsboro 7.5'				
		-				
6)	Well Operator Antero Resources Corporation	7) Designated Agent CT Corporation System - Dianna Stamper				
	Address 1615 Wynkoop Street	Address 5400 D Big Tyler Road				
	Denver, CO 80202	Charleston, WV 25313				
8)	Oil and Gas Inspector to be notified	9)Plugging Contractor				
	Name Doug Newlon	Name N/A - Antero will plug well				
	Address 601 57th Street SE	Address				
	Charleston, WV 25304					
	DEPTH @ 1355'.	CEMENT PLUG ACROSS SALT WHERE PLUG FROM FRRSH WHTER SHOWS OF 402' & 2000'				
Notification must be given to the district oil and gas inspector 24 hours before permitted work can commence. Work order approved by inspector Limit 2. Acqualda. Date 4-28-22						



Antero Resources 1615 Wynkoop St. Denver, CO 80202 Office: 303.357.7310 Fax: 303.357.7315

Anderson Unit 1H Ritchie, WV API# 47-085-10309

Objective: Plug and Abandon

Pipe Schedule:

- 20" Conductor @ 85'- Cemented to Surface
- 13-3/8" Surface Casing @ 607' Cemented to Surface-12.715" ID
- 9-5/8" Intermediate Casing @ 2,563'- Cemented to Surface-8.921" ID
- Open Hole @ 4,990' 8.75"

Oil and Gas Zones:

- 1. Benson: 5,031'
- Alexander: 5,258'

Existing Cement Plugs:

- 1. Plug #1 6,037'-6,237'
- 2. Plug #2 4,990'-5,290'

Procedure:

- 1. Check and record casing surface pressures into Wellview. Verify no pressure inside 9 5/8". Bleed off pressure and monitor any build-up prior to performing any more work.
- 2. Notify WV DEP 24 hours prior to commencing work.
- 3. Move in and rig up flat tank and frac tank (No pits will be utilized).
- 4. MIRU Service rig with JU Head. Pressure test well control equipment. Current load fluid is 10.55# **WBM**
- 5. Trip in hole with 2 3/8" tubing to 2,813'.
- 6. MIRU cement services. Mix and pump the cement plug to fill up open hole into 9-5/8" casing from 2,463' to 2,663'.
 - a. Mix and pump 7 bbls 10ppg 35ppb weighted Eco spacer from 2,663'-2,813' prior to plug to support cement column
 - a. TOOH to 2663'
 - b. 87 ft3 Class A cement + 2% CaCl2, zero excess, yield =1.15 ft3/sk, WR = 5.2 gal/sk, minimum 500 psi compressive strength)
 - a. Volume inside of 9-5/8" = 0.4341 ft3/ft
 - b.200' plug = 87 ft3 cement
 - c. Slowly pull out of cement plug while laying down 300' of 2-3/8" tubing
 - d. Circulate to clean up tubing if possible
- 7. TOOH laying down tubing to 350'. 1355, MIX & PUMP SALT WATER PLUC 105102 95/6 From 1400'-1300
- 8. Mix and pump the final cement plug to fill up 9-5/8" casing from 200 to surface.
 - Mix and pump 7 bbls 10ppg 35ppb weighted Eco spacer from 200'-350' prior to final plug to support cement column
 - a. TOOH to 200'
 - b. 87 ft3 Class A cement + 2% CaCl2, zero excess, yield =1.15 ft3/sk, WR = 5.2 gal/sk, minimum 500 psi compressive strength)
 - a. Volume inside of 9-5/8" = 0.4341 ft3/ft
 - b.200' plug = 87 ft3 cement
 - c. Slowly pull out of cement plug while laying down 200' of 2-3/8" tubing
 - d. Clean up tubing if possible
 - e. Install Monument Marker with API No.: 47-085-10309
 - f. Wait on cement 8hrs.
 - g. Observe top of cement at surface.

h. Top out as necessary

 \mathcal{K}_{i}

State of West Virginia Department of Environmental Protection - Office of Oil and Gas Well Operator's Report of Well Work

API <u>47</u> - 085 <u>10309</u>	_{County} Ritchie	I	District Clay	
Quad Ellenboro 7.5'	Pad Name Bache		Field/Pool Name	
Farm name Marion R. Bachelor			Well Number And	erson Unit 1H
Operator (as registered with the OC	Antero Resources			
Address 1615 Wynkoop Street	City Den	ver	State CO	Zip 80202
As Drilled location NAD 83/UT Top hole Landing Point of Curve Bottom Hole	M Attach an as-drilled Northing 4351348m Northing Northing	Eastin	ng <u>498700m</u> ng	
Elevation (ft) 1193' GI	Type of Well	New □ Existing	Type of Report	□Interim ■Final
Permit Type Deviated	Horizontal Horizont	al 6A □ Vertical	Depth Type	□ Deep ■ Shallow
Type of Operation □ Convert	□ Deepen ■ Drill □	Plug Back Redrill	ling 🗆 Rework	■ Stimulate
Well Type □ Brine Disposal □ C	BM BGas BOil - Seco	ondary Recovery So	lution Mining 🗆 St	orage 🗆 Other
Type of Completion ■ Single □ Drilled with □ Cable ■ Rotary Drilling Media Surface hole ■				□ Other Brine
Production hole 🗆 Air 📕 Mud	□ Fresh Water □ Brine			
Mud Type(s) and Additive(s) Air - Foam & 4% KCL				
Mud - Polymer			- -	
Date permit issued 3/23/2017	Date drining comm	enced5/12/2017	Date drilling	_
Date completion activities began _	N/A	Date completion activ		N/A
Verbal plugging (Y/N) N/A	_ Date permission granted	N/A	_ Granted by	N/A
Please note: Operator is required to	o submit a plugging applica	tion within 5 days of ve	erbal permission to p	olug
Freshwater depth(s) ft	202', 402'	Open mine(s) (Y/N) de	epths	No
Salt water depth(s) ft	1355'	Void(s) encountered (•	No
Coal depth(s) ft Non	e Identified	Cavern(s) encountered	· · ·	No
Is coal being mined in area (Y/N)	Al-			RQ6/19/2022

4708510309V Page 2 of 4

API 47- 085	API 47- 085 - 10309 Farm name Marion R. Bachelor Well number Anderson Unit 1H								
CASING STRINGS	Hole Size	Casing Size	Depth	New or Used	Grade wt/ft		Basket Depth(s)		ent circulate (Y/N) e details below*
Conductor	24"	20"	85'	New	-T	#, H-40	N/A	110110	Y
Surface	17-1/2"	13-3/8"	607'	New	 	#, H-40	N/A		· Y
Coal	17-172	13-3/0		11011	1 40,		7477		· · ·
Intermediate 1	12-1/4"	9-5/8"	2563'	New	36	#, J-55	N/A	1	Υ
Intermediate 2									
Intermediate 3									
Production	8-3/4"/8-1/2"	5-1/2"		New	23#	ŧ, P-110	N/A	-	Y
Tubing		2-3/8"				#, N-80			
Packer type and d	epth set	N/A				<u> </u>	<u> </u>		
Comment Details				, (
CEMENT DATA	Class/Type of Cement			•	Yield ft ³ /sks)	Volum <u>(ft ³)</u>		nent (MD)	WOC (hrs)
Conductor	Class A	204 sx	15.	.6	1.18	120		יט	8 Hrs.
Surface	Class A	535 sx	15.	.6	1.18	826		0'	8 Hrs.
Coal									
Intermediate 1	Class A	950 sx	15.	.6	1.18)'	8 Hrs.
Intermediate 2									
Intermediate 3									
Production	Class H								8 Hrs.
Tubing									
•	tion penetrated	Deepest Point Drilled) N/A		Loggers ' Plug back		/A			
Kick off depth	(ft) <u>5976'</u>				<u>-</u>				
Check all wire	eline logs run	□ caliper □ neutron	□ density □ resistivity		ted/direct na ray		induction temperature	□sonic	
Well cored	Yes A No	Convention	onal Side	ewall	v	Vere cuttin	gs collected	□ Yes	No
DESCRIBE THE CENTRALIZER PLACEMENT USED FOR EACH CASING STRING									
	ide shoe, 1 above inse	rt float, 1 every 4th joint to s	urface						
Intermediate - 1 abov	ve float joint, 1 above fl	oat collar, 1 every 4th joint	to surface						
WAS WELL	COMPLETED	AS SHOT HOLE	□ Yes ■	l No D	ETAILS				
WAS WELL	COMPLETED	OPEN HOLE?	□ Yes 🗂 Ì	No DET	AILS _				
WERE TRAC	ERS USED	□ Yes ■ No	TYPE OF 1	ΓRACER(S)	USED N	l/A		06	/10/2022

Rev. 8/23/13

Well number_Anderson Unit 1H Farm name_Marion R. Bachelor API 47- 085 -10309 PERFORATION RECORD Perforated from Perforated to Number of Stage Perforation date MD ft. MD ft. Perforations Formation(s) No. *PLEASE SEE ATTACHED EXHIBIT 1 PERFORATED NOT Please insert additional pages as applicable. STIMULATION INFORMATION PER STAGE Complete a separate record for each stimulation stage. Stage Stimulations Ave Pump Ave Treatment Max Breakdown Amount of Amount of Amount of No. Date Rate (BPM) Pressure (PSI) Pressure (PSI) ISIP (PSI) Proppant (lbs) Water (bbls) Nitrogen/other (units) *PLEASE SEE ATTACHED EXHIBIT 2 STIMULATED NOT

4708510309 Page 4 of 4 WR-35 Rev. 8/23/13 _____ Farm name Marion R. Bachelor API 47- 085 _ 10309 ____Well number Anderson Unit 1H PRODUCING FORMATION(S) **DEPTHS** TVD Please insert additional pages as applicable. □ Build up □ Drawdown ■ Open Flow OIL TEST # Flow | Pump **GAS TEST** SHUT-IN PRESSURE Surface psi Bottom Hole --- psi DURATION OF TEST -- hrs Oil **OPEN FLOW** Gas NGL Water GAS MEASURED BY bpd □ Estimated ■ Orifice mcfpd bpd --bpd □ Pilot TOP **BOTTOM** TOP LITHOLOGY/ **BOTTOM** DEPTH IN FT DEPTH IN FT DESCRIBE ROCK TYPE AND RECORD QUANTITY AND **FORMATION** DEPTH IN FT TYPE OF FLUID (FRESHWATER, BRINE, OIL, GAS, H2S, ETC) **EASE SEE ATTACHED EXHIBIT 3** DIP NOT DRILL TO TO. Please insert additional pages as applicable. Drilling Contractor Patterson - UTI Drilling Company LLC Address 207 Carlton Drive Eighty Four State PA Zip 15330 City Logging Company Kodiak Services Int'l Address 2219 Sawdust Road, Unit 1604-1605 Zip 77380 The Woodlands State TX City Cementing Company BJ Services Address 1036 East Main Street Bridgeport State WV Zip 26330 City Stimulating Company ____ City Address State Zip Please insert additional pages as applicable. Completed by Mallory Stanton Mallory Stanton Title Permitting Manager Date 4/29/2022

WW-4A	
Revised	6-07

1) Date: 4/1/2022	4/1/2022			
Operator's Well Num Anderson Unit 1H	ber			
3) API Well No.: 47 -	085		10309	

STATE OF WEST VIRGINIA DEPARTMENT OF ENVIRONMENTAL PROTECTION, OFFICE OF OIL AND GAS NOTICE OF APPLICATION TO PLUG AND ABANDON A WELL

	52.			N TO PLUG AND ABANDON A WELL	
4)	Surface Own	er(s) to be served:	5) ((a) Coal Operator	
7)	(a) Name	PLEASE SEE ATTACH		37	
	Address			Address	
	(b) Name	PLEASE SEE ATTACH	MENT	(b) Coal Owner(s) with Declaration	
	Address				
				Address	AND THE PROPERTY OF THE PARTY O
	(a) Name	PLEASE SEE ATTACHI	MENT	N	
	(c) Name	PLEASE SEE ATTAORI	AI EIA I	Name	
	Address			Address	
6) I	nspector	Doug Newlon		(c) Coal Lessee with Declaration	
	Address	601 57th Street SE		Name	
		Charleston, WV 25304		Address	
1	Telephone	304 575-0109			
				u should have received this Form and the follow	
	Take notice to accompanying Protection, we the Application	are not required to take a hat under Chapter 22-6 o g documents for a permit ith respect to the well at a	any action at all. If the West Virginia Code to plug and abandon a v the location described or an mailed by registered	e, the undersigned well operator proposes to file or has filed the well with the Chief of the Office of Oil and Gas, West Virginia in the attached Application and depicted on the attached Form or certified mail or delivered by hand to the person(s) name by to the Chief.	nis Notice and Application and Department of Environmental WW-6. Copies of this Notice,
			Well Operator	Antero Resources Corporation	
-	DIAME DI A	ID.	By:	Diana Hoff / Dana O. All	
	DIANE BLA NOTARY PUB		Its:	Senior VP of Operations	RECEIVED
8	STATE OF COLO	RADO	Address	1615 Wynkoop Street	Office of Oil and Gas
NO	TARY ID 19994	011871		Denver, CO 80202	APR 2 6 2022
MMC	MISSION EXPIRE	S 27-Apr-2024	Telephone	303-357-7310	APR 2 6 2022
Sub	oscribed and s	worn before me th	is 14 de	ny of April 2022 Notary Public	WV Department of Environmental Protection
Му	Commission I	Expires	2700	2024	
			1		

Oil and Gas Privacy Notice

The Office of Oil and Gas processes your personal information, such as name, address and phone number, as a part of our regulatory duties. Your personal information may be disclosed to other State agencies or third parties in the normal course of business or as needed to comply with statutory or regulatory requirements, including Freedom of Information Act requests. Our office will appropriately secure your personal information. If you have any questions about our use of your personal information, please contact DEP's Chief Privacy Officer at depprivacy officer we gove.

47085103090

SURFACE OWNER WAIVER

Operator's Well Number

Anderson Unit 1H

INSTRUCTIONS TO SURFACE OWNERS NAMED ON PAGE WW4-A

The well operator named on page WW-4A is applying for a permit from the State to plug and abandon a well. (Note: If the surface tract is owned by more than three persons, then these materials were served on you because your name appeared on the Sheriff's tax ticket on the land or because you actually occupy the surface tract. In either case, you may be the only owner who will actually receive these materials.) See Chapter 22 of the West Virginia Code. Well work permits are valid for 24 months. If you do not own any interest in the surface tract, please forward these materials to the true owner immediately if you know who it is. Also, please notify the well operator and the Office of Oil and Gas.

NOTE: YOU ARE NOT REQUIRED TO FILE ANY COMMENT.
WHERE TO FILE COMMENTS AND OBTAIN ADDITIONAL INFORMATION:

NECEIVED
Office of Oil and Gas

Chief, Office of Oil and Gas
Department of Environmental Protection
601 57th St. SE
Charleston, WV 25304
(304) 926-0450

APR 2 6 2022

WV Department of Environmental Protection

Time Limits and methods for filing comments. The law requires these materials to be served on or before the date the operator files his Application. You have FIVE (5) DAYS after the filing date to file your comments. Comments must be filed in person or received in the mail by the Chief's office by the time stated above. You may call the Chief's office to be sure of the date. Check with your postmaster to ensure adequate delivery time or to arrange special expedited handling. If you have been contacted by the well operator and you have signed a "voluntary statement of no objection" to the planned work described in these materials, then the permit may be issued at any time.

Comments must be in writing. Your comments must include your name, address and telephone number, the well operator's name and well number and the approximate location of the proposed well site including district and county from the application. You may add other documents, such as sketches, maps or photographs to support your comments.

The Chief has the power to deny or condition a well work permit based on comments on the following grounds:

- 1) The proposed well work will constitute a hazard to the safety of persons.
- 2) The soil erosion and sediment control plan is not adequate or effective;
- 3) Damage would occur to publicly owned lands or resources;
- 4) The proposed well work fails to protect fresh water sources or supplies;
- 5) The applicant has committed a substantial violation of a previous permit or a substantial violation of one or more of the rules promulgated under Chapter 22, and has failed to abate or seek review of the violation...".

If you want a copy of the permit as it is issued or a copy of the order denying the permit, you should request a copy from the Chief.

VOLUNTARY STATEMENT OF NO OBJECTION

I hereby state that I have read the instructions to surface owners and that I have received copies of a Notice and Application For A Permit To Plug And Abandon on Forms WW-4A and WW-4B, and a survey plat.

I further state that I have no o			work	described in	n these m	aterials,	and I h	ave no
objection to a permit being issued on thos		us.						
FOR EXECUTION BY A NATURAL PE	RSON			FOR EXE	ECUTION	BY A C	ORPORA	ATION,
ETC.								
	Date	Na	me					
Signature		Ву						
		Its					Da	te

Signature

טען טוו עטעפט וווים.

Instructions

- Each Click-N-Ship® label is unique. Labels are to be used as printed and used only once. DO NOT PHOTO COPY OR ALTER LABEL.
- 2. Place your label so it does not wrap around the edge of the package.
- 3. Adhere your label to the package. A self-adhesive label is recommended. If tape or glue is used, DO NOT TAPE OVER BARCODE. Be sure all edges are secure.
- 4. To mail your package with PC Postage®, you may schedule a Package Pickup online, hand to your letter carrier, take to a Post Office™, or drop in a USPS collection box.
- Mail your package on the "Ship Date" you selected when creating this label.

Click-N-Ship® Label Record

USPS TRACKING #: 9405 5036 9930 0227 1064 47

Trans. #: 5616
Print Date: 04/1
Ship Date: 04/1
Expected
Delivery Date: 04/2

561660472 04/19/2022 04/19/2022 04/23/2022 Priority Mail® Postage: \$8.95
Total: \$8.95

From: JOHN GIANNAULA 1615 WYNKOOP ST DENVER CO 80202-1106 RECEIVED
Office of Oil and Gas

APR 26 2022

To: MICHELLE LUCRETIA BUSHMIRE 6039 E SKINNER DR CAVE CREEK AZ 85331-3413

WV Department of Environmental Protection

Instructions

- 1. Each Click-N-Ship® label is unique. Labels are to be used as printed and used only once. DO NOT PHOTO COPY OR ALTER LABEL.
- 2. Place your label so it does not wrap around the edge of the package.
- 3. Adhere your label to the package. A self-adhesive label is recommended. If tape or glue is used, DO NOT TAPE OVER BARCODE. Be sure all edges are secure.
- 4. To mail your package with PC Postage®, you may schedule a Package Pickup online, hand to your letter carrier, take to a Post Office™. or drop in a USPS collection box.
- 5. Mail your package on the "Ship Date" you selected when creating this label.

Click-N-Ship® Label Record

USPS TRACKING #: 9405 5036 9930 0227 1064 54

Trans. #: Print Date: Ship Date: Expected Delivery Date:

561660472 04/19/2022 04/19/2022 04/22/2022 Priority Mail® Postage: \$8.95

\$8.95

RECEIVED Office of Oil and Gas

JOHN GIANNAULA 1615 WYNKOOP ST

DENVER CO 80202-1106

APR **2 6** 2022

WV Department of

To: MARGO KIEHL 31 BROOK TER

BROCKPORT NY 14420-2313

Environmental Protection

Cut on aottea line.

Instructions

- 1. Each Click-N-Ship® label is unique. Labels are to be used as printed and used only once. DO NOT PHOTO COPY OR ALTER LABEL.
- 2. Place your label so it does not wrap around the edge of the package.
- 3. Adhere your label to the package. A self-adhesive label is recommended. If tape or glue is used, DO NOT TAPE OVER BARCODE. Be sure all edges are secure.
- 4. To mail your package with PC Postage®, you may schedule a Package Pickup online, hand to your letter carrier, take to a Post Office™, or drop in a USPS collection box.
- 5. Mail your package on the "Ship Date" you selected when creating this label.

Click-N-Ship® Label Record

USPS TRACKING#: 9405 5036 9930 0227 1064 78

Trans. #: Print Date: Ship Date: Expected Delivery Date:

561660472 04/19/2022 04/19/2022 04/23/2022 Priority Mail® Postage: \$8.95 Total:

\$8,95

From: JOHN GIANNAULA

1615 WYNKOOP ST **DENVER CO 80202-1106**

RECEIVED Office of Oil and Gas

APR **2 6** 2022

ALTA J LOCOCO To: PO BOX 542212

WV Department of **Environmental Protection**

MERRITT IS FL 32954-2212

Cut on aottea line.

Instructions

- Each Click-N-Ship® label is unique. Labels are to be used as printed and used only once. DO NOT PHOTO COPY OR ALTER LABEL.
- 2. Place your label so it does not wrap around the edge of the package.
- Adhere your label to the package. A self-adhesive label is recommended. If tape or glue is used, DO NOT TAPE OVER BARCODE. Be sure all edges are secure.
- To mail your package with PC Postage®, you may schedule a Package Pickup online, hand to your letter carrier, take to a Post Office™, or drop in a USPS collection box.
- 5. Mail your package on the "Ship Date" you selected when creating this label.

Click-N-Ship® Label Record

USPS TRACKING#: 9405 5036 9930 0227 1064 85 Priority Mail® Postage: \$8.95 Total: \$8.95 561660472 Trans. #: Print Date: 04/19/2022 Expected Delivery Date: 04/22/2022 RECEIVED Office of Oil Ind Cane From: JOHN GIANNAULA 1615 WYNKOOP ST **APR 26 DENVER CO 80202-1106** WV Department of Environmental rocecuon HAROLD C GREGG 162 TRAILSIDE LN **GREENVILLE SC 29607-4970** Retail Pricing Priority Mail rates apply. There is no fee for USPS Tracking® service on Priority Mail service with use of this electronic rate shipping label. Refunds for unused postage paid labels can be requested online 30 days from the print date.

UNITED STATES POSTAL SERVICE :

Thank you for shipping with the United States Postal Service!

ил оп аоцеа иле.

Instructions

- 1. Each Click-N-Ship® label is unique. Labels are to be used as printed and used only once. DO NOT PHOTO COPY OR ALTER LABEL.
- 2. Place your label so it does not wrap around the edge of the package.
- 3. Adhere your label to the package. A self-adhesive label is recommended. If tape or glue is used, DO NOT TAPE OVER BARCODE. Be sure all edges are secure.
- 4. To mail your package with PC Postage®, you may schedule a Package Pickup online, hand to your letter carrier, take to a Post Office™, or drop in a USPS collection box.
- 5. Mail your package on the "Ship Date" you selected when creating this label.

Click-N-Ship® Label Record

USPS TRACKING #: 9405 5036 9930 0227 1065 08

Trans. #: Print Date: Ship Date: Expected Delivery Date:

561660472 04/19/2022 04/19/2022 04/23/2022 Priority Mail® Postage: \$8.95 Total:

\$8.95 RECEIVED Office of Oil and Gas

JOHN GIANNAULA From:

1615 WYNKOOP ST **DENVER CO 80202-1106** APR 26 2022

WV Department of Environmental Protection

WILLIAM PAUL HARPER & JO ELLEN PADEN To:

14 ASHWOOD DR VIENNA WV 26105-3310

Cut on gotteg line.

Instructions

- 1. Each Click-N-Ship® label is unique. Labels are to be used as printed and used only once. DO NOT PHOTO COPY OR ALTER LABEL.
- 2. Place your label so it does not wrap around the edge of the package.
- 3. Adhere your label to the package. A self-adhesive label is recommended. If tape or glue is used, DO NOT TAPE OVER BARCODE. Be sure all edges are secure.
- 4. To mail your package with PC Postage®, you may schedule a Package Pickup online, hand to your letter carrier, take to a Post Office™, or drop in a USPS collection box.
- 5. Mail your package on the "Ship Date" you selected when creating this label.

Click-N-Ship® Label Record

USPS TRACKING#: 9405 5036 9930 0227 1065 15

Trans. #: Print Date:

561660472 04/19/2022 04/19/2022 Ship Date: 04/19/2022 Expected Delivery Date: 04/22/2022 Total:

Priority Mail® Postage: \$8.95 \$8,95

JOHN GIANNAULA From:

1615 WYNKOOP ST

DENVER CO 80202-1106

RECEIVED Office of Oil and Gas

APR 26 2022

ROSE MARIE VAN HEUVELN 760 NE 114TH ST

BISCAYNE PARK FL 33161-6352

WV Department of Environmental Protection

Retail Pricing Priority Mail rates apply. There is no fee for USPS Tracking® service on Priority Mail service with use of this electronic rate shipping label. Refunds for unused postage paid labels can be requested online 30 days from the print date.

Thank you for shipping with the United States Postal Service!

Check the status of your shipment on the USPS Tracking® page at usps.com

Cut on αοπεα line.

Instructions

- 1. Each Click-N-Ship® label is unique. Labels are to be used as printed and used only once. DO NOT PHOTO COPY OR ALTER LABEL.
- 2. Place your label so it does not wrap around the edge of the package.
- 3. Adhere your label to the package. A self-adhesive label is recommended. If tape or glue is used, DO NOT TAPE OVER BARCODE. Be sure all edges are secure.
- 4. To mail your package with PC Postage®, you may schedule a Package Pickup online, hand to your letter carrier, take to a Post Office™, or drop in a USPS collection box.
- 5. Mail your package on the "Ship Date" you selected when creating this label.

Click-N-Ship® Label Record

USPS TRACKING #: 9405 5036 9930 0227 1065 22

Trans. #: Print Date: 04/19/2022
Expected
Delivery Date: 04/22/2022

561660472

Priority Mail® Postage: \$8.95 \$8,95

> RECEIVED Office of Oil and Gas

From: JOHN GIANNAULA

1615 WYNKOOP ST **DENVER CO 80202-1106** APR 26 2022

WV Department of Environmental Protection

NILA SAYLOR ASH REVOCABLE TRUST

43 CHESTER ST

FRONT ROYAL VA 22630-3368

Instructions

- 1. Each Click-N-Ship® label is unique. Labels are to be used as printed and used only once. DO NOT PHOTO COPY OR ALTER LABEL.
- 2. Place your label so it does not wrap around the edge of the package.
- 3. Adhere your label to the package. A self-adhesive label is recommended. If tape or give is used, DO NOT TAPE OVER BARCODE. Be sure all edges are secure.
- 4. To mail your package with PC Postage®, you may schedule a Package Pickup online, hand to your letter carrier, take to a Post Office™, or drop in a USPS collection box.
- 5. Mail your package on the "Ship Date" you selected when creating this label.

Click-N-Ship® Label Record

USPS TRACKING #: 9405 5036 9930 0227 1065 46

Trans. #: Print Date: Ship Date: Expected Delivery Date:

561660472 04/19/2022 04/19/2022 04/22/2022 Priority Mail® Postage: \$8.95 Total: \$8.95 Total:

JOHN GIANNAULA From:

1615 WYNKOOP ST **DENVER CO 80202-1106**

RECEIVED Office of Oil and Gas

APR 26 2022

MARTHA SUE LOCOCO **6201 WILMINGTON WAY** FLOWERY BR GA 30542-5445

WV Department of Environmental Protection

Cut on aottea line.

Instructions

- 1. Each Click-N-Ship® label is unique. Labels are to be used as printed and used only once. DO NOT PHOTO COPY OR ALTER LABEL.
- 2. Place your label so it does not wrap around the edge of the package.
- 3. Adhere your label to the package. A self-adhesive label is recommended. If tape or give is used, DO NOT TAPE OVER BARCODE. Be sure all edges are secure.
- 4. To mail your package with PC Postage®, you may schedule a Package Pickup online, hand to your letter carrier, take to a Post Office™, or drop in a USPS collection box.
- 5. Mail your package on the "Ship Date" you selected when creating this label.

Click-N-Ship® Label Record

USPS TRACKING#: 9405 5036 9930 0227 1065 53

Trans. #: Print Date:
Ship Date:
Expected
Delivery Date:

561660472 04/19/2022 04/19/2022 04/23/2022 Priority Mail® Postage: \$8.95

\$8.95

From: JOHN GIANNAULA

1615 WYNKOOP ST **DENVER CO 80202-1106**

RECEIVED Office of Oil and Gas

APR **2 6** 2012

MARY LYNN LOCOCO

PO BOX 542212 **MERRITT IS FL 32954-2212**

WV Department of Environmental Protection

Cut on aottea line.

Instructions

- 1. Each Click-N-Ship® label is unique. Labels are to be used as printed and used only once. DO NOT PHOTO COPY OR ALTER LABEL.
- 2. Place your label so it does not wrap around the edge of the package.
- 3. Adhere your label to the package. A self-adhesive label is recommended. If tape or glue is used, DO NOT TAPE OVER BARCODE. Be sure all edges are secure.
- 4. To mail your package with PC Postage®, you may schedule a Package Pickup online, hand to your letter carrier, take to a Post Office™, or drop in a USPS collection box.
- 5. Mail your package on the "Ship Date" you selected when creating this label.

Click-N-Ship® Label Record

USPS TRACKING#: 9405 5036 9930 0227 1065 60

Trans. #: Print Date: Ship Date: Expected Delivery Date: 04/22/2022

561660472 04/19/2022 04/19/2022

Priority Mail® Postage: \$8.95 Total:

\$8.95

From: JOHN GIANNAULA

1615 WYNKOOP ST **DENVER CO 80202-1106**

RECEIVED Office of Oil and Gas

THERESA LEE ROBERTSON 3258 LINCOLN WAY **HOLLYWOOD FL 33026-4869** APR 26 2022

WV Department of **Environmental Protection**

Cut on gotteg line.

Instructions

- 1. Each Click-N-Ship® label is unique. Labels are to be used as printed and used only once. DO NOT PHOTO COPY OR ALTER LABEL.
- 2. Place your label so it does not wrap around the edge of the package.
- 3. Adhere your label to the package. A self-adhesive label is recommended. If tape or glue is used, DO NOT TAPE OVER BARCODE. Be sure all edges are secure.
- 4. To mail your package with PC Postage®, you may schedule a Package Pickup online, hand to your letter carrier, take to a Post Office™, or drop in a USPS collection box.
- 5. Mail your package on the "Ship Date" you selected when creating this label.

Click-N-Ship® Label Record

USPS TRACKING#: 9405 5036 9930 0227 1065 77

Trans. #: Print Date: Ship Date: Expected Delivery Date: 561660472 04/19/2022 04/19/2022 04/23/2022 Priority Mail® Postage: \$8.95 Total:

\$8.95

From:

JOHN GIANNAULA 1615 WYNKOOP ST

DENVER CO 80202-1106

RECEIVED Office of Oil and Gas

APR 2 6 2022

PERCY & MARY LEE LILLY To:

110 MOHAWK ST TIFFIN OH 44883-3307 WV Department of Environmental Protection

Instructions

- 1. Each Click-N-Ship® label is unique. Labels are to be used as printed and used only once. DO NOT PHOTO COPY OR ALTER LABEL.
- 2. Place your label so it does not wrap around the edge of the package.
- 3. Adhere your label to the package. A self-adhesive label is recommended. If tape or glue is used, DO NOT TAPE OVER BARCODE. Be sure all edges are secure.
- 4. To mail your package with PC Postage®, you may schedule a Package Pickup online, hand to your letter carrier, take to a Post Office™, or drop in a USPS collection box.
- 5. Mail your package on the "Ship Date" you selected when creating this label.

Click-N-Ship® Label Record

USPS TRACKING#: 9405 5036 9930 0227 1065 84

Trans. #: Print Date: Ship Date: Expected Delivery Date:

561660472 04/19/2022 04/19/2022 04/23/2022 Priority Mail® Postage: \$8.95

\$8.95

JOHN GIANNAULA From:

1615 WYNKOOP ST **DENVER CO 80202-1106** Office of Oil and Gas APR 2 6 2022

RECEIVED

DONALD VINCENT LOCOCO PO BOX 542212

MERRITT IS FL 32954-2212

WV Department of Environmental Protection

Instructions

- 1. Each Click-N-Ship® label is unique. Labels are to be used as printed and used only once. DO NOT PHOTO COPY OR ALTER LABEL.
- 2. Place your label so it does not wrap around the edge of the package.
- 3. Adhere your label to the package. A self-adhesive label is recommended. If tape or glue is used, DO NOT TAPE OVER BARCODE. Be sure all edges are secure.
- 4. To mail your package with PC Postage®, you may schedule a Package Pickup online, hand to your letter carrier, take to a Post Office™, or drop in a USPS collection box.
- 5. Mail your package on the "Ship Date" you selected when creating this label.

Click-N-Ship® Label Record

USPS TRACKING #: 9405 5036 9930 0227 1065 91

Trans. #: Print Date: Ship Date: Expected
Delivery Date: 04/23/2022

561660472 04/19/2022 04/19/2022

Priority Mail® Postage: \$8.95 Total:

\$8,95

From: JOHN GIANNAULA 1615 WYNKOOP ST

DENVER CO 80202-1106

RECEIVED Office of Oll and Gas

APR 2 6 2022

MARION RAY BACHELOR REVOCABLE TRUST

2375 192ND RD

SABETHA KS 66534-9482

WV Department of Environmental Protection

Instructions

- 1. Each Click-N-Ship® label is unique. Labels are to be used as printed and used only once. DO NOT PHOTO **COPY OR ALTER LABEL.**
- 2. Place your label so it does not wrap around the edge of the package.
- 3. Adhere your label to the package. A self-adhesive label is recommended. If tape or glue is used, DO NOT TAPE OVER BARCODE. Be sure all edges are secure.
- 4. To mail your package with PC Postage®, you may schedule a Package Pickup online, hand to your letter carrier, take to a Post Office™, or drop in a USPS collection box.
- 5. Mail your package on the "Ship Date" you selected when creating this label.

Click-N-Ship® Label Record

USPS TRACKING #: 9405 5036 9930 0227 1066 38

Trans. #: Print Date: Ship Date: Expected Delivery Date:

561660472 04/19/2022 04/19/2022 04/22/2022 Priority Mail® Postage: \$8.95 Total:

From: JOHN GIANNAULA

1615 WYNKOOP ST

DENVER CO 80202-1106

RECEIVED Office of Oil and Gas

ELIZABETH FLORANCE LOCOCO 6540 HIGH POINT DR **SEATTLE WA 98129-0001**

APR 2 6 2022

WV Department of Environmental Protection

Instructions

- 1. Each Click-N-Ship® label is unique. Labels are to be used as printed and used only once. DO NOT PHOTO COPY OR ALTER LABEL.
- 2. Place your label so it does not wrap around the edge of the package.
- 3. Adhere your label to the package. A self-adhesive label is recommended. If tape or glue is used, DO NOT TAPE OVER BARCODE. Be sure all edges are secure.
- 4. To mail your package with PC Postage®, you may schedule a Package Pickup online, hand to your letter carrier, take to a Post Office™, or drop in a USPS collection box.
- 5. Mail your package on the "Ship Date" you selected when creating this label.

Click-N-Ship® Label Record

USPS TRACKING#: 9405 5036 9930 0227 1066 45

Trans. #: Print Date: Ship Date: Expected Delivery Date: 04/22/2022

561660472 04/19/2022 04/19/2022

Priority Mail® Postage: \$8.95 Total:

From: JOHN GIANNAULA

1615 WYNKOOP ST **DENVER CO 80202-1106**

RECEIVED Office of Oil and Gas

APR 2 6 2022

DAVID F MILLS 916 PARK ST

SAINT ALBANS WV 25177-3623

WV Department of Environmental Protection

Instructions

- 1. Each Click-N-Ship® label is unique. Labels are to be used as printed and used only once. DO NOT PHOTO COPY OR ALTER LABEL.
- 2. Place your label so it does not wrap around the edge of the package.
- 3. Adhere your label to the package. A self-adhesive label is recommended. If tape or glue is used, DO NOT TAPE OVER BARCODE. Be sure all edges are secure.
- 4. To mail your package with PC Postage®, you may schedule a Package Pickup online, hand to your letter carrier, take to a Post Office™, or drop in a USPS collection box.
- 5. Mail your package on the "Ship Date" you selected when creating this label.

Click-N-Ship® Label Record

USPS TRACKING#: 9405 5036 9930 0227 1066 76

Trans. #: 561660472
Print Date: 04/19/2022
Ship Date: cxpected
Delivery Date: 04/23/2022

Priority Mail® Postage: \$8.95 Total:

\$8.95

From: JOHN GIANNAULA

1615 WYNKOOP ST **DENVER CO 80202-1106**

RECEIVED Office of Oil and Gas

APR **2 6** 2022

JOHN MICHAEL LEONIAN

820 PRICE ST

MORGANTOWN WV 26505-5035

WV Department of Environmental Protection

Lut on gotted line.

Instructions

- 1. Each Click-N-Ship® label is unique. Labels are to be used as printed and used only once. DO NOT PHOTO COPY OR ALTER LABEL.
- 2. Place your label so it does not wrap around the edge of the package.
- 3. Adhere your label to the package. A self-adhesive label is recommended. If tape or glue is used, DO NOT TAPE OVER BARCODE. Be sure all edges are secure.
- 4. To mail your package with PC Postage®, you may schedule a Package Pickup online, hand to your letter carrier, take to a Post Office™, or drop in a USPS collection box.
- 5. Mail your package on the "Ship Date" you selected when creating this label.

Click-N-Ship® Label Record

USPS TRACKING#: 9405 5036 9930 0227 1066 83 Priority Mail® Postage: \$8.95 561660472 04/19/2022 04/19/2022 Trans. #: \$8.95 Total: Print Date: Ship Date: Expected Delivery Date: 04/23/2022 RECEIVED JOHN GIANNAULA From: Office of Oil and Gas 1615 WYNKOOP ST **DENVER CO 80202-1106** APR 2 6 2022 WV Department of DAVID PAUL LOCOCO Environmental Protection PO BOX 542212 MERRITT IS FL 32954-2212

Instructions

- Each Click-N-Ship® label is unique. Labels are to be used as printed and used only once. DO NOT PHOTO COPY OR ALTER LABEL.
- 2. Place your label so it does not wrap around the edge of the package.
- Adhere your label to the package. A self-adhesive label is recommended. If tape or glue is used, DO NOT TAPE OVER BARCODE. Be sure all edges are secure.
- To mail your package with PC Postage®, you may schedule a Package Pickup online, hand to your letter carrier, take to a Post Office™, or drop in a USPS collection box.
- Mail your package on the "Ship Date" you selected when creating this label.

Click-N-Ship® Label Record

USPS TRACKING #: 9405 5036 9930 0227 1067 06 Trans. #: 561660472 Print Date: 04/19/2022 Ship Date: 04/19/2022 Expected Delivery Date: 04/23/2022 From: JOHN GIANNAULA

om: JOHN GIANNAULA
1615 WYNKOOP ST
DENVER CO 80202-1106

APR 2 6 2022

To: RIDGEWOOD DEVELOPMENT LLC Environmental Protection
WAVERLY WV 26184-7157

Instructions

- 1. Each Click-N-Ship® label is unique. Labels are to be used as printed and used only once. DO NOT PHOTO COPY OR ALTER LABEL.
- 2. Place your label so it does not wrap around the edge of the package.
- 3. Adhere your label to the package. A self-adhesive label is recommended. If tape or glue is used, DO NOT TAPE OVER BARCODE. Be sure all edges are secure.
- 4. To mail your package with PC Postage®, you may schedule a Package Pickup online, hand to your letter carrier, take to a Post Office™, or drop in a USPS collection box.
- 5. Mail your package on the "Ship Date" you selected when creating this label.

Click-N-Ship® Label Record

USPS TRACKING #: 9405 5036 9930 0227 1067 20

Trans. #: Print Date: Ship Date:

Expected Delivery Date:

561660472 04/19/2022 04/19/2022

04/23/2022

Priority Mail® Postage: \$8.95 Total:

\$8,95

RECEIVED Office of Oil and Gas

From: JOHN GIANNAULA

1615 WYNKOOP ST **DENVER CO 80202-1106** APR 26 2022

WV Department of Environmental Protection

JOSEPH ROBERT LEONIAN 343 CORNELL AVE

MORGANTOWN WV 26505-5130

Retail Pricing Priority Mail rates apply. There is no fee for USPS Tracking® service on Priority Mail service with use of this electronic rate shipping label. Refunds for unused postage paid labels can be requested online 30 days from the print date.

UNITED STATES
POSTAL SERVICE &

Thank you for shipping with the United States Postal Service!

Check the status of your shipment on the USPS Tracking® page at usps.com

SURFACE INFORMATION:

Tax Parcel ID:

3-12-13

Owner:

Michelle Lucretia Bushmire

Address:

6039 E. Skinner Drive Cave Creek, AZ 85331

Tax Parcel ID:

3-12-13

Owner:

Margo Kiehl

Address:

31 Brook Terrace

Brockport, NY 14420

Tax Parcel ID:

3-12-13

Owner:

Alta J. Lococo P.O. Box 542212

Address: P.O. Box 5

Merrit Island, FL 32954

Tax Parcel ID:

3-12-13

Owner:

Harold C. Gregg

Address:

162 Traiside Land

Greenville, SC 29607

Tax Parcel ID:

3-12-13

Owner:

William Paul Harper & Jo Ellen Paden

Address:

14 Ashwood Drive

Vienna, WV 26105

Tax Parcel ID:

3-12-13

Owner:

Rose Marie Van Heuveln

Address:

760 NE 114 Street

Miami, FL 33161

Tax Parcel ID:

3-12-13

Owner:

Nila Saylor Ash Revocable Trust

Address:

43 Chester Street

Front Royal, VA 22630

Tax Parcel ID:

3-12-13

Owner:

Martha Sue Lococo 6201 Wimington Way

Address:

Flowery Branch, GA 30542

Tax Parcel ID:

3-12-13

Owner:

Mary Lynn Lococo P.O. Box 542212

Address:

Merrit Island, FL 32954

Tax Parcel ID:

3-12-13

RECEIVED
Office of Oil and Gas

APR 26 2022

WV Department of Environmental Protection Owner: Address: Theresa Lee Robertson 3258 Lincoln Way

Cooper City, FL 33026

Tax Parcel ID:

3-12-13

Owner: Address: Percy & Mary Lee Lilly 110 Mohawk Street

Tiffin, OH 44883

Tax Parcel ID:

3-12-13

Owner: Address: **Donald Vincent Lococo** P.O. Box 542212

Merrit Island, FL 32954

Tax Parcel ID:

3-12-13

Owner:

Marion Ray Bachelor Revocable Trust

Address:

2375 192ND Road Sabetha, MS-6635-

KS 66534

Tax Parcel ID:

3-12-13

Owner:

Elizabeth Florence Lococo

Address:

6540 High Point Drive, Southwest

Seattle, WA 98129

Tax Parcel ID:

3-12-13

Owner: Address: David F. Mills 916 Park Street

Saint Albans, WV25177

Tax Parcel ID:

3-12-13

Owner: Address: John Michael Leonian 820 Prince Street

Morgantown, WV 26505

Tax Parcel ID:

3-12-13

Owner: Address: David Paul Lococo P.O. Box 542212

Merrit Island, FL 32954

Tax Parcel ID:

3-12-13

Owner:

Ridgewood Development, LLC

Address:

1026 Oak Grove Road Waverly, WV 26184

Tax Parcel ID:

3-12-13

Owner:

Joseph Robert Leonian

Address:

343 Cornell Ave

Morgantown, WV 26505

טענ טוו עטננפט ווויש.

Instructions

- Each Click-N-Ship® label is unique. Labels are to be used as printed and used only once. DO NOT PHOTO COPY OR ALTER LABEL.
- 2. Place your label so it does not wrap around the edge of the package.
- Adhere your label to the package. A self-adhesive label is recommended. If tape or glue is used, DO NOT TAPE OVER BARCODE. Be sure all edges are secure.
- To mail your package with PC Postage®, you may schedule a Package Pickup online, hand to your letter carrier, take to a Post Office™, or drop in a USPS collection box.
- 5. Mail your package on the "Ship Date" you selected when creating this label.

Click-N-Ship® Label Record

USPS TRACKING #: 9405 5036 9930 0227 1067 44

Trans. #:
Print Date:
Ship Date:
Expected
Delivery Date:

561660472 04/19/2022 04/19/2022 04/23/2022 Priority Mail® Postage: Total:

\$8.95 \$8.95

RECEIVED
Office of Oil and Gas

From: JOHN GIANNAULA 1615 WYNKOOP ST

1615 WYNKOOP \$1 DENVER CO 80202-1106 APR 2 6 2022

WV Department of

To: KEVIN K BAKER, DONNA L HILEY & LISA K SWIFT Mental Frotection

2400 GLENDALE RD CAIRO WV 26337-6537

4708510309P

Tax Parcel ID:

3-18-2

Owner:

Kevin K. Baker, Donna L. Hiley, & Lisa K. Smith, c/o Lisa Smith

Address:

2400 Glendale Road

Cairo, WV 26337

RECEIVED Office of Oil and Gas

APR 2 6 2022

WV Department of Environmental Protection

API No.	47-085-10309 <i>P</i>			
Farm Name	Bachelor			
Well No.	Anderson Unit 1H			

INSTRUCTIONS TO COAL OPERATORS OWNERS AND LESSEE

The well operator named on the obverse side of WW-4 (B) is about to abandon the well described in the enclosed materials and will commence the work of plugging and abandoning said well on the date the inspector is notified. Which date shall not be less then five days after the day on which this notice and application so mailed is received, or in due course should be received by the Department of Environmental Protection Office of Oil & Gas.

This notice and application is given to you in order that your respective representatives may be present at the plugging and filling of said well. You are further notified that whether you are represented or not the operator will proceed to plug and fill said well in the manner required by Section 24, Article 6, Chapter 22 of the Code and given in detail on obverse side of this application.

NOTE: If you wish this well to be plugged according to 22-6-24(d) then as per Regulation 35CSR4-13.9 you must complete and return to this office on form OB-16 "Request by Coal Operator, Owner, or Lessee for plugging" prior to the issuance of this plugging permit.

XX/ A TX/DOTS

	WAIVER
has examined this proposed plugging wo	/ owner/ lessee/ of the coal under this well location k order. The undersigned has no objection to the work proposed to be operator has complied with all applicable requirements of the Westerns.
Date:	
	Ву:
	Its

RECEIVED
Office of Oil and Gas

APR 26 2022

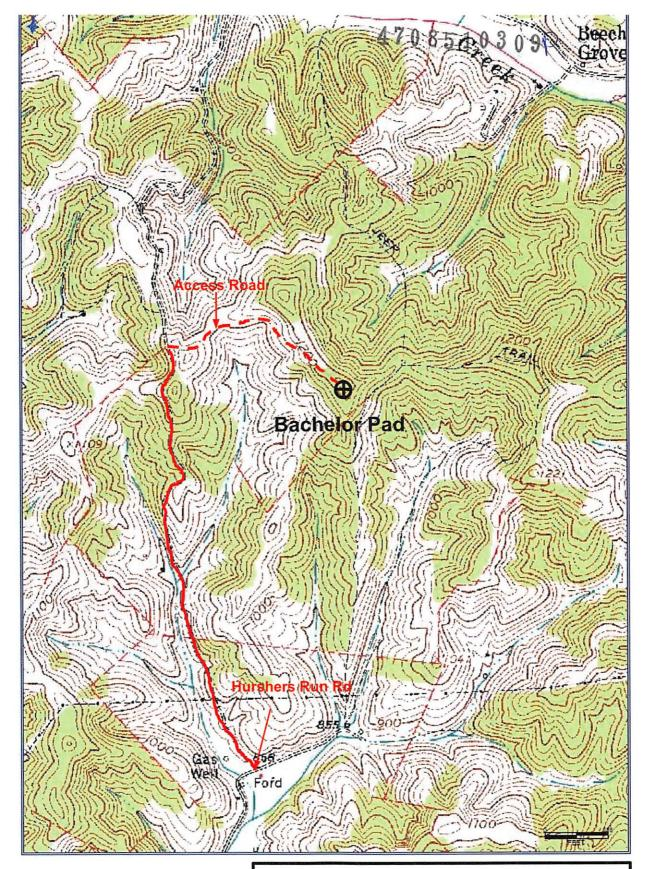
WV Department of Environmental Protection WW-9 (5/16)

API Number 47 - 0	085	_10309	
Operator's Well No.	_	Anderson Unit 1H	

STATE OF WEST VIRGINIA DEPARTMENT OF ENVIRONMENTAL PROTECTION OFFICE OF OIL AND GAS FLUIDS/ CUTTINGS DISPOSAL & RECLAMATION PLAN

Operator Name Antero Resources Corporation	OP Code 494507062
Watershed (HUC 10) North Fork Hughes River Quadrangle	Ellenboro & Pennsboro 7,5'
Do you anticipate using more than 5,000 bbls of water to complete the proposed we	ell work? Yes No 🗸
Will a pit be used? Yes No	
If so, please describe anticipated pit waste:	
Will a synthetic liner be used in the pit? Yes No If so	o, what ml.?
Proposed Disposal Method For Treated Pit Wastes:	
Land Application (if selected provide a completed form	
Underground Injection (UIC Permit Number *UIC Permit Reuse (at API Number Future permitted well locations when applic	
Off Site Disposal (Supply form WW-9 for disposal loca Other (Explain	ition) (Meadowfill Landfill Permit #SWF-1032-98)
Other (Explain_	Northwestern Landfill Permit #SWF-1025/WV0109410
Will closed loop system be used? If so, describe: Yes, fluids stored in tanks, cutting	s removed off site and taken to landfill.
Drilling medium anticipated for this well (vertical and horizontal)? Air, freshwater	r, oil based, etc.
-If oil based, what type? Synthetic, petroleum, etc	
-	_
Drill cuttings disposal method? Leave in pit, landfill, removed offsite, etc.	
-If left in pit and plan to solidify what medium will be used? (cement, lim	e, sawdust)
-Landfill or offsite name/permit number?	
Permittee shall provide written notice to the Office of Oil and Gas of any load of di West Virginia solid waste facility. The notice shall be provided within 24 hours of where it was properly disposed.	rill cuttings or associated waste rejected at any rejection and the permittee shall also disclose
I certify that I understand and agree to the terms and conditions of the GE on April 1, 2016, by the Office of Oil and Cas of the West Virginia Department of provisions of the permit are enforceable by law. Violations of any term or condition or regulation can lead to enforcement action. I certify under penalty of law that I have personally examined and am application form and all attachments thereto and that, based on my inquiry of those the information, I believe that the information is true, accurate, and complete. I submitting false information, including the possibility of fine or imprisonment. Company Official Signature Gretchen Kohler	of Environmental Protection. I understand that the mofthegeneral permit and/or other applicable law familiar with the information submitted on this individuals immediately responsible for obtaining
Company Official (Typed Name) Gretchen Kohler	APR 2 6 2022
Company Official Title Director of Environmental & Regulatory Compliance	711 1 2 0 2022
	WV Department of
Subscribed and sworn before me this 14 day of April	Environmental Protection
My commission expires 27 April 2024	Notary Public DIANE BLAIR NOTARY PUBLIC STATE OF COLORADO NOTARY ID 19994011871

	_ 04.00			
Proposed Revegetation Treatmen			ion pH	
Lime 2-3	_ Tons/acre or to correct to pl	6.5		
				
Fertilizer amount 500		bs/acre		
Mulch 2-3	Tons	/acre		
	Sec	ed Mixtures		
Temporary		Permanent		
Seed Type	lbs/acre	Seed Type	lbs/acre	
Annual Ryegrass	40	Crownvetch	10-15	
Field Bromegrass	40	Tall Fescue	30	
Please reference Table IV-3 on page 7 of the Weil #1 Plugging Plan		Please reference Table IV-4A or	Please reference Table IV-4A on page 7 of the Well #1 Plugging Plan	
Attach: Maps(s) of road, location, pit an provided). If water from the pit	will be land applied, provide w	e owner cation (unless engineered plans vater volume, include dimension		
Attach: Maps(s) of road, location, pit an	d proposed area for land applic will be land applied, provide w land application area.	cation (unless engineered plans		
Attach: Maps(s) of road, location, pit an provided). If water from the pit (L, W), and area in acres, of the Photocopied section of involved	d proposed area for land application will be land applied, provide which application area. 7.5' topographic sheet.	cation (unless engineered plans vater volume, include dimension		
Attach: Maps(s) of road, location, pit an provided). If water from the pit (L, W), and area in acres, of the Photocopied section of involved	d proposed area for land applic will be land applied, provide w land application area.	cation (unless engineered plans vater volume, include dimension		
Attach: Maps(s) of road, location, pit an provided). If water from the pit (L, W), and area in acres, of the Photocopied section of involved Plan Approved by:	d proposed area for land application will be land applied, provide which application area. 7.5' topographic sheet.	cation (unless engineered plans vater volume, include dimension		
Attach: Maps(s) of road, location, pit an provided). If water from the pit (L, W), and area in acres, of the Photocopied section of involved Plan Approved by:	d proposed area for land application will be land applied, provide which application area. 7.5' topographic sheet.	cation (unless engineered plans vater volume, include dimension		
Attach: Maps(s) of road, location, pit an provided). If water from the pit (L, W), and area in acres, of the Photocopied section of involved Plan Approved by:	d proposed area for land application will be land applied, provide which application area. 7.5' topographic sheet.	cation (unless engineered plans vater volume, include dimension		
Attach: Maps(s) of road, location, pit an provided). If water from the pit (L, W), and area in acres, of the Photocopied section of involved Plan Approved by:	d proposed area for land application will be land applied, provide which application area. 7.5' topographic sheet.	cation (unless engineered plans vater volume, include dimension		
Attach: Maps(s) of road, location, pit an provided). If water from the pit (L, W), and area in acres, of the Photocopied section of involved Plan Approved by:	d proposed area for land application will be land applied, provide which application area. 7.5' topographic sheet.	cation (unless engineered plans vater volume, include dimension		
Attach: Maps(s) of road, location, pit an provided). If water from the pit (L, W), and area in acres, of the Photocopied section of involved Plan Approved by:	d proposed area for land application will be land applied, provide which application area. 7.5' topographic sheet.	cation (unless engineered plans vater volume, include dimension		
Attach: Maps(s) of road, location, pit an provided). If water from the pit (L, W), and area in acres, of the Photocopied section of involved Plan Approved by:	d proposed area for land application will be land applied, provide which application area. 7.5' topographic sheet.	cation (unless engineered plans vater volume, include dimension		



Antero Resources Corporation

Appalachian Basin Bachelor Pad Ritchie County

Quadrangle: Ellenboro

Watershed: North Fork Hughes River

District: Clay



West Virginia Department of Environmental Protection Office of Oil and Gas

WELL LOC	CATION FORM: GPS	
_{API:} 47-085-10309	WELL NO.: A	nderson 1H
FARM NAME: Bachelor		
RESPONSIBLE PARTY NAME:	Antero Resources C	Corporation
COUNTY: Ritchie	_{DISTRICT:} Cla	У
QUADRANGLE: Ellenboro &	& Pennsboro	<u> </u>
SURFACE OWNER: Marion E	E. Bachelor, et al	
ROYALTY OWNER: Frankie Bachelor e et ux; Ann Anderso	et al; Donzil Leroy Baker; Donzil Leroy Baker on al; Michael L. Davis, Gina M. Fielding; Jam	et al; Donzil Leroy Baker nes E. Raines et al;
UTM GPS NORTHING: 43513	48.63 m	
UTM GPS EASTING: 498700.		ION: 1192.9 ft
The Responsible Party named above is preparing a new well location plat for above well. The Office of Oil and Gasthe following requirements: 1. Datum: NAD 1983, Zone:	a plugging permit or assigned A	API number on the es that do not meet
height above mean sea lev		
 Accuracy to Datum – 3.05 Data Collection Method: 	•	RECEIVED Office of Oil and Gas
Survey grade GPS X : Post Pro	cessed Differential	APR 2 6 2022
Real-Tir	ne Differential X	711 11 2 0 2022
Mapping Grade GPS X: Post 1		WV Department of Environmental Protection
Real-	Time Differential X	
	pography map showing the we data is correct to the best of my equired by law and the regulatio	knowledge and
May Sto	Permitting Manager	4/14/22
Signature	Title	Date



Stansberry, Wade A <wade.a.stansberry@wv.gov>

Plugging H6A Horizontal Well Work Permit (API: 47-085-10283 & 47-085-10309)

1 message

Stansberry, Wade A <wade.a.stansberry@wv.gov>

Thu, Jun 9, 2022 at 9:20 AM

To: Mallory Stanton <mstanton@anteroresources.com>, Diane Blair <dblair@anteroresources.com>, Dani DeVito <ddevito@shalepro.com>, Amy Morris <amorris@tug-hillop.com>, Stephen E McCoy <stephen.e.mccoy@wv.gov>, Douglas Newlon <douglas.c.newlon@wv.gov>

I have attached a copy of the newly issued well permit number. This will serve as your copy.

47-085-10427 - ANDERSON UNIT 3H 47-085-10309 - ANDERSON UNIT 1H

If you have any questions, then please contact us here at the Office of Oil and Gas.

Thank you,

Wade A. Stansberry

Environmental Resource Specialist 3

West Virginia Department of Environmental Protection

Office of Oil & Gas

601 57th St. SE

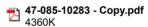
Charleston, WV 25304

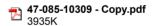
(304) 926-0499 ext. 41115

(304) 926-0452 fax

Wade.A.Stansberry@wv.gov

4 attachments







IR-8 Blank.pdf 237K