

west virginia department of environmental protection

Office of Oil and Gas 601 57th Street, S.E. Charleston, WV 25304 (304) 926-0450 fax: (304) 926-0452

Austin Caperton, Cabinet Secretary www.dep.wv.gov

Friday, June 29, 2018 WELL WORK PERMIT Horizontal 6A / New Drill

ANTERO RESOURCES CORPORATION 1615 WYNKOOP STREET

DENVER, CO 80202

Re: Permit approval for HAYES UNIT 2H

47-085-10366-00-00

This well work permit is evidence of permission granted to perform the specified well work at the location described on the attached pages and located on the attached plat, subject to the provisions of Chapter 22 of the West Virginia Code of 1931, as amended, and all rules and regulations promulgated thereunder, and to any additional specific conditions and provisions outlined in the pages attached hereto. Notification shall be given by the operator to the Oil and Gas Inspector at least 24 hours prior to the construction of roads, locations, and/or pits for any permitted work. In addition, the well operator shall notify the same inspector 24 hours before any actual well work is commenced and prior to running and cementing casing. Spills or emergency discharges must be promptly reported by the operator to 1-800-642-3074 and to the Oil and Gas Inspector.

Please be advised that form WR-35, Well Operators Report of Well Work is to be submitted to this office within 90 days of completion of permitted well work, as should form WR-34 Discharge Monitoring Report within 30 days of discharge of pits, if applicable. Failure to abide by all statutory and regulatory provisions governing all duties and operations hereunder may result in suspension or revocation of this permit and, in addition, may result in civil and/or criminal penalties being imposed upon the operators.

Per 35 CSR 4-5.2.g this permit will expire in two (2) years from the issue date unless permitted well work is commenced. If there are any questions, please feel free to contact me at (304) 926-0450.

James A. Martin

Chief

Operator's Well Number: HAYES UNIT 2H

Farm Name: DANIEL M. HAYMONG IV

U.S. WELL NUMBER: 47-085-10366-00-00

Horizontal 6A New Drill Date Issued: 6/29/2018

API Number:	
-------------	--

4708510366

PERMIT CONDITIONS

West Virginia Code § 22-6A-8(d) allows the Office of Oil and Gas to place specific conditions upon this permit. Permit conditions have the same effect as law. Failure to adhere to the specified permit conditions may result in enforcement action.

CONDITIONS

- 1. This proposed activity may require permit coverage from the United States Army Corps of Engineers (USACE). Through this permit, you are hereby being advised to consult with USACE regarding this proposed activity.
- 2. If the operator encounters an unanticipated void, or an anticipated void at an unanticipated depth, the operator shall notify the inspector within 24 hours. Modifications to the casing program may be necessary to comply with W. Va. Code § 22-6A-5a (12), which requires drilling to a minimum depth of thirty feet below the bottom of the void, and installing a minimum of twenty (20) feet of casing. Under no circumstance should the operator drill more than one hundred (100) feet below the bottom of the void or install less than twenty (20) feet of casing below the bottom of the void.
- 3. When compacting fills, each lift before compaction shall not be more than 12 inches in height, and the moisture content of the fill material shall be within limits as determined by the Standard Proctor Density test of the actual soils used in specific engineered fill, ASTM D698, Standard Test Method for Laboratory Compaction Characteristics of Soil Using Standard Effort, to achieve 95 % compaction of the optimum density. Each lift shall be tested for compaction, with a minimum of two tests per lift per acre of fill. All test results shall be maintained on site and available for review.
- 4. Operator shall install signage per § 22-6A-8g (6) (B) at all source water locations included in their approved water management plan within 24 hours of water management plan activation.
- 5. Oil and gas water supply wells will be registered with the Office of Oil and Gas and all such wells will be constructed and plugged in accordance with the standards of the Bureau for Public Health set forth in its Legislative rule entitled *Water Well Regulations*, 64 C.S.R. 19. Operator is to contact the Bureau of Public Health regarding permit requirements. In lieu of plugging, the operator may transfer the well to the surface owner upon agreement of the parties. All drinking water wells within fifteen hundred feet of the water supply well shall be flow tested by the operator upon request of the drinking well owner prior to operating the water supply well.
- 6. Pursuant to the requirements pertaining to the sampling of domestic water supply wells/springs the operator shall, no later than thirty (30) days after receipt of analytical data provide a written copy to the Chief and any of the users who may have requested such analyses.
- 7. 24 hours prior to the initiation of the completion process the operator shall notify the Chief or his designee.
- 8. During the completion process the operator shall monitor annular pressures and report any anomaly noticed to the chief or his designee immediately.
- 9. If any explosion or other accident causing loss of life or serious personal injury occurs in or about a well or well work on a well, the well operator or its contractor shall give notice, stating the particulars of the explosion or accident, to the oil and gas inspector and the Chief, within 24 hours of said accident.
- 10. During the casing and cementing process, in the event cement does not return to the surface, the oil and gas inspector shall be notified within 24 hours.

API Number:	
-------------	--

PERMIT CONDITIONS 4708510366

11. The operator shall provide to the Office of Oil and Gas the dates of each of the following within 30 days of their occurrence: completion of construction of the well pad, commencement of drilling, cessation of drilling, cessation of drilling, sending an email to DEPOOGNotify@wv.gov.

API NO. 47-085	-103	66
OPERATOR W	ELL NO.	Hayes Unit 2H
Well Dad Nar	na. Lettle P	ed

STATE OF WEST VIRGINIA DEPARTMENT OF ENVIRONMENTAL PROTECTION, OFFICE OF OIL AND GAS WELL WORK PERMIT APPLICATION

1) Well Operator: Antero Res	ources Corporal	494507062	085 - Ritchie Cl	Pennsboro	7.5'
		Operator ID	County D	istrict Quadrangle	,
2) Operator's Well Number <mark>: Ha</mark>	yes Unit 2H	Well P	ad Name: Lettie Pa	d	-
3) Farm Name/Surface Owner:	Daniel M. Haymond, I	II, et al Public Ro	oad Access: Stull Hi	II Rd.	
4) Elevation, current ground:	-974 El	evation, propose	d post-construction:	970'	
5) Well Type (a) Gas X Other	Oil	Un	derground Storage		
	llow X	Deep		m 1.	1 26
Hor 6) Existing Pad: Yes or No No	izontal X			Micho S-10	-18
7) Proposed Target Formation(s Marcellus Shale: 6800' TVD, A				ure(s):	
8) Proposed Total Vertical Dept					
9) Formation at Total Vertical D					
10) Proposed Total Measured D	epth: 20500' M	D			
11) Proposed Horizontal Leg Le	ngth: 11308'				,
12) Approximate Fresh Water S	trata Depths:	408'			
13) Method to Determine Fresh 14) Approximate Saltwater Dep	Water Depuis.	Offset well records. D	epths have been adjuste	ed according to surface a	elevations.
15) Approximate Coal Seam De	pths: 622'				
16) Approximate Depth to Possi	ble Void (coal mi	ne, karst, other):	None Anticipated		Office OF OIL
17) Does Proposed well location directly overlying or adjacent to	contain coal sear		No X		11 1 1 .
(a) If Ycs, provide Mine Info:	Name:			- TVIFC	V Departmental Proj
	Depth:				
	Seam:				
	Owner:				

OPERATOR WELL NO. Hayes Unit 2H
Well Pad Name: Lettle Pad

18)

CASING AND TUBING PROGRAM

TYPE	Size (in)	New or Used	Grade	Weight per ft. (lb/ft)	FOOTAGE: For Drilling (ft)	INTERVALS: Left in Well (ft)	CEMENT: Fill-up (Cu. Ft.)/CTS
Conductor	20"	New	H-40	94#	80'	80'	CTS, 77 Cu. Ft.
Fresh Water	13-3/8°	New	J-55	54.5#	460' *see #19	460' *see #19	CTS, 639 Cu. Ft.
Coal	9-5/8"	New	J-55	36#	2500'	2500'	CTS, 1018 Cu. Ft.
Intermediate							1
Production	5-1/2"	New	P-110	23#	20500'	20500'	5229 Cu. Ft
Tubing	2-3/8"	New	N-80	4.7#		7100'	
Liners							

ТУРЕ	Size (in)	Wellbore Diameter (in)	Wall Thickness (in)	Burst Pressure (psi)	Anticipated Max. Internal Pressure (psi)	Cement Type	Cement Yield (cu. ft./k)
Conductor	30" KK	24"	0.438"	1530	50	Class A	~1.18
Fresh Water	13-3/8"	17-1/2"	0.38"/0.33"	2730	1000	Class A	~1.18
Coal	9-5/8"	12-1/4"	0.352"	3520	1500	Class A	~1.18
Intermediate							
Production	5-1/2"	8-3/4" & 8-1/2"	0.451"	14,530	2500	Lead-H/POZ & Tall - H	H/POZ~1.44 & H~1.8
Tubing	2-3/8"	4.778"	0.19"	11,200			
Liners							

PACKERS

Kind:	N/A	Office FCENCE
Sizes:	N/A	MAY Y
Depths Set:	N/A	Environmental Frotection

Page 2 of 3

MLG 5.06/29/2018

API NO. 47- 065 OPERATOR WELL NO. Hayes Unit 2H Well Pad Name: Lettie Pad

19) Describe proposed well work, including the drilling and plugging back of any pilot hole:

Drill, perforate, fracture a new horizontal shallow well and complete Marcellus Shale. *Antero will be air drilling the fresh water string which makes it difficult to determine when fresh water is encountered. Therefore, we have built in a buffer for the casing setting depth which helps to ensure that all fresh water zones are covered.

20) Describe fracturing/stimulating methods in detail, including anticipated max pressure and max rate:

Antero plans to pump Slickwater into the Marcellus Shale formation in order to ready the well for production. The fluid will be comprised of approximately 99 percent water and sand, with less than 1 percent special-purpose additives as shown in the attached "List of Anticipated Additives Used for Fracturing or Stimulating Well."

Anticipated Max Pressure - 9300 lbs Anticipated Max Rate - 80 bpm

- 21) Total Area to be disturbed, including roads, stockpile area, pits, etc., (acres): 14.68 Acres
- 22) Area to be disturbed for well pad only, less access road (acres): 6.68 Acres

23) Describe centralizer placement for each casing string:

Conductor: no centralizers

Surface Casing: one centralizer 10' above the float shoe, one on the insert float collar and one every 4th joint spaced up the hole

Intermediate Casing: one centralizer above float joint, one centralizer 5' above float collar and one every 4th collar to surface. Production Casing: one centralizer at shoe joint and one every 3 joints to top of cement in intermediate casing.

24) Describe all cement additives associated with each cement type:

Conductor: no additives, Class A cement.

Surface: Class A cement with 2-3% calcium chloride and 1/4 lb of flake Intermediate: Class A cement with 1/4 lb of flake, 5 gallons of clay treat

Production: Lead cement- 50/50 Class H/Poz + 1.5% salt + 1% C-45 + 0.5% C-16a + 0.2% C-12 + 0.45% C-20 + 0.05% C-51 Production: Tail cement- Class H + 45 PPS Calcium Carbonate + 1.0% FL-160 + 0.2% ACGB-47 + 0.05% ACSA-51 + 0.2% ACR-20

25) Proposed borehole conditioning procedures:

Conductor: blowhole clean with air, run casing, 10 bbls fresh water.

Surface: blowhole clean with air, trip to conductor shoe, trip to bottom, blowhole clean with air, trip out, run casing, circulate pipe capacity, 40 bbls Conductor: blowhole clean with air, trip to conductor shoe, trip to bottom, blowhole clean with air, trip out, run casing, circulate pipe capacity of Department of the conductor shoe, trip to bottom, blowhole clean with air, trip out, run casing, circulate 40 bbis 500 of the conductor shoe, trip to bottom, blowhole clean with air, trip out, run casing, circulate 40 bbis 500 of the conductor shoe and 35 bble bentonite mud, pump 10 bbis fresh water.

water followed by 10 bbls fresh water and 25 bbls bentonite mud, pump 10 bbls fresh water. Production: circulate with 14 lb/gal NaCl mud, trip to middle of lateral, circulate, pump high viscosity sweep, trip to base of curve, pump high viscosity sweep, trip to top of curve, trip to bottom, circulate, pump high viscosity sweep, trip out, run casing, circulate 10 bbis fresh water, pump 48 bbis

barite pill, pump 10 bbls fresh water followed by 48 bbls mud flush and 10 bbls water.

*Note: Attach additional sheets as needed.

Office of Oil and Gas



4708510366

47085069620000

Hayes Unit 2H

47085079060000

47085072850000


RECEIVED Office of Oil and Gas

47085076560000R 2 3 2018

WV Department of Environmental Protection

47085080290000

06/29/2018



	,							
	Ì	1				Perforated Interval MD		
UWI (APINum)	Well Name	Well Number	Operator	Hist Oper	TD	(shallowest, deepest)	Perforated Formation(s)	Producible Formation(s) not perfid
47085069620000	HOSKINS WILSON ETAL	WK-173	BRAXTON OAG CORP	KEPCO INCORPORATED	5,988	4,593 - 5,874	Riley, Benson, Alexander	Warren, Gordon, Balltown
47085079060000	VALENTINE CLIFTON	. 1	ENERGY CORP OF AMER	EASTERN AMERICAN ENE	5,479	4,595 - 5,283	Riley, Benson, Alexander	Warren, Gordon, Balltown
47085072850000	TOOTHMAN MICHAEL A ET UX	WK-240	ALLIANCE PETR CORP	KEPCO INCORPORATED	5,999	4,526 - 5,870	Riley, Benson, Rhinestreet	Warren, Gordon, Balltown
47085076560000	THOMAS MARGARET A	2	CONSOL GAS COMPANY	TREK INCORPORATED	5,439	4,605 - 5,294	Riley, Benson, Alexander	Warren, Gordon, Balltown
47085080290000	DOTSON CLIFFORD FTAL	,	TRIAD HEINTER ILC	ADDALACINAN ENGY DEV	C 261	A 512 - 5 219	Eiler Beeren Alexander	Warran Gardon Baltown

RECEIVED
Office of Oil and Gas

APR 23 2018

API Number 47 - 085 - 103 66

Operator's Well No. Hayes Unit 2H

STATE OF WEST VIRGINIA DEPARTMENT OF ENVIRONMENTAL PROTECTION OFFICE OF OIL AND GAS

FLUIDS/ CUTTINGS DISPOSAL & RECLAMATION PLAN

Operator Name Antero Resources Corporation OP Code 494507062	
Watershed (HUC 10) North Fork Hughes River Quadrangle Pennsboro 7.5'	
Do you anticipate using more than 5,000 bbls of water to complete the proposed well work? Yes 1	No 🔲
Will a pit be used? Yes No V	
If so, please describe anticipated pit waste: No pit will be used at this also (Ording and Flowback Fluids will be stored in lanks. Cuttings will be to	inked and hauled off site.)
Will a synthetic liner be used in the pit? Yes No If so, what ml.? N/A	
Proposed Disposal Method For Treated Pit Wastes:	
Land Application	
 Underground Injection (UIC Permit Number *UIC Permit # will be provided on Form Will Reuse (at API Number Future permitted well locations when applicable. AP!# will be provided on Form 	
Reuse (at API Number_Future permitted well locations when applicable. AP!# will be provided on Form Off Site Disposal (Supply form WW-9 for disposal location) (Meadowfill Landfill Per Other (Explain Northwestern Landfill Per WV0109410	mit #SWF-1032-98)
Will closed loop system be used? If so, describe: Yes	ater, intermediate -
Drilling medium anticipated for this well (vertical and horizontal)? Air, freshwater, oil based, ctc.	duction - Water Based Muri
-If oil based, what type? Synthetic, petroleum, etc. N/A	
Additives to be used in drilling medium? Please See Attachment	
Drill cuttings disposal method? Leave in pit, landfill, removed offsite, etc. Stored in tanks, removed offsite and tal	en to landfill.
-If left in pit and plan to solidify what medium will be used? (cement, lime, sawdust) N/A	
-Landfill or offsite name/permit number?Meadowfill Landfill (Permit #SWF-1032-98), Northwestern Landfill (Permit # SW	VF-1025/WV0109410)
West Virginia solid waste facility. The notice shall be provided within 24 hours of rejection and the permittee	stall also disclose
Permittee shall provide written notice to the Office of Oil and Gas of any load of drill cuttings or associated we West Virginia solid waste facility. The notice shall be provided within 24 hours of rejection and the permittee swhere it was properly disposed. I certify that I understand and agree to the terms and conditions of the GENERAL WATER POLLU on August 1, 2005, by the Office of Oil and Gas of the West Virginia Department of Environmental Protection provisions of the permit are enforceable by law. Violations of any term or condition of the general permit a law or regulation can lead to enforcement action. I certify under penalty of law that I have personally examined and am familiar with the information form and all attachments thereto and that, based on my inquiry of those individuals immed obtaining the information, I believe that the information is true, accurate, and complete. I am aware that penalties for submitting false information, including the possibility of fine or imprisonment.	FION PERMIT issued I understand that the ind/or other applicable ion submitted on this liately responsible for there are significant
West Virginia solid waste facility. The notice shall be provided within 24 hours of rejection and the permittee where it was properly disposed. I certify that I understand and agree to the terms and conditions of the GENERAL WATER POLLU on August 1, 2005, by the Office of Oil and Gas of the West Virginia Department of Environmental Protection provisions of the permit are enforceable by law. Violations of any term or condition of the general permit a law or regulation can lead to enforcement action. I certify under penalty of law that I have personally examined and am familiar with the informat application form and all attachments thereto and that, based on my inquiry of those individuals immed obtaining the information, I believe that the information is true, accurate, and complete. I am aware the penalties for submitting false information, including the possibility of fine or imprisonment. Company Official Signature	TION PERMIT issued I understand that the ind/or other applicable ion submitted on this liately responsible for there are significant
West Virginia solid waste facility. The notice shall be provided within 24 hours of rejection and the permittee swhere it was properly disposed. I certify that I understand and agree to the terms and conditions of the GENERAL WATER POLLU on August 1, 2005, by the Office of Oil and Gas of the West Virginia Department of Environmental Protection provisions of the permit are enforceable by law. Violations of any term or condition of the general permit allaw or regulation can lead to enforcement action. I certify under penalty of law that I have personally examined and am familiar with the informal application form and all attachments thereto and that, based on my inquiry of those individuals immediately obtaining the information, I believe that the information is true, accurate, and complete. I am aware the penalties for submitting false information, including the possibility of fine or imprisonment. Company Official Signature Company Official Signature	TION PERMIT issued I understand that the ind/or other applicable ion submitted on this liately responsible for there are significant
West Virginia solid waste facility. The notice shall be provided within 24 hours of rejection and the permittee where it was properly disposed. I certify that I understand and agree to the terms and conditions of the GENERAL WATER POLLU on August 1, 2005, by the Office of Oil and Gas of the West Virginia Department of Environmental Protection provisions of the permit are enforceable by law. Violations of any term or condition of the general permit a law or regulation can lead to enforcement action. I certify under penalty of law that I have personally examined and am familiar with the informal application form and all attachments thereto and that, based on my inquiry of those individuals immed obtaining the information, I believe that the information is true, accurate, and complete. I am aware the penalties for submitting false information, including the possibility of fine or imprisonment. Company Official Signature	TION PERMIT issued I understand that the ind/or other applicable ion submitted on this liately responsible for there are significant
West Virginia solid waste facility. The notice shall be provided within 24 hours of rejection and the permittee where it was properly disposed. I certify that I understand and agree to the terms and conditions of the GENERAL WATER POLLU on August 1, 2005, by the Office of Oil and Gas of the West Virginia Department of Environmental Protection provisions of the permit are enforceable by law. Violations of any term or condition of the general permit a law or regulation can lead to enforcement action. I certify under penalty of law that I have personally examined and am familiar with the informat application form and all attachments thereto and that, based on my inquiry of those individuals immed obtaining the information, I believe that the information is true, accurate, and complete. I am aware the penalties for submitting false information, including the possibility of fine or imprisonment. Company Official Signature	TION PERMIT issued I understand that the ind/or other applicable ion submitted on this liately responsible for there are significant
West Virginia solid waste facility. The notice shall be provided within 24 hours of rejection and the permittee where it was properly disposed. I certify that I understand and agree to the terms and conditions of the GENERAL WATER POLLU on August 1, 2005, by the Office of Oil and Gas of the West Virginia Department of Environmental Protection provisions of the permit are enforceable by law. Violations of any term or condition of the general permit a law or regulation can lead to enforcement action. I certify under penalty of law that I have personally examined and am familiar with the informat application form and all attachments thereto and that, based on my inquiry of those individuals immed obtaining the information, I believe that the information is true, accurate, and complete. I am aware the penalties for submitting false information, including the possibility of fine or imprisonment. Company Official Signature	TION PERMIT issued I understand that the ind/or other applicable ion submitted on this liately responsible for there are significant
West Virginia solid waste facility. The notice shall be provided within 24 hours of rejection and the permittee where it was properly disposed. I certify that I understand and agree to the terms and conditions of the GENERAL WATER POLLU on August 1, 2005, by the Office of Oil and Gas of the West Virginia Department of Environmental Protection provisions of the permit are enforceable by law. Violations of any term or condition of the general permit a law or regulation can lead to enforcement action. I certify under penalty of law that I have personally examined and am familiar with the informat application form and all attachments thereto and that, based on my inquiry of those individuals immed obtaining the information, I believe that the information is true, accurate, and complete. I am aware the penalties for submitting false information, including the possibility of fine or imprisonment. Company Official Signature	FION PERMIT issued I understand that the ind/or other applicable ion submitted on this liately responsible for there are significant



	rporation	Operator's W	ell No. Hayes Unit 2H
Proposed Revegetation Treatme		Acres Prevegetation pE	[
Lime 2-4	Tons/acre or to correct to p	₆ 6.5	
Fertilizer type Hay or s	straw or Wood Fiber (will be use	d where needed)	
Fertilizer amount 500		lbs/acre	
Mulch 2-3		s/acre	
	4 acres) + Access Road "B" (0.05 acres) +	Staging Area (1.14 acres) + Well Pad (6.86 acres) + We	ater Containment Pad (1.47 acres) +
	Se	eed Mixtures	
Тетр	porary	Perma	nent
Seed Type	lbs/acre	Seed Type	lbs/acre
Annual Ryegrass	40	Crownvetch	10-15
Field Bromegrass	40	Tall Fescue	30
See attached table for additional seed	d type (Lettle Design Page 22)	See attached table for additional seed	type (Lettie Design Page 22)
*or type of grass seed requ	ested by surface owner	*or type of grass seed reque	sted by surface owner
04 '	17.5' topographic sheet.	n	
Plan Approved by: Mic	17.5' topographic sheet.	n	
Plan Approved by: Mic	17.5' topographic sheet.	n	
Plan Approved by: Mic	17.5' topographic sheet.	n	
Plan Approved by: Mic	17.5' topographic sheet.	n	
Plan Approved by: Mic	17.5' topographic sheet.		
Plan Approved by: Mic	17.5' topographic sheet.		
Plan Approved by: Mic	17.5' topographic sheet.		
Plan Approved by: Mic	17.5' topographic sheet.		0
Photocopied section of involved Plan Approved by:	had Soff	Date: 5 - 100 - 1	0 1 8 MA
Plan Approved by: Mic	had Soff	Date: 5 - 10 - 1	Mr. Environme

Form WW-9 Additives Attachment

SURFACE INTERVAL

- 1. Fresh Water
- 2. Soap -Foamer AC
- 3. Air

INTERMEDIATE INTERVAL

STIFF FOAM RECIPE:

- 1) 1 ppb Soda Ash / Sodium Carbonate-Alkalinity Control Agent
- 2) 1 ppb Conqor 404 (11.76 ppg) / Corrosion Inhibitor
- 3) 4 ppb KLA-Gard (9.17 ppg) / Amine Acid Complex-Shale Stabilizer
- 4) 1ppb Mil Pac R / Sodium Carboxymethylcellulose-Filtration Control Agent
- 5) 12 ppb KCL / Potassium Chloride-inorganic Salt
- 6) Fresh Water 80 bbls
- 7) Air

PRODUCTION INTERVAL

- Alpha 1655
 - Salt Inhibitor
- 2. Mil-Carb
 - Calcium Carbonate
- Cottonseed Hulls
 - Cellulose-Cottonseed Pellets LCM
- 4. Mil-Seal
 - Vegetable, Cotton & Cellulose-Based Fiber Blend LCM
- Clay-Trol
 - Amine Acid Complex Shale Stabilizer
- 6. Xan-Plex
 - Viscosifier For Water Based Muds
- Mil-Pac (All Grades)
 - Sodium Carboxymethylcellulose Filtration Control Agent
- 8. New Drill
 - Anionic Polyacrylamide Copolymer Emulsion Shale Stabilizer
- 9. Caustic Soda
 - Sodium Hydroxide Alkalinity Control
- 10. Mil-Lime
 - Calcium Hydroxide Lime
- 11. LD-9
- Polyether Polyol Drilling Fluid Defoamer
- 12, Mil Mica
 - Hydro-Biotite Mica LCM

13. Escaid 110

Drilling Fluild Solvent - Aliphatic Hydrocarbon

14. Ligco

Highly Oxidized Leonardite - Filteration Control Agent

15. Super Sweep

Polypropylene - Hole Cleaning Agent

16. Sulfatrol K

Drilling Fluid Additive - Sulfonated Asphalt Residuum

17. Sodium Chloride, Anhydrous

Inorganic Salt

18. D-D

Drilling Detergent – Surfactant

19. Terra-Rate

Organic Surfactant Blend

20. W.O. Defoam

Alcohol-Based Defoamer

21. Perma-Lose HT

Fluid Loss Reducer For Water-Based Muds

22. Xan-Plex D

Polysaccharide Polymer - Drilling Fluid Viscosifier

23. Walnut Shells

Ground Cellulosic Material - Ground Walnut Shells - LCM

24. Mil-Graphite

Natural Graphite - LCM

25. Mil Bar

Barite - Weighting Agent

26. X-Cide 102

Biocide

27. Soda Ash

Sodium Carbonate - Alkalinity Control Agent

28. Clay Trol

Amine Acid complex - Shale Stabilizer

29. Sulfatrol

Sulfonated Asphalt – Shale Control Additive

30. Xanvis

Viscosifier For Water-Based Muds

31. Milstarch

Starch - Fluid Loss Reducer For Water Based Muds

32. Mil-Lube

Drilling Fluid Lubricant

Michael Doff 5-10-18



911 Address 262 Stull Hill Rd. Pennsboro, WV 26415

Well Site Safety Plan Antero Resources

Well Name: Leeroy Unit 1H-3H, Master Unit 1H-3H,

Christopher Unit 1H-3H, Hayes Unit 1H & 2H

Pad Location: Lettie PAD

Ritchie County/Clay District

GPS Coordinates:

Entrance - Lat 39°21′55.10″/Long -80°54′44.30″ (NAD83)

Pad Center - Lat 39°21′53.77″/Long -80°54′37.26″ (NAD83)

Driving Directions:

From the intersection of I79 and HWY 50: Travel west on US-50 for 28.7 miles. Turn right onto WV-18 N for 0.6 miles. Turn left onto Davis St/Old U.S. 50W for 0.4 miles. Turn right onto WV-18N/Sistersville Pike for 12.2 miles. Turn left onto WV-74 S for 3.7 miles. Turn right onto Stull Hill Rd for 0.3 miles. The access road will be on the Right.

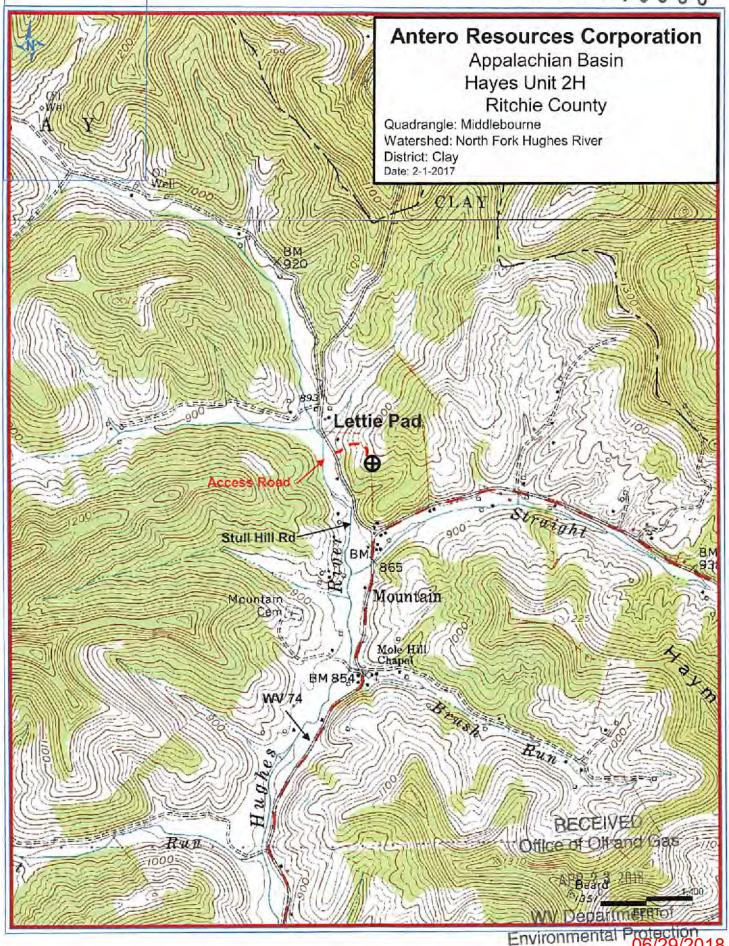
Alternate Route:

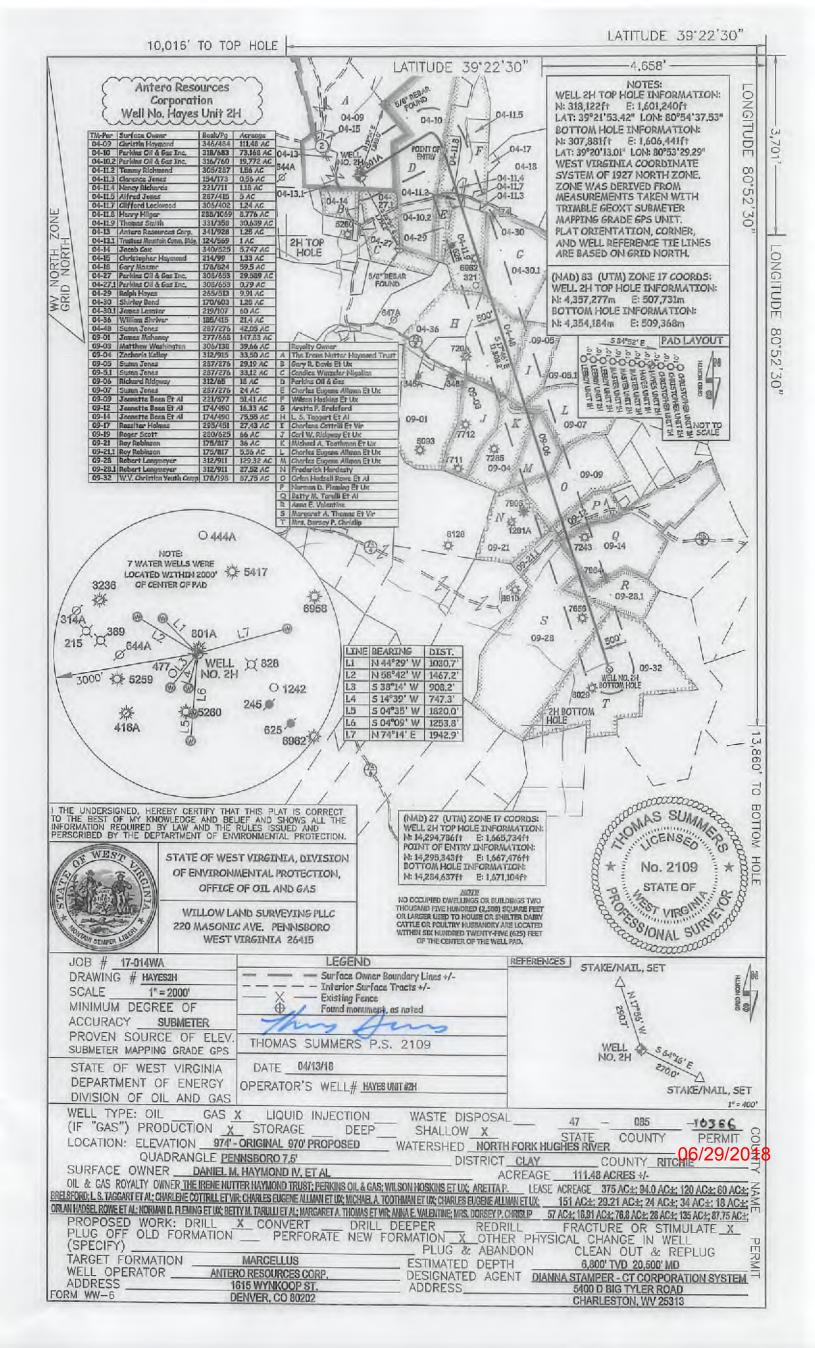
From the town of Pennsboro WV: Head north on WV-74 for 7.3 miles. Turn left onto Stull Hill Rd and continue for 0.3 miles. The access road will be on the Right.

EMERGENCY (24 HOUR) CONTACT 1-800-878-1373

invironmental protection

SSP Paga





Operator's Well Number

Hayes Unit 2H

INFORMATION SUPPLIED UNDER WEST VIRGINIA CODE

Chapter 22, Article 6A, Section 5(a)(5)

IN LIEU OF FILING LEASE(S) AND OTHER CONTINUING CONTRACT(S)

Under the oath required to make the verification on page 1 of this Notice and Application, I depose and say that I am the person who signed the Notice and Application for the Applicant, and that –

- (1) the tract of land is the same tract described in this Application, partly or wholly depicted in the accompanying plat, and described in the Construction and Reclamation Plan;
- (2) the parties and recordation data (if recorded) for lease(s) or other continuing contract(s) by which the Applicant claims the right to extract, produce or market the oil or gas are as follows:

	Grantor, lessor, etc.	Grantee, lessee, etc.	Royalty	Book/Page
۶	Irene Nutter Haymond Trust Lease			
	Irene Nutter Haymond Trust	DC Petroleum, Inc.	1/8+	0257/0085
	DC Petroleum, Inc.	Antero Resources Appalachian Corporation	Assignment	0257/0763
	Antero Resources Appalachian Corporation	Antero Resources Corporation	Name Change	Exhibit 1
2	Perkins Oil and Gas Co. Lease			
	Perkins Oil and Gas Co	Antero Resources Corporation	1/8+	0311/0923
•	Wilson Hoskins et ux Lease			
	Wilson Hoskins et ux	Chase Petroleum Inc	1/8	0162/0267
	Chase Petroleum Inc	KEPCO Inc	Assignment	0164/0198
	KEPCO Inc	J. Makowski Associates Inc	Assignment	0176/0092
	J. Makowski Associates Inc	J&J Enterprises	Assignment	0178/0666
	J&J Enterprises	Eastern American Energy Corporation	Merger	0231/0732
	Eastern American Energy Corporation	Energy Corporation of America	Merger	0306/0836
	Energy Corporation of America	Antero Resources Appalachian Corporation	Assignment	0257/0377
	Antero Resources Appalachian Corporation	Antero Resources Corporation	Name Change	Exhibit 1
ľ	Aretta P. Breisford Lease			
	Aretta P. Brelsford	Harvey K. Haymond	1/8	0205/0397
	Harvery K. Haymond	The Coastal Corporation	Assignment	0205/0547
	The Coastal Corporation	Pardee Gas Company	Merge	004/0801
	Pardee Gas Company	Pardee Exploration Company	Assignment	0217/0610
	Pardee Exploration Company	Pardee Resources Group, Inc	Merge	0005/0830
	Pardee Resources Group, Inc	Pardee Minerals LLC	Merge	006/0726
	Pardee Minerals LLC	Antero Resources Appalachian Corporation	Assignment	0256/0314
	Antero Resources Appalachian Corporation	Antero Resources Corporation	Name Change	RECEIVED Exhibit 1
			Offic	ce of Oil and Gas
`	L.S. Taggart et al Lease	Alton Skinner	1/8	0131/0508
	L.S. Taggart et al	Chase Petroleum Inc	Assignment	APR 2 3 2018 0142/0171
	Alton Skinner		Partial Assignment	0254/0133
	Chase Petroleum, Inc	Antero Resources Appalachian Corporation		· · · · · · · · · · · · · · · · · · ·
	Antero Resources Appalachian Corporation	Antero Resources Corporation		/ Department of hibit 1
	Charlene Cottrell Et Vir		Enviro	onmental Protection
	Charlene Cottrell Et Vir	Antero Resources Appalachian Corporation	1/8+	0259/0531
	Antero Resources Appalachian Corporation	Antero Resources Corporation	Name Change	Exhibit 1
V	Charles Eugene Allman Et Ux Lease			
	Charles Eugene Allman Et Ux	Antero Resources Appalachian Corporation	1/8+	0263/0575
	Antero Resources Appalachian Corporation	Antero Resources Corporation	Name Change	Exhibit 1

^{*}Partial Assignments to Antero Resources Corporation include 100% rights to extract, produce and market the oil and gas from the Marcellus and any other formations completed with this well.

06/29/2018

INFORMATION SUPPLIED UNDER WEST VIRGINIA CODE Chapter 22, Article 6A, Section 5(a)(5) IN LIEU OF FILING LEASE(S) AND OTHER CONTINUING CONTRACT(S)

Under the oath required to make the verification on page 1 of this Notice and Application, I depose and say that I am the person who signed the Notice and Application for the Applicant, and that –

- (1) the tract of land is the same tract described in this Application, partly or wholly depicted in the accompanying plat, and described in the Construction and Reclamation Plan;
- (2) the parties and recordation data (if recorded) for lease(s) or other continuing contract(s) by which the Applicant claims the right to extract, produce or market the oil or gas are as follows:

	Grantor, lessor, etc.	Grantee, lessee, etc.	Royalty	Book/Page
← Micha	eel A. Tooth <u>man et ux Lease</u>			
Micha	el A Toothman et ux	KEPCO, Inc	1/8	0174/0068
KEPCO	D, Inc	Eastern Pennsylvania Exploration	Assignment	0181/0626
Easte	rn Pennsylvania Exploration Company	Eastern American Energy Corporation	Name Change	0218/0187
Easte	rn American Energy Corporation	Seneca-Upshur Petroleum Inc	Assignment	0243/0839
Senec	a-Upshur Petroleum Inc	Seneca-Upshur Petroleum LLC	Name Change	0311/0863
Senec	a-Upshur Petroleum LLC	Antero Resources Appalachian Corporation	Assignment	0258/0978
Anter	o Resources Appalachian Corporation	Antero Resources Corporation	Name Change	Exhibit 1
् ^र Charle	es Eugene Allman Et Ux Lease			
Charle	es Eugene Allman Et Ux	Antero Resources Appalachian Corporation	1/8+	0263/0573
	o Resources Appalachian Corporation	Antero Resources Corporation	Name Change	Exhibit 1
0 Orlan	Hadsell Rowe Et Al Lease			
Orlan	Hadsell Rowe Et Al	J&J Enterprises	1/8	0194/0373
J&J Er	nterprises	Equitable Resources Energy Company	Assignment	0208/0032
Equita	able Resources Energy Company	Enervest East Limited Partnership	Assignment	0222/0273
Enerv	est East Limited Partnership	The Houston Exploration Company	Assignment	0234/0890
The H	ouston Exploration Company	Seneca-Upshur Petroleum Inc	Assignment	0236/0650
Senec	a-Upshur Petroleum Inc	Seneca-Upshur Petroleum LLC	Name Change	0311/0863
Senec	a-Upshur Petroleum LLC	Antero Resources Appalachian Corporation	Assignment	0258/0978
Anter	o Resources Appalachian Corporation	Antero Resources Corporation	Name Change	Exhibit 1
Norm	an D. Fleming Et Ux Lease			
Norm	an D. Fleming Et Ux	Antero Resources Corporation	1/8+	0278/0102
ි <u>Betty</u>	M. Tarulli et al Lease			0450/0520
Betty	M. Tarulli et al	J&J Enterprises	1/8	0168/0629
	nterprises	Eastern Pennsylvania Exploration Company	Assignment	0179/0609
Easte	rn Pennsylvania Exploration Company	Eastern American Energy Corporation	Assignment	0218/0187
Easte	rn American Energy Corporation	Energy Corporation of America	Assignment	0306/0836
_	y Corporation of America	Antero Resources Appalachian Corporation	Assign	0257/0377
Ante	ro Resources Appalachian Corporation	Antero Resources Corporation	Office of Oil and Gas	Exhibit 1

APR 23 2018

^{*}Partial Assignments to Antero Resources Corporation include 100% rights to extract, produce and market the oil and gas from the Marcellus and any other formations completed with this well.

INFORMATION SUPPLIED UNDER WEST VIRGINIA CODE Chapter 22, Article 6A, Section 5(a)(5) IN LIEU OF FILING LEASE(S) AND OTHER CONTINUING CONTRACT(S)

Under the oath required to make the verification on page 1 of this Notice and Application, I depose and say that I am the person who signed the Notice and Application for the Applicant, and that –

- (1) the tract of land is the same tract described in this Application, partly or wholly depicted in the accompanying plat, and described in the Construction and Reclamation Plan;
- (2) the parties and recordation data (if recorded) for lease(s) or other continuing contract(s) by which the Applicant claims the right to extract, produce or market the oil or gas are as follows:

Grantor, lessor, etc.	Grantee, lessee, etc.	Royalty	Book/Page
S Margaret A. Thomas Et Vir Lease			
Margaret A. Thomas Et Vir	T.D. Armstrong	1/8	0030/0098
T.D. Armstrong	D.J. Sterling	Assignment	0033/0382
D.J.Sterling	The Philadelphia Company of West Virginia	Assignment	0033/0383
The Philadelphia Company of West Virginia	Pittsburg and West Virginia Gas Company	Assignment	0055/0362
Pittsburg and West Virginia Gas Company	Equitable Gas Company	Assignment	0126/0515
Equitable Gas Company	Carl. D. Perkins et ux	Assignment	0222/0433
Carl. D. Perkins et ux	Perkins Oil & Gas Company	Assignment	0264/0781
Perkins Oil & Gas company	Antero Resources Corporation	Assignment	0264/1045
¿ Anna E. Valentine Lease			
Anna E. Valentine	Eastern American Energy Corporation	1/8	0204/0309
Eastern American Energy Corporation	Appalachian Energy Reserves Inc	Assignment	0207/0556
Appalachian Energy Reserves Inc	Appalachian Energy Development	Assignment	0229/0100
Appalachian Energy Development	Triad Energy Corporation of WV	Assignment	0229/0108
Triad Energy Corporation of WV	Triad Energy Corporation	Name Change	0007/0624
Triad Energy Corporation	Triad Hunter LLC	Assignment	0250/0196
Triad Hunter LLC	Antero Resources Corporation	Assignment	0270/0270

RECEIVED
Office of Oil and Gas

APR & 3 2018

INFORMATION SUPPLIED UNDER WEST VIRGINIA CODE 7 0 8 5 1 0 3 6 6 IN LIEU OF FILING LEASE(S) AND OTHER CONTINUING CONTRACT(S)

Under the oath required to make the verification on page 1 of this Notice and Application, I depose and say that I am the person who signed the Notice and Application for the Applicant, and that –

- the tract of land is the same tract described in this Application, partly or wholly depicted in the accompanying plat, and described in the Construction and Reclamation Plan;
- (2) the parties and recordation data (if recorded) for lease(s) or other continuing contract(s) by which the Applicant claims the right to extract, produce or market the oil or gas are as follows:

Lease Name or Number	Grantor, Lessor, etc.	Grantee, Lessee, etc.	Royalty	Book/Page
Mrs. Dorsey P. Chrislip Lease				
CONTRACTOR CONTRACTOR	Mrs. Dorsey P. Chrislip Lease	Appalachian Energy Reserves, Inc.	1/8	0210/0063
	Appalachian Energy Reserves, Inc.	Appalachian Energy Development	Assignment	0229/0100
	Appalachian Energy Development	Triad Energy Corporation of WV	Assignment	0229/0108
	Triad Energy Corporation of WV	Triad Energy Corporation	Name Change	0007/0624
	Triad Energy Corporation	Triad Hunter LLC	Assignment	0250/0196
	Triad Hunter LLC	Antero Resources Corporation	Assignment	0270/0270
	Triad Hunter LLC	Antero Resources Corporation	Assignment	0.

^{*}Partial Assignments to Antero Resources Corporation include 100% rights to extract, produce and market the oil and gas from the Marcellus and any other formations completed with this well.

Acknowledgement of Possible Permitting/Approval In Addition to the Office of Oil and Gas

The permit applicant for the proposed well work addressed in this application hereby acknowledges the possibility of the need for permits and/or approvals from local, state, or federal entities in addition to the DEP, Office of Oil and Gas, including but not limited to the following:

- WV Division of Water and Waste Management
- WV Division of Natural Resources WV Division of Highways
- U.S. Army Corps of Engineers
- U.S. Fish and Wildlife Service
- County Floodplain Coordinator

RECEIVED Office of Oil and Gas

APR 2 3 2018

WV Department of

The applicant further acknowledges that any Office of Oil and Gas permit in no way overries, replaces tection nullifies the need for other permits/approvals that may be necessary and further affirms that all needed permits/approvals should be acquired from the appropriate authority before the affected activity is initiated.

Antero Resources Corporation	
Kevin Kilstrom	
Senior VP of Production	

ORM WW-6A1 EXHIBIT 1

4708510366

FILED

JUN 1 0 2013

Natalio E. Tennant. Scoretary of State 1900 Kanawha Bivd B Bldg 1, Suite 157-K Charleston, WV 25305

FILE ONE ORIGINAL (Two if you want a filed stamped copy returned to you) FEE: \$25.00



Penney Barker, Manager IN THE OFFICE OF Corporations Division CRETARY OF STATE Tel: (304)558-8000

Website: www.wysos.com
B-mail: business@wysos.com

Office Hours: Monday - Friday 8:30 a.m. - 5:00 p.m. BT

APPLICATION FOR AMENDED CERTIFICATE OF AUTHORITY.

**** In accordance with the providens of the West Virginia Code, the undersigned corporation hereby ****
applies for an Amended Certificate of Authority and submits the following statement:

1.	Name under which the corporation was authorized to transact business in WV:	Antero Resources Appalachian Corporation		
2.	Date Certificate of Authority was issued in West Virginia:	6/25/2008		
3.	Corporate name has been changed to: (Attach one <u>Certified Copy of Name Change</u> as filed in home State of incorporation.)	Antero Resources Corporation		
4.	Name the corporation elects to use in WV: (due to home state name not being available)	Antero Resources Corporation		er.
5.	Other amendments: (attach additional pages if necessary)			
	1			
6.	Name and phone number of contact person. (the filing, listing a contact person and phone num document.)	This is optional, however, if there is a problem with abor may avoid having to return or reject the	- 9	
	Alvyn A. Schopp	(303) 357-7310		
	Contact Name	Phone Number		**
7.	Signature information (See below *Innortant)	Legal Notice Regarding Signature):		
	Print Name of Signer: Aleyn A. Schopp	Title/Capacity; Authorized Person	3	
	Signature: 42Hockspb	Date: June 10, 2013		• •
o th	pertant Level Notice Repartitus Stanuture: Per West Virgi person who signs a document he or she knows is false in an e secretary of state for filing is guilty of a misdomessor and, rand dollars or conflued in the county or regional jall not me	re than one year, or both.	and	ias
		APR 2	\$ 2018	
ंगम)	CF-1 Issued by the Office	o of the Secretary of Siete - Revised 4/13		

W74011 - 04/L6/2011 Webin Kkmyr Online



April 19th, 2018

Antero Resources 1615 Wynkoop Street Denver, CO 80202 Office 303.357.7310 Fax 303.357.7315

West Virginia Department of Environmental Protection Chief, Office of Oil and Gas Attn: Mr. James Martin 601 57th Street SE Charleston, WV 25304

RE: Hayes Unit 2H

Quadrangle: Pennsboro 7.5'

Ritchie County/Clay District, West Virginia

Mr. Martin:

Antero Resources Corporation (Antero) is submitting the following application for a new well work permit for the Hayes Unit 2H horizontal shallow well. As an authorized representative, I certify that Antero has the right to extract, produce or market the oil or gas for all leases through which the Hayes Unit 2H horizontal lateral will drill through including any and all roads crossed under as identified on the attached survey plat.

Sincerely,

Thomas Kuhn Senior Landman

RECEIVED
Office of Oil and Gas

APR 2 3 2018

STATE OF WEST VIRGINIA DEPARTMENT OF ENVIRONMENTAL PROTECTION, OFFICE OF 911 AND GAS NOTICE CERTIFICATION 1036

	ce Certification: 04/18/2018	AP	I No. 47	- 085 -	
		Ope	erator's	Well No. Haye	s Unit 2H
		We	ell Pad N	ame: Lettie Pa	ad
Notice has l					I
Pursuant to the	ne provisions in West Virginia Code	§ 22-6A, the Operator has provided	d the req	uired parties w	with the Notice Forms listed
	tract of land as follows:				
State:	West Virginia		sting:	507731m	
County: District:	Ritchie		rthing:	4357277m	
Quadrangle:	Clay Pennsboro 7.5'	Public Road Access: Generally used farm		Stull Hill Rd. Daniel M. Haymo	ad IV at all
Watershed:	North Fork Hughes River	Generally used farm	name:	Daniel W. Hayrio	nd, iv, et al
it has provide information real of giving the requirements Virginia Code	the secretary, shall be verified and a ed the owners of the surface described in the surface described in the surface owner notice of entry to sof subsection (b), section sixteen a e § 22-6A-11(b), the applicant shall have been completed by the applica	bed in subdivisions (1), (2) and (ection sixteen of this article; (ii) the urvey pursuant to subsection (a), a of this article were waived in writtender proof of and certify to the so	(4), subset at the requestion to ting by t	ection (b), sec juirement was en of this artic he surface ow	ction ten of this article, the deemed satisfied as a resul- cle six-a; or (iii) the notice wher; and Pursuant to Wes
that the Ope	West Virginia Code § 22-6A, the O rator has properly served the require		Notice Ce	rimeation	OOG OFFICE USE
	ECK ALL THAT APPLY	NOTICE NOT DECLUBED	BECAL	ISE NO	ONLY
	TICE OF SEISMIC ACTIVITY OF	■ NOTICE NOT REQUIRED SEISMIC ACTIVITY WAS CO			
☐ 1. NO		SEISMIC ACTIVITY WAS CO	ONDUC1	ED	ONLY RECEIVED/
☐ 1. NO	TICE OF SEISMIC ACTIVITY OF	SEISMIC ACTIVITY WAS CO	ONDUCT WAS CO BECAU	TED ONDUCTED USE	ONLY RECEIVED/ NOT REQUIRED
☐ 1. NO	TICE OF SEISMIC ACTIVITY OF	SEISMIC ACTIVITY WAS CO VEY or NO PLAT SURVEY IN NOTICE NOT REQUIRED NOTICE OF ENTRY FOR PLA	ONDUCT WAS CO BECAU AT SURV	ONDUCTED USE TEY	ONLY RECEIVED/ NOT REQUIRED RECEIVED RECEIVED/
☐ 1. NO [*] ☐ 2. NO [*] ☐ 3. NO [*] ☐	TICE OF SEISMIC ACTIVITY OF	SEISMIC ACTIVITY WAS COVEY OF IND PLAT SURVEY OF NOTICE NOT REQUIRED NOTICE OF ENTRY FOR PLAWAS CONDUCTED OF WRITTEN WAIVER BY	ONDUCT WAS CO BECAU AT SURV	ONDUCTED USE TEY	ONLY RECEIVED/ NOT REQUIRED RECEIVED RECEIVED/
☐ 1. NO' ☐ 2. NO' ■ 3. NO' ■ 4. NO	TICE OF SEISMIC ACTIVITY OF	SEISMIC ACTIVITY WAS COVEY OF IND PLAT SURVEY OF NOTICE NOT REQUIRED NOTICE OF ENTRY FOR PLAWAS CONDUCTED OF WRITTEN WAIVER BY	ONDUCT WAS CO BECAU AT SURV	ONDUCTED USE TEY	ONLY RECEIVED/ NOT REQUIRED RECEIVED/ NOT REQUIRED

Required Attachments:

The Operator shall attach to this Notice Certification Form all Notice Forms and Certification of the Latest have been provided to the required parties and/or any associated written waivers. For the Public Notice, the operator shall attach a copy of the Class II Legal Advertisement with publication date verification or the associated Affidavit of Publication. The attached Notice Forms and Certifications of Notice shall serve as proof that the required parties have been noticed as required under West Virginia Code § 22-6A. Pursuant to West Virginia Code § 22-6A-11(b), the Certification of Notice to the person may be made by affidavit of personal service, WV Department of the return receipt card or other postal receipt for certified mailing. Environmental Protection

Certification of Notice is hereby given:

4708510366 22-THEREFORE, I Kevin Kilstrom 6A. I certify that as required under West Virginia Code § 22-6A, I have served the attached copies of the Notice Forms, identified above, to the required parties through personal service, by registered mail or by any method of delivery that requires a receipt or signature confirmation. I certify under penalty of law that I have personally examined and am familiar with the information submitted in this Notice Certification and all attachments, and that based on my inquiry of those individuals immediately responsible for obtaining the information, I believe that the information is true, accurate and complete. I am aware that there are significant penalties for submitting false information, including the possibility of fine and imprisonment.

Well Operator: Antero Resources Corporation Address: 1615 Wynkoop Street By: Kevin Kilstrom Denver, CO 80202 Its: Facsimile: Senior VP of Production 303-357-7315 Email: Telephone: 303-357-7310 mstanton@anteroresources.com

NOTARY SEAL KARIN COX NOTARY PUBLIC STATE OF COLORADO NOTARY ID 20184014160 MY COMMISSION EXPIRES MARCH 29, 2022 Subscribed and sworn before me this \ \ \ day of \ \frac{1}{100}\(\) Notary Public

My Commission Expires_Mar

Oil and Gas Privacy Notice:

The Office of Oil and Gas processes your personal information, such as name, address and telephone number, as part of our regulatory duties. Your personal information may be disclosed to other State agencies or third parties in the normal course of business or as needed to comply with statutory or regulatory requirements, including Freedom of Information Act requests. Our office will appropriately secure your personal information. If you have any questions about our use or your personal information, please contact DEP's Chief Privacy Officer at depprivacyofficer@wv.gov.

> RECEIVED Office of Oil and Gas

> > APR 2 3 2018

API NO. 47- 085 OPERATOR WELL NO. Hayes Unit 2H
Well Pad Name: Lettle Pad

STATE OF WEST VIRGINIA DEPARTMENT OF ENVIRONMENTAL PROTECTION, OFFICE OF OIL AND GAS NOTICE OF APPLICATION

Notice Time Requirement: notice shall be provided no later than the filing date of permit application.

	/7 N O & 4 N 7 C C
Date of Notice: 04/19/2018 Date Permit Application Filed: 04/19/2018	47 0 8 5 1 0 3 6 6
PERMIT FOR ANY WELL WORK CONSTRUCTION OF	PPROVAL FOR THE F AN IMPOUNDMENT OR PIT
Delivery method pursuant to West Virginia Code § 22-6A-	10(b)
	THOD OF DELIVERY THAT REQUIRES A SEIPT OR SIGNATURE CONFIRMATION
registered mail or by any method of delivery that requires a receip sediment control plan required by section seven of this article, and the surface of the tract on which the well is or is proposed to be lot oil and gas leasehold being developed by the proposed well work, described in the erosion and sediment control plan submitted purs operator or lessee, in the event the tract of land on which the well more coal seams; (4) The owners of record of the surface tract or well work, if the surface tract is to be used for the placement, con impoundment or pit as described in section nine of this article; (5) have a water well, spring or water supply source located within or provide water for consumption by humans or domestic animals; a proposed well work activity is to take place. (c)(1) If more than the subsection (b) of this section hold interests in the lands, the application of the sheriff required to be maintained pursuant to section provision of this article to the contrary, notice to a lien holder is not the surface tract or which is article to the contrary, notice to a lien holder is not active to the contrary, notice to a lien holder is not active to the contrary, notice to a lien holder is not active to the contrary, notice to a lien holder is not active the contrary.	pit as required by this article shall deliver, by personal service or by at or signature confirmation, copies of the application, the erosion and defined the well plat to each of the following persons: (1) The owners of record of cated; (2) The owners of record of the surface tract or tracts overlying the signature to subsection (c), section seven of this article; (3) The coal owner, proposed to be drilled is located [sic] is known to be underlain by one or tracts overlying the oil and gas leasehold being developed by the proposed struction, enlargement, alteration, repair, removal or abandonment of any Any surface owner or water purveyor who is known to the applicant to the thousand five hundred feet of the center of the well pad which is used to and (6) The operator of any natural gas storage field within which the aree tenants in common or other co-owners of interests described in cant may serve the documents required upon the person described in the meight, article one, chapter eleven-a of this code. (2) Notwithstanding any not notice to a landowner, unless the lien holder is the landowner. W. Va. The provide the Well Site Safety Plan ("WSSP") to the surface owner and any not gas provided in section 15 of this rule.
☐ Application Notice ☐ WSSP Notice ☐ E&S Plan Notice ☐ SURFACE OWNER(s) Name:PLEASE SEE ATTACHMENT Address: Name:	COAL OWNER OR LESSEE Name: NO DECLARATIONS ON RECORD WITH COUNTY Address: □ COAL OPERATOR
Address:	Name: NO DECLARATIONS ON RECORD WITH COUNTY Address:
☑ SURFACE OWNER(s) (Road and/or Other Disturbance) Name: PLEASE SEE ATTACHMENT Address:	WATER PURVEYOR(s)/OWNER(s) OF WATER WELL, SPRING OR OTHER WATER SUPPLY SOURCE Name: PLEASE SEE ATTACHMENT
Name:	Address:
Address:	OPERATOR OF ANY NATURAL PASCED FIELD
SURFACE OWNER(s) (Impoundments or Pits) Name: Address:	Name: Office of Oil and Gas
	*Please attach additional forms if necessary 2 3 2018

Notice is hereby given:

Pursuant to West Virginia Code § 22-6A-10(b), notice is hereby given that the undersigned well operator has applied for a permit for well work or for a certificate of approval for the construction of an impoundment or pit.

This Notice Shall Include:

Pursuant to W. Va. Code § 22-6A-10(b), this notice shall include: (1) copies of the application; (2) the erosion and sediment control plan required by section seven of this article; and (3) the well plat.

Pursuant to W. Va. Code § 22-6A-10(f), this notice shall include: (1) a statement of the time limits for filing written comments; (2) who may file written comments; (3) the name and address of the secretary for the purpose of filing the comments and obtaining additional information; and (4) a statement that the persons may request, at the time of submitting written comments, notice of the permit decision and a list of persons qualified to test water.

Pursuant to W. Va. Code R. § 35-8-5.7.a, the operator shall provide the Well Site Safety Plan to the surface owner and any water purveyor or surface owner subject to notice and water testing as provided in section 15 of this rule.

Pursuant to W. Va. Code R. § 35-8-15.2.c, this notice shall: (1) contain a statement of the surface owner's and water purveyor's right to request sampling and analysis; (2) advise the surface owner and water purveyor of the rebuttable presumption for contamination or deprivation of a fresh water source or supply; advise the surface owner and water purveyor that refusal to allow the operator to conduct a pre-drilling water well test constitutes a method to rebut the presumption of liability; (3) advise the surface owner and water purveyor of his or her independent right to sample and analyze any water supply at his or her own expense; advise the surface owner and water purveyor whether or not the operator will utilize an independent laboratory to analyze any sample; and (4) advise the surface owner and or water purveyor that he or she can obtain from the Chief a list of water testing laboratories in the subject area capable of and qualified to test water supplies in accordance with standard acceptable methods.

Additional information related to horizontal drilling may be obtained from the Secretary, at the WV Department of Environmental Protection headquarters, located at 601 57th Street, SE, Charleston, WV 25304 (304-926-0450) or by visiting www.dep.wv.gov/oil-and-gas/pages/default.aspx.

Well Location Restrictions

Pursuant to W. Va. Code § 22-6A-12, Wells may not be drilled within two hundred fifty feet measured horizontally from any existing water well or developed spring used for human or domestic animal consumption. The center of well pads may not be located within six hundred twenty-five feet of an occupied dwelling structure, or a building two thousand five hundred square feet or larger used to house or shelter dairy cattle or poultry husbandry. This limitation is applicable to those wells, developed springs, dwellings or agricultural buildings that existed on the date a notice to the surface owner of planned entry for surveying or staking as provided in section ten of this article or a notice of intent to drill a horizontal well as provided in subsection (b), section sixteen of this article was provided, whichever occurs first, and to any dwelling under construction prior to that date. This limitation may be waived by written consent of the surface owner transmitted to the department and recorded in the real property records maintained by the clerk of the county commission for the county in which such property is located. Furthermore, the well operator may be granted a variance by the secretary from these distance restrictions upon submission of a plan which identifies the sufficient measures, facilities or practices to be employed during well site construction, drilling and operations. The variance, if granted, shall include terms and conditions the department requires to ensure the safety and protection of affected persons and property. The terms and conditions may include insurance, bonding and indemnification, as well as technical requirements. (b) No well pad may be prepared or well drilled within one hundred feet measured horizontally from any perennial stream, natural or artificial lake, pond or reservoir, or a wetland, or within three hundred feet of a naturally reproducing trout stream. No well pad may be located within one thousand feet of a surface or ground water intake of a public water supply. The distance from the public water supply as identified by the department shall be measured as follows: (1) For a surface water intake on a lake or reservoir, the distance shall be measured from the boundary of the lake or reservoir. (2) For a surface water intake on a flowing stream, the distance shall be measured from a semicircular radius extending upstream of the surface water intake. (3) For a groundwater source, the distance shall be measured from the wellhead or spring. The department may, in its discretion, waive these distance restrictions upon submission of a plan identifying sufficient measures, far properties to be employed during well site construction, drilling and operations to protect the waters of the state. A wairous figranted, shall impose any permit conditions as the secretary considers necessary. (c) Notwithstanding the foregoing provisions of this section, nothing condess. in this section prevents an operator from conducting the activities permitted or authorized by a Clean Water Act Section 404 permit or other approval from the United States Army Corps of Engineers within any waters of the state or within the restricted dreaf presenced in this section. (d) The well location restrictions set forth in this section shall not apply to any well on a multiple well pad if at least one of the wells was permitted prior to the effective date of this article. (e) The secretary shall, by December 32, report to the Legislature on the noise, light, dust and volatile organic compounds generated by the drilling of location restrictions regarding occupied dwelling structures pursuant to this section. Upon a finding, if any, by the social organic compounds generated by the drilling of location restrictions regarding occupied dwelling structures pursuant to this section. the well location restrictions regarding occupied dwelling structures are inadequate or otherwise require alteration to address the items

WW-6A (8-13)

API NO. 47-085

OPERATOR WELL NO. Hayes Unit 2H

Well Pad Name: Lettie Pad

examined in the study required by this subsection, the secretary shall have the authority to propose for promulgation legislative rules establishing guidelines and procedures regarding reasonable levels of noise, light, dust and volatile organic compounds relating to drilling horizontal wells, including reasonable means of mitigating such factors, if necessary. 4708510366

Water Well Testing:

Pursuant to West Virginia Code § 22-6A-10(d), notification shall be made, with respect to surface landowners identified in subsection (b) or water purveyors identified in subdivision (5), subsection (b) of this section, of the opportunity for testing their water well. The operator shall provide an analysis to such surface landowner or water purveyor at their request.

Water Testing Laboratories:

Pursuant to West Virginia Code § 22-6A-10(i), persons entitled to notice pursuant to subsection (b) of this section may contact the department to ascertain the names and locations of water testing laboratories in the subject area capable and qualified to test water supplies in accordance with standard accepted methods. In compiling that list of names the department shall consult with the state Bureau for Public Health and local health departments. A surface owner and water purveyor has an independent right to sample and analyze any water supply at his or her own expense. The laboratory utilized by the operator shall be approved by the agency as being certified and capable of performing sample analyses in accordance with this section.

Rebuttable Presumption for Contamination or Deprivation of a Fresh Water Source or Supply:

W. Va. Code § 22-6A-18 requires that (b) unless rebutted by one of the defenses established in subsection (c) of this section, in any action for contamination or deprivation of a fresh water source or supply within one thousand five hundred feet of the center of the well pad for horizontal well, there is a rebuttable presumption that the drilling and the oil or gas well or either was the proximate cause of the contamination or deprivation of the fresh water source or supply. (c) In order to rebut the presumption of liability established in subsection (b) of this section, the operator must prove by a preponderance of the evidence one of the following defenses: (1) The pollution existed prior to the drilling or alteration activity as determined by a predrilling or prealteration water well test. (2) The landowner or water purveyor refused to allow the operator access to the property to conduct a predrilling or prealteration water well test. (3) The water supply is not within one thousand five hundred feet of the well. (4) The pollution occurred more than six months after completion of drilling or alteration activities. (5) The pollution occurred as the result of some cause other than the drilling or alteration activity. (d) Any operator electing to preserve its defenses under subdivision (1), subsection (c) of this section shall retain the services of an independent certified laboratory to conduct the predrilling or prealteration water well test. A copy of the results of the test shall be submitted to the department and the surface owner or water purveyor in a manner prescribed by the secretary. (e) Any operator shall replace the water supply of an owner of interest in real property who obtains all or part of that owner's supply of water for domestic, agricultural, industrial or other legitimate use from an underground or surface source with a comparable water supply where the secretary determines that the water supply has been affected by contamination, diminution or interruption proximately caused by the oil or gas operation, unless waived in writing by that owner. (f) The secretary may order the operator conducting the oil or gas operation to: (1) Provide an emergency drinking water supply within twenty-four hours; (2) Provide temporary water supply within seventy-two hours; (3) Within thirty days begin activities to establish a permanent water supply or submit a proposal to the secretary outlining the measures and timetables to be used in establishing a permanent supply. The total time in providing a permanent water supply may not exceed two years. If the operator demonstrates that providing a permanent replacement water supply cannot be completed within two years, the secretary may extend the time frame on case-by-case basis; and (4) Pay all reasonable costs incurred by the real property owner in securing a water supply. (g) A person as described in subsection (b) of this section aggrieved under the provisions of subsections (b), (e) or (f) of this section may seek relief in court... (i) Notwithstanding the denial of the operator of responsibility for the damage to the real property owner's water supply or the status of any appeal on determination of liability for the damage to the real property owner's water supply, the operator may not discontinue providing the required water service until authorized to do so by the secretary or a court of competent jurisdiction.

Written Comment:

Pursuant to West Virginia Code § 22-6A-11(a), all persons described in subsection (b), section ten of this article may file written comments with the secretary as to the location or construction of the applicant's proposed well work within thirty days after the application is filed with the secretary. All persons described in West Virginia Code § 22-6A-10(b) may file written comments as to the Office of Oil and Gas location or construction of the applicant's proposed well work to the Secretary at:

Chief, Office of Oil and Gas Department of Environmental Protection 601 57th St. SE Charleston, WV 25304 (304) 926-0450

APR 2 3 2018

WV Department of

Such persons may request, at the time of submitting written comments, notice of the permit decision and a list of persons qualified to test water. NOTE: YOU ARE NOT REQUIRED TO FILE ANY COMMENT.

API NO. 47-085

OPERATOR WELL NO. Hayes Unit 2H

Well Pad Name: Lettie Pad

Time Limits and Methods for Filing Comments.

The law requires these materials to be served on or before the date the operator files its Application. You have THIRTY (30) DAYS after the filing date to file your comments. Comments must be filed in person or received in the mail by the Chief's office by the time stated above. You may call the Chief's office to be sure of the date. Check with your postmaster to ensure adequate delivery time or to arrange special expedited handling. If you have been contacted by the well operator and you have signed a "voluntary statement of no objection" to the planned work described in these materials, then the permit may be issued at any time.

Pursuant to West Virginia Code § 22-6A-11(c)(2), Any objections of the affected coal operators and coal seam owners and lessees shall be addressed through the processes and procedures that exist under sections fifteen, seventeen and forty, article six of this chapter, as applicable and as incorporated into this article by section five of this article. The written comments filed by the parties entitled to notice under subdivisions (1), (2), (4), (5) and (6), subsection (b), section ten of this article shall be considered by the secretary in the permit issuance process, but the parties are not entitled to participate in the processes and proceedings that exist under sections fifteen, seventeen or forty, article six of this chapter, as applicable and as incorporated into this article by section five of this article.

Comment Requirements

Your comments must be in writing and include your name, address and telephone number, the well operator's name and well number and the approximate location of the proposed well site including district and county from the application. You may add other documents, such as sketches, maps or photographs to support your comments.

Disclaimer: All comments received will be placed on our web site http://www.dep.wv.gov/oil-and-gas/Horizontal-Permits/Pages/default.aspx and the applicant will automatically be forwarded an email notice that such comments have been submitted. The applicant will be expected to provide a response to comments submitted by any surface owner, water purveyor or natural gas storage operator noticed within the application.

Permit Denial or Condition

The Chief has the power to deny or condition a well work permit. Pursuant to West Virginia Code § 22-6A-8(d), the permit may not be issued or be conditioned, including conditions with respect to the location of the well and access roads prior to issuance if the director determines that:

- (1) The proposed well work will constitute a hazard to the safety of persons;
- (2) The plan for soil erosion and sediment control is not adequate or effective;
- (3) Damage would occur to publicly owned lands or resources; or
- (4) The proposed well work fails to protect fresh water sources or supplies.

A permit may also be denied under West Virginia Code § 22-6A-7(k), the secretary shall deny the issuance of a permit if the secretary determines that the applicant has committed a substantial violation of a previously issued permit for a horizontal well, including the applicable erosion and sediment control plan associated with the previously issued permit, or a substantial violation of one or more of the rules promulgated under this article, and in each instance has failed to abate or seek review of the violation within the time prescribed by the secretary pursuant to the provisions of subdivisions (1) and (2), subsection (a), section five of this article and the rules promulgated hereunder, which time may not be unreasonable.

Pursuant to West Virginia Code § 22-6A-10(g), any person entitled to submit written comments to the secretary pursuant to subsection (a), section eleven of this article, shall also be entitled to receive from the secretary a copy of the permit as issued or a copy of the order modifying or denying the permit if the person requests receipt of them as a part of the written comments submitted concerning the permit application. Such persons may request, at the time of submitting written comments, notice of the permit decision and a list of persons qualified to test water.

RECEIVED Office of Oil and Gas

APR 2 3 2018

WW-6A (8-13) API NO. 47- 085 OPERATOR WELL NO. Hayes Unit 2H
Well Pad Name: Lettie Pad

Notice is hereby given by:

Well Operator: Antero Resources Corporation
Telephone: (303) 357-7182
Email: mstanton@anteroresources.com

Address: 1815 Wynkoop Street

Denver, CO 80202

Facsimile: 303-357-7315

Oil and Gas Privacy Notice:

The Office of Oil and Gas processes your personal information, such as name, address and telephone number, as part of our regulatory duties. Your personal information may be disclosed to other State agencies or third parties in the normal course of business or as needed to comply with statutory or regulatory requirements, including Freedom of Information Act requests. Our office will appropriately secure your personal information. If you have any questions about our use or your personal information, please contact DEP's Chief Privacy Officer at deprivacyofficer@wv.gov.

KARIN COX NOTARY PUBLIC STATE OF COLORADO NOTARY ID 20184014160 MY COMMISSION EXPIRES MARCH 29, 2022 Subscribed and sworn before me this 19 day of April 2018.

Notary Public

My Commission Expires March 39, 2022

RECEIVED Office of Oil and Gas

APR 2 3 2018

WW-6A Notice of Application Attachment (LETTIE PAD): 47 0 8 5 1 0 3 6 6 List of Surface Owner(s) with Proposed Disturbance associated with Lettie Well Pad:

WELL PAD - These owners were notified of all well work permit applications, and have executed signed Surface Use Agreements with Antero Resources Corporation.

TM 9 PCL 4

Owner:

Christopher Haymond

Address:

382 Stull Hill Rd.

Pennsboro, WV 26415

Owner: Address: 3308 ½ Descanso Dr.

Los Angeles, CA 90026

Jessica M. Haymond

Owner:

Owner:

Address:

Zarick Irrevocable Trust

Daniel M. Haymond IV

c/o Daniel M. Haymond IV

1411 N. Batavia St. STE218

Address:

1411 N. Batavia St. STE218

Orange, CA 92867

Orange, CA 92867

ROAD AND/OR OTHER DISTURBANCE - All owners have executed signed Surface Use and/or Road Agreements with Antero Resources Corporation. However, they were only notified if their tracts were overlying the oil and gas leasehold being developed by the proposed well work.

TM 9 PCL 4

TM 9 PCL 4 (continued...)

Christopher Haymond

Address:

382 Stull Hill Rd.

Pennsboro, WV 26415

Owner: Address:

c/o Daniel M. Haymond IV

Zarick Irrevocable Trust

1411 N. Batavia St. STE218

Orange, CA 92867

Owner: Address:

Owner:

Jessica M. Haymond 3308 ½ Descanso Dr.

Los Angeles, CA 900263.

Owner:

Daniel M. Haymond IV

Address:

1411 N. Batavia St. STE218

Orange, CA 92867

RECEIVED Office of Oil and Gas

APR 2 3 2018

WW-6A Notice of Application Attachment (LETTIE PAD):

WATER SOURCE OWNERS - Within 1500'

4708510366

*NOTE: On attached water well map 2 other water sources are identified, but they are located greater than 1500' from the subject well pad location.

1 Water Source: W2 – 1254'

Owner: Mary Lou Dawson

Address:

208 E. Myles Ave.

Pennsboro, WV 26415

1 Water Source: W4 - 747'

Owner:

Rocky A. McClain, et al

Address:

66 Stull Hill Rd.

Pennsboro, WV 26415

1 Water Source: W5 - 908'

Owner:

Norma C. Greene

Address:

88 Stull Hill Rd.

Pennsboro, WV 26415

2 Water Sources: W6 – 1467', W7 – 1031'

Owner:

Daniel M. Haymond, et al

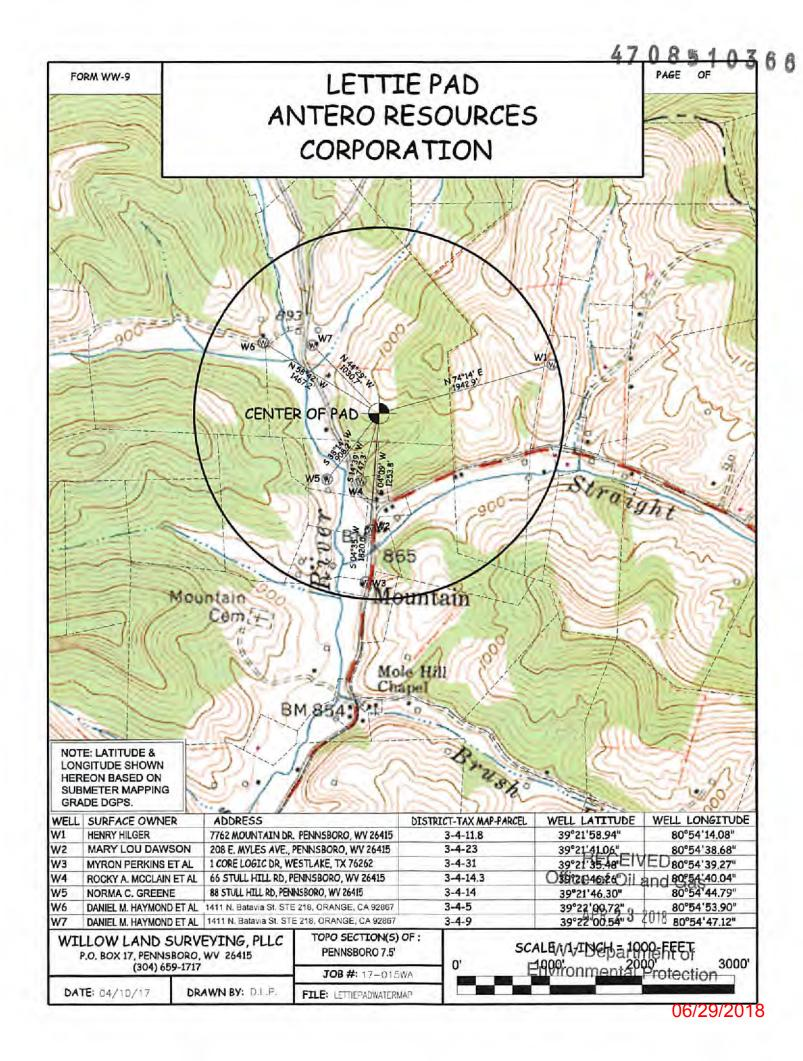
Address:

1411 N. Batavia St. STE 218

Orange, CA 92867

RECEIVED
Office of Oil and Gas

APR 2 3 2018



STATE OF WEST VIRGINIA 47 0 8 5 1 0 3 6 8 DEPARTMENT OF ENVIRONMENTAL PROTECTION, OFFICE OF OIL AND GAS NOTICE OF INTENT TO DRILL

Pursuant to W. Va. Code § 22-6A-16(b), the Notice of Intent to Drill is only required if the notice requirements of W. Va. Code § 22-6A-10(a) have NOT been met or if the Notice of Intent to Drill requirement has NOT been waived in writing by the surface owner.

Date of Notice	Requirement: Notice shall be provided at ee; 03/15/2018 Date Per	mit Application Filed: 04/19/2018	ретин аррисанон.
Delivery met	hod pursuant to West Virginia Code § 2	22-6A-16(b)	
☐ HAND	CERTIFIED MAIL		
DELIVE		DUESTED	
0.7,7000			
receipt request drilling a hort of this subsect subsection materials and if availab	izontal well: Provided, That notice given tion as of the date the notice was provided by be waived in writing by the surface own le, facsimile number and electronic mail a	ner notice of its intent to enter upon the pursuant to subsection (a), section tent to the surface owner: <i>Provided, how</i> ner. The notice, if required, shall includdress of the operator and the operator	ne surface owner's land for the purpose of n of this article satisfies the requirements rever, That the notice requirements of this ude the name, address, telephone number,
Notice is he	reby provided to the SURFACE OW		
Name: PLEASE			
Address:		Address:	
Notice is he	Vest Virginia Code § 22-6A-16(b), notice	is hereby given that the undersigned	well operator has an intent to enter upon
Pursuant to V the surface ov State:	Vest Virginia Code § 22-6A-16(b), notice wher's land for the purpose of drilling a howest Virginia	rizontal well on the tract of land as fo	Ilows: 507731m
Pursuant to V the surface ov State: County:	Vest Virginia Code § 22-6A-16(b), notice when's land for the purpose of drilling a howest Virginia Ritchie	rizontal well on the tract of land as fo UTM NAD 83 Easting: Northing:	llows: 507731m 4357277m
Pursuant to V the surface ov State: County: District:	Vest Virginia Code § 22-6A-16(b), notice when's land for the purpose of drilling a howard West Virginia Ritchie Clay	rizontal well on the tract of land as fo UTM NAD 83 Easting: Northing: Public Road Access:	Ilows: 507731m
Pursuant to V	Vest Virginia Code § 22-6A-16(b), notice when's land for the purpose of drilling a howest Virginia Ritchie	rizontal well on the tract of land as fo UTM NAD 83 Easting: Northing:	llows: 507731m 4357277m Stull Hill Rd (Stella Hill Rd)
Pursuant to V the surface ov State: County: District: Quadrangle: Watershed: This Notice Pursuant to V facsimile nur related to ho	Vest Virginia Code § 22-6A-16(b), notice when's land for the purpose of drilling a howest Virginia Ritchie Clay Pennsboro 7.5' North Fork Hughes River Shall Include: West Virginia Code § 22-6A-16(b), this mber and electronic mail address of the	rizontal well on the tract of land as fo — UTM NAD 83 Easting: Northing: Public Road Access: Generally used farm name: notice shall include the name, addroperator and the operator's authorize escretary, at the WV Department of	Blows: 507731m 4357277m Stull Hill Rd (Stella Hill Rd) Daniel M. Haymond IV, et al ress, telephone number, and if available, ed representative. Additional information f Environmental Protection headquarters,
Pursuant to V the surface ov State: County: District: Quadrangle: Watershed: This Notice Pursuant to V facsimile nur related to hoo located at 60 Notice is he	West Virginia Code § 22-6A-16(b), notice when's land for the purpose of drilling a howest Virginia Ritchie Clay Pennsboro 7.5' North Fork Hughes River Shall Include: West Virginia Code § 22-6A-16(b), this mber and electronic mail address of the rizontal drilling may be obtained from the 157th Street, SE, Charleston, WV 25304 (coreby given by:	rizontal well on the tract of land as fo UTM NAD 83 Easting: Northing: Public Road Access: Generally used farm name: notice shall include the name, addroperator and the operator's authorize Secretary, at the WV Department of 304-926-0450) or by visiting www.de	Illows: 507731m 4357277m Stull Hill Rd (Stella Hill Rd) Daniel M. Haymond IV, et al ress, telephone number, and if available, ed representative. Additional information f Environmental Protection headquarters, ep.wv.gov/oil-and-gas/pages/default.aspx.
Pursuant to V the surface ov State: County: District: Quadrangle: Watershed: This Notice Pursuant to V facsimile nur related to hou located at 60: Notice is he Well Operato	Vest Virginia Code § 22-6A-16(b), notice when's land for the purpose of drilling a howest Virginia Ritchie Clay Pennsboro 7.5' North Fork Hughes River Shall Include: West Virginia Code § 22-6A-16(b), this mber and electronic mail address of the rizontal drilling may be obtained from the 157th Street, SE, Charleston, WV 25304 (control of the control of the con	rizontal well on the tract of land as fo — UTM NAD 83 Easting: Northing: Public Road Access: Generally used farm name: notice shall include the name, addroperator and the operator's authorize Secretary, at the WV Department of 304-926-0450) or by visiting www.de	Illows: 507731m 4357277m Stull Hill Rd (Stella Hill Rd) Daniel M. Haymond IV, et al ress, telephone number, and if available, ed representative. Additional information f Environmental Protection headquarters, ep.wv.gov/oil-and-gas/pages/default.aspx.
Pursuant to V the surface ov State: County: District: Quadrangle: Watershed: This Notice Pursuant to V facsimile nur related to hou located at 60: Notice is he Well Operato	West Virginia Code § 22-6A-16(b), notice when's land for the purpose of drilling a howest Virginia Ritchie Clay Pennsboro 7.5' North Fork Hughes River Shall Include: West Virginia Code § 22-6A-16(b), this mber and electronic mail address of the rizontal drilling may be obtained from the 157th Street, SE, Charleston, WV 25304 (coreby given by:	rizontal well on the tract of land as fo UTM NAD 83 Easting: Northing: Public Road Access: Generally used farm name: notice shall include the name, addroperator and the operator's authorize Secretary, at the WV Department of 304-926-0450) or by visiting www.de	Blows: 507731m 4357277m Stull Hill Rd (Stella Hill Rd) Daniel M. Haymond IV, et al ress, telephone number, and if available, ed representative. Additional information f Environmental Protection headquarters, ep.wv.gov/oil-and-gas/pages/default.aspx. Mallory Stanton 1615 Wynkoop St.
Pursuant to V the surface ov State: County: District: Quadrangle: Watershed: This Notice Pursuant to V facsimile nur related to hoo located at 60: Notice is he Well Operato Address:	West Virginia Code § 22-6A-16(b), notice wher's land for the purpose of drilling a howest Virginia Ritchie Clay Pennsboro 7.5' North Fork Hughes River Shall Include: West Virginia Code § 22-6A-16(b), this mber and electronic mail address of the rizontal drilling may be obtained from the 157th Street, SE, Charleston, WV 25304 (coreby given by: Antero Resources Corporation	rizontal well on the tract of land as fo — UTM NAD 83 Easting: Northing: Public Road Access: Generally used farm name: notice shall include the name, addroperator and the operator's authorize Secretary, at the WV Department of 304-926-0450) or by visiting www.de Authorized Representative: Address:	Allows: 507731m 4357277m Stull Hill Rd (Stella Hill Rd) Daniel M. Haymond IV, et al ress, telephone number, and if available, ed representative. Additional information f Environmental Protection headquarters, ep.wv.gov/oil-and-gas/pages/default.aspx. Mallory Stanton 1615 Wynkoop St. Denver, CO 80202
Pursuant to V the surface ov State: County: District: Quadrangle: Watershed: This Notice Pursuant to V facsimile nur related to hoo located at 60: Notice is he Well Operato Address:	West Virginia Code § 22-6A-16(b), notice wher's land for the purpose of drilling a howest Virginia Ritchie Clay Pennsboro 7.5' North Fork Hughes River Shall Include: West Virginia Code § 22-6A-16(b), this mber and electronic mail address of the rizontal drilling may be obtained from the 157th Street, SE, Charleston, WV 25304 (creby given by: Antero Resources Corporation 1615 Wynkoop St.	rizontal well on the tract of land as fo UTM NAD 83 Easting: Northing: Public Road Access: Generally used farm name: notice shall include the name, addroperator and the operator's authorize Secretary, at the WV Department of 304-926-0450) or by visiting www.de Authorized Representative: Address: Telephone:	Illows: 507731m 4357277m Stull Hill Rd (Stella Hill Rd) Daniel M. Haymond IV, et al ress, telephone number, and if available, ed representative. Additional information f Environmental Protection headquarters, ep.wv.gov/oil-and-gas/pages/default.aspx. Mallory Stanton 1615 Wynkoop St. Denver, CO 80202 303-357-7182
Pursuant to V the surface ov State: County: District: Quadrangle: Watershed: This Notice Pursuant to V facsimile nur related to hoo located at 60 Notice is he	West Virginia Code § 22-6A-16(b), notice when's land for the purpose of drilling a howest Virginia Ritchie Clay Pennsboro 7.5' North Fork Hughes River Shall Include: West Virginia Code § 22-6A-16(b), this mber and electronic mail address of the rizontal drilling may be obtained from the 157th Street, SE, Charleston, WV 25304 (coreby given by: Antero Resources Corporation 1615 Wynkoop St. Denver, CO 80202	rizontal well on the tract of land as fo — UTM NAD 83 Easting: Northing: Public Road Access: Generally used farm name: notice shall include the name, addroperator and the operator's authorize Secretary, at the WV Department of 304-926-0450) or by visiting www.de Authorized Representative: Address:	Allows: 507731m 4357277m Stull Hill Rd (Stella Hill Rd) Daniel M. Haymond IV, et al ress, telephone number, and if available, ed representative. Additional information f Environmental Protection headquarters, ep.wv.gov/oil-and-gas/pages/default.aspx. Mallory Stanton 1615 Wynkoop St. Denver, CO 80202

The Office of Oil and Gas processes your personal information, such as name, address and telephone number, as part of our regulatory duties. Your personal information may be disclosed to other State agencies or third parties in the normal course of business or as needed to comply with statutory or regulatory requirements, including Freedom of Information Act Victoria appropriately secure your personal information. If you have any questions about our use or your personal information in lease correction

DEP's Chief Privacy Officer at depprivacyofficer@wv.gov.

WW-6A4 Notice of Intent to Drill Attachment:

Surface Owners:

4708510366

Located on TM 3 PCL 10

Owner: Christopher Keith Haymond

Address: 382 Stull Hill Road

Pennsboro, WV 26415

Owner: Daniel M Haymond IV

Address: 1411 N. Batavia St STE 218

Orange, CA 92867

Owner: Jessica M. Haymond Address: 3308 ½ Descanso Dr

Los Angeles, CA 90026

Owner: Zarick Irrevocable

c/o Daniel Haymond IV Trust

Address: 1411 N. Batavia St STE 218

Orange, CA 92867

RECEIVED
Office of Oil and Gas

APR \$3 2018

WW-6A5 (1/12)

STATE OF WEST VIRGINIA DEPARTMENT OF ENVIRONMENTAL PROTECTION, OFFICE OF SILVAND GASO 3 6 6 NOTICE OF PLANNED OPERATION

		Requirement: notice shall be	provided no e Permit Ap	o later than the filing oplication Filed: 04/1	date of permit 9/2018	application.
Deliv	ery meth	od pursuant to West Virgi	nia Code § 2	22-6A-16(c)		
	CERTIF	IED MAIL		HAND		
_		N RECEIPT REQUESTED		DELIVERY		
return the p required drillind dama (d) The of not	n receipt relamed op red to be ng of a ho ges to the he notices tice.	equested or hand delivery, go peration. The notice require provided by subsection (b), so prizontal well; and (3) A pro- surface affected by oil and g	ive the surfard by this su ection ten of opposed surfar gas operation Il be given t	the owner whose land absection shall inclu- if this article to a surf- ace use and compens as to the extent the da to the surface owner a	I will be used for de: (1) A copy ace owner who sation agreement images are com	ication, an operator shall, by certified mail for the drilling of a horizontal well notice of of this code section; (2) The information se land will be used in conjunction with the nt containing an offer of compensation for appensable under article six-b of this chapter, isted in the records of the sheriff at the time
(at the	e address	listed in the records of the sh				
		SE SEE ATTACHMENT				
Addre	ess:			Address	3:	
State: Coun Distri	ty: ict:	he surface owner's land for the West Virginia Ritchie Clay	ne purpose c	UTM NAD 8	3 Easting: Northing: Access:	507731m 4357277m Stull Hill Rd.
		Pennsboro 7.5' North Fork Hughes River		Generally use	ed farm name:	Daniel M. Haymond, IV, et al
Pursu to be horize surface inform heade	provided ontal well ce affecte mation re	by W. Va. Code § 22-6A- ; and (3) A proposed surface d by oil and gas operations lated to horizontal drilling re- located at 601 57 th Street, 9	10(b) to a set use and co to the extended to the obtain	surface owner whose impensation agreement the damages are co- tined from the Secret	e land will be nt containing a empensable und ary, at the WV	code section; (2) The information required used in conjunction with the drilling of a n offer of compensation for damages to the der article six-b of this chapter. Additional Department of Environmental Protection or by visiting www.dep.wv.gov/oil-and-department
Well	Operator:	Antero Resources Corporation		Address:	1615 Wynkoop Stre	eet
	hone:	(303) 357-7182			Denver, CO 80202	
Emai		mstanton@anteroresources.com		Facsimile:	303-357-7315	BECEIVED
Oil a	nd Gas P	rivacy Notice:				Office of Oil and Gas
The C	Office of (Oil and Gas processes your p			e, address and	telephone number, as part of our regulatory ies in the normal offinge of business or as

needed to comply with statutory or regulatory requirements, including Freedom of Information Act requests. Our office will appropriately secure your personal information. If you have any questions about our use or wour personal information, please contact

DEP's Chief Privacy Officer at depprivacyofficer@wv.gov.

Environmental Protection

WW-6A5 Notice of Planned Operations Attachment (LETTIE PAD):

Owner:

Christopher Haymond

Address:

382 Stull Hill Rd.

Pennsboro, WV 26415

Owner: Address:

Jessica M. Haymond 3308 ½ Descanso Dr.

Los Angeles, CA 90026

Owner:

Daniel M. Haymond IV

Address:

1411 N. Batavia St. STE218

Orange, CA 92867

Owner:

Zarick Irrevocable Trust

c/o Daniel M. Haymond IV

Address:

1411 N. Batavia St. STE218

Orange, CA 92867

RECEIVED
Office of Oil and Gas

APR 23 2018

WEST VIRGINIA DEPARTMENT OF TRANSPORTATION

Division of Highways

1900 Kanawha Boulevard East • Building Five • Room 110 Charleston, West Virginia 25305-0430 • (304) 558-3505

April 13, 2018

Thomas J. Smith, P. E. Secretary of Transportation/ Commissioner of Highways

Jill M. Newman Deputy Commissioner

James A. Martin, Chief Office of Oil and Gas Department of Environmental Protection 601 57th Street, SE Charleston, WV 25304

Subject: DOH Permit for the Lettie Pad, Ritchie County

Hayes Unit 2H Well Site

Dear Mr. Martin,

This well site will be accessed from a DOH permit #03-2014-0582 which has been issued to Antero Resources Corporation for access to the State Road for a well site located off of SLS 2 in Ritchie County.

The operator has signed a STATEWIDE OIL AND GAS ROAD MAINTENANCE BONDING AGREEMENT and provided the required Bond. This operator is currently in compliance with the DOH OIL AND GAS POLICY dated January 3, 2012.

Very Truly Yours,

Gary K. Clayton, P.E.

Regional Maintenance Engineer

Central Office O&G Coordinator

Dany K. Clay too

RECEIVED
Office of Oil and Gas

APR 2 3 2018

WV Department of Environmental Protection

Cc: Karin Cox

Antero Resources Corporation

CH, OM, D-3

File

List of Anticipated Additives Used for Fracturing or Stimulating Well

	L Chamical Abstract Sandas Number 6
Additives	Chemical Abstract Service Number (CAS #)
Fresh Water	7732-18-5
2 Phosphobutane 1,2,4 tricarboxylic acid	37971-36-1
Ammonium Persulfate	7727-54-0
Anionic copolymer	Proprietary
Anionic polymer	Proprietary
BTEX Free Hydrotreated Heavy Naphtha	64742-48-9
Cellulase enzyme	Proprietary
Demulsifier Base	Proprietary
Ethoxylated alcohol blend	Mixture
Ethoxylated Nonylphenol	68412-54-4
Ethoxylated oleylamine	26635-93-8
Ethylene Glycol	107-21-1
Glycol Ethers	111-76-2
Guar gum	9000-30-0
Hydrogen Chloride	7647-01-0
Hydrotreated light distillates, non-aromatic, BTEX free	64742-47-8
Isopropyl alcohol	67-63-0
liquid, 2,2-dibromo-3-nitrilopropionamide	10222-01-2
Microparticle	Proprietary
Petroleum Distillates (BTEX Below Detect)	64742-47-8
Polyacrylamide	57-55-6
Propargyl Alcohol	107-19-7
Propylene Glycol	57-55-6
Quartz	14808-60-7
Sillica, crystalline quartz	7631-86-9
Sodium Chloride	7647-14-5
Sodium Hydroxide	1310-73-2
Sugar	57-50-1
Surfactant	68439-51-0
Suspending agent (solid)	14808-60-7
Tar bases, quinoline derivs, benzyl chloride-quaternized	72480-70-7
Solvent Naphtha, petroleum, heavy aliph	64742-96-7
Soybean Oil, Me ester	67784-80-9
Copolymer of Maleic and Acrylic Acid	52255-49-9
DETA phosphonate	15827-60-8
Hexamthylene Triamine Penta	34690-00-1
Phosphino Carboxylic acid polymer	71050-62-9
Hexamethylene Diamine Tetra	23605-75-5
2-Propenoic acid, polymer with 2 propenamide	9003-06-9 33605 74 5 RECEIVED
Hexamethylene diamine penta (methylene phosphonic acid)	23605-74-5
Diethylene Glycol	111-49 fice of Ois and Gas
Methenamine	100-97-0
Polyethylene polyamine	68603-67-8 K R R R R R R R R R R R R R R R R R R
Coco amine	61791-14-8, Department of
2-Propyn-1-olcompound with methyloxirane	1 381//-91-/ ' 1
	Environmental Protectio

LATTUDE: 39 N 4357319.87 ON COORDINATES:
DAD ENTRANCE
39.365306 LONGITUDE: - B0.912305 (NAD B5)
1.87 E 507554.43 (UTM ZONE 17 METERS)

CENTER OF TANK
LATTUDE: 39.385734 LONGITUDE: -80.912124 (NAD 69)
N 4357367.42 E 507569.98 (UTM ZONE 17 METERS)

CENTROID OF PAD LATITUDE: 39.364936 LONGITUDE: N 4357278.99 E 507722.90 (UTM ZONE 17 METERS)

APPRO FP 00G 4/24/2017

EROSION & SEDIMENT SITE DESIGN & CONS

WELL PAD &

MAT

m

CLAY DISTRICT, RITCHIE COUN CABIN RUN-NORTH FORK HUGHE

USGS 7.5 PENNSBORO

PROPOSED

GENERAL DESCRIPTION:
THE ACCESS ROAD(S), WATER CONTAINMENT PAD, AND WELL PAD
THE DEVELOPMENT OF INDIVIDUAL MARCELLUS SHALE GAS WELLS FLOODPLAIN NOTES: ARE BEING CONSTRUCTED TO AID IN

(P)

LOCATED WITHIN FEMA FLOOD ZONE "X" PER FEMA FLOOD MAP #54085C0125C.

MISS UTILITY STATEMENT:
ANTERO RESOURCES CORPORATION WILL NOTIFY MISS UTILITY OF WEST VIRGINIA FOR THE LOCATING OF
UTILITIES PRIOR TO THIS PROJECT DESIGN; TICKET #1419249636. IN ADDITION, MISS UTILITY WILL BE
CONTACTED BY THE CONTRACTOR PRIOR TO THE START OF CONSTRUCTION FOR THIS PROJECT.

ENTRANCE PERMIT:

MITERO RESOURCES CORPORATION WILL OBTAIN AN ENGROACHMENT PERMIT (FORM MM-109) FROM THE REST URGENIA DEPARTMENT OF TRANSPORTATION DIVISION OF HIGHWAYS, PRIOR TO COMMENCEMENT OF CONSTRUCTION ACTIVITIES.

ENVIRONMENTAL NOTES:

STREAM AND PETLAND DELINGATIONS WERE PERFORMED IN MAY 2014, JULY 2014, & OCTOBER 2016 BY KC STREAM AND WETLAND DELINGATIONS WERE PERFORMED IN MAY 2014, JULY 2014, & OCTOBER 2016 BY KC HARVEY ENVIRONMENTAL, LLC TO REVIEW THE SITE FOR WATERS AND WETLANDS THAT ARE MOST LIKELY WITHIN THE RESULKTIONY PURVIEW OF THE U.S. ARMY COPPS OF EXGINEERS (UNC.) AND/OR THE WEST WIGHTH THE RESULKTIONY DESIGN OF ENVIRONMENTAL, LLC AND SUMMARTIZES THE RESULKTS OF THE FIELD DELINGATION. THE MAY DOES NOT, IN ANY WAY, REPRESENT A JURISDICTIONAL DEFREMBLIATION OF THE DELINGATION. THE MAY DOES NOT, IN ANY WAY, REPRESENT A JURISDICTIONAL DEFREMBLIATION OF THE DELINGATION. THE MAY DOES NOT, IN ANY WAY, REPRESENT A JURISDICTIONAL DEFREMBLIATION OF THE WAY DOES NOT AND ANY WAY.

GEOTECHNICAL NOTES:
THE PROPOSED ACCESS ROAD CUT SLOPE (1.5:1) SHALL BE FIELD VERIFIED BY A CERTIFIED GEOTECHNICAL ENGINEER TO ENSURE THE PROPOSED SLOPES ARE ADEQUATE PROOF ON STRUCTION ACCESS ROAD CONSTRUCTION SHALL BE MONITORED BY A REPRESENTATIVE OF GEOTECHNICAL ENGINEER OF PROJECT DESIGN ENGINEER DURING CONSTRUCTION. THE

A SUBSURFACE INVESTIGATION OF THE PROPOSED SITE WAS PERFORMED BY PENNSYLVANIA SOIL & DOCK, INC. DETWEEN FERRUARY 11, 2015 & PEBRUARY 25, 2015. THE REPORT PREPARED BY ENNSYLVANIA SOIL & POCK, INC. DATED MARCH E7, 2015 REVISED JANUARY 31, 2017. REPLECTS THE ESUBITS OF THE SUBSURFACE INVESTIGATION. THE INFORMATION AND RECOMMENDATIONS CONTAINED IN THE PREPARATION OF THESE PLANS. PLEASE REFER TO THE UDSURFACE INVESTIGATION OF THESE PLANS. PLEASE REFER TO THE UDSURFACE INVESTIGATION REPORT BY PENNSYLVANIA SOIL & ROCK, INC. FOR ADDITIONAL INFORMATION, AS NEEDED.

7

PROJECT CONTACTS:

ANTERO RESOURCES CORPORATION 35 WHITE OAKS BLVD. BENGEPORT, WY 26330 PHONE: (304) 842-4100 PAX: (304) 842-4102 OPERATOR

DIFFICE: (304) 842-4088 CELL: (304) 476-476-9770

AARON KUNZLER - CONSTRUCTION SUPERVISOR CELL: (405) 227-8344 JON MCEVERS - OPERATIONS SUPERINTENDENT OFFICE: (303) 357-6788 CELL: (303) 808-2423

ROBERT B. WIRKS - FIELD ENGINEER OFFICE: (304) 842-4100 CELL: (304) 827-7405

CHARLES E. COMPTON, III -CELL: (304) 719-6449 SURVEYING COORDINATOR

RICHARD LYLES - LAND AGENT CELL: (770) 378-6833

ENGINEER/SURVEYOR:

MANTUS S. KUNGNEERNE, INC.

CYRUS S. KUNGNE, PB — PROJECT MANAGER/ENGINEER

OFFICE: (888) 662-4185 CELL (540) 666-6747

ENVIRONMENTAL: KC HARVEY ENVIRONMENTAL: SHANNON THOMPSON -

N THOMPSON -(740) 373-1970 ONMENTAL, LLC ON - STAFF SCIENTIST 3-1970 CELL: (970) 396-8250

GEOTECHNICAL:

PENNSYLVANIA SOIL & ROCK, INC.

CHRISTOPHER W. SAMOS-PROJECT ENGINEER

OFFICE: (412) 372-4000 CELL: (412) 589-0662

- RESTRICTIONS NOTES:

 1. THERE ARE NO LAKES, FONDS, OR RESERVOIRS WITHIN 100 FEET OF THE WELL PAD AND LOD.

 1. THERE ARE NO LAKES, FONDS, OR RESERVOIRS WITHIN 100 FEET OF THE WELL PAD AND LOD.

 THAT WILL REMAIN UNDISTURBED. THERE T PAD
- ça THERE ARE NO THE WELL PAD THERE ARE NO NATURALLY PRODUCING TROUT STREAMS WITHIN 300 FEET OF THE WELL PAD AND LOD GROUNDWATER INTAKE OR PUBLIC WATER SUPPLY FACILITIES WITHIN 1000 FEET OF AND LOD.
- WELL(S) BEING APPARENT EXISTING DRILLED. OR OF

THERE ARE NO OCCUPIED DWELLING STRUCTURES WITHIN 825 FEET

of

THE

CENTER OF THE WELL

0 THERE ARE NO AGRICULTURAL BUILDINGS LARGER CENTER OF THE WELL PAD. THAN 2,500 SQUARE WITHIN 625 FEET OF

WEST VIRGINIA COUNTY MAP



710

(NOT TO SCALE)

REPRODUCTION NOTE

PAPER. HALF SCALE DRAWINGS PLOTTED ON 0

NOTING AND ANY RESULT IN A LOSS OF NOTIFICITION PURPOSES

A CERTIFICATION:
INGS. CONSTRUCTION NOTES
RENCE DIAGRAMS ATTACHED
IAVE BEEN PREPARED IN
CC. WITH THE WEST VIRGINION
STAIL SHEEN, DUTSION OPF
ENTAL PROTECTION. — SEIZE

RUCTION NMENT PAL

SHEET INDEX:

- MATERIAL QUANTITIES

CONSTRUCTION AND EAS CONTROL NOTES

EXISTING CONDITIONS STORM DRAINAGE COMPUTATIONS

EXISTING STRUCTURES

& FEATURES

ry, WEST VIRGINIA 3 RIVER WATERSHED

CONTROL PLANS





GE500-GE504 - GEOTECHNICAL DETAILS

ACCESS ROAD, WATER CONTAINMENT PAD

CONSTRUCTION DETAILS



WEST VIRGINIA STATE PLANE COORDINATE SYSTEM NORTH ZONE, NAD63 ELEVATION BASED ON NAVD86 ESTABLISHED BY SURVEY GRADE GPS & OPUS

ACCESS ROAD, WELL PAD, & WATER CONTAINMENT PAD PLAN

WELL PAD, WATER CONTAINMENT PAD

SECTIONS

ACCESS ROAD PROFILES & SECTIONS

WATER CONTAINMENT PAD GRADING PLAN

WELL PAD GRADING PLAN

OVERALL PLAN SHEET INDEX & VOLUMES

0.09	Total Wooded Acres Disturbed
0.98	Total Affected Area
0.71	Water Containment Pad
0.03	Access Road "B" (13')
0.24	Access Road "A" (67")
-13	impacts to Michael D Hammett TM 4-13
12.25	Total Wooded Acres Disturbed
13.70	Total Affected Area
3.22	Excess/Topsoll Material Stockpiles
0.76	Water Containment Pad
6.86	Well Pad
1.14	Staging Area
0.02	Access Road "B" (24")
1.70	Access Road "A" (487')
W 4-09	Impacts to Christopher K. Haymond TM
12.34	Total Wooded Acres Disturbed
14.68	Total Affected Area
3.22	Excess/Topsoil Material Stockpiles
1.47	Water Containment Pad
6.86	Well Pad
1.14	Staging Area
0.05	Access Road "B" (37")
1.94	Access Road "A" (554")
	Total Site
A (AC)	LETTE LIMITS OF DISTURBANCE AREA (AC

WVDOH COUNTY ROAD MAP

Proposed Well Name	WV North	WW North	UTM (METERS)	UTM (METERS) NAD 83 Lat & Long Zone 17
Leeroy	N 318128.36	N 318162 77	N 4357278.66	LAT 39-21-53 7583
Unit th	E 1601170.59	E 1569729.51	E 507709.97	LONG -80-54-37.8009
Laeroy	N 318127.46	N 318161 88	N 435727B 44	LAT 39-21-53,7510
Unit 2H	E 1601180.55	E 1569739.47	E 507713.01	LONG -80-54-37.6740
Leeroy	N 318126.56	N 318160 98	N 4357278 22	LAT 39-21-53,7437
Unit 3H	E 1601190.61	E 1569749.43	E 507716.05	LONG -80-54-37,5470
Master	N 318125.67	N 318160 08	N 4357278 DO	LAT 39-21-53.7364
Unit 1H	E 1601200 47	E 1569759.39	E 507719.09	LONG -80-54-37,4200
Master	N 318124.77	N 318159 19	N 4357277 78	LAT 39-21-53 7291
Unit 2H	E 1601210.43	E 1569769.35	E 507722.13	LONG -80-54-37 2930
Master	N 318123.88	N 318158.29	N 4357277.55	LAT 39-21-53 7218
Unit 3H	E 1601220.39	E 1569779.31	E 507725.17	LONG -80-54-37, 1660
Hayes	N 318122 98	N 318157.40	N 4357277.33	LAT 39-21-53 7145
Unit 1H	E 1601230.35	E 1569789.27	E 507728.21	LONG -80-54-37,0390
Hayes	N 318122.09	N 318156.50	N 4357277.11	LAT 39-21-53.7072
Unit 2H	E 1601240.31	E 1569799.23	E 507731.24	LONG -80-54-36 9121
hristopher	N 318121.19	N 318155.61	N 4357276.89	LAT 39-21-53.6999
Unit 1H	E 1601250.27	E 1569809.19	E 507734.28	LONG -80-54-36 7851
hristopher	N 318120.29	N 318154.71	N 4357276.67	LAT 39-21-53:6926
Unit ZH	E 1601260.23	E 1569819,15	E 507737.32	LONG -80-54-36,6581
wistopher	N 316119.40	N 318153.82	N 4357276.44	LAT 39-21-53-6852
Unit 3H	E 1601270.19	E 1569829.11	E 507740.36	LONG -80-54-36-5311

TILES CO.

MISS Utility of West Virginia
1-800-245-4848
West Virginia State Law
(Section XIV: Chapter 24-C)
Requires that you call two
business days before you dig in
the state of West Virginia.

IT'S THE LAW!!

10

op

DATE: 02/11/2016

SHEET

OF 23

that you call two
ys before you dig
of West Virginia.

H

COVER ...

LETTIE

WELL PAD & WATER CONTAINMENT PAD

CLAY DISTRICT

RITCHIE COUNTY, WEST VIRGINIA



DATE	REVISION
04/07/2016	REVISED SURFACE CONFIGURATION
02/01/2017	REVISED WELL PAD
02/23/2017	REVISED PAD CONTAINMENT BERM DETAIL



Telephone: (888) 662-4185 | www.NavitusEng.com

