

west virginia department of environmental protection

Office of Oil and Gas 601 57th Street, S.E. Charleston, WV 25304 (304) 926-0450 fax: (304) 926-0452

Harold D. Ward, Cabinet Secretary www.dep.wv.gov

Thursday, May 19, 2022 WELL WORK PERMIT Vertical / New Drill

HG ENERGY, LLC 5260 DUPONT ROAD PARKERSBURG, WV 26101

Re: Permit approval for CHARLES MCGRAW 133

47-087-04804-00-00

This well work permit is evidence of permission granted to perform the specified well work at the location described on the attached pages and located on the attached plat, subject to the provisions of Chapter 22 of the West Virginia Code of 1931, as amended, and all rules and regulations promulgated thereunder, and to any additional specific conditions and provisions outlined in the pages attached hereto. Notification shall be given by the operator to the Oil and Gas Inspector at least 24 hours prior to the construction of roads, locations, and/or pits for any permitted work. In addition, the well operator shall notify the same inspector 24 hours before any actual well work is commenced and prior to running and cementing casing. Spills or emergency discharges must be promptly reported by the operator to 1-800-642-3074 and to the Oil and Gas Inspector.

Please be advised that form WR-35, Well Operators Report of Well Work is to be submitted to this office within 90 days of completion of permitted well work, as should form WR-34 Discharge Monitoring Report within 30 days of discharge of pits, if applicable. Failure to abide by all statutory and regulatory provisions governing all duties and operations hereunder may result in suspension or revocation of this permit and, in addition, may result in civil and/or criminal penalties being imposed upon the operators.

Per 35 CSR 4-5.2.g this permit will expire in two (2) years from the issue date unless permitted well work is commenced. If there are any questions, please feel free to contact me at (304) 926-0450.

Operator's Well Number: CHARLES MCGRAW 133

Farm Name: ED ASBURY; RICHARD & R

U.S. WELL NUMBER: 47-087-04804-00-00

Vertical New Drill Date Issued: 5/19/2022

Promoting a healthy environment.

PERMIT CONDITIONS

West Virginia Code §22-6-11 allows the Office of Oil and Gas to place specific conditions upon this permit. Permit conditions have the same effect as law. Failure to adhere to the specified permit conditions may result in enforcement action.

CONDITIONS

- 1. If the operator encounters an unanticipated void, or an anticipated void at an unanticipated depth, the operator shall notify the inspector within 24 hours. Modifications to the casing program may be necessary to comply with W. Va. Code §22-6-20, which requires drilling to a minimum depth of thirty feet below the bottom of the void, and installing a minimum of twenty (20) feet of casing. Under no circumstance should the operator drill more than fifty (50) feet below the bottom of the void or install less than twenty (20) feet of casing below the bottom of the void.
- Pursuant to 35 CSR 4-19.1.a, at the request of the surface owner all water wells or springs within 1000 feet of the proposed well that are actually utilized for human consumption, domestic animals or other general use shall be sampled and analyzed.
- 3. Pursuant to 35 CSR 4-19.1.c, if the operator is unable to sample and analyze any water well or spring with one thousand (1,000) feet of the permitted well location, the Office of Oil and Gas requires the operator to sample, at a minimum, one water well or spring located between one thousand (1,000) feet and two thousand (2,000) feet of the permitted well location.
- 4. All pits must be lined with a minimum of 20 mil thickness synthetic liner.
- 5. In the event of an accident or explosion causing loss of life or serious personal injury in or about the well or while working on the well, the well operator or its contractor shall give notice, stating the particulars of the accident or explosion, to the oil and gas inspector and the Chief within twenty-four (24) hours.
- 6. During the surface casing and cementing process, in the event cement does not return to the surface, or any other casing string that is permitted to circulate cement to the surface and does not return to the surface, the oil and gas inspector shall be notified within twenty-four (24) hours
- 7. Well work activities shall not constitute a hazard to the safety of persons.
- Operator shall provide the Office of Oil & Gas notification of the date that drilling commenced
 on this well. Such notice shall be provided by sending an email to DEPOOGNotify@wv.gov
 within 30 days of commencement of drilling.

		1	454						
CORM WW-3 (B) 1/12 PECENED Gas the of Oil and Gas MAR 2 4 2022 MAR 2 4 2022	للمل	\$ 651 3110122	000		2)	Date: 03/1 Operator's W API Well No UIC Permit I	5.: 47 State	Charles Mc - 087 - Co - Co	- s unty Permit
W Departice OF	_{lon} LIQUI DEPAR	D INJEC	STION OF EN	STATE OR WA	OF WEST STE DISP NMENTAL	T VIRGINIA POSAL WELL L PROTECT	L WORK ION, OFI	PERMIT A	APPLICATION IL AND GAS
5) WELL TYPE: 6) LOCATION: 7) WELL OPERA	Elevation District:	Smithfiel	d				gell Fork	Quadran	gle Looneyville 7.5'
Addı	ess 52	60 Dupont F	Road				Addres		oont Road urg, WV 26101
O) OIL & GAS INS Name Joe Taylor Address Ripley, W	or ylick Road	R TO BE	NOTIFI	ED		10) DRILLIN Name To B Address		ACTOR d Upon Approva	of the Permit
11) PROPOSED W	ELL WO			hysical		/ Performell (specify)	/ Recrate new for		/ Stimulate Convert
13) Estimated Dep14) Approximate v15) Approximate c16) Is coal being m	th of Corvater strater oal seam ined in the	npleted V ta depths: depths: he area?	Vell, (or a Fre	esh NA	_ No	ing well): 2475 Feet	Salt _	1710' Feet	Feet
17) Virgin reservoi 18) Estimated rese 19) MAXIMUM P 20) DETAILED II water, bactericides ar 21) FILTERS (IF A 22) SPECIFICATI	rvoir frac ROPOSI DENTIFI d other che ANY) C	eture press ED INJEC CATION micals as ne cartridge filter	Sure26 CTION O OF MA eded to main rs and charce	PERAT ΓERIAL Intain water coal bed filt	S TO BE IN quality and impers	olume per hou NJECTED, INC rove oil recovery	CLUDING	ADDITIVE	psig (BHFP) nole pressure 2400 psi S Fresh water, produced
9				OTECI	ION AND			ONTROL	
23) CASING AND T CASING OR	OBING	1000000	ecificati	ONS		FOOTAGE IN	TERVALS	CEMENT	PACKERS
TUBING TYPE	Size	Grade	Weight per ft.	New	Used	For Drilling	Left In Well	FILL –UP OR SACKS (CU. FT.)	
Conductor	13 3/8"	LS	54#	х		10'	10'		Kinds
Fresh Water	7"	LS	17#	Х		500'	500'	CTS	Tension
Coal									Sizes
Intermediate							0.175	050	2.375" x 4"
Production	4 1/2"	J-55	10.5#	X		2475	2475'	250 sks	Depths set
Tubing Liners	2 3/8"	J-55	4.8#	X		2250'	2250'		Perforations
									Top Bottom
								1	
24) APPI ICANT'	S OPER	ATING R	IGHTS v	vere acq	uired from	C H McGraw			
24) APPLICANT' by deed						C H McGraw / dated	03/18/1910		of record in the

3-17-22 05/20/2022

FORM WW-3 (A) 1/12



1) Date:	March 9	, 2022				
2) Operator	's Well	No.	Charle	es McGraw 13	3	
3) API Wel	1 No.:	47	-		-	
		State		County		Permit
4) UIC Pern	nit No.	UIC2R	0870000	5AP		

STATE OF WEST VIRGINIA

FOR TH	E DEPARTMENT OF ENVIRONM	IENTAL P	ROTECTION,	OFFICE OF OIL ANI	O GAS,
5) Surface Ow	mer(S) To Be Served	7) (a) Coal	Operator		
(a) Name	Richard and Roland Fisher	Name	NA		
Address	4513 Clay Road	Address			<u> </u>
	Spencer, WV 25276				
(b) Name	Ed Asbury		Owner(S) With I	Declaration Of Record	
Address	5345 Laguna Vista Drive	Name	NA		
	Melbourne, FL 32934	_ Address		Ø.	· ·
(c) Name		Name			
Address		Address			
		- 7) () ()		ti Of Beaut	
6) Inspector	Joe Taylor	_ 7) (c) Coal Name		aration Of Record	
Address	1478 Claylick Road	_ Name Address	NA		
Telephone	Ripley, WV 25271 304-380-7469	_ Address			
Telephone	304-300-7-403	-	•		
parties in (2) The plate (3) The Complan for explan for explanation and Reclamatic forms and Reclamatic forms and forms for the parties of the forms for explanation f	lication For A Liquid Injection or Waste volved in the drilling or other work; (surveyor's map) showing the well location struction and Reclamation Plan on Form Wasterosion and sediment control and for reclamate proposed for the first injection or waster proposed for the first injection or waster NYOU HAVE RECEIVED THESE DOWN WHICH ARE SUMMARIZED IN THE ATION [(FORM WW-3(B)] DESIGNATIVALL. The structure of the	n on Form W'VW-9 (unless nation for the te disposal is OCUMENTS E "INSTRUCED TO YOU a Code, the urion a Well Won, with respectively of the certified ma	W-6; and the well work is a site and access room IS THAT YOU CTIONS" ON THI J. HOWEVER Y Indersigned well of ork Permit with the centre of the well at the centre of the property of the pro	only to plug a well), which ad. 20 HAVE RIGHTS REGAUTE REVERSE SIDE OF TOU ARE NOT REQUIR perator proposes to file or the Chief of the Office of the location described on blication, the plat, and the hand to the person(s) named ad.	h sets out the 22 ARDING THE HE COPY OF ED TO TAKE has filed this Oil and Gas, the attached Construction
	The person signing this docum	nent shall m	ake the followin	g certification:	
	L CL d III		Well Operator	HG Energy, LLC	
	r penalty of law that I have personally exar th the information submitted in this docum		Address	5260 Dupont Road	RECEIVED
	th the information submitted in this docum ld that, based on my inquiry of those indivi			Parkersburg, WV 26101	Office of Oil and Gas
	esponsible for obtaining the information, I		By:	Diane White	MAR 2 4 2022
	n is true, accurate and complete. I am awar		Its:	Accountant	MAIN 24 1.022
	penalties for submitting false information,		110.	Color and the control of the color of the co	WV Department of
	of fine and imprisonment.		Signature:	Diane White	Environmental Protection





HG Energy, LLC 5260 Dupont Road Parkersburg, WV 26101 (304) 420-1100 - Office (304) 863-3172 - Fax

March 10, 2022

Richard and Roland Fisher 4513 Clay Road Spencer, WV 25276

RE:

Charles McGraw No. 133 Smithfield District, Roane County

West Virginia

Dear Sirs,

Enclosed are copies of various application papers that we have filed with the West Virginia Department of Environmental Protection (WVDEP), Office of Oil and Gas. A well work permit is being requested for the above-referenced well.

Pursuant to WV Code Chapter 22B, Article 6, you are receiving copies of this correspondence because the well or other anticipated disturbance is located on your surface property. Your rights as a landowner are detailed in the enclosed permit application papers.

No action on your part is required. If you have any questions or comments regarding this application, you may call this office at (304) 420-1119.

Very truly yours,

Diane White

Diane C. White

Enclosures



HG Energy, LLC 5260 Dupont Road Parkersburg, WV 26101 (304) 420-1100 - Office (304) 863-3172 - Fax

March 10, 2022

Ed Asbury 5345 Laguna Vista Drive Melbourne, FL 32934

RE:

Charles McGraw No. 133 Smithfield District, Roane County West Virginia

Dear Sirs,

Enclosed are copies of various application papers that we have filed with the West Virginia Department of Environmental Protection (WVDEP), Office of Oil and Gas. A well work permit is being requested for the above-referenced well.

Pursuant to WV Code Chapter 22B, Article 6, you are receiving copies of this correspondence because the well or other anticipated disturbance is located on your surface property. Your rights as a landowner are detailed in the enclosed permit application papers.

No action on your part is required. If you have any questions or comments regarding this application, you may call this office at (304) 420-1119.

Very truly yours,

Diane White

Diane C. White

Enclosures

RECEIVED Office of Oil and Gas

MAR 2 4 2022

WV Department of Environmental Protection

Print Name

SURFACE OWNER WAIVER

		SURFACE OWN	EK WAIVE	`		
County	087	Operato	or		IG Energy, LLC	
		Operato	or well nun	nber <u>C</u>	harles McGraw 133	_
	INSTRUCTIONS	TO SURFACE OWNE	RS NAMED	ON PAGE WW	2-A / 3A	
(Note: If the sur name appeared you may be the work permits are	face tract is owned by r I on the Sheriff's tax tick conly owner who will act e valid for 24 months. If mmediately if you know worte: YO	nore than three person tet on the land or beca tually receive these ma you do not own any int	s, then thes use you act terials.) Se erest in the notify the we	e materials were ually occupy the Chapter 22 osurface tract, ple operator and ANY COMMEN		our se, Vell
	Oil and Gas Environmental Protection					
601 57 th St. SE Charleston, WV	25304					
(304) 926-0450						
operator files hi be filed in perso be sure of the handling. If you the planned won Comme well operator's i from the applica The Ch 1) The 2) The 3) Dar 4) The 5) The mon	s Application. You have on or received in the main date. Check with your in have been contacted by the described in these mains and well number a stion. You may add other in the power to deny a proposed well work will be soil erosion and sediment and well work will be soil erosion and sediment and well work fails applicant has committed applicant has committed the of the rules promulgation.	FIFTEEN (15) DAYS at laby the Chief's office by postmaster to ensure yethe well operator and terials, then the permit and the approximate local results of the condition a well wo constitute a hazard to the ent control plan is not account of the control plan is	after the filing the time so adequate you have si may be issue the include you attend of the ketches, mark permit bathe safety of dequate or esources; sources or so of a prevind has failed	g date to file you tated above. You delivery time of gned a "voluntated at any time. Four name, addressed on commer persons. Iffective; Supplies; ous permit or a dito abate or se	served on or before the date to ur comments. Comments more may call the Chief's office or to arrange special expeditory statement of no objection" less and telephone number, to site including district and court on the following grounds: A substantial violation of one lek review of the violation". The permit, you should be the comment of the permit of	ust te to ted ' to the nty s.
List of	Water Testing Laborate er to establish water qua		lling. Conta	ct the Chief to o	laboratories which you can h btain a copy.	ire
Application for a	a Well Work Permit on F Form WW-2B / 3A, a surv	orm WW2-A / 3A, and	attachments	consisting of p	received copies of a Notice a pages 1 through including and well work on my surface la	ga
I further			ork describe	d in these mate	rials, and I have no objection	to
FOR EXECUTION	ON BY A NATURAL PER	RSON	FOR	R EXECUTION	BY A CORPORATION, ETC.	R
		Date	Company Name			
Sig	gnaturė		Ву			
			Its		Date	

SP

Signature

Date

Diane White

From:

Diane White

Sent:

Thursday, March 10, 2022 4:15 PM

To:

Vickie Hoops (vhoops@sturmenvironmental.com)

Cc:

Missy Hoops

Subject:

Possible Water Sources to be Tested in Spencer, WV for the Charles McGraw 133

Injection Well Site

Attachments:

20220310160520415.pdf

Vicki,

Good afternoon. Please see attached for information for sampling/testing possible water sources close to a new well site. These locations most likely have been tested in the past, but DEP regulations require we test or at least attempt to offer to test them again. If they don't want testing or don't respond to your efforts please note that on the forms. This is pre-drill testing.

Let me know if you have any questions.

Thanks,

Diane

Diane C White



HG Energy, LLC

5260 Dupont Road
Parkersburg, WV 26101
304-420-1119 (O)
304-482-0108 (C)
dwhite@hgenergyllc.com
https://hgenergyllc.com

RECEIVED Office of Oil and Gas

MAR 2 4 2022

WV Department of Environmental Protection WW-2B1 (5-12)

Well No.	Charles McGraw 133
----------	--------------------

West Virginia Department of Environmental Protection Office of Oil and Gas

NOTICE TO SURFACE OWNERS

The well operator named below is preparing to file for a permit from the state to drill a new well. Before a well work permit can be filed with the Chief of the Office of Oil and Gas, the well operator is required to have given notice of the right to request water well or spring analytical testing. This notice shall be given to the owners or occupants of land which have a water well or spring being utilized for human consumption, domestic animals, or other general use and which is located within 1000 feet of the proposed well site.

With this form, the operator is giving you notice of your right to request analytical testing. The operator is required to sample and analyze the water wells or springs of all owners or occupants who request it. Therefore, if you wish to have your water well or spring tested, contact the operator named below.

All sampling shall be completed prior to drilling. Within thirty (30) days of the receipt of such sample analyses the operator shall submit the results to the Chief of the Office of Oil and Gas and to the owners or occupants who may have requested them.

Be advised, you have the right to sample and analyze any water supply at your own expense.

Listed below is the laboratory chosen by operator to perform analysis, and contactor chosen to collect sample.

Certified Laboratory Name

Sturm Environmental Labs

Sampling Contractor

Sturm Environmental Labs

Well Operator

HG Energy, LLC

Address

5260 Dupont Road

Parkersburg, WV 26101

Telephone

304-420-1119

FOR OPERATOR'S USE ONLY: Below, or on an attached page, list those persons which were given this notice. Place an asterisk beside the one(s) that contacted you and requested sampling and analyses. If there were no requests made, indicate by underling which one you have selected to sample and analyze. If there are no water wells or springs within 1000 feet of the proposed site, the Chief may require the operator to test wells up to 2000 feet from the proposed site.

- Caroline Miller 4326 Clay Road Spencer WV 25276

· Cassie Roberts MAR 2 4 2022

4454 Clay Road

Spencer WV 25276 Environmental Protection

RECEIVED Office of Oil and Gas

Marvin Miller 4326 Clay Road Spencer WV 25276

05/20/2022

WW-9 (2/15)

API Number	47	-	<u> </u>	
One	rato	r'c	Well No Charles McGraw 133	3

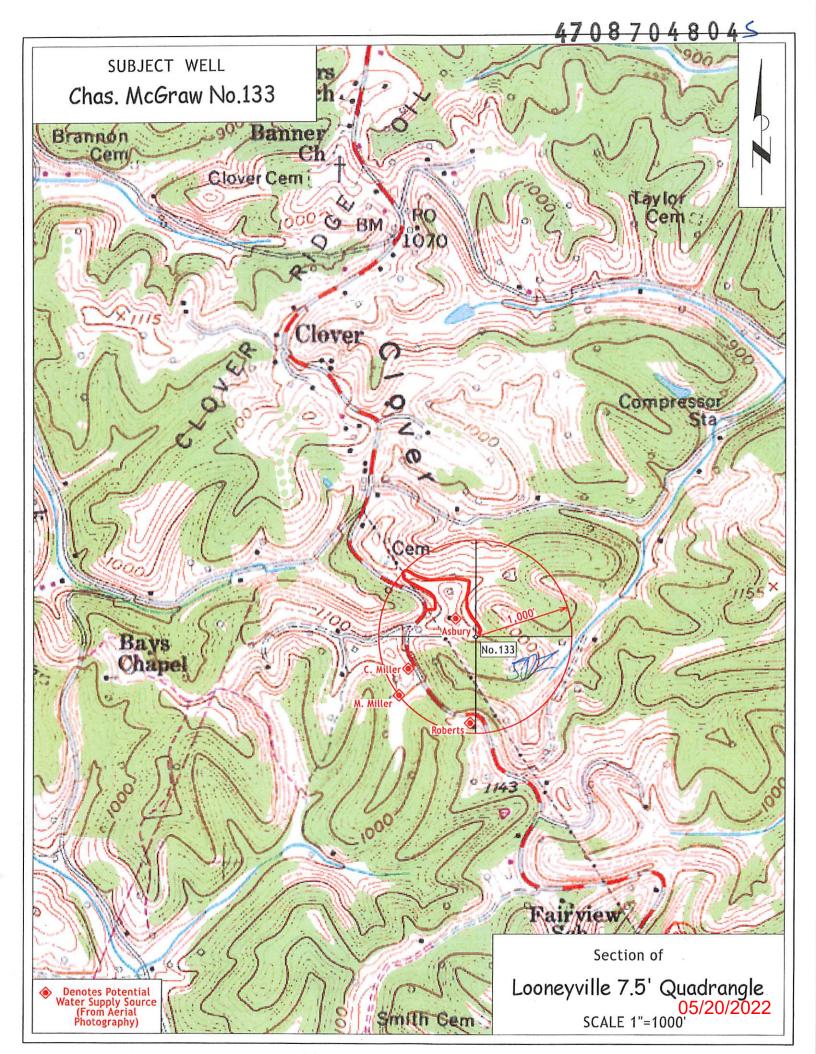
STATE OF WEST VIRGINIA DEPARTMENT OF ENVIRONMENTAL PROTECTION OFFICE OF OIL AND GAS

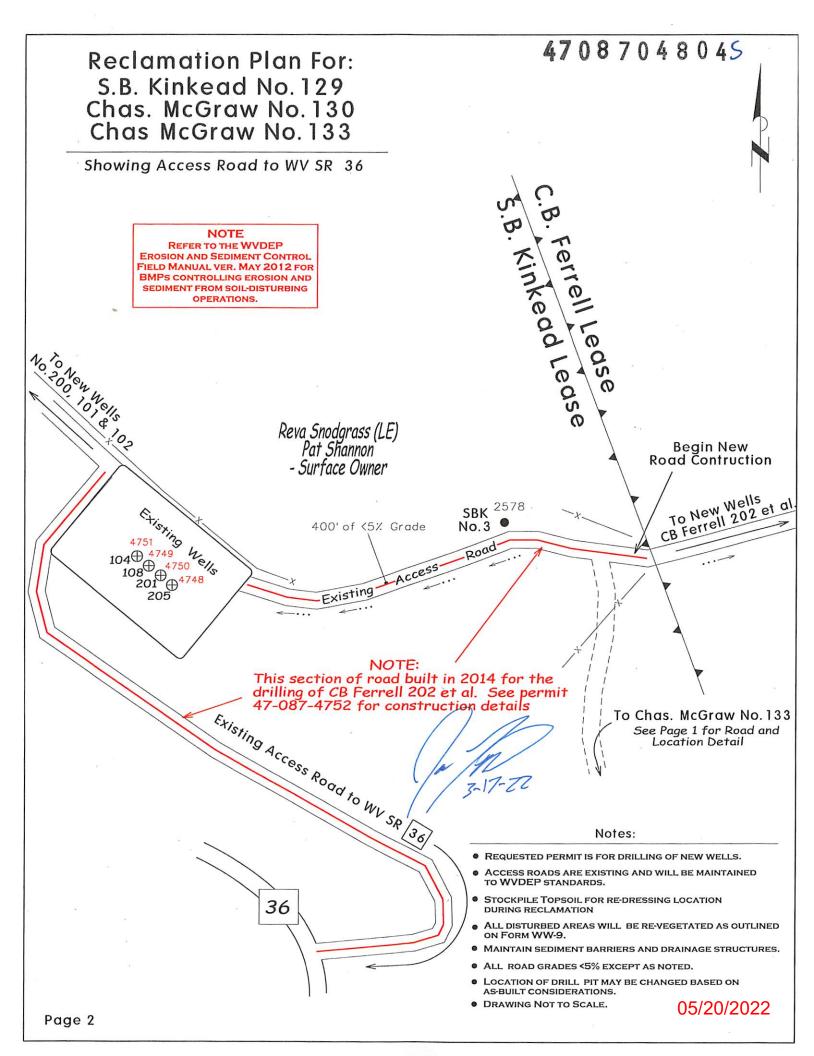
FLUIDS/ CUTTIN	GS DISPOSAL & RECLAMATION PLAN
Operator Name HG Energy, LLC	OP Code 494497948
Watershed (HUC 10) Edgell Fork	Quadrangle Looneyville 7.5'
Do you anticipate using more than 5,000 bbls of water Will a pit be used? Yes V No No	
If so, please describe anticipated pit waste:	Fluids encountered while drilling subject well
Will a synthetic liner be used in the pit? Ye	No If so, what ml.? 20 mil
Proposed Disposal Method For Treated Pit V	Vastes:
Reuse (at API Number_ Off Site Disposal (Supply	IC Permit Number) form WW-9 for disposal location)
Will closed loop system be used? If so, describe: No	
Drilling medium anticipated for this well (vertical an	I horizontal)? Air, freshwater, oil based, etc. Air, Fresh Water
-If oil based, what type? Synthetic, petroleu	m, etc. NA
Additives to be used in drilling medium? Water, Soa	, KCI
Drill cuttings disposal method? Leave in pit, landfill	removed offsite, etc. Offsite Disposal at a DEP Approved Landfill
-If left in pit and plan to solidify what media	m will be used? (cement, lime, sawdust) NA
-Landfill or offsite name/permit number? _T	Be Determined Upon Approval of Permit
Permittee shall provide written notice to the Office of West Virginia solid waste facility. The notice shall be where it was properly disposed.	Oil and Gas of any load of drill cuttings or associated waste rejected at any provided within 24 hours of rejection and the permittee shall also disclose
on August 1, 2005, by the Office of Oil and Gas of the provisions of the permit are enforceable by law. Vilaw or regulation can lead to enforcement action. I certify under penalty of law that I have application form and all attachments thereto and obtaining the information, I believe that the information penalties for submitting false information, including	
Company Official Signature Diane Wh	
Company Official (Typed Name) Diane White	RECEIVED Office of Oil and Gas
Company Official Title Accountant	MAR 2 4 2022
Subscribed and sworn before me this 10th	day of March WV Department of Environmental Protection
My commission expires 7/31/2022	Notary Public OFFICIAL SEAL STATE OF WEST VIRGINIA NOTARY PUBLIC CASSIBY A BOARD WAY OF THE CASSIBY A

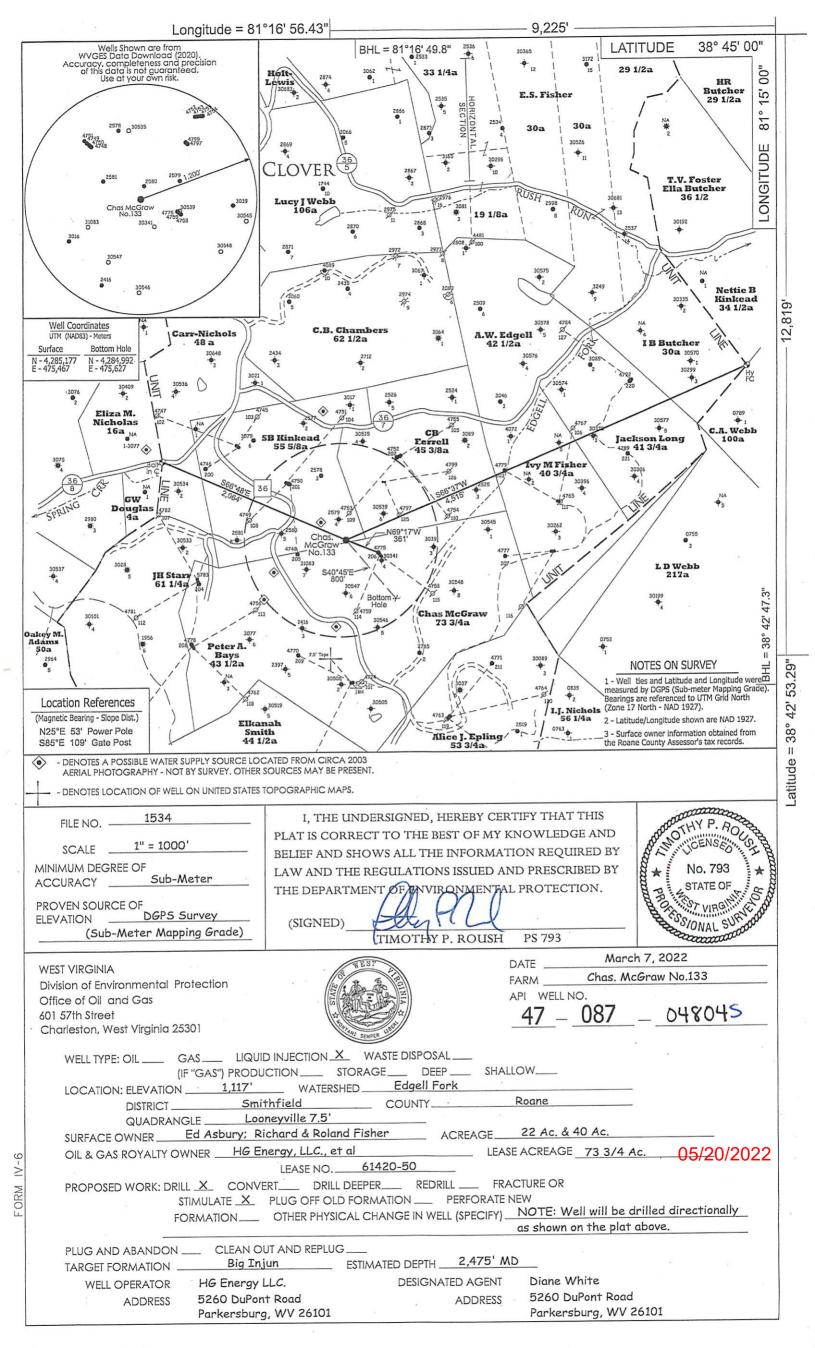
Operator's Well No. Charles McGraw 133

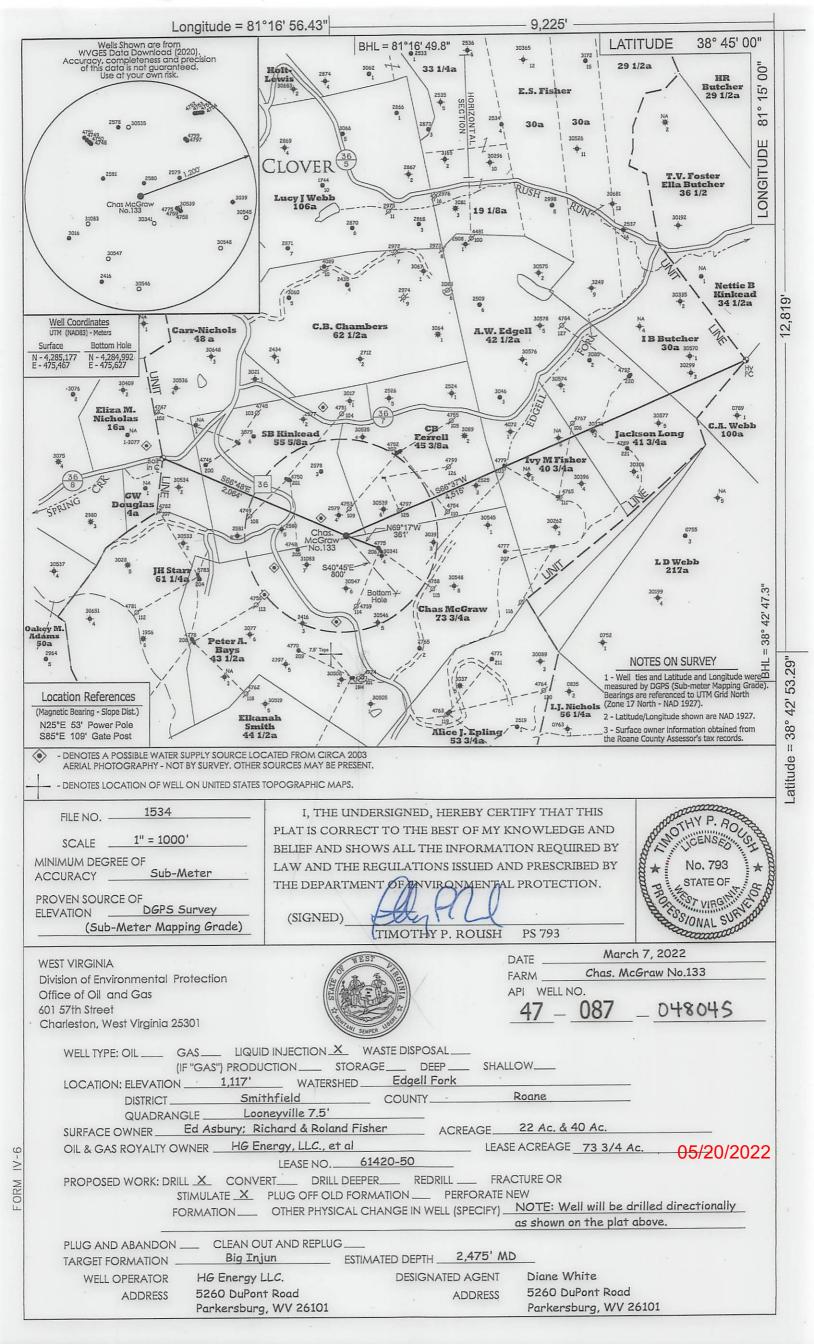
Proposed Revegetation Treatment: Acres Disturbed 0.5 acres	Prevegetation pH	
0.5		
Lime3 Tons/acre or to correct to pH 6.5		
Fertilizer type 10-20-20		
Fertilizer amount500lbs/acre	9	
Mulch Straw 2 Tons/acre		
G-134' (
Seed Mixtures		
Temporary	Permanent	
	eed Type lbs/acre	
Tall Fescue 40 Tall Fesc	ue 40	
Ladino Clover 5 Ladino Clo	over 5	
**Sediment and Erosion Control will be in place at all time	es **	_
provided) Photocopied section of involved 7.5' topographic sheet.		
Plan Approved by: 50e Taylor		
Comments:		
	8	
	(Jan	_
Title: OGE Topect Date: 3-17	7-22	
Field Reviewed? Yes () No	RECEIN Office of Oil	VED and G

MAR 2 4 2022











HG Energy, LLC 5260 Dupont Road Parkersburg, WV 26101 (304) 420-1100 - Office (304) 863-3172 - Fax

March 10, 2022

Mr. Jeff McLaughlin WVDEP Division of Oil & Gas 601 57th Street Charleston, West Virginia 25304

RE:

Charles McGraw No. 133

Smithfield District, Roane County

West Virginia

Dear Mr. McLaughlin:

Enclosed are Forms WW-3A, WW-3B, WW-9, WW-3(B1), mylar of plat, reclamation plan, topo map and copies of the certified mailing receipts for a permit to drill the above referenced injection well. Also enclosed is our check in the amount of \$650.00 to cover the associated permit fees.

Very truly yours,

Diane White

Diane C. White

Enclosures

cc:

Richard and Roland Fisher - Certified

Ed Asbury - Certified

Joe Taylor - WV DEP Inspector

PRECEIVED
Office of Oil and Gas

MAR 2 4 2022

WV Department of Environmental Protection



Stansberry, Wade A <wade.a.stansberry@wv.gov>

Plugging Vertical Well Work Permits API: (47-087-04804)

1 message

Stansberry, Wade A <wade.a.stansberry@wv.gov>

Thu, May 19, 2022 at 2:26 PM

To: Diane White dwhite@hgenergyllc.com, "Taylor, Joseph D" joseph.d.taylor@wv.gov, Emily Westfall ewestfall@wvassessor.com

I have attached a copy of the newly issued well permit numbers:

47-087-04804 - CHARLES MCGRAW 133

These will serve as your copy.

Thank you,

Wade A. Stansberry

Environmental Resource Specialist 3

West Virginia Department of Environmental Protection

Office of Oil & Gas

601 57th St. SE

Charleston, WV 25304

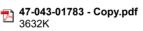
(304) 926-0499 ext. 41115

(304) 926-0452 fax

Wade.A.Stansberry@wv.gov

3 attachments





7 47-087-04804 - Copy.pdf 5995K